No. 15 719



THE SOUTH AUSTRALIAN

GOVERNMENT GAZETTE

www.governmentgazette.sa.gov.au

PUBLISHED BY AUTHORITY

ALL PUBLIC ACTS appearing in this GAZETTE are to be considered official, and obeyed as such

ADELAIDE, THURSDAY, 7 MARCH 2013

CONTENTS

Page		Page
Administrative Arrangements Act 1994—Notice	Proclamations	759
Appointments, Resignations, Etc720	Proof of Sunrise and Sunset Act 1923—Almanac	741
Associations Incorporation Act 1985—Notices	Public Corporations Act 1993—Notice	748
Authorised Betting Operations Act 2000—Notice	Public Finance and Audit Act 1987—Notices	750
Brands Act 1933—Fourth Quarter724	Public Trustee Office—Administration of Estates	772
Corporations and District Councils—Notices	Radiation Protection and Control Act 1982—Notice	751
Development Act 1993—Notices		
Electoral Act 1985—Notice731	REGULATIONS	
Employment Agents Registration Act 1993—Notice731	Liquor Licensing Act 1997 (No. 23 of 2013)	762
Fire and Emergency Services Act 2005—Notice	Criminal Law Consolidation Act 1935 (No. 24 of 2013)	763
Fisheries Management Act 2007—Notice731	Road Traffic Act 1961—Notices	751
Housing Improvement Act 1940—Notices	South Australian Water Corporation Act 1994—Notice	748
Land Agents Act 1994—Notice734	Training and Skills Development Act 2008—	
Liquor Licensing Act 1997—Notices734	Notice	756
Local Government Act 1999—Notice734	[REPUBLISHED]	754
Mining Act 1971—Notices	Unclaimed Moneys Act 1891—Notice	773
Petroleum and Geothermal Energy Act 2000—Notices	Water Mains and Sewers—Mains Laid, Replaced, Etc.	757

GOVERNMENT GAZETTE NOTICES

ALL poundkeepers' and private advertisements forwarded for publication in the *South Australian Government Gazette* must be PAID FOR PRIOR TO INSERTION; and all notices, from whatever source, should be legibly written on one side of the paper only and sent to **Government Publishing SA** so as to be *received no later than 4 p.m. on the Tuesday preceding the day of publication. Phone 8207 1045 or Fax 8207 1040. E-mail: governmentgazette@dpc.sa.gov.au*. Send as attachments in Word format and please confirm your transmission with a faxed copy of your document, including the date the notice is to be published and to whom the notice will be charged. The *Government Gazette* is available online at: www.governmentgazette.sa.gov.au

Department of the Premier and Cabinet Adelaide, 7 March 2013

HIS Excellency the Governor in Executive Council has revoked the appointment of Andrew William Daniels, Catherine Cooper and Trudi Meakins as Members of the Third Party Premiums Committee, having noted their intention to resign, effective from 7 March 2013, pursuant to the provisions of the Motor Vehicles Act 1959 and Section 36 of the Acts Interpretation Act 1915.

By command,

GAIL GAGO, for Premier

MTR13/002CS

Department of the Premier and Cabinet Adelaide, 7 March 2013

HIS Excellency the Governor in Executive Council has been pleased to appoint the undermentioned to the Veterinary Surgeons Board of South Australia, pursuant to the provisions of the Veterinary Practice Act 2003:

Member: (from 7 March 2013 until 28 February 2016) Robert Seymour Rahaley

Robert Seymour Ranacy

Deputy Member: (from 7 March 2013 until 28 February 2016)

Celia-Jane Dickason (Deputy to Rahaley)

By command,

GAIL GAGO, for Premier

13MAFF08CS

Department of the Premier and Cabinet Adelaide, 7 March 2013

HIS Excellency the Governor in Executive Council has been pleased to appoint the undermentioned to the Third Party Premiums Committee, pursuant to the provisions of the Motor Vehicles Act 1959:

Member: (from 7 March 2013) Jerome Maguire Sherree Lee Goldsworthy Lesley Anne Anderson

By command,

GAIL GAGO, for Premier

MTR13/002CS

Department of the Premier and Cabinet Adelaide, 7 March 2013

HIS Excellency the Governor in Executive Council has been pleased to appoint the people listed as Justices of the Peace for South Australia for a period of ten years commencing from 7 March 2013 and expiring on 6 March 2023, it being a condition of appointment that the Justices of the Peace must take the oaths required of a Justice under the Oaths Act 1936 and return the oaths form to the Justice of the Peace Services within 3 months of the date of appointment, pursuant to Section 4 of the Justices of the Peace Act 2005.

Graham Bower Annette Julie Brock Haydn Ross Eyles Brooks Martina Cale Colin George Camac John Andrew Carr Trevor Noel Clerke Mark Reginald Dollman Elizabeth Louise Feist Margaret Lindsay Francis Desmond Eric Fromm Silvana Gentilcore Phillip Edward Greagen Graham Mcdonald Gunn Graham Morris Hague Stephen Paul Hoffmann Rosemary Jean Howard

Grahame Leonard King Peter Alfred Krichauff Soteres Liapis Angelyn Ruth Liersch Bruce Gordon Lieven David Robert Lodge Newton Rufford Cavanough Luscombe Sandra Lea McKenzie Robert Dennis McMahon June Yvonne Dorothy Mackellar David William Meadows Mary Wilma Mercer Bevan Russell Millard Samantha Leah Mundy Sue Allana Page Owen Chapman Prior Kym Robert Reed Timothy Mark Richter Anthony Dean Skinner Wendy Lorraine Staude John Ğelson Stephens Phillip William Stephenson Meredith Anne Sutton David Alan Sweet Fay Noreen Thompson Hayden Maxwell Vawser Sandy Claire Weeks Glen Cameron Weir Warren Richard Wilkinson Anthony Duan Williams Robert James Wilson Robert John Wilton

By command,

GAIL GAGO, for Premier

JP12/064CS

Department of the Premier and Cabinet Adelaide, 28 February 2013

HIS Excellency the Governor in Executive Council has been pleased to appoint The Honourable Justice Peter David McClellan AM, Robert Atkinson, The Honourable Justice Jennifer Ann Coate, Robert William Fitzgerald AM, Helen Mary Milroy and Andrew James Marshall Murray to be Commissioners to enquire into and report upon the matters set out in the commission issued to the said The Honourable Justice Peter David McClellan AM, Robert Atkinson, The Honourable Justice Jennifer Ann Coate, Robert William Fitzgerald AM, Helen Mary Milroy and Andrew James Marshall Murray on 28 February 2013, pursuant to the Royal Commissions Act 1917.

By command,

JAY WILSON WEATHERILL, Premier

DPC13/002CS

HIS Excellency Rear Admiral Kevin John Scarce, Companion in the Order of Australia, Conspicuous Service Cross, Governor in and over the State of South Australia:

TO

THE HONOURABLE JUSTICE
PETER DAVID McCLELLAN AM
ROBERT ATKINSON
THE HONOURABLE JUSTICE JENNIFER ANN COATE
ROBERT WILLIAM FITZGERALD AM

HELEN MARY MILROY ANDREW JAMES MARSHALL MURRAY

Greeting:

Whereas all children deserve a safe and happy childhood.

AND Australia has undertaken international obligations to take all appropriate legislative, administrative, social and educational measures to protect children from sexual abuse and other forms of abuse, including measures for the prevention, identification, reporting, referral, investigation, treatment and follow up of incidents of child abuse.

AND all forms of child sexual abuse are a gross violation of a child's right to this protection and a crime under Australian law and may be accompanied by other unlawful or improper treatment of children, including physical assault, exploitation, deprivation and neglect.

AND child sexual abuse and other related unlawful or improper treatment of children have a long-term cost to individuals, the economy and society.

AND public and private institutions, including child-care, cultural, educational, religious, sporting and other institutions, provide important services and support for children and their families that are beneficial to children's development.

AND it is important that claims of systemic failures by institutions in relation to allegations and incidents of child sexual abuse and any related unlawful or improper treatment of children be fully explored, and that best practice is identified so that it may be followed in the future both to protect against the occurrence of child sexual abuse and to respond appropriately when any allegations and incidents of child sexual abuse occur, including holding perpetrators to account and providing justice to victims.

AND it is important that those affected by child sexual abuse can share their experiences to assist with healing and to inform the development of strategies and reforms that your inquiry will seek to identify.

AND noting that, without diminishing its criminality or seriousness, your inquiry will not specifically examine the issue of child sexual abuse and related matters outside institutional contexts, but that any recommendations you make are likely to improve the response to all forms of child sexual abuse in all contexts.

AND all Australian Governments have expressed their support for, and undertaken to cooperate with, your inquiry.

I, the Governor, with the advice and consent of the Executive Council and under the Royal Commissions Act 1917, DO HEREBY APPOINT YOU to be Commissioners and require and authorise you to inquire into institutional responses to allegations and incidents of child sexual abuse and related matters, and in particular, without limiting the scope of your inquiry, the following matters:

- (a) what institutions and governments should do to better protect children against child sexual abuse and related matters in institutional contexts in the future;
- (b) what institutions and governments should do to achieve best practice in encouraging the reporting of, and responding to reports or information about, allegations, incidents or risks of child sexual abuse and related matters in institutional contexts;
- (c) what should be done to eliminate or reduce impediments that currently exist for responding appropriately to child sexual abuse and related matters in institutional contexts, including addressing failures in, and impediments to, reporting, investigating and responding to allegations and incidents of abuse;
- (d) what institutions and governments should do to address, or alleviate the impact of, past and future child sexual abuse and related matters in institutional contexts, including, in particular, in ensuring justice for victims through the provision of redress by institutions, processes for referral for investigation and prosecution and support services

AND I direct you to make any recommendations arising out of your inquiry that you consider appropriate, including recommendations about any policy, legislative, administrative or structural reforms.

AND, without limiting the scope of your inquiry or the scope of any recommendations arising out of your inquiry that you may consider appropriate, I direct you, for the purposes of your inquiry and recommendations, to have regard to the following matters:

(e) the experience of people directly or indirectly affected by child sexual abuse and related matters in institutional contexts, and the provision of opportunities for them to share their experiences in appropriate ways while recognising that many of them will be severely traumatised or will have special support needs;

- (f) the need to focus your inquiry and recommendations on systemic issues, recognising nevertheless that you will be informed by individual cases and may need to make referrals to appropriate authorities in individual cases;
- (g) the adequacy and appropriateness of the responses by institutions, and their officials, to reports and information about allegations, incidents or risks of child sexual abuse and related matters in institutional contexts;
- (h) changes to laws, policies, practices and systems that have improved over time the ability of institutions and governments to better protect against and respond to child sexual abuse and related matters in institutional contexts.

AND I further declare that you are not required by this commission to inquire, or to continue to inquire, into a particular matter to the extent that you are satisfied that the matter has been, is being, or will be, sufficiently and appropriately dealt with by another inquiry or investigation or a criminal or civil proceeding.

AND, without limiting the scope of your inquiry or the scope of any recommendations arising out of your inquiry that you may consider appropriate, I direct you, for the purposes of your inquiry and recommendations, to consider the following matters, and I authorise you to take (or refrain from taking) any action that you consider appropriate arising out of your consideration:

- the need to establish mechanisms to facilitate the timely communication of information, or the furnishing of evidence, documents or things:
 - (i) that, in your opinion, relate, or that may relate, to a contravention of a law, or evidence of a contravention of a law, of the Commonwealth, of a State or of a Territory to the Attorney-General of the Commonwealth, of a State, of the Australian Capital Territory or of the Northern Territory, or the Director of Public Prosecutions, or the Commissioner of the Australian Federal Police or of the Police Force of a State or of the Northern Territory, or the authority or person responsible for the administration or enforcement of that law; or
 - (ii) that, in your opinion, relate or may relate to a matter into which another Commission is required or authorised to inquire, to that other Commission; or
 - (iii) that, in your opinion, relate or may relate to the performance of the functions of the Australian Crime Commission, to the Chief Executive Officer of the Australian Crime Commission; or
 - (iv) that, in your opinion, relate or may relate to the performance of the functions of the Integrity Commissioner (within the meaning of the Law Enforcement Integrity Commissioner Act 2006), to the Integrity Commissioner; or
 - (v) that, in your opinion, relate or may relate to corruption in public administration, misconduct in public administration or maladministration in public administration (within the meaning of the Independent Commissioner Against Corruption Act 2012), to the Office for Public Integrity; or
 - (vi) as otherwise authorised by law.
- (j) the need to establish investigation units to support your inquiry;
- (k) the need to ensure that evidence that may be received by you that identifies particular individuals as having been involved in child sexual abuse or related matters is dealt with in a way that does not prejudice current or future criminal or civil proceedings or other contemporaneous inquiries:
- (1) the need to establish appropriate arrangements in relation to current and previous inquiries, in South Australia and elsewhere (whether or not in Australia), for evidence and information to be shared with you in ways consistent with relevant obligations so that the work of those inquiries, including, with any necessary consents, the testimony of witnesses, can be taken into account by you in a way that avoids unnecessary duplication, improves efficiency and avoids unnecessary trauma to witnesses;

(m) the need to ensure that institutions and other parties are given a sufficient opportunity to respond to requests and requirements for information, documents and things, including, for example, having regard to any need to obtain archived material.

AND, pursuant to Section 4 of the Royal Commissions Act 1917, I appoint you, The Honourable Justice Peter David McClellan AM, to be the Chairman of the Commission.

AND, pursuant to Section 4 (2) of the Royal Commissions Act 1917, I authorise you to sit independently to conduct parts or aspects of your inquiry that are, by direction of the Chairman, to be dealt with independently by individual Commissioners.

AND I declare that you are authorised to conduct your inquiry into any matter under this Commission in combination with any inquiry into the same matter, or a matter related to that matter, that you are directed or authorised to conduct by any Commission, or under any order or appointment, made by the Governor-General or any of the Governors of the States or by the Government of any of the Territories.

AND I declare that in this Commission:

child means a child within the meaning of the Convention on the Rights of the Child of 20 November 1989.

government means the Government of the Commonwealth or of a State or Territory, and includes any non-government institution that undertakes, or has undertaken, activities on behalf of a government.

institution means any public or private body, agency, association, club, institution, organisation or other entity or group of entities of any kind (whether incorporated or unincorporated), and however described, and:

- (i) includes, for example, an entity or group of entities (including an entity or group of entities that no longer exists) that provides, or has at any time provided, activities, facilities, programs or services of any kind that provide the means through which adults have contact with children, including through their families; and
- (ii) does not include the family.

institutional context: child sexual abuse happens in an **institutional context** if, for example:

- (i) it happens on premises of an institution, where activities of an institution take place, or in connection with the activities of an institution; or
- (ii) it is engaged in by an official of an institution in circumstances (including circumstances involving settings not directly controlled by the institution) where you consider that the institution has, or its activities have, created, facilitated, increased, or in any way contributed to, (whether by act or omission) the risk of child sexual abuse or the circumstances or conditions giving rise to that risk; or
- (iii) it happens in any other circumstances where you consider that an institution is, or should be treated as being, responsible for adults having contact with children.

law means a law of the Commonwealth or of a State or Territory.

official, of an institution, includes:

- any representative (however described) of the institution or a related entity; and
- (ii) any member, officer, employee, associate, contractor or volunteer (however described) of the institution or a related entity; and
- (iii) any person, or any member, officer, employee, associate, contractor or volunteer (however described) of a body or other entity, who provides services to, or for, the institution or a related entity; and
- (iv) any other person who you consider is, or should be treated as if the person were, an official of the institution.

related matters means any unlawful or improper treatment of children that is, either generally or in any particular instance, connected or associated with child sexual abuse.

AND I

- (n) require you to begin your inquiry as soon as practicable;and
- (o) require you to make your inquiry as expeditiously as possible; and
- (p) require you to submit to me:
 - (i) first and as soon as possible, an initial report of the results of your inquiry, the recommendations for early consideration you may consider appropriate to make in this initial report, and your recommendation for the date for the submission of your final report;
 - (ii) then and as soon as possible your final report of the results of your inquiry and your recommendations; and
- (q) authorise you to submit to me any additional interim reports that you consider appropriate.

GIVEN under my hand and the Public Seal of South Australia, at Adelaide, 7 March 2013.

By command,

JAY WILSON WEATHERILL, Premier

Recorded in Register of Commissions, Letters Patent, Etc., Vol. XXVII

C. CHRISTENSEN, Clerk of Executive Council GOD SAVE THE OUEEN!

ADMINISTRATIVE ARRANGEMENTS ACT 1994

Delegation by the Minister for the Arts

I, JAY WEATHERILL, the Minister for the Arts for the State of South Australia hereby delegate, pursuant to Section 9 of the Administrative Arrangements Act 1994, all the powers and functions vested in me under the following Acts listed in the Schedule to the Minister Assisting the Minister for the Arts with effect from 7 March 2013:

SCHEDULE

Adelaide Festival Centre Trust Act 1971 Adelaide Festival Corporation Act 1998

Adelaide Festival Theatre Act 1964

Art Gallery Act 1939

Carrick Hill Trust Act 1985

History Trust of South Australia Act 1981

Libraries Act 1982

South Australian Country Arts Trust Act 1992

South Australian Film Corporation Act 1972

South Australian Museum Act 1976

State Opera of South Australia Act 1976

State Theatre Company of South Australia Act 1972

Dated 28 February 2013.

JAY WEATHERILL, Minister for the Arts

ASSOCIATIONS INCORPORATION ACT 1985

Deregistration of Associations

IN *Government Gazette* No. 14, dated 28 February 2013, on page 568 the abovementioned notice was published in error.

This notice concerning Deregistration of Associations is hereby retracted

T. MUNDY, a Delegate of the Corporate Affairs Commission

ASSOCIATIONS INCORPORATION ACT 1985

Deregistration of Associations

NOTICE is hereby given that the Corporate Affairs Commission approves the applications for deregistration received from the associations named below pursuant to Section 43A of the Associations Incorporation Act, 1985. Deregistration takes effect on the date of publication of this notice.

Australian Association for Cognitive and Behaviour Therapy—South Australian Branch Incorporated Beautiful Birth Incorporated Carisfield Estate Residents Association Incorporated Dr Joseph Odeke Community Development Fund Incorporated Edinburgh Golf Club Incorporated Edinburgh Golf Club Incorporated Eyre Peninsula Division of General Practice Incorporated South Australian Native Fish Association Incorporated The Braille Writing Association of South Australia (BWASA) Incorporated The Entertainment Travel Club Incorporated

Given at Adelaide, 4 March 2013.

Yankalilla Sporting Club Incorporated

S. AITCHISON, a Delegate of the Corporate Affairs Commission

AUTHORISED BETTING OPERATIONS ACT 2000

Section 4 (1) (a)

Notice of Approval of Contingencies

No. 1 of 2013

INDEPENDENT GAMBLING AUTHORITY, by this notice, approves contingencies relating to races within or outside Australia (other than races held by licensed racing clubs) for the purpose of betting operations conducted under the major betting operations licence:

1. Citation

- (1) This notice may be cited as the Approved Contingencies (Additional Fixed Odds—SA TAB) Notice 2013.
- (2) This notice amends the notice dated 11 December 2001 published in the *Government Gazette* on 13 December 2001 at page 5549, in this notice called 'the Principal Notice'.

2. Insertion of Contingencies

Row 7 of the Table in Division 1 of Part 2 of the Principal Notice, is substituted—

•	7.	Intrastate, Interstate or Overseas Races or any combination of Intrastate, Interstate and/or Overseas Races.	Win, Place, Quinella, Forecast, Trio, Trifecta, First 4, Double, Treble, Fourtrella, Fortune 8, Any Two, First 3—Aggregate Entrants' Numbers.	·.
---	----	--	--	----

3. Insertion of Definitions

Insert, in the appropriate alphabetical sequence in the Principal Notice, the following definitions—

- ' 'Entrant Number' means the number (displayed in numerals) carried or worn by an Entrant in an Event which is a race;
- 'First 3—Aggregate Entrants' Numbers' means the contingency that the aggregate of the Entrant Numbers of the first three placed Entrants in an Event will be of a specified value or will fall within a specified range;'.

Dated 4 March 2013.

R. C. J. CHAPPELL, Secretary to the Independent Gambling Authority



BRANDS ACT, 1933 4TH QUARTER 2012

The following statement of all horse and cattle, sheep and stud stock brands, distinctive brands and marks, sheep earmarks and firebrands registered, transferred and cancelled under the Brands Act, 1933 for the quarter ended 31st December 2012 and the names and addresses of their respective owners, is published in the form of the Twenty-third

schedule for general information.

Stockowners whose names, addresses, brands or marks may be incorrectly stated are requested to notify the same to the Registrar and in all such notifications the registered brand of the owner, and the number of the certificate of registration must be given.

Any subsequent change of address must be notified at once to the Registrar.

Registrar of Brands

REGISTRATIONS

HORSE & CATTLE BRANDS REGISTERED

Brand	Owner	Address	
58T RS Tidswell		RS Tidswell ROSEWORTHY 5371	
	CC Ferguson	'North Moolooloo Station' Via COPLEY SA 5732	

CATTLE EARMARKS REGISTERED

Earmark	Owner	Address
Nil		

DISTINCTIVE BRANDS FOR HORSES AND CATTLE

Brand	Owner	Address	
Nil		100.000	

STUD STOCK BRANDS REGISTERED

Brand	Society	Owner	Address	
ЯВ	Welsh Pony & Cob Society of Aust	C Holly	MACCLESFIELD 5153	
KS	Australian Stock Horse Society	KA Stock	MENINGIE 5264	
KS Australian Quarter Horse Association		KA Stock	MENINGIE 5264	
KS	Angus Society of Australia	KA Stock	MENINGIE 5264	
M	Welsh Pony & Cob Society of Aust	CA Wallis & MA Eylward	MOONTA 5558	
M	Australian Pony Stud Book Society	CA Wallis & MA Eylward	MOONTA 5558	

SHEEP BRANDS REGISTERED

Central District

Brand	Colour	Position	Owner	Address
NiI				

South East District

Brand	Colour	Position	Owner	Address
Nil				

Western District

Brand	Colour	Position	Owner	Address
Nil				

Northern District

Brand	Colour	Position	Owner	Address
Nil				

Kangaroo Island

Brand	Colour	Position	Owner	Address
Nil				

SHEEP EARMARKS OR FIREBRANDS REGISTERED

Central District

Brand or Mark	Owner	Address
Nil		

South East District

Brand or Mark	Owner	Address	
C.2	EV & SM Francis	MINDARIE 5309	

Western District

Brand or Mark	Owner	Address
Nil		

Northern District

Brand or Mark	Owner	Address
Nil		

Kangaroo Island

Brand or Mark	Owner	Address
Nil		

TRANSFERS

HORSE AND CATTLE BRANDS TRANSFERRED

Brand	Transferred from	Transferred to: Owner/Address	
6R4	RL Robertson	JWY, EA & WJ Robertson t/a Bookmark Props MENINGIE 5264	
61R	WA Robertson	JWY, EA & WJ Robertson t/a Banff Pastoral MENINGIE 5264	

DISTINCTIVE BRANDS FOR HORSES AND CATTLE TRANSFERRED

Brand	Transferred from	Transferred to: Owner/Address
Nil		

CATTLE EARMARKS TRANSFERRED

Brand	Transferred from	Transferred to: Owner/Address
XT.1.6	RL Robertson	JWY, EA & WJ Robertson t/a Bookmark Props MENINGIE 5264
XK.7.N.7 WA Robertson		JWY, EA & WJ Robertson t/a Banff Pastoral MENINGIE 5264

STUD STOCK BRANDS TRANSFERRED

Brand	Society	Transferred from	Transferred to: Owner/Address
Nil			

SHEEP BRANDS TRANSFERRED

Central District

Brand	Colour	Position	Transferred from	Transferred to: Owner/Address
G H	Purple	4	JM Holmes	PG Holmes, SEVENHILL Via CLARE 5453

South East District

Brand	Colour	Position	Transferred from	Transferred to: Owner/Address
ъR	Red	2	RL Robertson	JWY, EA & WJ Robertson t/a Bookmark Props MENINGIE 5264
Я	Blue	2	WA Robertson	JWY, EA & WJ Robertson t/a Banff Pastoral MENINGIE 5264
۰ ۵	Green	1	RE & NJ Francis	EV & SM Francis, MINDARIE 5309

Western District

Brand	Colour	Position	Transferred from	Transferred to: Owner/Address
Nil				

Northern District

Brand	Colour	Position	Transferred from	Transferred to: Owner/Address
R	Blue	2	WA Robertson	JA Robertson t/a Chowilla Proprietors MENINGIE 5264

Kangaroo Island

Brand	Colour	Position	Transferred from	Transferred to: Owner/Address
Nil				

SHEEP EARMARKS OR FIREBRANDS TRANSFERRED

Central District

Brand or Mark	Transferred from	Transferred to: Owner/Address
Nil		

South East District

Brand or Mark	Transferred from	Transferred to: Owner/Address	
B.2.XK.3	RL Robertson	JWY, EA & WJ Robertson t/a Bookmark Props MENINGIE 5264	
XK.2.B.3	WA Robertson	JWY, EA & WJ Robertson t/a Banff Pastoral MENINGIE 5264	

Western District

Brand or Mark	Transferred from	Transferred to: Owner/Address	
Nil			

Northern District

Brand or Mark	Transferred from	Transferred to: Owner/Address	
XK.2	WA Robertson	JA Robertson t/a Chowilla Proprietors MENINGIE 5264	

Kangaroo Island

Brand or Mark	Transferred from	Transferred to: Owner/Address	
Nil			

CANCELLATIONS

HORSE AND CATTLE BRANDS CANCELLED

Brand	Owner & Address	Applicant for Cancellation	
Nil			

CATTLE EARMARKS CANCELLED

Brand	Owner & Address	Applicant for Cancellation
Nil		

DISTINCTIVE BRANDS FOR HORSES AND CATTLE CANCELLED

Brand	Owner & Address	Applicant for Cancellation
4 near neck)	WA Robertson, RENMARK 5341	JWY Robertson

STUD STOCK BRANDS CANCELLED

Brand	Society	Owner & Address	Applicant for Cancellation
A231 (tattoo)	Angora Mohair Association	WA Robertson, RENMARK 5341	JWY Robertson

SHEEP BRANDS CANCELLED

Central District

Brand	Colour	Position	Owner and address	Applicant for cancellation
Nil				

South East District

Brand	Colour	Position	Owner and address	Applicant for cancellation
Nil				

Western District

Brand	Colour	Position	Owner and address	Applicant for cancellation
Nil				

Northern District

Brand	Colour	Position	Owner and address	Applicant for cancellation
Nil				

Kangaroo Island

Brand	Colour	Position	Owner and address	Applicant for cancellation
Nil				

SHEEP EARMARK OR FIREBRANDS CANCELLED

Central District

Owner and address	Applicant for Cancellation
	Owner and address

South East District

Brand or Mark	Owner and address	Applicant for Cancellation		
Nil				

Western District

Brand or Mark	Owner and address	Applicant for Cancellation		
Nil				

Northern District

Brand or Mark	Owner and address	Applicant for Cancellation
Nil		

Kangaroo Island

Brand or Mark	Owner and address	Applicant for Cancellation
Nil		

DEVELOPMENT ACT 1993, SECTION 25 (17): CITY OF NORWOOD, PAYNEHAM AND ST PETERS—STEPNEY COMMUNITY ZONE DEVELOPMENT PLAN AMEND-MENT

Preamble

- 1. The Development Plan Amendment entitled City of Norwood, Payneham and St Peters—Stepney Community Zone Development Plan Amendment has been finalised in accordance with the provisions of the Development Act 1993.
 - 2. The Hon John Rau has decided to approve the Amendment.

NOTICE

PURSUANT to Section 25 of the Development Act 1993, I:

- (a) approve the Amendment; and
- (b) fix the day on which this notice is published in the Gazette as the day on which the Amendment will come into operation.

Dated 22 December 2013.

JOHN RAU, Deputy Premier, Minister for Planning

DEVELOPMENT ACT 1993, SECTION 29 (2) (b) (ii):
AMENDMENT TO THE COPPER COAST (DC)
DEVELOPMENT PLAN

Preamble

It is necessary to amend the Copper Coast (DC) Development Plan dated 13 December 2012.

NOTICE

PURSUANT to Section 29 (2) (b) (ii) of the Development Act 1993, I amend the Copper Coast (DC) Development Plan dated 13 December 2012, as follows:

- 1. Replace the following words within Principle of Development Control 14 of the General Farming Zone:
 - 'Dwelling on an allotment of less than 40 hectares, except as allowed by principle 6 for the zone.'

with:

- 'Dwelling on an allotment of less than 40 hectares, except as allowed by principle 7 for the zone'.
- 2. Fix the day on which this notice is published in the *Gazette* as the day on which the Amendment will come into operation.

JOHN RAU, Deputy Premier, Minister for Planning

ELECTORAL ACT 1985

Part 6—Registration of Political Parties

NOTICE is hereby given that the following application for registration as a registered political party under the provisions of PART 6 of the Electoral Act 1985, has been received.

Name of Party: Stop Population Growth Now Party.

Abbreviation of Party Name: Stop Population Growth Now.

Name of Applicant: Robert John Couch.

Any elector who believes that the party should not be registered:

- because the party does not have as a purpose, the promotion of the election to the State Parliament of its endorsed candidate(s); or
- because the application does not fulfil the technical requirements specified in the Act; or

because the party's name is likely to be confused with that
of another registered party, parliamentary party or
prominent public body,

can formally object in writing to the Electoral Commissioner by close of business on 8 April 2013. Objections must contain the postal address and signature of the objector and detail the grounds upon which the objection is made.

Dated 7 March 2013.

K. MOUSLEY, Electoral Commissioner

EMPLOYMENT AGENTS REGISTRATION ACT 1993

NOTICE is hereby given that, pursuant to Section 4 (1) of the Employment Agents Registration Act 1993, I, John Rau, Minister for Industrial Relations, hereby exempt Bluefin Resources Pty Ltd trading as Bluefin Resources of New South Wales (Level 40, Australia Square, 264-278 George Street, Sydney, New South Wales, 2000) from:

- Section 11 (1) of the Employment Agents Registration Act 1993 in relation to the requirement that the business conducted in pursuance of the licence must be managed under the personal supervision of a natural person who is a resident of the State; and
- Section 16 (1) of the Employment Agents Registration Act 1993 in relation to the requirement that the holder of a licence must not carry on the business of an employment agent except at premises registered under this section.

Dated 26 February 2013.

JOHN RAU, Deputy Premier, Minister for Industrial Relations

FISHERIES MANAGEMENT ACT 2007: SECTION 44

TAKE notice that pursuant to Section 44 (9) and (10) of the Fisheries Management Act 2007, I hereby declare that I have adopted the Management Plan for the Lake Eyre Basin Fisheries to take effect on 1 March 2013.

Dated 22 February 2013.

GAIL GAGO, Minister for Agriculture, Food and Fisheries

FIRE AND EMERGENCY SERVICES ACT 2005

SECTION 78

Fire Danger Season

THE South Australian Country Fire Service hereby:

- 1. Fixes the date of the Fire Danger Season within the part of the State defined as the Eastern Eyre Peninsula Fire Ban District so as to end on 30 April 2013.
- 2. Fixes the date of the Fire Danger Season within the part of the State defined as the Lower Eyre Peninsula Fire Ban District so as to end on 30 April 2013.
- 3. Fixes the date of the Fire Danger Season within the part of the State defined as the West Coast Fire Ban District so as to end on 30 April 2013.

GREG NETTLETON, Chief Officer, SA Country Fire Service

HOUSING IMPROVEMENT ACT 1940

WHEREAS by notice published in the *Government Gazette* on the dates mentioned in the following table the South Australian Housing Trust Board Delegate did declare the houses described in the said table to be substandard for the purposes of Part 7 of the Housing Improvement Act 1940, the South Australian Housing Trust Board delegate in the exercise of the powers conferred by the said Part, does hereby fix as the maximum rental per week which shall be payable subject to Section 55 of the Residential Tenancies Act 1995, in respect of each house described in the following table the amount shown in the said table opposite the description of such house and this notice shall come into force on the date of this publication in the *Gazette*.

8 Buchanan Road, Smithfield Plains 6 First Avenue, Nailsworth	Allotment 60 in Deposited Plan 7870, Hundred of Munno Para Allotment 12 in Filed Plan 111420, Hundred of Yatala	5340 5800	389	20.12.12, page 5653	111.00
6 First Avenue, Nailsworth	Allotment 12 in Filed Plan	5800			
			502	24.6.93, page 2153	0.00 (unfit for human
29 Glen Osmond Road, Frewville	Allotment 38 in Filed Plan 15859, Hundred of Adelaide	5841	548	11.12.86, page 1836	habitation) 0.00 (unfit for human
31 Glen Osmond Road, Frewville	Allotment 37 in Filed Plan 15859, Hundred of Adelaide	5841	547	25.5.95, page 2206	habitation) 0.00 (unfit for human
Jnit 5, 276 Glynburn Road, Tranmere	Allotment 20 in Filed Plan 133771, Hundred of Adelaide	5790	28	10.1.13, page 17	habitation) 157.00
Marine Avenue, Hallett Cove	Allotment 4 in Filed Plan 31015, Hundred of	6070	665	10.1.13, page 17	385.00
004 (previously known as 2A) Pope Road, Brinkley	Noarlunga Allotment 651 in Filed Plan 162214, Hundred of Brinkley	5890	158	25.3.93, page 1081	0.00 (unfit for human
4 Quick Street, Parafield	Allotment 37 in Deposited Plan	5351	590	20.12.12, page 5653	habitation) 144.00
Gardens 47 (also known as 462) Sand Road, Kangarilla	6993, Hundred of Yatala Section 462 in Hundred Plan 105300, Hundred of Kuitpo	5584	541	24.12.92, page 2295	105.00 (rent
47 Story Avenue (previously known as Section 277, Cooltong Avenue) (also known as Section 277),	Section 277 in Hundred Plan 741500, Hundred of Chaffey Irrigation Area	CL1143	43	30.7.92, page 759	includes house and shed only) 0.00 (unfit for human habitation)
Cooltong 5 The Parade (previously known as Section 134, Old Ferry Landing), Blanchetown	Section 134 in Hundred Plan 121300, Hundred of Skurray	5898	669	27.3.96, page 3120	0.00 (unfit for human habitation)
20 (also known as Lot 4) (also known as Renmark) (previously known as Part 138) Twentysecond Street,	Allotment 4 in Deposited Plan 30377, Hundred of Renmark Irrigation Area	5441	600	25.3.93, page 1082	0.00 (unfit for human habitation)
Crescent Wilton Street, Davoren Park	Lot 701 in Primary Community Plan 24835, Hundred of Munno Para	6016	744	20.12.12, page 5653	172.00

Dated at Adelaide, 7 March 2013.

R. HULM, Director, Corporate Services, Housing SA

HOUSING IMPROVEMENT ACT 1940

WHEREAS by notice published in the Government Gazette on the dates mentioned in the following table the South Australian Housing Trust Board Delegate did declare the houses described in the said table to be substandard for the purposes of Part 7 of the Housing Improvement Act 1940, and whereas the South Australian Housing Trust Board delegate is satisfied that each of the houses described hereunder has ceased to be substandard, notice is hereby given that, in exercise of the powers conferred by the said Part, the South Australian Housing Trust does hereby revoke the said declaration in respect of each house.

Address of House	Allotment, Section, etc.	Certificate Volume	of Title Folio	Date and page of Government Gazette in which notice declaring house to be substandard published
11 Ann Street, Stepney	Lot 1 in Primary Community Plan 21659, Hundred of Adelaide	5914	157	29.3.79, page 847
29 Carlisle Street, Camden Park	Allotment 163 in Deposited Plan 1901, Hundred of Adelaide	5970	306	17.12.09, page 6321
7 Friedrich Street, Freeling	Allotment 14 in Deposited Plan 69775, Hundred of Light	5964	796	26.9.91, page 901
58 Gladstone Road, Mansfield Park	Allotment 17 in Deposited Plan 4560, Hundred of Yatala	5200	345	9.4.70, page 1397
12 (also known as 30) Isaacson Street, Waikerie	Allotment 30 in Deposited Plan 7326, Hundred of Waikerie	5392	173	26.1.89, page 228
89 Northcote Street, Kilburn	Allotment 206 in Deposited Plan 1783, Hundred of Yatala	5506	405	23.12.71, page 2643
5 Princess Street, Findon	Allotment 44 in Deposited Plan 3004, Hundred of Yatala	5399	660	4.12.08, page 5311
12998 (also known as Section 234) Sturt Highway, Waikerie	Section 234 in Hundred Plan 700600, Hundred of Holder	5987	317	15.9.88, page 1094
109 William Street, Norwood	Allotment 4 in Filed Plan 139669, Hundred of Adelaide	5261	530	1.9.66, page 1177
111 William Street, Norwood	Allotment 4 in Filed Plan 139669, Hundred of Adelaide	5261	651	1.9.66, page 1177

Dated at Adelaide, 7 March 2013.

R. HULM, Director, Corporate Services, Housing SA

HOUSING IMPROVEMENT ACT 1940

NOTICE is hereby given that the South Australian Housing Trust Board delegate in the exercise of the powers conferred by the Housing Improvement Act 1940, does hereby declare the houses described in the table hereunder to be substandard for the purposes of Part 7 of the Housing Improvement Act 1940.

No. of House and Street	Locality	Allotment, Section, etc.	Certificate Volume	of Title Folio
Unit 3, 6 Buckle Street	Glenelg North	Allotment 70 in Filed Plan 1883, Hundred of Noarlunga	5668	383
11 Cowra Avenue	Gilles Plains	Allotment 212 in Deposited Plan 7660, Hundred of Yatala	5413	989
13 (also known as 11) Johnston Road	Elizabeth Downs	Allotment 237 in Deposited Plan 7072, Hundred of Munno Para	5853	812
15 Wilkins Road	Elizabeth Downs	Allotment 701 in Primary Community Plan 26876, Hundred of Munno Para	6097 (R	501 .ooming House)
17 Wilkins Road	Elizabeth Downs	Allotment 702 in Primary Community Plan 26876, Hundred of Munno Para	6097 (R	502 cooming House)
Dated at Adelaide 7 March 2013		R HIII M Director Corporat	te Services I	Housing SA

LAND AGENTS ACT 1994

Exemption

I, Minister for Business Services and Consumers, pursuant to Section 51 (1) of the Land Agents Act 1994, (the Act), hereby exempt Fiona Louise Gibbons, from compliance with Section 8A(b) (i) of the Act, in regard to her convictions in 1997, which occurred before the grant of this exemption, on the condition set out in Schedule 1.

SCHEDULE 1

This exemption is granted on the condition that Fiona Louise Gibbons is not entitled to be nominated as the manager of a branch in accordance with Section 11 of the Act and Regulation 9 of the Land Agents Regulations 2010.

Dated at Adelaide, 21 February 2013.

JOHN RAU, Minister for Business Services and Consumers

LOCAL GOVERNMENT ACT 1999

2012 Brown Hill Creek and Keswick Creek Stormwater Management Plan

NOTICE is hereby given in accordance with Clause 15 (3) of Schedule 1A of the Local Government Act 1999, that the 2012 Brown Hill Creek and Keswick Creek Stormwater Management Plan prepared by the City of Mitcham, the City of Burnside, The Corporation of the City of Unley, The Corporation of the City of Adelaide and the City of West Torrens was approved by the Stormwater Management Authority on 26 February 2013.

Dated 5 March 2013.

Executed for and on behalf of the Stormwater Management Authority by its Presiding Member pursuant to a resolution of the Board and in the presence of:

STEPHEN HAINS C. PORCARO, Witness

LIQUOR LICENSING ACT 1997

Notice of Application

NOTICE is hereby given, pursuant to Section 52 (2) (b) of the Liquor Licensing Act 1997, that Cumberland Arms Hotel (SA) Pty Ltd as trustees for Cumberland Arms Unit Trust has applied to the Licensing Authority for a variation to Entertainment Consent in respect of premises situated at 205 Waymouth Street, Adelaide, S.A. 5000 and known as Cumberland Arms Hotel.

The application has been set down for hearing on 3 April 2013 at $9.30 \ \mathrm{a.m.}$

Conditions

The following licence conditions are sought:

 Variation to the current Entertainment Consent to include Area 6 on the first floor as per plans lodged with this office.

Any person may object to the application by lodging a notice of objection in the prescribed form with the Liquor and Gambling Commissioner and serving a copy of the notice on the applicants at the applicant's address, at least seven days before the hearing date (viz: 27 March 2013).

The applicant's address for service is c/o John Waltham, 205 Waymouth Street, Adelaide, S.A. 5000.

The application and certain documents and material (including Plans) relevant to the application may be inspected without fee at a place and during a period specified by the Liquor and Gambling Commissioner, Chesser House, Ground Floor, 91 Grenfell Street, Adelaide, S.A. 5000. Telephone: 8226 8655. Facsimile: 8226 8512. Email: olgc@agd.sa.gov.au.

Dated 26 February 2013.

Applicant

LIQUOR LICENSING ACT 1997

Notice of Application

NOTICE is hereby given, pursuant to Section 52 (2) (b) of the Liquor Licensing Act 1997, that Adelaide University Sports Association Inc. has applied to the Licensing Authority for a Club Licence in respect of premises situated at War Memorial Drive, Adelaide, S.A. 5000 and known as Adelaide University Sport.

The application has been set down for hearing on 3 April 2013 at 10.30 a.m.

Any person may object to the application by lodging a notice of objection in the prescribed form with the Liquor and Gambling Commissioner and serving a copy of the notice on the applicant at the applicant's address, at least seven days before the hearing date (viz: 27 March 2013).

The applicant's address for service is c/o Mike Daws, Ground Floor, George Murray Building, Gate 10, Victoria Drive, Adelaide, S.A. 5000.

The application and certain documents and material (including Plans) relevant to the application may be inspected without fee at a place and during a period specified by the Liquor and Gambling Commissioner, Chesser House, Ground Floor, 91 Grenfell Street, Adelaide, S.A. 5000. Telephone: 8226 8655. Facsimile: 8226 8512. Email: olgc@agd.sa.gov.au.

Dated 27 February 2013.

Applicant

LIQUOR LICENSING ACT 1997

Notice of Application

NOTICE is hereby given, pursuant to Section 52 (2) (b) of the Liquor Licensing Act 1997, that Silver Earth Pty Ltd has applied to the Licensing Authority for a Direct Sales Licence in respect of the business to be known as Silver Earth.

The application has been set down for hearing on 4 April 2013 at 11 a.m.

Any person may object to the application by lodging a notice of objection in the prescribed form with the Liquor and Gambling Commissioner and serving a copy of the notice on the applicant at the applicant's address, at least seven days before the hearing date (viz: 28 March 2013).

The applicant's address for service is c/o David Watts and Associates, 1 Cator Street, Glenside, S.A. 5065.

The application and certain documents and material relevant to the application may be inspected without fee at a place and during a period specified by the Liquor and Gambling Commissioner, Chesser House, Ground Floor, 91 Grenfell Street, Adelaide, S.A. 5000. Telephone: 8226 8655. Facsimile: 8226 8512. Email: olgc@agd.sa.gov.au.

Dated 28 February 2013.

Applicant

LIQUOR LICENSING ACT 1997

Notice of Application

NOTICE is hereby given, pursuant to Section 52 (2) (b) of the Liquor Licensing Act 1997, that Long Lunch Wines Pty Ltd has applied to the Licensing Authority for the removal of a Wholesale Liquor Merchant's Licence in respect of premises situated at 10 William Gilbert Avenue, Cockatoo Valley, S.A. 5351 and to be situated at Lot 18 Gawler Park Road, Angaston, S.A. 5353 and known as Long Lunch Wines.

The application has been set down for hearing on 8 April 2013 at 11 a.m.

Any person may object to the application by lodging a notice of objection in the prescribed form with the Liquor and Gambling Commissioner and serving a copy of the notice on the applicant at the applicant's address, at least seven days before the hearing date (viz: 1 April 2013).

The applicant's address for service is c/o Long Lunch Wines Pty Ltd, P.O. Box 188, Angaston, S.A. 5353.

The application and certain documents and material (including Plans) relevant to the application may be inspected without fee at a place and during a period specified by the Liquor and Gambling Commissioner, Chesser House, Ground Floor, 91 Grenfell Street, Adelaide, S.A. 5000. Telephone: 8226 8655. Facsimile: 8226 8512. Email: olgc@agd.sa.gov.au.

Dated 28 February 2013.

Applicant

LIQUOR LICENSING ACT 1997

Notice of Application

NOTICE is hereby given, pursuant to Section 52 (2) (b) of the Liquor Licensing Act 1997, that Liquorland (Australia) Pty Ltd has applied to the Licensing Authority for a Retail Merchant's Licence in respect of premises situated at T07/08 Islington North Shopping Centre, Churchill Road, Kilburn, S.A. 5084 and to be known as Liquorland.

The application has been set down for hearing on 8 April 2013 at 9.30 a m

Any person may object to the application by lodging a notice of objection in the prescribed form with the Liquor and Gambling Commissioner and serving a copy of the notice on the applicant at the applicant's address, at least seven days before the hearing date (viz: 1 April 2013).

The applicant's address for service is c/o Hunt & Hunt Lawyers, G.P.O. Box 439, Adelaide, S.A. 5001 (Attention: Rick Harley).

The application and certain documents and material (including Plans) relevant to the application may be inspected without fee at a place and during a period specified by the Liquor and Gambling Commissioner, Chesser House, Ground Floor, 91 Grenfell Street, Adelaide, S.A. 5000. Telephone: 8226 8655. Facsimile: 8226 8512. Email: olgc@agd.sa.gov.au.

Dated 4 March 2013.

Applicant

LIQUOR LICENSING ACT 1997

Notice of Application

NOTICE is hereby given, pursuant to Section 52 (2) (b) of the Liquor Licensing Act 1997, that Cross Channel Marketing Pty Ltd as trustees for The Thistle Mead Trust has applied to the Licensing Authority for a Producer's Licence in respect of premises situated at 121 Somerton Road, Bibaringa, S.A. 5118 and known as Thistle Meadery.

The application has been set down for hearing on 9 April 2013 at 11 a.m.

Any person may object to the application by lodging a notice of objection in the prescribed form with the Liquor and Gambling Commissioner and serving a copy of the notice on the applicant at the applicant's address, at least seven days before the hearing date (viz: 2 April 2013).

The applicant's address for service is c/o Donaldson Walsh Lawyers, G.P.O. Box 2873, Adelaide, S.A. 5001 (Attention: Tim Duval).

The application and certain documents and material (including Plans) relevant to the application may be inspected without fee at a place and during a period specified by the Liquor and Gambling Commissioner, Chesser House, Ground Floor, 91 Grenfell Street, Adelaide, S.A. 5000. Telephone: 8226 8655. Facsimile: 8226 8512. Email: olgc@agd.sa.gov.au.

Dated 4 March 2013.

Applicant

LIQUOR LICENSING ACT 1997

Notice of Application

NOTICE is hereby given, pursuant to Section 52 (2) (b) of the Liquor Licensing Act 1997, that Christou Retail Group Pty Ltd and Zoenzo Pty Ltd have applied to the Licensing Authority for a Restaurant Licence with Section 34 (1) (c) authorisation in respect of premises situated at 104 Walkerville Terrace, Walkerville, S.A. 5081 and to be known as Nest Bistro & Coffee Bar.

The application has been set down for hearing on 9 April 2013 at 10 a.m.

Any person may object to the application by lodging a notice of objection in the prescribed form with the Liquor and Gambling Commissioner and serving a copy of the notice on the applicants at the applicants' address, at least seven days before the hearing date (viz: 2 April 2013).

The applicants' address for service is c/o David Watts, 1 Cator Street, Glenside, S.A. 5065.

The application and certain documents and material (including Plans) relevant to the application may be inspected without fee at a place and during a period specified by the Liquor and Gambling Commissioner, Chesser House, Ground Floor, 91 Grenfell Street, Adelaide, S.A. 5000. Telephone: 8226 8655. Facsimile: 8226 8512. Email: olgc@agd.sa.gov.au.

Dated 4 March 2013.

Applicants

LIQUOR LICENSING ACT 1997

Notice of Application

NOTICE is hereby given, pursuant to Section 52 (2) (b) of the Liquor Licensing Act 1997, that Combined Sports Association Incorporated has applied to the Licensing Authority for a Limited Club Licence with Entertainment Consent in respect of premises situated at Ewart Oval, 1 Main North Road, Gladstone, S.A. 5473 and known as Combined Sports Association Incorporated.

The application has been set down for hearing on 8 April 2013 at 11.30 a.m.

Conditions

The following licence conditions are sought:

 Entertainment Consent is sought for the internal areas as per plans lodged for the following days and times:

Monday to Saturday: 11 a.m. to midnight;

Sunday: 11 a.m. to 8 p.m.;

Christmas Eve: 11 a.m. to midnight;

Sunday Christmas Eve: 11 a.m. to midnight; and New Years Eve: 11 a.m. to 2 a.m. the following day.

Any person may object to the application by lodging a notice of objection in the prescribed form with the Liquor and Gambling Commissioner and serving a copy of the notice on the applicant at the applicant's address, at least seven days before the hearing date (viz: 1 April 2013).

The applicant's address for service is c/o Craig Smith, 27 Sixth Street, Gladstone, S.A. 5473.

The application and certain documents and material (including Plans) relevant to the application may be inspected without fee at a place and during a period specified by the Liquor and Gambling Commissioner, Chesser House, Ground Floor, 91 Grenfell Street, Adelaide, S.A. 5000. Telephone: 8226 8655. Facsimile: 8226 8512. Email: olgc@agd.sa.gov.au.

Dated 1 March 2013.

Applicant

LIQUOR LICENSING ACT 1997

Notice of Application

NOTICE is hereby given, pursuant to Section 52 (2) (b) of the Liquor Licensing Act 1997, that Asianmix Nominees Pty Ltd has applied to the Licensing Authority for Alterations to Licensed Premises and variation to Entertainment Consent in respect of premises situated at 41 Gouger Street, Adelaide, S.A. 5000 and known as Royale Lounge.

The application has been set down for hearing on 4 April 2013 at 11.30 a.m.

Conditions

The following licence conditions are sought:

- Alterations to Licensed Premises to move the bar into the kitchen area, to enlarge Area 1.
- Variation to the current Entertainment Consent to include the abovementioned area, as per plans lodged with this office.

Any person may object to the application by lodging a notice of objection in the prescribed form with the Liquor and Gambling Commissioner and serving a copy of the notice on the applicant at the applicant's address, at least seven days before the hearing date (viz: 28 March 2013).

The applicant's address for service is c/o Geoffrey Yu, 41 Gouger Street, Adelaide, S.A. 5000.

The application and certain documents and material (including Plans) relevant to the application may be inspected without fee at a place and during a period specified by the Liquor and Gambling Commissioner, Chesser House, Ground Floor, 91 Grenfell Street, Adelaide, S.A. 5000. Telephone: 8226 8655. Facsimile: 8226 8512. Email: olgc@agd.sa.gov.au.

Dated 28 February 2013.

Applicant

LIQUOR LICENSING ACT 1997

Notice of Application

NOTICE is hereby given, pursuant to Section 52 (2) (b) of the Liquor Licensing Act 1997, that The Spurs Wine Company Pty Ltd as trustees for The Spurs Wine Company Trading Unit Trust has applied to the Licensing Authority for the removal of a Producer's Licence in respect of premises situated at 26 Fortrose Street, Glenelg East, S.A. 5045 and known as The Spurs Wine Company Pty Ltd and to be situated at 20 Main North Road, Auburn, S.A. 5451.

The application has been set down for hearing on 4 April 2013 at 10.30 a.m.

Conditions

The following licence conditions are sought to be deleted from the licence:

- The licensed premises shall be used for administration purposes only.
- There shall be no production or walk-in sales on the licensed premises.

Any person may object to the application by lodging a notice of objection in the prescribed form with the Liquor and Gambling Commissioner and serving a copy of the notice on the applicant at the applicant's address, at least seven days before the hearing date (viz: 28 March 2013).

The applicant's address for service is c/o Wallmans Lawyers, G.P.O. Box 1018, Adelaide, S.A. 5001 (Attention: Ben Allen or Alex Bastian).

The application and certain documents and material (including Plans) relevant to the application may be inspected without fee at a place and during a period specified by the Liquor and Gambling Commissioner, Chesser House, Ground Floor, 91 Grenfell Street, Adelaide, S.A. 5000. Telephone: 8226 8655. Facsimile: 8226 8512. Email: olgc@agd.sa.gov.au.

Dated 27 February 2013.

Applicant

MINING ACT 1971

NOTICE is hereby given in accordance with Section 28 (5) of the Mining Act 1971, that the Minister for Mineral Resources and Energy proposes to grant an Exploration Licence over the undermentioned area:

Applicant: Panda Mining Pty Ltd

Location: Winnininnie area-Approximately 65 km south-

west of Olary.

Pastoral Lease: Winnininnie

Term: 2 years Area in km²: 23 Ref.: 2012/00217

Plan and co-ordinates can be found on the DMITRE website: http://www.minerals.dmitre.sa.gov.au/public_notices or by phoning Mineral Tenements on (08) 8463 3103.

J. MARTIN, Mining Registrar

MINING ACT 1971

NOTICE is hereby given in accordance with Section 28 (5) of the Mining Act 1971, that the Minister for Mineral Resources and Energy proposes to grant an Exploration Licence over the undermentioned area:

Applicant: Australasian Mining Limited

Location: Paratoo area—Approximately 95 km south-west of Olary.

Term: 1 year Area in km²: 78 Ref.: 2012/00246

Plan and co-ordinates can be found on the DMITRE website: http://www.minerals.dmitre.sa.gov.au/public notices or by phoning Mineral Tenements on (08) 8463 3103.

J. MARTIN, Mining Registrar

MINING ACT 1971

NOTICE is hereby given in accordance with Section 41BA (1) of the Mining Act 1971, that an application for a retention lease over the undermentioned mineral claim has been received. Details of the proposal may be inspected at the Department for Manufacturing, Innovation, Trade, Resources and Energy, Mineral Resources Group, Level 7, 101 Grenfell Street, Adelaide, S.A. 5000:

Applicant: Gawler Craton Resources Pty Ltd

Claim No.: 4299, 4300, 4301 and 4302.

Location: Sections 99, 100, 102, 133 to 137 and including 139, Hundred of Paratoo and Section 228, Out of Hundred (Orroroo), approximately 65 km north-east of Peterborough.

Area: 646.87 hectares

Purpose: To allow sufficient investigation to be carried out to determine the terms and conditions upon which a mining lease should be granted.

Reference: T02860

A copy of the proposal has been provided to the District Council of Peterborough.

Written submissions in relation to the granting of the retention lease are invited to be received at the Department for Manufacturing, Innovation, Trade, Resources and Energy, Attention: Mark Howe, G.P.O. Box 1264, Adelaide, S.A. 5001 no later than 28 March 2013.

Copies of all submissions will be forwarded to the applicant and may be made available for public inspection unless confidentiality is requested.

J. MARTIN, Mining Registrar

ON 21 February 2013 and at page 452 of the *South Australian Government Gazette* notice was given under subsections 29 (1a) and 29 (5) (b) of the Mining Act 1971 ('the Notice').

Confirmation is hereby given that:

- (1) The land identified in Columns 1, 2, 3 and 6 of the Schedule became subject to the Notice on the date shown in Column 4 of the Schedule.
- Applications for corresponding licences may be made by interested parties in the week shown in Column 5 of the Schedule. Such applications will be dealt with on a merits basis.
- (3) Plans and co-ordinates for the land identified in Columns 1, 2, 3 and 6 of the Schedule can be obtained at the DMITRE Minerals website:

http://www.minerals.dmitre.sa.gov.au/public_notices,

or by phoning Mineral Tenements on (08) 8463 3103.

THE SCHEDULE

Column 1	Column 2	Column 3	Column 4	Column 5	Column 6
ERA No.	Locality	Area (km²)	Moratorium Period	Applications Open Dates	ERA Specific Criteria
142	Kulliparu area— Approximately 65 km east-south-east of Streaky Bay	167	7 February 2013— 5 May 2013	6 May 2013— 10 May 2013	Kulliparu Conservation Park
143	Lake Callabonna area— Approximately 200 km east of Marree	490	6 February 2013— 5 May 2013	6 May 2013— 10 May 2013	Great Artesian Basin
144	Pidinga area— Approximately 200 km north-west of Ceduna	144	21 February 2013— 5 May 2013	6 May 2013— 10 May 2013	Nullarbor Regional Reserve
145	Stuart Shelf 3 area— Approximately 110 km south-east of Coober Pedy	113	16 February 2013— 5 May 2013	6 May 2013— 10 May 2013	Woomera Prohibited Area
146	Stuart Shelf 4 area— Approximately 35 km north-east of Andamooka	87	16 February 2013— 5 May 2013	6 May 2013— 10 May 2013	_

Dated 7 March 2013.

J. MARTIN,

Mining Registrar, Mineral Resources

Department for Manufacturing, Innovation, Trade, Resources and Energy Delegate of the Minister for Mineral Resources and Energy

Notice pursuant to Section 29 (1a) and 29 (5) (b) (ii) of the Mining Act 1971

NOTICE is hereby given that:

- (1) Pursuant to subsection 29 (1a) of the Mining Act 1971 ('the Act') no applications may be made for corresponding licences over the land identified in Columns 1, 2, 3 and 6 of the Schedule during the succeeding period listed in Column 4 of the Schedule.
- (2) Applications for corresponding licences may be made during the period listed in Column 5, and during that period, pursuant to subsection 29 (5) (b) (ii) of the Act, subsection 29 (4) of the Act will not apply in relation to any such applications. (See Note 1)
- (3) Plans and co-ordinates for the land identified in Columns 1, 2, 3 and 6 of the Schedule can be obtained at the DMITRE Minerals website:

http://www.minerals.dmitre.sa.gov.au/public_notices,

or by phoning Mineral Tenements on (08) 8463 3103.

(4) This notice becomes effective 7 March 2013.

THE SCHEDULE

Column 1	Column 2	Column 3	Column 4	Column 5	Column 6
ERA No.	Locality	Area (km²)	Moratorium Period	Applications Open Dates	ERA Specific Criteria
147	Lake Eyre area— Approximately 110 km west-north-west of Marree	219	22 October 2012— 5 May 2013	6 May 2013— 10 May 2013	Great Artesian Basin
148	West Lake Eyre area— Approximately 160 km north-west of Marree	93	22 October 2012— 5 May 2013	6 May 2013— 10 May 2013	Great Artesian Basin

Dated 7 March 2013.

J. MARTIN,

Mining Registrar,

Mineral Resources

Department for Manufacturing, Innovation, Trade, Resources and Energy Delegate of the Minister for Mineral Resources and Energy

NOTE 1: The effect of this notice is that:

- No applications for a corresponding licence may be made during the period 22 October 2012 to 5 May 2013.
- Applications for a corresponding licence may be made from 6 May 2013 to 10 May 2013 (inclusive).
- Applications for a corresponding licence made between 6 May 2013 to 10 May 2013 (inclusive) will not be dealt with under subsection 29 (4) of the Act, but under subsection 29 (6) of the Act, which is on a merits basis.
- If no applications for a corresponding licence are made between 6 May 2013 to 10 May 2013 (inclusive) applications for a corresponding licence made from 11 May 2013 onwards will be dealt with under subsection 29 (4).

Notice pursuant to Section 29 (1a) and 29 (5) (b) (ii) of the Mining Act 1971

NOTICE is hereby given that:

- (1) Pursuant to subsection 29 (1a) of the Mining Act 1971 ('the Act') no applications may be made for corresponding licences over the land identified in Columns 1, 2, 3 and 6 of the Schedule during the succeeding period listed in Column 4 of the Schedule.
- (2) Applications for corresponding licences may be made during the period listed in Column 5, and during that period, pursuant to subsection 29 (5) (b) (ii) of the Act, subsection 29 (4) of the Act will not apply in relation to any such applications. (See Note 1)
- (3) Plans and co-ordinates for the land identified in Columns 1, 2, 3 and 6 of the Schedule can be obtained at the DMITRE Minerals website:

http://www.minerals.dmitre.sa.gov.au/public_notices,

or by phoning Mineral Tenements on (08) 8463 3103.

(4) This notice becomes effective 7 March 2013.

THE SCHEDULE

Column 1	Column 2	Column 3	Column 4	Column 5	Column 6
ERA No.	Locality	Area (km²)	Moratorium Period	Applications Open Dates	ERA Specific Criteria
149	Innamincka 3 area— Approximately 80 km north-east of Moomba	208	25 February 2013— 5 May 2013	6 May 2013— 10 May 2013	Great Artesian Basin, Innamincka Regional Reserve
150	Strzelecki 1 area— Approximately 60 km south-east of Moomba	873	25 February 2013— 5 May 2013	6 May 2013— 10 May 2013	Great Artesian Basin, Innamincka Regional Reserve (part)
151	Strzelecki 2 area— Approximately 70 km east-south-east of Moomba	922	25 February 2013— 5 May 2013	6 May 2013— 10 May 2013	Great Artesian Basin, Innamincka Regional Reserve (part)

Dated 7 March 2013.

J. MARTIN,

Mining Registrar,

Mineral Resources

Department for Manufacturing, Innovation, Trade, Resources and Energy

Delegate of the Minister for Mineral Resources and Energy

Note 1: The effect of this notice is that:

- No applications for a corresponding licence may be made during the period 25 February 2013 to 5 May 2013.
- Applications for a corresponding licence may be made from 6 May 2013 to 10 May 2013 (inclusive).
- Applications for a corresponding licence made between 6 May 2013 to 10 May 2013 (inclusive) will not be dealt with under subsection 29 (4) of the Act, but under subsection 29 (6) of the Act, which is on a merits basis.
- If no applications for a corresponding licence are made between 6 May 2013 to 10 May 2013 (inclusive) applications for a corresponding licence made from 11 May 2013 onwards will be dealt with under subsection 29 (4).

Notice pursuant to Section 29 (1a) and 29 (5) (b) (ii) of the Mining Act 1971

NOTICE is hereby given that:

- (1) Pursuant to subsection 29 (1a) of the Mining Act 1971 ('the Act') no applications may be made for corresponding licences over the land identified in Columns 1, 2, 3 and 6 of the Schedule during the succeeding period listed in Column 4 of the Schedule.
- (2) Applications for corresponding licences may be made during the period listed in Column 5, and during that period, pursuant to subsection 29 (5) (b) (ii) of the Act, subsection 29 (4) of the Act will not apply in relation to any such applications. (See Note 1)
- (3) Plans and co-ordinates for the land identified in Columns 1, 2, 3 and 6 of the Schedule can be obtained at the DMITRE Minerals website:

http://www.minerals.dmitre.sa.gov.au/public_notices,

or by phoning Mineral Tenements on (08) 8463 3103.

(4) This notice becomes effective 7 March 2013.

THE SCHEDULE

Column 1	Column 2	Column 3	Column 4	Column 5	Column 6
ERA No.	Locality	Area (km²)	Moratorium Period	Applications Open Dates	ERA Specific Criteria
152	Strzelecki Desert 4 area— Approximately 180 km north-east of Marree	717	17 December 2012— 5 May 2013	6 May 2013— 10 May 2013	Great Artesian Basin, Strzelecki Regional Reserve (part)
153	Strzelecki Desert 5 area— Approximately 190 km north-east of Marree	970	17 December 2012— 5 May 2013	6 May 2013— 10 May 2013	Great Artesian Basin, Strzelecki Regional Reserve (part)
154	Strzelecki Desert 6 area— Approximately 195 km east-north-east of Marree	946	17 December 2012— 5 May 2013	6 May 2013— 10 May 2013	Great Artesian Basin, Strzelecki Regional Reserve (part)
155	Strzelecki Desert 7 area— Approximately 200 km east-north-east of Marree	975	17 December 2012— 5 May 2013	6 May 2013— 10 May 2013	Great Artesian Basin, Strzelecki Regional Reserve (part)
156	Strzelecki Desert 8 area— Approximately 215 km east-north-east of Marree	970	17 December 2012— 5 May 2013	6 May 2013— 10 May 2013	Great Artesian Basin, Strzelecki Regional Reserve (part)
157	Strzelecki Desert 9 area— Approximately 230 km east-north-east of Marree	908	17 December 2012— 5 May 2013	6 May 2013— 10 May 2013	Great Artesian Basin, Strzelecki Regional Reserve (part)
158	Strzelecki Desert 10 area— Approximately 240 km north-east of Marree	588	17 December 2012— 5 May 2013	6 May 2013— 10 May 2013	Great Artesian Basin

Dated 7 March 2013.

J. MARTIN,

Mining Registrar,

Mineral Resources

Department for Manufacturing, Innovation, Trade, Resources and Energy Delegate of the Minister for Mineral Resources and Energy

NOTE 1: The effect of this notice is that:

- No applications for a corresponding licence may be made during the period 17 December 2012 to 5 May 2013.
- Applications for a corresponding licence may be made from 6 May 2013 to 10 May 2013 (inclusive).
- Applications for a corresponding licence made between 6 May 2013 to 10 May 2013 (inclusive) will not be dealt with under subsection 29 (4) of the Act, but under subsection 29 (6) of the Act, which is on a merits basis.
- If no applications for a corresponding licence are made between 6 May 2013 to 10 May 2013 (inclusive) applications for a corresponding licence made from 11 May 2013 onwards will be dealt with under subsection 29 (4).

PROOF OF SUNRISE AND SUNSET ACT 1923—ALMANAC FOR APRIL, MAY AND JUNE 2013

PURSUANT to the requirements of the Proof of Sunrise and Sunset Act 1923, I, Rodney George Hook, Chief Executive, Department of Planning, Transport and Infrastructure, at the direction of the Honourable the Minister for Transport, publish in the Schedule hereto an almanac setting out the times of sunrise and sunset on every day for the three calendar months of April, May and June 2013.

Dated at Adelaide, 28 February 2013.

R. G. HOOK, Chief Executive, Department of Planning, Transport and Infrastructure

2011/19413

THE SCHEDULE

Times of sunrise and sunset during the months of April, May and June 2013 for Adelaide: latitude $34^{\circ}56'S$, longitude $138^{\circ}36'E$, GMT + 9.50 hours (Daylight saving GMT + 10.50 hours).

Month	Ap	oril	M	ay	Jui	ne
Date	Sunrise hr min	Sunset hr min	Sunrise hr min	Sunset hr min	Sunrise hr min	Sunset hr min
1	07 28 07 29 07 30 07 30 07 31 07 32 06 33 06 34 06 34 06 35 06 36	19 10 19 09 19 08 19 06 19 05 19 04 18 02 18 01 18 00 17 58 17 57	06 52 06 52 06 53 06 54 06 55 06 56 06 56 06 57 06 58 06 59 07 00	17 33 17 32 17 31 17 30 17 29 17 28 17 27 17 27 17 27 17 26 17 25 17 24	07 14 07 15 07 16 07 16 07 17 07 17 07 18 07 18 07 19 07 19 07 20	17 12 17 12 17 12 17 12 17 11 17 11 17 11 17 11 17 11 17 11 17 11 17 11
12	06 37 06 37 06 38 06 39 06 40 06 41 06 41 06 42 06 43 06 44 06 45 06 45 06 46 06 47 06 48	17 56 17 54 17 53 17 52 17 51 17 49 17 48 17 47 17 46 17 44 17 43 17 42 17 41 17 40 17 39 17 38	07 00 07 01 07 02 07 03 07 03 07 04 07 05 07 06 07 07 07 08 07 09 07 09 07 10 07 11	17 23 17 22 17 22 17 21 17 20 17 20 17 19 17 18 17.18 17.17 17 16 17 16 17 15 17 15 17 17	07 20 07 21 07 21 07 21 07 22 07 22 07 22 07 23 07 23 07 23 07 23 07 23 07 24 07 24	17 11 17 11 17 11 17 11 17 11 17 11 17 11 17 11 17 11 17 12 17 12 17 12 17 12 17 12 17 13 17 13
28	06 49 06 50 06 51	17 36 17 35 17 34	07 12 07 13 07 13 07 14	17 14 17 13 17 13 17.12	07 24 07 24 07 24 07 24	17 14 17 14 17 14

^{*}Note: Daylight saving time is subject to change.

Sunrise and Sunset times calculated on 21 November 2012.

PETROLEUM AND GEOTHERMAL ENERGY ACT 2000

Grant of Associated Activities Licence—AAL 191

(Adjunct to Petroleum Exploration Licence PEL 513)

NOTICE is hereby given that the undermentioned Associated Activities Licence has been granted under the provisions of the Petroleum and Geothermal Energy Act 2000, pursuant to delegated powers dated 21 March 2012.

No. of Licence	Licensee	Locality	Reference
AAL 191	Drillsearch (513) Pty Ltd	Cooper Basin	F2013/000016

Description of Area 1

All that part of the State of South Australia, bounded as follows:

Commencing at a point being the intersection of latitude $27^{\circ}35'55''S$ GDA94 and longitude $139^{\circ}59'00''E$ GDA94, thence east to longitude $140^{\circ}03'00''E$ Clarke 1858, south to latitude $27^{\circ}37'00''S$ Clarke 1858, west to longitude $140^{\circ}02'00''E$ Clarke 1858, south to latitude 27°38'00"S Clarke 1858, west to longitude 140°00'00"E Clarke 1858, south to latitude 27°39'00"S Clarke 1858, west to longitude 139°59'00"E Clarke 1858, south to latitude 27°40'00"S Clarke 1858, west to longitude 139°57'00"E Clarke 1858, south to latitude 27°41'00"S Clarke 1858, west to longitude 139°55'00"E GDA94, south to latitude 27°41'00"S GDA94, west to longitude 139°54′00″E GDA94, south to latitude 27°42′00″S GDA94, west to longitude 139°53′00″E GDA94, south to latitude 27°43′00″S GDA94, west to longitude 139°52'00"E GDA94, south to latitude 27°44'00"S GDA94, west to longitude 139°51'00"E GDA94, south to latitude 27°45′00″S Clarke 1858, west to longitude 139°47′20″E GDA94, south to latitude 27°45′15″S GDA94, east to longitude 139°48'30"E GDA94, south to latitude 27°45'30"S GDA94, east to longitude 139°49'15"E GDA94, south to latitude 27°45'45"S GDA94, east to longitude 139°49'50"E GDA94, south to latitude 27°46'00"S GDA94, east to longitude 139°50'15"E GDA94, south to latitude 27°46′30"S GDA94, east to longitude 139°50′25"E GDA94, south to latitude 27°46′50"S GDA94, east to longitude 139°50'45"E GDA94, south to latitude 27°47'20"S GDA94, east to longitude 139°51'10"E GDA94, south to latitude Tongitude 139 50 43 E GDA94, south to latitude 27 47 20 S GDA94, east to longitude 139 51 10 E GDA94, south to latitude 27°47′30″S GDA94, east to longitude 139°51′15″E GDA94, south to latitude 27°47′35″S GDA94, east to longitude 139°51′25″E GDA94, south to latitude 27°48′30″S GDA94, east to longitude 139°51′25″E GDA94, south to latitude 27°48′30″S GDA94, east to longitude 139°51′25″E GDA94, south to latitude 27°48′55″S GDA94, east to longitude 139°51′25″E GDA94, south to latitude 27°49′10″S GDA94, east to longitude 139°51′35″E GDA94, south to latitude 27°49′15″S GDA94, east to longitude 139°52′00″E GDA94, south to latitude 27°49′40″S GDA94, west to longitude 139°51′25″E GDA94, south to latitude 27°49′55″S GDA94, west to longitude 139°50′25″E GDA94, south to latitude 27°49′55″S GDA94, west to longitude 139°50′25″E GDA94, south to latitude 27°50′35″S GDA94, west to longitude 139°50′25″E GDA94, south to latitude 27°51′05″S GDA94, west to longitude 139°49′30″E GDA94, south to latitude 27°55′50″S AGD66, seat to longitude 139°50′10″E AGD66, south to latitude 27°57′40″S AGD66, west to longitude 139°50′10″E AGD66, south to latitude 27°57′40″S AGD66, west to longitude 139°50′10″E AGD66, south to latitude 27°57′40″S AGD66, west to longitude 139°50′10″E AGD66, west to longitude 130°50′10″E AGD66 North to latitude 27°57′10″E AGD66, west to longitude 130°50′10″E AGD66 North to latitude 27°57′10″E A longitude 139°50'00"E AGD66, south to latitude 27°58"00"S AGD66, west to longitude 139°49'00"E AGD66, north to latitude 27°57'40"S AGD66, west to longitude 139°48'40"E AGD66, north to latitude 27°57'30"S AGD66, west to longitude 139°48'30"E AGD66, north to latitude 27°57′10″S AGD66, west to longitude 139°48′20″E AGD66, north to latitude 27°57′10″S AGD66, east to longitude 139°48′20″E AGD66, north to latitude 27°56′20″S AGD66, east to longitude 139°48′30″E AGD66, north to latitude 27°55′50″S GDA94, west to longitude 139°48′30″E GDA94, north to latitude 27°55′45″S GDA94, west to longitude 139°48′10″E GDA94, north to latitude 27°55′4′15″S GDA94, west to longitude 139°47′25″E GDA94, south to latitude 27°54'35"S GDA94, west to longitude 139°47'20"E GDA94, south to latitude 27°54'40"S GDA94, west to longitude 139°47′00″E GDA94, south to latitude 27°55′55″S GDA94, east to longitude 139°47′15″E GDA94, north to latitude 27°55'40"S GDA94, east to longitude 139°47'50"E GDA94, south to latitude 27°56'10"S GDA94, west to longitude 139°47'45"E GDA94, south to latitude 27°56′30″S GDA94, west to longitude 139°47′30″E GDA94, south to latitude 27°56′50″S GDA94, west to longitude 139°47′00″E GDA94, south to latitude 27°58 00″S GDA94, east to longitude 139°47′10″E GDA94, south to latitude 27°58'25"S GDA94, west to longitude 139°46'00"E GDA94, south to latitude 27°58'50"S GDA94, east to longitude 139°46'15"E GDA94, south to latitude 27°59'40"S AGD66, east to longitude 139°46'40"E AGD66, south to latitude 27°59'50"S AGD66, east to longitude 139°47'30"E AGD66, south to latitude 28°00'00"S AGD66, east to longitude 139°47'40"E AGD66, south to latitude 28°00'20"S AGD66, east to longitude 139°47'50"E AGD66, south to latitude 28°00'30"S AGD66, east to longitude 139°48'40"E GDA94, south to latitude 28°00'35"S GDA94, east to longitude 139°49'05"E GDA94, south to latitude 28°01'05"S GDA94, west to longitude 139°48'50"E GDA94, south to latitude 28°01'30"S GDA94, west to longitude 139°47'50"E GDA94, south to latitude 28°01'55"S GDA94, west to longitude 139°46'35"E GDA94, south to latitude 28°02'20"S GDA94, west to longitude 139°46'20"E GDA94, south to latitude 28°03'05"S GDA94, east to longitude 139°46'45"E GDA94, south to latitude 28°03'20"S GDA94, east to longitude 139°46′55″E GDA94, south to latitude 28°03′30″S GDA94, east to longitude 139°47′05″E GDA94, south to latitude 28°03′50″S GDA94, east to longitude 139°47′15″E GDA94, south to latitude 28°05′00″S AGD66, east to longitude 139°54′10″E AGD66, north to latitude 28°04'20"S AGD66, east to longitude 139°54'20"E AGD66, north to latitude 28°04'00"S AGD66, east to longitude 139°54'30"E AGD66, north to latitude 28°03'50"S AGD66, east to longitude 139°55'00"E Clarke 1858, north to latitude 28°02'00"S Clarke 1858, east to longitude 139°56'00"E Clarke 1858, north to latitude 28°00'00"S Clarke 1858, east to longitude 139°57'00E Clarke 1858, north to latitude 27°59'00"S Clarke 1858, east to longitude 139°58'00"E Clarke 1858, north to latitude 27°57'00"S AGD66, west to longitude 139°51'20"E AGD66, north to latitude 27°52'20"S AGD66, east to longitude 139°52'10"E AGD66, north to latitude 27°51′50″S AGD66, east to longitude 139°52′30″E AGD66, north to latitude 27°50′50″S AGD66, east to longitude 139°53'00"E AGD66, north to latitude 27°50'00"S AGD66, east to longitude 139°53'10"E ADG66, north to latitude 27°49′30″S AGD66, east to longitude 139°54′30″E AGD66, south to latitude 27°50′20″S AGD66, east to longitude 139°55′30″E GDA94, south to latitude 27°50′20″S AGD66, south to latitude 27°55′00″S Clarke 1858, east to longitude 140°01'35"E GDA94, south to latitude 28°03'45"S GDA94, east to longitude 140°04'55"E GDA94, south to latitude 28°06'40"S GDA94, west to longitude 140°04'25"E GDA94, south to latitude 28°07'25"S GDA94, west to longitude 140°04'00"E Clarke 1858, north to latitude 28°07'00"S Clarke 1858, west to longitude 140°02'00"E Clarke 1858, north to latitude 28°06′00″S Clarke 1858, west to longitude 139°54′50″E AGD66, south to latitude 28°06′30″S AGD66, west to longitude 28°06′00″S Clarke 1858, west to longitude 139°54′50″E AGD66, south to latitude 28°08′10″S AGD66, west to longitude 139°54′20″E ADD66, south to latitude 28°08′10″S AGD66, west to longitude 139°54′20″E ADD66, south to latitude 28°08′05″S GDA94, west to longitude 139°53′30″E GDA94, north to latitude 28°07′05″S GDA94, west to longitude 139°43′15″E GDA94, north to latitude 27°58′45″S GDA94, east to longitude 139°44′00″E GDA94, north to latitude 27°52′15″S GDA94, east to longitude 139°47′00″E GDA94, north to latitude 27°50′10″S GDA94, east to longitude 139°48′00″E GDA94, north to latitude 27°50′10″S GDA94, east to longitude 139°47′20″E AGD66, north to latitude 27°47′10″S GDA94, west to longitude 139°47′20″E AGD66, north to latitude 27°47′10″S AGD66, north to latitude 27°47′10″S AGD66, north to latitude 27°47′10″S AGD66, north to latitude 27°46′50″S AGD66, west to longitude to latitude $27^{\circ}47'0\bar{0}''S$ AGD66, west to longitude $139^{\circ}47'10''E$ AGD66, north to latitude $27^{\circ}4\bar{6}'50''S$ AGD66, west to longitude to latitude 27°46′30″E AGD66, west to longitude 139°47′10″E AGD66, north to latitude 27°46′30″S AGD66, west to longitude 139°46′30″S AGD66, north to latitude 27°46′30″S AGD66, west to longitude 139°45′40″E AGD66, south to latitude 27°46′50″S AGD66, west to longitude 139°45′40″E AGD66, south to latitude 27°46′50″S AGD66, west to longitude 139°45′40″E AGD66, south to latitude 27°47′15″S GDA94, west to longitude 139°45′40″S GDA94, north to latitude 27°47′00″S GDA94, north to latitude 27°47′00″S GDA94, east to longitude 139°48′55″E GDA94, north to latitude 27°42′30″S GDA94, east to longitude 139°49′55″E

GDA94, north to latitude 27°41′40″S GDA94, east to longitude 139°51′00″E GDA94, north to latitude 27°40′55″S GDA94, east to longitude 139°52′00″E GDA94, north to latitude 27°40′00″S GDA94, east to longitude 139°52′55″E GDA94, north to latitude 27°39′00″S GDA94, east to longitude 139°55′10″E GDA94, north to latitude 27°38′00″S GDA94, east to longitude 139°56′50″E GDA94, north to latitude 27°37′10″S GDA94, east to longitude 139°58′10″E GDA94, north to latitude 27°36′25″S GDA94, east to longitude 139°59′00″E GDA94 and north to the point of commencement.

Description of Area 2

Commencing at a point being the intersection of latitude 27°47′00″S GDA94 and longitude 139°46′45″E GDA94, thence east to longitude 139°46′50″E GDA94, south to latitude 27°47′05″S GDA94, east to longitude 139°46′55″E GDA94, south to latitude 27°47′13″S GDA94, east to longitude 139°47′00″E GDA94, south to latitude 27°47′15″S GDA94, west to longitude 139°46′35″E GDA94, north to latitude 27°47′10″S GDA94, east to longitude 139°46′40″E GDA94, north to latitude 27°47′05″S GDA94, east to longitude 139°46′45″E GDA94 and north to the point of commencement.

Description of Area 3

Commencing at a point being the intersection of latitude 27°35′55″S GDA94 and longitude 140°06′00″E Clarke 1858, thence east to the southern boundary of the Innamincka Regional Reserve, then south-easterly along the boundary of the said Reserve to longitude 140°08′05″E GDA94, south to latitude 27°39′25″S GDA94, west to longitude 140°06′20″E GDA94, south to latitude 27°42′50″S GDA94, west to longitude 140°01′00″E GDA94, south to latitude 27°42′50″S GDA94, west to longitude 140°01′00″E Clarke 1858, north to latitude 27°43′15″S AGD66, east to longitude 140°03′00″E Clarke 1858, north to latitude 27°43′00″S Clarke 1858, east to longitude 140°03′10″S GDA94, west to longitude 140°03′15″E GDA94, south to latitude 27°42′30″S GDA94, west to longitude 140°03′15″E GDA94, south to latitude 27°42′30″S GDA94, west to longitude 140°01′55″E GDA94, north to latitude 27°41′00″S GDA94, east to longitude 140°02′40″E GDA94, north to latitude 27°40′00″S Clarke 1858, east to longitude 140°04′45″E AGD66, north to latitude 27°39′50″S AGD66, west to longitude 140°04′00″E AGD66, north to latitude 27°39′05″S AGD66, east to longitude 140°04′08″E AGD66, north to latitude 27°38′50″S AGD66, east to longitude 140°04′00″E Clarke 1858, north to latitude 27°38′35″S AGD66, east to longitude 140°05′00″E Clarke 1858, north to latitude 27°38′00″S Clarke 1858, east to longitude 140°06′00″E Clarke 1858 and north to the point of commencement.

Description of Area 4

Commencing at a point being the intersection of latitude 27°42′00″S GDA94 and longitude 139°57′00″E GDA94, thence east to longitude 139°58′30″E AGD66, south to latitude 27°43′20″S AGD66, east to longitude 139°58′30″E AGD66, south to latitude 27°43′30″S AGD66, east to longitude 139°59′20″E AGD66, south to latitude 27°43′50″S AGD66, east to longitude 139°59′40″E AGD66, south to latitude 27°44′25″S GDA94, west to longitude 139°58′30″E GDA94, south to latitude 27°45′05″S GDA94, west to longitude 139°57′30″E GDA94, south to latitude 27°46′00″S AGD66, west to longitude 139°56′30″E AGD66, south to latitude 27°46′10″S GDA94, west to longitude 139°55′30″E AGD66, north to latitude 27°46′10″S AGD66, west to longitude 139°55′30″E AGD66, south to latitude 27°46′20″S AGD66, west to longitude 139°53′50″E AGD66, north to latitude 27°45′10″S Clarke 1858, east to longitude 139°54′10″E AGD66, north to latitude 27°44′30″S AGD66, east to longitude 139°55′20″E AGD66, north to latitude 27°44′30″S AGD66, east to longitude 139°55′20″E AGD66, north to latitude 27°44′20″S AGD66, east to longitude 139°55′50″E AGD66, south to latitude 27°44′20″S AGD66, east to longitude 139°55′50″E AGD66, south to latitude 27°44′20″S AGD66, east to longitude 139°55′50″E AGD66, north to latitude 27°44′20″S AGD66, east to longitude 139°55′50″E AGD66, east to longitude 139°56′10″E AGD66, north to latitude 27°44′20″S AGD66, east to longitude 139°56′10″E AGD66, north to latitude 27°44′20″S AGD66, east to longitude 139°56′10″E AGD66, north to latitude 27°44′20″S AGD66, east to longitude 139°56′10″E AGD66, north to latitude 27°44′20″S AGD66, east to longitude 139°56′10″E AGD66, north to latitude 27°44′20″S AGD66, east to longitude 139°56′10″E AGD66, north to latitude 27°44′20″S AGD66, east to longitude 139°56′10″E AGD66, north to latitude 27°44′20″S AGD66, east to longitude 139°56′10″E AGD66, north to latitude 27°44′20″S AGD66, east to longitude 139°56′10″E AGD66, east to longitude 139°57′20″S AGD66, east to longitude 139°57′20″S AGD66, east to longitude 139°57′2

Description of Area 5

Commencing at a point being the intersection of latitude 27°46′15″S GDA94 and longitude 139°55′05″E GDA94, thence east to longitude 139°55′30″E GDA94, south to latitude 27°47′10″S GDA94, west to longitude 139°55′25″E GDA94, north to latitude 27°47′10″S GDA94, west to longitude 139°55′20″E GDA94, south to latitude 27°47′15″S GDA94, west to longitude 139°55′00″E GDA94, north to latitude 27°47′15″S GDA94, west to longitude 139°55′00″E GDA94, south to latitude 27°47′25″S GDA94, south to latitude 27°47′25″S GDA94, west to longitude 139°54′45″E GDA94, south to latitude 27°47′25″S GDA94, west to longitude 139°54′25″E GDA94, south to latitude 27°47′25″S GDA94, west to longitude 139°53′55″E GDA94, north to latitude 27°47′25″S GDA94, west to longitude 139°53′55″E GDA94, north to latitude 27°47′25″S GDA94, north to latitude 27°47′15″S GDA94, west to longitude 139°53′35″E GDA94, north to latitude 27°47′05″S GDA94, east to longitude 139°53′50″E GDA94, north to latitude 27°47′00″S GDA94, east to longitude 139°53′50″E GDA94, north to latitude 27°47′05″S GDA94, east to longitude 139°54′15″E GDA94, south to latitude 27°47′05″S GDA94, east to longitude 139°54′25″E GDA94, south to latitude 27°47′05″S GDA94, east to longitude 139°54′40″E GDA94, north to latitude 27°47′05″S GDA94, east to longitude 139°54′40″E GDA94, north to latitude 27°47′05″S GDA94, east to longitude 139°54′40″E GDA94, north to latitude 27°47′05″S GDA94, east to longitude 139°55′05″E GDA94, east to longitude 139°55′05″E GDA94, north to latitude 27°46′35″S GDA94, east to longitude 139°55′00″E GDA94, north to latitude 27°46′25″S GDA94, east to longitude 139°55′00″E GDA94, north to latitude 27°46′35″S GDA94, east to longitude 139°55′00″E GDA94, north to latitude 27°46′25″S GDA94, east to longitude 139°55′00″E GDA94, north to latitude 27°46′25″S GDA94, east to longitude 139°55′00″E GDA94, north to latitude 27°46′25″S GDA94, east to longitude 139°55′00″E GDA94, north to latitude 27°46′25″S GDA94, east to longitude 139°55′00″E

Description of Area 6

Commencing at a point being the intersection of latitude 27°47′45″S GDA94 and longitude 139°55′20″E GDA94, thence east to longitude 139°55′30″E GDA94, south to latitude 27°48′00″S GDA94, west to longitude 139°55′20″E GDA94 and north to the point of commencement.

Description of Area 7

Commencing at a point being the intersection of latitude 27°47′40″S AGD66 and longitude 139°53′30″E AGD66, thence east to longitude 139°54′00″E AGD66, south to latitude 27°47′45″S AGD66, east to longitude 139°54′05″E AGD66, south to latitude 27°47′50″S AGD66, east to longitude 139°54′10″E AGD66, south to latitude 27°48′00″S AGD66, east to longitude 139°54′15″E AGD66, south to latitude 27°48′05″S AGD66, east to longitude 139°54′20″E AGD66, south to latitude 27°48′50″S AGD66, west to longitude 139°53′30″E AGD66, north to latitude 27°48′40″S AGD66, west to longitude 139°53′30″E AGD66, north to latitude 27°48′20″S AGD66, west to longitude 139°53′20″E AGD66, north to latitude 27°48′25″S AGD66, west to longitude 139°53′10″E AGD66, north to latitude 27°48′20″S AGD66, east to longitude 139°53′30″E AGD66, east to longitude 139°53′30″E AGD66 and north to the point of commencement.

Description of Area 8

Commencing at a point being the intersection of latitude $28^{\circ}07'30''S$ AGD66 and longitude $140^{\circ}01'10''E$ AGD66, thence east to longitude $140^{\circ}02'30''E$ AGD66, south to latitude $28^{\circ}08'25''S$ GDA94, west to longitude $140^{\circ}02'20''E$ GDA94, south to latitude $28^{\circ}09'00''S$ AGD66, west to longitude $140^{\circ}01'10''E$ AGD66, north to latitude $28^{\circ}08'50''S$ AGD66, west to longitude $140^{\circ}01'10''E$ AGD66, north to latitude $28^{\circ}08'30''S$ AGD66, west to longitude $140^{\circ}01'50''E$ AGD66, north to latitude $28^{\circ}07'50''S$ AGD66, east to longitude $140^{\circ}01'10''E$ AGD66 and north to the point of commencement.

Description of Area 9

Commencing at a point being the intersection of latitude 28°08′20″S AGD66 and longitude 139°58′45″E AGD66, thence east to longitude 139°59′50″E AGD66, south to latitude 28°10′05″S GDA94, west to longitude 139°57′10″E AGD66, north to latitude 28°08′40″S GDA94, east to longitude 139°58′00″E GDA94, north to latitude 28°08′25″S GDA94, east to longitude 139°58′45″E AGD66 and north to the point of commencement.

Area: 897 km² approximately.

Dated 1 March 2013.

B. A. GOLDSTEIN,

Executive Director,

Energy Resources Division,

Department for Manufacturing, Innovation, Trade, Resources and Energy Delegate of the Minister for Mineral Resources and Energy

PETROLEUM AND GEOTHERMAL ENERGY ACT 2000

Surrender of Petroleum Exploration Licence—PEL 132

NOTICE is hereby given that I have accepted surrender of the abovementioned Petroleum Exploration Licence under the provisions of the Petroleum and Geothermal Energy Act 2000, pursuant to delegated powers dated 21 March 2012.

No. of Licence	Licensee	Locality	Date of Surrender	Reference
PEL 132	President Petroleum Pty Ltd	Arrowie Basin, South Australia	20 February 2013	F2012/804

Description of Area—PEL 132

All that part of the State of South Australia, bounded as follows:

Commencing at a point being the intersection of latitude 30°00′00″S GDA94 and longitude 139°30′00″E GDA94, thence east to longitude 140°00′00″E GDA94, south to latitude 31°25′00″S GDA94, west to longitude 139°25′00″E GDA94, south to latitude 31°30′00″S GDA94, east to longitude 139°15′00″E GDA94, north to latitude 30°45′00″S GDA94, east to longitude 139°20′00″E GDA94, north to a southern boundary of the Gammon Ranges National Park, thence generally south-easterly, north-easterly and north-westerly along the boundary of the said National Park to longitude 139°20′00″E GDA94, north to latitude 30°30′00″S GDA94, east to longitude 139°25′00″E GDA94, north to latitude 30°30′00″S GDA94, east to longitude 139°30′00″E GDA94 and north to the point of commencement.

Area: 9 718 km² approximately.

Dated 26 February 2013.

B. A. GOLDSTEIN,

Executive Director,

Energy Resources Division,

Department for Manufacturing, Innovation, Trade, Resources and Energy

Delegate of the Minister for Mineral Resources and Energy

PETROLEUM AND GEOTHERMAL ENERGY ACT 2000

Application for the Renewal of Associated Activities Licences— AALs 156, 165, 167 and 174

PURSUANT to Section 65 (6) of the Petroleum and Geothermal Energy Act 2000 (the Act) and Delegation dated 21 March 2012, notice is hereby given that an application for the renewal of Associated Activities Licences AALs 156, 165, 167 and 174 within the areas described below has been received from:

Victoria Oil Exploration (1977) Pty Ltd Permian Oil Pty Ltd Springfield Oil and Gas Pty Ltd Impress (Cooper Basin) Pty Ltd

The renewal application will be determined on or after 11 April 2013.

Description of Application Areas

AAL 156

All that part of the State of South Australia, bounded by a line joining points of co-ordinates set out in the following table:

MGA Zone 54

355807.876mE	6950563.576mN
367381.816mE	6950694.637mN
374973.451mE	6882663.216mN
364473.949mE	6882548.366mN

Area: 752 km² approximately.

AAL 165

All that part of the State of South Australia, bounded as follows:

356110mE,	6894930mN
356179mE,	6894687mN
356296mE,	6894707mN
356494mE,	6894715mN
356507mE,	6894823mN
356507mE,	6895002mN
356315mE,	6895039mN
356170mE,	6895061mN
356055mE,	6895028mN

and a corridor 50 metres wide centred on a straight line between co-ordinates:

356138.89mE,	6894813.73mN
368376.00mE,	6894405.00mN
371498.35mE,	6894291.41mN
371888.22mE,	6894519.28mN
372698.75mE,	6894252.92mN
395362.44mE,	6893478.06mN
413439.82mE.	6893339.06mN

All co-ordinates are in MGA Z54, GDA94.

Area: 3 km² approximately.

AAL 167

All that part of the State of South Australia, bounded as follows:

A corridor 100 metres wide centred on a line between coordinates:

356138.89mE,	6894813.73mN
368376.00mE,	6894405.00mN
371498.35mE,	6894291.41mN
371888.22mE,	6894519.28mN
372698.75mE,	6894252.92mN
395362.44mE,	6893478.06mN
413439.82mE.	6893339.06mN

and a corridor 100 metres wide centred on a line between coordinates:

373256mE,	6894050mN
373115mE,	6893539mN
373137mE,	6892826mN
373103mE,	6892665mN
373237mE,	6891757mN
373178mE,	6890772mN
373363mE,	6890132mN
373615mE,	6889328mN
373713mE,	6888563mN
373815mE,	6888212mN

and a corridor 100 metres wide centred on a line between coordinates:

383011mE,	6893772mN
383294mE,	6891473mN
383328mE,	6891368mN
383001mE,	6891239mN
383090mE,	6890174mN

and a corridor 100 metres wide centred on a line between coordinates:

```
375237mE,
                6897423mN
375858mE,
                6894191mN
```

and a corridor 200 metres wide (Moomba entry extension) centred on a line between co-ordinates:

413386mE,	6893343mN
414883mE,	6893332mN
415297mE,	6893605mN
415926mE,	6893611mN
421437mE,	6890413mN
421988mE,	6890405mN
421987mE,	6890297mN

and laydown areas bounded by co-ordinates:

```
366003mE,
                 6894491mN
366079mE,
                 6894238mN
365954mE,
                 6894221mN
365920mE,
                 6894483mN
366125mE,
                 6894502mN
366171mE,
                 6894254mN
373279mE,
                 6894244mN
373167mE,
                 6894243mN
                 6894063mN
373155mE,
373256mE,
                 6894050mN
383004mE,
                 6893918mN
382894mE,
                 6893910mN
382906mE,
                 6893782mN
383011mE,
                 6893772mN
383090mE,
                 6890174mN
382988mE,
                 6890172mN
383008mE,
                 6889960mN
383132mE,
                 6889964mN
394192mE,
                 6893521mN
394198mE,
                 6893332mN
394104mE.
                 6893334mN
394096mE,
                 6893518mN
6
397493mE.
                 6893467mN
```

397585mE,	6893463mN
397576mE,	6893338mN
397415mE,	6893331mN
397412mE,	6893470mN
7	
399731mE,	6893449mN
399849mF	6893451mN

7 399731mE, 399849mE, 399866mE, 399767mE,	6893449mN 6893451mN 6893606mN 6893617mN
8 401853mE, 401804mE, 401707mE, 401718mE,	6893445mN 6893577mN 6893571mN 6893437mN
9 413321mE, 413307mE, 413441mE, 413441mE,	6893352mN 6893519mN 6893523mN 6893344mN

and dune crest area bounded by co-ordinates:

405244mE,	6893505mN
405444mE,	6893505mN
405444mE,	6893305mN
405244mE,	6893305mN

and Lycium facility area box	inded by co-ordinates:	360131.39mE	6940678.98mN
356179mE,	6894687mN	360074.60mE	6940876.01mN
356179mE, 356179mE,	6894537mN	360041.41mE	6941165mN
356607mE,	6894537mN	360027.11mE 360004.80mE	6941436.98mN 6941536mN
356607mE, 356507mE,	6895002mN 6895002mN	359986.02mE	6941849.01mN
356507mE,	6894823mN	359184.46mE	6948550.98mN
356494mE,	6894715mN	359964.70mE 359969.49mE	6943108.99mN 6943251.99mN
356296mE,	6894707mN	359348.29mE	6946925.99mN
All co-ordinates in GDA94, Zo		359347.20mE	6947178.01mN
Area: 11.09 km ² approximately	y	359279.30mE 359272.50mE	6947845.98mN 6948196.02mN
AAI	L 174	358399mE	6951224mN
All that part of the State of Sou	uth Australia, bounded as follows:	362821mE 362918.14mE	6916853.10mN 6917134.18mN
a corridor 100 metres wide	e centred on a line between co-	362923.30mE	6917174.89mN
ordinates:		362908.46mE	6917358.98mN
361356.20mE	6933378.99mN	362899.18mE 362765.71mE	6917393.70mN 6917678.75mN
361307.61mE 361001.72mE	6934178mN 6930631.26mN	362756.27mE	6917721.27mN
361006.72mE	6930687.25mN	356305.98mE	6896476.97mN
361017.20mE	6930714.04mN	356198.02mE 361449.17mE	6897176.05mN 6908684.60mN
361047.96mE 361077.95mE	6930755.70mN 6930779.61mN	361467.27mE	6908708.13mN
361105.93mE	6930814.85mN	361692.05mE	6909113.44mN
361219.03mE	6931052.69mN	361702.49mE 361725.99mE	6909141.46mN 6909253.77mN
361225.37mE 361313.80mE	6931069.90mN 6931401.96mN	361728.08mE	6909273.03mN
361323.04mE	6931424.88mN	361726.43mE	6909292.34mN
361618.41mE 359991.01mE	6931955.57mN	361572.01mE 361470mE	6910131.97mN 6911095.99mN
361629.79mE	6942652.98mN 6931988.45mN	361173.59mE	6912206.91mN
358982.61mE	6950233.01mN	361170.04mE	6912233.58mN
358928.70mE 358917.58mE	6950789.99mN 6950838.99mN	361172.95mE 361176.81mE	6913097.15mN 6913124.31mN
358836.79mE	6950963.99mN	361393.99mE	6913883.95mN
358742.72mE	6951034.99mN	361397.80mE 361392.23mE	6913912.61mN 6914389.54mN
358350.02mE 361638.83mE	6951201.98mN 6932045.18mN	361398.40mE	6914425.28mN
361637.26mE	6932084.50mN	361464.98mE	6914606.08mN
361411.70mE	6933015mN	361475.42mE 357744mE	6914626.71mN 6903859.02mN
359943.69mE 359972.99mE	6943769.02mN 6944541.01mN	357897.49mE	6904007.91mN
359993.89mE	6944867mN	357918.82mE	6904038.10mN
359998.01mE	6944974.99mN	358001.85mE 358347.73mE	6904219.66mN 6904931.12mN
359972.98mE 359861.41mE	6945211mN 6945580.01mN	358360.73mE	6904951.32mN
359708.01mE	6945928.01mN	358409.86mE	6905010.45mN
359602.59mE 359579.72mE	6946250mN 6946293.99mN	358735.12mE 360943.99mE	6905359.45mN 6908198mN
359507.43mE	6946390mN	362121.54mE	6915599.41mN
359465.10mE	6946469.99mN	362138.81mE 362185.60mE	6915649.32mN 6916355.60mN
359387.49mE 361313.61mE	6946695.99mN 6934235mN	362206.33mE	6916493.36mN
361341.21mE	6934330.99mN	362241.26mE	6916555.37mN
361347.32mE	6934388.99mN	362413.86mE 362454.97mE	6916698.93mN 6916719.39mN
361322mE 361337.21mE	6934773.01mN 6934965.02mN	362749.34mE	6916788.43mN
361328.59mE	6935209.01mN	362759mE	6919851.74mN
361309.50mE 361228.91mE	6935391.99mN	362755.57mE 361095.25mE	6919877.81mN 6927244.87mN
361228.91IIE 361035.39mE	6935740.99mN 6936271.99mN	361109.66mE	6927300.82mN
361010.40mE	6936315.99mN	361144.24mE 361160.29mE	6927357.84mN
360895.67mE 360852.78mE	6936452mN 6936542mN	361443.52mE	6927377.93mN 6927637.91mN
360832.78IIIE 360829mE	6936670.98mN	361467.53mE	6927671.12mN
360794.28mE	6936936mN	361511.85mE 361519.18mE	6927770.69mN 6927827.48mN
360562.58mE 360553.69mE	6937679.98mN 6937730mN	362616.36mE	6920443.30mN
360551.49mE	6937946mN	362601.76mE	6920551.37mN
360478.10mE	6938292.01mN	362597.48mE 362530.97mE	6920569.68mN 6920764.26mN
360470.20mE 360461.78mE	6938593.01mN 6938652.99mN	362515.65mE	6920850.03mN
360445.71mE	6938700.99mN	362514.90mE	6920880.08mN
360413mE	6938763.01mN	362530.57mE 362528.07mE	6921003.77mN 6921041.76mN
360361.10mE 360336.19mE	6938829.98mN 6938872.99mN	362515.62mE	6921089.02mN
360204.38mE	6939241.02mN	362506.96mE	6921110.93mN
360159.30mE 360147.81mE	6939495.98mN	362425.99mE 362349.36mE	6921261.41mN 6921433.29mN
360147.81mE 360147.80mE	6939804.98mN 6940523.01mN	362340.70mE	6921472.47mN

362339.25mE	6921564.47mN	Lavdown ar	rea 3 access track
362343.50mE	6921594.89mN		
362423.50mE	6921860.25mN	360453.56mE	6905380.27mN
362505.82mE	6922088.84mN	360491.48mE	6905166.13mN
362499.61mE	6922170.37mN	360527.74mE	6904951.66mN
362189.87mE	6922741.06mN	360555.85mE	6904790.37mN
362182.06mE	6922759.71mN	360418.59mE	6905579.33mN
		360383.05mE	6905785.36mN
361991.98mE	6923385.99mN	360349.17mE	6905984.22mN
361444.01mE	6925020.01mN	360311.50mE	6906197.10mN
361324.99mE	6929017.01mN	360298.75mE	6906383.11mN
361141.75mE	6926170.54mN	360289.18mE	6906584.15mN
361138.53mE	6926191.85mN		
356374.01mE	6895019mN	Acce	ess track G
361208.90mE	6929549.75mN	358330.67mE	6903652.16mN
361206.77mE	6929576.58mN		
361210.24mE	6929639.50mN	358201.89mE	6903661.56mN
361208.13mE	6929666.21mN	358103.47mE	6903645.10mN
355773.57mE	6899689.79mN	357999.23mE	6903632.50mN
355772.52mE	6899732.30mN	357835.22mE	6903606.56mN
355836.99mE		357779.50mE	6903595.79mN
	6900279.86mN	357700.90mE	6903583.92mN
355846.64mE	6900312.45mN	357549.87mE	6903560.18mN
356008.34mE	6900639.57mN	357440.76mE	6903551.81mN
356019.58mE	6900657.26mN		
356121.89mE	6900786.53mN	Acce	ss track H
356142.96mE	6900806.35mN	356654.05mE	6900366mN
356453.34mE	6901023.64mN	356593.07mE	6900241.90mN
356481.98mE	6901054.51mN	330393.07IIIE	0900241.90IIIN
356520.96mE	6901120.13mN	a corridor 100 metres w	ide centred on a line between co-
356533.89mE	6901156.37mN	ordinates:	
356763.38mE	6902684.95mN		
356769.09mE	6902706.50mN	Acce	ess track I
356852.55mE	6902919.98mN	355515mE	6898296mN
		355638mE	6898246mN
356867.36mE	6902945.76mN	355680mE	6898274mN
357399.71mE	6903616.33mN	355707mE	6898324mN
357421.30mE	6903636.47mN		
and a corridor 25 metre	es wide centred on a line between co-	355804mE	6898534mN
ordinates:	es wide centred on a fine between co-	355850mE	6898628mN
ordinates.		355890mE	6898654mN
Laydown	area 8 access track	355924mE	6898757mN
359907.24mE		356045mE	6899059mN
	6939639.55mN	356149mE	6899279mN
359983.79mE	6939642.90mN	356167mE	6899327mN
360074.14mE	6939648.14mN	356196mE	6899384mN
360153.48mE	6939653.32mN	356620mE	6900308mN
10	cess track A	356671mE	6900415mN
Ac	cess track A	356686mE	6900466mN
359325.62mE	6946949.61mN	356692mE	6900539mN
359348.18mE	6946955.61mN	356722mE	6900892mN
4 -		356733mE	6901003mN
AC	cess track B	356753mE 356751mE	6901220mN
359446.24mE	6945788.70mN		
359609.57mE	6945915.36mN	356748mE	6901426mN
359691.25mE	6945979.06mN	360559mE	6904774mN
		356744mE	6901736mN
Ac	cess track C	356737mE	6901930mN
359724.43mE	6943990.89mN	356751mE	6901989mN
359724.45mE	6943990.25mN	356910mE	6902329mN
359910.84mE	6943989.40mN	357031mE	6902573mN
		357125mE	6902750mN
359951.90mE	6943985.56mN	357311mE	6903042mN
Ac	cess track D	357361mE	6903169mN
		357363mE	6903405mN
360627.68mE	6936492.46mN	357427mE	6903531mN
360750.18mE	6936527.02mN	357675mE	6903691mN
360802.90mE	6936540.82mN	357842mE	6903689mN
360851.05mE	6936551.50mN	358740mE	6903626mN
10	cess track E	358974mE	6903652mN
Ac			
362024.22mE	6907359.19mN	359134mE	6903758mN
361996.39mE	6907563.73mN	360536mE	6904725mN
361964.52mE	6907783.67mN	360321mE	6906162mN
361909.25mE	6907975.83mN	360310.16mE	6906287.21mN
361856.10mE	6908176.18mN	360377.28mE	6906437.58mN
361815.94mE	6908368.42mN	360504.17mE	6906695.01mN
361775.04mE	6908554.23mN	362024.58mE	6907357.47mN
361773.04IIIE 361731.64mE	6908334.23HIN 6908760.22mN	361934mE	6907361mN
361731.04IIIE 361716.36mE	6908760.22HIN 6908878.02mN	361751mE	6907316mN
		361269mE	6907143mN
361675.81mE	6909081.22mN	360714mE	6906824mN
Ac	cess track F	360517mE	6906722mN
360234.06mE	6907168.26mN	and areas for laydown and	barrow pits between co-ordinates:
360319.32mE	6907018.19mN	ž	-
360218.43mE	6907256.05mN		

Laydown area 8

359980.88mE	6939663.91mN
359965.86mE	6939589.69mN
359902.89mE	6939675.32mN
359920mE	6939538mN

Laydown area 7

361747.28mE	6927668.96mN
361832.47mE	6927738.63mN
361716.22mE	6927915.82mN
361619.51mE	6927911.38mN

Laydown area 6

362485.51mE	6921938.11mN
362657.02mE	6921849.49mN
362677.04mE	6921959.13mN
362514 04mF	6922062 28mN

Laydown area 5

361385.30mE	6911473.94mN
361449.82mE	6911481.07mN
361425.54mE	6911600.49mN
361355 60mF	6911591 72mN

Laydown area 4

360168.92mE	6907539.83mN
360060.16mE	6907542.81mN
360121.06mE	6907335.87mN
360223.97mE	6907359.18mN

Laydown area 3

360234.51mE	6906732.49mN
360244.33mE	6906573.88mN
360354.47mE	6906570.69mN
360339.29mE	6906726.64mN

Barrow Pit

357905.25mE	6903686.89mN
357901.61mE	6903780.83mN
358042.03mE	6903776.76mN
358045.34mE	6903681.09mN

Laydown area 2

6902167.96mN
6902139.02mN
6901976.99mN
6902007mN

Laydown area 1

355913.02mE	6898678.97mN
355817mE	6898533.99mN
355954.99mE	6898477.97mN
355812.03mE	6898411.02mN

All co-ordinates in GDA94, Zone 54

Area: 7.54 km² approximately.

Dated 5 March 2013.

J. S. ZABROWARNY,

Acting Executive Director, Energy Resources Division Department for Manufacturing, Innovation, Trade, Resources and Energy Delegate of the Minister for Mineral Resources and Energy

PETROLEUM AND GEOTHERMAL ENERGY ACT 2000

Suspension of Licence Condition Extension of Licence Term Petroleum Exploration Licence—PEL 105

PURSUANT to Section 76A of the Petroleum and Geothermal Energy Act 2000, notice is hereby given that Condition 1 of Petroleum Exploration Licence PEL 105 has been suspended for the period from and including 9 July 2013 until 8 January 2014, under the provisions of the Petroleum and Geothermal Energy Act 2000, pursuant to delegated powers dated 21 March 2012.

The term of PEL 105 has been extended by a period corresponding to the period of suspension, such that the licence will now expire on 8 January 2014.

Dated 1 March 2013.

B. A. GOLDSTEIN,

Executive Director,
Energy Resources Division
Department for Manufacturing, Innovation,
Trade, Resources and Energy
Delegate of the Minister for Mineral
Resources and Energy

PETROLEUM AND GEOTHERMAL ENERGY ACT 2000

Application for the Grant of Associated Activities Licence— AAL 194

PURSUANT to Section 65 (6) of the Petroleum and Geothermal Energy Act 2000 (the Act) and Delegation dated 21 March 2012, notice is hereby given that an application for the grant of an Associated Activities Licence within the area described below has been received from:

Holloman Petroleum Pty Ltd Australian-Canadian Oil Royalties Ltd Ely Sakhai

The application will be determined on or after 4 April 2013.

Description of Application Area

All that part of the State of South Australia, bounded as follows:

Commencing at a point being the intersection of latitude 28°03′53″S GDA94 and longitude 139°10′00″E GDA94, thence east to longitude 139°10′56″E GDA94, south to latitude 28°05′55″S GDA94, west to longitude 139°10′00″E AGD66, north to latitude 28°05′00″S AGD66, west to longitude 139°10′00″E GDA94 and north to the point of commencement.

Area: 5.5 km² approximately.

Dated 1 March 2013.

B. A. GOLDSTEIN,

Executive Director, Energy Resources Division Department for Manufacturing, Innovation, Trade, Resources and Energy Delegate of the Minister for Mineral Resources and Energy

PUBLIC CORPORATIONS ACT 1993 AND

SOUTH AUSTRALIAN WATER CORPORATION ACT 1994

SOUTH AUSTRALIAN WATER CORPORATION

Directions

BACKGROUND:

- 1. Pursuant to Section 6 of the Public Corporations Act 1993 and Sections 6 and 7 (2) (f) of the South Australian Water Corporation Act 1994, the South Australian Water Corporation (SA Water) is subject to control and direction by its Minister, and has the functions conferred on it by its Minister.
- 2. The South Australian Water Corporation Act 1994 is committed to the Minister for Water and the River Murray (the Minister) by way of *Gazettal* notice dated 21 October 2011 (page 4289)
- 3. The Water Industry Act 2012 provides for the regulation of prices for water and sewerage retail services by declaring the water industry to constitute a regulated industry for the purposes of the Essential Services Commission Act 2002 and providing for the Essential Services Commission of South Australia (the Commission) to make a determination under the Essential Services Commission Act 2002 regulating prices, conditions relating to prices, and price-fixing factors for such retail services.
- 4. In making such a determination, the Commission must comply with the requirements of any pricing order issued by the Treasurer under Section 35 of the Water Industry Act 2012.

- 5. The Treasurer has, on 24 September 2012, issued such a pricing order (the Initial Pricing Order) which applies to, amongst other things, a determination in respect of drinking water and sewerage retail services provided by SA Water for the three year period commencing 1 July 2013 (the initial regulatory period).
- 6. As part of the Initial Pricing Order, the Treasurer has required that any determination of the Commission in respect of such services allow SA Water to recover:
 - (a) the efficient cost of assets to be acquired over the course of the initial regulatory period which are required to support activities that SA Water is required to provide in accordance with a direction under Section 6 of the Public Corporations Act 1993;
 - (b) the costs of externalities (including water planning and management) as are attributable to and payable by SA Water in accordance with the law, including a direction under Section 6 of the Public Corporations Act 1993;
 - (c) such costs (less any relevant contributions to such costs that it receives) that are attributable to activities that SA Water is required to provide in accordance with a direction under Section 6 of the Public Corporations Act 1993, and are either:
 - specified in the relevant direction, or if not so specified; and
 - (ii) determined by the Commission to be efficient.
- 7. The Minister considers it appropriate, in the interests of transparency, to direct SA Water to:
 - (a) provide certain services, in addition to the services it is required to provide pursuant to Section 7 of the South Australian Water Corporation Act 1994, and the Charter for SA Water;
 - (b) purchase renewable energy or renewable energy certificates for the purpose of operating the Adelaide Desalination Plant;
 - (c) maintain State-wide pricing in respect of the drinking water and sewerage retail services it provides to customers; and
 - (d) continue to contribute to water planning and management charges,

the costs of which may be recovered by SA Water in accordance with the terms of the Initial Pricing Order.

DIRECTION:

I, IAN HUNTER, Minister for Water and the River Murray, direct SA Water to purchase or provide the following services, facilities and contributions until further notice, subject to and in accordance with the following provisions:

A. Emergency Management Services

Emergency engineering functional services as required for compliance with the State Emergency Management Plan prepared by the State Emergency Management Committee under the Emergency Management Act 2004, up to the following cost in each financial year of the initial regulatory period:

2013-2014	2014-2015	2015-2016
\$517 000	\$531 000	\$545 000

The South Australian Government will make the following contributions to SA Water in relation to such costs in each financial year of the initial regulatory period:

2013-2014	2014-2015	2015-2016
\$517,000	\$531,000	\$545,000

B. Government Radio Network Services

Services required for SA Water's ongoing connection to and participation in the South Australian Government Radio Network, up to the following cost in each financial year of the initial regulatory period:

2013-2014	2014-2015	2015-2016
\$520 000	\$533 000	\$546 000

The South Australian Government will make the following contributions to SA Water in relation to such costs in each financial year of the initial regulatory period:

2013-2014	2014-2015	2015-2016
\$520 000	\$533 000	\$546 000

C. Save the River Murray Levy Administration Services

Administration of the Save the River Murray Levy in accordance with Section 93 of the Water Industry Act 2012, up to the following cost in each financial year of the initial regulatory period:

2013-2014	2014-2015	2015-2016	
\$60,000	\$60,000	\$60,000	

The South Australian Government will make the following contributions to SA Water in relation to such costs in each financial year of the initial regulatory period:

2013-2014	2014-2015	2015-2016
\$60 000	\$60 000	\$60 000

D. Fluoridation Services

Services required for:

- (i) the continuation of the fluoride dosing program in metropolitan Adelaide and the existing country fluoride dosing installations; and
- (ii) the construction and operation of any new fluoride dosing installations,

as recommended or agreed by or on behalf of the Chief Executive, Department for Health and Ageing, from time to time.

E. Purchase of renewable energy for the Adelaide Desalination

SA Water must purchase energy derived from renewable resources, and/or applicable renewable energy certificates (RECs), for the purposes of the operation and maintenance of the Adelaide Desalination Plant and associated infrastructure sufficient to maintain South Australia's commitment at Clause 17 of the Implementation Plan for Augmentation of the Desalination Plant (100 gigalitres per annum), National Partnership Agreement on Water for the Future.

F. State-wide Pricing Facility

SA Water must set tariffs for the provision of the drinking water and sewerage retail services it provides on the basis of State-wide pricing i.e. the tariffs or tariff components for such services must be the same, or result in a similar outcome, for all customers in an equivalent class irrespective of the customer's location.

The South Australian Government will make the following contributions to SA Water in each financial year of the initial regulatory period in order to support the lowest levels of State-wide tariffs possible:

- (i) in relation to SA Water's drinking water retail services:
- (ii) in relation to SA Water's sewerage retail services:
- G. Water Planning and Management Charges Contribution

SA Water must make the following contributions to the 2013-2014 2014-2015 2015-2016 \$67 416 173 \$67 416 173

Department for the Environment, Water and Natural Resources in each financial year of the initial regulatory period in order to support water planning and management

2013-2014	2014-2015	2015-2016
\$40 162 827	\$40 162 827	\$40 162 827
activities:		

Dated 25 February 2013.

IAN HUNTER, Minister for Water and the River Murray

PUBLIC FINANCE AND AUDIT ACT 1987

THE guarantee set out below has been given by the Treasurer pursuant to Section 19 of the Public Finance and Audit Act 1987, in respect of the Adelaide Convention Centre Corporation.

Made by Treasurer of the State of South Australia (acting as a body corporate under the Administrative Arrangements Act (SA) 1994) of State Administration Centre, 200 Victoria Square, Adelaide, S.A. 5000 (Treasurer).

In favour of each Beneficiary.

Background

- (a) The Adelaide Convention Centre Corporation is a body corporate established as a subsidiary of the Minister under the ACC Regulation (Corporation).
- (b) The Corporation is a semi-government authority under the PF&A Act.
- (c) The Treasurer has determined, on the terms and conditions of this deed, to provide a guarantee under Section 19 of the PF&A Act in respect of the Obligations of the Corporation to each Beneficiary.

This deed poll witnesses as follows:

1. Definitions and Interpretation

1.1 Definitions

The following definitions apply unless the context requires otherwise:

'ACC Regulation' means the Public Corporations (Adelaide Convention Centre Corporation) Regulations (SA) 2000.

'Beneficiary' means any person to whom an Obligation is from time to time owed by the Corporation.

'Guarantee' means the guarantee of the Treasurer provided under the terms and conditions of this deed.

'Minister' means the Minister for Tourism of the Crown in right of the State of South Australia.

'Obligation' means any obligation or liability incurred or assumed by the Corporation to a Beneficiary including any which:

- (a) is unliquidated;
- (b) is present, prospective or contingent or otherwise;
- (c) is in existence at, or comes into existence after, the date of this deed;
- (d) relates to the payment of money or the performance or omission of any act or thing;
- (e) is based in damages only or consequent on the occurrence of a default.

'PF&A Act' means the Public Finance and Audit Act (SA) 1987.

1.2 Interpretation

Headings are for convenience only and do not affect interpretation. The following rules apply unless the context requires otherwise:

- (a) The singular includes the plural and conversely.
- (b) A gender includes all genders.
- (c) Where a word or phrase is defined, its other grammatical forms have a corresponding meaning.
- (d) A reference to a person, corporation, trust, partnership, unincorporated body or other entity includes any of them.
- (e) A reference to a clause is a reference to a clause of this deed.

- (f) A reference to a deed, agreement or document (including, without limitation, any reference to this deed) is to the deed, agreement or document as amended, varied, supplemented or novated, except to the extent prohibited by this deed or that other deed, agreement or document.
- (g) A reference to a party in a deed, agreement or document includes the party's successors and permitted substitutes or assigns.
- (h) A reference to any Act or statutory instrument or a particular provision of an Act or statutory instrument is taken to include;
 - (i) all regulations, orders or instruments issued under the Act, statutory instrument or provision;
 - (ii) any modification, consolidation, amendment, re-enactment, replacement or codification of the Act, statutory instrument or provision; and
 - (iii) any substituted Act or statutory instrument or substituted provision.
- (i) A reference to writing includes a facsimile transmission and any means of reproducing words in a tangible and permanently visible form.
- (j) A reference to conduct includes an omission, statement or undertaking, whether or not in writing.
- (k) Mentioning anything after include, includes or including does not limit what else might be included.

1.3 Deed Poll

- (a) This deed is executed as a deed poll. Accordingly each Beneficiary has the benefit of, and is entitled to enforce, this deed even though it is not a party to, or is not in existence at the date of this deed.
- (b) Each Beneficiary may enforce its rights under this deed independently from each other Beneficiary.
- (c) Each Beneficiary, and any person claiming through a Beneficiary or under the name of a Beneficiary, is bound by this deed.

2. Guarantee

The Treasurer unconditionally and irrevocably guarantees to each Beneficiary the due and punctual payment and performance by the Corporation of the Corporation's Obligations to that Beneficiary.

3. Termination

Notwithstanding anything to the contrary in this deed, this Guarantee will terminate automatically in respect of Obligations yet to be incurred or assumed by the Corporation:

- (a) on the Treasurer giving notice of revocation of this Guarantee in the South Australian Government Gazette in accordance with Section 19 (1c) of the PF&A Act; or
- (b) on the Corporation ceasing to be an entity validly constituted and existing under the ACC Regulation as a subsidiary of the Minister unless the Obligations are assumed by a body responsible to a Minister of the Crown in right of the State of South Australia that succeeds to the whole, or substantially the whole, of the assets, liabilities or business of the Corporation.

4. Governing Law and Jurisdiction

- (a) This deed is governed by the laws of South Australia.
- (b) It is a condition of this deed and the provision of the Guarantee by the Treasurer that each Beneficiary:

- irrevocably and unconditionally submits to the non-exclusive jurisdiction of the courts of South Australia and the courts of appeal from them for determining any dispute concerning this deed; and
- (ii) waives any right it has to object to an action being brought in those courts, to claim that the action has been brought in an inconvenient forum, or to claim that those courts do not have jurisdiction.

Executed as a deed poll, 23 February 2013.

The Common Seal of the Treasurer was duly affixed in the presence of:

(C.S.)

JAY WEATHERILL, Treasurer ANASTASIA TAVLARIDIS. Witness

PUBLIC FINANCE AND AUDIT ACT 1987

Regulation 5a—Governor's Appropriation Fund FORM 1

Approval to Appropriate Funds from the Consolidated Account

PURSUANT to Section 12 of the Act, I appropriate from the Consolidated Account to the public purposes of the State an amount of \$368 421 000 for the financial year ending 30 June 2014.

Given under my hand this 7th day of March 2013.

KEVIN SCARCE, Governor

RADIATION PROTECTION AND CONTROL ACT 1982 Section 44

Notice by Delegate of the Minister for Sustainability, Environment and Conservation

PURSUANT to Section 44 of the Radiation Protection and Control Act 1982, I, Graeme Robert Palmer, Manager of the Radiation Protection Branch of the Environment Protection Authority, being a person to whom the powers of the Minister under that section have been delegated under the Act, exempt diagnostic radiographers from the requirements of Regulation 40 of the Radiation Protection and Control (Ionising Radiation) Regulations 2000, subject to the following conditions:

- (1) This exemption only applies to the exposure of a person to ionising radiation for the purposes of plain radiography where the exposure has been directed by Karen Glaetzer while engaged in the capacity of Nurse Practitioner at the Southern Adelaide Palliative Services, Repatriation General Hospital, and
- (2) The direction referred to in Condition 1 must comply with the following requirements:
 - (a) it must be in writing;
 - (b) it must contain details of the examination or treatment being undertaken;
 - (c) it must contain the clinical indications for the examination or treatment;
 - (d) it must contain a statement by Karen Glaetzer making the direction that the person is presenting with the following:
 - · abdominal pathology;
 - (e) it must contain a statement by Karen Glaetzer that she has due authority to give the direction;
 - (f) it must be signed by Karen Glaetzer; and
 - (g) it must be signed by the licensed person who is performing the examination or treatment.

- (3) Karen Glaetzer must, when directed to do so by the Environmental Protection Authority, provide the Environmental Protection Authority with a written report on diagnostic radiography authorised by her during a period specified by the Environmental Protection Authority. The report must contain statistics of diagnostic radiography authorised and details of any radiation safety issues associated with the examinations during the specified period.
- (4) The exemption shall take effect commencing on the date of publication of this Notice in the *Government Gazette*.

Dated 5 March 2013.

G. R. PALMER, Delegate of the Minister for Sustainability, Environment and Conservation

ROAD TRAFFIC ACT 1961

Authorised Officers to Conduct Drug Screening Tests

I, GARY T. BURNS, Commissioner of Police, do hereby certify that on 11 February 2013, the following persons were authorised by the Commissioner of Police to conduct drug screening tests as defined in and for the purposes of the:

Road Traffic Act 1961; Harbors and Navigation Act 1993; and

Rail Safety National Law (South Australia) Act 2012.

PD Number	Officer Name
37875 79622 79551 79624 76087 5238 59987 69683	Ballard, Dallas Ronald Bartle, Colin Stuart Bishop, Aaron Michael Jury, David James Mather, Stacey Nicole Parsons, Rodney Allen Thompson, Craig John Zauch, Kerin Anne

GARY T. BURNS, Commissioner of Police

ROAD TRAFFIC ACT 1961

Authorised Officers to Conduct Oral Fluid Analyses

I, GARY T. BURNS, Commissioner of Police, do hereby certify that on 11 February 2013, the following persons were authorised by the Commissioner of Police to conduct oral fluid analyses as defined in and for the purposes of the:

Road Traffic Act 1961; Harbors and Navigation Act 1993; and Rail Safety National Law (South Australia) Act 2012.

PD Number	Officer Name
37875	Ballard, Dallas Ronald
79551	Bishop, Aaron Michael
41908	Cawthorne, Michael Sturt
74133	Dowling, David Alan
73965	Harrison, Troy Paul
79624	Jury, David James
41092	Kschammer, Damien
72337	Mansell, Scott Victor
76087	Mather, Stacey Nicole
5238	Parsons, Rodney Allen
44217	Paulauskas, Dean Peter
59987	Thompson, Craig John

GARY T. BURNS, Commissioner of Police

GOVERNMENT GAZETTE ADVERTISEMENT RATES

To apply from 1 July 2012

	\$		\$
Agents, Ceasing to Act as	47.00	Firms:	
Associations: Incorporation	23.80	Ceasing to Carry on Business (each insertion)	
Intention of Incorporation		Land—Real Property Act:	
Transfer of Properties		Intention to Sell, Notice of	59.00
Attorney, Appointment of	47.00	Lost Certificate of Title Notices	59.00
Bailiff's Sale	59.00		39.00
Cemetery Curator Appointed		Mortgages: Caveat Lodgement	23.80
Companies:		Discharge of	
Alteration to Constitution	47.00	Foreclosures	
Capital, Increase or Decrease of		Transfer of	23.80
Ceasing to Carry on Business		Sublet	12.00
Declaration of Dividend.	34.75	I A 1' (' C T C (O' (') 1	12.00
Incorporation		Leases—Application for Transfer (2 insertions) each	12.00
Lost Share Certificates:		Lost Treasury Receipts (3 insertions) each	
First Name.		Licensing	69.50
Each Subsequent Name		Municipal or District Councils:	
Meeting Final December 2 Liquidates 2 December 2	39.23	Annual Financial Statement—Forms 1 and 2	657.00
Meeting Final Regarding Liquidator's Report on		Electricity Supply—Forms 19 and 20	
Conduct of Winding Up (equivalent to 'Final		Default in Payment of Rates:	407.00
Meeting')	47.00	First Name	93.50
First Name.		Each Subsequent Name	
Each Subsequent Name	12.00	Each Subsequent Name	12.00
Notices: Call	59.00	Noxious Trade	34.75
Change of Name		Partnership, Dissolution of	34.75
Creditors		• 1	
Creditors Compromise of Arrangement		Petitions (small)	23.80
Creditors (extraordinary resolution that 'the Com-		Registered Building Societies (from Registrar-General)	23.80
pany be wound up voluntarily and that a liquidator		Register of Unclaimed Moneys—First Name	34.75
be appointed')	59.00	Each Subsequent Name	
Release of Liquidator—Application—Large Ad			
—Release Granted		Registers of Members—Three pages and over:	
Receiver and Manager Appointed		Rate per page (in 8pt)	299.00
Receiver and Manager Ceasing to Act		Rate per page (in 6pt)	395.00
Restored Name		Sale of Land by Public Auction	59 50
Petition to Supreme Court for Winding Up		-	
Summons in Action		Advertisements	
Order of Supreme Court for Winding Up Action		½ page advertisement	
Register of Interests—Section 84 (1) Exempt		½ page advertisement	
Removal of Office		Full page advertisement	546.00
Proof of Debts	47.00	Advertisements, other than those listed are charged at \$3	30 ner
Sales of Shares and Forfeiture	47.00	column line, tabular one-third extra.	so per
Estates:		•	District
Assigned	34.75	Notices by Colleges, Universities, Corporations and	District
Deceased Persons—Notice to Creditors, etc.		Councils to be charged at \$3.30 per line.	
Each Subsequent Name		Where the notice inserted varies significantly in lengt	
Deceased Persons—Closed Estates		that which is usually published a charge of \$3.30 per column	mn line
Each Subsequent Estate		will be applied in lieu of advertisement rates listed.	
Probate, Selling of	47.00	South Australian Government publications are sold	on the
Public Trustee, each Estate		condition that they will not be reproduced without	t prior
1 uone 11usice, each Estate	12.00	permission from the Government Printer	r

All the above prices include GST

GOVERNMENT GAZETTE NOTICES

ALL private advertisements forwarded for publication in the *South Australian Government Gazette* must be PAID FOR PRIOR TO INSERTION; and all notices, from whatever source, should be legibly written on one side of the paper only and sent to **Government Publishing SA** so as to be *received no later than 4 p.m. Tuesday preceding the day of publication. Phone 8207 1045 or Fax 8207 1040. E-mail:* governmentgazette@dpc.sa.gov.au. Send as attachments in Word format. Please include date the notice is to be published and to whom the notice will be charged. The Government Gazette is available online at: www.governmentgazette.sa.gov.au.

MISCELLANEOUS LEGISLATION AND GOVERNMENT PUBLICATIONS PRICES AS FROM 1 JULY 2012

	Acts	, Bills, Rules, Parliame	ntary Papers and Regula	ations				
Pages	Main	Amends	Pages	Main	Amends			
1-16	2.90	1.35	497-512	39.75	38.75			
17-32	3.80	2.40	513-528	40.75	39.50			
33-48	5.00	3.55	529-544	42.25	40.75			
49-64	6.30	4.85	545-560	43.50	42.25			
65-80	7.35	6.10	561-576	44.50	43.50			
	81-96 8.55 7.10 577-592 46.00 44							
97-112 9.75 8.35 593-608 47.25 45.								
	113-128 10.90 9.60 609-624 48.00 4							
129-144	12.20	10.80	625-640	49.25	47.50			
145-160	13.40	12.00	641-656	50.50	49.25			
161-176	14.60	13.20	657-672	51.50	49.75			
177-192	15.90	14.40	673-688	53.00	51.50			
193-208	17.10	15.80	689-704	54.00	52.00			
209-224	18.10	16.70	705-720	55.50	53.50			
225-240	19.30	17.90	721-736	57.00	54.50			
241-257	20.80	18.90	737-752	57.50	56.00			
258-272	21.90	20.00	753-768	59.00	57.00			
273-288	23.00	21.70	769-784	60.00	59.00			
289-304	24.10	22.60	785-800	61.00	60.00			
305-320	25.50	24.00	801-816	62.50	60.50			
321-336	26.50	25.10	817-832	63.50	62.50			
337-352	27.90	26.25	833-848	65.00	63.50			
353-368	28.75	27.75	849-864	66.00	64.50			
369-384	30.25	28.75	865-880	67.50	66.00			
385-400	31.50	30.00	881-896	68.00	66.50			
401-416	32.75	31.00	897-912	69.50	68.00			
417-432	34.00	32.50	913-928	70.00	69.50			
433-448	35.00	33.75	929-944	71.50	70.00			
449-464	36.00	34.50	945-960	72.50	71.00			
465-480 481-496	36.50 38.75	35.75 36.50	961-976 977-992	75.50 76.50	72.00 72.50			
		30.30	711 772	70.50				
Legislation—Acts, Res Subscriptions:	gulations, etc:				\$			
All Bills as Laid					589.00			
Parliamentary Pape	ers				589.00			
					136.00			
Government Gazette					6.45			
Hansard								
Subscription—per se	ssion (issued weekly)							
Subscription—per se	ssion (issued daily)				510.00			
Legislation on Disk					2 791 00			
Appual Subscription	on for fortnightly 1	ntac			3 781.00 1 162.00			
Notice of Vacancies								
Compendium Subscriptions:								
	s							
Updates					790.00			
(All the above prices include GST)								

All Legislation, Government Gazette, Hansard and Legislation on disk are available from:

Counter Sales and Mail Orders: **Government Legislation Outlet**

Ground Floor—EDS Centre, 108 North Terrace, Adelaide, S.A. 5000 Phone: 13 23 24 (local call cost), Fax: (08) 8204 1909 Postal: G.P.O. Box 1707, Adelaide, S.A. 5001

Online Shop: www.shop.service.sa.gov.au Subscriptions and **Government Publishing SA**

Plaza Level, Riverside Centre, North Terrace, Adelaide, S.A. 5000 Phone: (08) 8207 1043, (08) 8207 0910, Fax: (08) 8207 1040 Standing Orders:

[REPUBLISHED]

IN *Government Gazette* No. 14 dated 28 February 2013 on page 578, 'Retail Manager (General Retail)' was omitted in error, please disregard the previous notice and replace with the following:

TRAINING AND SKILLS DEVELOPMENT ACT 2008

Part 4—Apprenticeships/Traineeships

Pursuant to the provision of the Training and Skills Development Act 2008, the Training and Skills Commission (TaSC) gives notice that determines the following Trades or Declared Vocations in addition to the *Gazette* notice of:

41. 45. 49.	25 September 2008 18 December 2008 12 March 2009 25 June 2009 9 October 2009 4 February 2010 8 April 2010 17 June 2010 23 September 2010 23 December 2010 19 May 2011 10 November 2011 16 December 2011 1 March 2012	22. 26. 30. 34. 38. 42. 46. 50.	22 October 2009 11 February 2010 6 May 2010 24 June 2010 4 November 2010 17 March 2011 30 June 2011 24 November 2011 22 December 2011	19. 23. 27. 31. 35. 39. 43. 47.	13 November 2008 12 February 2009 30 April 2009 17 September 2009 3 December 2009 18 February 2010 20 May 2010 8 July 2010 25 November 2010 7 April 2011 21 July 2011 1 December 2011 5 January 2012 24 May 2012	24. 28. 32. 36. 40. 44. 48. 52.	17 December 2009 18 March 2010 3 June 2010 9 September 2010 16 December 2010 21 April 2011 8 September 2011 8 December 2011 19 January 2012
					•		*
33.	23 September 2010	34.	4 November 2010				
37.	23 December 2010	38.	17 March 2011	39.	7 April 2011	40.	21 April 2011
41.	19 May 2011	42.	30 June 2011	43.	21 July 2011	44.	8 September 2011
45.	10 November 2011	46.	24 November 2011	47.	1 December 2011	48.	8 December 2011
49.	16 December 2011	50.	22 December 2011	51.	5 January 2012	52.	19 January 2012
53.	1 March 2012	54.	29 March 2012	55.	24 May 2012	56.	31 May 2012
57.	7 June 2012	58.	14 June 2012	59.	21 June 2012	60.	28 June 2012
61.	5 July 2012	62.	12 July 2012	63.	19 July 2012	64.	2 August 2012
65.	9 August 2012	66.	30 August 2012	67.	13 September 2012	68.	4 October 2012
69.	18 October 2012	70.	25 October 2012	71.	8 November 2012	72.	29 November 2012
73.	13 December 2012	74.	25 January 2013	75.	14 February 2013	76.	21 February 2013

Trades or Declared Vocations and Required Qualifications and Training Contract Conditions for the

Retail Services Training Package (SIR07 v3)

*Trade/ #Declared Vocation /Other Occupation	Code	Title	Nominal Term of Training Contract	Probationary Period
# Customer Service Provider (Community Pharmacy Operations)	SIR20112	Certificate II in Community Pharmacy	12 months	1 month
	SIR30112	Certificate III in Community Pharmacy	24 months	2 months
	SIR40112	Certificate IV in Community Pharmacy	24 months	2 months
	SIR20212	Certificate II in Retail Services	12 months	1 month
# Customer Service Provider (General Retail)	SIR20312	Certificate II in Retail Fast Food	12 months	1 month
	SIR30212	Certificate III in Retail Operations	12 months	1 month
	SIR30312	Certificate III in Retail Supervision	24 months	2 months

*Trade #Declared Vocation Other/Occupation	Code	Title	Nominal Term of Training Contract	Probationary Period
# Wholesale Service Provider (General Retail)	SIR30412	Certificate III in Business to Business	24 months	2 months
Retail Manager (General Retail)	SIR40212	Certificate IV in Retail Management	24 months	2 months
# Retail Executive (General Retail)	SIR50112	Diploma of Retail Management	24 months	2 months
# Retail Executive (Retail Merchandising)	SIR50212	Diploma of Visual Merchandising	36 months	3 months

TRAINING AND SKILLS DEVELOPMENT ACT 2008

Part 4—Apprenticeships/Traineeships

Pursuant to the provision of the Training and Skills Development Act 2008, the Training and Skills Commission (TaSC) gives notice that determines the following Trades or Declared Vocations in addition to the *Gazette* notices of:

1.	25 September 2008	2.	23 October 2008	3.	13 November 2008	4.	4 December 2008
5.	18 December 2008	6.	29 January 2009	7.	12 February 2009	8.	5 March 2009
9.	12 March 2009	10.	26 March 2009	11.	30 April 2009	12.	18 June 2009
13.	25 June 2009	14.	27 August 2009	15.	17 September 2009	16.	24 September 2009
17.	9 October 2009	18.	22 October 2009	19.	3 December 2009	20.	17 December 2009
21.	4 February 2010	22.	11 February 2010	23.	18 February 2010	24.	18 March 2010
25.	8 April 2010	26.	6 May 2010	27.	20 May 2010	28.	3 June 2010
29.	17 June 2010	30.	24 June 2010	31.	8 July 2010	32.	9 September 2010
33.	23 September 2010	34.	4 November 2010	35.	25 November 2010	36.	16 December 2010
37.	23 December 2010	38.	17 March 2011	39.	7 April 2011	40.	21 April 2011
41.	19 May 2011	42.	30 June 2011	43.	21 July 2011	44.	8 September 2011
45.	10 November 2011	46.	24 November 2011	47.	1 December 2011	48.	8 December 2011
49.	16 December 2011	50.	22 December 2011	51.	5 January 2012	52.	19 January 2012
53.	1 March 2012	54.	29 March 2012	55.	24 May 2012	56.	31 May 2012
57.	7 June 2012	58.	14 June 2012	59.	21 June 2012	60.	28 June 2012
61.	5 July 2012	62.	12 July 2012	63.	19 July 2012	64.	2 August 2012
65.	9 August 2012	66.	30 August 2012	67.	13 September 2012	68.	4 October 2012
69.	18 October 2012	70.	25 October 2012	71.	8 November 2012	72.	29 November 2012
73.	13 December 2012	74.	25 January 2013	75.	14 February 2013	76.	21 February 2013
77.	28 February 2013						

Trades or Declared Vocations and Required Qualifications and Training Contract Conditions for the Resources and Infrastructure Training Package RII09 v3

*Trade/ #Declared Vocation/ Other Occupation	Code	Title	Nominal Term of Training Contract	Probationary Period
# Civil Construction and Maintenance Worker	RII20712	Certificate II in Civil Construction	18 months	1 month
# Civil Construction and Maintenance Worker	RII30912	Certificate III in Civil Construction	36 months	3 months

WATER MAINS AND SEWERS

Office of the South Australian Water Corporation Adelaide, 7 March 2013

WATER MAINS LAID

Notice is hereby given that the following main pipes or parts of main pipes have been laid down by the South Australian Water Corporation in or near the undermentioned water districts and are now available for a constant supply of water to adjacent land.

ADELAIDE WATER DISTRICT

CAMPBELLTOWN CITY COUNCIL Quondong Avenue, Athelstone. p21 Pepper Tree Court, Athelstone. p21 Grevillea Avenue, Athelstone. p21 and 22

CITY OF CHARLES STURT

Nicholls Terrace, Woodville West. p4 and 5
In and across Alma Terrace, Woodville West. p4 and 5
In and across Todville Street, Woodville West. p4-6
Across and in Henderson Avenue, Woodville West. p4 and 5
Across Lewis Crescent, Woodville West. p4 and 6
Sweeney Terrace, Woodville West. p4 and 5
Lawton Lane, Woodville West. p4 and 5
In and across Lawton Crescent, Woodville West. p4 and 5
In and across Lawton Crescent, Woodville West. p4 and 5
Elizabeth Street, Woodville West. p4 and 5
Ryan Avenue, Woodville West. p4 and 6
Furlong Drive, St Clair. p7
John Letts Place, St Clair. p7
Guineas Place, St Clair. p7
Pacesetter Place, St Clair. p7
Across Hodgeman Road, Pennington. p15
Alfred Street, Pennington. p15

CITY OF MARION Frank Street, Oaklands Park. p25

CITY OF MITCHAM

Waterworks land (lots 4 and 6 in LTRO DP 3095), Sheoak Road, Belair. p8-11

CITY OF ONKAPARINGA

In and across Beachport Road, Seaford Rise. p1
Manly Court, Seaford Rise. p1
Easement in allotment piece 8004 in LTRO DP 90655, Esperance
Boulevard, Seaford Meadows. p1
In and across Nova Defence Drive, Seaford Meadows. p2 and 3
In and across Orleans Avenue, Seaford Meadows. p2 and 3
Easement in lot 3512 in LTRO DP 90862, Sauerbiers Road, Seaford Meadows. p2 and 3
Manordale Court, Seaford Meadows. p2 and 3
Easement in lot 3000 in LTRO DP 90862, Manordale Court, Seaford Meadows. p2 and 3
In and across Jennifer Drive, Happy Valley. p14
Oak Court, Happy Valley. p14

CITY OF PORT ADELAIDE ENFIELD In and across Rellum Road, Greenacres. p23 and 24 Sutcliffe Road, Greenacres. p23 and 24

Lindley Road, Greenacres. p23 and 24 Birdwood Road, Greenacres. p23 and 24

CITY OF WEST TORRENS Frasten Street, Torrensville. p20

BAROSSA COUNTRY LANDS WATER DISTRICT

DISTRICT COUNCIL OF MALLALA Railway land (lot E in LTRO RP 1226), Mallala Road, Mallala. p16 and 17 Cawrse Road, Mallala. p16 and 17

BEETALOO COUNTRY LANDS WATER DISTRICT

DISTRICT COUNCIL OF YORKE PENINSULA Williamson Road, Sunnyvale and Kainton. p32 and 33 Loveridge Road, Sunnyvale. p32

MYPONGA WATER DISTRICT

DISTRICT COUNCIL OF YANKALILLA Across Bennett Street, Carrickalinga. p29 Easement in lot 522 in LTRO FP 165241, Bennett Street, Carrickalinga. p29

OUTSIDE ADELAIDE WATER DISTRICT

CAMPBELLTOWN CITY COUNCIL Grevillea Avenue, Athelstone. p21

WATER MAINS ABANDONED

Notice is hereby given that the undermentioned water mains have been abandoned by the South Australian Water Corporation.

ADELAIDE WATER DISTRICT

CAMPBELLTOWN CITY COUNCIL Quondong Avenue, Athelstone. p21 Pepper Tree Court, Athelstone. p21 Grevillea Avenue, Athelstone. p21 and 22

CITY OF CHARLES STURT

Nicholls Terrace, Woodville West. p4 and 5 In and across Alma Terrace, Woodville West. p4 and 5 Easement in lot 500 in LTRO DP 90237, Alma Terrace, Woodville West. p4 and 5 In and across Todville Street, Woodville West. p4-6 Across and in Henderson Avenue, Woodville West. p4 and 5 Across Lewis Crescent, Woodville West. p4 and 6 Sweeney Terrace, Woodville West. p4 and 5 Lawton Crescent, Woodville West. p4 and 5 Elizabeth Street, Woodville West. p4 and 5 Ryan Avenue, Woodville West. p4 and 6

CITY OF ONKAPARINGA

In and across Jennifer Court, Happy Valley. p14 Oak Court, Happy Valley. p14

CITY OF PORT ADELAIDE ENFIELD In and across Rellum Road, Greenacres. p23 and 24 Sutcliffe Road, Greenacres. p23 and 24 Lindley Road, Greenacres. p23 and 24 Birdwood Road, Greenacres. p23 and 24

BAROSSA COUNTRY LANDS WATER DISTRICT

DISTRICT COUNCIL OF MALLALA Railway land (lot E in LTRO RP 1226), Mallala Road, Mallala. p16 and 17 Cawrse Road, Mallala. p16 and 17

BEETALOO COUNTRY LANDS WATER DISTRICT

DISTRICT COUNCIL OF YORKE PENINSULA Across and in Williamson Road, Sunnyvale and Kainton. p32 and 33 Loveridge Road, Sunnyvale. p32

OUTSIDE ADELAIDE WATER DISTRICT

CAMPBELLTOWN CITY COUNCIL Grevillea Avenue, Athelstone. p21

SEWERS LAID

Notice is hereby given that the following sewers have been laid down by the South Australian Water Corporation in the undermentioned drainage area and are now available for house connections.

ADELAIDE DRAINAGE AREA

CITY OF BURNSIDE

Tamarack Avenue, Linden Park. FB 1226 p4 Bruce Street, Frewville. FB 1226 p10

CITY OF CHARLES STURT

In and across Furlong Drive, St Clair. FB 1225 p15-17 John Letts Place, St Clair. FB 1225 p15-17 Guineas Place, St Clair. FB 1225 p15-17 Pacesetter Place, St Clair. FB 1225 p15-17 Across Alfred Road, West Croydon. FB 1226 p1 Lincoln Street, West Croydon. FB 1226 p1

CITY OF MARION

Frank Street, Oaklands Park. FB 1226 p7

CITY OF ONKAPARINGA

Barker Street, Port Noarlunga. FB 1226 p9

CITY OF PORT ADELAIDE ENFIELD Cole Street, Klemzig. FB 1226 p6

CITY OF TEA TREE GULLY Dakara Avenue, Modbury North. FB 1224 p59 Avago Street, St Agnes. FB 1226 p3 Payton Avenue, Dernancourt. FB 1226 p5

CITY OF WEST TORRENS

Frasten Street, Torrensville. FB 1224 p60 Coralie Street, Plympton. FB 1226 p2

Easements in lot 1 in LTRO DP 11136, Jacklin Road and lot 10 in LTRO DP 11136, Links Road, Novar Gardens. FB 1226 p8

SEWERS ABANDONED

Notice is hereby given that the undermentioned sewers have been abandoned by the South Australian Water Corporation.

ADELAIDE DRAINAGE AREA

CITY OF ONKAPARINGA

Across Rowley Road, Aldinga Beach. FB 1224 p54 Sewerage land (lot 800 in LTRO DP 66717), Rowley Road,

Aldinga Beach. FB 1224 p54
Sewerage land (lot 800 in LTRO DP 66717), Rowley Road, Aldinga Beach—225 mm PVCU and 200 mm PE100 pumping main. FB 1224 p54

SEWERS LAID

Notice is hereby given that the undermentioned sewers have been laid down by the South Australian Water Corporation and are not available for house connections.

ADELAIDE DRAINAGE AREA

CITY OF ONKAPARINGA

Across Rowley Road, Aldinga Beach. FB 1224 p54-56 Sewerage land (lot 800 in LTRO DP 66717), Rowley Road, Aldinga Beach. FB 1224 p54-56

Sewerage land (lot 800 in LTRO DP 66717), Rowley Road, Aldinga Beach—250 mm MSCL pumping main. FB 1224 p54-56

A. J. RINGHAM, Chief Executive Officer, South Australian Water Corporation

Criminal Law (Sentencing) (Guilty Pleas) Amendment Act (Commencement) Proclamation 2013

1—Short title

This proclamation may be cited as the *Criminal Law (Sentencing) (Guilty Pleas) Amendment Act (Commencement) Proclamation 2013.*

2—Commencement of Act

The Criminal Law (Sentencing) (Guilty Pleas) Amendment Act 2012 (No 49 of 2012) will come into operation on 11 March 2013.

Made by the Governor

with the advice and consent of the Executive Council on 7 March 2013
AGO0019/13CS

South Australia

Criminal Law (Sentencing) (Supergrass) Amendment Act (Commencement) Proclamation 2013

1—Short title

This proclamation may be cited as the *Criminal Law (Sentencing) (Supergrass) Amendment Act (Commencement) Proclamation 2013.*

2—Commencement of Act

The Criminal Law (Sentencing) (Supergrass) Amendment Act 2012 (No 51 of 2012) will come into operation on 11 March 2013.

Made by the Governor

with the advice and consent of the Executive Council on 7 March 2013

AGO0019/13CS

Statutes Amendment (Courts Efficiency Reforms) Act (Commencement) Proclamation 2013

1—Short title

This proclamation may be cited as the *Statutes Amendment (Courts Efficiency Reforms) Act (Commencement) Proclamation 2013.*

2—Commencement of Act and suspension of certain provisions

- (1) The *Statutes Amendment (Courts Efficiency Reforms) Act 2012* (No 43 of 2012) will come into operation on 11 March 2013.
- (2) The operation of the following provisions of the Act is suspended until a day or time or days or times to be fixed by subsequent proclamation or proclamations:
 - (a) Part 2;
 - (b) Part 3;
 - (c) Parts 5 to 15 (inclusive).

Made by the Governor

with the advice and consent of the Executive Council on 7 March 2013

AGO0019/13CS

Administrative Arrangements (Constitution of Minister as Body Corporate and Conferral of Ministerial Functions and Powers) Proclamation 2013

under sections 6 & 7 of the Administrative Arrangements Act 1994

1—Short title

This proclamation may be cited as the *Administrative Arrangements (Constitution of Minister as Body Corporate and Conferral of Ministerial Functions and Powers)*Proclamation 2013.

2—Commencement

This proclamation comes into operation on the day on which it is made.

3—Constitution of Minister as body corporate

The Minister Assisting the Minister for the Arts is constituted as a body corporate.

4—Conferral of ministerial functions and powers

The ministerial functions and powers of the Minister for the Arts in relation to the bodies listed in Schedule 1 are conferred on the Minister Assisting the Minister for the Arts.

Schedule 1—Bodies in relation to which ministerial functions and powers are conferred on the Minister Assisting the Minister for the Arts

Adelaide Film Festival

Australian Children's Performing Arts Company ("Windmill")

Made by the Governor

with the advice and consent of the Executive Council on 7 March 2013

DPC13/013CS

Liquor Licensing (Dry Areas) Variation Regulations 2013

under the Liquor Licensing Act 1997

Contents

Part 1—Preliminary

- 1 Short title
- 2 Commencement
- 3 Variation provisions

Part 2—Variation of Liquor Licensing (Dry Areas) Regulations 2012

4 Variation of Schedule—Coober Pedy Area 1

Part 1—Preliminary

1—Short title

These regulations may be cited as the *Liquor Licensing (Dry Areas) Variation Regulations 2013*.

2—Commencement

These regulations come into operation on the day on which they are made.

3—Variation provisions

In these regulations, a provision under a heading referring to the variation of specified regulations varies the regulations so specified.

Part 2—Variation of Liquor Licensing (Dry Areas) Regulations 2012

4—Variation of Schedule—Coober Pedy Area 1

Schedule—Coober Pedy Area 1, clause 2—delete "Continuous until 21 July 2013" and substitute:

Continuous

Note-

As required by section 10AA(2) of the *Subordinate Legislation Act 1978*, the Minister has certified that, in the Minister's opinion, it is necessary or appropriate that these regulations come into operation as set out in these regulations.

Made by the Governor

with the advice and consent of the Executive Council on 7 March 2013

No 23 of 2013

MLI0004/13CS

Criminal Law Consolidation (General) Variation Regulations 2013

under the Criminal Law Consolidation Act 1935

Contents

Part 1—Preliminary

- 1 Short title
- 2 Commencement
- 3 Variation provisions

Part 2—Variation of Criminal Law Consolidation (General) Regulations 2006

4 Variation of regulation 3A—Prescribed occupations and employment—aggravated offences

Part 1—Preliminary

1—Short title

These regulations may be cited as the *Criminal Law Consolidation (General) Variation Regulations 2013*.

2—Commencement

These regulations will come into operation on 10 March 2013.

3—Variation provisions

In these regulations, a provision under a heading referring to the variation of specified regulations varies the regulations so specified.

Part 2—Variation of Criminal Law Consolidation (General) Regulations 2006

4—Variation of regulation 3A—Prescribed occupations and employment—aggravated offences

(1) Regulation 3A(1)—delete "emergency work is a prescribed occupation or employment" and substitute:

the following occupations and employment are prescribed—

- (a) emergency work;
- (b) employment as a medical practitioner in a hospital;
- (c) employment as a nurse or midwife in a hospital;

- (d) an occupation consisting of the provision of assistance or services, in a hospital, to a medical practitioner, nurse or midwife acting in the course of his or her employment in the hospital.
- (2) Regulation 3A(2)—after the definition of *emergency work* insert:

hospital has the same meaning as in the Health Care Act 2008;

medical practitioner has the same meaning as in the *Health Practitioner Regulation National Law (South Australia)*.

Note-

As required by section 10AA(2) of the *Subordinate Legislation Act 1978*, the Minister has certified that, in the Minister's opinion, it is necessary or appropriate that these regulations come into operation as set out in these regulations.

Made by the Governor

with the advice and consent of the Executive Council on 7 March 2013

No 24 of 2013

AGO0237/12CS

SENDING COPY?

NOTICES for inclusion in the *South Australian Government Gazette* should be emailed to:

governmentgazette@dpc.sa.gov.au

Please include the following information in the covering email:

- The date the notice is to be published.
- Whether a proof, quote or return email confirmation is required.
- Contact details.
- To whom the notice is charged if applicable.
- A purchase order if required (chargeable notices).
- Any other details that may impact on the publication of the notice.

Attach:

- Notices in Word format.
- Maps and diagrams in pdf.
- Notices that require sighting an official date and signature before publication in a pdf. If a pdf is not possible then fax the official file(s) to the Government Publishing Fax number listed below.

Fax Transmission: (08) 8207 1040 Phone Enquiries: (08) 8207 1045

NOTE:

Closing time for lodging new copy is 4 p.m. on Tuesday preceding the regular Thursday Gazette.

CITY OF BURNSIDE

Elector Representation Review

NOTICE is hereby given that the City of Burnside has reviewed its composition and elector representation arrangements, in accordance with the provisions of Section 12 (4) of the Local Government Act 1999.

Pursuant to Section 12 (13) (a) of the said Act, the Electoral Commissioner has certified that the review undertaken by Council satisfies the requirements of Section 12 of the Local Government Act 1999 and may therefore be put into effect as from the day of the first general election held after the expiration of five months from the publication of this notice.

The revised representation arrangements are as follows:

The Council of the City of Burnside will comprise the Mayor (as the principal member) and 12 Ward Councillors.

The Council area will be divided into six wards, as defined in the following Schedules, with each Ward being represented by two Councillors.

THE FIRST SCHEDULE

Beaumont Ward: Alter and adjust the boundaries of the existing Beaumont Ward as follows:

Beginning at the corner of Portrush Road and Greenhill Road, the north-western corner of Beaumont Ward, the boundary travels east along Greenhill Road, south along Devereux Road, east along Cooper Place, north along Glynburn Road, east along McAllan Avenue, continuing south-east along Waterfall Gully Road to the City of Burnside boundary. It then follows the City of Burnside boundary until it passes Gill Terrace where it heads north-east along the rear boundary of properties on Gill Terrace and Howard Court to Leslie Street. North along Leslie Street and then north-east along the rear boundary of properties on Sunnyside Road until it connects with Sunnyside Road just south of Goldsack Street. The boundary then continues north along Sunnyside Road, west along Gilles Road, north along Portrush Road, returning to Greenhill Road.

The changes are more particularly delineated on the plan published herewith and marked A and C.

The name 'Beaumont Ward' to be retained.

THE SECOND SCHEDULE

Burnside Ward: Comprising that portion of the City of Burnside contained within the existing Burnside Ward.

The existing Burnside Ward to retain the name 'Burnside Ward'.

THE THIRD SCHEDULE

Eastwood and Glenunga Ward: Alter and adjust the boundaries of the existing Eastwood and Glenunga Ward as follows:

Beginning at the corner of Glen Osmond Road (the City of Burnside boundary) and Greenhill Road, which is the north-western corner of Eastwood and Glenunga Ward, the boundary travels east along Greenhill Road, south down Portrush Road, east along Gilles Road, south on Sunnyside Road, past Goldsack Street and then south-west along the rear boundary of properties on Sunnyside Road to the northern end of Leslie Street. The boundary then travels south along Leslie Street, followed by south-west along the rear boundary of properties on Gill Terrace and Howard Court to the City of Burnside boundary. The boundary then runs north-west along the City of Burnside boundary, returning to Greenhill Road.

The changes are more particularly delineated on the plan published herewith and marked B and C.

The name 'Eastwood and Glenunga Ward' to be retained.

THE FOURTH SCHEDULE

Kensington Gardens and Magill Ward: Comprising that portion of the City of Burnside contained within the existing Kensington Gardens and Magill Ward.

The existing Kensington Gardens and Magill Ward to retain the name 'Kensington Gardens and Magill Ward'.

THE FIFTH SCHEDULE

Kensington Park Ward: Comprising that portion of the City of Burnside contained within the existing Kensington Park Ward.

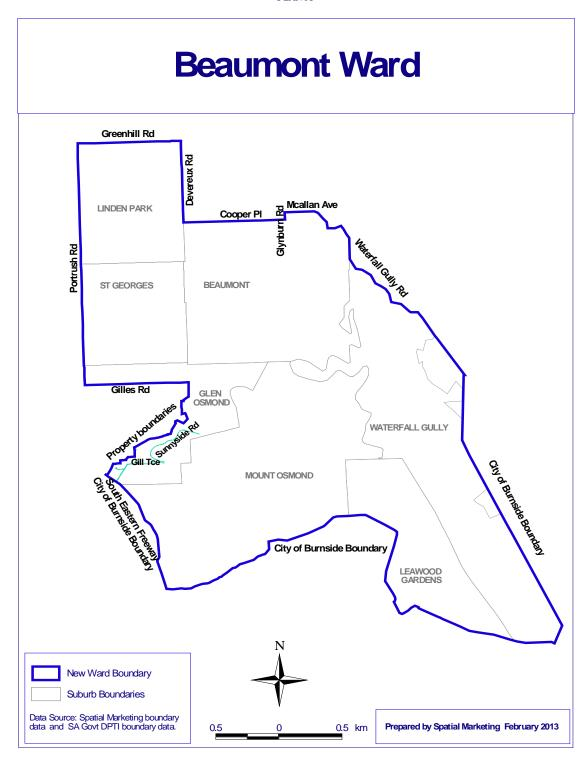
The existing Kensington Park Ward to retain the name 'Kensington Park Ward'.

THE SIXTH SCHEDULE

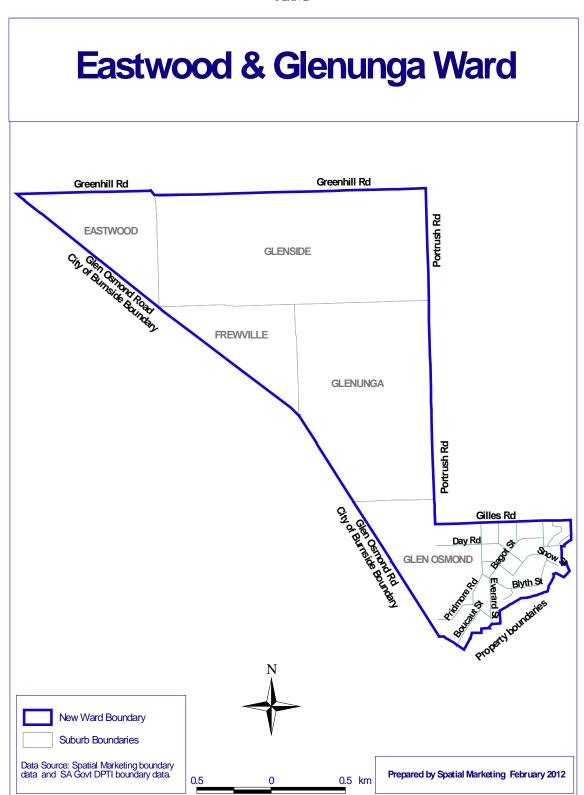
Rose Park and Toorak Gardens Ward: Comprising that portion of the City of Burnside contained within the existing Rose Park and Toorak Gardens Ward.

The existing Rose Park and Toorak Gardens Ward to retain the name 'Rose Park and Toorak Gardens Ward'.

PLAN A



PLAN B

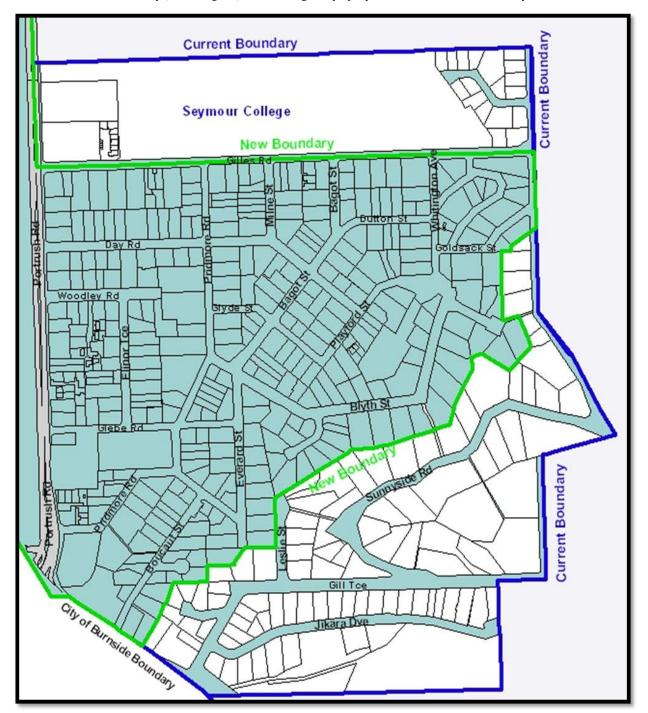


PLAN C

The image below shows which properties will become part of Beaumont Ward.

The properties shaded in white will change from the Eastwood and Glenunga Ward to the Beaumont Ward.

The new southern boundary (shown in green) will run along land property boundaries. The current boundary is shown in blue.



P. DEB, Chief Executive Officer

CITY OF TEA TREE GULLY

ROADS (OPENING AND CLOSING) ACT 1991

Road Closure—The Golden Way, Wynn Vale

NOTICE is hereby given pursuant to Section 10 of the Roads (Opening and Closing) Act 1991, that the City of Tea Tree Gully proposes to make a Road Process Order, to close a portion of The Golden Way, Wynn Vale situated on the corner of Rodeo Drive and merge with the adjoining Allotment 62 (Reserve) in Deposited Plan 38291, more particularly delineated and lettered 'A' on Preliminary Plan No. 13/0006.

A copy of the plan and statement of persons affected are available for public inspection at the offices of the City of Tea Tree Gully and at the Adelaide Office of the Surveyor-General during normal office hours.

Any application for easement or objection must set out the full name, address and details of the submission and must be fully supported by reasons. The application for easement or objection must be made in writing to the City of Tea Tree Gully, 571 Montague Road, Modbury, S.A. 5092 within 28 days from the date of this notice, and a copy shall be forwarded to the Surveyor-General, G.P.O. Box 1354, Adelaide, S.A. 5001.

Where a submission is made, the Council will give notification of a meeting at which the matter will be considered, so that the person(s) making the submission or a representative may attend, if so desired.

Dated 6 March 2013.

D. ROGOWSKI, Chief Executive Officer

CITY OF VICTOR HARBOR

Appointments

NOTICE is hereby given that in accordance with Section 56A (5) of the Development Act 1993, Council at its meeting held on 25 February 2013, appointed the following Panel Members to the City of Victor Harbor Development Assessment Panel:

Independent Members:

Gavin Lloyd-Jones Phil Smith Judith Urquhart Kate Shierlaw

Councillors:

Barbara Bond Pat Chigwidden David Hall

The Council has appointed Gavin Lloyd-Jones as the Presiding Member of the Panel.

All enquiries (written or verbal) should be directed to:

Graeme Maxwell, Public Officer, Council Development Assessment Panel, City of Victor Harbor, P.O. Box 11, Victor Harbor S.A. 5211. Phone: (08) 8551 0500

G. K. MAXWELL, City Manager

TOWN OF GAWLER

Review of Elector Representation

NOTICE is hereby given that the Town of Gawler is undertaking a review to determine whether a change of arrangements in respect to elector representation will result in the electors of the area being more adequately and fairly represented.

Pursuant to the provisions of Section 12 (7) of the Local Government Act 1999, notice is hereby given that Council has prepared a representation options paper that examines the advantages and disadvantages of the various options available in regards to the composition and structure of Council, and the division of the Council area into wards.

Copies of the representation options paper are available for inspection and/or collection at the Town Hall, 89 Murray Street, Gawler.

Interested persons are invited to make a written submission to the Chief Executive Officer, P.O. Box 130, Gawler, S.A. 5118, by close of business on Friday, 26 April 2013.

Information regarding the representation review can be obtained by contacting Cheryl Douyere, Manager Governance on telephone (08) 8522 9211 or email council@gawler.sa.gov.au.

H. INAT, Chief Executive Officer

ALEXANDRINA COUNCIL

Revocation of Land from Classification as Community Land

NOTICE is hereby given that at its meeting held on 18 February 2013, Alexandrina Council resolved that the land identified as Allotment 12, Hundred of Goolwa in Deposited Plan 55913, Certificate of Title Volume 5842, Folio 528 be revoked from the classification of community land pursuant to Section 193 (3) (b) of the Local Government Act 1999.

P. DINNING, Chief Executive

DISTRICT COUNCIL OF MOUNT BARKER

Assignment of Road Names

PURSUANT to Section 219 of the Local Government Act 1999, as amended, Council has resolved to rename and assign road names within the District Council of Mount Barker to the following government roads:

That the name Griffin Lane be assigned to a public road formerly known as Criffin Lane at Echunga. The road runs in an Eastern-Western direction from Strathalbyn Road to a cul-desac.

All relevant government agencies and emergency services are being notified as are the residents affected by these changes. Should anyone need further clarification of these names changes, please contact Council's Finance Officer, Mario Nerio on 8391 7266 or in person at the Local Government Centre, 6 Dutton Road, Mount Barker.

A. STUART, Chief Executive Officer

DISTRICT COUNCIL OF MOUNT BARKER

ROADS (OPENING AND CLOSING) ACT 1991

Road Closure—Meadows

NOTICE is hereby given, pursuant to Section 10 of the Roads (Opening and Closing) Act 1991, that the District Council of Mount Barker proposes to make a Road Process Order to close the whole of the unnamed Public Road, situated south of Claren Road and merge with the adjoining Section 4175, Hundred of Kuitpo, more particularly delineated and marked 'A' on Preliminary Plan No. 13/0010.

A copy of the plan and a statement of persons affected are available for public inspection at the Local Government Centre, 6 Dutton Road, Mount Barker and the office of the Surveyor-General, 101 Grenfell Street, Adelaide during normal opening hours and from Councils website www.dcmtbarker.sa.gov.au.

Any application for easement or objection must be made in writing to the Council, P.O. Box 54, Mount Barker, S.A. 5251 within 28 days of this notice and a copy must be forwarded to the Surveyor-General, G.P.O. Box 1354, Adelaide, S.A. 5001 setting out full details. Where a submission is made, the Council will give notification of a meeting at which the matter will be considered, so that the person making the submission or a representative may attend, if so desired.

Any enquiries regarding the proposal should be directed to Council's Bill Graham on 8391 7263 or email:

bgraham@dcmtbarker.sa.gov.au.

Dated February 2013.

A. STUART, Chief Executive Officer

PORT PIRIE REGIONAL COUNCIL

ROADS (OPENING AND CLOSING) ACT 1991

Road Closure—Scrub Track/Sheoak Lane, Koolunga

NOTICE is hereby given, pursuant to Section 10 of the Roads (Opening and Closing) Act 1991, that the Port Pirie Regional Council proposes to make a Road Process Order to close portion of Scrub Track/Sheoak Lane and merge with the adjoining Section 239, Hundred of Koolunga, as delineated and lettered 'A' on the Preliminary Plan No. 13/0007.

A copy of the plan and a statement of persons affected are available for public inspection at the Council Office, 115 Ellen Street, Port Pirie, S.A. 5540 and the Adelaide Office of the Surveyor-General during normal office hours.

Any application for easement or objection must set out the full name, address and details of the submission and must be fully supported by reasons.

The application for easement or objection must be made in writing to the Council, 115 Ellen Street, Port Pirie, S.A. 5540 within 28 days of this notice and a copy must be forwarded to the Surveyor-General, G.P.O. Box 1354, Adelaide, S.A. 5001. Where a submission is made, the Council will give notification of a meeting at which the matter will be considered.

Dated 1 March 2013.

A. JOHNSON, Chief Executive Officer

PORT PIRIE REGIONAL COUNCIL

BY-LAW MADE UNDER THE DOG AND CAT MANAGEMENT ACT 1995 AND THE LOCAL GOVERNMENT ACT 1934

By-law No. 6—Cats

A by-law to limit the number of cats kept on premises and for the management and control of cats in the Council area.

PART 1—PRELIMINARY

1. Title

This by-law may be cited as the Cats By-law 2013 of the Port Pirie Regional Council.

2. Authorising Law

This By-law is made under Section 90 (5) of the Dog and Cat Management Act 1995, Section 246 of the Act and Sections 667 (1), 4.I and 9.XVI of the Local Government Act 1934, as amended.

3. Purpose

The objectives of this by-law are to control and manage cats in the Council area:

- 3.1 to promote responsible cat ownership;
- 3.2 to reduce the public and environmental nuisance caused by cats:
- 3.3 to protect the comfort and safety of members of the public; and
- 3.4 for the good rule and government of the Council area.

4. Expiry

4.1 This by-law will expire on 1 January 2021.

5. Application

- 5.1 This by-law operates subject to the Council's Permits and Penalties By-law 2011.
- 5.2 This by-law applies throughout the Council area.

6. Interpretation

In this by-law, unless the contrary intention appears;

- 6.1 Act means the Local Government Act 1999;
- 6.2 approved cattery means a building, structure or area approved by a relevant authority, pursuant to the Development Act 1993 for the keeping of cats on a temporary or permanent basis;
- 6.3 *cat* means an animal of the species *felis catus* which is three months of age or has lost its juvenile STET teeth;
- 6.4 Council means Port Pire Regional Council;

- 6.5 effectively controlled in relation to a cat means keeping a cat in a manner that ensures the cat does not create a nuisance.
- 6.6 identified cat means a cat identified in the manner set out in Regulation 8 of the Dog and Cat Management Regulations 2010.
- 6.7 keep includes the provision of food or shelter;
- 6.8 nuisance means:
 - 6.8.1 unreasonably interfering with the peace, comfort or convenience of a person, including but not limited to the aggressive nature, or noise or odour created by the cat (or cats), or
 - 6.8.2 injurious to a person's real or personal property; or
 - 6.8.3 obnoxious, offensive or hazardous to health; including but not limited to defecating and urinating, or
 - 6.8.4 wandering onto land without the consent of the owner or occupier of the land.
- 6.9 premises includes land whether used or occupied for domestic or non-domestic purposes except an approved cattery.

Note:

Section 14 of the Interpretation Act 1915, provides that an expression used in this by-law has, unless the contrary intention appears, the same meaning as in the Acts under which the By-law is made.

PART 2—LIMITS ON CAT NUMBERS AND CAT BEHAVIOUR

7. Limits on Cat Numbers

- 7.1 Subject to Clause 7.2, a person must not, without the Council's permission keep in any premises:
 - 7.1.1 more than two cats; and/or
 - 7.1.2 a cat of or over the age of three months, or which has lost its juvenile STET teeth, unless the cat is an identified cat.
- 7.2 Clause 7.1 does not apply to approved catteries operating in accordance with all required approvals and consents.
- 7.3 The Council may require that premises which are the subject of an application for permission to keep additional cats, must be inspected by an authorised person for the purpose of assessing the suitability of the premises for housing cats.

8. Cats Not to be a Nuisance

An owner or occupier of premises is guilty of an offence if a cat (or cats) kept or allowed to remain on the premises is not effectively controlled such that the cat (or cats) causes a nuisance.

PART 3—ENFORCEMENT

9. Orders

- 9.1 If a person engages in conduct that is a contravention of this by-law, an authorised person may order that person:
 - 9.1.1 if the conduct is still continuing—to stop the conduct; and
 - 9.1.2 whether or not the conduct is still continuing—to take specified action to remedy the contravention.
- 9.2 A person must comply with an order under this clause.
- 9.3 If a person does not comply with an order, the authorised person may take action reasonably required to have the order carried out, and the Council may recover its costs of any action so taken from the person to whom the order was directed.
- 9.4 However, an authorised person may not use force against a person under this section.

Note:

For example, an authorised person may order a person to:

- cease keeping more than the permitted number of cats on that person's premises; or
- take the necessary steps to mitigate a nuisance caused by howling cats.

This by-law was duly made and passed at a meeting of the Port Pirie Regional Council held on the 27 February 2013, by an absolute majority of the members for the time being constituting the Council, there being at least two-thirds of the members present.

DR A. JOHNSON, Chief Executive Officer

IN the matter of the estates of the undermentioned deceased

Bekas, Constantina, late of 17 Evans Crescent, Oaklands Park, widow, who died on 6 July 2008.

Clarke, Doreen Olive, late of 15 Rosemary Street, Woodville West, widow, who died on 30 August 2012.

Edmondson, Ronda Madge, late of 7 Victoria Street, Goodwood, of no occupation, who died on 8 July 2012.

Goulay, Barbara Emilie, late of 52 Collins Parade, Hackham, of no occupation, who died on 29 November 2012. Harris, Dianne, late of 12 Victoria Street, Semaphore Park,

home duties, who died on 22 December 2012.

Hoskins, Dina Jacoba, late of 29 Homestead Avenue, Walkley Heights, of no occupation, who died on 20 October 2012.

Jones, Graham Mervyn, late of 27 Orchard Avenue, Everard Park, of no occupation, who died on 3 November 2011.

Kadis, Christos, late of 41 Norman Terrace, Everard Park, retired miner, who died on 24 August 2012

Lock, Ronald Leslie, late of 879 Plenty Road, South Morang, Victoria, of no occupation, who died on 30 September

Mazzaro, Adelino, late of 206 Sir Donald Bradman Drive, Cowandilla, of no occupation, who died on 23 March 2012.

Parsons, Lawrence William, late of 59-67 Joyce Street, Murray Bridge, retired fettler, who died on 4 June 2012.

Pickering, Rosemary Hague, late of 35 Hulbert Street, Hove, of no occupation, who died on 5 November 2012.

Pike, Mary Theresa, late of 25 Roopena Street, Ingle Farm, of no occupation, who died on 13 July 2012.

Pope, Murray Randall, late of 26 Prescott Terrace, Toorak Gardens, retired sales representative, who died on 27 December 2012.

Thyberg, Albert Leonard, late of 110 Strathfield Terrace, Largs North, of no occupation, who died on 21 January 2013.

Williams, Eric Ronald, late of 5A Bowaka Street, Park Holme, of no occupation, who died on 29 October 2012.

Wilson, Brian Edgar, late of 78-96 Dumfries Avenue,

Northgate, of no occupation, who died on 17 October 2012.

Notice is hereby given pursuant to the Trustee Act 1936, as amended, the Inheritance (Family Provision) Act 1972 and the Family Relationships Act 1975, that all creditors, beneficiaries, and other persons having claims against the said estates are required to send, in writing, to the Office of Public Trustee, G.P.O. Box 1338, Adelaide, S.A. 5001, full particulars and proof of such claims, on or before 5 April 2013, otherwise they will be excluded from the distribution of the said estates; and notice is also hereby given that all persons indebted to the said estates are required to pay the amount of their debts to the Public Trustee or proceedings will be taken for the recovery thereof; and all persons having any property belonging to the said estates are forthwith to deliver same to the Public Trustee.

Dated 7 March 2013.

D. A. CONTALA, Public Trustee

UNCLAIMED MONEYS ACT 1891

Register of Unclaimed Moneys held by Wesfarmers General Insurance Ltd as at 31 December 2012

Name and Last Known Address of Owner	Total Amount Due to Owner \$	Description of Unclaimed Moneys	The Reason the Money is being Held
Comphall I unknown address	160.00	Insurance Claim	Unpresented Cheque
Campbell, L., unknown address Suntay Aquaculture, unknown address	950.00	Insurance Claim	Unpresented Cheque
Unknown receipt, unknown address	6 728.20	Unknown	Unknown Bank Deposit
Unknown receipt, unknown address	25.00	Unknown	Unknown Bank Deposit
Unknown receipt, unknown address	50.00	Unknown	Unknown Bank Deposit
Unknown receipt, unknown address	100.00	Unknown	Unknown Bank Deposit
Unknown receipt, unknown address	100.00	Unknown	Unknown Bank Deposit
Unknown receipt, unknown address	287.19	Unknown	Unknown Bank Deposit
Sirant Pty Ltd as trustees for The Tryant Family Trust, 29	207.17	Chkhown	Chknown Bank Deposit
Windchester Street, St Peters, S.A. 5069	13.54	Insurance Claim	Unpresented Cheque
H. and K. Francis, P.O. Box 364, Kimba, S.A. 5641	14.00	Insurance Claim	Unpresented Cheque
T. E. Brownell and D. E. Jacobsen, P.O. Box 285, Ceduna, S.A.	14.00	msurance ciami	Chpresented Cheque
56905690	15.00	Insurance Claim	Unpresented Cheque
W. Balnaves, 14 St Nicholas Avenue, Port Willunga, S.A. 5173	17.00	Insurance Claim	Unpresented Cheque
D. B. and N. E. Telford, P.O. Box 2395, Mount Gambier, S.A.	17.00	msurance ciami	Chpresented Cheque
5291	24.00	Insurance Claim	Unpresented Cheque
Millicent Bowling Club, P.O. Box 81, Millicent, S.A. 5280	24.09	Insurance Claim	Unpresented Cheque
D. J. Smith, 16 Redgate Court, Moana Heights, S.A. 5169	25.00	Insurance Claim	Unpresented Cheque
D. J. and L. J. Stringer, 6 Angwane Street, Cleve, S.A. 5640	27.00	Insurance Claim	Unpresented Cheque
M. and K. Pitt, P.O. Box 676, Mount Compass, S.A. 5210	28.00	Insurance Claim	Unpresented Cheque
K. A. and J. M. Turner, 41 The Cresent, Crafers, S.A. 5210	32.00	Insurance Claim	Unpresented Cheque
Comley's Roses Pty Ltd, 35 Barndioota Road, Salisbury Plain,	32.00	mourance Claim	Onpresented Cheque
S.A. 5109	38.00	Insurance Claim	Unpresented Cheque
P. S. and J. H. Meyer, P.O. Box 45, Brinkworth, S.A. 5464	42.00	Insurance Claim	Unpresented Cheque
M. C. and J. M. Benbow, P.O. Box 458, Kapunda, S.A. 5373	49.00	Insurance Claim	Unpresented Cheque
M. W. and S. M. Rosenzweig, P.O. Box 309, Tanunda, S.A. 5352	63.25	Insurance Claim	Unpresented Cheque
A. F. Carlino and P. E. Burgess, Unit 2, 69 Saints Road, Burton,	03.23	msurance ciami	Chpresented Cheque
S.A. 5110	65.00	Insurance Claim	Unpresented Cheque
M. and A. Mangiola, Post Office, Angle Vale, S.A. 5117	73.00	Insurance Claim	Unpresented Cheque
F. D. and P. A. Gallasch, P.O. Box 124, Nuriootpa, S.A. 5355	75.00	Insurance Claim	Unpresented Cheque
Peer Training, 1042 Port Road, Albert Park, S.A. 5014	87.00	Insurance Claim	Unpresented Cheque
G. R. and K. R. Beinke, 23 West Terrace, Orroroo, S.A. 5431	143.00	Insurance Claim	Unpresented Cheque
K. A. and R. J. Schild, Box 71, Freeling, S.A. 5372	156.00	Insurance Claim	Unpresented Cheque
Lessors Pty Ltd, 64 Birdbush Street, Elizabeth North, S.A. 5113	179.00	Insurance Claim	Unpresented Cheque
Slater Rural Holdings, P.O. Box 40, Corramulka, S.A. 5580	194.81	Insurance Claim	Unpresented Cheque
Slater Rural Holdings, P.O. Box 40, Corramulka, S.A. 5580	194.81	Insurance Claim	Unpresented Cheque
Slater Rural Holdings, P.O. Box 40, Corramulka, S.A. 5580	194.81	Insurance Claim	Unpresented Cheque
AGL S.A. Pty Ltd, G.P.O. Box 9837, Adelaide, S.A. 5001	257.40	Insurance Claim	Unpresented Cheque
J. W. and A. J. Harris, R.S.D. Yeelanna, Yeelanna, S.A. 5632 K. D. Gabe and A. A. Smith, Unit 2, 31 Selby Street, Kurrulta	261.80	Insurance Claim	Unpresented Cheque
Park, S.A. 5037 Haymans Block Pty Ltd, c/o M. Billing, P.O. Box 1991, South	436.00	Insurance Claim	Unpresented Cheque
Plympton, S.A. 5038	516.00	Insurance Claim	Unpresented Cheque
R. and W. Natale, R.S.D. 518, Blewitt Springs, S.A. 5171 State Retailers Association of S.A., P.O. Box 311, Hindmarsh,	562.00	Insurance Claim	Unpresented Cheque
S.A. 5007	830.27	Insurance Claim	Unpresented Cheque
J. L. Jewell, 7 Whaler Road, Seaford, S.A. 5169	13.22	Insurance Claim	Unpresented Cheque
S. and S. Farah, 4 Quarry Road, Gulfview Heights, S.A. 5096	14.00	Insurance Claim	Unpresented Cheque
Dr N. S. Parker, c/o P.O. Box 8, Owen, S.A. 5460	18.00	Insurance Claim	Unpresented Cheque
Ambrosia Developments Pty Ltd, P.O. Box 340, Berri, S.A. 5343 B. and M. Turner, 10 Royal Admiral Place, Surrey Downs, S.A.	18.19	Insurance Claim	Unpresented Cheque
5126	32.00	Insurance Claim	Unpresented Cheque
S. J. Robinson, P.O. Box 2860, Mount Gambier, S.A. 5290	35.00	Insurance Claim	Unpresented Cheque
P. L. Greenway, 37 Melville Street, South Plympton, S.A. 5038	36.00	Insurance Claim	Unpresented Cheque
D. W. Tree, 47 Ivey Street, Ottoway, S.A. 5013	58.00	Insurance Claim	Unpresented Cheque
B. S. and L. N. Garvin, P.O. Box 453, Lobethal, S.A. 5241	61.00	Insurance Claim	Unpresented Cheque
S. G. Searle, 35 High Street Glenelg, S.A. 5045	98.00	Insurance Claim	Unpresented Cheque
J. G. and C. A. Biggins, P.O. Box 1354, Naracoorte, S.A. 5271 M. w. and M. J. Raymond, 8 Swan Road, Murray Bridge, S.A.	130.00	Insurance Claim	Unpresented Cheque
5253 S. P. and S. E. Cranwell, 11A Marchant Road, Strathalbyn, S.A.	132.85	Insurance Claim	Unpresented Cheque
K. Quan Nominees Pty Ltd, P.O. Box 605, Virginia, S.A. 5120 Century 21 Kangaroo Island, 66 Dauncey Street, Kingscote, S.A.	328.00 379.55	Insurance Claim Insurance Claim	Unpresented Cheque Unpresented Cheque
5223	381.10 398.00	Insurance Claim Insurance Claim	Unpresented Cheque Unpresented Cheque
Kingform Constructions Pty Ltd, Level 2, 341 King William	566.00	Incuronas Claim	Unpresented Charge
Street, Adelaide, S.A. 5000	566.00	Insurance Claim	Unpresented Chaque
Western Districts Football Club, c/o J. Fromm, Minnipa, S.A. 5654 Guild Insurance Limited, P.O. Box 3158, Port Adelaide, S.A. 5015	636.64 646.12	Insurance Claim Insurance Claim	Unpresented Cheque Unpresented Cheque
M. V. and C. R. Thompson, 5 Meyers Road, Kongorong, S.A. 5291	2 373.00	Insurance Claim	Unpresented Cheque

ATTENTION

CUSTOMERS requiring a proof of their notice for inclusion in the

Government Gazette, please note that the onus is on you to inform

Government Publishing SA of any subsequent corrections.

For any corrections to your notice please phone 8207 1045 or

Fax 8207 1040 **before** 4 p.m. on Wednesday.

If we do not receive any communication by 10 a.m. on Thursday

(day of publication) we will presume the notice is correct and will

print it as it is.

Remember—the onus is on you to inform us of any corrections

necessary to your notice.

NOTE: Closing time for lodging new copy (electronically, fax or

hard copy) is 4 p.m. on Tuesday preceding the day of

publication.

Phone:

8207 1045

Fax:

8207 1040

Email:

governmentgazette@dpc.sa.gov.au