No. 58 3883



THE SOUTH AUSTRALIAN

GOVERNMENT GAZETTE

PUBLISHED BY AUTHORITY

ADELAIDE, THURSDAY, 21 NOVEMBER 2019

CONTENTS

Acts Assented To	3884	National Gas Law—Notice	395
Adelaide Airport Ltd—Notice	3949	National Parks and Wildlife Act 1972—Notice	392
Appointments, Resignations, Etc	3884	Natural Resources Management Act 2004—Notices	
Associations Incorporation Act 1985—Notices	3885	Petroleum and Geothermal Energy Act 2000—Notice	392
Corporations and District Councils—Notices	3935	Proclamations	392
Dog Fence Act 1946—Notice	3885	REGULATIONS	
Fisheries Management Act 2007—Notices	3886	Motor Vehicles Act 1959—(No. 241 of 2019)	303
Fisheries Management (Prawn Fisheries)		Road Traffic Act 1961—(No. 242 of 2019)	
Regulations 2017—Notices	3887	·	
Housing Improvement Act 2016—Notices	3888	Roads (Opening and Closing) Act 1991—Notices	392
Land Agents Act 1994—Notice		RULES OF COURT	
Major Events Act 2013—Notices		Magistrates Court (Civil) Rules 2013—	
Mental Health Act 2009—Notices	3902	(Amendment 27)	393
Mining Act 1971—Notice			
Motor Vehicles Act 1959—Notice	3903	South Australian Motor Sport Act 1984—Notices	
Motor Vehicles Regulations 2010—Notice	3920	South Australian Motor Sport Regulations 2014—Notices	
National Electricity Law—Notice	3951	Summary Offences Act 1953—Notice	
National Energy Retail Law—Notice	3951	Trustee Act 1936—Administration of Estates	395

All public Acts appearing in this gazette are to be considered official, and obeyed as such

Department of the Premier and Cabinet Adelaide, 21 November 2019

Her Excellency the Governor's Deputy directs it to be notified for general information that he has in the name and on behalf of Her Majesty The Queen, this day assented to the undermentioned Acts passed by the Legislative Council and House of Assembly in Parliament assembled, viz.:

No. 32 of 2019—Flinders University (Remuneration of Council Members) Amendment Act 2019 An act to amend the Flinders University Act 1966.

No. 33 of 2019—Landscape South Australia Act 2019

An Act to promote sustainable and integrated management of the State's landscapes, to make provision for the protection of the State's natural resources, to repeal the Natural Resources Management Act 2004 and to make consequential amendments to other Acts, and for other purposes.

No. 34 of 2019—Controlled Substances (Youth Treatment Orders) Amendment Act 2019 An Act to amend the Controlled Substances Act 1984.

By command,

STEVEN SPENCE MARSHALL
Premier

Department of the Premier and Cabinet Adelaide, 21 November 2019

Her Excellency the Governor's Deputy in Executive Council has been pleased to appoint the undermentioned to the South Eastern Water Conservation and Drainage Board, pursuant to the provisions of the South Eastern Water Conservation and Drainage Act 1992:

Member: from 21 November 2019 until 20 November 2023

Jane Frances Fetherstonhaugh

By command,

STEVEN SPENCE MARSHALL

Premier

19EWDEWCS0063

Department of the Premier and Cabinet Adelaide, 21 November 2019

Her Excellency the Governor's Deputy in Executive Council has been pleased to appoint the undermentioned to the Legal Services Commission, pursuant to the provisions of the Legal Services Commission Act 1977:

Member: from 1 December 2019 until 30 November 2022

Lucinda Kirsty Byers Debra Ann Contala Catherine Ann Nelson

Member: from 20 January 2020 until 19 January 2023

Jason Karas

Chairperson: from 20 January 2020 until 19 January 2023

Jason Karas

By command,

STEVEN SPENCE MARSHALL

Premier

AGO0157-19CS

Department of the Premier and Cabinet Adelaide, 21 November 2019

Her Excellency the Governor's Deputy in Executive Council has been pleased to appoint the undermentioned to the Libraries Board of South Australia, pursuant to the provisions of the Libraries Act 1982:

Member: from 24 November 2019 until 23 November 2022

Janet May Hunter Finlay

Joanne Cys

Amanda Elizabeth Nettelbeck

By command,

STEVEN SPENCE MARSHALL

Premier

DPC19/078CS

Department of the Premier and Cabinet Adelaide, 21 November 2019

Her Excellency the Governor's Deputy in Executive Council has been pleased to appoint Melanie Kate Burton as a Magistrates Court Judicial Registrar for a term of seven years commencing on 13 January 2020 and expiring on 12 January 2027 pursuant to section 7AB of the Magistrates Court Act 1991.

By command,

STEVEN SPENCE MARSHALL

Premier

AGO0156-19CS

ASSOCIATIONS INCORPORATION ACT 1985

ORDER PURSUANT TO SECTION 42(2)

Dissolution of Association

WHEREAS the CORPORATE AFFAIRS COMMISSION (the Commission) pursuant to section 42(1) of the *Associations Incorporation Act 1985* (the Act) is of the opinion that the undertaking or operations of EARLY CHILDHOOD INTERVENTION AUSTRALIA (SA) CHAPTER INCORPORATED (the Association) being an incorporated association under the Act are being carried on, or would more appropriately be carried on by a company limited by guarantee incorporated under the *Corporations Act 2001* (Cth) AND WHEREAS the Commission was on 26 July 2019 requested by the Association to transfer its undertaking to EARLY CHILDHOOD INTERVENTION AUSTRALIA LTD (Australian Company Number 613 482 536), the Commission pursuant to section 42(2) of the Act DOES HEREBY ORDER that on 21 November 2019, the Association will be dissolved, the property of the Association becomes the property of EARLY CHILDHOOD INTERVENTION AUSTRALIA LTD and the rights and liabilities of the Association become the rights and liabilities of EARLY CHILDHOOD INTERVENTION AUSTRALIA LTD.

Given under the seal of the Commission at Adelaide.

Dated: 18 November 2019

TESS LEVETT A delegate of the Corporate Affairs Commission

ASSOCIATIONS INCORPORATION ACT 1985

ORDER PURSUANT TO SECTION 42(2)

Dissolution of Association

WHEREAS the CORPORATE AFFAIRS COMMISSION (the Commission) pursuant to section 42(1) of the *Associations Incorporation Act 1985* (the Act) is of the opinion that the undertaking or operations of THE FREDERIC OZANAM HOUSING ASSOCIATION INCORPORATED (the Association) being an incorporated association under the Act are being carried on, or would more appropriately be carried on by a company limited by guarantee incorporated under the *Corporations Act 2001* (Cth) AND WHEREAS the Commission was on 17 October 2019 requested by the Association to transfer its undertaking to AMELIE HOUSING (Australian Company Number 103 181 700), the Commission pursuant to section 42(2) of the Act DOES HEREBY ORDER that on 21 November 2019, the Association will be dissolved, the property of the Association becomes the property of AMELIE HOUSING and the rights and liabilities of the Association become the rights and liabilities of AMELIE HOUSING.

Given under the seal of the Commission at Adelaide.

Dated: 18 November 2019

TESS LEVETT A delegate of the Corporate Affairs Commission

DOG FENCE ACT 1946

Statement of Receipts and Payments

PURSUANT to the provision of Section 34 (3) of the Dog Fence Act 1946, the Dog Fence Board hereby publishes a copy of the receipts and payments for the financial year 2018-2019.

Cash Flows from Operating Activities	2019 (Outflows) Inflows \$	2018 (Outflows) Inflows \$
Cash outflows		
Grants & subsidies	(864)	(822)
Payments for staffing and board expenses	(228)	(206)
Fence maintenance	(206)	(209)
Hire of motor vehicles	(27)	(30)
Payments for supplies and services	(63)	(51)
Auditor's remuneration	(18)	(18)
Cash used in operations	(1 406)	(1 336)
Cash inflows		
Interest received	4	6
Rates and levies received	582	568
SA Government subsidies	563	552
Commonwealth receipts	200	150
Cash generated from operations	1 349	1 276
Net cash provided by / (used in) operating activities	(57)	(60)
Net increase / (decrease) in cash and cash equivalents	(57)	(60)
Cash and cash equivalents at the beginning of the reporting period	164	224
Cash and cash equivalents at the end of the reporting period	107	164

Dated: 17 November 2019

GEOFF POWER Chair Dog Fence Board

FISHERIES MANAGEMENT ACT 2007

SECTION 115

Ministerial Exemption ME9903023

TAKE notice that that the Ministerial exemption notice issued pursuant to section 115 of the *Fisheries Management Act 2007* in the name, Dr Lachlan McLeay, Research Scientist, SARDI Aquatic Sciences, 2 Hamra Ave, West Beach SA 5024 and licence holders of the Northern Zone Rock Lobster licences listed in Column 2 of Table 1 of that exemption, dated 29 November 2018, being the third notice published on page 4261 of the South Australian Government Gazette dated 13 December 2018 is HEREBY REVOKED.

Dated: 18 November 2019

SEAN SLOAN
Executive Director
Fisheries and Aquaculture
Delegate of the Minister for Primary Industries and Regional Development

FISHERIES MANAGEMENT ACT 2007

SECTION 115

Ministerial Exemption ME9903069

TAKE NOTICE that pursuant to section 115 of the *Fisheries Management Act 2007* ('the Act'), a registered master fishing pursuant to a Northern Zone Rock Lobster Fishery licence (the 'exemption holder') is exempt from section 70 of the Act and regulation 5 and clause 18(1)(c) of schedule 6 of the *Fisheries Management (General) Regulations 2017* but only insofar as the exemption holder, or a person acting as their agent, may take Southern Rock Lobster (*Jasus edwardsii*) pursuant to their licence using rock lobster pots that do not have escape gaps ('the exempted activity'), subject to the conditions in Schedule 1, during the period 19 November 2019 until 31 October 2020, unless varied or revoked earlier.

SCHEDULE 1

- A person fishing pursuant to a Northern Zone Rock Lobster Fishery licence may only undertake the exempted activity when an independent observer is on board the boat and that observer is undertaking catch sampling for research purposes, in accordance with the SA Northern Zone Rock Lobster Fishery 2019/20 Pot Sampling Strategy agreed to by the South Australian Northern Zone Rock Lobster Fishermen's Association and PIRSA in the 2019/20 cost recovery program.
- Data generated from the exempted activity must be forwarded directly to SARDI Aquatic Sciences. Data may not be copied or provided to additional parties.
- 3. The independent observers, for the purpose of this exemption, must be either Mr Mark Barwick of 48 St Andrews Terrace, Port Lincoln, South Australia, 5606 or an employee of SARDI.
- 4. Escape gaps may only be closed on four or more rock lobster pots while an observer is on board the boat undertaking the exempted activity.
- 5. With the exception of three rock lobster pots, all escape gaps on rock lobster pots on board the boat must be open when no independent observer is present or as soon as the independent observer leaves the boat.
- 6. Before conducting the exempted activity, the exemption holder must contact the PIRSA FISHWATCH on 1800 065 522 and answer a series of questions about the exempted activity. You will need to have a copy of your exemption with you at the time of making the call, and be able to provide the following details:
 - 1. name of the person making the call;
 - 2. licence number;
 - 3. name of the boat and its registration number;
 - 4. the name of the Registered Master on board the boat;
 - 5. port of departure;
 - number of days at sea
- 7. While engaged in the exempted activity, the exemption holder must have in their possession a copy of this notice and produce a copy of this notice if requested by a Fisheries Officer.
- 8. The exemption holder shall not contravene or fail to comply with the *Fisheries Management Act 2007* or any regulations made under that Act, except where specifically exempted by this notice.

This notice does not purport to override the provisions or operation of any other Act including, but not limited to, the *Marine Parks Act* 2007. The exemption holder and his agents must comply with any relevant regulations, permits, requirements and directions from the Department for Environment and Water when undertaking activities within a marine park.

Dated: 18 November 2019

SEAN SLOAN
Executive Director
Fisheries and Aquaculture
Delegate of the Minister for Primary Industries and Regional Development

FISHERIES MANAGEMENT ACT 2007

SECTION 115

Ministerial Exemption ME9903072

TAKE notice that pursuant to section 115 of the *Fisheries Management Act 2007* (the Act), Dr Lachlan McLeay, Research Scientist, SARDI Aquatic Sciences, 2 Hamra Ave, West Beach SA 5024 and licence holders of the Northern Zone Rock Lobster licences listed in Column 2 of Table 1 (the 'exemption holders') and their agents are exempt from section 70 of the Act and regulation 5(a) and clause 18(1)(a) and (b) of Schedule 6 of the *Fisheries Management (General) Regulations 2017*, but only insofar as in the area described in Schedule 1, the exemption holder is permitted to operate rock lobster pots described in Schedule 2 (the 'exempted activity'), subject to conditions specified in Schedule 3, from 19 November 2019 until 30 October 2020, unless varied or revoked earlier.

SCHEDULE 1

Waters of the Northern Zone Rock Lobster Fishery, excluding Sanctuary Zones and Restricted Access Zones of any Marine Park, unless otherwise authorised under the *Marine Parks Act* 2007.

SCHEDULE 2

Batten pot with the following dimensions:

- Rectangle with a maximum dimension >122mm
- single cove top entry fitted with a rigid metal frame rectangular or square in shape with two opposite sides measuring not more than 135 mm
- two escape gaps (escape gap dimensions 280mm L x 57mm H)
- Total weight > 40kg

SCHEDULE 3

- 1. The exempted activity may only be undertaken as part of the research project entitled "Assessing the efficiency of alternative pot designs for the Southern Rock Lobster (Jasus edwardsii) fishery".
- 2. The exempted activity may only occur on the vessels (column 1) endorsed to the relevant licences listed in column 2 of Table 1
- 3. Not more than the maximum number of batten pots as described in column 3 of Table 1 can be used in the exempted activity on a vessel listed in column 1 of Table 1 at any one time.

TABLE 1: PARTICIPATING LICENCE HOLDERS AND MAXIMUM NUMBER OF BATTEN POTS

Column 1 - Vessel	Column 2 – Licence Number	Column 3 – Max Number of Batten Pots	Licence Holder
Celtic Chief	N007	50	Southern Sea Eagles Pty Ltd
Kelynsu	N079	50	Southern Sea Eagles Pty Ltd
Diamantina III	N084	50	Southern Sea Eagles Pty Ltd
Shooting Star	N101	40	Klinkem Pty Ltd, Roger Rowe
Rebecca	N036	10	Rebecca Cray Pty Ltd., Fred Hendry
Regardless	N056	10	Famazos Fishing Operations Pty Ltd., Theophilos Toumazos
Jo Be II	N087	10	Rosslyn Rowe PO Box 12, Port Turton SA 5575
Satori	N009	10	Rowe Fishery Pty Ltd, PO Box 12, Port Turton SA 5575

- 4. The agents who may undertake the exempted activity on behalf of the exemption holders are the registered masters endorsed on the Northern Zone Rock Lobster Fishery licences listed in condition 3.
- 5. Agents must record information from all research pots lifted pursuant to this exemption and paired traditional pots, as instructed by Dr Lachlan McLeay, SARDI Aquatic Sciences. This data must be provided to SARDI as directed.
- 6. Whilst engaged in the exempted activity, the exemption holders or their agents must have in their possession a copy of this notice, and produce that notice to a PIRSA Fisheries Officer upon request.
- 7. The exemption holder or their agent must not contravene or fail to comply with the *Fisheries Management Act 2007*, or any other regulations made under that Act, except where specifically exempted by this notice.

This notice does not purport to override the provisions or operation of any other Act including, but not limited to, the *Marine Parks Act* 2007. The exemption holder and his or her agents must comply with any relevant regulations, permits, requirements and directions from the Department for Environment and Water when undertaking activities within a marine park.

Dated: 18 November 2019

SEAN SLOAN
Executive Director
Fisheries and Aquaculture
Delegate of the Minister for Primary Industries and Regional Development

FISHERIES MANAGEMENT (PRAWN FISHERIES) REGULATIONS 2017

Fishing Run for the West Coast Prawn Fishery

TAKE NOTE that pursuant to regulation 10 of the Fisheries Management (Prawn Fisheries) Regulations 2017, the notice dated 26 March 2019 on page 986 of the South Australian Government Gazette on 04 April 2019 prohibiting fishing activities in the West Coast Prawn Fishery is HEREBY varied such that it will not be unlawful for a person fishing pursuant to a West Coast Prawn Fishery licence to use prawn trawl nets in the areas specified in Schedule 1, during the period specified in Schedule 2, and under the conditions specified in Schedule 3.

SCHEDULE 1

The waters of the West Coast Prawn Fishery.

SCHEDULE 2

Commencing at sunset on 20 November 2019 and ending at sunrise on 4 December 2019.

SCHEDULE 3

- 1. Each licence holder must ensure that a representative sample of catch (a 'bucket count') is taken at least 3 times per night during the fishing activity.
- 2. Each 'bucket count' sample must be accurately weighed to 7kg where possible and the total number of prawns contained in the bucket must be recorded on the daily catch and effort return.
- 3. Fishing must cease if one of the following limits is reached:
 - a. A total of 14 nights of fishing are completed
 - b. The average catch per vessel, per night (for all 3 vessels) drops below 300 kg for two consecutive nights

- c. The average 'bucket count' for all vessels exceeds 240 prawns per bucket on any single fishing night in the Coffin Bay area
- d. The average 'bucket count' for all vessels exceeds 270 prawns per bucket on any single fishing night in the Corvisart Bay area.
- 4. The fleet must nominate a person to provide a daily update by telephone or SMS message to the Prawn Fishery Manager on 0477 396 367, to report the average prawn catch and the average prawn 'bucket count' for all vessels operating in the fishery.
- 5. No fishing activity may be undertaken after the expiration of 30 minutes from the prescribed time of sunrise and no fishing activity may be undertaken before the prescribed time of sunset for Adelaide (as published in the South Australian Government Gazette pursuant to the requirements of the *Proof of Sunrise and Sunset Act 1923*) during the period specified in Schedule 2.

Dated: 18 November 2019

STEVE SHANKS
Prawn Fisheries Manager

Delegate of the Minister for Primary Industries and Regional Development

FISHERIES MANAGEMENT (PRAWN FISHERIES) REGULATIONS 2017

Surveying in the West Coast Prawn Fishery

TAKE notice that pursuant to regulation 10 of the Fisheries Management (Prawn Fisheries) Regulations 2017, the notice dated 26 March 2019, prohibiting fishing activities in the West Coast Prawn Fishery is HEREBY varied such that it will not apply to the holders of a West Coast Prawn Fishery licence issued pursuant to the Fisheries Management (Prawn Fisheries) Regulations 2017 listed in Schedule 1 or their register master insofar as they may use prawn trawl nets in accordance with the conditions of their fishery licence for the purpose of undertaking a prawn survey during the period specified in Schedule 2, subject to the conditions contained in Schedule 3 unless this notice is varied or revoked.

SCHEDULE 1

Licence Number	Licence Holder	Boat Name	Trawl Survey Area
D02	Kontias Developments Pty Ltd	Lincoln Lady	Venus bay

SCHEDULE 2

Commencing at sunset on 18 November 2019 and ending at sunrise on 21 November 2019.

SCHEDULE 3

- 1. The licence holder listed in Schedule 1 or their register master must operate within the trawl survey area nominated in the table in Schedule 1.
- 2. For the purposes of this notice the trawl survey areas cannot include any waters of a habitat protection zone or a sanctuary zone of a marine park established under the *Marine Parks Act 2007*.
- 3. The registered master must keep a 'skippers log' to record catch information during the survey.
- 4. All fish, other than King Prawns, Southern Calamari, Gould's Squid, Scallops, Octopus and Balmain Bugs taken during the exempted activity for survey purposes, are to be returned to the water immediately after capture.
- 5. The licence holders listed in Schedule 1 or their register master must comply with all regulations and conditions that apply to fishing activities undertaken pursuant to their licence, in addition to the conditions imposed by this exemption.
- 6. While engaged in fishing activities or unloading the survey catch, the licence holder listed in Schedule 1 or their register master must have a copy of this notice on board the boat or near his person. This notice must be produced to a Fisheries Officer if requested.
- 7. The licence holders listed in Schedule 1 or their register master must not contravene or fail to comply with the *Fisheries Management Act 2007*, or any other regulations made under that Act except where specifically exempted by this notice.

This notice does not purport to override the provisions or operation of any other Act including, but not limited to, the *Marine Parks Act 2007*. The notice holder and his agents must comply with any relevant regulations, permits, requirements and directions from the Department of Environment, Water and Natural Resources when undertaking activities within a marine park.

Dated: 14 November 2019

STEVE SHANKS
Prawn Fishery Manager
Delegate of the Minister for Agriculture, Food and Fisheries

HOUSING IMPROVEMENT ACT 2016

Rent Control

The Minister for Human Services Delegate in the exercise of the powers conferred by the *Housing Improvement Act 2016*, does hereby fix the maximum rental per week which shall be payable subject to Section 55 of the *Residential Tenancies Act 1995*, in respect of each house described in the following table. The amount shown in the said table shall come into force on the date of this publication in the Gazette.

Address of Premises	Allotment Section	<u>Certificate of Title</u> Volume/Folio	Maximum Rental per week payable
3 Lascelles Avenue, Hove SA 5048	Allotment 163 Deposited Plan 3248 Hundred of Noarlunga	CT 5739/992	\$0.00

Dated: 21 November 2019

CRAIG THOMPSON Acting Housing Regulator and Registrar Housing Safety Authority, SAHA Delegate of Minister for Human Services

HOUSING IMPROVEMENT ACT 2016

Rent Control Revocations

Whereas the Minister for Human Services Delegate is satisfied that each of the houses described hereunder has ceased to be unsafe or unsuitable for human habitation for the purposes of the *Housing Improvement Act 2016*, notice is hereby given that, in exercise of the powers conferred by the said Act, the Minister for Human Services Delegate does hereby revoke the said Rent Control in respect of each property.

Address of Premises	Allotment Section	<u>Certificate of Title</u> Volume/Folio
10 Bennett Street, Maylands SA 5069	Allotment 74 Filed Plan 134825 Hundred of Adelaide	CT4393/237, CT5462/19
24 Coulls Street, Freeling SA 5372	Allotment 200 Deposited Plan 24864 Hundred of Nuriootpa	CT5154/505
Dated: 21 November 2019		CRAIG THOMPSON using Regulator and Registrar sing Safety Authority, SAHA

LAND AGENTS ACT 1994

Exemption

TAKE notice that I, Dini Soulio, Commissioner for Consumer Affairs, as delegate for the Attorney-General, pursuant to section 51 of the Land Agents Act 1994, hereby exempt Tahlia Carusi from compliance with section 8BA(c)(ii)(A) of the Land Agents Act 1994, with respect to offences for which she was convicted on 15 August 2006.

Dated: 15 November 2019

DINI SOULIO Commissioner for Consumer Affairs Delegate for the Attorney-General

Delegate of Minister for Human Services

MAJOR EVENTS ACT 2013

SECTION 6B

2020 Superloop Adelaide 500

PURSUANT to section 6B of the *Major Events Act 2013*, I, David Wickham Ridgway MLC, Minister for Trade, Tourism and Investment declare the 2020 Superloop Adelaide 500 to be held from 20 to 23 February 2020 to be declared a major event.

By virtue of the provisions of the Major Events Act 2013, I do hereby:

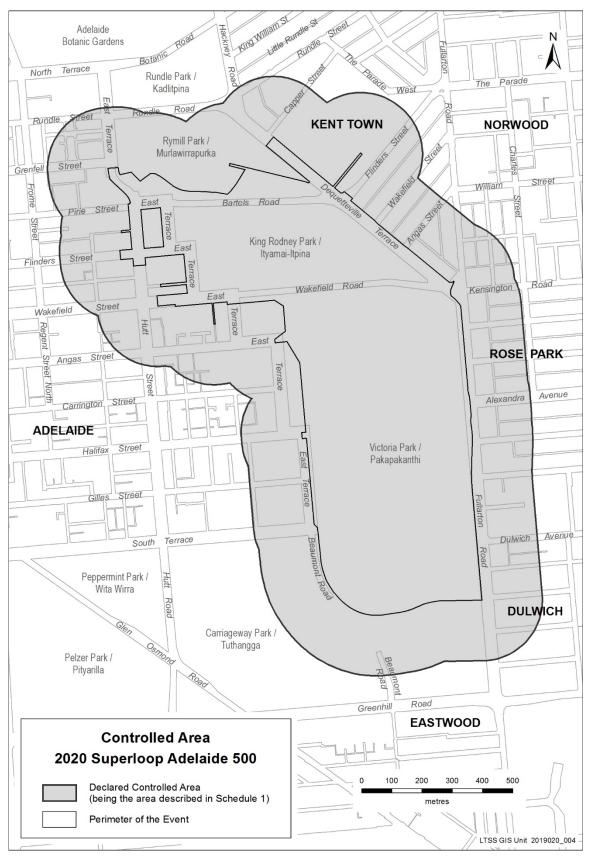
- 1. Specify the period for the event, being 20 to 23 February 2020 inclusive.
- 2. Declare the major event venue to be Rymil Park/Murlawirrapurka (Park 14), King Rodney Park/Ityamai-itpina (Park 15) and Victoria Park/Pakapkanthi (Park 16) and any public place or part of a public place that is within 200 metres of the boundary of these parks.
- 3. Designate the South Australian Tourism Commission to be the event organisers for the event.
- 4. Apply section 8 of the Major Events Act 2013 to the event.
- 5. Apply section 10 of the *Major Events Act 2013* to the event.
- 6. Apply section 11 of the Major Events Act 2013 to the event.
- 7. Apply section 12 of the Major Events Act 2013 to the event.
- 8. Apply section 13 of the Major Events Act 2013 to the event.
- 9. Apply section 14 of the *Major Events Act 2013* to the event by specifying the official title as the 2020 Superloop Adelaide 500 and the official logo as it appears below.



Dated: 18 November 2019

HON DAVID WICKHAM RIDGWAY MLC Minister for Trade, Tourism and Investment

MAP OF CONTROLLED AREA 2020 EVENT



MAJOR EVENTS ACT 2013

SECTION 6B

Santos Tour Down Under

PURSUANT to section 6B of the *Major Events Act 2013*, I, Hon David Wickham Ridgway MLC, Minister for Trade, Tourism and Investment declare the Santos Tour Down Under to be held from 16 to 26 January 2020 to be declared a major event.

By virtue of the provisions of the Major Events Act 2013, I do hereby:

- 1. Specify the period for the event, being 16 to 26 January 2020.
- 2. Declare the 2020 Santos Tour Down Under and its associated events officially organised by the event organiser to be a major event.
 - a. The Santos Tour Down Under consists of:
 - Four days of women's competition racing, namely:
 - a. Ziptrak Stage One
 - b. Novatech Stage Two
 - c. Subaru Stage Three
 - d. Schwalbe Stage Four
 - Schwalbe Classic, which is held on the same day as Schwalbe Stage Four of the women's race
 - Six days of men's competition racing, namely:
 - Ziptrak Stage One
 - b. Novatech Stage Two
 - c. Subaru Stage Three
 - d. Stage Four
 - e. Stage Five
 - f. Be Safe Be Seen Stage Six
 - The associated events officially organised by the event organiser, namely:
 - a. City of Adelaide Tour Village
 - Subaru Breakaway Series, consisting of the Challenge Tour presented by the Advertiser, Mini Tour for Kids and Family Ride
 - c. Team Presentation and Free Concert
 - d. Night riders
- 3. Declare the major event venue to be the men's race routes, women's race routes, Schwalbe Classic race route, City of Adelaide Tour Village and any public place or part of a public place that is within 250 metres from the boundary of the race route or City of Adelaide Tour Village.
- 4. Designate the South Australian Tourism Commission to be the event organisers for the event.
- 5. Apply section 8 of the Major Events Act to the event.
- 6. Apply section 10 of the Major Events Act to the event.
- 7. Apply section 11 of the Major Events Act to the event.
- 8. Apply section 12 of the Major Events Act to the event.
- 9. Apply section 13 of the Major Events Act to the event.
- 10. Apply section 14 of the Major Events Act to the event by specifying the official title as the *Santos Tour Down Under* and *Santos Women's Tour Down Under* and the official logos as they appear below.





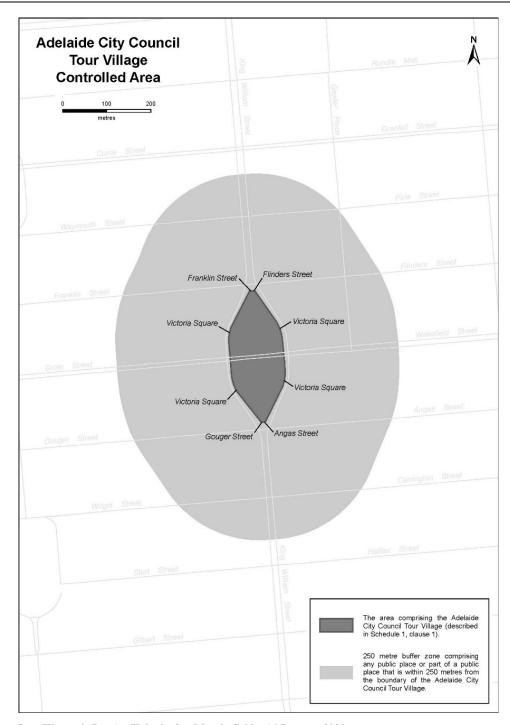
Dated: 23 October 2019

HON DAVID WICKHAM RIDGWAY MLC Minister for Trade, Tourism and Investment

MAPS AND DESCRIPTIONS OF CONTROLLED AREAS 2020 EVENT

City of Adelaide Tour Village

The Adelaide City Council Tour Village comprises the area in Victoria Square in Adelaide bounded as follows: commencing at the point at which the southern boundary of Franklin Street/Flinders Street intersects with the eastern boundary of the portion of road (running generally north-easterly to south-westerly) known as Victoria Square, then south-westerly and southerly along that boundary, then in a straight line by the shortest route across Grote Street to the point at which the southern boundary of Grote Street intersects with the eastern boundary of the portion of road (running generally north-westerly to south-easterly) known as Victoria Square, then southerly and south-easterly along that boundary to its intersection with the northern boundary of Gouger Street/Angas Street, then easterly along that boundary to its intersection with the western boundary of the portion of road (running generally north-easterly to south-westerly) known as Victoria Square, then northern boundary of Wakefield Street intersects with the western boundary of the portion of road (running generally north-westerly to south-easterly) known as Victoria Square, then northerly and north-westerly along that boundary to its intersection with the southern boundary of Franklin Street/Flinders Street, then westerly along that boundary to the place of commencement.

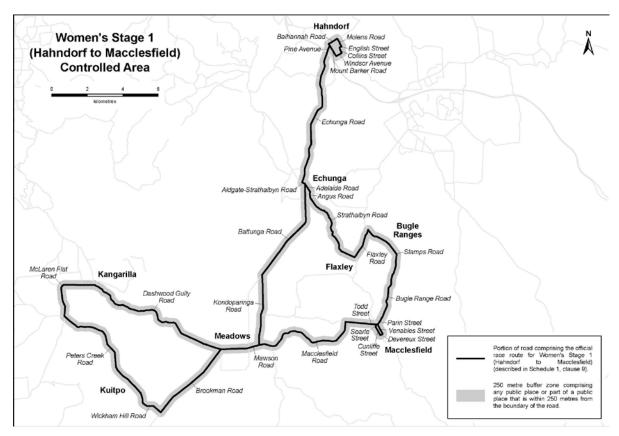


Ziptrak Stage One (Women's Race) – Hahndorf to Macclesfield – 16 January 2020

The official race route for Ziptrak Stage One (women's race) comprises:

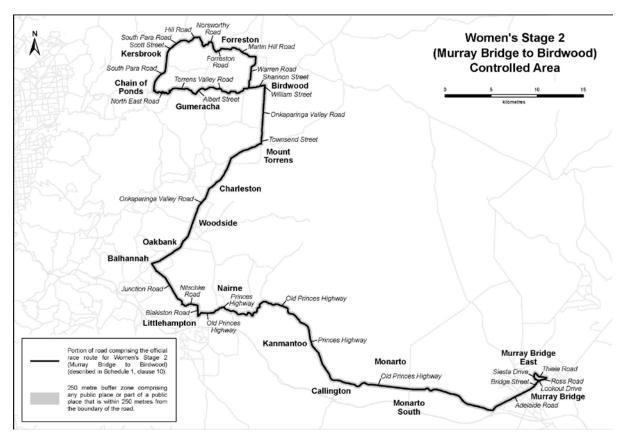
(a) the portion of road commencing at the intersection of Mount Barker Road and Pine Avenue in Hahndorf, then north-westerly along Mount Barker Road to its intersection with Balhannah Road, then north-easterly along Balhannah Road to its intersection with Molens Road, then generally south-easterly along Molens Road to its intersection with English Street, then south-westerly along English Street to its intersection with Collins Street, then generally south-easterly along Collins Street to its intersection with Windsor Avenue, then south-westerly along Windsor Avenue to its intersection with Mount Barker Road, then north-westerly along Mount Barker Road to its intersection with Pine Avenue, then south-westerly along Pine Avenue until it becomes Echunga Road in Hahndorf, then generally south-westerly along Echunga Road to its intersection with Aldgate-Strathalbyn Road, then south-easterly along Aldgate-Strathalbyn Road until it becomes Adelaide Road in Echunga, then south-easterly along Adelaide Road to its intersection with Angus Road, then generally southerly along Angus Road until it becomes Strathalbyn Road in Echunga, then generally south-easterly and generally southerly along Strathalbyn Road to its intersection with Flaxley Road, then generally south-westerly along Flaxley Road to its intersection with Stamps Road, then generally south-westerly along Bugle Range Road until it becomes Parin Street in Macclesfield, then generally south-westerly along Todd Street until it becomes Macclesfield Road in Macclesfield, then generally westerly, generally south-westerly and generally north-westerly along Macclesfield Road in Meadows, then generally north-westerly along Dashwood Gully Road to its intersection with McLaren Flat Road, then

- westerly and generally southerly along McLaren Flat Road to its intersection with Peters Creek Road, then generally southeasterly along Peters Creek Road to its intersection with Wickham Hill Road, then generally south-easterly along Wickham Hill Road to its intersection with Brookman Road, then generally north-easterly along Brookman Road to its intersection with Dashwood Gully Road in Meadows; and
- (b) the portion of road commencing at the intersection of Kondoparinga Road and Mawson Road in Meadows, then generally northerly along Kondoparinga Road to its intersection with Battunga Road, then north-easterly and northerly along Battunga Road to its intersection with Adelaide Road in Echunga; and
- (c) the portion of road commencing at the intersection of Searle Street and Todd Street in Macclesfield, then south-westerly along Searle Street to its intersection with Cunliffe Street, then south-easterly along Cunliffe Street to its intersection with Devereux Street, then north-easterly along Devereux Street to its intersection with Venables Street, then north-easterly along Venables Street to its intersection with Todd Street in Macclesfield.



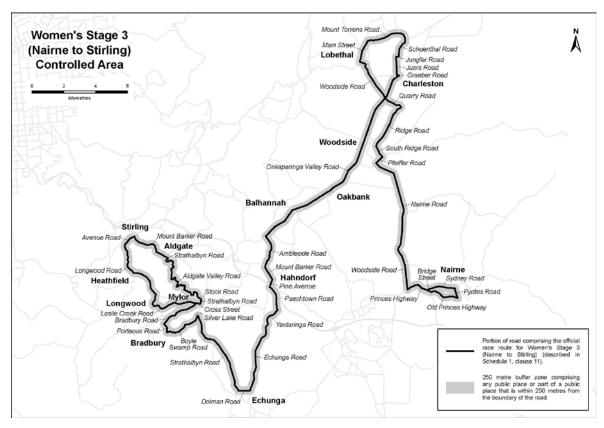
Novatech Stage Two (Women's Race) - Murray Bridge to Birdwood - 17 January 2020

The official race route for Novatech Stage 2 (women's race) comprises the portion of road commencing at the intersection of Lookout Drive and Bridge Street in Murray Bridge East, then generally north-westerly along Lookout Drive to its intersection with Siesta Drive, then generally north-westerly and generally northerly along Siesta Drive to its intersection with Thiele Road, then generally southeasterly along Thiele Road to its intersection with Ross Road, then generally south-westerly along Ross Road to its intersection with Bridge Street, then westerly and generally south-westerly along Bridge Street to its intersection with Adelaide Road, then generally south-westerly along Adelaide Road to its intersection with Old Princes Highway, then generally north-westerly along Old Princes Highway until it becomes Princes Highway in Kanmantoo, then north-westerly along Princes Highway until it becomes Old Princes Highway again in Kanmantoo, then generally north-westerly and generally westerly along Old Princes Highway until it becomes Princes Highway in Nairne, then generally north-westerly and generally south-westerly along Princes Highway until it becomes Old Princes Highway again in Nairne, then generally westerly and south-westerly along Old Princes Highway to its intersection with Blakiston Road, then northerly along Blakiston Road to its intersection with Nitschke Road, then generally westerly along Nitschke Road to its intersection with Junction Road, then generally north-westerly along Junction Road to its intersection with Onkaparinga Valley Road, then generally north-easterly along Onkaparinga Valley Road to its intersection with Townsend Street, then northerly along Townsend Street until it becomes Onkaparinga Valley Road in Mount Torrens, then northerly along Onkaparinga Valley Road until it becomes William Street in Birdwood, then northerly along William Street to its intersection with Shannon Street, then westerly along Shannon Street until it becomes Torrens Valley Road in Birdwood, then generally westerly along Torrens Valley Road until it becomes Albert Street in Gumeracha, then generally westerly along Albert Street until it becomes Torrens Valley Road again in Gumeracha, then generally westerly along Torrens Valley Road to its intersection with North East Road, then generally westerly along North East Road to its intersection with South Para Road, then generally northerly and generally north-easterly along South Para Road until it becomes Scott Street in Kersbrook, then generally north-easterly along Scott Street until it becomes South Para Road again in Kersbrook, then generally north-easterly along South Para Road to its intersection with Hill Road, then generally north-easterly and generally south-easterly along Hill Road until it becomes Norsworthy Road in Forreston, then generally north-easterly and generally south-easterly along Norsworthy Road to its intersection with Forreston Road, then generally north-easterly along Forreston Road to its intersection with Martin Hill Road, then generally south-easterly along Martin Hill Road to its intersection with Warren Road, then generally southerly and generally south-westerly along Warren Road to its intersection with Torrens Valley Road in Birdwood.



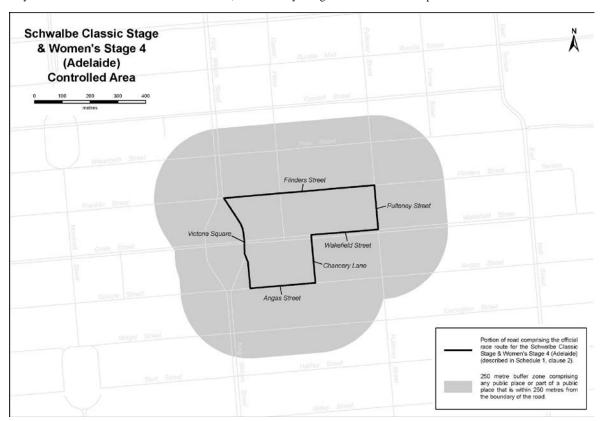
Subaru Stage Three (Women's Race) - Nairne to Stirling - 18 January 2020

The official race route for Subaru Stage 3 (women's race) comprises the portion of road commencing at the intersection of Bridge Street and Princes Highway in Nairne, then north-easterly along Bridge Street to its intersection with Sydney Road, then north-easterly and easterly along Sydney Road to its intersection with Pyrites Road, then south-easterly along Pyrites Road to its intersection with Old Princes Highway, then generally north-westerly along Old Princes Highway until it becomes Princes Highway in Nairne, then generally north-westerly and south-westerly along Princes Highway to its intersection with Woodside Road, then generally north-westerly along Woodside Road to its intersection with Nairne Road, then generally northerly and generally north-westerly along Nairne Road to its intersection with Pfeiffer Road, then north-easterly along Pfeiffer Road to its intersection with South Ridge Road, then generally northwesterly along South Ridge Road to its intersection with Ridge Road, then generally north-easterly along Ridge Road to its intersection with Quarry Road, then generally north-westerly along Quarry Road to its intersection with Woodside Road, then generally north-westerly along Woodside Road to its intersection with Main Street in Lobethal, then generally north-easterly along Main Street to its intersection with Mount Torrens Road, then generally north-easterly along Mount Torrens Road to its intersection with Schoenthal Road, then generally south-westerly and southerly along Schoenthal Road to its intersection with Jungfer Road, then westerly along Jungfer Road to its intersection with Jungfer Road, then easterly along Graeber Road to its intersection with Onkaparinga Valley Road, then generally south-westerly along Onkaparinga Valley Road to its intersection with Ambleside Road, then south-easterly and generally south-westerly along Ambleside Road to its intersection with Mount Barker Road, then south-easterly along Mount Barker Road to its intersection with Pine Avenue, then south-westerly along Pine Avenue to its intersection with Paechtown Road, then generally south-easterly and southerly along Paechtown Road to its intersection with Yantaringa Road, then generally south-westerly and generally southerly along Yantaringa Road to its intersection with Echunga Road, then generally south-westerly and generally southerly along Echunga Road to its intersection with Dolman Road, then westerly along Dolman Road to its intersection with Strathalbyn Road, then generally north-westerly along Strathalbyn Road to its intersection with Silver Lake Road, then south-westerly along Silver Lake Road to its intersection with Boyle Swamp Road, then generally south-westerly and generally westerly along Boyle Swamp Road to its intersection with Porteous Road, then generally northerly and generally northwesterly along Porteous Road to its intersection with Bradbury Road, then generally north-easterly along Bradbury Road to its intersection with Cross Street, then easterly along Cross Street to its intersection with Strathalbyn Road in Mylor, then north-easterly along Strathalbyn Road to its intersection with Stock Road, then north-westerly along Stock Road to its intersection with Aldgate Valley Road, then generally north-westerly along Aldgate Valley Road to its intersection with Strathalbyn Road in Aldgate, then north-westerly along Strathalbyn Road to its intersection with Mount Barker Road, then generally north-westerly along Mount Barker Road to its intersection with Avenue Road in Stirling, then generally south-westerly along Avenue Road until it becomes Longwood Road, then generally southerly and generally south-easterly along Longwood Road to its intersection with Leslie Creek Road, then generally easterly along Leslie Creek Road to its intersection with Cross Street in Mylor.



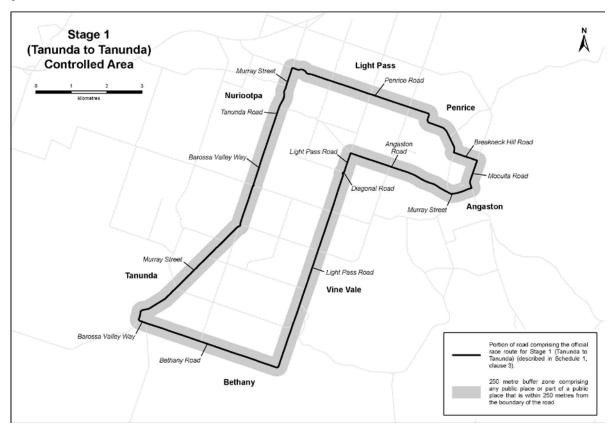
Schwalbe Stage Four (Women's Race) and Schwalbe Classic - Adelaide City Circuit - 19 January 2020

The official race route for the Schwalbe Stage 4 (women's race) and Schwalbe Classic comprises the portion of road commencing in Adelaide at the intersection of Flinders Street and the portion of road (running generally north-westerly to south-easterly) known as Victoria Square, then generally south-easterly and southerly along the portion of road known as Victoria Square to its intersection with Angas Street, then easterly along Angas Street to its intersection with Chancery Lane, then northerly along Chancery Lane to its intersection with Wakefield Street, then easterly along Wakefield Street to its intersection with Pulteney Street, then northerly along Pulteney Street to its intersection with Flinders Street, then westerly along Flinders Street to the place of commencement.



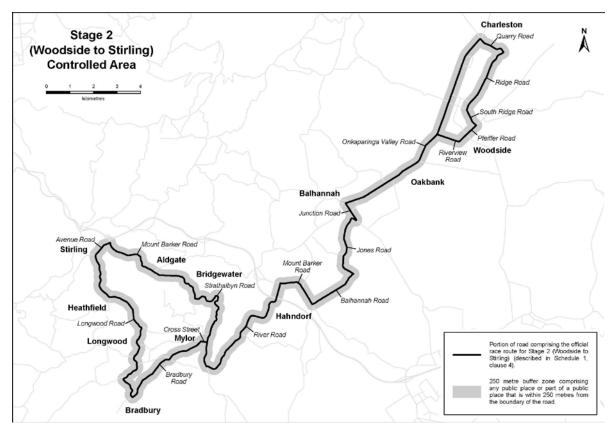
Ziptrak Stage One (Men's Race) - Tanunda to Tanunda - 21 January 2020

The official race route for Ziptrak Stage One (men's race) comprises the portion of road commencing at the intersection of Murray Street in Tanunda and Barossa Valley Way, then south-easterly along Barossa Valley Way to its intersection with Bethany Road, then south-easterly along Bethany Road to its intersection with Light Pass Road, then north-easterly along Light Pass Road to its intersection with Light Pass Road then north-easterly along Light Pass Road to its intersection with Angaston Road, then generally south-easterly along Angaston Road until it becomes Murray Street in Angaston, then generally south-easterly along Murray Street to its intersection with Moculta Road, then north-easterly along Moculta Road to its intersection with Breakneck Hill Road, then north-westerly along Breakneck Hill Road to its intersection with Penrice Road, then generally north-westerly along Penrice Road to its intersection with Murray Street in Nuriootpa, then south-westerly along Murray Street until it becomes Tanunda Road, then south-westerly along Tanunda Road until it becomes Barossa Valley Way, then south-westerly along Barossa Valley Way until it becomes Murray Street in Tanunda, then south-westerly along Murray Street to the place of commencement.



Novatech Stage Two (Men's Race) – Woodside to Stirling – 22 January 2020

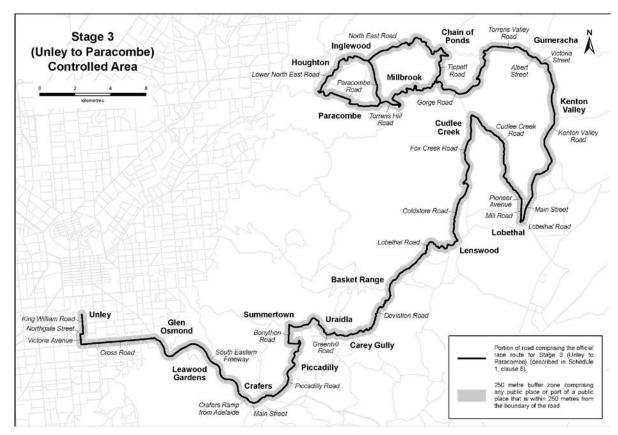
The official race route for Novatech Stage 2 (men's race) comprises the portion of road commencing at the intersection of Riverview Road and Onkaparinga Valley Road in Woodside, then generally north-easterly along Onkaparinga Valley Road to its intersection with Quarry Road, then generally south-easterly along Quarry Road to its intersection with Ridge Road, then generally south-westerly along Ridge Road to its intersection with South Ridge Road, then generally south-easterly along South Ridge Road to its intersection with Pfeiffer Road, then south-westerly along Pfeiffer Road to its intersection with Riverview Road, then south-westerly along Onkaparinga Valley Road to its intersection with Junction Road in Balhannah, then south-easterly along Junction Road to its intersection with Junction Road, then generally south-easterly along Junction Road to its intersection with Balhannah Road, then generally south-westerly along Balhannah Road to its intersection with Mount Barker Road in Hahndorf, then north-westerly and westerly along Mount Barker Road to its intersection with River Road, then generally south-westerly along Strathalbyn Road, then generally northerly and generally north-westerly along Strathalbyn Road to its intersection with Mount Barker Road in Aldgate, then generally north-westerly along Mount Barker Road to its intersection with Avenue Road in Stirling then generally south-westerly along Avenue Road until it becomes Longwood Road, then generally southerly, generally south-easterly along Bradbury Road to its intersection with Cross Street, then easterly along Cross Street to its intersection with Strathalbyn Road in Mylor.



Subaru Stage Three (Men's Race) - Unley to Paracombe - 23 January 2020

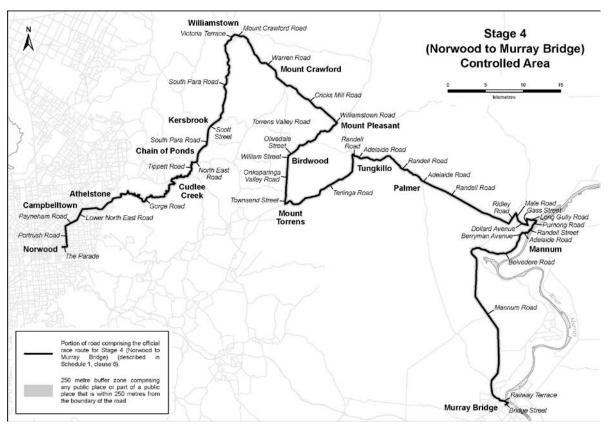
The official race route for Subaru Stage 3 (men's race) comprises -

- the portion of road commencing at the intersection of King William Road and Arthur Street in Unley, then southerly along King William Road to its intersection with Northgate Street, then westerly along Northgate Street to its intersection with Victoria Avenue, then southerly along Victoria Avenue to its intersection with Cross Road, then easterly along Cross Road to its intersection with the South Eastern Freeway, then generally easterly and south-easterly along the South Eastern Freeway to its intersection with the Crafers Ramp from Adelaide, then generally south-easterly along the Crafers Ramp from Adelaide until it becomes Main Street in Crafers, then south-easterly along Main Street to its intersection with Piccadilly Road, then generally easterly and north-easterly along Piccadilly Road to its intersection with Bonython Road, then generally southerly, easterly and northerly along Bonython Road to its intersection with Greenhill Road in Summertown, then generally easterly, generally north-easterly and generally south-easterly along Greenhill Road to its intersection with Deviation Road, then generally easterly and generally north-easterly along Deviation Road to its intersection with Lobethal Road, then generally north-easterly along Lobethal Road to its intersection with Coldstore Road in Lenswood, then generally northerly and northeasterly along Coldstore Road to its intersection with Fox Creek Road, then generally northerly along Fox Creek Road to its intersection with Cudlee Creek Road, then generally south-easterly and generally southerly along Cudlee Creek Road until it becomes Pioneer Avenue in Lobethal, then generally south-easterly along Pioneer Avenue to its intersection with Mill Road then southerly along Mill Road to its intersection with Lobethal Road, then north-easterly along Lobethal Road until it becomes Main Street in Lobethal, then generally north-easterly along Main Street to its intersection with Kenton Valley Road, then generally northerly and generally north-easterly along Kenton Valley Road until it becomes Victoria Street in Gumeracha, then generally westerly and generally north-westerly along Victoria Street to its intersection with Albert Street, then generally north-westerly along Albert Street until it becomes Torrens Valley Road in Gumeracha, then generally northwesterly and generally westerly along Torrens Valley Road to its intersection with Gorge Road, then generally southerly, generally south-westerly and generally westerly along Gorge Road to its intersection with Tippett Road, then generally northerly and generally easterly along Tippett Road to its intersection with North East Road, then generally north-westerly and generally south-westerly along North East Road to its intersection with Lower North East Road, then generally south-westerly along Lower North East Road to its intersection with Paracombe Road, then generally south-easterly and generally northerly along Paracombe Road to its intersection with North East Road in Inglewood; and
- (b) the portion of road commencing at the intersection of Gorge Road and Tippett Road, then generally south-westerly and generally south-easterly along Gorge Road to its intersection with Torrens Hill Road, then generally easterly along Torrens Hill Road to its intersection with Paracombe Road in Paracombe.



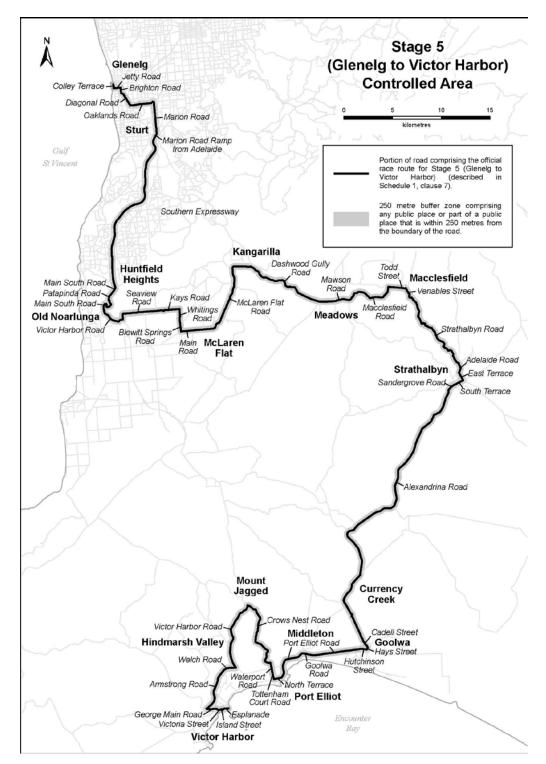
Stage Four (Men's Race) And Challenge Tour - Norwood to Murray Bridge - 24 January 2020

The official race route for Stage 4 (men's race) and Challenge Tour comprises the portion of road commencing at the intersection of Edward Street and The Parade in Norwood, then easterly along The Parade to its intersection with Portrush Road, then northerly along Portrush Road to its intersection with Payneham Road, then north-easterly along Payneham Road to its intersection with Lower North East Road, then north-easterly along Lower North East Road to its intersection with Gorge Road, then generally easterly and generally northeasterly along Gorge Road to its intersection with Tippett Road, then generally northerly and generally easterly along Tippett Road to its intersection with North East Road, then generally north-easterly along North East Road to its intersection with South Para Road, then generally northerly and generally north-easterly along South Para Road until it becomes Scott Street in Kersbrook, then generally north-easterly along Scott Street until it becomes South Para Road again in Kersbrook, then generally north-easterly and generally northerly along South Para Road until it becomes Victoria Terrace in Williamstown, then generally north-easterly along Victoria Terrace to its intersection with Mount Crawford Road, then generally easterly along Mount Crawford Road to its intersection with Warren Road, then generally south-easterly along Warren Road to its intersection with Cricks Mill Road, then generally south-easterly along Cricks Mill Road until it becomes Williamstown Road in Mount Pleasant, then south-easterly along Williamstown Road to its intersection with Torrens Valley Road, then generally south-westerly along Torrens Valley Road until it becomes Olivedale Street in Birdwood, then south-westerly along Olivedale Street to its intersection with William Street, then generally southerly along William Street until it becomes Onkaparinga Valley Road, then generally southerly along Onkaparinga Valley Road until it becomes Townsend Street in Mount Torrens, the southerly along Townsend Street to its intersection with Terlinga Road, then generally north-easterly and generally northerly along Terlinga Road to its intersection with Randell Road, then generally south-easterly along Randell Road until it becomes Adelaide Road in Tungkillo, then generally south-easterly along Adelaide Road until it becomes Randell Road again, then generally easterly and generally south-easterly along Randell Road until it becomes Adelaide Road in Palmer, then south-easterly along Adelaide Road until it becomes Palmer, then south-easterly along Adelaide Road until it becomes Randell Road again, then generally south-easterly along Randell Road to its intersection with Ridley Road, then north-easterly along Ridley Road to its intersection with Male Road, then south-easterly along Male Road to its intersection with Dollard Avenue, then generally south-easterly along Dollard Avenue to its intersection with Gass Street, then generally north-westerly along Gass Street to its intersection with Long Gully Road, then generally south-easterly along Long Gully Road to its intersection with Purnong Road, then generally south-westerly along Purnong Road until it becomes Randell Street in Mannum, then generally south-westerly along Randell Street until it becomes Adelaide Road, then generally westerly along Adelaide Road to its intersection with Berryman Avenue, then southwesterly along Berryman Avenue to its intersection with Belvedere Road, then generally south-westerly and generally westerly along Belvedere Road to its intersection with Mannum Road, then generally westerly, generally southerly and generally south-easterly along Mannum Road to its intersection with Railway Terrace, then generally south-easterly along Railway Terrace to its intersection with Bridge Street, then south-westerly along Bridge Street to its intersection with Swanport Road in Murray Bridge.



Stage Five (Men's Race) – Glenelg to Victor Harbor – 25 January 2020

The official race route for Stage 5 (men's race) comprises the portion of road commencing at the intersection of Anzac Highway and Colley Terrace in Glenelg, then southerly along Colley Terrace to its intersection with Jetty Road, then easterly along Jetty Road to its intersection with Brighton Road, then southerly along Brighton Road to its intersection with Diagonal Road, then south-easterly along Diagonal Road to its intersection with Oaklands Road, then generally easterly along Oaklands Road to its intersection with Marion Road, then southerly along Marion Road to its intersection with the Marion Road Ramp from Adelaide, then south-westerly along the Marion Road Ramp from Adelaide to its intersection with the Southern Expressway, then generally southerly and generally south-westerly along the Southern Expressway to its intersection with Main South Road, then south-westerly along Main South Road to its intersection with Patapinda Road, then generally south-westerly, generally southerly, westerly and northerly along Patapinda Road to its intersection with Main South Road, then generally southerly and generally south-westerly along Main South Road to its intersection with Victor Harbor Road, then southerly and south-easterly along Victor Harbor Road to its intersection with Seaview Road, then generally north-easterly, northerly and easterly along Seaview Road until it becomes Kays Road, then generally easterly along Kays Road to its intersection with Whitings Road, then southerly along Whitings Road to its intersection with Blewitt Springs Road, then southerly along Blewitt Springs Road to its intersection with Main Road, then easterly along Main Road until it becomes McLaren Flat Road in McLaren Flat, then generally easterly and north-easterly along McLaren Flat Road to its intersection with Dashwood Gully Road, then generally south-easterly along Dashwood Gully Road until it becomes Mawson Road in Meadows, then generally easterly along Mawson Road to its intersection with Macclesfield Road, then generally north-easterly, generally south-easterly and generally easterly along Macclesfield Road until it becomes Todd Street in Macclesfield, then easterly along Todd Street to its intersection with Venables Street, then generally south-easterly along Venables Street until it becomes Strathalbyn Road in Macclesfield, then generally southerly and generally south-easterly along Strathalbyn Road to its intersection with Adelaide Road in Strathalbyn, then south-easterly and south-westerly along Adelaide Road to its intersection with East Terrace, then south-easterly along East Terrace to its intersection with South Terrace, then south-westerly along South Terrace to its intersection with Sandergrove Road, then generally south-westerly along Sandergrove Road until it becomes Alexandrina Road, then generally south-westerly, generally southerly and generally south-easterly along Alexandrina Road until it becomes Cadell Street in Goolwa, then south-easterly along Cadell Street until it becomes Hays Street, then south-easterly and south-westerly along Hays Street to its intersection with Hutchinson Street, then westerly along Hutchinson Street until it becomes Port Elliot Road in Goolwa, then westerly along Port Elliot Road until it becomes Goolwa Road in Middleton, then generally westerly along Goolwa Road until it becomes Port Elliot Road again, then generally westerly and generally south-westerly along Port Elliot Road until it becomes North Terrace in Port Elliot, then south-westerly along North Terrace to its intersection with Tottenham Court Road, then north-westerly along Tottenham Court Road to its intersection with Waterport Road, then easterly along Waterport Road to its intersection with Crows Nest Road, then generally north-westerly and generally northerly along Crows Nest Road to its intersection with Victor Harbor Road, then generally south-westerly and generally southerly along Victor Harbor Road to its intersection with Welch Road, then generally south-westerly along Welch Road until it becomes Armstrong Road, then generally south-westerly along Armstrong Road to its intersection with the access road to George Main Road, then south-easterly along that access road to its intersection with George Main Road, then generally south-easterly along George Main Road to its intersection with Victoria Street, then north-easterly along Victoria Street to its intersection with Island Street, then south-easterly along Island Street to its intersection with the Esplanade, then generally easterly along the Esplanade to its intersection with Flinders Parade in Victor Harbor.

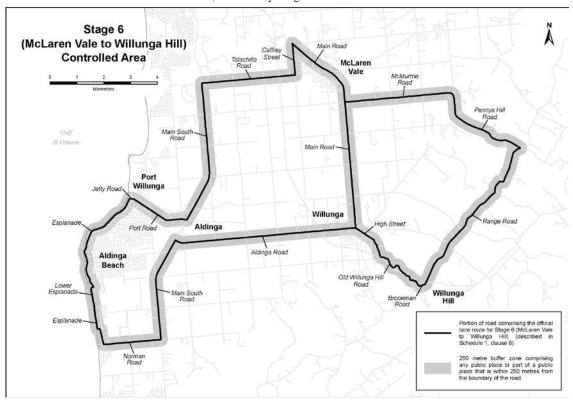


Stage Six (Men's Race) - McLaren Vale to Willunga Hill - 26 January 2020

The official race route for Be Safe Be Seen Stage 6 (men's race) comprises –

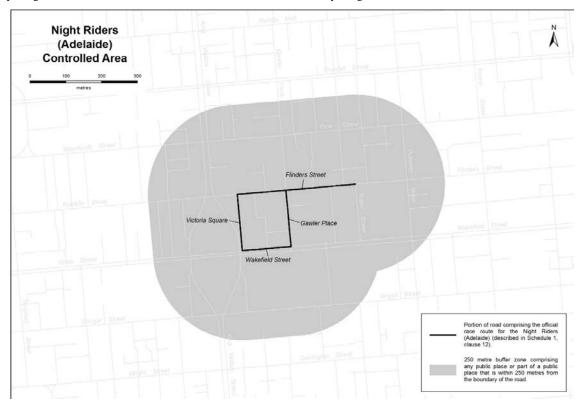
(a) the portion of road commencing at the intersection of Tatachilla Road and Main Road in McLaren Vale, then generally south-easterly and southerly along Main Road to its intersection with Aldinga Road, then westerly along Aldinga Road to its intersection with Main South Road, then south-westerly and southerly along Main South Road to its intersection with Norman Road, then westerly along Norman Road to its intersection with the Esplanade, then generally northerly along the Esplanade until it becomes Lower Esplanade in Aldinga Beach, then generally northerly along Lower Esplanade until it becomes the Esplanade again in Aldinga Beach, then generally northerly and generally north-easterly along the Esplanade until it becomes Jetty Road in Port Willunga, then generally easterly along Jetty Road to its intersection with Port Road, then south-easterly and easterly along Port Road to its intersection with Main South Road, then north-easterly and northerly along Main South Road to its intersection with Tatachilla Road, then easterly along Tatachilla Road to its intersection with Caffrey Street, then northerly along Caffrey Street to its intersection with Main Road in McLaren Vale, then generally south-easterly along Main Road to the place of commencement; and

(b) the portion of road commencing at the intersection of Aldinga Road and High Street in Willunga, then south-easterly along High Street until it becomes Old Willunga Hill Road in Willunga, then generally south-easterly along Old Willunga Hill Road to its intersection with Brookman Road, then north-easterly along Brookman Road to its intersection with Range Road, then generally north-easterly along Range Road to its intersection with Pennys Hill Road, then generally north-westerly and northerly along Pennys Hill Road until it becomes McMurtrie Road in McLaren Vale, then westerly along McMurtrie Road to its intersection with Main Road.



Description of official race route for Night Riders (Adelaide)

The official race route for Night Riders (Adelaide) comprises the portion of road commencing in Adelaide at the intersection of Flinders Street and Roper Street, then westerly along Flinders Street to its intersection with the portion of road (running generally northerly to southerly) known as Victoria Square, then generally southerly along the portion of road known as Victoria Square to its intersection with Wakefield Street, then easterly along Wakefield Street to its intersection with Flinders Street.



MENTAL HEALTH ACT 2009

Determination by the Chief Psychiatrist

NOTICE is hereby given, in accordance with Section 96 of the *Mental Health Act 2009*, that the Chief Psychiatrist has determined, from the date of gazettal that:

Flinders Medical Centre, Flinders Drive, Bedford Park SA 5042

May continue to admit patients subject to Inpatient Treatment Orders to the Margaret Tobin Centre Ward 5J Psychiatric Intensive Care Unit (PICU) subject to the following conditions:

- The ward can admit patients who require short stay PICU care with an anticipated length of stay up to 5 days.
- Patients who require longer admission, or are expected to require a longer admission, can only be admitted following an
 assessment of their needs against the physical condition and capability of the unit. This will be with the approval of the
 Clinical Director of the Mental Health Division of the Southern Adelaide Local Health Network, or the Head of Unit,
 Margaret Tobin Centre.
- Patients who are either subject to an order under Part 8A of the Criminal Law Consolidation Act 1935, or are prisoners (persons committed to a correctional institution pursuant to an order of a court or a warrant of commitment) subject to an Inpatient Treatment Order, will only be admitted for PICU care by exception. This will be after an assessment of their needs against the physical condition and capability of the unit and with the approval of the Clinical Director of the Mental Health Division of the Southern Adelaide Local Health Network, or the Head of Unit, Margaret Tobin Centre.

Dated: 21 November 2019

DR J BRAYLEY Chief Psychiatrist

MENTAL HEALTH ACT 2009

Determination by the Chief Psychiatrist

NOTICE is hereby given, in accordance with Section 96 of the *Mental Health Act 2009*, that the Chief Psychiatrist has determined, commencing from the date of Gazettal:

The determination of James Nash House, 140 Hilltop Drive, Oakden SA 5086, as an Approved Treatment Centre, will be subject to new temporary conditions.

James Nash House may continue to admit acute and subacute patients, subject to Inpatient Treatment Orders or orders under Part 8A of the *Criminal Law Consolidation Act 1935*, to Aldgate and Birdwood wards, subject to the following conditions:

- An assessment of patient needs against the physical condition and capability of the unit must occur before admission and,
 where admission proceeds, this assessment must inform the contents of the patient's treatment and care plan. Admissions will
 only be with the approval of the Clinical Director, Forensic Mental Health Service, Division of Mental Health, Northern
 Adelaide Local Health Network.
- James Nash House must maintain a temporary risk management plan for both wards, which must be approved by the Chief
 Psychiatrist. The plan will address clinical care in the context of the physical condition of the wards and will remain in place
 until remedial works have occurred.

Dated: 21 November 2019

DR J BRAYLEY Chief Psychiatrist

MENTAL HEALTH ACT 2009

Determination by the Chief Psychiatrist

NOTICE is hereby given, in accordance with Section 96 of the Mental Health Act 2009, that the Chief Psychiatrist has determined, commencing from the date of Gazettal, that:

The conditions gazetted on 3 January 2019 applying to the operation of Woodleigh House, Modbury Hospital, 41-69 Smart Road, Modbury SA 5092, are hereby revoked and Modbury Hospital can operate as an Approved Treatment Centre without conditions or limitations.

Dated: 21 November 2019

DR J BRAYLEY Chief Psychiatrist

MINING ACT 1971

Notice is hereby given in accordance with Section 35A(1) of the *Mining Act 1971*, that applications for Mineral Leases over the undermentioned mineral claims have been received:

Applicant: Sibelco Australia Limited

Claim Number: 4370

Location: Sections 330 and 331, Hundred of Caroline—Wye area, approximately 2km west of Donovans

Area: 98.5 hectares approximately

Purpose: Industrial Minerals (Dolomite and Limestone)

Reference: T02969

Applicant: Sibelco Australia Limited

Claim Number: 4371

Location: Allotment 601 Filed Plan 195213 Hundred of Caroline—Wye area, approximately 1.7km southwest

of Donovans

Area: 36.92 hectares approximately

Purpose: Industrial Minerals (Dolomite and Limestone)

Reference: T02970

To arrange an inspection of the proposals at the Department for Energy and Mining, please call the Department on 08 8463 3103.

An electronic copy of the proposals can be found on the Department for Energy and Mining website: http://energymining.sa.gov.au/minerals/mining/public_notices_mining.

In addition, the project was determined a controlled action under the Environmental Protection and Biodiversity Conservation Act 1999 (EPBC Act). The proposals are being assessed under the Bilateral Agreement between the state of South Australia and the Commonwealth of Australia.

Written submissions in relation to this applications are invited to be received at the Department for Energy and Mining, Mining Regulation, Attn: Business Support Officer, GPO Box 320 ADELAIDE SA 5001 or dem.miningregrehab@sa.gov.au by no later than 9 January 2020.

The delegate of the Minister for Energy and Mining is required to have regard to these submissions in determining whether to grant or refuse the applications and, if granted, the terms and conditions on which it should be granted.

When you make a written submission, that submission becomes a public record. Your submission will be provided to the applicant and may be made available for public inspection.

A/Mining Registrar as delegate for the Minister for Energy and Mining Department for Energy and Mining

South Australia

Motor Vehicles (Approval of Motor Bikes and Motor Trikes) Notice 2019 No 4

under the Motor Vehicles Act 1959

1—Short title

This notice may be cited as the *Motor Vehicles* (Approval of Motor Bikes and Motor Trikes) Notice 2019.

2—Commencement

This notice will come into operation on the date of publication in this Gazette.

3—Approved motor bikes and motor trikes

For the purposes of Schedules 2 and 3 of the Motor Vehicles Regulations 2010 and the transitional provisions of the Motor Vehicles Variation Regulations 2005 (No 233 of 2005), the motor bikes and motor trikes specified in Schedule 1 are approved.

Schedule 1—Approved motor bikes and motor trikes

The following are approved:

- All motor bikes and motor trikes built before December 1960 with an engine capacity not exceeding 660ml
- All motor bikes and motor trikes with an engine capacity not exceeding 260 milliliters and a power to weight ratio not exceeding 150 kilowatts per tonne, except the following:

Suzuki RGV250 Kawasaki KR250 (KR-1 and KR1s models) Honda NSR250 Yamaha TZR250 Aprilia RS250

All motor bikes and motor trikes with electric powered engines, with a power output not in excess of 25 kw

Motor bikes and Motor trikes with electric powered engines listed in the table below are approved:

MAKE	MODEL	VARIANT NAME	YEAR(S)	CAPACITY
FONZARELLI	125	125	2014-2015	Electric
ZERO	DS	Zero DS	Unit 2015	Electric
	S	Zero S	Until 2015	Electric

Motor bikes and motor trikes with an engine capacity not less than 261ml and not exceeding 660ml listed in the table below are approved:

MAKE	MODEL	VARIANT NAME	YEAR(S)	CAPACITY
AJP	PR7	PR7	2017	600
AJS	MODEL 18	MODEL 18	pre 1963	497
	MODEL 20	MODEL 20	1955-61	498
APRILIA	Moto 6.5	Moto 6.5	1998-99	649
	M35	SR MAX 300	2012	278
	PEGASO 650	DUAL SPORTS	1994-01	652
	PEGASO 650	OUTBACK	2000-01	652
	PEGASO 650	Factory 650	2007-08	660
	PEGASO 650 I.E.	OUTBACK	2001-02	652
	PEGASO 650 I.E.	DUAL SPORTS	2001-06	652
	SCARABEO 300	VRG	2009	278
	SCARABEO 400	SCARABEO 400	2007	399
	SCARABEO 500	SCARABEO 500	2007-08	460
	SPORTCITY300	SPORTCITY300	2010-12	300
	STRADA 650	ROAD	2006-08	659
	STRADA 650	TRAIL	2006-08	659
	VS (SXV 550)	SXV 550 (VSS-VSL) 14.5kW	2006-08	553
	VS (SXV 450)	SXV 450 (VSR-VSH) 14kW	2006-08	449
	VP (RXV 450)	VPV-VPT-VPH 18.3kW	2006-10	449
	VP (RXV 550)	VPZ- VPX- VPL 20kW	2006-10	553
ASIAWING	LD450	ODES MCF450	2011-13	449
ATK	605	605	1995	598
BENELLI	VELVET DUSK	VELVET DUSK	2003-05	383
	P10	BN 302	2015 on	300
	P18	LEONCINO 500	2017 on	500
	P18	LEONCINO 500 TRAIL	2018 on	500
	P18	BENELLI	2017	500
	P16	TRK502	2017	500
	P16	TRK 502X	2018 on	500
	P25	GT600 RESTRICTED	2014-15	600
	P25	BN 600 RESTRICTED	2013-14	600
	P36	502C	2019	500
BETA	RR E3	RR350	2011	349
	RR E3	RR400	2010-11	398

MAKE	MODEL	VARIANT NAME	YEAR(S)	CAPACITY
	RR E3	RR450	2010-11	449
	RR450	RR450	2008	448
	RR450	RR450	2000-07	448
	RR E3	RR520	2010-11	498
	RR300 2T	RR300 2T	2019	293
	RR350 4T	RR350 4T	2019	349
	RR390 4T	RR390 4T	2019	386
	RR430 4T	RR430 4T	2019	431
	RR480 4T	RR480 4T	2019	478
	RR525	RR525	2008	510
	RR525	RR525	2000-07	510
	FUPA RR E3	RR 2T 300	2012-17	293
	FUPA RR E3	RR350 20 & RR350 15	2016-17	349
	FUPA RR E3	RR390 31 & RR390 16	2016-17	386
	FUPA RR E3	RR430 32 & RR430 17	2016-17	431
	FUPA RR E3	RR480 33 & RR480 18	2016-17	478
	FUPA E5	E5 00	2015	293
	FUPA E5	E8/03	2016/17	293
	BETA	FUPA RR E3	2018	293
	BMA RR	RR350 15	2018	349
	BMA RR	RR390 16	2018	386
	BMA RR	RR430 17	2018	431
	BMA RR	RR480 18	2018	478
	XTRAINER 300 2T	XTRAINER 300 2T	2019	293
BMW	C400	0C09/C400X	2018	350
	C650	C600 SPORT	ALL	647
	C650	C650 GT/Sport	All	647
	F650	FUNDURO	1995-00	652
	F650CS	SCARVER	2002-05	652
	F650CS	SE ROAD	2004-06	652
	F650GS	DAKAR	2000-08	652
	F650GS	F650GS	2000-08	652
	F650ST	F650ST	1998	652
	F650	G650 GS	2009-2016	652
	F650	G650 GS Sertao	2012-2016	652
	G 450 X	G 450 X	2008-10	450
	G650GS	Sertao	All	650
	G310	G310R-0G01	2016-17	313
	G310GS	G310GS-0G02	2016	313
	R45	R45	All	453
	R50	R50	1969	499
	R60	R60	1967	590
	R65	R65	1981-88	650
	R65LS	R65LS	1982-86	650
	R69	R69	1961	600

MAKE BOLWELL	MODEL LM25W	VARIANT NAME FIRENZE	YEAR(S) 2009	CAPACITY 263
BRAAAP	ST	450	2016-17	450
BRP	Can am Ryker	Rotax 600 ACE	2018	599
BSA	A50	A50	1964-70	500
	A65	A65	1966-69	650
	A7	A7	1961	500
	B40	B40	1969	350
	B44	B44	1967-71	440
	B50	B50	1971	495
	B50SS GOLDSTAR	B50SS GOLDSTAR	1971	498
	GOLD STAR	GOLD STAR	1962	500
	LIGHTNING	LIGHTNING	1964	654
	SPITFIRE MKIII	SPITFIRE MKIII	1967	650
	THUNDERBOLT	THUNDERBOLT	1968	499
BUELL	Blast	STREET FIGHTER	2002-07	491
BUG	SEE KYMCO			
BULTACO	ALPINA	ALPINA	1974	350
	FRONTERA	FRONTERA	1974	360
	SHERPA	SHERPA	1974	350
CAGIVA	360WR	360WR	1998-02	348
	410TE	410TE	1996	399
	610TEE	610TEE	1998	576
	650 ALAZZURA	650 ALAZZURA	1984-88	650
	650 ELFANT	650 ELFANT	1985-88	650
	CANYON 500	DUAL SPORTS	1999-06	498
	CANYON 600	DUAL SPORTS	1996-98	601
	RIVER 600	RIVER 600	1995-98	601
	W16 600	W16 600	1995-97	601
CCM	GP Series	GP450-1(A1 30kW)	2015-16	450
	GP Series	GP450-2(A1 30kW)	2015-16	450
CFMOTO	CF 650	CF650NK-LAM	2012-16	649
	CF 650	CF650TK-LAM	2013-17	649
	CF 650 (400NK)	400NK	2016-17	400
	CF 650	650NK-LAM	2016-17	649
	CF650	650MT	2016-17	649
COSSCK	650	Ural	1974	649
DERBI	MULHACEN	MULHACEN	2008	659
	RAMBLA	RA 300	2010	278
DNEPR	K650	K650	1972	650
	K650	K650 DNEPR	1967-74	650
	MT9	MT9	1974	650
DUCATI	400 MONSTER	400 MONSTER	2002	398
	400 SIE	400 S I E monster		398
	400 SS JUNIOR	400 SS	1989-96	398
	400SS	400SS	1992-95	398

MAKE	MODEL	VARIANT NAME	YEAR(S)	CAPACITY
	500SL	PANTAH	1984	499
	500 DESMO	500 Sport Desmo	1978	497
	600 MONSTER	600 MONSTER	1994-01	583
	600 MONSTER	DARK	1998-01	583
	600 S	600 SUPERSPORT	1994-97	583
	600M	600M	1994-01	583
	600SL	PANTAH	1980-84	583
	600SS	600SS	1994-98	583
	620 MONSTER LITE	M620 LITE	2003-07	618
	620 MULTISTRADA LITE	MTS620 24.5Kw	2005-07	618
	659 Monster	Monster 659	All	659
	DM 350	350	pre 85	350
	DM 450	450	pre 85	448
	DM450	DM450	1972	450
	DM500	DM500	1981-84	498
	F3	350 F3	1986-1989	349
	F4	400 F4	1986	400
	M4	M620ie LITE	2003-04	620
	M5	Monster 659	2011	659
	KA (Scrambler)	00AA Sixty2	2015-16	399
	MD	02AU	2017	659
ELSTAR SHINERAY	XY400	WB400 & WB400c	2015-16	397
	XY400	CLASSIC C	2018	397
	XY400	SCRAMBLER C	2018	397
	XY400	CAFÉ RACER	2018	397
	XY400	CAFÉ RACER F	2018	397
ENFIELD	BULLET	CLASSIC	1993-08	499
	BULLET	DELUXE	1993-08	499
	BULLET	ELECTRA ROAD	2006-08	499
	BULLET 350	DELUXE	1988-01	346
	BULLET 350	SUPERSTAR	1988-95	346
	BULLET 350	CLASSIC	1993-01	346
	BULLETT 500	500	1995	499
	BULLET 65	ROAD	2003-04	499
	LIGHTNING	ROAD	2000-08	499
	MILITARY	ROAD	2002-08	499
	TAURAS	DIESEL	2001	325
FANTIC	TZ	EC300	2011-12	300
a.a.a.a	TZ	Gas Gas EC30	2012	300
GAS-GAS	4E (IPA 48807)	EC 30	2018	299
	4E	EC 30	2017	299
	4E	EC25	2017	299
	EC300	SM SUPERMOTARD	2002	299
	EC300	ENDURO	2001-02	299

MAKE	MODEL	VARIANT NAME	YEAR(S)	CAPACITY
	EC400	FSE ENDURO	2002-03	399
	EC450	FSE ENDURO	2003-05	449
	EC450	FSE SUPERMOTARD	2003-08	449
	EC450	FSR ENDURO	2006-08	449
	FS 400	FS40A	2006	398
	FS 450	FS45	2006	443
	FS 500	FS50 (503)	2006-2009	503
	FSE 400	400	2002	398
	FSE 450	450	2003-08	398
	PAMPERA	320 TRAIL	1998-02	333
	PAMPERA	400 TRAIL	2006-08	399
	PAMPERA	450	2007-08	443
	SM400	SUPERMOTARD	2003-08	399
	SM450	SUPERMOTARD	2003-08	443
	TT300	EC300	1998-08	295
	EC ENDURO	EC30	2016-17	299
	CONTACT ES	280 ES	2018	272
GILERA	FUOCO 500	FUOCO 500	2007-13	493
HADI EW	NEXUS 500	NEXUS 500	2003-08	460
HARLEY DAVIDSON	SS350	Sprint	69-1974	350
	XGS SERIES	Street 500 -XG500 16MY	2014-15	494
	XGS SERIES	Street 500	2016-on	494
	XGS SERIES	XG500 17MY	2016-17	494
	TC HARLEY	STREET 500	2017	494
HONDA	600V TRANSALP	600V	1988	583
	BROS	BROS	1992	399
	C70	DREAM	pre 1970	305
	CB300 (FA)	CB300FA	2014-17	286
	CB350	CB350	1969	348
	CB350F	CB350F	1973	325
	CB360	CB360	1973-75	360
	CB400	CB400	1981 -2013	395
	CB400F	CB400F	1975-77	408
	CB400N	CB400N	1981	395
	CB400T	CB400T	1977	408
	CB400 ABS	CB400 ABS	2008–2013	399
	CB450	CB450	1967-75	450
	CB500 FOUR	CB500-FOUR K,K1,K2	1971-73	498
	CB500 TWIN	CB500T	1974-78	498
	CB500F	CB500FA/F	2012-16	471
	CB500X	CB500XA	2013-17	471
	CB550	CB550	1974-78	544
	CB650F	CB650FA-LTD-16ym	2015-2016	649
	CBR650F	CBR650FA-LTD-16ym	2015-2016	649
	CB650	CB650	All	650

MAKE	MODEL CBR500R	VARIANT NAME CBR500RA	YEAR(S) 2012-16	CAPACITY 471
	CBR650R	CBR650R	2019	649
	CBX550	CBX550F	1982-85	572
	CX500	CX500	1979	500
	CMX500A	CMX500A 2017YM	2016-17	471
	CJ360	CJ360	1976	356
	CL450	CL450	1965-77	444
	CRF150	150R/RB	All	149
	CRF400R	CRF400R	2013	399
	CRF450L	CRF450L	2018	449
	CRF450X	CRF450X	2005-09	449
	CX500	CX500	1977-82	495
	DEAUVILLE	NT650V	2002-06	647
	CBR300R	CBR300R	2014-15	286
	CBR300R	CBR300RA	2014-15	286
	Fortza 300	NSS300 Forza	All	279
	FJS400A	SW-T400	2009	399
	FT500	FT500	1984	498
	FTS600D	SILVERWING	2006-08	582
	GB400	GB400	All	399
	GB500	GB507	1987-91	498
	GL400	GL400	1985	396
	NF02	SH300	2009	279
	NSS300	NSS300	2013	279
	NT400 NT650V	NT400 DEAUVILLE	1989-92 2003-06	400 647
	NTV650	REVERE	1989-92	647 647
	NX 650	DOMINATOR	1989-92	644
	PCX150	PCX150	153	044
	REVERE	REVERE	1990	647
	SL350	SL350	1972	348
	OBI RVF400 VFR400	OBI RVF400 Otobai import model only	All	400
	Steed	steed	2002	398
	VT400	VT 400	All	398
	VT400C	SHADOW	2009	399
	VT500	VT500	1983-87	491
	VT600C	VT600C	1993-00	583
	VT600C	SHADOW VLX	1988-2008	583
	XBR500	XBR500	1986-89	499
	XBR500SH	XBR500	1986-89	499
	XL350	XL350	1984-87	339
	XL500	XL500	1979-84	498
	XL600R	XL600R	1984-87	589
	XL600RMG	XL600RMG	1986-88	591
	XL600VH	TRANSALP	1987-89	583

MAKE	MODEL	VARIANT NAME	YEAR(S)	CAPACITY
	XL650V	TRANSALP	2002-08	647
	XL650	TRANSALP	2005	647
	XR250	XR250R	All	
	XR350	XR350	1983	339
	XR350R	XR350R	1983-84	339
	XR350R	XR350R	1985-86	353
	XR400	XR400	1996-08	397
	XR400 MOTARD	XR400M	1996-08	397
	XR400R	XR400R	1996-08	397
	XR500R	XR500R	1983-84	498
	XR600R	XR600R	1985-00	591
	XR650L	XR650L/ XR650R	2001-06	644
	XR650R	XR650R Kss and Mss (only)	2004-05	649
	XR650R	XR650R (Australian version only)	1999-2001	649
	CRF450L	CRF450L2019YM	2018	449
HUNTER	DD350E-6C	DAYTONA	2010-13	320
	DD350E-6C	SPYDER	2010-13	320
	DD350E-2	BOBBER	2011-13	320
HUSABERG	FE350	ENDURO	All	350
	FE400	ENDURO	All	399
	FE450	ENDURO	2008-14	449
	FE501E	ENDURO	1997-12	501
	FE501	ENDURO	2012-14	510
	FE570	ENDURO	2008-10	565
	FE600E	ENDURO	1997-00	595
	FE650E	ENDURO	2004-08	628
	FE650E	ENDURO	2000-04	644
	FS450E	ENDURO	2004	449
	FS450	SUPERMOTARD	2008-10	449
	FS570	SUPERMOTARD	2009-10	565
	FS650C/E	SUPERMOTARD	2004-08	628
	FS650E	SUPERMOTARD	2002-04	644
	TE300	TE Series	2010-14	293
	FE01	FE450 MY05 (Ab)	2004	449
	FE01	FS650 MY05 (Db)	2004	628
HUSQVARNA	300WR	WR300	2008-12	298
	310TE	TE310 A3	2009-13	303
	310TE	TE310 A2	2008-10	298
	350TE	TE350	1995	349
	400SM	SUPERMOTARD	2002-04	400
	400TE	ENDURO	2000-01	400
	410TE	ENDURO	1998-00	400
	410TE	ENDURO	1994-97	415
	450SM/R/RR	SUPERMOTARD	2003-08	449

MAKE	MODEL	VARIANT NAME	YEAR(S)	CAPACITY
	450TC	MOTOCROSS	2001-08	449
	450TE	ENDURO	2001-07	449
	450TE-IE	ENDURO	2007-08	449
	450TXC	TRAIL	2007-08	449
	A6 SMR 449	A600AB	2010-12	450
	A6 TE 449	A600AATE449	2010-13	450
	A6 SMR 511	A601AB	2010-12	478
	A6 TE 511	A601AATE511	2010-13	478
	A6 SMR 511	A602AB	2012	478
	A8	0H11B 35kW	2013	652
	510SM	SUPERMOTARD	2006-10	501
	510TC	MOTOCROSS	2004-07	501
	510TE	ENDURO	1986-2008	510
	510TE-IE	TE510IE	2008	510
	570TE	570TE(RP)	2000	577
	610SM	SUPERMOTARD	2000-08	577
	TE610	TE610(RP), dual sports	2000 on	577
	AE430	ENDURO	1986-88	430
	SMS630	A401AB SMS630	2010-on	600
	SMR449	SMR449	2011	449.6
	SMR511	SMR511	2012	447.5
	TE	TE300	2014 on	298
	TE	TE300	2016-17	293
	FE	FE350	2014-17	350
	FE	FE450	2014 on	449
	FE	FE450	2016-17	450
	FE	FE501	2014 on	501
	FE	FE501	2016-17	510
	TE449	Enduro 2014	2013	449.6
	TE510 (A2)	Enduro 2013	2006-2013	477.5
	TE630	A401AA TE630	2010-on	600
	TR650	TR650 Terra	2013	652
	WR260	ENDURO	1990-91	260
	WR300	ENDURO	2010-13	293
	WR360	ENDURO	1991-03	349
	WR400	ENDURO	1984-88	396
	WR430	ENDURO	1988	430
	Pilen Series	VP 401	2018	373
	Pilen Series	SP 401	2018	373
HYOSUNG	GT650 EFI	GT650EFI Lams	All	647
	GT650R EFI	GT650R EFI Learner	All	647
	GV650C/S	Lams model	All	647
INDIAN	VELO	VELO	1969	500
JAWA	350	350	1974	350
	634 ROAD	634 ROAD	1984-85	343

MAKE	MODEL	VARIANT NAME	YEAR(S)	CAPACITY
	638 ROAD	638 ROAD	1985-86	343
JONWAY	MALIBU	MALIBU 320	2012	320
KAWASAKI	EN400	Vulcan	1986	400
	EN450	450LTD	1985-87	454
	EN500	Vulcan	1990-02	500
	ER-5	ER500	1999-06	498
	ER-6NL ABS	ER-6nl ABS learner model	2012-2016	649
	ER-650C	ER-6nL	2009	649
	ER-650C	ER-6nL ABS	2009-11	649
	ER650H	ER650H LAMS (Z650L)	2016-17	649
	ER650H	ER659K LAM (Z650L)	2019	649
	EX300A (Ninja 300)	EX300B Ninja/ special (A&B)	2012-16	296
	ER300B	ER300B (Z300 ABS)	2015	296
	EX400	GPX 400R	1987-94	399
	EX400G	Z400 and ER400D	2019	399
	EX650F	Ninja 650L (2012)	2011	649
	Ninja 650 L model	Ninja 650RL	2009	649
	Ninja 650	Ninja 650RL ABS	2009-11	649
	Ninja 650	Ninja 650L ABS	2011-16	649
	EX650K (LAMS)	Ninja 650 L	2016- current	649
	GPZ550	GPZ550	1981-90	553
	GT550	Z550	1984-88	553
	KL600	KLR600	1984-87	564
	KL650	KLR650	1987-99	651
	KLE500	DUAL SPORTS	1992-08	498
	KLE300C	KLE300C VERSYS-X 300	2017	295
	KLR600	KL600	1984-87	564
	KLR650E	KL650E	1987-2012	651
	KL650E	KLR650	2013-2016	651
	KLX150	KLX150E/KLX150 L	All	
	KLX300R	KLX300R	1996-04	292
	KLX400	KLX400	2003	400
	KLX450R	KLX450R	2007-16	449
	KLX650	KLX650	1989-95	651
	KLX650R	ENDURO	1993-04	651
	KZ400	KZ400	1974-84	398
	KZ440	KZ440	1985	443
	KZ500	KZ500	1979	497
	KZ550	KZ550	1986	547
	LE650D	Versys 650L ABS	2010	649
	LE650D	Versys 650L ABS	2011-14	649
	LTD440	LTD440	1982	443
	LX400	LX400 Eliminator	1989	398

MAKE	MODEL S2	VARIANT NAME	YEAR(S) 1972	CAPACITY
		S2		346
	S3	S3	1974	400
	KLE500	KLE500	1992-2008	498
	KLE650F	Versys 650L ABS KLE650F ABS L & ABS	2014-17	649
	KLE650F	L MY17	2016-17	649
	EN650B	Vulcan S ABS/ABS L	2014- current	649
	EN650B	EN650E ABS L 1&2	2016-17	649
	W400	EJ400AE	2006-09	399
	Z400B2	KZ400B2	1979	398
	Z400D	KZ400D	1975	398
	Z500	Z500	1980	498
	EX400G	KAWASAKI	2018	399
	ZR550	ZEPHYR	1991-99	553
	ZZR400	ZZR400	1991	399
	ZZR400	ZZR400	1992	399
KTM	2T-EXC	300 EXC	2012-2017	293
	300 exc	300exc	All	300
	390 Duke	390 Duke	All	390
	125 EXC	125 EXC	All	125
	300EXC	ENDURO	84-2011	293
	300EXC-E	ENDURO	2007-08	293
	300GS	ENDURO	1990-95	280
	350EXC-F	ENDURO	2011-on	347
	350EXC Special-R	ENDURO	2005-06	350
	360EXC	ENDURO	1996-98	360
	380EXC	ENDURO	2000	368
	RC390	RC390	all	390
	4T-EXC RACING	350 EXC-F	2012-2016	350
	4T-EXC RACING	450 EXC	2012-2016	449
	4T-EXC RACING	500 EXC	2012-2016	510
	400EXC	ENDURO	2008-11	393
	400GS	ENDURO	1993-99	400
	400SC	400SC	1996-98	400
	400TE	400TE	2001	400
	450EXC	ENDURO	2002-07	448
	450EXC	ENDURO	2005-11	449
	450EXC	ENDURO	2011-on	449
	500EXC	ENDURO	2011-on	510
	500GS	ENDURO	1984-91	553
	510EXC	ENDURO	1999-02	510
	520EXC	ENDURO	2000-02	510
	525EXC	ENDURO	2002-05	510
	525EXC-R	ENDURO	2005-07	510
	530EXC	ENDURO	2008-11	510

THE SOUTH AUSTRALIAN GOVERNMENT GAZETTE

MAKE	MODEL	VARIANT NAME	YEAR(S)	CAPACITY
	600 ENDURO	ENDURO	1987-93	553
	600 ENDURO	ENDURO	1989-90	553
	INCAS 625SMC	625SMC	2004	609
	640 4T -EGS	640 LC4-EMY04	2004-05	625
	640 4T -EGS	640 LC4-MY05	2004-05	625
	660 SMC	4T-EGS	2004 03	654
	Freeride	Freeride (MY12 on)	2012	350
	IS DUKE	390 DUKE (C3)	2013	373
	Rally	450 RALLY	2017	449
	Rally	690 RALLY	2017	654
	IS RC	RC 390	2016-17	373
KYBURZ	DXP	KYBURZ	2017	
KYMCO	All model	All models		under 300
	V2	downtown 350i (V23010- V23000)	2015-16	321
	X-Town	KS60A (300i)	2016-17	276
LAMBRETTA	All model	Lambretta	pre 2008	under 660
LARO	DD350E-6C	Pro Street 350	2011	320
	SPT series	SPT350	2011	320
LAVERDA	500	500	1979	497
LIFAN	All model	All models	2009-10	under 300
LIFENG	Regal Raptor	CRUISER 350	2011	320
MAICO	Enduro	500E	1984-88	488
MATCHLESS	G12	G12	pre 1966	646
	G80	HARRIS	1988-90	494
MOT	G80	G80	pre 1963	497
MCI	All models	All models under 250	all	250
MBK	FALCONE	YAMAHA XT660R/X	2005-08	660
MONTESA	COTA 330 COTA 335	TRIAL TRIAL	1985-86 1986-88	328 327
	COTA 348T	TRIAL	1984-87	305
	COTA 350	TRIAL	1984-85	349
MOTO GUZZI	350 GT	350 GT	1992	350
11010 00221	Falcone	Falcone	1972	498
	V35	V35	1977-90	346
	V50	V50	1977-79	490
	V50	Monza	1980-85	490
	V65	V65	1982-94	643
	V65	Lario	1984-89	643
MOTO MORINI	3.5 ROAD	3.5 ROAD	1984-85	344
	350 SPORT	350 SPORT	1974-85	344
	500 CAMEL	TRAIL	1984-86	479
	500 SEI	500 SEI	1984-85	479
	500 STRADA	500 STRADA	1977-85	479
MUZ	BAGHIRA	ENDURO	1999-02	660

MAKE	MODEL	VARIANT NAME	YEAR(S)	CAPACITY
	MASTIFF	SUPERMOTARD	1999-02	660
	SKORPION	REPLICA	1998-02	660
	SKORPION	SPORT	1998-02	660
	SKORPION	TRAVELLER	1998-02	660
	SKORPION	TOUR	1998-02	660
MV AGUSTA	350	350	1972-76	349
NORTON	650SS	650SS	1961-68	650
	ES2	ES2	pre 1963	490
	MANXMAN	b	1961	650
	MODEL 50	MODEL 50	1933-63	348
	MODEL 88	DOMINATOR	pre 1966	497
	NAVIGATOR	NAVIGATOR	1964	350
OZ TRIKE	FUN 500	FUN 500	pre 2008	500
PANTHER	MODEL 100	600	pre 1963	598
	MODEL 120	650	pre 1966	645
PEUGEOT	GEOPOLIS	AEAA	2007-08	399
	SATELIS	AEAA	2007-08	399
	SATELIS	AFAA	2007-08	493
	X1	AA	2018	399
PGO	All models	All models under 220	All	220
PIAGGIO	All Models	All models	2010-17	under 350
	PSI M59 (MP3 400)	M59101 (400ie RL)	2006-08	399
	PSI M52	M52101 XEVO 400ie	2006-08	399
QJ MOTORCYCLES	BJ60	BJ60	All	600
	P25	BJ600	All	600
RICKMAN	650	Triumph	1964	649
RIYA	RY300T (RY)	RY300T	2012-15	288
ROYAL ENFIELD	All models under660	All models under 660	till 2014	
	CNEX	CNEG	2018	648
	CNEX	CNEH	2018	648
	CNEX	CNEG (CONTINENTAL GT 650)	2018-19	648
	CNEX	CNEH (INTERCEPTOR GT 650)	2018-19	648
	UMI CONTINENTAL	CONTINENTAL GT	2015	535
	UMI BULLET	U3S	2015-19	346
	UMI BULLET	BULLET 500 CKE	2015-19	499
	D4A5C	Himalayan	2016-2019	411
RS HONDA	XR400M	MOTARD	2005-08	397
RUDGE WHITWORTH	650	Rudge	pre 1961	650
SHERCO	S4	ENDURO 450	2007-2010	448
	S4	ENDURO 510	2007-2010	510
	S4	ENDURO 300	2010	290

SUZUKI AN400 BURGMAN 2008-14 400 AN 400 AN 400 2016-17 400 AN 650 BURGMAN 2002-15 638 Burgman 650 Burgman 650 All 638 Burgman 400ABS Burgman 400ABS All 400 DR350 All 1991-98 349 DR400 DR400 1999 400 DR500 All 1998-84 498 DR600R DR600R 1985-90 598 DR650 All 1990-08 644 DR650S DR650SE DR7250 All 249 DR-Z250 DR-Z250 All 249 DR-Z400E DR.Z400E All 398 DR-Z400E DR.Z400E All 398 DR-Z400S DR-Z400S DR-Z400S 2005-14 398 DR-Z400S DR-Z400S DR-Z400S 2005-17 398 DR500 All 2013-2014 645 DL650 AUE & DL650X AUE	MAKE	MODEL S6	VARIANT NAME 300 2ST	YEAR(S) 2016-17	CAPACITY 293
AN 400 AN 400 2016-17 400 AN650 BURGMAN 2002-15 638 Burgman 650 Burgman 650 All 638 Burgman 400ABS Burgman 400ABS All 400 DR350 All 1991-98 349 DR400 DR400 1999 400 DR500 All 1981-84 498 DR600R DR600R 1985-90 598 DR650 All 1990-08 644 DR650SE DR650SE 1997-19 644 DR-2250 DR-2250 All 249 DR-2400E DR-2400E All 398 DR-2400S DR-2400S 2005-14 398 DR-2400S DR-2400S 2005-14 398 DR-2400S DR-2400S 2005-17 398 V-Strom 650 XT learner approved V-Strom 2013-2014 645 DL650 AUE & V Strom 2013-2014 645 DL650 AUE & DL650X AUE (17my) SVF650 (Market name-Gladius) SV650-3 SV650 UA 2015-2017 645 GN400 GN400 1980-81 400 GR650 All 1983-88 651 GS400 GS400 1976-82 400 RMX450 (market name RMX450 2014-15 449 GS500E GS500E 1976-99 492 GS500F GS500F 2003-13 487 GS500 GS500 GS500 2000-13 487 GS500 GSS400 F 1981-94 GSX400 F 1	CHZHZI				
Burgman 400ABS Burgman 650 All 638 Burgman 400ABS Burgman 400ABS All 400 DR350 All 1991-98 349 DR400 DR400 1999 400 DR500 All 1981-84 498 DR600R DR600R 1985-90 598 DR650 All 1990-08 644 DR650SE DR650SE 1997-19 644 DR-Z250 DR-Z250 All 249 DR-Z400E DR-Z400E All 398 DR-Z400S DR-Z400S 2005-14 398 DR-Z400S DR-Z400S 2005-17 398 DR-Z400SM DR-Z400SM 2005-17 398 DL650AUE V-Strom 650 XT learner approved 2013-2014 645 DL650 DL650 AUE & DL650X AUE (17my) 2016-17 645 SVF650 (Market name-Gladitus) SV650-3 SV650 UA 2015-2017 645 GS400 GS400 1976-82 400 RMX450 GR400 1980-81 400 GR550 All 1981-89 450 GS500 GS500 2000-13 487 GS550 All 1977-82 549 GSX400 F 1981-04 398 GSX400 F 1981-04 398 GSX400 F 1981-04 398 GSX400 F 1981-04 398 GSX650F GSX650/FU 2008-12 656 GT380 GT380 1973-78 380 GT500 GT500 1976-78 500 GT500 GT500 1976-78 500 GT500 GT550 1973-78 550 KATANA 550 KATANA 550 1981-83 550 LS650 SAVAGE 1986-89 652 PE400 PE400 1980-81 400 RE5 ROTARY 1974 500	SUZUKI				
Burgman 650 Burgman 650 All 638 Burgman 400ABS Burgman 400ABS All 400 DR350 All 1991-98 349 DR400 DR400 1999 400 DR500 All 1991-98 449 DR500 All 1991-08 644 DR650 All 1990-08 644 DR650SE DR650SE 1997-19 644 DR650SE DR50SE 1997-19 644 DR-Z400E DR-Z400E All 398 DR-Z400S DR-Z400S 2005-14 398 DR-Z400S DR-Z400S 2005-17 398 DR-Z400SM DR-Z400SM 2005-17 398 DL650AUE V-Strom 650 XT learner approved 2014-15 645 DL650 Market anne-Gladius SVF650 UVA 2015-2014 645 SVF650 (Market anne-Gladius) SVF650 UVA 2009-2014 645 GS400 GS400 1980-81 400 GR650					
Burgman 400ABS Burgman 400ABS All 400 DR350 All 1991-98 349 DR400 DR400 1999 400 DR500 All 1981-84 498 DR600R DR600R 1985-90 598 DR650 All 1990-08 644 DR650SE DR650SE 1997-19 644 DR-Z250 DR-Z250 All 249 DR-Z400E DR-Z400E All 398 DR-Z400S DR-Z400SM 2005-14 398 DR-Z400SM DR-Z400SM 2005-17 398 DL650AUE V-Strom 650 XT learner approved 2014-15 645 DL650 DL650 AUE & DL650X AUE (17my) 2016-17 645 AUE (17my) SVF650 (Market name-Gladius) SV650-3 SV650 UA 2015-2017 645 GN400 GN400 1980-81 400 GR650 All 1983-88 651 GS400 GS400 1976-82 400 RMX450 (market name RMX450Z) GS450 All 1981-89 450 GS500 GS500 2000-13 487 GS500 GS500 2000-13 487 GS500 GS500 2000-13 487 GS500 GS500 2003-13 487 GS500 GS500 2003-13 487 GS550 All 1977-82 549 GSX400 F 1981-04 398 GSX400 F 1981-04 398 GSX400 F 1981-04 398 GSX650F GSX650/FU 2008-12 656 GT380 GT380 1973-78 550 KATANA 550 GT550 1973-78 550 KATANA 550 KATANA 550 1981-83 550 LS650 SAVAGE 1986-89 652 PE400 PE400 1980-81 400 RE5 ROTARY 1974 500					
DR350 All 1991-98 349 DR400 DR400 1999 400 DR500 All 1981-84 498 DR600R DR600R 1985-90 598 DR650 All 1990-08 644 DR650SE DR650SE 1997-19 644 DR-Z250 DR-Z250 All 249 DR-Z400E DR-Z400E All 398 DR-Z400S DR-Z400S 2005-14 398 DR-Z400SM DR-Z400SM 2005-17 398 DR-Z400SM DR-Z400SM 2005-17 398 DL650AUE V-Strom 650 XT learner approved 2014-15 645 DL650 AUE (17my) 2013-2014 645 DL650 Market name-Gladius) SV650-3 SV650 UA 2015-2017 645 GN400 GN400 1980-81 400 GR650 All 1983-88 651 GS400 GS400 1976-82 400 RMX450 (market name RMX450Z) GS450 All 1981-89 450 GS500E GS500E 1976-99 492 GS500F GS500E 1976-99 492 GS500F GS500F 2003-13 487 GS500 GSR400 DF7-82 549 GSX400 F 1981-84 398 GSX650F GSX650 FU 2008-12 656 GT380 GT380 GT380 1973-78 550 KATANA 550 KATANA 550 1981-83 550 LS650 Boulevard S40 2015-17 652 LS650 SAVAGE 1986-89 652 PE400 PE400 1980-81 400 RE5 ROTARY 1974 500		· ·	· ·		
DR400 DR400 1999 400 DR500 All 1981-84 498 DR600R DR600R 1985-90 598 DR650 All 1990-08 644 DR650SE DR650SE 1997-19 644 DR-7250 DR-7250 All 249 DR-7400E DR-7400E All 398 DR-7400S DR-7400S 2005-14 398 DR-7400S DR-7400S 2014-15 645 All DL650 All 2015-2017 645 GN400 GN400 1980-81 400 GR650 All 1983-88 651 GS400 GS400 1976-82 400 RMX450 CMARRET All 1981-89 450 GS450 GS500 2000-13 487 GS500 GS500 2000-13 487 GS500 GS500 2003-13 487 GS500 GS600 2006-08 398 GSX400 F 1981-04 398 GSX400 F 1981-04 398 GSX400 F 1981-04 398 GSX400 F 1981-04 398 GSX400 GT500 1976-78 500 GT550 GT550 1973-78 380 GT550 GT550 1973-78 550 KATANA 550 KATANA 550 1981-83 550 LS650 Boulevard S40 2015-17 652 LS650 SAVAGE 1986-89 652 PE400 PE400 1980-81 400 RE5 ROTARY 1974 500		· ·	•		
DR500					
DR600R DR600R 1985-90 598 DR650					
DR650 All 1990-08 644 DR650SE DR650SE 1997-19 644 DR-Z250 DR-Z250 All 249 DR-Z400E DR-Z400E All 398 DR-Z400S DR-Z400S 2005-14 398 DR-Z400SM DR-Z400SM 2005-17 398 DL650XAUE DL650 KT learner approved 2014-15 645 DL650 DL650 AUE & DL650X AUE & DL650X AUE (17my) 2013-2014 645 SVF650 (Market name-Gladius) SVF650 U/UA 2009-2014 645 SV650-3 SV650 UA 2015-2017 645 GN400 GN400 1980-81 400 GR650 All 1983-88 651 GS400 GS400 1976-82 400 RMX450 (market name RMX450Z) RMX450 2014-15 449 GS450 All 1981-89 450 GS500E GS500E 2000-13 487 GS500E GS500F 2003-13 487					
DR650SE DR650SE 1997-19 644 DR-Z250 DR-Z250 All 249 DR-Z400E DR-Z400E All 398 DR-Z400S DR-Z400S 2005-14 398 DR-Z400SM DR-Z400SM 2005-17 398 DR-Z400SM DR-Z400SM 2005-17 398 DL650XAUE V-Strom 650 XT learner approved 2014-15 645 DL650 DL650 AUE & DL650X AUE (17my) 2016-17 645 SVF650 (Market name-Gladius) SV650 UA 2015-2017 645 GN400 GN400 1980-81 400 GR650 All 1983-88 651 GS400 GS400 1976-82 400 RMX450 Market name RMX450Z) RMX450 2014-15 449 GS450 All 1981-89 450 GS500 GS500 2000-13 487 GS500 GS500 2000-13 487 GS500 GS500F 2003-13 487 GS550 All 1977-82 549 GS8400 GSR400 2006-08 398 GSX400 F 1981-04 398 GSX400 F 1981-04 398 GSX400 GT580 1976-78 500 GT550 GT550 1976-78 500 GT550 GT550 1973-78 550 KATANA 550 KATANA 550 1981-83 550 LS650 Boulevard S40 2015-17 655 FE400 PE400 1980-81 400 RE5 ROTARY 1974 500					
DR-Z250					
DR-Z400E DR-Z400S DR-Z400S 2005-14 398 DR-Z400SM DR-Z400SM 2005-14 398 DR-Z400SM DR-Z400SM 2005-17 398 DL650XAUE V-Strom 650 XT learner approved 2014-15 645 DL650 AUE & DL650 AUE & DL650X AUE (17my) 2016-17 645 SVF650 (Market name-Gladius) SVF650 U/UA 2009-2014 645 SV650-3 SV650 UA 2015-2017 645 GN400 GN400 1980-81 400 GR650 All 1983-88 651 GS400 GS400 1976-82 400 RMX450 (market name RMX450Z) RMX450 2014-15 449 GS500 GS500 2000-13 487 GS500E GS500 2000-13 487 GS500F GS500F 2003-13 487 GS550 All 1977-82 549 GSK400 F 1981-94 398 GSX400 F 1981-84 398					
DR-Z400S DR-Z400SM 2005-14 398 DR-Z400SM DR-Z400SM 2005-17 398 DL650XAUE V-Strom 650 XT learner approved approved approved by Strom 2014-15 645 DL650AUE V Strom 2013-2014 645 DL650 Market name-Gladius) SVF650 (Market name-Gladius) SVF650 U/UA 2009-2014 645 SV650-3 SV650 U/UA 2009-2014 645 645 GN400 GN400 1980-81 400 400 GR650 All 1983-88 651 651 658 658 651 658 651 <td></td> <td></td> <td></td> <td></td> <td></td>					
DR-Z400SM DR-Z400SM 2005-17 398 DL650XAUE V-Strom 650 XT learner approved 2014-15 645 DL650AUE V Strom 2013-2014 645 DL650 AUE & DL650X AUE (17my) 2016-17 645 SVF650 (Market name-Gladius) SVF650 U/UA 2009-2014 645 SV650-3 SV650 UA 2015-2017 645 GN400 GN400 1980-81 400 GR650 All 1983-88 651 GS400 GS400 1976-82 400 RMX450 (market name RMX450Z) RMX450 2014-15 449 GS450 All 1981-89 450 GS500 GS500 2000-13 487 GS500E GS500E 1976-99 492 GS500F GS500F 2003-13 487 GS500F GS500F 2003-13 487 GS5400 GSR400 2006-08 398 GSX400 F 1981-04 398 GSX400 F </td <td></td> <td></td> <td></td> <td></td> <td></td>					
DL650XAUE V-Strom 650 XT learner approved V Strom 2014-15 645 DL650AUE V Strom 2013-2014 645 DL650 DL650 AUE & DL650X AUE (17my) 2016-17 645 SVF650 (Market name-Gladius) SVF650 U/UA 2009-2014 645 SV650-3 SV650 UA 2015-2017 645 GN400 GN400 1980-81 400 GR650 All 1983-88 651 GS400 GS400 1976-82 400 RMX450 (market name RMX450Z) RMX450 2014-15 449 GS450 All 1981-89 450 GS500E GS500E 2000-13 487 GS500F GS500E 1976-99 492 GS500F GS500F 2003-13 487 GS550 All 1977-82 549 GSX400 F 1981-04 398 GSX400 F 1981-04 398 GSX400 F 1981-84 398 GSX650F					
DL650 DL650 AUE & DL650X AUE (17my) 2016-17 645 SVF650 (Market name-Gladius) SVF650 U/UA 2009-2014 645 SV650-3 SV650 UA 2015-2017 645 GN400 GN400 1980-81 400 GR650 All 1983-88 651 GS400 GS400 1976-82 400 RMX450 (market name RMX450Z) RMX450 2014-15 449 GS500 GS500 2000-13 487 GS500E GS500E 1976-99 492 GS500F GS500F 2003-13 487 GS550 All 1977-82 549 GS8400 GSR400 2006-08 398 GSX400 F 1981-04 398 GSX650F GSX650/FU 2008-12 656 GT380 GT380 1973-78 380 GT550 GT550 1973-78 550 KATANA 550 1981-83 550 KATANA 550 1981-83 550			V-Strom 650 XT learner		
SVF650 (Market name-Gladius) SV650-3 SV650-3 SV650 UA SV650 UA SV650-3 SV650 UA SV650 UA SV650-3 SV650 UA SV650 UA SV650-3 SV650 UA SV650 U		DL650AUE	V Strom	2013-2014	645
name-Gladius) SVF650 U/OA 2009-2014 645 SV650-3 SV650 UA 2015-2017 645 GN400 GN400 1980-81 400 GR650 All 1983-88 651 GS400 GS400 1976-82 400 RMX450 (market name RMX450Z) RMX450 2014-15 449 GS450 All 1981-89 450 GS500 GS500 2000-13 487 GS500E GS500E 1976-99 492 GS500F GS500F 2003-13 487 GS550 All 1977-82 549 GSX400 GSR400 2006-08 398 GSX400 F 1981-04 398 GSX400 E 1981-84 398 GSX650F GSX650/FU 2008-12 656 GT380 GT380 1973-78 380 GT550 GT550 1976-78 500 GT550 GT550 1981-83 550				2016-17	645
GN400 GN400 1980-81 400 GR650 All 1983-88 651 GS400 GS400 1976-82 400 RMX450 (market name RMX450Z) GS450 All 1981-89 450 GS500 GS500 2000-13 487 GS500E GS500E 1976-99 492 GS500F GS500F 2003-13 487 GS550 All 1977-82 549 GSR400 GSR400 2006-08 398 GSX400 F 1981-04 398 GSX400 F 1981-84 398 GSX400 F 1981-84 398 GSX650F GSX650/FU 2008-12 656 GT380 GT380 1973-78 380 GT500 GT550 1976-78 500 GT550 GT550 1973-78 550 KATANA 550 KATANA 550 1981-83 550 LS650 Boulevard S40 2015-17 652 LS650 SAVAGE 1986-89 652 PE400 PE400 1980-81 400 RE5 ROTARY 1974 500		name-Gladius)			
GR650 All 1983-88 651 GS400 GS400 1976-82 400 RMX450 (market name RMX450Z) RMX450 2014-15 449 GS450 All 1981-89 450 GS500 GS500 2000-13 487 GS500E GS500E 1976-99 492 GS500F GS500F 2003-13 487 GS550 All 1977-82 549 GS8400 GSR400 2006-08 398 GSX400 F 1981-04 398 GSX400 E 1981-84 398 GSX650F GSX650 FU 2008-12 656 GT380 GT380 1973-78 380 GT500 GT550 GT550 1973-78 550 KATANA 550 KATANA 550 1981-83 550 LS650 Boulevard S40 2015-17 652 LS650 SAVAGE 1986-89 652 PE400 PE400 1980-81 400 RE5 ROTARY 1974 500					
GS400 GS400 1976-82 400 RMX450 (market name RMX450Z) RMX450 2014-15 449 GS450 All 1981-89 450 GS500 2000-13 487 GS500E GS500E 1976-99 492 GS500F GS500F 2003-13 487 GS550 All 1977-82 549 GSR400 GSR400 2006-08 398 GSX400 F 1981-04 398 GSX400 E 1981-84 398 GSX650F GSX650/FU 2008-12 656 GT380 GT380 1973-78 380 GT500 GT550 1976-78 500 GT550 GT550 1973-78 550 KATANA 550 KATANA 550 1981-83 550 LS650 Boulevard S40 2015-17 652 LS650 SAVAGE 1986-89 652 PE400 PE400 1980-81 400 RE5 ROTARY 1974 500					
RMX450 (market name RMX450Z) RMX450 2014-15 449 GS450 All 1981-89 450 GS500 GS500 2000-13 487 GS500E GS500E 1976-99 492 GS500F GS500F 2003-13 487 GS550 All 1977-82 549 GSR400 GSR400 2006-08 398 GSX400 F 1981-04 398 GSX400 E 1981-84 398 GSX650F GSX650/FU 2008-12 656 GT380 GT380 1973-78 380 GT550 GT550 1973-78 550 KATANA 550 KATANA 550 1981-83 550 LS650 Boulevard S40 2015-17 652 LS650 SAVAGE 1986-89 652 PE400 PE400 1980-81 400 RE5 ROTARY 1974 500					
name RMX450Z) RMX450 2014-13 449 GS450 All 1981-89 450 GS500 2000-13 487 GS500E GS500E 1976-99 492 GS500F GS500F 2003-13 487 GS550 All 1977-82 549 GSR400 GSR400 2006-08 398 GSX400 F 1981-04 398 GSX400 E 1981-84 398 GSX650F GSX650/FU 2008-12 656 GT380 GT380 1973-78 380 GT500 GT500 1976-78 500 GT550 GT550 1973-78 550 KATANA 550 KATANA 550 1981-83 550 LS650 Boulevard S40 2015-17 652 LS650 SAVAGE 1986-89 652 PE400 PE400 1980-81 400 RE5 ROTARY 1974 500			GS400	1976-82	400
GS500 GS500E 2000-13 487 GS500E GS500E 1976-99 492 GS500F GS500F 2003-13 487 GS550 All 1977-82 549 GSR400 GSR400 2006-08 398 GSX400 F 1981-04 398 GSX400 E 1981-84 398 GSX650F GSX650 /FU 2008-12 656 GT380 GT380 1973-78 380 GT500 GT500 1976-78 500 GT550 GT550 1973-78 550 KATANA 550 KATANA 550 1981-83 550 LS650 Boulevard S40 2015-17 652 LS650 SAVAGE 1986-89 652 PE400 PE400 1980-81 400 RE5 ROTARY 1974 500		name RMX450Z)			
GS500E GS500F GS500F 2003-13 487 GS500F GS500F 2003-13 487 GS550 All 1977-82 549 GSR400 GSR400 2006-08 398 GSX400 F 1981-04 398 GSX400 E 1981-84 398 GSX650F GSX650 /FU 2008-12 656 GT380 GT380 1973-78 380 GT500 GT500 1976-78 500 GT550 GT550 1973-78 550 KATANA 550 KATANA 550 1981-83 550 LS650 Boulevard S40 2015-17 652 LS650 SAVAGE 1986-89 652 PE400 PE400 1980-81 400 RE5 ROTARY 1974 500					
GS500F GS500F 2003-13 487 GS550 All 1977-82 549 GSR400 GSR400 2006-08 398 GSX400 F 1981-04 398 GSX400 E 1981-84 398 GSX650F GSX650 /FU 2008-12 656 GT380 GT380 1973-78 380 GT500 GT500 1976-78 500 GT550 GT550 1973-78 550 KATANA 550 KATANA 550 1981-83 550 LS650 Boulevard S40 2015-17 652 LS650 SAVAGE 1986-89 652 PE400 PE400 1980-81 400 RE5 ROTARY 1974 500					
GS550 All 1977-82 549 GSR400 GSR400 2006-08 398 GSX400 F 1981-04 398 GSX400 E 1981-84 398 GSX650F GSX650 /FU 2008-12 656 GT380 GT380 1973-78 380 GT500 GT500 1976-78 500 GT550 GT550 1973-78 550 KATANA 550 KATANA 550 1981-83 550 LS650 Boulevard S40 2015-17 652 LS650 SAVAGE 1986-89 652 PE400 PE400 1980-81 400 RE5 ROTARY 1974 500					
GSR400 GSR400 2006-08 398 GSX400 F 1981-04 398 GSX400 E 1981-84 398 GSX650F GSX650 /FU 2008-12 656 GT380 GT380 1973-78 380 GT500 GT500 1976-78 500 GT550 GT550 1973-78 550 KATANA 550 KATANA 550 1981-83 550 LS650 Boulevard S40 2015-17 652 LS650 SAVAGE 1986-89 652 PE400 PE400 1980-81 400 RE5 ROTARY 1974 500					
GSX400 F 1981-04 398 GSX400 E 1981-84 398 GSX650F GSX650 /FU 2008-12 656 GT380 GT380 1973-78 380 GT500 GT500 1976-78 500 GT550 GT550 1973-78 550 KATANA 550 KATANA 550 1981-83 550 LS650 Boulevard S40 2015-17 652 LS650 SAVAGE 1986-89 652 PE400 PE400 1980-81 400 RE5 ROTARY 1974 500					
GSX400 E 1981-84 398 GSX650F GSX650/FU 2008-12 656 GT380 GT380 1973-78 380 GT500 GT500 1976-78 500 GT550 GT550 1973-78 550 KATANA 550 KATANA 550 1981-83 550 LS650 Boulevard S40 2015-17 652 LS650 SAVAGE 1986-89 652 PE400 PE400 1980-81 400 RE5 ROTARY 1974 500					
GSX650F GSX650 /FU 2008-12 656 GT380 GT380 1973-78 380 GT500 GT500 1976-78 500 GT550 GT550 1973-78 550 KATANA 550 KATANA 550 1981-83 550 LS650 Boulevard S40 2015-17 652 LS650 SAVAGE 1986-89 652 PE400 PE400 1980-81 400 RE5 ROTARY 1974 500					
GT380 GT380 1973-78 380 GT500 GT500 1976-78 500 GT550 GT550 1973-78 550 KATANA 550 KATANA 550 1981-83 550 LS650 Boulevard S40 2015-17 652 LS650 SAVAGE 1986-89 652 PE400 PE400 1980-81 400 RE5 ROTARY 1974 500					
GT500 GT500 1976-78 500 GT550 GT550 1973-78 550 KATANA 550 KATANA 550 1981-83 550 LS650 Boulevard S40 2015-17 652 LS650 SAVAGE 1986-89 652 PE400 PE400 1980-81 400 RE5 ROTARY 1974 500					
GT550 GT550 1973-78 550 KATANA 550 KATANA 550 1981-83 550 LS650 Boulevard S40 2015-17 652 LS650 SAVAGE 1986-89 652 PE400 PE400 1980-81 400 RE5 ROTARY 1974 500					
KATANA 550KATANA 5501981-83550LS650Boulevard S402015-17652LS650SAVAGE1986-89652PE400PE4001980-81400RE5ROTARY1974500					
LS650 Boulevard S40 2015-17 652 LS650 SAVAGE 1986-89 652 PE400 PE400 1980-81 400 RE5 ROTARY 1974 500					
LS650 SAVAGE 1986-89 652 PE400 PE400 1980-81 400 RE5 ROTARY 1974 500					
PE400 PE400 1980-81 400 RE5 ROTARY 1974 500					
RE5 ROTARY 1974 500					

MAKE	MODEL SP370	VARIANT NAME ENDURO	YEAR(S) 1978	CAPACITY 370
	SV650S LAMS	SV650SU LAMs Gladdius	2008/2013	645
	MY18	SV650	2018	
	MY18	SV650AUL8	2018	
	T500	T500	1970-74	500
	TS400	TS400	1976	400
	XF650	FREEWIND	1997-01	644
	LS650	LS650	2018	652
	DR650SE	DR650SE	2018	644
	DR-Z400E	DR-Z400E	2018	398
	DR-Z400E	DR-Z400 (2006 MY~)	2018	398
	DR-Z400E	DR-Z400	2018	
	AN400	AN400	2018	400
	LS650	LS650	2018	652
\mathbf{SWM}	AI	01/AA and 01/AB	2015-2017	600
	A2	01/AA	2016	300
	A2	03/AA and $03/AB$	2016	500
	A3	00-01-02	2016	445
SYM	All Models	All models under 400	2008-12	400
	LN	GTS 300i Sport	2015-16	278
TC HARLEY	TC Harley	Street 500	2017	494
TGB	All Models	All models under 300	2012	300
TM	300E	ENDURO	2000-08	294
	3002T	ENDURO	2010	297
	400E	ENDURO	2002-03	400
	450E	ENDURO	2003-08	449
	450MX	450MX	2008	449
	4504T	ENDURO	2010	450
	530E	ENDURO	2003-08	528
	530MX	530MX	2008	528
	5304T	ENDURO	2010	528
TRIUMPH	21	21	1963	350
	DAYTONA 500	DAYTONA 500	1970	490
	Street triple	LAMs Street Triple 659 L67Ls7	2014	659
	HD Series	HD418MY	2017	660
	T100	TIGER	pre-1970	498
	T120	BONNEVILLE	1959-1974	649
	TR5	TROPHY	1969	449
	TR6	TROPHY	1961 - 73	649
	TR7	TIGER	1971	649
	TRIBSA	TRIBSA	1960-70	650
UBCO	2018 2X2	UBCO	2018	
URAL	DNIEPNER	DNIEPNER	1974	650
	K650	K650	1967-74	650
	MT9	MT9	1974	650

MAKE	MODEL THRUXTON	VARIANT NAME THRUXTON	YEAR(S) 1965-67	CAPACITY 499
VESPA	All Models	All models	until 1/09/2013	50-300
	PSI M45	M45200 300 S/SS	2016-19	278
	PSI M45	M45202 300 ABS	2018-19	278
	PSI M45	M45710 300 S/SS	2018-19	278
	PSI M45	M45715 300 S/TECH	2019	278
	PSI M45	M45710 300	2019	278
	PSI M45	M45200 300 S/SS M45202 300 ABS	2016-2018	278
	PSI M45	M45202 300 ABS	2018	278
	PSI M45	M452710 300 S/SS	Jul-05	278
	PSI MA3	MA330 300 E4 (GTS/SUPER/SS)	2016-17	278
VOR	400 ENDURO	400 ENDURO	2000	399
	450 ENDURO	450 ENDURO	2002	450
	500 ENDURO	500 ENDURO	2001	503
	530 ENDURO	530 ENDURO	2001	530
	VOR ENDURO	400SM	2000-01	399
	VOR ENDURO	500SM	2000-01	503
XINGYUE	XY400Y	XY400Y	2008-09	400
YAMAHA	DT400	DT400	1976-77	400
	FZ6R	FZ6R	All	600
	FZ600	FZ600	All	600
	IT426	IT426	1987	426
	IT465	IT465	1987	465
	IT490	IT490	1983	490
	MT-03	MT03	2011 on	660
	MT 07	MT07 & MT07LAF	2015-2016	655
	MT 07	MT07 & MT07A	2016-17	655
	MTM660	XSR700	2017	655
	MTT660-A	RM 161	2016	655
	MTN320	MTN320-A	All	321
	MX400	MX400	1976	400
	RD350	RD350	to 1975	350
	RD400	RD400	1976	398
	RT2	RT2	1970	360
	RT350	RT350	1972	347
	SR400	SR400	All	400
	SR500	SR500	1978-1981	499
	SRX400	SRX400	1985-90	400
	SRX600	SRX600	1996	608
	SZR660	SZR660	1997	659
	Tenere	Tener	All	660
	T MAX	Tmax 530	All	530
	TT350	TT350	1986-01	346

MAKE	MODEL	VARIANT NAME	YEAR(S)	CAPACITY
	TT500	TT500	1975	500
	TT600	TT600	All	595
YAMAHA	TT600E	TT600E	All	595
	TT600R	TT600R	All	595
	TX650	TX650	1976	653
	WR400F	WR400F	1998 - 2000	399
	WR426F	Belgarda import ONLY	2001	426
	WR450F	WR450F	All	450
	WR450F	WR450F (2GC)	All	449
	XJ550	XJ550	1981-82	528
	XJ6	XJ6FL/NL (25kW & 35kW)	All	600
	XJ6	XJ6SL (25kW)	All	600
	XJR400	ZJR400	1999	400
	XJR400	4HM	2003	399
	XS360	XS360	All	359
	XS400	XS400	All	391
	XSR700	RM131	2015-17	655
	XP500	XP500	All	499
	XP500	XP500	All	530
	XS650	XS650	1972-1984	653
	XT250	XT250	All	249
	XT350	XT350	All	346
	XT500	XT500	All	499
	XT550	XT550	All	552
	XT600	XT600	All	590
	XT660R	XT660R	All	659
	XT660X	XT660X	All	659
	XT660Z T N R	XT660Z	All	660
	XTZ660	XT660Z Tenere	All	659
	XV400	XV400 Virago	1983	399
	XV535	XV535 Virago	All years	535
	XVS400	XVS400 Dragstar	2001-03	400
	XVS650A/custom	XVS650 custom and classic	All years	649
	XZ400	XZ400	1982	399
	XZ550	XZ550	1982-83	550
	YP400	MAJESTY	All	395
	YZF R3	YZF R3A	All	321
	CZD300 (X-Max300)	CZD300-A	2016-17	292
ZHEJIANG	HT300T	Base	2015	275

An approved motor bike and motor trike must:

- Be the standard model and variant as specified on the above list; and
- Not be modified in any way that increases its power-to-weight ratio.

Schedule 2—Revocation

The Motor Vehicles (Approval of Motor Bikes and Motor Trikes) Notice 2019 No 3 made on 17 October 2019 (Gazette no.50, p.3511) is revoked.

Dated: 13 November 2019

Stuart Gilbert

DEPUTY REGISTRAR OF MOTOR VEHICLES

South Australia

Motor Vehicles (Specified Event) Notice 2020

Pursuant to regulation 25(4) of the Motor Vehicles Regulations 2010

1. Short title

This notice may be cited as the Motor Vehicles (Specified Event) Notice 2020.

2. Commencement

This notice will come into operation on the day it is published in the Government Gazette.

3. Specified event, period and conditions

In accordance with regulation 25(4) of the *Motor Vehicles Regulations 2010*, and with the concurrence of the Minister for Transport and Infrastructure (as the Minister responsible for the operation of the *Motor Vehicles Act 1959*), I, the Minister for Tourism:

- (a) specify the Santos Tour Down Under as an event; and
- (b) specify the period commencing at 12.01 a.m. on 1st January 2020 and ending at 11.58 p.m. on 31st January 2020 as the period during which motor vehicles approved by me may be driven, or caused to stand, on a road in relation to the Santos Tour Down Under; and
- (c) specify that the following condition applies to driving such a motor vehicle, or causing such a motor vehicle to stand, on a road in relation to the Santos Tour Down Under:

All such vehicles must display number plate covers of a design approved by the Registrar of Motor Vehicles over their vehicle number plates at all times during the period specified in paragraph (b).

Dated: 15 November 2019

Hon David Wickham Ridgway MLC

Minister for Trade, Tourism and Investment

2020 TDU NUMBER PLATE DESIGN—SERIES 001-200



NATIONAL PARKS AND WILDLIFE ACT 1972

SECTION 42(1)

Baird Bay Islands Conservation Park Prohibited Area—Notice by the Minister

Pursuant to the National Parks and Wildlife Act 1972, I, Michael Williams, Director of National Parks and Wildlife, being satisfied that it is expedient for the purposes of conserving native animals, declare the Jones Islands portion of the Baird Bay Islands Conservation Park a prohibited area.

This declaration is made in order to restrict disturbance to the breeding cycle of the Australian Sea Lion. A person must not enter the prohibited area unless authorised to do so by a permit issued by the Minister.

Dated: 12 November 2019

MICHAEL WILLIAMS
Director of National Parks and Wildlife
Delegate of the Minister for Environment and Water

NATURAL RESOURCES MANAGEMENT ACT 2004

Notice of Authorisation to Take Water from the Central Adelaide Prescribed Wells Area

PURSUANT to Section 128 of the *Natural Resources Management Act 2004* (the Act), I, David Speirs, Minister for Environment and Water (the Minister) in the State of South Australia and the Minister to whom the Act is committed, hereby authorise the taking of water from the Central Adelaide Prescribed Wells Area from the prescribed wells specified in Schedule A, for the purpose set out in Schedule B and subject to the conditions specified in Schedule C.

SCHEDULE A

Prescribed Wells

Well unit number 6628-25882 and 6628-26193 located within Allotment 128 of Filed Plan 15596, within the Hundred of Adelaide.

SCHEDULE B

Purpose

For irrigating land used for recreation within the boundary of the City of Unley, in association with the Ridge Park Managed Aquifer Recharge and Recovery Scheme.

SCHEDULE C

Conditions

- 1. Water may only be taken from the date of publication of this notice until 30 June 2021.
- 2. A maximum volume of 40 megalitres of water per water use year may be taken from the prescribed wells specified in Schedule A.
- 3. The water user must not take water except through a meter supplied, installed and maintained in accordance with the South Australian Licensed Water Use Meter Specification approved by the Minister as may be amended from time to time.
- 4. Meter readings must be used to determine the quantity of water taken.
- 5. The water user must measure, record and report, at least once during each month, at the same time during each calendar month:
 - a) meter readings of
 - i. injection volumes
 - ii. extraction volumes; and
 - b) water salinity concentrations.
- 6. The water user must provide the data collected in accordance with Condition 5 to the Minister's representative prior to the end of each month, in a form to be specified by the Minister's representative.
- 7. The water user must comply with all measuring, monitoring and recording requirements as specified in the Managed Aquifer Recharge Risk Management and Monitoring Plan ('the Plan') as approved by the Minister's representative and as amended from time to time; and at the times and in the manner required by the Plan.
- 8. The water user must notify the Minister or the Minister's agent immediately if a meter fails to measure or record any quantity of water taken under this authorisation or if there is any reason to suspect that a meter may be defective.
- 9. The water user must comply with the provisions applying to meters set out in Regulation 14 of the *Natural Resources Management (Financial Provisions) Regulations 2005*. It is an offence to contravene or fail to comply with those provisions.
- 10. Any additional injection/extraction wells, for the purpose of managed aquifer recharge must be completed in the fractured rock aquifer system only and located on the parcel/s endorsed on this authorisation. Well construction must be in accordance with the General Specifications for Well Construction, Modification and Abandonment in South Australia (or any subsequent or related policy), as provided by the relevant authority. A permit for well construction must be obtained pursuant to section 127 and 135 of the Act, prior to the installation of the well.

For the purposes of this authorisation:

'Water use year' means a period of 12 months commencing on 1 July and ending 30 June the following calendar year.

Words used in this authorisation that are defined in the Act shall have the meanings as set out in the Act.

This authorisation will commence on the date below and will remain in effect until 30 June 2020 unless earlier varied or revoked.

Dated: 16 November 2019

DAVID SPEIRS Minister for Environment and Water

NATURAL RESOURCES MANAGEMENT ACT 2004

Notice of Volume of Water Available for Allocation from the River Murray Consumptive Pool

PURSUANT to Section 146 (4) of the *Natural Resources Management Act 2004* ('the Act'), I, Ben Bruce, delegate of the Minister for Environment and Water and Minister to whom the Act is committed, hereby determine the volume of water available for allocation from each of the River Murray Prescribed Watercourse's Consumptive Pools to water access entitlement holders for the period 1 July 2019 to 30 June 2020, as set out in Schedule 1 below:

SCHEDULE 1

Consumptive Pool	Classes	Volume of Water Available for Allocation	Water Access Entitlement	Water Allocation Rate as % of Nominal Maximum Water Allocation Rate of 1 kL/Unit Share
		kL	unit share	(%)
Metropolitan Adelaide	Class 6	117,000,000	130,000,000	90
All Purpose	Class 1	8,368,662	8,368,662	100
	Class 2	50,000,000	50,000,000	100
	Class 3	607,798,212	607,798,212	100
	Class 5	5,568,841	5,568,841	100
	Class 8	22,200,000	22,200,000	100
All Purpose	Sub Total	693,935,715	693,935,715	
Wetland	Class 9	38,953,915	38,953,915	100
Environmental	*Class 9	7,244,800	7,244,800	100
	Total	857,134,430	870,134,430	

^{*} Riverine Recovery Program

This Notice will remain in effect until 30 June 2020, unless earlier varied.

Dated: 14 November 2019

BEN BRUCE Executive Director, Water and River Murray Department for Environment and Water Delegate of the Minister for Environment and Water

PETROLEUM AND GEOTHERMAL ENERGY ACT 2000

Grant of Associated Activities Licence—AAL 275 (Adjunct to Petroleum Retention Licence PRL 38)

Notice is hereby given that the undermentioned Associated Activities Licence has been granted with effect from 13 November 2019, under the provisions of the *Petroleum and Geothermal Energy Act 2000*, pursuant to delegated powers dated 29 June 2018.

No of Licence	Licensee	Locality	Area in km ²	Reference
AAL 275	Beach Energy Limited	Cooper Basin	0.07	MER-2019/1441

Description of Area

All that part of the State of South Australia, bounded as follows:

All coordinates MGA94, Zone 54

448439.998mE	6916159.524mN	447925.003mE	6919300.128mN
448431.817mE	6916159.284mN	447922.189mE	6919200.128IIIN
448425.470mE	6916166.163mN	447920.273mE	6919100.207mN
448383.247mE	6916239.774mN	447920.273IIIE 447922.995mE	6919000.207IIIN
	0, -0-0,		
448333.493mE	6916326.518mN	447925.717mE	6918900.282mN
448284.039mE	6916413.432mN	447928.439mE	6918800.319mN
448236.289mE	6916501.232mN	447931.160mE	6918700.356mN
448194.789mE	6916592.213mN	447933.882mE	6918600.393mN
448153.288mE	6916683.195mN	447936.604mE	6918500.430mN
448111.787mE	6916774.177mN	447939.326mE	6918400.467mN
448061.984mE	6916860.883mN	447942.047mE	6918300.504mN
448012.012mE	6916947.501mN	447944.769mE	6918200.541mN
447962.040mE	6917034.120mN	447947.491mE	6918100.578mN
447953.838mE	6917132.646mN	447950.213mE	6918000.615mN
447951.116mE	6917232.609mN	447952.935mE	6917900.652mN
447948.395mE	6917332.572mN	447955.656mE	6917800.689mN
447945.673mE	6917432.535mN	447958.378mE	6917700.726mN
447942.951mE	6917532.498mN	447961.100mE	6917600.763mN
447940.229mE	6917632.461mN	447963.822mE	6917500.800mN
447937.508mE	6917732.424mN	447966.543mE	6917400.837mN
447934.786mE	6917832.387mN	447969.265mE	6917300.874mN
447932.064mE	6917932.350mN	447971.987mE	6917200.911mN
447929.342mE	6918032.313mN	447974.709mE	6917100.948mN
447926.621mE	6918132.276mN	448000.489mE	6917007.498mN
447923.899mE	6918232.239mN	448050.461mE	6916920.879mN
447921.177mE	6918332.201mN	448100.433mE	6916834.260mN
447918.455mE	6918432.164mN	448146.736mE	6916745.751mN
447915.734mE	6918532.127mN	448188.237mE	6916654.769mN
447913.012mE	6918632.090mN	448229.737mE	6916563.787mN
447910.290mE	6918732.053mN	448272.958mE	6916473.682mN
447907.568mE	6918832.016mN	448322.164mE	6916386.625mN
447904.846mE	6918931.979mN	448371.849mE	6916299.842mN
447902.125mE	6919031.942mN	448421.604mE	6916213.098mN
447900.253mE	6919131.905mN	448445.404mE	6916170.852mN
447903.076mE	6919231.865mN	448444.299mE	6916163.532mN
447905.136mE	6919300.293mN	448439.998mE	6916159.524mN
447924.921mE	6919300.377mN		
, = , = 1	2, 2, 2, 2, 0, 0, 1, 1 m (

AREA: 0.07 square kilometres approximately.

Dated: 13 November 2019

BARRY A. GOLDSTEIN
Executive Director
Energy Resources Division
Department for Energy and Mining
Delegate of the Minister for Energy and Mining

ROADS (OPENING AND CLOSING) ACT 1991

SECTION 24

Notice of Confirmation of Road Process Order Road Closure—Public Road adjacent Victor Harbor Road, McLaren Vale

BY Road Process Order made on 26 August 2019, the City of Onkaparinga ordered that:

- The whole of the Public Road adjacent Victor Harbor Road, McLaren Vale, situated adjoining Allotment 100 in Deposited Plan 90755, Hundred of Willunga, more particularly delineated and marked 'A' in Preliminary Plan 18/0026 be closed.
- Transfer the whole of land subject to closure to Craig Adrian Bromige-Avery and Angela Barbara Maher in accordance with the Agreement for Transfer dated 22 August 2019 entered into between the City of Onkaparinga and Craig Adrian Bromige-Avery and Angela Barbara Maher.
- 3. The following easements are to be granted over portion of the land subject to closure:

Grant to the South Australian Water Corporation an easement for water supply purposes over the land marked 'B' in Deposited Plan 122378.

Grant to the South Australian Water Corporation a right of way on foot over the land marked 'C' in Deposited Plan 122378.

On 14 November 2019 that order was confirmed by the Minister for Transport, Infrastructure and Local Government conditionally upon the deposit by the Registrar-General of Deposited Plan 122378 being the authority for the new boundaries.

Pursuant to section 24 of the Roads (Opening and Closing) Act 1991, NOTICE of the order referred to above and its confirmation is hereby given.

Dated: 21 November 2019

M. P. BURDETT Surveyor-General

DPTI: 2018/17853/01

ROADS (OPENING AND CLOSING) ACT 1991

SECTION 24

Notice of Confirmation of Road Process Order Road Closure—Public Road, Bower

BY Road Process Order made on 21 October 2019, the Regional Council of Goyder ordered that:

- The Public Road, Bower, situated adjoining Sections 15, 16 and 174, Hundred of Bower, more particularly delineated and lettered 'A' and 'B' in Preliminary Plan 19/0015 be closed.
- 2. Transfer the whole of the land subject to closure to Richard Anthony Schiller in accordance with the Agreement for Transfer dated 3 October 2019 entered into between the Regional Council of Goyder and Richard Anthony Schiller.

On 14 November 2019 that order was confirmed by the Minister for Transport, Infrastructure and Local Government conditionally upon the deposit by the Registrar-General of Deposited Plan 122541 being the authority for the new boundaries.

Pursuant to section 24 of the Roads (Opening and Closing) Act 1991, NOTICE of the Order referred to above and its confirmation is hereby given.

Dated: 21 November 2019

M. P. BURDETT Surveyor-General

DPTI: 2019/07133/01

SOUTH AUSTRALIAN MOTOR SPORT ACT 1984

SECTION 20 (1)—DECLARATION OF AREA, PERIOD AND PRESCRIBED WORKS PERIOD

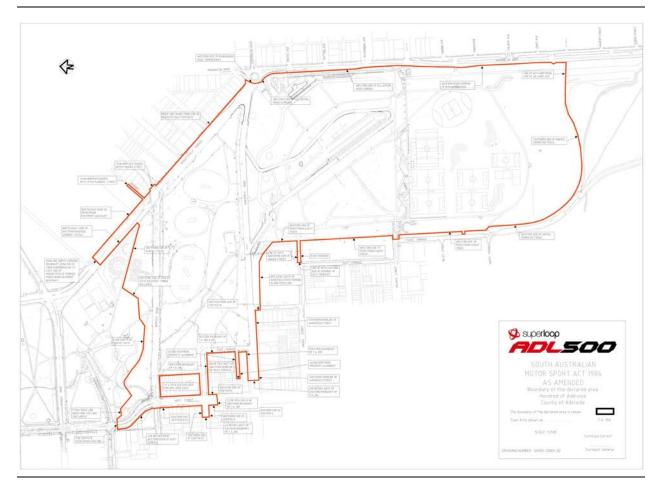
Notice by the Minister

PURSUANT to Section 20 (1) of the *South Australian Motor Sport Act 1984* (the Act), I, the Minister to whom the administration of that Act has been committed, in respect of the motor sport event promoted by the South Australian Tourism Commission under the name 'Adelaide 500', acting on the recommendation of the Commission, declare:

- (a) that the area delineated on the plan in the schedule will be the declared area under the Act for the purposes of the event;
- (b) that the period commencing on 19 February 2020 and ending on 23 February 2020 (both days inclusive) will be the declared period under the Act for the purposes of the event; and
- (c) that the prescribed works period in respect of works necessary for the purpose of staging the Adelaide 500, be the period commencing on 2 December 2019 and concluding on 20 April 2020 inclusive.

Dated: 21 November 2019

HON DAVID WICKHAM RIDGWAY MLC Minister for Trade, Tourism and Investment



SOUTH AUSTRALIAN MOTOR SPORT ACT 1984

SECTION 26—AVAILABILITY OF PLANS FOR PUBLIC INSPECTION

Notice by the Minister

PURSUANT to Section 26 of the *South Australian Motor Sport Act 1984* (the Act), I, the Minister to whom the administration of that Act has been committed, hereby designates the offices of the South Australian Tourism Commission, Level 9 250 Victoria Square/Tarntanyangga, Adelaide, S.A. 5000, as the place at which may be inspected by members of the public plans of all works proposed to be carried out by the South Australian Tourism Commission in relation to the event known as the 'Adelaide 500'.

Dated: 21 November 2019

HON DAVID WICKHAM RIDGWAY MLC Minister for Trade, Tourism and Investment

SOUTH AUSTRALIAN MOTOR SPORT REGULATIONS 2014

REGULATION 10—OPENING AND CLOSING TIME OF THE DECLARED AREA

Notice by the South Australian Tourism Commission

PURSUANT to Regulation 10 of the South Australian Motor Sport Regulations 2014 I, Rodney Harrex, Chief Executive of the SATC to whom the administration of that regulation has been committed, hereby fix the following opening and closing times in respect of declared areas for each day of the declared period for the 2020 Superloop Adelaide 500:

Day	Opening Time	Closing Time
Thursday, 20 February 2020	9:00am	12 midnight
Friday, 21 February 2020	9:00am	12 midnight
Saturday, 22 February 2020	9:00am	12 midnight
Sunday, 23 February 2020	9:00am	12 midnight

Dated: 21 November 2019

RODNEY HARREX Chief Executive South Australian Tourism Commission

SOUTH AUSTRALIAN MOTOR SPORT REGULATIONS 2014 (SA)

REGULATION 11—PERMITS ETC. MAY BE SUBJECT TO CONDITIONS CONDITIONS IMPOSED ON PERMITS, AUTHORISATIONS AND TICKETS 2020 ADELAIDE 500

Notice by the Minister

PURSUANT to regulation 11 of the South Australian Motor Sport Regulations 2014 (SA), the Minister to whom the administration of the South Australian Motor Sport Act 1984 (SA) (the Act) has been committed hereby imposes the following conditions in respect of a permit, authorisation or ticket (collectively, Ticket) sold or granted by the SATC allowing entry to the motor sport event known as the Adelaide 500 (Event), in addition to any term stated or referred to in the Ticket. Every Ticket allowing entry to the Event is subject to: (a) these conditions, as amended by the SATC from time to time (displayed at Event entrances and available at https://superloopadl500.com.au); (b) the Act and regulations made under the Act; and (c) any reasonable direction issued by SATC, its employees, officers, agents, professional advisers, or any person appointed as an authorised person pursuant to regulation 20 under the Act (Authorised Person), (collectively, Conditions). Any person who, at any time, holds, purchases or otherwise acquires a Ticket (Patron) to enter the Event accepts and understands as binding the Conditions and any accompanying risks, obligations and responsibilities. It is each Patron's responsibility to inform themselves of all the Conditions.

1. Motor Sport Activities are inherently dangerous recreational activities and there is significant risk of injury, disability or death.

If you do not wish to be exposed to such risks, then you should not attend at or participate in Motor Sport Activities.

WARNING: If you participate in these activities your rights to sue the supplier under the Competition and Consumer Act 2010 if you are killed or injured because the activities were not supplied with due care and skill or were not reasonably fit for their purpose, are excluded, restricted or modified in the way set out in or on this sign.

In exchange for being able to attend or participate in the Motor Sport Activities, you agree:

- to release the SATC, the Crown in the right of South Australia, the Confederation of Australia Motor Sport Ltd (CAMS) and the Entities* to the extent that any or all of them are providing Recreational Services from all liability for: a) your death; b) any physical or mental injury (including the aggravation, acceleration or recurrence of such an injury); c) the contraction, aggravation or acceleration of a disease; d) the coming into existence, the aggravation, acceleration or recurrence of any other condition, circumstance, occurrence, activity, form of behaviour, course of conduct or state of affairs: i. that is or may be harmful or disadvantageous to you or the community; or ii. that may result in harm or disadvantage to you or the community, howsoever arising from your participation in or attendance at the Motor Sport Activities;
- to indemnify and hold harmless and keep indemnified SATC, the Crown in the Right of South Australia, CAMS and each of the Entities to the maximum extent permitted by law in respect of any Claim by any person; and
- · to attend at or participate in the Motor Sport Activities at your own risk.

NOTE: The change to your rights, as set out in or on this sign, does not apply if your death or injury is due to reckless conduct on the supplier's part. "Reckless Conduct" means conduct where the supplier of the recreational services is aware, or should reasonably have been aware, of a significant risk that the conduct could result in personal injury to another person and engages in the conduct despite the risk and without adequate justification. See section 139A of the Competition and Consumer Act 2010.

- * "Entities" means event and competition organisers/promoters/managers, land and track owners/managers/administrators/lessees, CAMS affiliated clubs, state and territory governments and insured listed in CAMS' public/product/professional indemnity insurance policies and each of their related bodies corporate (including their related bodies corporate) and each of their organs and agencies, officers/president/directors/executives, employees, servants, agents, partners, providers, members, competitors, drivers, co-drivers, navigators, officials, crew members, pit crew, delegates, licence holders, representatives, commissions, committees, advisers, trustees, councils, panels, shareholders, volunteers, officials, appointees, delegated bodies and sponsors.
- 2. At the Event, Patrons must not: (a) post, stick or place any poster, placard, bill, banner, print, paper or any advertising material on any building, structure, fence or tree; (b) promote any advertising or promotional material, samples of goods or services or any other matter or thing or otherwise engage in ambush marketing; (c) disrupt, interrupt or behave in any manner that may disrupt or interrupt any official or employee or contractor of the SATC, or any race, event or activity; (d) act or conduct oneself in such a way as to hinder, obstruct or interfere with a driver of any vehicle taking part in a race or to adversely affect the safety of the public; (e) deliberately obstruct the view of any Patron seated in a seat in the immediate vicinity, or cause unreasonable inconvenience to any Patron, official or employee or contractor of the SATC, or interfere with the comfort of any Patron or their enjoyment of the Event; (f) use racist, indecent or obscene language or threatening or insulting words or otherwise behave in a threatening, abusive, riotous, indecent or insulting manner; (g) interfere with, obstruct or hinder the SATC or an Authorised Person in the exercise of their powers, functions or duties; (h) ignite any flare or firework, explosive of smoke bomb; (i) become intoxicated, use banned drugs or supply alcohol to minors; (j) smoke in a designated 'no smoking' area; or (k) refuse to follow any reasonable direction issued by the SATC.
- 3. Patrons must not have in their possession at the Event, or bring into the Event any: (a) alcoholic beverage (unless purchased at the Event); (b) glass bottle or glass container (unless purchased at the Event); (c) beverage container with the manufacturer's seal broken (unless purchased at the Event); (d) hard cased esky or ice box (polystyrene eskies and cooler bags acceptable); (e) chair, lounge, bench or stool, other than a folding chair or folding stool; (f) clothing bearing any racist, indecent or obscene language or images, patch, insignia or logo (Colours); (g) prohibited or controlled weapon, firearm, or any dangerous goods; (h) animal, other than an assistance dog; (i) flare, firework, laser pointer, or distress signal; or (j) item the possession of which does not have an ordinary and reasonable use by a Patron at the Event and which may be used to damage or deface property, buildings or any part of the area used for the Event (including without limitation any spray paint), disrupt or interrupt the Event, hinder, obstruct or interfere with any driver taking part in the Event, adversely affect public safety, excavate any part of the area used for the Event or erect any structure.
- 4. The SATC may, at any time, require a Patron to open for inspection any vehicle, bag, basket or other receptacle, or turn out their pockets. Patrons who fail to comply with such a request may be refused entry or directed to leave the Event.
- 5. The SATC may direct any Patron at any time at the Event to produce a valid Ticket.
- 6. At all times, Tickets remain the property of the SATC.
- 7. The SATC may set aside (a) certain areas as reserved areas; (b) certain blocks of seats as reserved blocks of seats; and (c) certain seats as reserved seats. A person who is not the holder of a Ticket conferring an entitlement to: (a) enter and remain in a reserved area; or (b) occupy a seat in a reserved block of seats; or (c) occupy a reserved seat, must not enter or remain in that area or occupy that seat.

- 8. Each Patron must keep his or her Ticket safe and in good condition, as the SATC is not obliged to replace any Ticket under any circumstances, including but not limited to loss or theft however the SATC may, in its sole and absolute discretion, replace a Ticket which has been lost or stolen (and may charge a fee for that replacement).
- 9. Each Patron's entry to the Event is not transferable. If a Patron is exiting the Event and seeks re-entry, the Patron must produce a valid Ticket for that day and/or the Patron's hand must be stamped to regain entry on the same day. The stamp must be shown together with a valid Ticket for that day to regain entry.
- 10. Patrons holding a concession ticket must provide identification confirming concession status at the time of entry.
- 11. Unless otherwise authorised by the SATC, every child entering the Event must have a Ticket. The child Patron must be accompanied by an adult Patron (18 years of age or over) at all times during attendance at the Event. The SATC or its representatives may require evidence of the child Patron's age or make a reasonable assessment of the Patron's age in which case SATC's or its representative's assessment will be final and determinative. If the SATC (or its representative) assesses any Patron bearing a Children's Ticket to be older than the age applicable to the Ticket, the SATC may: (a) refuse entry or direct the Patron to leave the Event without refund; or (b) direct the person to purchase a Ticket that is available to persons of that age. Patrons who accompany children at the Event are responsible for the care, conduct and supervision of those children and must keep those children within sight at all times. Children may not be permitted to enter certain areas at the Event as determined or advised by the SATC in its absolute discretion.
- 12. The SATC reserves the right to add, withdraw or substitute any drivers, performers or activities including any concerts or other entertainment associated with the Event, vary programs, other conveniences and attractions and audience capacity from time to time.
- 13. The SATC will not be liable to any Patron for any loss or damage (including indirect or consequential loss or damage) suffered as a result of or arising from or in any way connected to cancellation, postponement or change to the Event (or any part of the Event).
- 14. The SATC will refund payments made by Patrons to the SATC for Tickets only if the entire Event is cancelled and cannot be rescheduled.
- 15. Patrons must not, without the written approval of the SATC: (a) broadcast, telecast or transmit by any means whatsoever any sound or moving image of the Event or any part of the Event; or (b) make any sound recording or any visual record or moving images of the Event or any part of the Event for profit or gain, from within or outside the Event area.
- 16. Patrons acknowledge that the SATC and third parties authorised by the SATC may make, create, store, record, transmit, reproduce or use recordings and images or any likenesses at or in relation to the Event (including, without limitation, of Patrons). Each Patron grants the SATC and third parties authorised by it, permission to use any recordings, images or likenesses of the Patron in any media world-wide and for any purpose without identification, compensation or payment of any kind.
- 17. The SATC, its representatives, including any Authorised Person, may refuse entry to any Patron or direct any Patron to leave the Event. Any person who does not comply with the Conditions may be refused entry or directed to leave the Event.
- 18. Patrons acknowledge and agree that any part or parts of these Conditions that is illegal or unenforceable may be severed from these Conditions and the remaining part or parts of the Conditions continue in force.
- 19. A person who contravenes or fails to comply with these Conditions is subject to a maximum penalty of \$1,250.
- 20. These Conditions are governed by, and are to be construed in accordance with, the law of the state of South Australia.

Dated: 21 November 2019

HON DAVID WICKHAM RIDGWAY MLC Minister for Trade, Tourism and Investment

SUMMARY OFFENCES ACT 1953

NOTICE OF MINISTERIAL DECLARATION

Declared Public Precincts

I, VICKIE CHAPMAN, Attorney-General in the State of South Australia, being the Minister responsible for the administration of Part 14B – Declared Public Precincts of the *Summary Offences Act 1953*, **DO HEREBY DECLARE** pursuant to the provisions of section 66N of the said Act that the area, comprised of more than one public place, within the following boundaries:

- North Eastern boundary of Eyre Terrace
- Eastern boundary of Flinders Parade, including the beachfront to the waterline
- Southern boundary of Esplanade, including Soldiers Memorial Gardens and the beachfront to the waterline
- Eastern boundary of the continuation of Franklin Parade including Kent Reserve beachfront to the waterline
- South Western boundary of Harbour View Terrace
- North Western side of Bay Road
- Northern side of Victoria Street
 Northern side of Albert Place
- Northern side of Albert PlaceWestern side of Ocean Street
- North Western side of Torrens Street

will be a declared public precinct for a period of nine (9) hours from 6:00pm Friday 22 November 2019 until 3.00am Saturday 23 November 2019; nine (9) hours from 6:00pm Saturday 23 November 2019 until 3.00am Sunday 24 November 2019 and nine (9) hours from 6:00pm Sunday 24 November 2019 until 3.00am Monday 25 November 2019, local time.

I am satisfied that there is, during the periods specified in this declaration, a reasonable likelihood of conduct posing a risk to public order and safety in the area specified.

I am satisfied that the inclusion of each public place in the area is reasonable having regard to that identified risk.

Dated: 14 November 2019

Vickie Chapman Attorney-General

APPENDIX D

Map of 'Victor Harbor' Declared Public Precinct



Statutes Amendment (SACAT) Act (Commencement) Proclamation 2019

1—Short title

This proclamation may be cited as the *Statutes Amendment (SACAT) Act (Commencement) Proclamation 2019.*

2—Commencement of suspended provisions

The following provisions of the *Statutes Amendment (SACAT) Act 2019* (No 14 of 2019) come into operation on 2 December 2019:

- (a) Part 2;
- (b) Part 5;
- (c) Parts 9 and 10;
- (d) Parts 13 to 15 (inclusive);
- (e) Part 18;
- (f) Parts 27 to 30 (inclusive).

Made by the Governor's Deputy

with the advice and consent of the Executive Council on 21 November 2019

South Australia

Statutes Amendment (Vehicle Inspections and South Eastern Freeway Offences) Act (Commencement) Proclamation 2019

1—Short title

This proclamation may be cited as the *Statutes Amendment (Vehicle Inspections and South Eastern Freeway Offences) Act (Commencement) Proclamation 2019.*

2—Commencement of suspended provisions

Sections 4, 5, 6, 9 and 11 of the *Statutes Amendment (Vehicle Inspections and South Eastern Freeway Offences) Act 2017* (No 54 of 2017) come into operation on 21 November 2019.

Made by the Governor's Deputy

with the advice and consent of the Executive Council on 21 November 2019

Youth Court (Designation and Classification of Magistrate) Proclamation 2019

under section 9 of the Youth Court Act 1993

1—Short title

This proclamation may be cited as the *Youth Court (Designation and Classification of Magistrate) Proclamation 2019.*

2—Commencement

This proclamation comes into operation on the day on which it is made.

3—Designation and classification of magistrate

The Magistrate named in Schedule 1 is—

- (a) designated as a magistrate of the Youth Court of South Australia; and
- (b) classified as a member of the Court's principal judiciary; and
- (c) declared to be a member of the Court's principal judiciary for a term of 1 year.

Schedule 1—Magistrate of the Court

Luke Anthony Davis

Made by the Governor's Deputy

with the advice and consent of the Executive Council on 21 November 2019

Motor Vehicles (Vehicle Inspections) Variation Regulations 2019

under the Motor Vehicles Act 1959

Contents

Part 1—Preliminary

- 1 Short title
- 2 Commencement
- 3 Variation provisions

Part 2—Variation of Motor Vehicles Regulations 2010

- 4 Variation of regulation 90—Remission and reduction of fees
- 5 Variation of Schedule 1—Fees

Part 1—Preliminary

1—Short title

These regulations may be cited as the *Motor Vehicles (Vehicle Inspections) Variation Regulations 2019*.

2—Commencement

These regulations come into operation on the day on which section 9 of the *Statutes Amendment (Vehicle Inspections and South Eastern Freeway Offences) Act 2017* comes into operation.

3—Variation provisions

In these regulations, a provision under a heading referring to the variation of specified regulations varies the regulations so specified.

Part 2—Variation of *Motor Vehicles Regulations 2010*

4—Variation of regulation 90—Remission and reduction of fees

Regulation 90(1)(e)—delete "section 139(1)(ab)(iii)" and substitute: section 139(1)(d)

5—Variation of Schedule 1—Fees

(1) Schedule 1, clause 1—delete "In this Part—" and substitute:

In this Schedule—

(2) Schedule 1, clause 1, definition of *Transport Department premises*—delete the definition and substitute:

Transport Department premises, in relation to an examination of a motor vehicle for the purposes of section 139(1)(d) of the Act, includes a place specified under section 139(4)(b)(ii) of the Act at which the motor vehicle is required to be produced for the purpose of the examination;

(3) Schedule 1, clause 41—delete "section 139(1)(ab)(iii)" wherever occurring and substitute in each case:

section 139(1)(d)

(4) Schedule 1, clause 41(3)—delete "section 139(1)" and substitute:

section 139(10)

Note-

As required by section 10AA(2) of the *Subordinate Legislation Act 1978*, the Minister has certified that, in the Minister's opinion, it is necessary or appropriate that these regulations come into operation as set out in these regulations.

Made by the Governor's Deputy

with the advice and consent of the Executive Council on 21 November 2019

No 241 of 2019

Road Traffic (Miscellaneous) (Vehicle Inspections) Variation Regulations 2019

under the Road Traffic Act 1961

Contents

Part 1—Preliminary

- 1 Short title
- 2 Commencement
- 3 Variation provisions

Part 2—Variation of Road Traffic (Miscellaneous) Regulations 2014

4 Variation of Schedule 3—Fees

Part 1—Preliminary

1—Short title

These regulations may be cited as the *Road Traffic (Miscellaneous) (Vehicle Inspections) Variation Regulations 2019.*

2—Commencement

These regulations come into operation on the day on which section 9 of the *Statutes Amendment (Vehicle Inspections and South Eastern Freeway Offences) Act 2017* comes into operation.

3—Variation provisions

In these regulations, a provision under a heading referring to the variation of specified regulations varies the regulations so specified.

Part 2—Variation of Road Traffic (Miscellaneous) Regulations 2014

4—Variation of Schedule 3—Fees

- (1) Schedule 3, clause 1, definition of *Transport Department inspection*, (c)—delete paragraph (c) and substitute:
 - (c) section 139(1)(c) of the *Motor Vehicles Act 1959*; or
- (2) Schedule 3, clause 1(2), table—delete "section 139(1)(ab)(i) or (ii) or (1)(ac)(ii)(A) or (B)" and substitute:

section 139(1)(c)

Note-

As required by section 10AA(2) of the *Subordinate Legislation Act 1978*, the Minister has certified that, in the Minister's opinion, it is necessary or appropriate that these regulations come into operation as set out in these regulations.

Made by the Governor's Deputy

with the advice and consent of the Executive Council on 21 November 2019

No 242 of 2019

RULES OF COURT

MAGISTRATES COURT OF SOUTH AUSTRALIA

Amendment 27 to the Magistrates Court (Civil) Rules 2013

PURSUANT to section 49 of the *Magistrates Court Act 1991* and all other enabling powers, we, the undersigned, do hereby make the following amendments to the *Magistrates Court (Civil) Rules 2013* as amended.

- 1. These Rules may be cited as the 'Magistrates Court (Civil) Rules 2013 (Amendment 27)'.
- 2. The Magistrates Court (Civil) Rules 2013 ('the Rules') as amended by these amendments apply to and govern all actions commenced in the civil division of the Court on and after the date on which these amendments are gazetted.
- 3. Rule 2(1) is amended to insert the following after the definition of "judgment debt":
 - "Judicial Registrar" means a Judicial Registrar appointed pursuant to section 7AB of the Magistrates Court Act 1991.
- 4. Rule 2(1) is amended to delete the definition of "the Registrar" and replace it with the following:
 - "the Registrar" means any Registrar of the Court other than the Principal Registrar or a Judicial Registrar.
- 5. Rule 2 is further amended to insert the following after rule 2(3)
 - (4) For the purposes of these Rules, a reference to "a Magistrate" is also taken to be a reference to a Judicial Registrar except for in sub-rules 40(6), 40(7) and 112(3)(ab).
- 6. Rule 112 is amended to insert the following after rule 112(3)(a):
 - (ab) A Judicial Registrar may refer any matter to a Magistrate.

Dated: 23 October 2019

MARY-LOUISE HRIBAL
Chief Magistrate
BRETT JONATHON DIXON
Magistrate
KYM ANDREW MILLARD
Magistrate
ALISON FRANCES ADAIR
Magistrate

CITY OF ADELAIDE

Intention to Consult on the Draft Community Land Management Plan and the Draft Master Plan for Rymill Park/Murlawirrapurka (Park 14)

NOTICE is hereby given, pursuant to section 198 of the Local Government Act 1999, that consultation will be open from 25 November 2019 until 16 December 2019.

Further information can be found on the City of Adelaide website at: www.yoursay.cityofadelaide.com.au.

Dated: 13 November 2019

M. GOLDSTONE Chief Executive Officer

CITY OF MARION

Revocation and Disposal of Community Land

Pursuant to Section 194 of the Local Government Act 1999, the Corporation of the City of Marion proposes to revoke the classification as Community Land of the land located at Lot 482 in Deposited Plan 95697 and situated at 37-41 Travers Street Sturt - commonly known as Travers Street Reserve - subject to the Minister's approval.

Council is considering the disposal of 679 square metres of the land, subject to the Minister's approval. The net proceeds from the sale of the land will be used for the development of existing or new facilities currently being considered by Council. The balance of the reserve of 4,758 square metres will be retained by Council as open space and will be reinstated as Community Land.

Any interested person may inspect the plan of the land to be disposed of and the report containing a description of the land, the reasons for the proposal, any Dedication, Reservation or Trust to which the land is subject, the intention of Council once the revocation has occurred and its effect on the community at the Council's offices at 245 Sturt Road Sturt and 935 Marion Road Mitchell Park and at Council's Libraries during business hours.

Any representations in relation to this matter must be lodged in writing to the Council at PO Box 21 Oaklands Park SA 5047 or the Making Marion website www.makingmarion.com.au/travers-street-reserve-revocation within 28 days from the publication of this notice.

Council contact: Heather Carthew, Land Asset Officer Phone 7420 6584

Dated: 20 November 2019

ADRIAN SKULL Chief Executive Officer

CITY OF PORT ADELAIDE ENFIELD

Close of Roll for Supplementary Election

Due to the resignation of a member of the council, a supplementary election will be necessary to fill the vacancy of Councillor for Enfield Ward.

The voters roll for this supplementary election will close at 5.00pm on Friday 29 November 2019.

You are entitled to vote in the election if you are on the State electoral roll. If you have recently turned 18 or changed your residential or postal address you must complete an electoral enrolment form, available from post offices or online at www.ecsa.sa.gov.au

If you are not eligible to enrol on the State electoral roll you may still be entitled to enrol to vote if you own or occupy a property. Contact the council to find out how.

Nominations to fill the vacancy will open on Thursday 9 January 2020 and will be received until 12 noon on Thursday 23 January 2020.

The election will be conducted entirely by post with the return of ballot material to reach the Returning Officer no later than 12 noon on Monday 24 February 2020.

Dated: 21 November 2019

MICK SHERRY Returning Officer

ADELAIDE PLAINS COUNCIL

LIQUOR LICENSING (DRY AREAS) NOTICE 2019

Under section 131 (1ab) of the Liquor Licensing Act 1997

1—Short title

This notice may be cited as the Liquor Licensing (Dry Areas) Notice 2019.

2—Commencement

This notice comes into operation on 13 December 2019.

3—Interpretation

(1) In this notice—

Principal notice means the Liquor Licensing (Dry Areas) Notice 2015 published in the Gazette on 5.1.15, as in force from time to time.

(2) Clause 3 of the principal notice applies to this notice as if it were the principal notice.

4—Consumption etc of liquor prohibited in dry areas

- (1) Pursuant to Section 131 of the Act, the consumption and possession of liquor in the area described in the Schedule is prohibited in accordance with the provisions of the Schedule.
- (2) The prohibition has effect during the periods specified in the Schedule.
- (3) The prohibition does not extend to private land in the area described in the Schedule.
- (4) Unless the contrary intention appears, the prohibition of the possession of liquor in the area does not extend to—

- (a) a person who is genuinely passing through the area if—
 - (i) the liquor is in the original container in which it was purchased from licensed premises; and
 - (ii) the container has not been opened; or
- (b) a person who has possession of the liquor in the course of carrying on a business or in the course of his or her employment by another person in the course of carrying on a business; or
- (c) a person who is permanently or temporarily residing at premises within the area or on the boundary of the area and who enters the area solely for the purpose of passing through it to enter those premises or who enters the area from those premises for the purpose of leaving the area.

SCHEDULE—TWO WELLS AREA 1

1-Extent of prohibition

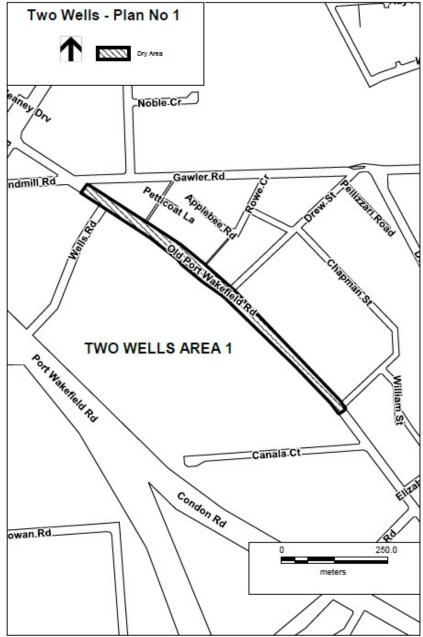
The consumption of liquor is prohibited and the possession of liquor is prohibited.

2—Period of prohibition

From 5 pm on 13 December 2019 to 5 am on 14 December 2019.

3—Description of area

Old Port Wakefield Road between Gawler Road and Chapman Street in Two Wells.



Made by Adelaide Plains Council

Dated: 21 November 2019

DISTRICT COUNCIL OF ELLISTON

Liquor Licensing (Dry Areas) Notice 2019

Under section 131 (1a) of the Liquor Licensing Act 1997

1—Short title

This notice may be cited as the *Liquor Licensing (Dry Areas) Notice 2019*.

2—Commencement

This notice comes into operation on 31 December 2019.

3—Interpretation

(1) In this notice—

Principal notice means the *Liquor Licensing (Dry Areas) Notice 2015* published in the Gazette on 5.1.15, as in force from time to time.

(2) Clause 3 of the principal notice applies to this notice as if it were the principal notice.

4—Consumption etc of liquor prohibited in dry areas

- (1) Pursuant to Section 131 of the Act, the consumption and possession of liquor in the area described in the Schedule is prohibited in accordance with the provisions of the Schedule.
- (2) The prohibition has effect during the periods specified in the Schedule.
- (3) The prohibition does not extend to private land in the area described in the Schedule.
- (4) Unless the contrary intention appears, the prohibition of the possession of liquor in the area does not extend to—
 - (a) a person who is genuinely passing through the area if—
 - (i) the liquor is in the original container in which it was purchased from licensed premises; and
 - (ii) the container has not been opened; or
 - (b) a person who has possession of the liquor in the course of carrying on a business or in the course of his or her employment by another person in the course of carrying on a business; or
 - (c) a person who is permanently or temporarily residing at premises within the area or on the boundary of the area and who enters the area solely for the purpose of passing through it to enter those premises or who enters the area from those premises for the purpose of leaving the area.

Schedule—Elliston Area 1

1—Extent of prohibition

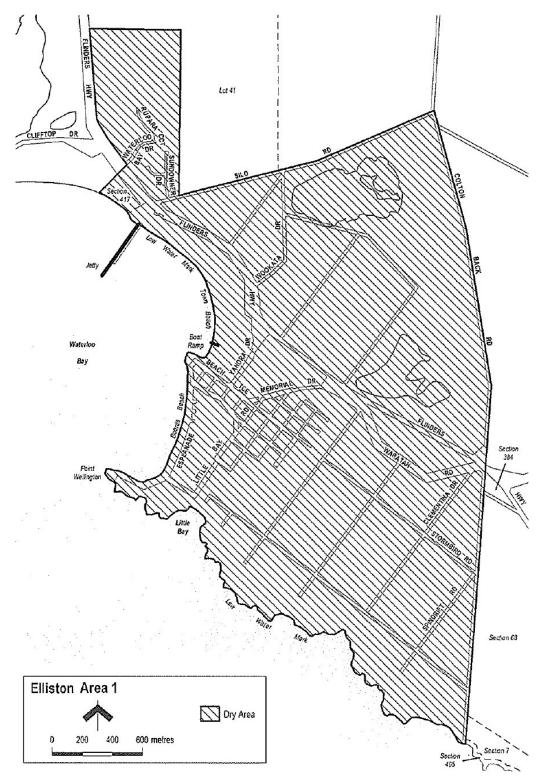
The consumption of liquor is prohibited and the possession of liquor is prohibited.

2—Period of prohibition

From 9 pm on 31 December 2019 to 8 am on 1 January 2020.

3—Description of area

The area in and adjacent to Elliston bounded as follows: commencing at the point at which the prolongation in a straight line of the north-western boundary of Section 417 Hundred of Ward intersects the low water mark on Waterloo Bay, then generally south-easterly, southerly, westerly and south-easterly along the low water mark to the point at which it is intersected by the prolongation in a straight line of the western boundary of Section 405 Hundred of Ward, then northerly along that prolongation and boundary of Section 405, the western boundary of Section 7 Hundred of Ward and the western boundary of Section 68 Hundred of Ward, to the northern boundary of Section 68, then in a straight line by the shortest route to the point at which the western and southern boundaries of Section 384 Hundred of Ward meet, then northerly along the western boundary of Section 384 to the point at which it meets the north-eastern boundary of the Section, then in a straight line by the shortest route (across Flinders Highway) to the point at which the eastern boundary of Colton Back Road meets the northern boundary of Flinders Highway, then generally northerly and north-westerly along the eastern boundary of Colton Back Road to the point at which it is intersected by the prolongation in a straight line of the norther n boundary of Silo Road, then south-westerly along that prolongation and boundary of Silo Road to the western boundary of Lot 41 of DP 72507, then generally northerly and westerly along the western and southern boundaries of Lot 41 to the point at which the southern boundary of the Lot meets the eastern boundary of Flinders Highway, then generally southerly and south-easterly along that boundary to the point at which it is intersected by the prolongation in a straight line of the north-western boundary of Section 417 Hundred of Ward, then south-westerly along that prolongation and boundary of Section 417, and the prolongation in a straight line of that boundary, to the point of commencement. The area does not include any jetty, boat ramp or other structure projecting below the low water mark from within the area described above.



Schedule—Port Kenny Area 1

1—Extent of prohibition

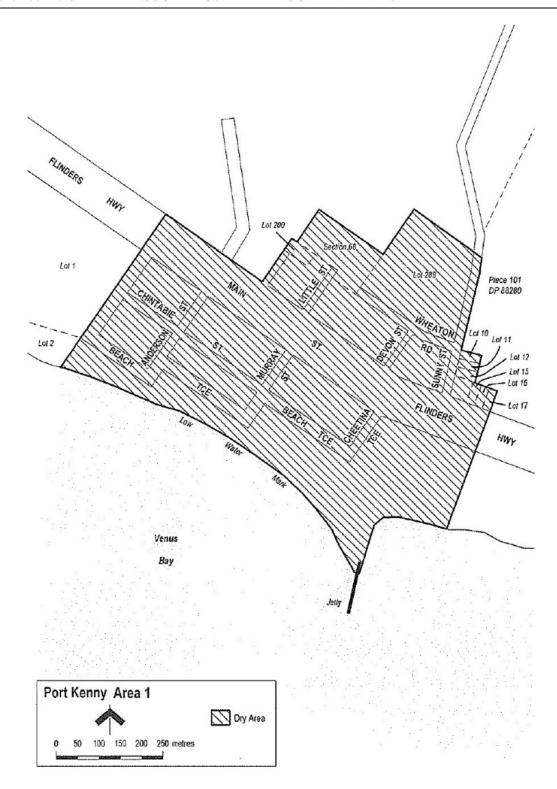
The consumption of liquor is prohibited and the possession of liquor is prohibited.

2—Period of prohibition

From 9 pm on 31 December 2019 to 8 am on 1 January 2020.

3—Description of area

The area in and adjacent to Port Kenny bounded as follows: commencing at the point at which the prolongation in a straight line of the eastern boundary of Lot 1 of DP 29315 intersects the northeastern boundary of Main Street (Flinders Highway), then south-westerly along that prolongation and boundary of Lot 1to the eastern boundary of Lot 2 of DP 29315, then south-westerly along that eastern boundary of Lot 2 and the prolongation in a straight line of that boundary to the low water mark on the northern side of Venus Bay, then generally south-easterly, northerly and easterly along the low water mark to the point at which it is intersected by the prolongation in a straight line of the eastern boundary of Lot 17 of DP 4405, then north-easterly along that prolongation and boundary of Lot 17 to the northern boundary of the Lot, then north-westerly along the northern boundaries of Lots 17, 16 and 15 of DP 4405 to the eastern boundary of Lot 12 of DP 4405, then northerly along the eastern boundary of that Lot, and the eastern boundaries of Lots 11 and 10 of DP 4405, to the northern boundary of Lot 10, then westerly along that boundary of Lot 10 to the eastern boundary of Sunny Street, then northerly along that boundary of Sunny Street and the western boundary of Piece 101 of DP 88280 to the point at which the western boundary of Piece 101 is intersected by the prolongation in a straight line of the northeastern boundary of Lot 288 of FP 180320, then north-westerly along that prolongation and boundary of Lot 288 to the north-western boundary of the Lot, then south-westerly along the north-western boundary of Lot 288 to the north-eastern boundary of Section 68 Hundred of Wright, then north-westerly and south-westerly along the north-eastern and north-western boundaries of the Section to the point at which the north-western boundary meets the northeastern boundary of Lot 200 of DP 84488, then north-westerly along that boundary of Lot 200 to the north-western boundary of the Lot, then south-westerly along the north-western boundary of Lot 200 and the prolongation in a straight line of that boundary to the point at which that prolongation intersects the north-eastern boundary of Main Street (Flinders Highway), then northwesterly along that boundary of Main Street to the point of commencement. The area does not include any jetty, boat ramp or other structure projecting below low water mark from within the area described above.



Schedule—Venus Bay Area 1

1—Extent of prohibition

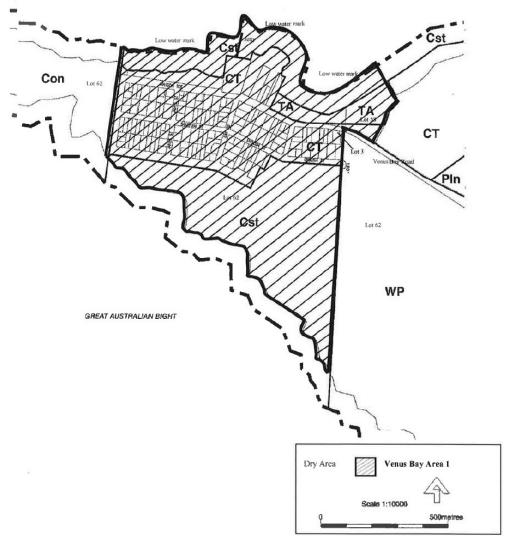
The consumption of liquor is prohibited and the possession of liquor is prohibited.

2—Period of prohibition

From 9 pm on 31 December 2019 to 8 am on 1 January 2020.

3—Description of area

The area in and adjacent to the town of Venus Bay bounded as follows: commencing at the point at which the prolongation in a straight line of the northern boundary of Lot 62 DP 34608 intersects the low water mark of Venus Bay, then in a westerly, north-westerly direction along the northern boundary of Lot 62, then generally southerly, south-westerly along the western boundary of the Lot, then generally in a south, south-easterly, easterly, north-easterly and northerly direction along the boundary of Lot 62 to the point at which the common boundary of Lot 62 and Lot 3 FP6331 meets the southern boundary of Venus Bay Road, then in a straight line by the shortest route along (Venus Bay Road) to the south-western corner of Lot 58 DP34994, then in a straight line by the shortest route to the eastern boundary of the Lot, then generally north-easterly and north-westerly along that boundary of Lot 58 and the prolongation of this boundary to the point at which the boundary intersects the low water mark, then south-westerly and north-westerly along the northern low water mark to the point of commencement. This area includes any jetty, boat ramp or structure projecting below the low water mark from within the area described above.



Made by the District Council of Elliston

on 19 November 2019

GEOFF SHERIDAN
Chief Executive Officer

DISTRICT COUNCIL OF FRANKLIN HARBOUR

Close of Roll for Supplementary Election

Due to the resignation of a member of the council, a supplementary election will be necessary to fill the vacancy of Area Councillor.

The voters roll for this supplementary election will close at 5.00pm on Friday 29 November 2019.

You are entitled to vote in the election if you are on the State electoral roll. If you have recently turned 18 or changed your residential or postal address you must complete an electoral enrolment form, available from post offices or online at www.ecsa.sa.gov.au

If you are not eligible to enrol on the State electoral roll you may still be entitled to enrol to vote if you own or occupy a property. Contact the council to find out how.

Nominations to fill the vacancy will open on Thursday 9 January 2020 and will be received until 12 noon on Thursday 23 January 2020.

The election will be conducted entirely by post with the return of ballot material to reach the Returning Officer no later than 12 noon on Monday 24 February 2020.

Dated: 21 November 2019

MICK SHERRY Returning Officer

REGIONAL COUNCIL OF GOYDER

ROADS (OPENING AND CLOSING) ACT 1991

Road Closure - Public Road, Leighton

Notice is hereby given, pursuant to section 10 of the Roads (Opening and Closing) Act 1991, that the **Regional Council of Goyder** proposes to make a Road Process Order to close and merge with Section 446, Hundred of Ayers, the whole of the unmade public road as delineated and lettered 'A' on the Preliminary Plan No. 19/0046.

A copy of the plan and a statement of persons affected are available for public inspection at the Council Office, 1 Market Square, Burra SA 5417 and the Adelaide Office of the Surveyor-General during normal office hours. The Preliminary Plan may also be viewed at www.sa.gov.au/roadsactproposals.

Any application for easement or objection must set out the full name, address and details of the submission and must be fully supported by reasons.

The application for easement or objection must be made in writing to the Council, 1 Market Square, Burra SA 5417 within 28 days of this notice and a copy must be forwarded to the Surveyor-General at GPO Box 1354 Adelaide 5001. Where a submission is made, the Council will give notification of a meeting at which the matter will be considered.

Dated: 23 October 2019

DAVID STEVENSON Chief Executive Officer

DISTRICT COUNCIL OF STREAKY BAY

South Australia

Liquor Licensing (Dry Areas) Notice 2019

Under section 131(1a) of the Liquor Licensing Act 1997

1—Short title

This notice may be cited as the *Liquor Licensing (Dry Areas) Notice 2019*.

2—Commencement

This notice comes into operation on 31 December 2019.

3—Interpretation

(1) In this notice—

Principal notice means the *Liquor Licensing (Dry Areas) Notice 2015* published in the Gazette on 5.1.15, as in force from time to time.

(2) Clause 3 of the principal notice applies to this notice as if it were the principal notice.

4—Consumption etc of liquor prohibited in dry areas

- (1) Pursuant to section 131 of the Act, the consumption and possession of liquor in the area described in the Schedule is prohibited in accordance with the provisions of the Schedule.
- (2) The prohibition has effect during the periods specified in the Schedule.
- (3) The prohibition does not extend to private land in the area described in the Schedule.
- (4) Unless the contrary intention appears, the prohibition of the possession of liquor in the area does not extend to—
 - (a) a person who is genuinely passing through the area if
 - i. the liquor is in the original container in which it was purchased from licensed premises; and
 - ii. the container has not been opened; or
 - (b) a person who has possession of the liquor in the course of carrying on a business or in the course of his or her employment by another person in the course of carrying on a business; or
 - (c) a person who is permanently or temporarily residing at premises within the area or on the boundary of the area and who enters the area solely for the purpose of passing through it to enter those premises or who enters the area from those premises for the purpose of leaving the area.
- (5) Schedule 1 and Schedule 2 are in substitution for Schedule—Streaky Bay Area 1 and Area 2 in the principal notice.

Schedule 1—Streaky Bay Area 1

1—Extent of prohibition

The consumption of liquor is prohibited and the possession of liquor is prohibited.

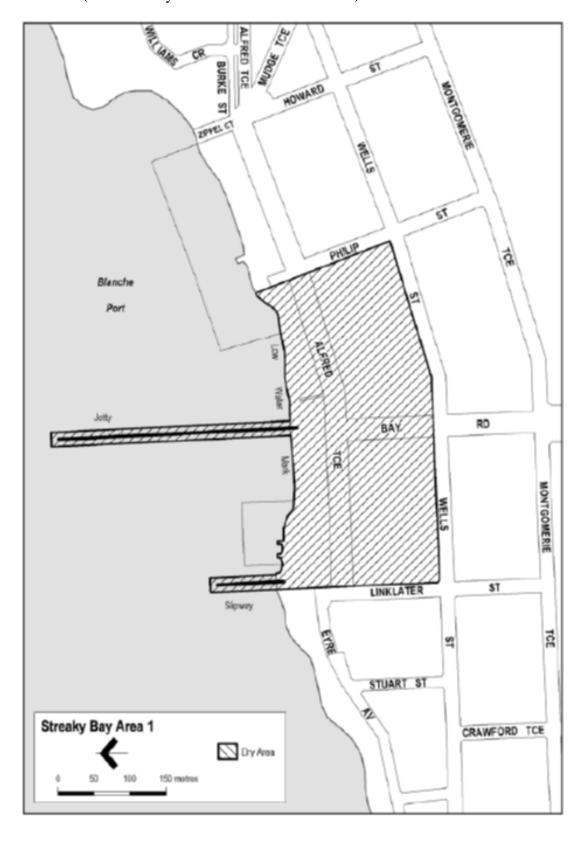
2—Period of prohibition

From 6.00pm on Tuesday, 31 December 2019 to 8.00am on Wednesday, 1 January 2020.

3—Description of area

The area in and adjacent to the town of Streaky Bay bounded as follows: commencing at the point at which the prolongation in a straight line of the eastern boundary of Linklater Street intersects the low water mark on the southern side of Blanche Port, then generally easterly along the low water mark to the point at which it is intersected by the prolongation in a straight line of the western boundary of Philip Street, then south-easterly along that prolongation and boundary of Philip Street to the northern boundary of Wells Street, then south-westerly and westerly along that boundary of Wells Street to the eastern boundary of Linklater Street, then northerly along that boundary of Linklater Street and the prolongation in a straight line of that boundary to the point of commencement. The area includes the whole of any jetty, boat ramp,

slipway or other structure that projects below the low water mark from within the area described (as well as any area beneath such a structure).



Schedule 2—Streaky Bay Area 2

1—Extent of prohibition

The consumption of liquor is prohibited and the possession of liquor is prohibited.

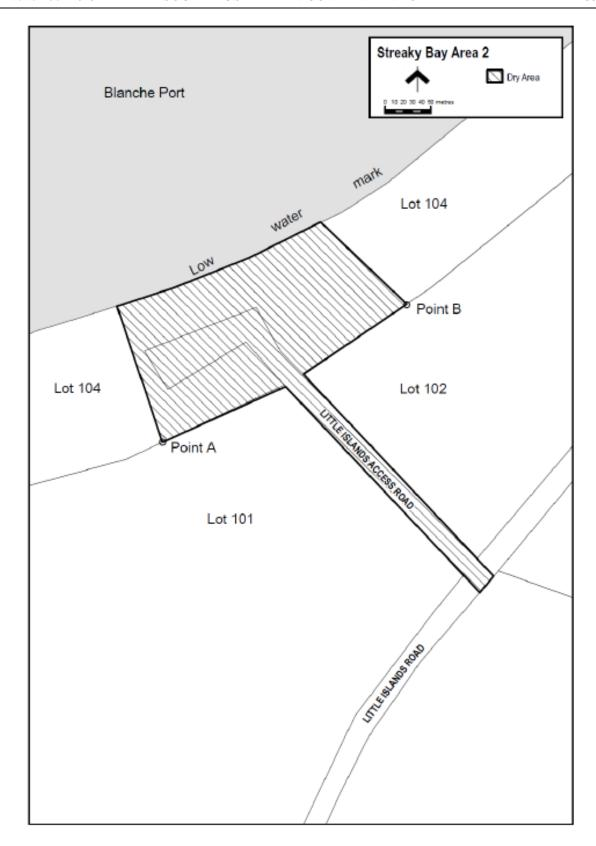
2—Period of prohibition

From 6.00pm on Tuesday, 31 December 2019 to 8.00am on Wednesday, 1 January 2020.

3—Description of area

The area adjacent to Streaky Bay, generally known as the Little Islands car park and access road (together with adjoining land), comprising—

- (a) the whole of that part of the Government road (the access road between Little Islands Road and the Little Islands car park) that lies between the north-eastern boundary of Lot 101 DP 70670 and the south-western boundary of Lot 102 DP 70670; and
- (b) the area at the north-western end of that part of the Government road (including a car park and other land) bounded on the south-east by the south-eastern boundary of Lot 104 DP 70670 from a point 140 metres south-west of the north-eastern boundary of Lot 101 DP 70670 ("point A") to a point 140 metres north-east of the south-western boundary of Lot 102 DP 70670 ("point B"), on the north-east by a straight line along the shortest route from point B to the low water mark of Blanche Port, on the north-west by the low water mark of Blanche Port and on the south-west by a straight line along the shortest route from the low water mark of Blanche Port to point A.



Made by the Liquor and Gambling Commissioner

on 21 November 2019

DISTRICT COUNCIL OF YANKALILLA

Close of Roll for Supplementary Election

Due to the resignation of a member of the council, a supplementary election will be necessary to fill the vacancy of Ward Councillor for Light Ward.

The voters roll for this supplementary election will close at 5.00pm on Friday 29 November 2019.

You are entitled to vote in the election if you are on the State electoral roll. If you have recently turned 18 or changed your residential or postal address you must complete an electoral enrolment form, available from post offices or online at www.ecsa.sa.gov.au

If you are not eligible to enrol on the State electoral roll you may still be entitled to enrol to vote if you own or occupy a property. Contact the council to find out how.

Nominations to fill the vacancy will open on Thursday 9 January 2020 and will be received until 12 noon on Thursday 23 January 2020.

The election will be conducted entirely by post with the return of ballot material to reach the Returning Officer no later than 12 noon on Monday 24 February 2020.

Dated: 21 November 2019

MICK SHERRY Returning Officer

YORKE PENINSULA COUNCIL

LIQUOR LICENSING (DRY AREAS) NOTICE 2019

Under section 131 (1ab) of the Liquor Licensing Act 1997

1—Short title

This notice may be cited as the Liquor Licensing (Dry Areas) Notice 2019.

2—Commencement

This notice comes into operation on 31 December 2019.

3—Interpretation

- (1) Pursuant to section 131 (1ab) of the Act, the Yorke Peninsula Council has declared that consumption and possession of liquor in the area described in the Schedule is prohibited in accordance with the provisions of the Schedule.
- (2) The prohibition has effect during the periods specified in the Schedule.
- (3) The prohibition does not extend to private land in the area described in the Schedule.
- (4) Unless the contrary intention appears, the prohibition of the possession of liquor in the area does not extend to:
 - (a) a person who is genuinely passing through the area if:
 - (i) the liquor is in the original container in which it was purchased from licensed premises; and
 - (ii) the container has not been opened; or
 - (b) a person who has possession of the liquor in the course of carrying on a business or in the course of his or her employment by another person in the course of carrying on a business; or
 - (c) a person who is permanently or temporarily residing in premises within the area or on the boundary of the area and who enters the area solely for the purpose of passing through it to enter those premises or who enters the area from those premises for the purpose of leaving the area.

SCHEDULE—STANSBURY AREA 1 AND AREA 2

1-Extent of prohibition

The consumption of liquor and the possession of liquor is prohibited.

2-Period of prohibition

From 10 pm on 31 December 2019 to 8 am on 1 January 2020.

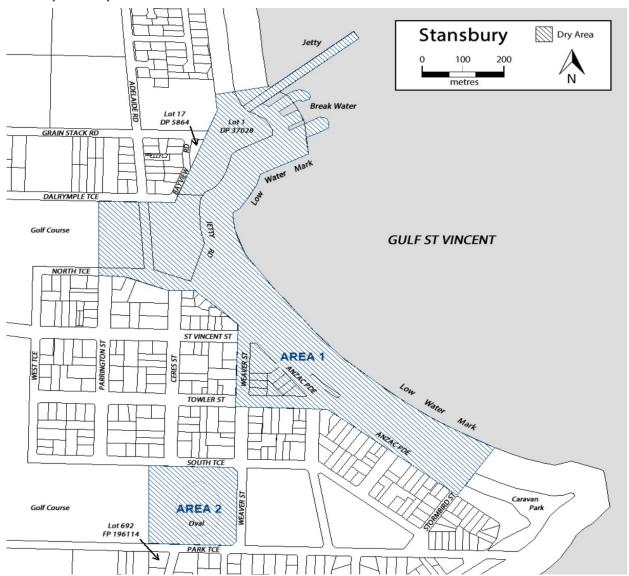
3—Description of area

The Area 1 in Stansbury is bounded as follows: commencing at the point at which the prolongation in a straight line of the south-eastern boundary of Stormbird Street intersects the low water mark on the western side of Gulf St. Vincent, then south-westerly along that prolongation to the south- western boundary of Anzac Parade, then north-westerly along that boundary of Anzac Parade of the northern boundary of Towler Street, then westerly along that that boundary of Towler Street to the western boundary of Weaver Street, the northerly along that boundary of Weaver Street and the prolongation in a straight line of that boundary of the south-western boundary of Anzac Parade, then generally north-westerly and westerly along that boundary of Anzac Parade and the southern boundary of North Terrace to the western boundary of Parrington Street, then along the prolongation in a straight line of then western boundary of Parrington Street to the southern boundary of Dalrymple Terrace, the easterly along that boundary of Adelaide Road, then in a straight line by the shortest route to the point at which the southern boundary of Bayview Road meets the eastern boundary of Adelaide Road, then generally easterly and north easterly along that boundary of Bayview Road to the point at which it meets the southern corner of Lot 17 DP 5864, then north-easterly and northerly along the western boundary of Lot 1 DP 37028 to the northern boundary of the Lot, then easterly along the northern boundary of Lot 1 and the prolongation in a straight line of the boundary to the low water mark on the western side of Gulf St. Vincent, then generally south-easterly along the low water mark to the northern side of Stansbury Jetty, then north-easterly south-easterly and south- westerly around the outer boundary of the jetty sock to the low water mark on the southern side of the jetty and any area beneath the jetty), then south-easterly along the low water mark to the northern side of the breakwater that forms the northern wall of the enclosed boat la

Area 2 will include the area bounded on the north by South Terrace, on the east by Weaver Street, on the south by Park Terrace and on the west by the prolongation in a straight line of the western boundary of Lot 692 FP 196114.

SHORT TERM DRY AREAS STANSBURY MAP

The consumption of alcohol and the possession of alcohol is prohibited from 10:00pm on Tuesday 31st December to 8:00am on Wednesday 1st January 2020.



Made by Yorke Peninsula Council

Dated: 21 November 2019

ANDREW CAMERON Chief Executive Officer

ADELAIDE AIRPORT LTD ("AAL")

Schedule of Aeronautical Charges

The prices shown in this schedule are inclusive of GST. Effective 17 February 2020.

	CHARGE BASE (see note i)		
SERVICE	Charge per Passenger	Passenger Charge Applies to (see Charge Rules)	Charge per 1,000 kg MTOW (pro-rata)
INTERNATIONAL RPT SERVICES			
Landing Charges	\$15.03	(1)	
Passenger Facility Charge ("PFC") - see note iv	\$9.54	(1)	
Government Mandated Charges	\$8.47	(3)	
Government Mandated Charges for international transit passengers	\$2.29	(5)	
DOMESTIC RPT SERVICES (Aircraft weighing more than 20,000 kg M	ATOW)		
Landing Charges	\$5.42	(2)	\$19.78
Passenger Facility Charge ("PFC") - see note iv	\$6.87	(2)	
Government Mandated Charges	\$5.13	(4)	

	CHARGE BASE (see note i)				
SERVICE	Charge per Passenger	Passenger Charge Applies to (see Charge Rules)	Charge per 1,000 kg MTOW (pro-rata)		
REGIONAL RPT SERVICES (Aircraft weighing less than 20,000 kg MTOW)					
Landing Charges	\$3.18	(2)	\$9.60		
Passenger Facility Charge ("PFC") - see note iv	\$1.65	(2)			
Government Mandated Charges	\$5.13	(4)			
LANDING CHARGES FOR DIVERSIONS					
International RPT services			\$12,25		
Domestic RPT services			\$9.09		
GENERAL AVIATION (minimum charges apply, see note ii)					
Freight aircraft			\$8.31		
Fixed wing aircraft not operating RPT services			\$8.31		
Rotary wing aircraft and unpowered aircraft			\$4.16		

AIRCRAFT PARKING CHARGES:

General aviation aircraft parked longer than two hours in designated general aviation parking areas and aircraft will incur a charge of \$18.11 per day or any part of a day.

Code "B" or greater - the charges for parking of Aircraft in the category of Code "B" or greater is by arrangement with AAL from time to time.

Definitions

- (A) **Government Mandated Services** means those services which AAL provides to RPT Operators and other users of the Airport which are mandated by the Commonwealth Government (in applicable legislation and ministerial or Commonwealth Department directions) or other lawful authority and includes (but are not limited to) the following services:
 - (i) Terminal passenger checked bag screening; and
 - (ii) Terminal passenger screening; and
 - (iii) airside inspections; and
 - (iv) other services required by the Commonwealth Government or other lawful authority.
- (B) **Infant** means children less than 2 years old, not occupying a seat.
- (C) **Landing Charge** means the amount from time to time charged by AAL to an aircraft operator in respect of the use by an aircraft of AAL's runways, taxiways and aprons. The Landing Charge is a single charge made on each arrival (landing) of an aircraft.
- (D) MTOW means maximum take-off weight as specified by the manufacturer
- (E) Passenger Facility Charge ("PFC") means the amount from time to time charged by AAL to an RPT Operator in respect of its Passengers using a Terminal for the purpose of recovering costs relating to the Terminals.
- (F) RPT (Regular Public Transport) Operation means an operation of an Aircraft for the purposes of the carriage of people, or both people and goods, of an air service that:
 - (i) is provided for a fee payable by persons using the service; and
 - (ii) is conducted in accordance with fixed schedules to or from fixed terminals over specific routes; and
 - (iii) is available to the general public on a regular basis.

Per Passenger Charge Rules

- (1) Applies to all arriving and departing passengers and excludes transit passengers, infants and positioning crew.
- (2) Applies to all arriving, departing and transit passengers and excludes infants and positioning crew.
- (3) Applies to departing passengers only and excludes infants and positioning crew.
- (4) Applies to departing passengers and departing transit passengers and excludes infants and positioning crew.
- (5) Applies to all transit passengers excluding infants arriving from a port outside Australia.

Notes

- Charge Base: An Aircraft Operator may elect, by agreement with AAL, and entirely at AAL's discretion, to incur Aeronautical Charges on a MTOW or Passenger basis, which basis is then fixed for the ensuing twelve (12) month period.
- ii. Minimum charge: a minimum charge applies to all General Aviation customers as follows:

(a) Fixed Wing Aircraft

\$48.57 per landing

(b) Rotary Wing Aircraft \$24.26 per landing

- iii. AAL has a growth incentive scheme which provides discount on the landing charges indicated above for airlines which exceed a target growth rate for the year. Details of this scheme are available to airlines on request.
- iv. The PFC will be adjusted annually by the increase in the Consumer Price Index (All Groups Weighted Average of Eight Capital Cities) on the anniversary date of the commencement of charging for the PFC (17 February 2006). The PFC will be reviewed every five years; the next review date is 17 February 2021.
- v. Calculations of GST exclusive amounts should be made to four decimal places.

Dated: 14 November 2019

NATIONAL ELECTRICITY LAW

The Australian Energy Market Commission (AEMC) gives notice under the National Electricity Law as follows:

Under ss 102 and 103, the making of the *National Electricity Amendment (Minor changes) Rule 2019 No. 9* (Ref. ERC0269) and related final determination. All provisions commence on **21 November 2019**.

Documents referred to above are available on the AEMC's website and are available for inspection at the AEMC's office.

Australian Energy Market Commission

Level 6, 201 Elizabeth Street Sydney NSW 2000

Telephone: (02) 8296 7800 www.aemc.gov.au

Dated: 21 November 2019

NATIONAL ENERGY RETAIL LAW

The Australian Energy Market Commission (AEMC) gives notice under the National Energy Retail Law as follows:

Under ss 259 and 261, the making of the *National Energy Retail Amendment (Minor changes) Rule 2019 No. 1* (Ref. RRC0029) and related final determination. Schedule 1 will commence on **21 November 2019**. Schedules 2 and 3 will commence on **19 March 2020**.

Under s 256, the making of a draft determination and related draft rule on the *Regulating conditional discounting* (Ref. RRC0028) proposal. Written requests for a pre-determination hearing must be received by **28 November 2019**. Submissions must be received by **16 January 2020**.

Submissions can be made via the AEMC's website. Before making a submission, please review the AEMC's privacy statement on its website. Submissions should be made in accordance with the AEMC's *Guidelines for making written submissions on Rule change proposals*. The AEMC publishes all submissions on its website, subject to confidentiality.

Written requests should be sent to submissions@aemc.gov.au and cite the reference in the title. Before sending a request, please review the AEMC's privacy statement on its website.

Documents referred to above are available on the AEMC's website and are available for inspection at the AEMC's office.

Australian Energy Market Commission

Level 6, 201 Elizabeth Street Sydney NSW 2000 Telephone: (02) 8296 7800

www.aemc.gov.au
Dated: 21 November 2019

NATIONAL GAS LAW

The Australian Energy Market Commission (AEMC) gives notice under the National Gas Law as follows:

Under ss 311 and 313, the making of the *National Gas Amendment (Minor changes) Rule 2019 No. 4* (Ref. GRC0054) and related final determination. All provisions commence on **21 November 2019**.

Under ss 311 and 313, the making of the *National Gas Amendment (STTM Interface Protocol) Rule 2019 No. 5* (Ref. GRC0055) and related final determination. All provisions commence on **28 November 2019**.

Documents referred to above are available on the AEMC's website and are available for inspection at the AEMC's office.

Australian Energy Market Commission

Level 6, 201 Elizabeth Street Sydney NSW 2000

Telephone: (02) 8296 7800 www.aemc.gov.au

Dated: 21 November 2019

TRUSTEE ACT 1936

PUBLIC TRUSTEE

Estates of Deceased Persons

In the matter of the estates of the undermentioned deceased persons:

CAVAYE Angela Lamberta Maria late of 26 Commercial Road Hyde Park Retired Professor who died 14 March 2019

COLLINS Ethel Eva late of 122 Esplanade Semaphore Retired Shop Assistant who died 12 December 2018

GOODRICH Constance Clarice late of 40 Acacia Avenue Loxton of no occupation who died 2 March 2019

MORTON Valerie Joyce late of 84 Reservoir Road Modbury of no occupation who died 20 August 2018

MYERS Brenda late of 251 Payneham Road Joslin of no occupation who died 26 September 2019 SEARLE Myles Roger late of 4 Keith Street Hectorville of no occupation who died 5 May 2019

Notice is hereby given pursuant to the Trustee Act 1936, the Inheritance (Family Provision) Act 1972 and the Family Relationships Act 1975 that all creditors, beneficiaries, and other persons having claims against the said estates are required to send, in writing, to the office of Public Trustee at GPO Box 1338, Adelaide, 5001, full particulars and proof of such claims, on or before the 20 December 2019 otherwise they will be excluded from the distribution of the said estate; and notice is also hereby given that all persons indebted to the said estates are required to pay the amount of their debts to the Public Trustee or proceedings will be taken for the recovery thereof; and all persons having any property belonging to the said estates are forthwith to deliver same to the Public Trustee.

Dated: 21 November 2019

N S RANTANEN Acting Public Trustee

NOTICE SUBMISSION

Notices for publication must be submitted before 4 p.m. Tuesday, the week of intended gazettal.

Proofs of formatted content are supplied for all notice submissions. Alterations must be returned before 4 p.m. Wednesday.

The SA Government Gazette is compiled and published each Thursday. Requests to withdraw submitted notices must be received before 10 a.m. on the day of publication.

Gazette notices should be emailed as Word files—and signed PDF files if applicable—in the following format:

- Title (name of the governing legislation/department/organisation)
- Subtitle (description of notice)
- · A structured body of text
- Date of authorisation
- Name, position, and department/organisation of the authorising person

Please provide the following information in your email:

- Date of intended gazettal
- Details that may impact on publication of the notice
- Email address and phone number of the person authorising the submission
- Name of the person and organisation to be charged for the notice, if applicable
- Request for a quote, if required
- Purchase order, if required

EMAIL: governmentgazettesa@sa.gov.au

PHONE: (08) 8207 1025

WEBSITE: www.governmentgazette.sa.gov.au