

Victoria Government Gazette

No. G 2 Thursday 11 January 2001

GENERAL

GENERAL AND PERIODICAL GAZETTE

Copy to: Gazette Officer

The Craftsman Press Pty. Ltd. 125 Highbury Road, Burwood Vic 3125

Telephone: (03) 9926 1233 Facsimile: (03) 9926 1292 DX: 32510 Burwood

Email: gazette@craftpress.com.au

Advertising Rates and Payment

Private Notices

Payment must be received in advance with advertisement details.

30 cents per word - Full page \$180.00.

Additional costs must be included in prepayment if a copy of the gazette is required. Copy Prices - Page

\$1.50 - Gazette \$3.20 Certified copy of Gazette \$3.50. (all prices include Postage). *Cheques should be made payable to The Craftsman Press Pty. Ltd.*

Government and Outer Budget Sector Agencies Notices Not required to pre-pay.

Advertisements may be faxed or sent via email with a cover sheet, marked to the attention of the Gazette Officer. Floppy Disks (Mac & PC) can also be accepted. Costs can be calculated on the following basis:

Per Line	Typeset
Single column	\$1.55
Double column	\$3.10
Full Page	\$64.80

The Craftsman Press is pleased to offer a series of discounts from the typesetting costs.

- 1. Copy supplied on disk.
- 2. Copy supplied via email.
- 3. Artwork for forms and other material which require exact reproduction.

1. Copy supplied on disk.

Where a disk is supplied and there is minimum alteration required, 30% off.

Where a disk is supplied requiring extraneous matter stripped out and styles applied, 20% off.

2. Copy supplied via email.

Where a notice is sent via email and there is minimum alteration required, 25% off.

Where email is supplied requiring extraneous matter stripped out and styles applied, 15% off.

3. Artwork for forms and other material which requires exact reproduction.

Scanning and sizing of artwork for forms, to be reproduced in page format, **35% off.**

Copy Deadline for General Gazette

9.30 a.m. Monday - (Private Notices)

9.30 a.m. Tuesday - (Government and Outer Budget Sector Agencies Notices)

Advertisers should note:

- Late copy received at The Craftsman Press Pty. Ltd. after deadlines will be placed in the following issue of VGG, irrespective of any date/s mentioned in the copy (unless otherwise advised).
- Proofs will be supplied only when requested or at the direction of the Gazette Officer.
- No additions or amendments to material for publications will be accepted by telephone.
- Orders in Council may be lodged prior to receiving assent with the Governor's or Clerk's signature. They will only be published once approved and signed.
- Government and Outer Budget Sector Agencies please note: See style requirements on back page.

SPECIAL GAZETTES

Copy to: Gazette Officer

The Craftsman Press Pty. Ltd. 125 Highbury Road, Burwood Vic 3125

Telephone: (03) 9926 1233 Facsimile: (03) 9926 1292 Email: gazette@craftpress.com.au

Advertising Rates and Payment

Private Notices

Full Page \$360.00

Payment must be received in advance with notice details. Government and Outer Budget Sector Agencies Notices

Typeset Full Page \$87.50

Note:

The after hours number for Special Gazettes is: Telephone: 0419 327 321

SUBSCRIPTIONS AND RETAIL SALES

Copies of the Victoria Government Gazette can be purchased from The Craftsman Press Pty. Ltd. by subscription.

The Victoria Government Gazette

General and Special - \$170.00 each year

General, Special and Periodical - \$227.00 each year

Periodical - \$113.00 each year

Subscriptions are payable in advance and accepted for a period of one year. All subscriptions are on a firm basis and refunds will not be given.

All payments should be made payable to The Craftsman Press Pty. Ltd.

Subscription enquiries:

The Craftsman Press Pty. Ltd.

125 Highbury Road, Burwood Vic 3125

Telephone: (03) 9926 1233

INDEX TO PRIVATE ADVERTISERS

C	
Carey Van Rompaey	36
D	
Dwyer Mahon & Robertson	36
E Ellinghous Waill	0.6
Ellinghaus Weill	90
L Littleton Hackford3	36
M Mills Oakley	36
P	
Perpetual Trustees Consolidated Limited 3	37
Perpetual Trustees Victoria Limited 3	37
Peter Gardener	37
S	
Stidston & Williams Weblaw	37
T	
Tess Cocks & Maddox	37

PUBLICATION OF THE VICTORIA GOVERNMENT GAZETTE (GENERAL) AUSTRALIA DAY PUBLIC HOLIDAY

PLEASE NOTE:

The Victoria Governnment Gazette for Australia Day week will be published on Thursday 25 January 2001. Copy deadlines for this issue and the issue the following week in remain unchanged ie copy for Private Advertisements must reach the Government Gazette Office by 9.30 am on the Monday of the week of publication. Copy for Government and **Outer Budget Sector Agencies Notices** must reach the Government Gazette Office by 9.30 am on the Tuesday of the week of publication.

Where urgent gazettal is required after hours, arrangements should be made with Ann White on 0419 327 321.

ANN WHITE Government Gazette Officer

PRIVATE ADVERTISEMENTS

DISSOLUTION OF PARTNERSHIP

Notice is hereby given that Malcolm Stuart McLean retired from the partnership known as McLean Bros (Harcourt) which carries on business at Danns Road, Harcourt, Victoria. The partnership will be carried on by Donald Stuart McLean and Allan Douglas McLean.

CAREY VAN ROMPAEY, solicitors 486 Neerim Road, Murrumbeena, Victoria 3163.

Re: WILLIAM FRANCIS MONAGHAN, late of Tempy in the State of Victoria, Farmer, deceased. Creditors, next-of-kin, and others having claims in respect of the estate of the deceased, who died on the 12 July 2000, are required by the Trustee Kathleen Mary Monaghan of Tempy in the State of Victoria, widow to send particulars to the Trustee by 5 March 2001 after which date the trustee may convey or distribute the assets having regard only to the claims of which the trustee then has notice.

DWYER MAHON & ROBERTSON. lawyers and consultants, 194-208 Beveridge Street, Swan Hill.

Re: JAMES ROBERT SLATTER, late of 31 Holloway Street, Boort, in the State of Victoria, Retired Farmer, deceased. Creditors, next-of-kin, and others having claims in respect of the estate of the deceased, who died on the 22 September 2000, are required by the Trustees Roger Frank Slatter of R.S.D. Boort in the State of Victoria, Farmer and Kenneth James Slatter of Heathcote in the State of Victoria, Financial Counsellor, to send particulars to the Trustees by 17 March 2001 after which date the trustees may convey or distribute the assets having regard only to the claims of which the trustees then have notice.

DWYER MAHON & ROBERTSON, lawyers and consultants, 194-208 Beveridge Street, Swan Hill.

AGNES BETTY JEFFREY, late of Flat 2, 245 Waverley Road, East Malvern, retired nursing sister, deceased. Creditors, next-of-kin and others having claims in respect of the estate of the deceased who died on 13 September 2000, are required by the personal representatives Equity Trustees Limited of 472 Bourke Street, Melbourne and Timothy Charles Gale of 29 Stonnington Place, Toorak, to send particulars to them care of the undermentioned solicitors by 19 March 2001 after which date the personal representatives may convey or distribute the assets having regard only to the claims of which they then have notice.

ELLINGHAUS WEILL, solicitors,

79-81 Franklin Street, Melbourne 3000.

Creditors, next-of-kin and others having claims in respect of the estate of GENOWEFA TARKA, late of 2 Tucker Court, Traralgon, Victoria, widow, deceased who died on 28 November 2000 are to send their claims to the trustee, IRENE NEWELL of 15 Cairnbrook Road, Glengarry, Victoria, care of the below mentioned solicitors by 12 March 2001 after which date she will distribute the assets of the deceased having regard only to the claims of which she then has notice.

LITTLETON HACKFORD, solicitors, Law Chambers, 115 Hotham Street, Traralgon 3844.

Creditors, next-of-kin and others having claims in respect of the estate of BARBARA JUNE JESSIE ARNOLD, deceased late of Darnlee Nursing Home, 33 Lansell Road, Toorak, Victoria, Gentlewoman but formerly of 4 Landguard Road, Cowes, Victoria are required by the executor, ANZ Executors & Trustee Company Limited of 530 Collins Street, Melbourne, Victoria to send particulars to it by 11 March 2001 after which date it may convey or distribute the estate having regard only to the claims of which it then has notice.

MILLS OAKLEY, 131 Queen Street, Melbourne.

Creditors, next-of-kin and others having claims in respect of the estate of HUMPHREY ROBERT JEFFERS (known as WILLIAM (BILL) JEFFERS), late of 20 Osborn Avenue, Kangaroo Flat, retired, deceased, who died on 27 November 2000, are required to send particulars of their claims to the executor Perpetual Trustees Consolidated Limited of 46 Queen Street, Bendigo by 19 March 2001 after which they will distribute the assets having regard only to the claims of which they have notice.

PERPETUAL TRUSTEES CONSOLIDATED LIMITED,

46 Queen Street, Bendigo.

Re: MARGARET SZILAGYI, late of Unit 1, 26 Orange Grove, Bayswater, Victoria 3153. Creditors, next-of-kin and others having claims in respect of the estate of the deceased (who died on 26 May 2000) are required by Perpetual Trustees Victoria Limited A.C.N. 004 027 258 of 50 Queen Street, Melbourne, Victoria to send particulars of their claims to the said Company by 19 March 2001 after which date it will convey or distribute the assets having regard only to the claims of which the Company then has notice after which date they will convey or distribute the assets.

PERPETUAL TRUSTEES VICTORIA LIMITED,

50 Queen Street, Melbourne.

Creditors, next-of-kin and others having claims against the estate of JOAN WINIFRED BULEY, late of 1/3 Crowley Road, Healesville in the State of Victoria, widow, deceased who died on 10 August 2000, are required to send particulars of the claims to the executors care of the undermentioned solicitor by 19 March 2001 after which date they will distribute the estate of the deceased having regard only to the claims of which they then have notice.

PETER GARDINER, solicitor, Office 1, 2 Colin Avenue, Warrandyte 3113.

Creditors, next-of-kin and others having claims against the estate of SYDNEY ELWOOD FENN, late of 10 O'Connell Street, Kingsbury in the State of Victoria, Retired Storeman, deceased who died on 22 October 2000, are required to send particulars of the claims to the executors care of the undermentioned solicitor by 19 March 2001 after which date they will distribute the estate of

the deceased having regard only to the claims of which they then have notice.

PETER GARDINER, solicitor,

Office 1, 2 Colin Avenue, Warrandyte 3113.

Creditors, next-of-kin and others having claims against the estate of WILLIAM OSBORNE NICHOLLS, late of 89/29 Fitzsimons Lane, Templestowe in the State of Victoria, retired school teacher, deceased who died on 22 July 2000, are required to send particulars of the claims to the executors care of the undermentioned solicitor by 19 March 2001 after which date they will distribute the estate of the deceased having regard only to the claims of which they then have notice.

PETER GARDINER, solicitor,

Office 1, 2 Colin Avenue, Warrandyte 3113.

LEONARD EDWIN HEATH, late of unit 56 Koorootang Court, 181-193 Osborne Drive, Mount Martha, Victoria deceased. Creditors, next-of-kin, and others having claims in respect of the estate of the deceased, who died on the 22 August 2000 are required by the trustee Ivy Gladys Heath of unit 56 Koorootang Court, 181-193 Osborne Drive, Mount Martha, Victoria to send particulars to her by the 10 March 2001 after which date the trustee may convey or distribute the assets, having regard only to a claims of which she then has notice.

STIDSTON & WILLIAMS WEBLAW, solicitors,

309 Main Street, Mornington.

JESSIE LAUDER CAMERON, late of Newcomb Private Nursing Home, 117 Helms Street, Newcomb in the State of Victoria, retired nurse, deceased. Creditors, next-of-kin and others having claims in respect of the estate of the deceased who died on 22 August 2000, are required by the Trust Company of Australia Limited and Ian Ferguson Apted the executors named in the will of the deceased, to send particulars of their claims to them care of the undermentioned solicitors, by 15 March 2001 after which date they will distribute the assets having regard only to the claims of which they then had notice.

TRESS COCKS & MADDOX, 9/469 Latrobe Street, Melbourne 3000.

Unclaimed Moneys Act 1962

Register of Unclaimed Moneys held by the —

			Date when
	Total		Amount
	Amount	Description	first
	Due to	Of Unclaimed	became
Name of Owner on Books and Last Known Address	Owner	Money	Payable

KLIGER WOOD REAL ESTATE PTY LTD

\$

Victoria Government Gazette

S. & T. Fujimura, 2–1 Sunakoda Housono Seikatyou,

Sourakungun Kyoto, Japan 224.55 Cheque 28/06/99

00216

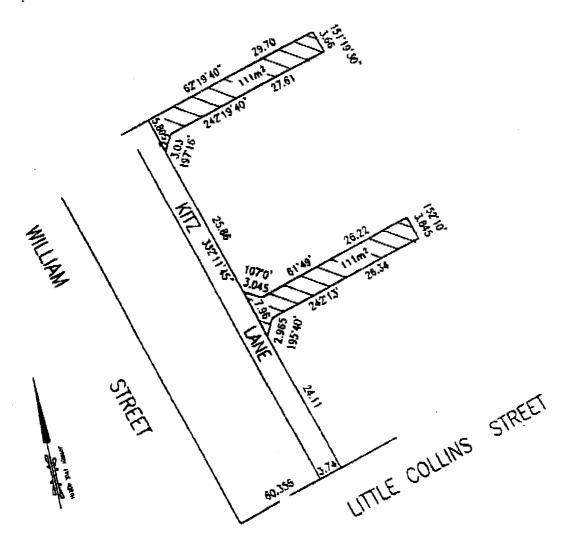
CONTACT: CANDY WAN, PHONE: (03) 9670 7777.

GOVERNMENT AND OUTER BUDGET SECTOR AGENCIES NOTICES

CITY OF MELBOURNE

Discontinuance of Road

Under Section 206(1) and Clause 3(a) of Schedule 10 of the **Local Government Act 1989**, Melbourne City Council, at its meeting on 20 November 2000 resolved to discontinue the roads known as Corporation Lane No.1551 and portion of Corporation Lane No.1519, Kitz Lane at No.450 Little Collins Street and Nos.483-501 Bourke Street, Melbourne as shown hatched on the plan hereunder.

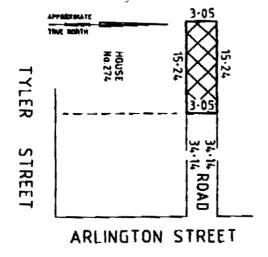


Dated 8 January 2001

40

DAREBIN CITY COUNCIL Road Discontinuance

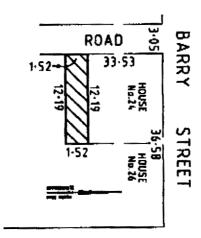
Under Section 206 and Schedule 10 Clause 3 of the Local Government Act 1989 the Darebin City Council at its Ordinary meeting held on 20 November 2000, formed the opinion that the road shown cross-attached on the plan below is not reasonably required as a road for public use and has resolved to discontinue the road and to sell the land from the road by private treaty subject to any right, power or interest held by the Melbourne Water Corporation (Yarra Valley Water Ltd.) in the road in connection with any sewers, drains, pipes, wires or cables under the control of the authority in or near the road.



PHILIP SHANAHAN Chief Executive Officer

DAREBIN CITY COUNCIL Road Discontinuance

Under Section 206 and Schedule 10 Clause 3 of the Local Government Act 1989 the Darebin City Council at its Ordinary meeting held on 20 November 2000, formed the opinion that the road shown cross-attached on the plan below is not reasonably required as a road for public use and has resolved to discontinue the road and to sell the land from the road by private treaty subject to any right, power or interest held by the Melbourne Water Corporation (Yarra Valley Water Ltd.) in the road in connection with any sewers, drains, pipes, wires or cables under the control of the authority in or near the road.



Victoria Government Gazette

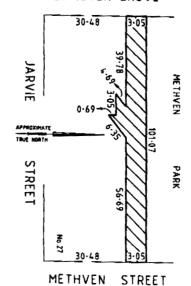
MCLACHLAN STREET

PHILIP SHANAHAN Chief Executive Officer

MORELAND CITY COUNCIL Road Discontinuance

Under Section 206 and Schedule 10 Clause 3 of the **Local Government Act 1989** the Moreland City Council at its Ordinary Meeting, held on 12 April 1999, formed the opinion that the road shown hatched on the plan below is not resonably required as a road for public use and has resolved to discontinue the road and sell the land from the road by private treaty.

LEINSTER GROVE

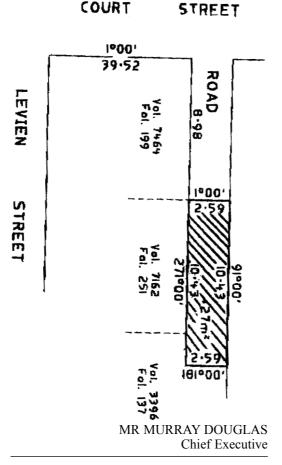


MARIA MERCURIO Chief Executive Officer

MOONEE VALLEY CITY COUNCIL Road Discontinuance

At its meeting on 12 December 2000 and acting under clause 3 of schedule 10 to the **Local Government Act 1989** Moonee Valley City Council resolved to discontinue the road shown hatched on the plan below.

The road is to be sold subject to any right, power or interest held by City West Water in the road in connection with any sewers, drains or pipes under the control of that authority in or near the road.



GREATER SHEPPARTON CITY COUNCIL Proposed New Local Law No.1

Environment

Notice is given that the Greater Shepparton City Council proposes to make Local Law No.1 to:

 (a) provide for the peace, order and good government of the municipal district of the Greater Shepparton City Council;

- (b) provide for those matters which require a Local Law under the Local Government Act 1989, and any other act;
- (c) provide for the administration of Council powers and functions, and for the issue of permits and infringement notices;
- (d) prohibit, regulate and control activities, events, practices or behaviour in places so that no detriment is caused to the amenity of the neighbourhood, nor nuisance to a person nor detrimental affect to a peson's property.

The Local Law covers the following matters, activities and uses:

Dangerous and unsightly land; storage of disused compartments, machinery and secondhand goods; toilet facilities on building sites; fires in open air (including incinerators; barbeques, etc.); burning of offensive material; chimney discharges; overhanging trees and shrubs; control of vermin or pests; noxious weeds; noise; camping in areas other than an approved camping ground; circuses, carnivals and festivals; recreation vehicles; roller blades and skateboards; servicing of vehicles on highways or Council land; debris on highways; building materials on highways or Council land; trading of goods or services on a highway or Council land; tables and chairs, movable signs and goods for display on a highway or Council land; street appeals; distribution of handbills; processions; abandoned shopping trolleys; discharge of water onto Council land; keeping of animals (dogs, cats, horses), birds, bees, pigeons, poultry and reptiles; animal excrement on a highway or Council land; dead livestock; fencing of grazing livestock; impoundment of livestock not securely fenced.

The Local Law replaces existing Local Law No.1 with a number of amendments.

Copies of the proposed Local Law may be inspected at or obtained from the Council Office in Welsford Street, Shepparton, or the Service Centre in Casey Street, Tatura.

Any person affected by the proposed Local Law may make a written submission relating to the proposed Local Law in accordance with Section 223 of the **Local Government Act 1989**. Submissions addressed to the Chief Executive Officer, Greater Shepparton City Council, Locked Bag 1000, Shepparton, 3632, must be lodged before 30 January 2001. A person making a submission may request to be heard in support of their submission.

BILL JABOOR Chief Executive Officer

GREATER SHEPPARTON CITY COUNCIL

Proposed New Local Law No.3 Maude Street Mall

Notice is given that the Greater Shepparton City Council proposes to make Local Law No.3 to:

- (a) provide for the peace, order and good management and operation of the Maude Street Mall; and
- (b) provide for those matters which require a Local Law under the Local Government Act 1989, and any other Act; and
- (c) provide for the administration of Council powers and functions, in relation to the Maude Street Mall, and for the issue of permits and infringement notices; and
- (d) prohibit, regulate and control activities, events, practices or behaviour in the Maude Street Mall so that no detriment is caused to the amenity of the Mall, nor nuisance to any person, nor detrimental affect to a person's property.

The Local Law covers the use and approval of vehicles and velocipedes in the Mall; prescribed hours for Mall activities; the nature of activities that require a permit from the Council; prohibition as to animals and birds in the Mall; damage to property, official signs; seizure, removal and detention of property unlawfully in the Mall; noise, signs and advertisements; and offensive behaviour.

The Local Law replaces existing Local Law No.3 with the inclusion of a new clause relating to offensive behaviour.

Copies of the proposed Local Law may be inspected at or obtained from the Council Office in Welsford Street, Shepparton, or the Service Centre in Casey Street, Tatura.

Any person affected by the proposed Local Law may make a written submission relating to the proposed Local Law in accordance with Section 223 of the Local Government Act 1989. Submissions addressed to the Chief Executive Officer, Greater Shepparton City Council, Locked Bag 1000, Shepparton, 3632, must be lodged before 30 January 2001. A person making a submission may request to be heard in support of their submission.

BILL JABOOR Chief Executive Officer



Meeting Procedures (Amendment) Local Law

Notice is given that the Yarra City Council proposes to make the Local Law known as the Meeting Procedures (Amendment) Local Law No 11 pursuant to section 119 of the Local Government Act 1989 ("the Act").

The Local Law is made for the purpose of amending Council's principal local law - Meeting Procedures Local Law No.4. The local law shall provide for the conduct of a Councillors' forum segment at Council meetings that incorporates the transaction of general business, receiving of reports from delegates and enabling questions without notice from councillors to Council officers and amends clause 27 of the principal Meeting Procedures local law entitled "Order of Business".

The general purport of the proposed local law is to facilitate enhanced information sharing and communication at Council meetings as well as provide the opportunity for councillors to raise items of business not previously listed on the agenda.

A copy of the Meeting Procedures (Amendment) Local Law No.11 may be obtained from the Richmond Town Hall, 333 Bridge Road, Richmond and Collingwood Town Hall, 140 Hoddle Street, Abbotsford during normal office hours.

Any person may make a written submission relating to the proposed local law. Submissions received by Council no later than **Monday 29 January 2001** will be considered in accordance with section 223 of the Act. Any person requesting to be heard in support of a written submission is entitled to appear before a meeting of the Finance and Resources Comittee on Tuesday 6 February 2001 either personally or by a person acting on his of her behalf.

Written submissions may be lodged at the Council offices in person or may be posted to the Chief Executive Officer, P.O. Box 168, Richmond 3121.

For further information, contact Gary Mills, on 9205 5128 or Tim Brown on 9205 5010.

DEBORAH COLE Chief Executive Officer

Planning and Environment Act 1987 FRANKSTON PLANNING SCHEME

Notice of Amendment Amendment C7

The Frankston City Council has prepared amendment C7 to the Local Section of the Frankston Planning Scheme.

This notice forms part of the re-exhibition of Amendment C7 due to the omission of Map 1 to the Development Plan Overlay schedule 7 from the original notification dated 21 December 2000. As part of this re-exhibition the length of time for submissions about the amendment has been extended to 9 February 2001.

This Amendment proposes to:

- Rezone approximately 101 hectares of land at 160 Potts Road, Langwarrin from Special Use Zone 2 to Residential 1 and Environmental Rural.
- Include the land in a Development Plan Overlay, which requires the preparation of a subdivision concept plan, nature conservation management plan and traffic management plan. It also requires that any subdivision generally follow a concept development plan that is included in the schedule to the Development Plan Overlay.
- Reduce the extent of the Environmental Significance Overlay that currently applies to the whole of the land. The overlay will remain in those areas where the vegetation has been identified as being highly significant for nature conservation.
- Make a number of consequential changes, including changes to some strategic maps in the Municipal Strategic Statement.

The amendment can be inspected at Frankston City Council, Town Planning Department, Civic Centre, Davey Street, Frankston Vic. 3199 and Department of Infrastructure, Customer Service Centre, Plaza Level, Nauru House, 80 Collins Street, Melbourne Vic. 3000.

Submissions about the amendment must be sent to Development Manager, Frankston City Council, P.O. Box 490, Frankston Vic. 3199, Attention: Mr John Eichler by 9 February 2001.

NICK CHARALAMBAKIS Development Manager

Planning and Environment Act 1987

WHITTLESEA PLANNING SCHEME
Notice of the Preparation of an Amendment to
a Planning Scheme and Notice of an
Application for Planning Permit
Amendment C15
Application 705973

The land affected by the Amendment and the application is located on the north-west cornerof Plenty Road and Settlement Road, Bundoora. The Amendment area comprises of fourteen parcels of land identified as 25, 27, 29 and 31 Plenty Road; 1, 3, 5, 7 and 9 Nickson Street and 6, 8, 10, 12 and 14 Settlement Road.

The Amendment proposes to change the Whittlesea Planning Scheme by rezoning the above parcels of land from Residential 1 and Business 2 Zones to the Business 1 Zone. The Amendment will facilitate an extension to the Bundoora Shopping Centre that will accommodate a variety of small and large scale retail land uses along with associated car parking.

The application is for a permit to develop the land for a supermarket, specialty shops, a community facility and associated car parking. The proposal will be located to the south of Nickson Street, approximately 30m from the Plenty / Settlement Roads intersection and will have a total floor area of 4.902m2.

The organisation that requested the amendment and the application for the permit is Lascorp Development Group (Aust) Pty Ltd.

You may inspect the amendment and the application, the explanatory report about the amendment and application and any associated documents that support the amendment and application, at the office of the planning authority, the City of Whittlesea, the office of the Department of Infrastructure and at the Bundoora Shopping Centre which are located at City of Whittlesea, Planning Services

Department, Civic Centre, Ferres Boulevard, South Morang 3752; Bundoora Optical Centre, Shop 7/41, Plenty Road, Bundoora 3083 and Department of Infrastructure, Customer Service Centre, Upper Plaza, Nauru House, 80 Collins Street, Melbourne 3000.

This can be done during office hours and is free of charge.

Any person who may be affected by the amendment or by the granting of the permit may make a submission to the planning authority.

The closing date for submission is 12 February 2001. A submission must be sent to The Chief Executive Officer, City of Whittlesea, Locked Bag 1, Bundoora MDC 3083.

> **GRAEME BRENNAN** Chief Executive Officer

Department of Treasury and Finance SALE OF CROWN LAND BY PUBLIC AUCTION

Date of Auction: Saturday 10 February 2001.

Reference: 99/02446

Address of Property: Mollison Street,

Malmsbury

Crown Description: Allotment 4A, Section 6,

Parish of Edgecombe

Terms of Sale: Deposit 10%, Balance 60 days

Area: 0.313 ha

Officer Co-ordinating Sale: Peter Jackel, Victorian Government Property Group, Department of Treasury and Finance, 10/1 Macarthur Street, Melbourne, Vic. 3002

Selling Agent: L. J. Hooker Kyneton, 2 High Street, Kyneton.

> LYNNE KOSKY MP Minister for Finance

Transport Act 1983

TOW TRUCK DIRECTORATE OF **VICTORIA**

Tow Truck Applications

Notice is hereby given that the following applications will be considered by the Licensing Authority after 14 February 2001.

Notice of any objection to the granting of an application should be forwarded to reach the Director, Tow Truck Directorate of Victoria, Level 6, 14-20 Blackwood Street, North Melbourne (P.O. Box 666, North Melbourne 3051) not later than 8 February 2001.

Victoria Government Gazette

It will not be necessary for interested parties to appear on the date specified, unless advised in writing.

Hossack Smash Repairs (Vic) Pty Ltd. Application for variation of conditions of tow truck licence numbers TOW023 and TOW024 which authorises the licensed vehicles to be managed, controlled and operated from a depot situated at 1389 Sydney Road, Fawkner to change the depot address to 145 Somerset Road, Campbellfield.

Vicwide Auto Salvage Pty Ltd. Application for variation of tow truck licence numbers TOW640, TOW731, TOW030, TOW729, TOW578, TOW732, TOW728 and TOW546 which authorises the licensed vehicles to be managed, controlled and operated from a depot situated at 1389 Sydney Road, Fawkner to change the depot address to 145 Somerset Road, Campbellfield.

Dated 11 January 2001

STEVE STANKO Director

Transport Act 1983

VICTORIAN TAXI DIRECTORATE

Department of Infrastucture Commercial Passenger Vehicle Applications

Notice is hereby given that the following applications will be considered by the Victorian Taxi Directorate, a division of the Department of Infrastructure after 14 February 2001.

Notice of any objection to the granting of an application should be forwarded to reach the Manager, Licensing & Certification, Victorian Taxi Directorate, Level 6, 14-20 Blackwood Street, North Melbourne (P.O. Box 666, North Melbourne 3051) not later than 8 February 2001.

Copies of objections are forwarded to the applicants.

It will not be necessary for interested parties to appear on the date specified, unless advised in writing by the Department.

W. L. BRITTINGHAM, CARRUM DOWNS. Application to license one commercial passenger vehicle to be purchased in respect of one 1998 or later model Holden sedan with seating capacity for 4 passengers to operate a service from 28 Fernwren Place, Carrum Downs for the carriage of passengers for wedding parties, debutante balls and anniversaries.

- J. K. HALL, ATTWOOD. Application to license one commercial passenger vehicle to be purchased in respect of a current model Holden sedan with seating capacity for 4 passengers to operate a service from 37 Alanbrae Terrace, Attwood for the carriage of corporate clientele, staff and guests of Pryda (Aust) Pty Ltd to various corporate events, offices and seminars throughout Victoria.
- W. J. & C. A. KELLY, LANGWARRIN. Application for variation of conditions of license SV2189 which authorises the licensed vehicle to operate in respect of a 1962 Chrysler sedan with seating capacity for less than 12 seats to change the vehicle to a 1964 Plymouth convertible with seating capacity for 4 passengers.
- R. A. LORICH, CROYDON HILLS. Application to license one commercial passenger vehicle to be purchased in respect of a 1970 Ford coupe with seating capacity for 3 passengers to operate a service from 4 Moores Road, Riddells Creek for the carriage of passengers for wedding parties, debutante balls and winery tours of the Macedon Ranges and the Yarra Valley Region.
- P. F. O'KEEFE, TEMPLESTOWE. Application to license one commercial passenger vehicle to be purchased in respect of a 1965 Ford convertible with seating capacity for 3 passengers to operate a service from 4 Moores Road, Riddells Creek for the carriage of passengers for wedding parties, debutante balls and winery tours of the Macedon Ranges and the Yarra Valley Region.
- J. SHAGHAGHI, CHELSEA HEIGHTS. Application to license one commercial passenger vehicle to be purchased in respect of a current model Holden sedan with seating capacity for 4 passengers to operate a service from 19 Armiston Cresent, Chelsea Heights for the carriage of staff, corporate clientele and guests of the Australian Wheat Board, National Australia Bank, Mallesons Stephen Jacques Solicitors, Systematics and Tower Life Australia Limited to various coporate events, offices throughout the State of Victoria.

Note:

- (i) Passengers will be picked up/set down from hotels/motels and accomodation residences within the Melbourne Central Business District.
- (ii) Passengers wil be picked up/set down from Melbourne Airport, Tullamarine.
- R. J. TRAINOR, RIDDELLS CREEK. Application to license one commercial passenger vehicle to be purchased in respect of a 1966 Ford coupe with seating capacity for 3 passengers to operate a service from 4 Moores Road, Riddells Creek for the carriage of passengers for wedding parties, debutante balls and winery tours of the Macedon Ranges and the Yarra Valley Region.
- R. B. VAN EYK, SOUTH YARRA. Application to license one commercial passenger vehicle to be purchased in respect of any vehicle that meets the standards approved by the Victorian Taxi Directorate to operate as a hire car from 66 Toorak Road, South Yarra.

Dated 11 January 2000

RODNEY LEUNG Licensing & Certification Victorian Taxi Directorate

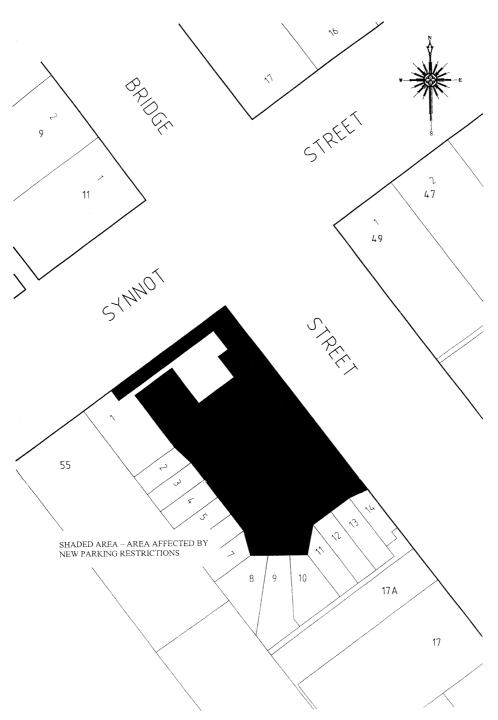
Road Safety Act 1986

ORDER UNDER SECTION 98

Extending Provisions to Car Park at 51-53 Synnot Street, Werribee in the City of Wyndham

- I, Brian John Negus, Regional Manager Metropolitan North West Region, delegate of the Minister for Transport under Section 98 of the **Road Safety Act 1986**, by this order extend the application of:
 - (a) Sections 59, 64, 65, 76, 77, 85-90, 99 and 100 of that Act; and
 - (b) The Road Safety (Road Rules) Regulations 1999; and
 - (c) Parts 5 and 6 and Schedules 3 and 4 of the Road Safety (General) Regulations 1999

to the car park at 51 - 53 Synnot Street, Werribee within the City of Wyndham, particulars of which are shown on the attached plan.



Dated 18 December 2000

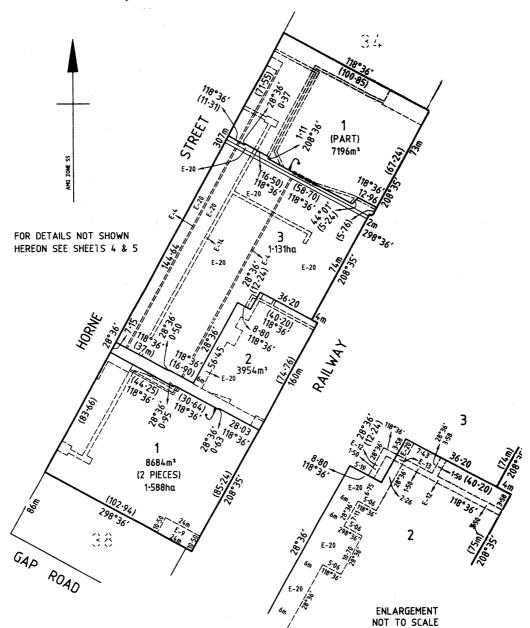
BRIAN NEGUS Regional Manager - Metropolitan North West Roads Corporation

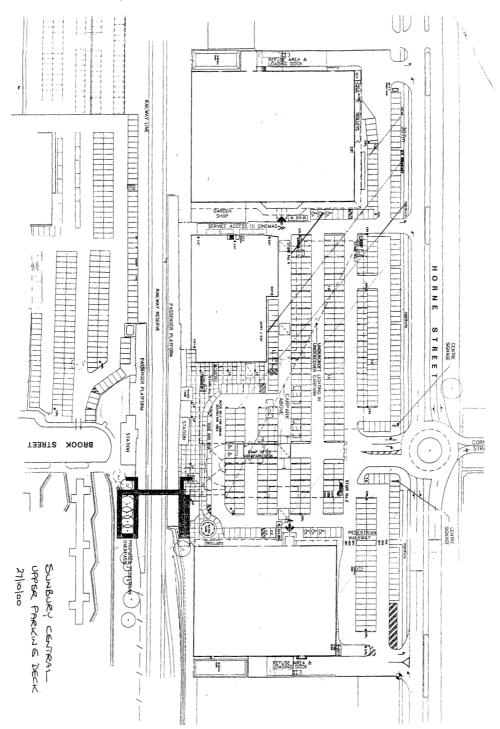
Road Safety Act 1986

ORDER UNDER SECTION 98

Extending Provisions to Car Park at 25-27 Horne Street, Sunbury in the City of Hume I, Brian John Negus, Regional Manager - Metropolitan North West Region, delegate of the Minister for Transport under Section 98 of the **Road Safety Act 1986**, by this order extend the application of:

- (a) Sections 59, 64, 65, 76, 77, 85-90, 99 and 100 of that Act; and
- (b) The Road Safety (Road Rules) Regulations 1999; and
- (c) Parts 5 and 6 and Schedules 3 and 4 of the Road Safety (General) Regulations 1999 to the car park at 25 27 Horne Street, Sunbury within the City of Hume, particulars of which are shown on the attached plan.





Dated 18 December 2000

BRIAN NEGUS Regional Manager - Metropolitan North West Roads Corporation

SUPREME COURT OF VICTORIA

Sitings 2001

The Judges have decided that the sittings of the Court in 2001 will be as follows:

FIRST TERM:

Monday, 29 January to Wednesday, 11 April.

SECOND TERM:

Wednesday, 18 April to Friday, 29 June.

COURT VACATION:

Monday, 2 July to Friday, 13 July.

THIRD TERM:

Monday, 16 July to Friday, 28 September.

FOURTH TERM:

Monday, 1 October to Friday, 21 December.

During the terms, Judges will sit on circuit for periods which may last for a full four weeks and in the Practice Court. Outside the terms, a number of Judges will sit in order to despatch business. A Judge will sit daily in the Practice Court from Tuesday, 2 January 2001.

Applications for Admission of Barristors and Solicitors will be taken on the following days during 2001:

Monday 5 March

Monday 2 April

Monday 7 May

Monday 4 June

Monday 6 August

Monday 3 September

Monday 1 October

Wednesday 7 November

Monday 3 December

The customary services for the Opening of the Legal Year in 2001 will be held on Monday, 29 January, 2001.

The customary services for the Opening of the Legal Year in 2002 will be held on Monday, 4 February, 2002.

SUPREME COURT OF VICTORIA

Circuits 2001

COURT OF APPEAL

The Court of Appeal will sit on circuit for the hearing and determination of criminal and civil business as follows:

BALLARAT: Tuesday 13 March, 2001 to Friday 23 March, 2001.

BENDIGO: Monday 13 August, 2001 to Friday 24 August, 2001.

TRIAL DIVISION

Note: The following dates have been fixed by the Supreme Court for the commencement of circuits in 2001. Practitioners should allow for the possibility that depending upon the amount of business available a circuit might last for a full four week period. If, however, there is insufficient business to be tried, any circuit sitting is liable to be cancelled. Notice whether the sittings will be held, will be published on or before the dates shown in the column headed "Notice Published".

G2

Month	Circuit	Cases set Down By	Notice Published	Sittings Begin	Sittings End
February	Geelong	18 December, 2000	1 January, 2001	29 January, 2001	23 February, 2001
March	Sale	15 January	29 January	26 February	23 March
April	Hamilton/Horsham	12 February	26 February	26 March	27 April
May	Warrnambool	19 March	2 April	30 April	1 June
September	Ballarat/Bendigo	16 July	30 July	27 August	21 September
October	Warrnambool	13 August	27 August	24 September	26 October
November	Shepparton/Wangaratta	17 September	1 October	29 October	23 November
December	Mildura	15 October	29 October	26 November	21 December

Geographic Place Names Act 1998

NOTICE OF REGISTRATION OF GEOGRAPHIC NAMES

The Registrar of Geographic Names hereby gives notice of the registration of the undermentioned place names and the definition of the boundaries.

File No.	Place Names	Proposer & Location
1618	Lynbrook	City of Casey. As set out on the map below.
	DANDENONIG HASTWISS ROAD THE THE THE THE STATE OF THE	HAMPTON PARK ROAD ROAD ROAD ROAD ROAD ROAD ROAD ROAD
	LYNDHURST	GOAD THE
	THOMPSONS	CRANBOURNE NORTH POLITICAL DE LA CONTRACTION DEL CONTRACTION DE LA CONTRACTION DE L

Office of the Registrar of Geographic Names.

c/- **LAND** *VICTORIA* 2nd Floor 456 Lonsdale Street Melbourne 3000

Geographic Place Names Act 1998

REGISTRATION OF AMENDMENT GEOGRAPHIC NAMES

The Registrar of Geographic Names hereby gives notice of the registration of amendment of the undermentioned place names and the definition of the boundaries.

File No.	Place Names	Proposer & Location
1701	The renaming of Lower Homebush within the Central Goldfields Shire to Bung Bong.	Central Goldfields Shire. The extension of Bung Bong to incorporate that part of Lower Homebush within the municipality.

Office of the Registrar of Geographic Names.

c/- LAND VICTORIA 2nd Floor 456 Lonsdale Street Melbourne 3000

> KEITH C. BELL Registrar of Geographic Names

Victoria Government Gazette

Geographic Place Names Act 1998

NOTICE OF REGISTRATION OF GEOGRAPHIC NAMES

The Registrar of Geographic Names hereby gives notice of the registration of the undermentioned place names and the definition of the boundaries.

File No.	Place Names	Proposer & Location
GPN 352	Jenkins Reserve	Moira Shire. Madeline Street, Numurkah.

Office of the Registrar of Geographic Names.

c/- LAND VICTORIA 2nd Floor 456 Lonsdale Street Melbourne 3000

> KEITH C. BELL Registrar of Geographic Names



Water Act 1989

NOTICE OF INTENTION TO DECLARE PROPERTIES SERVICED WITH RESPECT TO THE PROVISION OF WATER SUPPLY AND WASTEWATER SERVICES

Water and/or wastewater pipes have been laid and are available to provide services to each property in the areas referred below. The Central Gippsland Region Water Authority, trading as "Gippsland Water", declares the properties to be serviced for the purpose of the Water Act 1989, from the date of Practical Completion Certificate and water and wastewater tariffs will be liable from that date.

WATER SERVICED AREAS AS FOLLOWS:

Traralgon:	Milburn Court, Lots 24 to 39 on PS 428081M	20/10/2000
Traralgon:	Flinders Place, Blaxland Court and Franklin Street	
	Lots 92 to 104 on PS 431808U & Lots 105 to 120 on PS 431809S	22/09/2000
Sale:	Raglan Street, Lots 1 to 4 on PS 431821D	26/10/2000
Sale:	Spoonbill Place and Somerton Park Road	
	Lots 52, 53 and 54 on PS 406461A &	
	Lots 43, 44, and 45 on PS 406462X	02/11/2000
Briagolong:	McMillan Street, Lot 271 on PS 2563 Volume 9784 Folio 583	26/10/2000
	WASTEWATER SERVICED AREAS AS FOLLOWS:	
Traralgon:	Flinders Place, Blaxland Court and Franklin Street.	
Č	Lots 92 to 104 on PS 431808U & Lots 105 to 120 on PS 431809S	22/09/2000
Traralgon:	Milburn Court, Lots 24 to 39 on PS 428081M	20/10/2000
Traralgon:	Rocla Road, Lots 1 and 3 on PS 424144L	01/11/2000
Sale:	Raglan Street, Lots 1 to 4 on PS 431821D	26/10/2000
Sale:	Spoonbill Place and Somerton Park Road	
	Lots 52, 53 and 54 on PS 406461A &	
	Lots 43, 44, and 45 on PS 406462X	02/11/2000
	10	ID I A GEORGIA

JOHN MITCHELL Chief Executive Officer

Livestock Disease Control Act 1994

NOTICE OF CONTINUATION OF AN ORDER

Order Declaring Control Area Relating to Feeding of Mammalian Material

I, Keith Hamilton, Minister for Agriculture give notice of an Order under section 29 of the **Livestock Disease Control Act 1994** declaring the land being the State of Victoria to be a control area in respect of the exotic disease bovine spongiform encephalopathy and specifying the exceptions, prohibitions, restrictions and requirements which are to operate in the control area.

The Order prohibits the feeding of mammalian material to ruminants and provides for statements on invoices and labels that the stock food contains mammalian material.

The Order has effect for 60 days from the date hereof unless continued for any further period or periods.

A copy of the Order may obtained by telephoning the office of the Chief Veterinary Officer on (03) 9217 4248.

Dated 11 January 2001

KEITH HAMILTON Minister for Agriculture

Building Act 1983

BUILDING REGULATIONS 1994

Notice of Accreditation

Pursuant to Part 14 of the Building Regulations 1994 a Certificate of Accreditation (Number V01/01) has been issued to Rulehaven Pty Limited, of 40 Inkerman Street, Parramatta, New South Wales 2150, by the Building Control Commission for "Redstop uPVC Physical Termite Barrier".

The Building Regulations Advisory Committee appointed under Division 4 of Part 12 of the **Building Act 1993**, after examination of an application for the accreditation of Redstop uPVC Physical Termite Barrier, determined that Redstop uPVC Physical Termite Barrier complies with the requirements of: Volume One Clause BP1.1 and Volume Two Clause P2.1 of the Building Code of Australia 1996, as adopted by the Building Regulations 1994.

Conditions for use and identification are provided on the Certificate and in the four (4) data sheets attached to the Certificate.

COLIN McBURNEY
Secretary
Building Regulations Advisory Committee



Heritage Act 1995

NOTICE OF REGISTRATION

As Executive Director for the purpose of the Heritage Act, I give notice under section 46 that the Victorian Heritage Register is amended by including the Heritage Register Number 1912 the category described as a Heritage place:

St Peter's Church, Coleraine-Condah Road, Tahara, Glenlg Shire Council.

EXTENT

- 1. All of the building marked as follows on Diagram 1912 held by the Executive Director.
- 2. All the following specified objects: Wooden Pews c.1881, Hand carved blackwood altar, 1903, Hand carved English Oak pulpit, c. 1929, Stone Font.
- 3. All the land contained in the title Vol. 1921, folio 384123 marked on diagram 1912 held by the Executive Director being part of Crown Allotments 22 and 23, Section D, Parish of Tahara, County of Normanby.

Dated 8 January 2001

RAY TONKIN Executive Director

Associations Incorporation Act 1981

Sub-Section 36E(5)

Notice is hereby given that the incorporation of the associations mentioned below will be cancelled in accordance with Section 36E(3) of the **Associations Incorporation Act 1981** unless the Association notifies the Registrar within 28 days as to reasons why its incorporation should not be cancelled.

The Geelong Coeliac Support Group Inc. Ibis Basketball Club Inc.

The St. Francis of Assisi Houses and their Outreach Inc.

Wildlife Watch Inc.

Dated 4 January 2001

WAYNE NEW

Deputy Registrar of Incorporated Associations



SECTION 15 NOTICE

The Marine Board, on the recommendation of Nigel Caswell, Regional Manager, City and Bays, Parks Victoria, hereby gives notice under subsection 15(1) of the Marine Act 1988 that for the period from 7am to 2pm on Friday 26 January 2001 the operation of vessels and bathing is prohibited on the waters of the designated Port of Port Phillip as delineated with marker buoys within 520 metres of the waters edge between the seaward end of the Limeburners Point boat ramp breakwater and the western alignment of the Eastern Beach swimming enclosure, excluding vessels associated with the conduct of the "Oz Grand Prix Spectacular".

Reference No. 02-2001 Dated 8 January 2001

> JOHN LORD Chief Executive Marine Board of Victoria



Marine Act 1988

SECTION 15 NOTICE

The Marine Board, on the recommendation of Superintendent Peter Teather, a member of the Victoria Police, hereby gives notice under subsection 15(2) of the Marine Act 1988 that for the period from midnight on Monday 15 January 2001 to midnight Sunday 21 January 2001 the operation of vessels and bathing on the waters of the designated Port of Port Phillip within 200 metres of the "USS Shiloh" while berthed at Station Pier are prohibited, excluding vessels associated with the security and operation of the "USS Shiloh" and TT Line vessels.

Reference No. 01-2001 Dated 8 January 2001

> JOHN LORD Chief Executive Marine Board of Victoria

Marine Act 1988

NOTICE NO.13 AMENDING NOTICE NO.1 MADE UNDER SECTION 15(2)

Notice is hereby given of the following amendments to Notice No.1 made under section 15(2) of the **Marine Act 1988** and published in the Government Gazette G26 on 2 July 1998.

These amendments were made by the Marine Board of Victoria on 8 January 2001 under section 15(2) of the **Marine Act 1988** on the recommendation of Commander Robert J Hastings, a member of the Victoria Police.

Amendments to Notice No. 1 Amendments to Schedule 1 (Designated Port of Port Phillip)

- 1. In Item 4 of Schedule 1 after sub-item (y) insert -
- "(ya) The waters bounded by an imaginary line commencing at a "No Boating" sign situated on the foreshore at Point Norgate, Swan Bay, and extending approximately 30 metres seaward to a yellow buoy or pile; and then following an imaginary line of yellow buoys or poles to a yellow buoy or pole located approximately 70 metres to the seaward of Swan Point, Swan Island; thence approximately southerly for approximately 2 kilometres to the measured distance pile; thence approximately westerly to a "No Boating" sign on the foreshore at a point known as Sand Island, Queenscliff.

Amendments to Schedule 104 (Designated Port of Gippsland Lakes)

- 2. In Item 2 of Schedule 104 delete sub-item (s) and substitute with -
- "(s) All the waters of Newlands Arm, Paynesville bounded on the east by a line joining a speed limit notice on the southern shore approximately 100 metres east of private jetty No. 280/140A and a speed limit notice on the northern shore approximately 85 metres east of private jetty No. 97; ".
- 3. In Item 2 of Schedule 104 after sub-item (s) insert -
- "(sa) All the waters of Newlands Arm west of line extending northward from a speed limit notice on Butlers point to a speed limit notice on the northern shore of the

mainland from one hour after sunset to one hour before sunrise;"

- 4. In Item 6 of Schedule 104 delete sub-item (2).
- 5. In Schedule 104 after Item 6 insert Items 7 and 8 -
- 77. Prohibition of Specified Activities for the purposes of Clause 12.

The waters of North Arm between a line joining "Swimming Prohibited" signs on the eastern and western shores approximately 20 metres downstream of the Princes Highway bridge and a line joining "Swimming Prohibited" signs on the eastern and western shores approximately 20 metres upstream of the Princes Highway bridge are prohibited to swimmers.

8. Revocation of amending sub-items (s) and (sa) of Item 2 in Schedule 104.

Unless the Gippsland Ports Committee of Management recommends the continuation of the amendments to Items 2 and 6 in Schedule 104, those amendments are revoked 18 months after the date of publication in the Government Gazette and Items 2 and 6 in Schedule 104 made in Notice No.1 and published in the Government Gazette G26 on 2 July 1998 are reinstated."

6. After Schedule 149 insert Schedule 150.

"SCHEDULE 150

WATERS-MELTON RESERVOIR

Local Authority-Gippsland and Southern Rural Water Authority

Interpretation: In this Schedule - "the bridge" means the Melbourne to Ballarat railway bridge spanning Melton Reservoir.

- Excluded speed limits for the purpose of Clause 3(a).
 - The whole of the waters of Melton Reservoir downstream of the Melbourne to Ballarat railway bridge and approximately 3.5 kilometres upstream of the rail bridge are not subject to the requirements of Clause 3(a) of this notice unless otherwise specified in this Schedule.
- 2. 5 knot speed restriction zones for the purpose of Clause 7.
 - The following waters of Melton Reservoir are subject to a 5 knot speed restriction.

- (a) Upstream of an imaginary line between the signs and marked by yellow buoys located 3.5 kilometres upstream of the bridge;
- (b) North of an imaginary line between the signs and marked by buoys at the entrance to an inlet located approximately 3.4 kilometres north of the bridge;
- (c) North of an imaginary line between the signs and marked by yellow buoys at the entrance to an inlet located approximately 2.5 kilometres north of the bridge;
- (d) North of an imaginary line between the signs and marked by yellow buoys at the entrance to an inlet located approximately 2.0 kilometres north of the bridge;
- (e) North of an imaginary line between the signs and marked by yellow buoys at the entrance to an inlet located approximately 350 metres north of the bridge;
- (f) The waters bounded by an imaginary line between signs on opposite shores and marked by yellow buoys located approximately 50 metres upstream of the bridge and an imaginary line between signs on opposite shores and marked by yellow buoys located approximately 50 metres downstream of the bridge and including the inlet to Arnolds Creek.
- (g) West of an imaginary line between the signs and marked by yellow buoys at the entrance to two inlets located approximately 350 metres south of the bridge; and
- (h) West of an imaginary line between the signs and marked by yellow buoys at the entrance to an inlet located approximately 450 metres north west of the Reservoir retaining wall.
- 3. Area prohibited to vessels for the purposes of Clause 9.

The waters upstream of the Reservoir retaining wall for a distance of approximately 200 metres to an imaginary line between signs located on each bank and marked by red buoys are prohibited to vessels.

4. Revocation of Schedule

Unless Gippsland and Southern Rural Water Authority recommends the continuation of these rules, Schedule 150 is revoked 18 months after the date of publication in the Government Gazette and the rules made in Notice No.1 and published in the Government Gazette G26 on 2 July 1998 shall be reinstated."

Dated 8 January 2001

JOHN LORD Chief Executive

Adoption Act 1984

Under the functions and powers assigned to me by the Secretary, Department of Human Services under Section 10 (2) of the Community Welfare Services Act 1970 in relation to Section 5 of the Adoption Act.

I, Gabrielle Levine, approve the following person under Section 5(1) and Section 5(2)(b) of the Act as approved counsellor for the purposes of Section 35 of the Act.

Chris Kealy Anglicare - Western 41 Somerville Road Yarraville 3013

> GABRIELLE LEVINE Regional Director Department of Human Services Western Metropolitan Region

Planning and Environment Act 1987

BAYSIDE PLANNING SCHEME Notice of Approval of Amendment Amendment C10

The Minister for Planning has approved Amendment C10 to the Bayside Planning Scheme.

The Amendment comes into operation on the date this notice is published in the Government Gazette.

The Amendment rezones land at 33 Willis Street, Hampton from a Residential 1 Zone to a Business 1 Zone.

A copy of the Amendment can be inspected, free of charge, during office hours, at the Department of Infrastructure, Customer Service

Centre, Upper Plaza, Nauru House, 80 Collins Street, Melbourne and at the offices of the Bayside City Council, Royal Avenue, Sandringham.

PAUL JEROME Executive Director Planning, Heritage and Building Division Department of Infrastructure

Planning and Environment Act 1987

BAYSIDE PLANNING SCHEME Notice of Approval of Amendment Amendment C14

The Minister for Planning has approved Amendment C14 to the Bayside Planning Scheme.

The Amendment comes into operation on the date this notice is published in the Government Gazette.

The Amendment includes land 7 Brandon Road, Brighton within the Schedule to the Heritage Overlay and on Planning Scheme Map No. IHO on an interim basis whilst another amendment (to the same effect), to be processed by the Bayside City Council can proceed following due process to finality.

A copy of the Amendment can be inspected, free of charge, during office hours, at the Department of Infrastructure, Planning Information Centre, Upper Plaza, Nauru House, 80 Collins Street, Melbourne and at the offices of the Bayside City Council, Royal Avenue, Sandringham.

PAUL JEROME Executive Director Planning, Heritage and Building Division Department of Infrastructure

Planning and Environment Act 1987

BRIMBANK PLANNING SCHEME Notice of Approval of Amendment Amendment C12

The Minister for Planning has approved Amendment C12 to the Brimbank Planning Scheme

The Amendment comes into operation on the date this notice is published in the Government Gazette.

The Amendment rezones about 1.3 hectares of land on the north east corner of Corella Road and The Avenue, Brimbank (Lot 2615, PS 419706X) from Residential 1 to a Business 1 Zone, prohibits gaming in the proposed shopping centre and allows a permit to be issued to use and develop the land for the purpose of a supermarket, shops and offices.

A copy of the Amendment can be inspected, free of charge, during office hours, at the Department of Infrastructure, Planning Information Centre, Upper Plaza, Nauru House, 80 Collins Street, Melbourne and at the offices of the Brimbank City Council, Old Caulder Highway, Keilor.

PAUL JEROME Executive Director Planning, Heritage and Building Division Department of Infrastructure

Planning and Environment Act 1987

CARDINIA PLANNING SCHEME Notice of Approval of Amendment Amendment C12

The Minister for Planning has approved Amendment C12 to the Cardinia Planning Scheme.

The Amendment comes into operation on the date this notice is published in the Government Gazette

The Amendment rezones land to the north of Mulchay Road and to the west of Michael Street, Pakenham, from Rural Zone to Industrial 1 Zone, and removes the Environmental Significance Overlay from the land.

A copy of the Amendment can be inspected, free of charge, during office hours, at the Department of Infrastructure, Planning Information Centre, Upper Plaza, Nauru House, 80 Collins Street, Melbourne and at the offices of the Cardinia Shire Council, Henty Way, Pakenham.

PAUL JEROME Executive Director Planning, Heritage and Building Division Department of Infrastructure

Planning and Environment Act 1987

LODDON PLANNING SCHEME

Notice of Approval of Amendment Amendment C1

The Minister for Planning has approved Amendment C1 to the Loddon Planning Scheme.

The Amendment comes into operation on the date this notice is published in the Government Gazette.

The Amendment corrects two mapping errors and rezones one parcel of land as follows:

- Crown Allotment 21, Section Township and Parish of Boort, Corner of Victoria and Godfrey Streets, Boort from a Public Use Zone - Transport to a Township Zone.
- Part of Crown Allotment 39, Section B, Parish of Mologa, Corner of Brambley and McGillivray Streets, Pyramid Hill from a Rural Zone to part Public Use Zone - Local Government and part Township Zone.
- Crown Allotment 3C, Section F, Township of Inglewood, Kurting Road, Inglewood from a Public Conservation and Resource Zone to a Rural Living

A copy of the Amendment can be inspected, free of charge, during office hours, at the Department of Infrastructure, Planning Information Centre, Upper Plaza, Nauru House, 80 Collins Street, Melbourne and at the offices of the Loddon Shire Council, 41 High Street, Wedderburn.

> PAUL JEROME **Executive Director** Planning, Heritage and **Building Division** Department of Infrastructure

Planning and Environment Act 1987

MANNINGHAM PLANNING SCHEME

Notice of Approval of Amendment Amendment C9

The Minister for Planning has approved Amendment C9 to the Manningham Planning Scheme.

The Amendment comes into operation on the date this notice is published in the Government Gazette.

The Amendment introduces and applies on an interim basis until 31 December 2001, the Significant Landscape Overlay and Schedule 7 to land comprising the Domain subdivision, Templestowe pending permanent controls being processed through Ammendment C7.

A copy of the Amendment can be inspected, free of charge, during office hours, at the Department of Infrastructure, Planning Information Centre, Upper Plaza, Nauru House, 80 Collins Street, Melbourne and at the offices of the Manningham City Council, 699 Doncaster Road, Doncaster.

> PAUL JEROME **Executive Director** Planning, Heritage and **Building Division** Department of Infrastructure

Planning and Environment Act 1987

MORELAND PLANNING SCHEME

Notice of Approval of Amendment Amendment C1 Part 3

The Minister for Planning has approved Amendment C1 Part 3 to the Moreland Planning

The Amendment comes into operation on the date this notice is published in the Government

The Amendment rezones land at 34 Union Street, Brunswick from Industrial 3 Zone to Mixed Use Zone and includes it within the Design and Development Overlay and the Environmental Audit Overlay.

A copy of the Amendment can be inspected, free of charge, during office hours, at the Department of Infrastructure, Planning Information Centre, Upper Plaza, Nauru House, 80 Collins Street, Melbourne and at the offices of the Moreland City Council, 90 Bell Street, Coburg.

> PAUL JEROME **Executive Director** Planning, Heritage and **Building Division** Department of Infrastructure

Planning and Environment Act 1987

MORNINGTON PENINSULA PLANNING SCHEME

Notice of Approval of Amendment Amendment C11

The Minister for Planning has approved Amendment C11 to the Mornington Peninsula Planning Scheme.

The Amendment comes into operation on the date this notice is published in the Government Gazette

The Amendment rezones land at 25 and 27 Boneo Road, Rosebud (comprising Lots 2 and 3 on LP 11988) and situated on the north east corner of Maysbury Avenue and Boneo Road, Rosebud from a Residential 1 Zone to a Business 1 Zone and applies the Development Plan Overlay (Schedule 8 - Port Phillip Plaza Development Plan) over the land.

The Minister has granted the following permit under Division 5 Part 4 of the Act:
Permit No. P991727

Description of land: 25 and 27 Boneo Road, Rosebud (comprising Lots 2 and 3 on LP No. 11988) situated on the north east corner of Maysbury Avenue and Boneo Road, Rosebud.

A copy of the Amendment can be inspected, free of charge, during office hours, at the Department of Infrastructure, Planning Information Centre, Upper Plaza, Nauru House, 80 Collins Street, Melbourne and at the offices of the Mornington Peninsula Shire Council, Municipal Offices, Boneo Road, Rosebud; Queen Street, Mornington; and Marine Parade, Hastings.

PAUL JEROME Executive Director Planning, Heritage and Building Division Department of Infrastructure

Planning and Environment Act 1987

PORT PHILLIP PLANNING SCHEME Notice of Lapsing of Amendment Amendment C16

The Port Phillip City Council has resolved to abandon Amendment C16 to the Port Phillip Planning Scheme.

The Amendment proposed to rezone 222 Kings Way, South Melbourne from Industrial 3 to a Mixed Use Zone and include the land in an Environmental Audit Overlay.

The Amendment lapsed on 1 December 2000.

PAUL JEROME Executive Director Planning, Heritage and Building Division Department of Infrastructure

Planning and Environment Act 1987

YARRA RANGES PLANNING SCHEME

Notice of Approval of Amendment Amendment C2

The Minister for Planning has approved Amendment C2 to the Yarra Ranges Planning Scheme.

The Amendment comes into operation on the date this notice is published in the Government Gazette.

The Amendment:

- Rezones land at 365 Kallista-Emerald Road, Emerald from Public Use zone to Rural zone and requires that the land be consolidated with an adjoining lot;
- Modifies the restructure plan for 54
 Temple Road, Selby to allow for
 additional house entitlements on the 4
 remaining lots;
- Rezones land in the vicinity of Pavitt Lane and Sheffield Road, Kilsyth to allow for rural residential subdivision.

A copy of the Amendment can be inspected, free of charge, during office hours, at the Department of Infrastructure, Planning Information Centre, Upper Plaza, Nauru House, 80 Collins Street, Melbourne and at the offices of the Yarra Ranges Shire Council, Anderson Street, Lilydale.

PAUL JEROME Executive Director Planning, Heritage and Building Division Department of Infrastructure 60

Planning and Environment Act 1987

WHITEHORSE PLANNING SCHEME Notice of Approval of Amendment

Amendment C15

The Minister for Planning has approved Amendment C15 to the Whitehorse Planning

The Amendment comes into operation on the date this notice is published in the Government Gazette.

The Amendment changes the Schedules to Clauses 52.03 and 81 of the Whitehorse Planning Scheme.

The Amendment allows the construction of the Eastern Freeway extension and the completion of the Ringwood Bypass from Springvale Road, Nunawading to Ringwood Street, Ringwood in accordance with the adopted option announced by the Government in October 2000. It exempts all works and activities, from any prohibitions, constraints or permit requirements which may be contained elsewhere in the Planning Scheme.

A copy of the Amendment can be inspected, free of charge, during office hours, at the Department of Infrastructure, Planning Information Centre, Upper Plaza, Nauru House, 80 Collins Street, Melbourne and at the offices of the Whitehorse City Council, 379-397 Whitehorse Road, Nunawading.

> PAUL JEROME **Executive Director** Planning, Heritage and **Building Division** Department of Infrastructure

Planning and Environment Act 1987

MANNINGHAM PLANNING SCHEME

Notice of Approval of Amendment Amendment C8

The Minister for Planning has approved Amendment C8 to the Manningham Planning

The Amendment comes into operation on the date this notice is published in the Government Gazette.

The Amendment changes the Schedules to Clauses 52.03 and 81 of the Manningham Planning Scheme.

The Amendment allows the construction of the Eastern Freeway extension and the completion of the Ringwood Bypass from Springvale Road, Nunawading to Ringwood Street, Ringwood in accordance with the adopted option announced by the Government in October 2000. It exempts all works and activities required for the Freeway and Bypass construction, including surface works and tunnelling, from any prohibitions, constraints or permit requirements which may be contained elsewhere in the Planning Scheme.

A copy of the Amendment can be inspected. free of charge, during office hours, at the Department of Infrastructure, Planning Information Centre, Upper Plaza, Nauru House, 80 Collins Street, Melbourne and at the offices of the Manningham City Council, 699 Doncaster Road, Doncaster.

> PAUL JEROME **Executive Director** Planning, Heritage and **Building Division** Department of Infrastructure

Planning and Environment Act 1987

MAROONDAH PLANNING SCHEME

Notice of Approval of Amendment Amendment C17

The Minister for Planning has approved Amendment C17 to the Maroondah Planning

The Amendment comes into operation on the date this notice is published in the Government Gazette.

The Amendment changes the Schedules to Clauses 52.03 and 81 of the Maroondah Planning Scheme.

The Amendment allows the construction of the Eastern Freeway extension and the completion of the Ringwood Bypass from Springvale Road, Nunawading to Ringwood Street, Ringwood in accordance with the adopted option announced by the Government in October 2000. It exempts all works and activities required for the Freeway and Bypass construction, including surface works and tunnelling, from any prohibitions, constraints or permit requirements which may be contained elsewhere in the Planning Scheme.

A copy of the Amendment can be inspected, free of charge, during office hours, at the Department of Infrastructure, Planning Information Centre, Upper Plaza, Nauru House, 80 Collins Street, Melbourne and at the offices of the Maroondah City Council, Braeside Avenue, Ringwood.

PAUL JEROME Executive Director Planning, Heritage and Building Division Department of Infrastructure meets the standards approved by the Victorian Taxi Directorate to operate as hire cars from 107 Kearney Drive, Aspendale.

Dated 14 December 2000

IRENE KAMBOURIS Manager – Licensing & Certification Victorian Taxi Directorate

Transport Act 1983

VICTORIAN TAXI DIRECTORATE

Department of Infrastructure

Commercial Passenger Vehicle Applications

Notice is hereby given that the following applications will be considered by the Victorian Taxi Directorate, a division of the Department of Infrastructure after 14 February 2001.

Notice of any objection to the granting of an application should be forwarded to reach the Manager, Licensing & Certification, Victorian Taxi Directorate, Level 6, 14 – 20 Blackwood Street, North Melbourne (P.O. Box 666, North Melbourne 3051) not later than 8 February 2001.

Copies of objections are forwarded to the applicants.

It will not be necessary for interested parties to appear on the date specified, unless advised in writing by the Department.

M. R. Harding, Healesville. Application to license one commercial passenger vehicle to be purchased in respect of a 1986 Ford stretched limousine with seating capacity for 8 passengers to operate as a service from 103 Badger Creek Road, Heallesville, for the carriage of passengers for wedding parties, debutante balls, birthdays and on winery tours within the Yarra Valley Region.

Note: Passengers on winery tours will be picked up/set down from hotels/motels and accomodation residences within a 25km radius of the Heallesville Post Office.

R. L. Shaw, Aspendale. Application to license four commercial passenger vehicles to be purchased in respect of any vehicle that

ORDERS IN COUNCIL

Marine Act 1988 Interpretation of Legislation Act 1984 ORDER REVOKING AND APPROVING

ORDER REVOKING AND APPROVING PROPERLY QUALIFIED ANALYSTS

Order in Council

The Governor in Council acting under section 41A of the Interpretation of Legislation Act 1984 and section 32 of the Marine Act 1988 revokes the Order made on 25 November 1997 and published in the Government Gazette on 27 November 1997, insofar as that Order was made under the Marine Act 1988, and by this Order approves the following persons as properly qualified analysts for the purposes of that section:

BURKE, Jodie, CANAVAN, Gavan John, DE VERE, Bernadette Joan, GERSTNER-STEVENS, Joanne Frances, JONES, Linda Maree, KING, Christopher, KOTSOS, Alex, PEACE, Allison Wendy, QUINN, Catherine Anne, STEPHEN, Deborah Jane, TAUPIN, Jane Moira, WOODMAN, Peter Andrew.

This order is effective from the day on which it is made.

Dated 19 December 2000 Responsible Minister: CANDY BROAD Minister for Ports

HELEN DOYE Clerk of the Executive Council

Retail price will vary according to the number of pages in each special or periodical gazette. The table below sets out the prices that apply

	No. of Pages	
	(Including cover	
Price Code	and blank pages)	Price
A	1-16	\$2.90
В	17-32	\$4.30
C	33-48	\$5.90
D	49-96	\$9.15
E	97-144	\$11.85
F	145-192	\$14.00
G	193-240	\$16.15
H	241-288	\$17.20
I	289-352	\$19.35
J	353-416	\$22.60
K	417-480	\$25.80
L	481-544	\$30.10
M	545-608	\$34.40
N	609-672	\$38.70
O	673-736	\$43.00
P	737-800	\$47.30

ADVERTISERS PLEASE NOTE

As from 11 January 2001

The last Special Gazette was No. 3 dated 9 January 2001

The last Periodical Gazette was No. 1 dated 22 June 2000

CONTENTS		
	Page	
Estates of Deceased Persons	36	
Government and Outer Budget Sector		
Agencies Notices	39	
Orders in Council—	62	
Act — Marine		
Private Advertisements	36	

The Victoria Government Gazette is published by The Craftsman Press Pty. Ltd. with the authority of the Government Printer for the State of Victoria © State of Victoria 2001

ISSN 0819-5471

This publication is copyright. No parts may be reproduced by any process except in accordance with the provisions of the Copyright Act.

Products and services advertised in this publication are not endorsed by The Craftsman Press Pty. Ltd. or the State of Victoria and neither of them accepts any responsibility for the content or the quality of reproduction. The Craftsman Press Pty. Ltd. reserves the right to reject any advertising material it considers unsuitable for government publication.

Address all enquiries to the Government Printer for the State of Victoria

Government Information and Communications Branch Department of Premier and Cabinet Level 3, 356 Collins Street Melbourne 3000 Victoria Australia

RETAIL SALES

Information Victoria Bookshop 356 Collins Street Melbourne 3000. Telephone enquiries 1300 366 356

City Graphics Level 1, 520 Bourke Street Melbourne 3000 Telephone enquiries (03) 9600 0977

Recommended Retail Price \$1.70

Government and Outer Budget Sector Agencies please note: STYLE REQUIREMENTS.

To ensure that material received can be reproduced, and that errors are minimised, the following guidelines are to be observed when submitting material by fax.

Fax resolution:

Material sent by fax should be transmitted using Fine Resolution (200 dots per inch by 200 dpi).

Font size:

Use 12 point (10 pitch) or larger.

Font Style:

Clear plain font styles, such as Helvetica, should be used.

Graphics:

Line drawings should be transmitted as large as possible to ensure clarity. Drawings up to A4 size sent by fax using Fine Resolution provide a good quality for reproduction.

Avoid:

Italics, underlining and full justification.

Ensure document is square when sending as documents that are sent skewed are difficult to read and process.

