

### Victoria Government Gazette

No. G 6 Thursday 7 February 2002

#### **GENERAL**

#### **GENERAL AND PERIODICAL GAZETTE**

Copy to: Gazette Officer

The Craftsman Press Pty. Ltd.

125 Highbury Road, Burwood Vic 3125

Telephone: (03) 9926 1233 Facsimile: (03) 9926 1292 DX: 32510 Burwood

Email: gazette@craftpress.com.au

### Advertising Rates and Payment All prices include GST

Private Notices

Payment must be received in advance with advertisement details.

33 cents per word - Full page \$198.00.

Additional costs must be included in prepayment if a copy of the gazette is required. Copy Prices – Page \$1.65 – Gazette \$3.52 – Certified copy of Gazette \$3.85 (all prices include postage). *Cheques should be* 

made payable to The Craftsman Press Pty. Ltd.

Government and Outer Budget Sector Agencies Notices

Not required to prepay. Advertisements may be faxed or sent via email with a cover sheet, marked to the attention of the Gazette Officer.

Floppy Disks (Mac & PC) can also be accepted. Costs can be calculated on the following basis:

Per LineTypesetSingle column\$1.71Double column\$3.41Full Page\$71.28

The Craftsman Press is pleased to offer a series of discounts from the typesetting costs.

- 1. Copy supplied on disk.
- 2. Copy supplied via email.
- 3. Artwork for forms and other material which require exact reproduction.

#### 1. Copy supplied on disk.

Where a disk is supplied and there is minimum alteration required, 30% off.

Where a disk is supplied requiring extraneous matter stripped out and styles applied, 20% off.

#### 2. Copy supplied via email.

Where a notice is sent via email and there is minimum alteration required, 25% off.

Where email is supplied requiring extraneous matter stripped out and styles applied, 15% off.

3. Artwork for forms and other material which requires exact reproduction.

Scanning and sizing of artwork for forms, to be reproduced in page format, 35% off.

#### Copy Deadline for General Gazette

9.30 a.m. Monday - (Private Notices)

9.30 a.m. Tuesday - (Government and Outer Budget

Sector Agencies Notices)

#### Advertisers should note:

- Late copy received at The Craftsman Press Pty. Ltd. after deadlines will be placed in the following issue of VGG, irrespective of any date/s mentioned in the copy (unless otherwise advised).
- Late withdrawal of advertisements (after client approval, before printing) will incur 50 per cent of the full advertising rate to cover typesetting, layout and proofreading costs.
- Proofs will be supplied only when requested or at the direction of the Gazette Officer.
- No additions or amendments to material for publications will be accepted by telephone.
- Orders in Council may be lodged prior to receiving assent with the Governor's or Clerk's signature. They will only be published once approved and signed.
- Accounts over 90 days will be issued with a letter of demand.
- Government and Outer Budget Sector Agencies please note: See style requirements on back page.

#### SPECIAL GAZETTES

Copy to: Gazette Officer

The Craftsman Press Pty. Ltd.

125 Highbury Road

Burwood Vic 3125

Telephone: (03) 9926 1233

Facsimile: (03) 9926 1292 Email: gazette@craftpress.com.au

#### Advertising Rates and Payment

Private Notices

Full Page \$396.00

Payment must be received in advance with notice details.

Government and Outer Budget Sector Agencies Notices

Typeset

Full Page \$96.25

#### Note:

The after hours number for Special Gazettes is:

Telephone: 0419 327 321

#### SUBSCRIPTIONS AND RETAIL SALES

Copies of the *Victoria Government Gazette* can be purchased from The Craftsman Press Pty. Ltd. by subscription.

The Victoria Government Gazette

General and Special - \$187.00 each year

General, Special and Periodical – \$249.70 each year

Periodical - \$124.30 each year

Subscriptions are payable in advance and accepted for a period of one year. All subscriptions are on a firm basis and refunds will not be given.

All payments should be made payable to The Craftsman Press Pty. Ltd. Subscription enquiries:

The Craftsman Press Pty. Ltd.

125 Highbury Road, Burwood Vic 3125

Telephone: (03) 9926 1233

# INDEX TO PRIVATE ADVERTISERS

$\mathbf{A}$	R
Aitken Walker & Strachan	Randall Bell
Andrew G. J. Rowan	
	T
В	Tolhurst Druce & Emmerson
Basile & Co. Pty Ltd	
D	
Dwyer Mahon & Robertson	
${f F}$	
Frank Dennis & Associates	
$\mathbf{G}$	
Garden & Green	
George Cattermole	
I	
Ian F. Apted	
_	
J	
John Stewart	
1	
L  Littleton Hackford	
Littleton Hackford181	
M	
Mills Oakley Lawyers	
, , , , , , , , , , , , , , , , , , , ,	
P	
Perpetual Trustees Victoria Limited 181	

#### PRIVATE ADVERTISEMENTS

#### DISSOLUTION OF PARTNERSHIP

Take notice that the partnership between Volker Jentsch and David Brookes, trading as Upper Yarra Computer was dissolved on 21 December 2001.

#### DISSOLUTION OF PARTNERSHIP

Notice is hereby given that the partnership subsisting between Amanda Huynh Banh and Anh Hue Vuong carrying on business as hairdressers under the name of Mikarie Unisex Hair Salon at 292C Springvale Road, Springvale in Victoria, has been dissolved by mutual consent as from 21 January 2002.

Dated 1 February 2002

MARTIN J. H. HAIG, solicitor

#### DISSOLUTION OF PARTNERSHIP

Notice is hereby given that the partnership heretofore subsisting between Campbell Dishon, Sandra Dishon, and Bradley Haslett and Tanya Michelle Haslett carrying on business under the name Haslett and Dishon at Willaura has been dissolved by notice as from 5 January 2002.

Dated at Willaura 5 January 2002.

BRADLEY HASLETT
TANYA MICHELLE HASLETT

#### DISSOLUTION OF PARTNERSHIP

Notice is hereby given that Terry Cochrane of 332A South Road, Moorabbin, Victoria 3189, retired from the partnership with Tom Weibell and Peter Bosancic whose business was "Australian Finance Company" at 210 Evans Road, Cranbourne, Vic. 3977 in July 2001.

LEON HYMAN & ASSOCIATES, solicitors, 88 Walker Street, Dandenong, Vic. 3175.

ELIZABETH ANNIE BRETT, late of 20 Lisson Grove, Hawthorn, Victoria, gentlewoman. Creditors, next-of-kin and others having claims in respect of the estate of the deceased, who died on 25 October 2001, are required by the trustee, Geoffrey Stewart Brett of 7 West Terrace, Kensington, South Australia, retired, to send particulars to him care of the

undermentioned solicitors by 31 March 2002 after which date the trustee may convey or distribute the assets having regard only to the claims of which it then has notice.

AITKEN WALKER & STRACHAN, solicitors, 114 William Street, Melbourne, Victoria.

HERBERT NEWTON READ, late of Toppings Road, Wonga Park. Creditors, next-of-kin and others having claims in respect of the estate of the deceased, who died on 10 February 1998, are required by the personal representative Jillian Ruth Tainton of 565 Old Drouin Road, Drouin, to send particulars to her care of the undermentioned solicitors by 8 April 2002 after which date the personal representative may convey or distribute the assets having regard only to the claims of which she then has notice.

AITKEN WALKER & STRACHAN, solicitors, 114 William Street, Melbourne 3000.

AUDREY RITA TURNER, late of Camberlea Private Nursing Home, 629 Riversdale Road, Camberwell, home duties, deceased. Creditors, next-of-kin and others having claims in respect of the estate of the deceased, who died on 28 August 2001, are required by Equity Trustees Limited, ACN 004 031 298 and Karen Elizabeth Allingham, the proving executors of the will of the deceased, to send particulars to the executors in the care of the undermentioned solicitor, by 9 April 2002, after which date the executors may convey or distribute the assets, having regard only to the claims of which they then have notice.

ANDREW G. J. ROWAN, solicitor, Level 4, 472 Bourke Street, Melbourne 3000.

Re: Estate of WINIFRED MAY MAGEE, deceased. In the Estate of WINIFRED MAY MAGEE of 22 King Edward Street, Cohuna, in the State of Victoria, widow, deceased. Creditors, next-of-kin and all other persons having claims against the estate of the said deceased, are required by Allan Arthur Magee of 25 Livingstone Street, Cohuna, Victoria, the executor of the will of the said deceased, to send particulars of such claims to him in care of the

undermentioned solicitors within two months from the date of publication of this notice, after which date he will distribute the assets, having regard only to the claims of which they then have notice.

BASILE & CO PTY LTD., legal practitioners, 46 Wellington Street, Kerang, Vic. 3579.

Re: Estate of HAROLD LAMBERT POLE. Creditors, next-of-kin or others having claims in respect of the estate of HAROLD LAMBERT POLE, late of 46 Cumming Avenue, Birchip, in the State of Victoria, retired farmer, deceased, who died on 5 June 2001, are to send particulars of their claim to the executrix care of the undermentioned legal practitioners by Friday 19 April 2002 after which the executrix will distribute the assets having regard only to the claims of which she then has notice.

DWYER MAHON & ROBERTSON, legal practitioners, Beveridge Dome, 194–208 Beveridge Street, Swan Hill.

Re: JACK GILLIES BAKER, deceased. JACK GILLIES BAKER, late of 1 Duke Street, Richmond 3121, in the State of Victoria, deceased. Creditors, next-of-kin and others having claims in respect of the estate of the deceased, who died on 4 July 2001, are required by the executor, Penelope Gay of 14 Wellesley Street, Summer Hill 2130, in the State of New South Wales, to send particulars to them care of the undermentioned solicitors namely, Frank Dennis & Associates of 90 William Street, Melbourne 3000 on or before 25 March 2002 after which date the executors may convey or distribute the assets having regard only to the claims of which they then have notice.

FRANK DENNIS & ASSOCIATES, solicitors for the executor, 90 William Street, Melbourne 3000.

Re: GEORGE CHARLES BLACK, late of Leigh Street, Nyah West, Victoria, orchardist, deceased. Creditors, next-of-kin and others having claims in respect of the estate of the deceased, who died on 21 March 2001, are required by the trustee, Harry Alexander Black, to send particulars to him care of the undermentioned solicitors by 15 April 2002,

after which date the trustee may convey or distribute the assets, having regard only to the claims of which he then has notice.

GARDEN & GREEN, solicitors, 4 McCallum Street, Swan Hill 3585.

Re: LESLIE ARTHUR MOUNTNEY, late of 325–329 Canterbury Road, Bayswater, Victoria, retired nightwatchman, deceased. Creditors, next-of-kin and others having claims in respect of the estate of the deceased, who died on 27 October 2001, are required by the trustee, Lawrence Roger Mountney, to send particulars to him care of the undermentioned solicitors by 15 April 2002 after which date the trustee may convey or distribute the assets having regard only to the claims of which he then has notice.

GARDEN & GREEN, solicitors, 4 McCallum Street, Swan Hill 3585.

Re: ANTONINO MUSCARA, in the will called Antonio Muscara, late of Murray Valley Highway, Yarroweyah, Victoria, pensioner, deceased. Creditors, next-of-kin and others having claims in respect of the estate of the deceased, who died on 5 June 2001, are required by the trustees, Serafino Muscara of RMB 1051 Cobram, Victoria, farmer, son and Alberto Romano Zito of 38 Warkil Street, Cobram, Victoria, service station proprietor, friend, to send particulars to the trustees by 8 April 2002 after which date the trustees may convey or distribute the assets having regard only to the claims of which the trustees have notice.

GEORGE CATTERMOLE, solicitors, 39 High Street, Cobram 3644.

ERIC HIRST, late of 77 Clarke Street, Newtown, Victoria, retired estimator, deceased. Creditors, next-of-kin and others having claims in respect of the estate of the deceased, who died on 13 November 2001, are required by the executors, Robyn Margaret Loats of 140 Kenny Street, Hamilton, Victoria and Ian Ferguson Apted of 63 Yarra Street, Geelong, Victoria, solicitor, the applicants for Grant of Probate of the will dated 6 March 1992 of the deceased, to send particulars care of the undermentioned solicitor by 25 April 2002 after which date the executors may convey or distribute the assets

having regard only to the claims of which he then had notice.

IAN F, APTED, solicitor, 63 Yarra Street, Geelong 3220.

Creditors, next-of-kin and others having claims in respect of the estate of JOAN GENIVIVE FREEMAN, late of 93 McConnell Street, Kensington, Victoria, retired, deceased, who died on 29 November 2001, are requested to send particulars of their claims to the executor, Robert Edward Freeman, care of the undermentioned legal practitioner by 8 April 2002 after which date he will distribute the assets having regard only to the claims of which he then has notice.

JOHN STEWART, legal practitioner, 290 Racecourse Road, Newmarket.

Creditors, next-of-kin and others having claims in respect of the estate of CLARICE ENID HALLIDAY, late of 16 Anderson Street, Traralgon, Victoria, widow, deceased, who died on 16 December 2001, are to send their claims to the trustee, Beverley Brown of 6 Guntzler Court, Traralgon, Victoria, care of the below mentioned solicitors by 7 April 2002 after which date she will distribute the assets of the deceased having regard only to the claims of which she then has notice.

LITTLETON HACKFORD, solicitors, Law Chambers, 115 Hotham Street, Traralgon, Vic. 3844.

Creditors, next-of-kin and others having claims in respect of the estate of FREIDA ISABEL TURNER, late of 65 Cross's Road, Traralgon, Victoria, widow, deceased, who died on 2 January 2002, are to send their claims to the trustees, William Edmund Kirby of 9 Bernadette Court, Traralgon, Victoria and Marie Frances Lowe of Lot 6 Ashworth Drive, Traralgon, Victoria, care of the below mentioned solicitors by 1 April 2002 after which date they will distribute the assets of the deceased having regard only to the claims of which they then have notice.

LITTLETON HACKFORD, solicitors, Law Chambers, 115 Hotham Street, Traralgon, Vic. 3844. Estate of DEREK RANDAL CUMING. Creditors, next-of-kin and others having claims in respect of the estate of DEREK RANDAL CUMING, deceased, late of 4/64 Kooyongkoot Road, Hawthorn, Victoria, retired Royal Australian Air Force Officer, who died on 20 December 2001, are required by the executor, ANZ Executors & Trustee Company Limited, ACN 006 132 332 of 530 Collins Street, Melbourne, Victoria, to send particulars to it by 7 April 2002 after which date it may convey or distribute the assets having regard only to the claims of which it then has notice.

MILLS OAKLEY LAWYERS, 131 Queen Street, Melbourne.

Estate of JOAN LILLIAN McMICKEN. Creditors, next-of-kin and others having claims in respect of the estate of JOAN LILLIAN McMICKEN, deceased, late of 2/8 Malvern Street, Vermont, Victoria, retired, who died on 2 January 2002, are required by the executor, ANZ Executors & Trustee Company Limited, ACN 006 132 332 of 530 Collins Street, Melbourne, Victoria, to send particulars to it by 14 April 2002 after which date it may convey or distribute the assets having regard only to the claims of which it then has notice.

MILLS OAKLEY LAWYERS, 131 Queen Street, Melbourne.

MAVYS PATERSON OPPERMAN, late of Salford Park, 232/100 Harold Street, Wantima 3152. Creditors, next-of-kin and others having claims in respect of the estate of the deceased, who died on 15 October 2001, are required by Perpetual Trustees Victoria Limited, ACN 004 027 258 of 360 Collins Street, Melbourne, Victoria, to send particulars of their claims to the said company by 9 April 2002, after which date it will convey or distribute the assets, having regard only to the claims of which the company then has notice.

Creditors, next-of-kin and others having claims against the estate of ANTONIO MAZZA, late of 262 Malop Street, Geelong, who died on 27 September 2001, are required to send particulars of their claims to the legal representative of the deceased, Peter Alexander Bain of 256 LaTrobe Terrace, Geelong care of

Randall Bell, lawyer, Level 4, 117 Myers Street, Geelong 3220 on or before 28 April 2002 after which date he may convey or distribute the assets having regard only to the claims of which he then has notice.

RANDALL BELL, lawyer, Level 4, 117 Myers Street, Geelong 3220.

Creditors, next-of-kin and others having claims against the estate of CHARLES MICHAEL COLGAN, late of 3 Leaburn Avenue, Caulfield, gentleman, deceased, who died on 28 October 2001, are required to send particulars of their claims to John Patrick Toohey of 520 Bourke Street, Melbourne, Victoria, legal practitioner, the executor of the will of the said deceased on or before 30 April 2002 after which date he will distribute the assets having regard only to the claims of which he then has notice.

TOLHURST DRUCE & EMMERSON, solicitors, 520 Bourke Street. Melbourne.

### In the Supreme Court of the State of Victoria SALE BY THE SHERIFF

To the Highest Bidder at the Best Price Offered

On Wednesday 6 March 2002 at 2.30 p.m. at the Sheriff's Office, 8-20 King Street, Oakleigh, (unless process be stayed or satisfied).

All the estate and interest (if any) of Francis John Lawrenceson's of 3 Thelma Court, Delahay, proprietor of an estate in fee simple in the land described on Certificate of Title Volume 9048, Folio 815 which is a Unit and an Accessory Car Park Unit 18, being the land described on Certificate of Title Volume 9048, Folio 825, known as Unit 8, 21 Eldridge Street, Footscray.

Registered Caveat No. U463194L affects the said estate and interest.

No Reserve set
Terms – Cash/Eftpos
(Debit Card only. No Credit cards)
SW-00-006586-1
Dated 31 January 2002

S. BLOXIDGE Sheriff's Office

# In the Supreme Court of the State of Victoria SALE BY THE SHERIFF

On Wednesday 13 March 2002 at 2.30 p.m. at the Sheriff's Office, 8-20 King Street, Oakleigh, (unless process be stayed or satisfied).

All the estate and interest (if any) of Izzy Sette of 80 Couties Road, Panton Hill, as shown on Certificate of Title as Isidoro Sette, joint proprietor with Marianne Sette of an estate in fee simple in Lot 2 on Plan of Subdivision No. 300694Q consisting of 8.126 hectares and being the land more particularly described on Certificate of Title Volume 10058, Folio 667, upon which is erected a Two Storey Dwelling known as 80 Couties Road, Panton Hill.

Registered Mortgage No. S332448L and Section 173 **Planning and Environment Act 1987** No. S133475T affect the said estate and interest

Terms – Cash only SW-01-007731-8 Dated 7 February 2002

S. BLOXIDGE Sheriff's Office

# In the Supreme Court of the State of Victoria SALE BY THE SHERIFF

On Wednesday 13 March 2002 at 2.30 p.m. at the Sheriff's Office, 8-20 King Street, Oakleigh, (unless process be stayed or satisfied).

All the estate and interest (if any) of Charles Andrew Schembri of 30A Conrad Street, St Albans, as shown on Certificate of Title as Charles Andrew John Schembri, proprietor of an estate in fee simple in Lot 14 on Plan of Subdivision No. 85514 consisting of 10.873 hectares and being the land more particularly described on Certificate of Title Volume 8828, Folio 221, upon which is erected a house and the usual outbuildings known as 743 Coburns Road, Melton.

Registered Mortgage No. X127984X and the covenant contained in Transfer No. E641355 affect the said estate and interest.

Terms – Cash only SW-00-003840-2 Dated 7 February 2002

S. BLOXIDGE Sheriff's Office

In the Supreme Court of the State of Victoria SALE BY THE SHERIFF

On Thursday 14 March 2002 at 11.00 a.m. at the Sheriff's Office, 10 Dana Street, Ballarat, (unless process be stayed or satisfied).

All the estate and interest (if any) of Amina Sobh and Walid Sobh of 34 Butters Street, Reservoir, proprietors of an estate in fee simple in Lot 9 on Plan of Subdivision No. 96407 in the Parish of Buninyong consisting of approximately 2.023 hectares of thereabouts and being the land more particularly described on Certificate of Title Volume 8982, Folio 642 which is vacant land.

The property can be located by travelling south from Ballarat along the Midland Highway Clarendon. Turn North East into Clarendon-Lal Lal Road and travel to the Township of Lal Lal. The property is located in the Township of Lal Lal and is known as Lot 9 Woodlands Road, Lal Lal.

Terms - Cash only SW-00-011193-6 Dated 7 February 2002

S. BLOXIDGE

### Sheriff's Office

#### **Unclaimed Moneys Act 1962**

Register of Unclaimed Moneys held by the —

Name of Owner on Books and Last Known Address	Total Amount Due to Owner	Description Of Unclaimed Money	Date when Amount first became Payable
CASTRAN GILBERT			
	\$		
Shane Ingram, 3/149-151 Glenlyon Road, Brunswick	282.00	Cheque	21/04/00
Takahiro Kono, 14/149-151 Glenlyon Road, Brunswick	123.00	,,*	03/04/00
Chung Chin Hiong, 6/29 Portland Place, South Yarra	106.55	"	24/03/00
Tan Kuong Yong, 6/29 Portland Place, South Yarra	106.55	"	"
Chantel Marrow, 5/52 Pasley Street, South Yarra	145.00	,,	20/06/00
Scott Reimers, 3/119 Caroline Street, South Yarra	841.00	,,	21/11/00

01232

CONTACT: CHRISTINE WADDELL, PHONE: (03) 9827 1177

### GOVERNMENT AND OUTER BUDGET SECTOR AGENCIES NOTICES



#### CARDINIA SHIRE COUNCIL

Proposed Meeting Procedure Local Law

Notice is hereby given that the Cardinia Shire Council proposes to make Local Law No. 5 "Meeting Procedure Local Law".

The purposes and general purport of the Local Law are to:

- regulate the proceedings at meetings of the Council and special and advisory committees of the Council;
- set out a procedure for electing the Mayor;
- regulate the use of the common seal or any device resembling the common seal as required by Section 5(3)(c) of the Local Government Act 1989;
- repeal Local Law No. 1, "Council Procedures Local Law" and
- make provision for related administrative procedures.

A copy of the proposed Local Law and accompanying guidelines can be obtained from the Cardinia Shire Council, Henty Way, Pakenham.

Any person affected by the proposed Local Law may make a written submission in accordance with the provisions of Section 223 of the **Local Government Act 1989**. Submissions should be lodged within 14 days of the publication of this notice and should be forwarded to PO Box 7, Pakenham 3810.

Persons making a submission should state whether they wish to be heard in support of their submission. Any person who has made a written submission and requested to be heard in support of the submission will be given the opportunity to address a meeting of the Council or Committee appointed for the purpose and will be advised of the time and place of that meeting.

DON WELSH Chief Executive Officer



#### COUNCIL MEETING PROCEDURES AMENDMENT LOCAL LAW 2001

Notice is hereby given pursuant to Section 119(3) of the **Local Government Act 1989** that at a meeting of Moyne Shire Council held on Tuesday 22 January 2002, the Council made a local law titled "Council Meeting Procedures Amendment Local Law 2001."

Purpose of the Local Law

The purpose of the Local Law is to amend Local Law No. 4 – Council Meetings Procedures to:–

- to remove the word "Ordinary" and increase the quorum required for Council Meetings to six Councillors; and
- rescind a provision on voting numbers which conflicts with clause 90 (d) of the Local Government Act 1989.

General purport of the Local Law

The Local Law will:-

- a) increase the quorum required for Council Meetings from five to six Councillors;
- b) remove the reference to Ordinary Council Meetings only; and
- c) rescind a provision on voting numbers which conflicts with clause 90(d) of the Local Government Act 1989 which states "that a question is determined by the majority of the votes."

A copy of the Local Law may be inspected at or obtained from Council offices at Princes Street, Port Fairy; Jamieson Avenue, Mortlake and High Street, Macarthur. Office hours are 8.45am to 4.45pm.

GRAHAM SHIELL Chief Executive Officer



#### GENERAL (AMENDMENT) LOCAL LAW (NO. 1 OF 2001)

Notice is hereby given pursuant to Section 119 (3) of the **Local Government Act 1989** that at a meeting of the Moyne Shire Council held on Tuesday 22nd January 2001, the Council amended General Local Law (No. 1 of 1996) incorporating General (Amendment) Local Law No. 1 of 1998 with an amendment known as General (Amendment) Local Law (No. 1 of 2002)

#### Purpose of the Amendment

The purpose of the amendment is to prohibit sleeping or being accommodated in a caravan, trailer or vehicle on a Council Reserve without a permit or the consent of a manager.

#### General purport of the amendment

The amendment will replace the words "place, use, erect or occupy any tent or temporary shelter" with the words "place, pitch, erect or occupy for the purpose of sleeping or accommodation any camp, sleeping bag, tent, temporary shelter, caravan, trailer or vehicle".

The amendment will apply to a Council Reserve when the consent of a manager or a permit has not been obtained.

A copy of the amended Local Law may be inspected at, or obtained from Council Offices at Princes Street, Port Fairy, Jamieson Avenue, Mortlake and High Street, Macarthur. Office hours are 8.45am to 4.45pm.

GRAHAM SHIELL Chief Executive Officer

### Planning and Environment Act 1987

WODONGA PLANNING SCHEME

Notice of Amendment Amendment C13

The Wodonga Rural City Council has prepared Amendment C13 to the Wodonga Planning Scheme.

The Amendment proposes map changes to the Wodonga Planning Scheme, rezoning Lot 4 on Plan of Subdivision 407365Q, known as the Wodonga Country Golf Club from a Public Use Zone to a Public Park Recreation Zone and a 2.2 ha section of the Golf Club land fronting Parkers Road from a Special Use Zone to a Residential 1 Zone. The rezoning of land to residential will enable the development of a residential subdivision.

The Amendment can be inspected at: The City of Wodonga Offices, Hovell Street, Wodonga; Regional Office, Department of Infrastructure, 50–52 Clarke Street, Benalla and Department of Infrastructure, Floor 21, Nauru House, 80 Collins Street, Melbourne.

Submissions in writing in respect of the Amendment must be sent to the City of Wodonga, PO Box 923, Wodonga, Vic. 3689 by Monday 11 March 2002.

PETER MARSHALL Chief Executive Officer



#### Planning and Environment Act 1987

GLENELG PLANNING SCHEME

Notice of Amendment
Amendment C5

The Glenelg Shire Council has prepared Amendment C5 to the Glenelg Planning Scheme.

The Amendment affects all land covered by the Glenelg Planning Scheme.

The Amendment proposes to:

Amend the Planning Scheme Maps to include the Portland Harbour area partly as a Public Park and Recreation Zone and partly as a Public Use Zone. The Amendment also adjusts the Special Use 4 Zone to accurately indicate the Port of Portland land ownership. The Current Planning Scheme Maps do not indicate zoning for parts of the Portland Harbour area that accurately align with the Municipal boundary. The Harbour Area is proposed to be zoned consistent with the underlying public use and port zonings based on ownership and existing use.

- Amend the Planning Scheme Maps to include five parcels of land adjacent to the Portland Airport as a Rural Zone which is consistent with the underlying zoning. The land included is privately owned and does not form part of the Council Airport land.
- Amend the Planning Scheme Maps to include land generally bounded by Hurd Street, Tyres Street, the Safeway Car Park and Henty Street Portland as a Business 1 Zone which is consistent with the existing land use patterns and would allow expansion of commercial and car parking uses and developments in this location.
- Amend the Planning Scheme Maps to include land generally bounded by Henty Highway, Cope Street, Hanlon Parade, Lowe Street and The Dutton Way, Portland as a Residential 1 Zone which is consistent with the existing land use patterns and would allow expansion of residential uses and developments in this location.
- Amend the Planning Scheme Maps to include land generally bounded by Henty Highway, Princes Highway, The Dutton Way and north of the Maretimo Estate Portland in part as a Residential 1 Zone and in part as a Rural Living Zone which is consistent with the existing land use patterns and would allow expansion of residential uses and developments in this location.
- Amend the Planning Scheme Maps to delete the Development Plan Overlay controls which are an unnecessary duplication of controls contained elsewhere in the Planning Scheme.
- Include a revision of the Schedules to the Rural Living Zone to provide for a minimum allotment size of 2 Ha. The current minimum of 4 Ha is limiting development of the zone and the provision of adequate services and infrastructure.
- Include the Portland Foreshore Master Plan and its subsequent re-evaluation as incorporated reference documents within the Schedule to the Planning Scheme at Clause 36.02. The plan was incorporated in the former Portland Planning Scheme and has been through extensive exhibition and consultation processes.

- Include a revision of the Schedules to the Heritage Overlay to correct a number of errors and omissions contained in the adopted Planning Scheme.
- Delete the Development Plan Overlay control contained at Clause 43.04 together with the 6 Schedules associated with that clause contained in the Planning Scheme. The Development Plan Overlay controls are an unnecessary duplication of controls contained elsewhere in the Planning Scheme.
- Include the Portland Town Centre Study and Car Parking Precinct Plans as incorporated reference documents within the Schedule to the Planning Scheme at Clause 52.06-2. The Amendment also provides a basis for the provision of car parking for new development in the Portland Central Business Area that recognises existing car parking provision within private and public land.
- Include a revision of the Schedule to Clause 52.17 to the Planning Scheme to clarify that a permit is not required for specified Native Vegetation removal.
- Include a revision of the Schedule to Clause 81 of the Planning Scheme to include the Portland Airport Obstacle Limitation Plan as an incorporated document within the Planning Scheme. The Planning Scheme maps include an Overlay area adjacent to the Airport which controls glazing and noise issues associated with houses near the Airport. The Obstacle Limitation Plan limits the height of structures and plantations on land adjacent to the Airport and to ensure that new development does not compromise aircraft safety during approaches and departures
- Update the Table of Contents to the Planning Scheme.
- Include a revision of the List of Amendments to the Planning Scheme to include Amendment C5.

A copy of the Amendment can be inspected free of charge during office hours at: Glenelg Shire Council Customer Service Centre, Cliff Street, Portland, Vic. 3305.; the Department of Infrastructure, Customer Service Centre, Upper Plaza, Nauru House, 80 Collins Street, Melbourne, Vic. 3000 and Department of Infrastructure, Regional Office, 180 Fyans Street, South Geelong, Vic. 3220.

Submissions about the Amendment must be sent to the: Town Planning Department, Glenelg Shire Council, PO Box 152, Portland, Vic. 3305 by 5pm on Friday 15 March 2002.

#### **Planning and Environment Act 1987**

WANGARATTA PLANNING SCHEME

Notice of Amendment Amendment C8

The Rural City of Wangaratta has prepared an amendment to the Wangaratta Planning Scheme. The amendment proposes to introduce a revised Municipal Strategic Statement (MSS) as well as introducing a number of new and revised local planning policies. The new policies to be introduced are:

- North Wangaratta Industrial Policy;
- Small Lot Policy (replaces Excision of a Lot for an Existing Dwelling Policy and Boundary Realignments Policy);
- Rural Dwellings Policy (replaces Dwellings in Rural Zones Policy);
- Licensed Premises Policy;
- Central Activities Area Car Parking Policy;
- Medical Centres Policy;
- Wineries (Cellar Door Sales) Policy.

The amendment can be inspected free of charge during office hours at: Department of Infrastructure Customer Service Centre, Upper Plaza, Nauru House, 80 Collins Street, Melbourne; Department of Infrastructure, North East Region, 50–52 Clarke Street, Benalla and the Rural City of Wangaratta, 64–68 Ovens Street, Wangaratta.

Any person who may be affected by the amendment can make a submission to the Rural City of Wangaratta. Submissions in writing about the amendment must be sent to Frank Darke, Manager, Planning, PO Box 238, Wangaratta 3676 by close of business, Friday 8 March 2002.

FRANK DARKE Manager, Planning

### Planning and Environment Act 1987 WANGARATTA PLANNING SCHEME

Notice of Amendment Amendment C9

The Rural City of Wangaratta has prepared an amendment to the Wangaratta Planning Scheme. The amendment includes the introduction of two new local policies. These provide specific guidance for the use and development of land, both north and south of the Ovens River in the vicinity of Faithfull Street and Apex Park.

The amendment rezones land on the north eastern side of Faithfull Street, south-west of the Ovens River, between Ovens Street and Murphy Street from a Business 2 Zone to a Business 1 Zone

The amendment also includes properties at 48–58 Faithfull Street in a Public Acquisition Overlay, with Wangaratta City Council nominated as the acquiring authority.

Finally, the amendment includes all of the land along the north eastern side of Faithfull Street, south-west of the Ovens River, between Ovens Street and Murphy Street, in a Design and Development Overlay to enable specific design and built form objectives to be translated into planning controls.

The amendment can be inspected free of charge during office hours at: Department of Infrastructure Customer Service Centre, Upper Plaza, Nauru House, 80 Collins Street, Melbourne; Department of Infrastructure, North East Region, 50–52 Clarke Street, Benalla and the Rural City of Wangaratta, 64–68 Ovens Street, Wangaratta.

Any person who may be affected by the amendment can make a submission to the Rural City of Wangaratta. Submissions in writing about the amendment must be sent to Frank Darke, Manager, Planning, PO Box 238, Wangaratta 3676 by Friday, 8 March 2002.

FRANK DARKE Manager, Planning

#### Planning and Environment Act 1987

WHITTLESEA PLANNING SCHEME

Notice of Amendment

Amendment C24

The City of Whittlesea has prepared Amendment C24 to the Whittlesea Planning Scheme.

The Amendment applies to land on the east side of Bushmans Way, South Morang identified as 964C (Lot A on Plan of Subdivision 341895X), Plenty Road and known as 'The Farm Viganò'.

The Amendment proposes to change the Whittlesea Planning Scheme by incorporating the subject land within a Heritage Overlay. The Amendment also seeks to modify the Schedule to the Heritage Overlay by including the site within the current list of protected sites within the municipality.

The Amendment will provide heritage protection for the property under the relevant provisions of the Whittlesea Planning Scheme.

The Amendment can be inspected free of charge during office hours at: Department of Infrastructure, Customer Service Centre, Upper Plaza, Nauru House, 80 Collins Street, Melbourne 3000; City of Whittlesea, Planning Services Department, Civic Centre, Ferres Boulevard, South Morang 3752 or at the City of Whittlesea Website – www.whittlesea.vic.gov.au

Submissions to the Amendment must be sent to: The Chief Executive Officer, City of Whittlesea, Locked Bag 1, Bundoora MDC 3083 by 14 March 2002.

GRAEME BRENNAN Chief Executive Officer



#### Planning and Environment Act 1987 BRIMBANK PLANNING SCHEME

Notice of Amendment

Amendment C36

Planning Permit Application Number P010467

The land affected by the Amendment and the Application applies to land described as Lot 2, PS 414233T and part of a road reserve situated on the western side of Regan Street, St Albans.

The Amendment rezones all land described as Lot 2, PS 414233T and part of a road reserve situated on the western side of Regan Street, St Albans to a Residential 1 Zone and discontinues an approximately 50 metre service road off Regan Road, at the south-western corner frontage to the development.

You may inspect the Amendment, any documents that support the Amendment and the

explanatory report about the Amendment at Department of Infrastructure, Customer Service Centre, Upper Plaza, Nauru House, 80 Collins Street, Melbourne and Brimbank City Council, Keilor Office, Old Calder Highway, Keilor or Customer Service Centre, 301 Hampshire Road, Sunshine.

This can be done during office hours and is free of charge.

Any person who may be affected by the Amendment may make a submission to the planning authority.

The closing date for submission is 11 March 2002. A submission must be sent to: Mr John Roan, Brimbank City Council, PO Box 106, Keilor, Victoria 3036.

Creditors, next-of-kin and others having claims against the estate of any of the undermentioned deceased persons are required to send particulars of their claims to State Trustees Limited, ACN 064 593 148, 168 Exhibition Street, Melbourne, Victoria 3000, the personal representative, on or before 14 April 2002 after which date State Trustees Limited may convey or distribute the assets having regard only to the claims of which State Trustees Limited then has notice.

DAVIS, Ernest John, late of the Grove Nursing Home, 14 The Grove, Coburg, pensioner, who died 1 December 2001.

ELLIS, Matthew Vernon, late of 2/7 Howe Street, Murrumbeena, Victoria, retired, who died 18 November 2001.

WALTERS, Donald James, also known as Donald Dennett James Walters, late of Latrobe Private Nursing Home, 14 Como Street, Alphington, retired, who died 25 November 2001.

Dated at Melbourne, 1 February 2002

CATHY VANDERFEEN Manager, Estate Management State Trustees Limited

#### STATE TRUSTEES LIMITED ACN 064 593 148

Section 79

Notice is hereby given that State Trustees Limited, ACN 064 593 148 intends administering the estates of:—

NATHALIE GWENDRITH HILL, late of 8 Shaw Court, Merlynston, Victoria, retired, deceased, who died 13 January 2002, leaving a will dated 11 February 2000.

- DOROTHY RETALLICK, late of Annandale Nursing Home, 76 Johnston Street, Annandale, New South Wales, pensioner, deceased intestate, who died 6 December 2001.
- JEAN MARGARET ROWLAND, late of Glenlyn Aged Care Facility, 34 Finchley Avenue, Glenroy, pensioner, deceased intestate, who died 6 December 2001.
- LEWIS JAMES WILLIAMS, late of Ti Tree Gardens Aged Care, 34A Balaka Street, Rosebud, Victoria, pensioner, retired fitter and turner, deceased, who died 7 December 2001, leaving a will dated 27 January 1994.

Creditors, next-of-kin and others having claims against the abovementioned estates are required pursuant to Section 33 of the **Trustee Act 1958** to send particulars of their claims against the abovementioned estates to State Trustees Limited, 168 Exhibition Street, Melbourne, Victoria, on or before 4 April 2002 after which date State Trustees Limited, ACN 064 593 148, may convey or distribute the assets of the abovementioned estates having regard only to the claims of which it then has notice.

Creditors, next-of-kin and others having claims against the estate of any of the undermentioned deceased persons are required to send particulars of their claims to State Trustees Limited, ACN 064 593 148, 168 Exhibition Street, Melbourne, Victoria 3000, the personal representative, on or before 12 April 2002 after which date State Trustees Limited may convey or distribute the assets having regard only to the claims of which State Trustees Limited then has notice.

- FAWCETT, Desmond Anthony, late of 8 Calembeena Avenue, Oakleigh, retired, who died 20 October 2001.
- HUGHES, Ellen Myfanwy, late of 29 Balmoral Drive, Parkdale, retired, who died 11 November 2001.
- KENT, Roy William, late of 18 Lance Road, Bayswater, retired, who died 18 January 2002.

Dated at Melbourne, 30 January 2002

CATHY VANDERFEEN Manager, Estate Management State Trustees Limited Creditors, next-of-kin and others having claims against the estate of any of the undermentioned deceased persons are required to send particulars of their claims to State Trustees Limited, ACN 064 593 148, 168 Exhibition Street, Melbourne, Victoria 3000, the personal representative, on or before 17 April 2002 after which date State Trustees Limited may convey or distribute the assets having regard only to the claims of which State Trustees Limited then has notice

- COCKS, Francis Nicholas, late of 30 Lindenow Street, Maidstone, retired, who died 8 November 2001.
- GUTHRIE, William Watterson, late of 15 Tyrone Street, Camberwell, Victoria, retired school teacher, who died 27 November 2001.
- KINGSTON, Lois Irene, late of Unit 1, 1054 Heidelberg Road, Ivanhoe, who died 24 October 2001.
- LAYTON, Gwendoline, late of 6/527 Dandenong Road, Armadale, Victoria, retired, who died 28 January 2002.

Dated at Melbourne, 4 February 2002

CATHY VANDERFEEN Manager, Estate Management State Trustees Limited

#### EXEMPTION

Application No. A15 of 2002

The Victorian Civil and Administrative Tribunal has considered an application pursuant to Section 83 of the **Equal Opportunity Act 1995** by UnitingCare Ballarat. The application for exemption is to enable the applicant to advertise for and employ from time to time either male or female staff to ensure its clients have equal access to male and female staff.

Upon reading the material submitted in support of the application the Tribunal is satisfied that it is appropriate to grant an exemption from Sections 13, 100 and 195 of the Act to enable the applicant to advertise for and employ from time to time either male or female staff to ensure its clients have equal access to male and female staff.

In granting this exemption the Tribunal noted:

- The applicant, among other alcohol and drug services, manages a residential youth withdrawal facility "Tabor House".
- Clients need to be able to access both male and female staff for enhanced feelings of comfort and well-being and to assist them to achieve the best outcomes.
- Clients have often experienced childhood physical and/or sexual abuse and commonly request a counsellor of a particular sex.
- There is currently an imbalance of staff with insufficient female staff to meet client needs. This imbalance has varied and may continue to vary from time to time and there is a need to maintain a balance.

The Tribunal hereby grants an exemption to the applicant from the operation of Sections 13, 100 and 195 of the **Equal Opportunity Act** 1995 to enable the applicant to advertise for and employ from time to time either male or female staff to ensure its clients have equal access to male and female staff.

This exemption is to remain in force from the day on which notice of the exemption is published in the Government Gazette until 9 February 2005.

Dated 4 February 2002

Mrs A. COGHLAN Deputy President

#### Department of Treasury and Finance SALE OF CROWN LAND BY PUBLIC AUCTION

**Date of Auction:** Saturday 23 February 2002.

**Reference No.** 2001/03225.

**Address of Property:** 13 Nuggett Street, Kerang.

**Crown Description:** Allotment: 5, Section: 34, Parish: Kerang.

**Terms of Sale:** Deposit 10%, Balance 60 days. **Area:** 0.081 hectares.

Officer Co-ordinating Sale: Mark French, Victorian Government Property Group, Department of Treasury and Finance, Level 5, 1 Treasury Place, Melbourne, Vic.

**Selling Agent:** Elders VP (Kerang), 72 Wellington Street, Kerang.

LYNNE KOSKY MP Minister for Finance

#### Department of Treasury and Finance SALE OF CROWN LAND BY PUBLIC AUCTION

**Date of Auction:** Saturday 23 February 2002. **Reference No.** 2001/01335.

**Address of Property:** 10–14 Ninth Street, Kerang.

**Crown Description:** Allotment: 5A, Section 34, Parish: Kerang.

**Terms of Sale:** Deposit 10%, Balance 60 days. **Area:** 0.364 hectares.

Officer Co-ordinating Sale: Mark French, Victorian Government Property Group, Department of Treasury and Finance, Level 5, 1 Treasury Place, Melbourne, Vic. 3002.

**Selling Agent:** Elders VP (Kerang), 72 Wellington Street, Kerang.

LYNNE KOSKY MP Minister for Finance

#### **Public Lotteries Act 2000**

### NOTICE OF MAKING OF RULES UNDER SECTION 9

Footy Consortium Pty Ltd ACN 094 473 391 of 615 St Kilda Road, Melbourne hereby gives notice of the making of Rules in respect of the AFL Footy Tipping Competition Public Lottery known as TipStar to be effective for competitions conducted after 9 March 2002.

DUNCAN FISCHER Director

#### **Environment Protection Act 1970**

The Authority, in accordance with Schedule C of the State environment protection policy (Air Quality Management), endorsed Ausplume Version 5.4 in the default regulatory mode as the standard method to be used in the plume calculation procedure for works approval and licence assessments.

The Authority also revoked its endorsement for Ausplume Version 5.0 from 31 January 2002.

#### Land Act 1958

Notice is hereby given that the Country Fire Authority (CFA) has applied for a lease pursuant to Section 134 of the **Land Act 1958** for a term

of twenty-one (21) years in respect of Crown Allotment 6F, Section 7, Parish of Wedderburne containing 30.7 square metres, as a site for a transmitting station.

Ref No. 0607773.

#### **Education Act 1958**

### NOTICE OF MAKING OF ORDER UNDER SECTION 13

An Order of the Acting Minister for Education was made on 24 January 2002 under section 13(1) of the **Education Act 1958** constituting a school council for a State school at Bermersyde Drive, Berwick, proposed to be called Berwick South Secondary College.

LYNNE KOSKY Acting Minister for Education

#### **Education Act 1958**

### NOTICE OF MAKING OF ORDER UNDER SECTION 13

An Order of the Acting Minister for Education was made on 24 January 2002 under section 13(1) of the **Education Act 1958** constituting a school council for a State school at the corner of Kearney Drive and Kerr Court, Aspendale Gardens, proposed to be called Aspendale Gardens Primary School.

LYNNE KOSKY Acting Minister for Education

#### **Education Act 1958**

### NOTICE OF MAKING OF ORDER UNDER SECTION 13

An Order of the Acting Minister for Education was made on 24 January 2002 under section 13(1) of the **Education Act 1958** constituting a school council for a State school at New Holland Drive, Cranbourne, proposed to be called Cranbourne Specialist School.

LYNNE KOSKY Acting Minister for Education

#### **Education Act 1958**

### NOTICE OF MAKING OF ORDER UNDER SECTION 13

An Order of the Acting Minister for Education was made on 24 January 2002 under

section 13(1) of the **Education Act 1958** constituting a school council for a State school at the corner of Amberly Park Drive and Ormond Road, Narre Warren South, proposed to be called Narre Warren South P-12 College.

LYNNE KOSKY Acting Minister for Education

#### **Education Act 1958**

### NOTICE OF MAKING OF ORDER UNDER SECTION 13

An Order of the Acting Minister for Education was made on 28 January 2002 under section 13(1) of the **Education Act 1958** constituting a school council for a State school at Almands Avenue, Roxburgh Park, proposed to be called Roxburgh Park Primary School.

LYNNE KOSKY Acting Minister for Education

#### **Education Act 1958**

#### NOTICE OF MAKING OF ORDER UNDER SECTION 13

An Order of the Acting Minister for Education was made on 28 January 2002 under section 13(1) of the **Education Act 1958** constituting a school council for a State school at 724 Glenhuntly Road, Caulfield South, proposed to be called Caulfield Primary School.

LYNNE KOSKY Acting Minister for Education

#### **Education Act 1958**

#### NOTICE OF MAKING OF ORDERS UNDER SECTION 13

Two Orders of the Acting Minister for Education were made on 24 January 2002 under sections 13(4) and 13(11) of the **Education Act** 1958 amending the constituting Orders of Greta Valley Primary School Council and Wesburn Primary School Council in respect of the memberships of the school councils.

LYNNE KOSKY Acting Minister for Education

#### **Education Act 1958**

#### NOTICE OF MAKING OF ORDER UNDER SECTION 13

An Order of the Acting Minister for Education was made on 30 January 2002 under

sections 13(4) and 13(11) of the **Education Act 1958** amending the constituting Order of Omeo Primary School Council in respect of the membership of the school council.

LYNNE KOSKY Acting Minister for Education

#### **Education Act 1958**

### NOTICE OF MAKING OF ORDER UNDER SECTION 13

An Order of the Acting Minister for Education was made on 30 January 2002 under sections 13(4) and 13(11) of the **Education Act** 1958 amending the constituting Order of St Albans East Primary School Council in respect of the membership of the school council.

LYNNE KOSKY Acting Minister for Education

#### **Education Act 1958**

### NOTICE OF MAKING OF AN ORDER UNDER SECTION 13

An Order of the Acting Minister for Education was made on 30 January 2002 under sections 13(4), 13(5) and 13(11) of the **Education Act 1958** dissolving the Croydon Community School Council (the Council), providing that the Pembroke Secondary College Council shall have all the duties, powers and functions of the Council and that all property, rights, liabilities and obligations of the Council become those of the Pembroke Secondary College Council and correcting references in the constituting Order of the Pembroke Secondary College Council to the name of the council.

LYNNE KOSKY Acting Minister for Education

#### **Education Act 1958**

### NOTICE OF MAKING OF ORDER UNDER SECTION 13

An Order of the Acting Minister for Education was made on 30 January 2002 under sections 13(1), 13(4), 13(5) and 13(11) of the **Education Act 1958** dissolving the school council originally constituted in respect of the State school then called Barwon Valley School and constituting a school council for the State school called Barwon Valley School.

LYNNE KOSKY Acting Minister for Education

#### **Education Act 1958**

### NOTICE OF MAKING OF ORDER UNDER SECTION 13

An Order of the Acting Minister for Education was made on 24 January 2002 under sections 13(1), 13(4), 13(5) and 13(11) of the **Education Act 1958** dissolving the Kaniva Secondary College Council and the Kaniva Consolidated School Council and constituting a school council for the State school proposed to be called Kaniva P-12 College.

LYNNE KOSKY Acting Minister for Education

#### **Education Act 1958**

### NOTICE OF MAKING OF ORDER UNDER SECTION 13

An Order of the Acting Minister for Education was made on 28 January 2002 under sections 13(1), 13(4), 13(5) and 13(11) of the **Education Act 1958** dissolving the school councils called Newcomb Secondary College Council and James Harrison College Council, and constituting a school council for the State school called Newcomb Secondary College.

LYNNE KOSKY Acting Minister for Education

#### **Education Act 1958**

# NOTICE OF MAKING OF ORDER UNDER SECTION 13

An Order of the Acting Minister for Education was made on 30 January 2002 under sections 13(1), 13(4), 13(5) and 13(11) of the **Education Act 1958** dissolving the school council originally constituted in respect of the State school originally proposed to be called Coburg/Preston P-12 College and now called Moreland City College, and constituting a school council for the State school called Moreland City College.

LYNNE KOSKY
Acting Minister for Education

#### **Education Act 1958**

#### NOTICE OF MAKING OF ORDERS UNDER SECTION 13

An Order of the Acting Minister for Education was made on 30 January 2002 under sections 13(4) and 13(11) of the **Education Act 1958** amending the constituting Order of a school council to change its name. The change is as follows:

Old name	New name
Emerson Special School Council	Emerson School Council

In addition, an Order of the Acting Minister for Education was made on 30 January 2002 pursuant to section 13(4) of the **Education Act 1958** amending the constituting Order of a school council to change its name. The change is as follows:

Old name	New name
Council of the State school proposed to be called Springvale Heights	Council of the State school called Springvale Heights Primary School
Primary School	

LYNNE KOSKY Acting Minister for Education

#### **Education Act 1958**

#### NOTICE OF MAKING OF ORDERS UNDER SECTION 13

An Order of the Acting Minister for Education was made on 30 January 2002 under sections 13(4) and 13(11) of the **Education Act 1958** amending the constituting Order of a school council to change its name and to change references to the name of the school. The change is as follows:

Old name	New name
8798 Portland Secondary College Council	Portland Secondary College Council

LYNNE KOSKY Acting Minister for Education

#### **Education Act 1958**

#### NOTICE OF MAKING OF ORDER UNDER SECTION 13

An Order of the Acting Minister for Education was made on 30 January 2002 pursuant to sections 13(4) and 13(11) of the **Education Act 1958** amending the constituting Order of a school council to change its name. The change is as follows:

Old name	New name
Hoppers Crossing Special Developmental School Council	Warringa Park School Council

LYNNE KOSKY Acting Minister for Education

#### **Education Act 1958**

#### NOTICE OF MAKING OF ORDER UNDER SECTION 13

An Order of the Acting Minister for Education was made on 30 January 2002 under sections 13(4) and 13(11) of the **Education Act 1958** amending the constituting Order of a school council to change its name and to change references to the name of the school. The change is as follows:

Old name	New name
Shepparton South Secondary College Council	McGuire College Council

LYNNE KOSKY Acting Minister for Education

#### **Education Act 1958**

#### NOTICE OF MAKING OF ORDER UNDER SECTION 13

An Order of the Acting Minister for Education was made on 30 January 2002 under sections 13(4) and 13(11) of the **Education Act 1958** amending the constituting Order of a school council to change its name. The change is as follows:

Old name	New name
Traralgon Primary School Council	Traralgon (Kosciuszko Street) Primary School Council

LYNNE KOSKY Acting Minister for Education

#### **Legal Practice Act 1996**

#### DETERMINATION OF CONTRIBUTIONS TO FIDELITY FUND FOR THE PERIOD 1 JULY 2002 TO 30 JUNE 2003

The Legal Practice Board, acting under Division 1 of Part 7 of the Legal Practice Act 1996 has determined that the classes of persons required to pay a contribution under Division 1 of Part 7, and the contribution payable by members of each class, for the period 1 July 2002 to 30 June 2003 are as set out in the following table. Approved clerks, Interstate Practitioners and Foreign Practitioners must pay any contribution to the Legal Practice Board by 30 April 2002 (see S202(4)). All other persons will pay any required contribution to the Victorian Lawyers RPA Ltd at the time of applying for or varying their practising certificate.

Class of Persons Contribution

- An approved clerk or the holder of a practising certificate that authorises the receipt of trust money (other than an incorporated practitioner) who received, or was a partner or employee of a firm, or a director or employee of an incorporated practitioner that received trust money exceeding \$500,000 in total during the year ending on 31 October 2001
- An approved clerk or the holder of a practising certificate that authorises the receipt of trust money (other than an incorporated practitioner) who received, or was a partner or employee of a firm, or a director or employee of an incorporated practitioner that received trust money not exceeding \$500,000 in total during the year ending on 31 October 2001

\$200

\$100

#### **Interstate and Foreign Practitioner**

An interstate practitioner or a foreign practitioner (not including a body corporate) who has established a practice in Victoria within the meaning of section 3A of the Act and received, or was a partner or employee of a firm, or a director or employee of an incorporated practitioner that received trust money in Victoria, exceeding \$500,000 in total during the year ending on 31 October 2001

\$200

An interstate practitioner or a foreign practitioner (not including a body corporate) who has established a practice in Victoria within the meaning of section 3A of the Act and received, or was a partner or employee of a firm, or a director or employee of an incorporated practitioner that received trust money in Victoria, not exceeding \$500,000 in total during the year ending on 31 October 2001

\$100

#### Employee practising certificate and not authorised to receive trust money

The holder of a practising certificate that authorises the person to engage in legal practice as an employee but holds a practicing certificate that does not authorise the receipt of trust money and who is employed by a legal practitioner or firm that is authorised to receive trust money

\$50

Persons who do not fall within the above classes are not required to make a contribution — therefore corporate practitioners, sole practitioners not authorised to receive trust money, employee practitioners employed by a legal practitioner or firm not authorized to receive trust money and employees of community legal centres are not required to make a contribution.

A person who applies for a practising certificate after 31 July 2002 or where a variation to the conditions of a practising certificate requires a person to pay a contribution, then a pro rata contribution will be required and may be ascertained by contacting Victorian Lawyers RPA Ltd or the Legal Practice Board.

#### **Pipelines Act 1967**

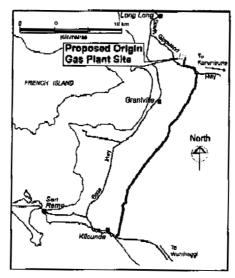
#### NOTICE UNDER SECTION 11 PIPELINES ACT 1967 (VIC.)

Application for a Permit to Own and Use Pipeline 243

- 1. In accordance with the provisions of Section 11 of the **Pipelines Act 1967** (Vic.), notice is given that an application has been received from Origin Energy Resources Limited (the applicant) for a Permit to Own and Use a Pipeline for the purpose of conveying liquid and gaseous hydrocarbons from the high water mark near Kilcunda to 5755 South Gippsland Highway, Lang Lang.
- 2. A notice advising that an Environmental Effects Statement (EES) has been prepared by the applicant for the project under the provisions of the **Environment Effects Act 1978** (Vic.) has been advertised concurrently. The notice lists where copies of the EES are available. Copies of the EES may be inspected at the same locations as the plans of the proposed route of the pipeline which are listed in point 4 of this notice.
- 3. The proposed route of the pipeline is generally as shown on the map below and described below:

A steel pipeline approximately 32 kms in length with a nominal bore of approximately 350 mm, commencing at the high water mark approximately 2 kms southeast of Kilcunda and terminating at 5755 South Gippsland Highway, Lang Lang.

The final authorised route to be approved by the relevant Ministers will be 20m wide and



located within the 500m corridor applied for in the permit application.

- 4. The above plan is only indicative and detailed plans of the proposed route of the pipeline may be inspected between the hours of 9.00 am and 4.00 pm Mondays to Fridays (excluding public holidays) by contacting Susan Brown, Department of Natural Resources and Environment, Library, 8th Floor, 250 Victoria Parade, East Melbourne, Vic. 3002; and other locations listed below:
  - (a) Department of Infrastructure, Customer Service Centre, Upper Plaza, Nauru House, 80 Collins Street, Melbourne, Vic. 3000;
  - (b) Department of Infrastructure, 120 Kay Street, Traralgon, Vic. 3844;
  - (c) Department of Infrastructure, Level 2 12 Lakeside Drive, Burwood East, Vic. 3151;
  - (d) Department of Natural Resources and Environment, 8th Floor, 240 Victoria Parade, East Melbourne, Vic. 3002;
  - (e) Environment Protection Authority Information Centre, Ground Floor, HWT Tower, Southbank, Vic. 3006;
  - (f) Environment Protection Authority, Gippsland Office, 7 Church Street, Traralgon, Vic. 3844:
  - (g) Environment Protection Authority, South Metropolitan Offices, 45 Princes Highway, Dandenong, Vic. 3175;
  - (h) Environment Victoria, Level 2, 19 O'Connell Street, North Melbourne, Vic. 3051;
  - (i) State Library, 328 Swanston Street, Melbourne, Vic. 3000;
  - (j) Bass Coast Shire Council Offices, 76 MacBride Avenue, Wonthaggi, Vic. 3995;
  - (k) Bass Coast Shire Council Service Centre, Bass Highway, Grantville, Vic. 3984;
  - (1) Cardinia Shire Council, Henty Way, Pakenham, Vic. 3810;
  - (m) Pakenham Library, John Street, Pakenham, Vic. 3810;
  - (n) South Gippsland Shire Council, 9 Smith Street, Leongatha, Vic. 3953;
  - (o) Casey City Council, Princes Highway, Narre Warren, Vic. 3805;
  - (p) City of Casey, Cranbourne Customer Service Centre, 150–160 Sladen Street, Cranbourne, Vic. 3977;
  - (q) Casey Cardinia Library Corporation, 65 Berwick–Cranbourne, Road, Cranbourne, Vic. 3977;
  - (r) Mornington Peninsula Shire Council, Hastings Office, Marine Parade, Hastings, Vic. 3915;

- (s) Hastings Library, 7 High Street, Hastings, Vic. 3915;
- (t) Mobile Library, Every Friday, 11.15 am 12.15 pm: Lang Lang Primary School, 12.30 pm 2.15 pm: Lang Lang Public Hall, 2.30 pm 5.15 pm: Koo Wee Rup Public Hall;
- (u) Environment Australia Library, King Edward Terrace, Parkes, ACT 2604.

Additional copies of the plans are not available from the Department but can be obtained from Origin Energy Resources Limited, Level 21, 360 Elizabeth Street, Melbourne 3000 or by calling 1800 020 266.

Submissions regarding the proposed route of the pipeline should be addressed to the Executive Director, Minerals and Petroleum, Department of Natural Resources and Environment, PO Box 500, East Melbourne, Vic. 3002 and must reach the Department by COB Friday 22 March 2002.

Dated 21 December 2001

CANDY BROAD Minister for Energy and Resources

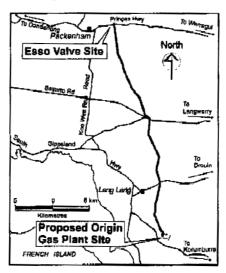
#### Pipelines Act 1967

#### NOTICE UNDER SECTION 11 PIPELINES ACT 1967 (VIC.)

Application for a Permit to Own and Use Pipeline 244

- 1. In accordance with the provisions of Section 11 of the **Pipelines Act 1967** (Vic.), notice is given that an application has been received from Origin Energy Resources Limited (the applicant) for a Permit to Own and Use a Pipeline for the purpose of conveying gaseous hydrocarbons from 5755 South Gippsland Highway, Lang Lang to Dore Road, Pakenham.
- 2. A notice advising that an Environmental Effects Statement (EES) has been prepared by the applicant for the project under the provisions of the **Environment Effects Act 1978** (Vic.) has been advertised concurrently and lists where copies of the EES are available. Copies of the EES may be inspected at the same locations as the plans of the proposed route of the pipeline which are listed in point 4 of this notice.
- 3. The proposed route of the pipeline is generally as shown on the map below and described below:

A steel pipeline approximately 31 kms in length with a nominal bore of approximately 250 mm, commencing at 5755 South Gippsland Highway, Lang Lang (-38°19'16.21", 145°35'44.65") and terminating at the Esso Valve Site, Dore Road, Pakenham (-38°03'53.77", 145°31'29.46").



The final authorised route to be approved by the relevant Ministers will be 20m wide and located within the 500m corridor applied for in the permit application.

- 4. The above plan is only indicative and detailed plans of the proposed route of the pipeline may be inspected between the hours of 9.00 am and 4.00 pm Mondays to Fridays (excluding public holidays) by contacting Susan Brown, Department of Natural Resources and Environment, Library, 8th Floor, 250 Victoria Parade, East Melbourne, Vic. 3002; and other locations listed below:
  - (a) Department of Infrastructure, Customer Service Centre, Upper Plaza, Nauru House, 80 Collins Street, Melbourne, Vic. 3000;
  - (b) Department of Infrastructure, 120 Kay Street, Traralgon, Vic. 3844;
  - (c) Department of Infrastructure, Level 2 12 Lakeside Drive, Burwood East, Vic. 3151;
  - (d) Department of Natural Resources and Environment, Library, 8th Floor, 240 Victoria Parade, East Melbourne, Vic. 3002;
  - (e) Environment Protection Authority Information Centre, Ground Floor, HWT Tower, Southbank, Vic. 3006;
  - (f) Environment Protection Authority, Gippsland Office, 7 Church Street, Traralgon, Vic. 3844;
  - (g) Environment Protection Authority, South Metropolitan Offices, 45 Princes Highway, Dandenong, Vic. 3175;
  - (h) Environment Victoria, Level 2, 19 O'Connell Street, North Melbourne, Vic. 3051;
  - (i) State Library, 328 Swanston Street, Melbourne, Vic. 3000;
  - (j) Bass Coast Shire Council Offices, 76 MacBride Avenue, Wonthaggi, Vic. 3995;
  - (k) Bass Coast Shire Council Service Centre, Bass Highway, Grantville, Vic. 3984;
  - (1) Cardinia Shire Council, Henty Way, Pakenham, Vic. 3810;
  - (m) Pakenham Library, John Street, Pakenham, Vic. 3810;
  - (n) South Gippsland Shire Council, 9 Smith Street, Leongatha, Vic. 3953;
  - (o) Casey City Council, Princes Highway, Narre Warren, Vic. 3805;
  - (p) City of Casey, Cranbourne Customer Service Centre, 150–160 Sladen Street, Cranbourne, Vic. 3977;
  - (q) Casey Cardinia Library Corporation, 65 Berwick–Cranbourne, Road, Cranbourne, Vic. 3977;
  - (r) Mornington Peninsula Shire Council, Hastings Office, Marine Parade, Hastings, Vic. 3915;
  - (s) Hastings Library, 7 High Street, Hastings, Vic. 3915;
  - (t) Mobile Library, Every Friday, 11.15 am 12.15 pm: Lang Lang Primary School, 12.30 pm 2.15 pm: Lang Lang Public Hall, 2.30 pm 5.15 pm: Koo Wee Rup Public Hall;
  - (u) Environment Australia Library, King Edward Terrace, Parkes, ACT 2604.

Additional copies of the plans are not available from the Department but can be obtained from Origin Energy Resources Limited, Level 21, 360 Elizabeth Street, Melbourne 3000 or by calling 1800 020 266.

Any submissions regarding the proposed route of the pipeline should be addressed to the Executive Director, Minerals and Petroleum, Department of Natural Resources and Environment, PO Box 500, East Melbourne, Vic. 3002 and must reach the Department by COB Friday 22 March 2002.

Dated 21 December 2001

CANDY BROAD Minister for Energy and Resources

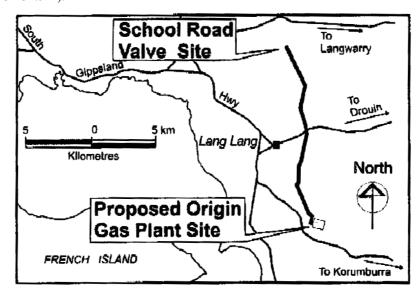
#### Pipelines Act 1967

#### NOTICE UNDER SECTION 11 PIPELINES ACT 1967 (VIC.)

Application for a Permit to Own and Use Pipeline 245

- 1. In accordance with the provisions of Section 11 of the **Pipelines Act 1967** (Vic.), notice is given that an application has been received from Origin Energy Resources Limited (the applicant) for a Permit to Own and Use a Pipeline for the purpose of conveying liquid hydrocarbons from 5755 South Gippsland Highway, Lang Lang to School Road Valve, Bayles.
- 2. A notice advising that an Environmental Effects Statement (EES) has been prepared by the applicant for the project under the provisions of the **Environment Effects Act 1978** (Vic.) has been advertised concurrently and lists where copies of the EES are available. Copies of the EES may be inspected at the same locations as the plans of the proposed route of the pipeline which are listed in point 4 of this notice.
- 3. The proposed route of the pipeline is generally as shown on the map below and described below:

A steel pipeline approximately 15 kms in length with a nominal bore of approximately 100 mm, commencing at 5755 South Gippsland Highway, Lang Lang (-38°19'16.21", 145°35'44.65") and terminating at the School Road Valve Site, Bayles (-38°11'54.34", 145°34'31.52").



The final authorised route to be approved by the relevant Ministers will be 20m wide and located within the 500m corridor applied for in the permit application.

- 4. The above plan is only indicative and detailed plans of the proposed route of the pipeline may be inspected between the hours of 9.00 am and 4.00 pm Mondays to Fridays (excluding public holidays) by contacting Susan Brown, Department of Natural Resources and Environment, Library, 8th Floor, 250 Victoria Parade, East Melbourne, Vic. 3002; and other locations listed below:
  - (a) Department of Infrastructure, Customer Service Centre, Upper Plaza, Nauru House, 80 Collins Street, Melbourne, Vic. 3000;
  - (b) Department of Infrastructure, 120 Kay Street, Traralgon, Vic. 3844;
  - (c) Department of Infrastructure, Level 2 12 Lakeside Drive, Burwood East, Vic. 3151;

200

- (d) Department of Natural Resources and Environment, 8th Floor, 240 Victoria Parade, East Melbourne, Vic. 3002;
- (e) Environment Protection Authority Information Centre, Ground Floor, HWT Tower, Southbank, Vic. 3006;
- (f) Environment Protection Authority, Gippsland Office, 7 Church Street, Traralgon, Vic. 3844;
- (g) Environment Protection Authority, South Metropolitan Offices, 45 Princes Highway, Dandenong, Vic. 3175;
- (h) Environment Victoria, Level 2, 19 O'Connell Street, North Melbourne, Vic. 3051;
- (i) State Library, 328 Swanston Street, Melbourne, Vic. 3000;
- (j) Bass Coast Shire Council Offices, 76 MacBride Avenue, Wonthaggi, Vic. 3995;
- (k) Bass Coast Shire Council Service Centre, Bass Highway, Grantville, Vic. 3984;
- (l) Cardinia Shire Council, Henty Way, Pakenham, Vic. 3810;
- (m) Pakenham Library, John Street, Pakenham, Vic. 3810;
- (n) South Gippsland Shire Council, 9 Smith Street, Leongatha, Vic. 3953;
- (o) Casey City Council, Princes Highway, Narre Warren, Vic. 3805;
- (p) City of Casey, Cranbourne Customer Service Centre, 150–160 Sladen Street, Cranbourne, Vic. 3977;
- (q) Casey Cardinia Library Corporation, 65 Berwick–Cranbourne, Road, Cranbourne, Vic. 3977;
- (r) Mornington Peninsula Shire Council, Hastings Office, Marine Parade, Hastings, Vic. 3915;
- (s) Hastings Library, 7 High Street, Hastings, Vic. 3915;
- (t) Mobile Library, Every Friday, 11.15 am 12.15 pm: Lang Lang Primary School, 12.30 pm 2.15 pm: Lang Lang Public Hall, 2.30 pm 5.15 pm: Koo Wee Rup Public Hall;
- (u) Environment Australia Library, King Edward Terrace, Parkes, ACT 2604.

Additional copies of the plans are not available from the Department but can be obtained from Origin Energy, Level 21, 360 Elizabeth Street, Melbourne 3000 or by calling 1800 020 266.

Any submissions to the proposed route of the pipeline should be addressed to the Executive Director, Minerals and Petroleum, Department of Natural Resources and Environment, PO Box 500, East Melbourne, Vic. 3002 and must reach the Department by COB Friday 22 March 2002.

Dated 21 December 2001

CANDY BROAD Minister for Energy and Resources

#### Pipelines Act 1967

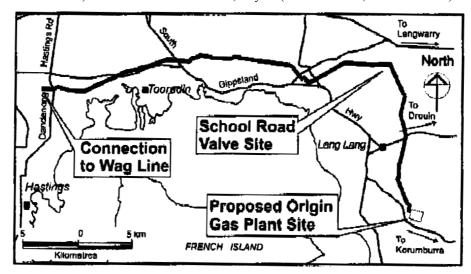
#### NOTICE UNDER SECTION 11 PIPELINES ACT 1967 (VIC.)

Application for a Permit to Own and Use Pipeline 246

1. In accordance with the provisions of Section 11 of the **Pipelines Act 1967** (Vic.), notice is given that an application has been received from Origin Energy Resources Limited (the applicant) for a Permit to Own and Use a Pipeline for the purpose of conveying liquid hydrocarbons from 5755 South Gippsland Highway, Lang Lang to join the Western Port – Altona – Geelong (WAG) Pipeline, Pearcedale, via School Road Valve, Bayles.

- 2. A notice advising that an Environmental Effects Statement (EES) has been prepared by the applicant for the project under the provisions of the **Environment Effects Act 1978** (Vic.) has been advertised concurrently and lists where copies of the EES are available. Copies of the EES may be inspected at the same locations as the plans of the proposed route of the pipeline which are listed in point 4 of this notice.
- 3. The proposed route of the pipeline is generally as shown on the map below and described below:

A steel pipeline approximately 50 kms in length with a nominal bore of approximately 100 mm, and commencing at 5755 South Gippsland Highway, Lang Lang (-38°19'16.21", 145°35'44.65") and terminating at the WAG Pipeline, Pearcedale (-38°12'52.25", 145°12'20.51") via the School Road Valve, Bayles (-38°11'54.34", 145°34'31.52").



The final authorised route to be approved by the relevant Ministers will be 20m wide and located within the 500m corridor applied for in the permit application.

- 4. The above plan is only indicative and detailed plans of the proposed route of the pipeline may be inspected between the hours of 9.00 am and 4.00 pm Mondays to Fridays (excluding public holidays) by contacting Susan Brown, Department of Natural Resources and Environment, Library, 8th Floor, 250 Victoria Parade, East Melbourne, Vic. 3002 and other locations listed below:
  - (a) Department of Infrastructure, Customer Service Centre, Upper Plaza, Nauru House, 80 Collins Street, Melbourne, Vic. 3000;
  - (b) Department of Infrastructure, 120 Kay Street, Traralgon, Vic. 3844;
  - (c) Department of Infrastructure, Level 2 12 Lakeside Drive, Burwood East, Vic. 3151;
  - (d) Department of Natural Resources and Environment, 8th Floor, 240 Victoria Parade, East Melbourne, Vic. 3002;
  - (e) Environment Protection Authority Information Centre, Ground Floor, HWT Tower, Southbank, Vic. 3006;
  - (f) Environment Protection Authority, Gippsland Office, 7 Church Street, Traralgon, Vic. 3844;
  - (g) Environment Protection Authority, South Metropolitan Offices, 45 Princes Highway, Dandenong, Vic. 3175;

- (h) Environment Victoria, Level 2, 19 O'Connell Street, North Melbourne, Vic. 3051;
- (i) State Library, 328 Swanston Street, Melbourne, Vic. 3000;
- (j) Bass Coast Shire Council Offices, 76 MacBride Avenue, Wonthaggi, Vic. 3995;
- (k) Bass Coast Shire Council Service Centre, Bass Highway, Grantville, Vic. 3984;
- (1) Cardinia Shire Council, Henty Way, Pakenham, Vic. 3810;
- (m) Pakenham Library, John Street, Pakenham, Vic. 3810;
- (n) South Gippsland Shire Council, 9 Smith Street, Leongatha, Vic. 3953;
- (o) Casey City Council, Princes Highway, Narre Warren, Vic. 3805;
- (p) City of Casey, Cranbourne Customer Service Centre, 150–160 Sladen Street, Cranbourne, Vic. 3977;
- (q) Casey Cardinia Library Corporation, 65 Berwick–Cranbourne, Road, Cranbourne, Vic. 3977;
- (r) Mornington Peninsula Shire Council, Hastings Office, Marine Parade, Hastings, Vic. 3915;
- (s) Hastings Library, 7 High Street, Hastings, Vic. 3915;
- (t) Mobile Library, Every Friday, 11.15 am 12.15 pm: Lang Lang Primary School, 12.30 pm 2.15 pm: Lang Lang Public Hall, 2.30 pm 5.15 pm: Koo Wee Rup Public Hall;
- (u) Environment Australia Library, King Edward Terrace, Parkes, ACT 2604.

Additional copies of the plans are not available from the Department but can be obtained from Origin Energy, Level 21, 360 Elizabeth Street, Melbourne 3000 or by calling 1800 020 266.

Any submissions to the proposed route of the pipeline should be addressed to the Executive Director, Minerals and Petroleum, Department of Natural Resources and Environment, PO Box 500, East Melbourne, Vic. 3002 and must reach the Department by COB Friday 22 March 2002.

Dated 21 December 2001

CANDY BROAD Minister for Energy and Resources

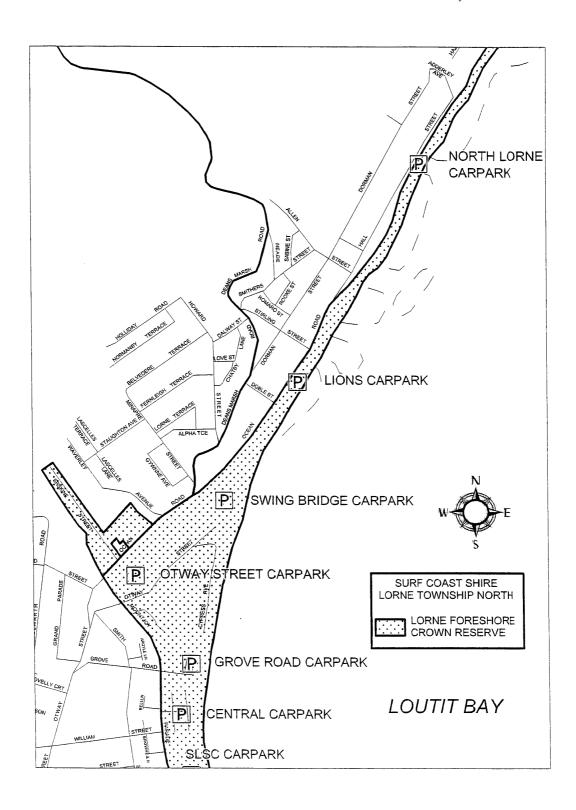
#### Road Safety Act 1986

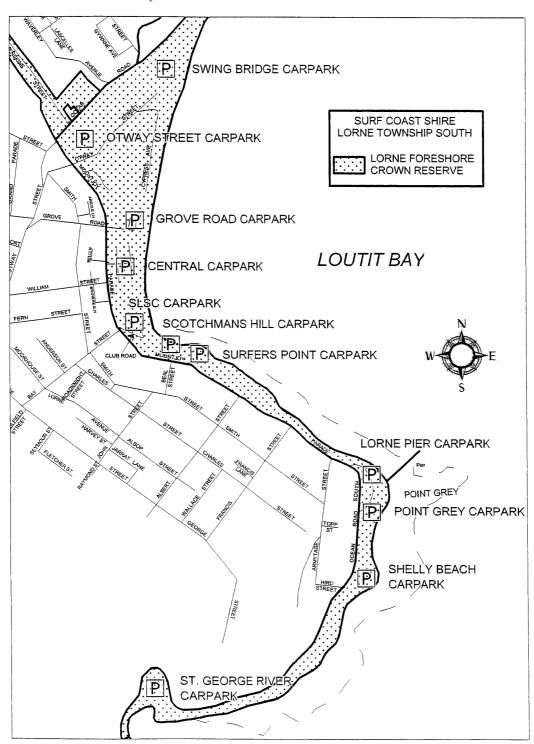
#### **ORDER UNDER SECTION 98**

## **ROAD SAFETY ACT 1986** EXTENDING PROVISIONS TO AREAS UNDER CONTROL OF THE LORNE FORESHORE COMMITTEE

- I, Robert Fremantle, Regional Manager, VicRoads South Western Region, delegate of the Minister for Transport under Section 98 of the **Road Safety Act 1986** by this Order, extend the application of:
- (a) Sections 59, 64, 65, 76, 77, 85–90 and 100 of that Act; and
- (b) The Road Safety (Road Rules) Regulations 1999; and
- (c) Parts 5 and 6 and Schedules 3 and 4 of the Road Safety (General) Regulations 1999

to land managed by the Lorne Foreshore Committee, extending from the North Lorne carpark to the St. George River carpark. The particulars of which are shown on the attached plan.





Dated 31 January 2002

ROBERT FREMANTLE Regional Manager

#### Water Act 1989

#### COLIBAN REGION WATER AUTHORITY

I, Adrian Spall, Director, Water Sector Services, Department of Natural Resources and Environment, as the delegate of the Minister for Environment and Conservation, make the following Order:

### EXTENSION OF THE KYNETON WATER DISTRICT ORDER 2001

- 1. This Order is called the Extension of the Kyneton Water District Order 2001.
- This Order is made under Section 96(11) of the Water Act 1989 and all other available powers.
- The proposal dated 21 January 2002 for the extension of the Kyneton Water District of the Coliban Region Water Authority submitted to the Minister for Environment and Conservation by Coliban Region Water Authority is approved.
- 4. The Kyneton Water District of the Coliban Region Water Authority is extended to include areas bordered in red on the accompanying Plan 424751 a copy of which may be inspected at the offices of the Coliban Region Water Authority, situated at 2 Alder Street, Golden Square 3554.

Dated 29 January 2002

ADRIAN SPALL
Director, Water Sector Services
Department of Natural Resources
and Environment
(as delegate of the
Minister for Environment
and Conservation)

#### Water Act 1989

#### COLIBAN REGION WATER AUTHORITY

I, Adrian Spall, Director, Water Sector Services, Department of Natural Resources and Environment, as the delegate of the Minister for Environment and Conservation, make the following Order:

### EXTENSION OF THE KYNETON SEWERAGE DISTRICT ORDER 2001

- 1. This Order is called the Extension of the Kyneton Sewerage District Order 2001.
- This Order is made under Section 96(11) of the Water Act 1989 and all other available powers.
- The proposal dated 21 January 2002 for the extension of the Kyneton Sewerage District of the Coliban Region Water Authority

- submitted to the Minister for Environment and Conservation by Coliban Region Water Authority is approved.
- 4. The Kyneton Sewerage District of the Coliban Region Water Authority is extended to include areas bordered in red on the accompanying Plan 424752 a copy of which may be inspected at the offices of the Coliban Region Water Authority, situated at 2 Alder Street, Golden Square 3554.

Dated 29 January 2002

ADRIAN SPALL
Director, Water Sector Services
Department of Natural Resources
and Environment
(as delegate of the
Minister for Environment
and Conservation)

#### **Local Government Act 1989**

APPROVAL OF AGREEMENT BETWEEN
THE ALPINE SHIRE COUNCIL,
THE DELATITE SHIRE COUNCIL AND
THE WANGARATTA RURAL CITY
COUNCIL TO OPERATE A REGIONAL
LIBRARY CORPORATION

I, Bob Cameron, MP, Minister for Local Government, acting pursuant to Section 196 (2) of the **Local Government Act 1989** hereby approve of the Agreement executed by the Alpine Shire Council, the Delatite Shire Council and the Wangaratta Rural City Council for the operation of a Regional Library Corporation under Section 196 of the **Local Government Act 1989**.

BOB CAMERON MP Minister for Local Government

### **Land Acquisition and Compensation Act 1986**FORM 7 S.21

Reg. 16

Notice of Acquisition

Compulsory Acquisition of Interest in Land

The Roads Corporation (VicRoads), declares that by this notice it acquires the following interest in the land described as part of Parish of Jeetho West comprising 752 square metres and being land described in Certificate of Title Volume 9067, Folio 140, shown as Parcel 23 on Roads Corporation Survey Plan 20128.

**Interest acquired:** That of Shirley Florence Thompson and all other interests.

Published with the authority of VicRoads.

The Survey plan referred to in this notice may be viewed without charge at the office of Property Services Department, VicRoads, 4th Floor, North Building, 60 Denmark Street, Kew during the hours 9.00 am to 4.00pm.

Dated 7 February 2002

For and on behalf of VicRoads: GERRY TURNER, Manager – Property Services Department

#### Land Acquisition and Compensation Act 1986 FORM 7 S.21

Reg. 16

#### Notice of Acquisition

Compulsory Acquisition of Interest in Land

The Roads Corporation (VicRoads), declares that by this notice it acquires the following interest in the land described as part of Parish of Jeetho West comprising 2.378 hectares and being land described in Certificate of Title Volume 9615, Folio 016, shown as Parcels 31 and 33 on Roads Corporation Survey Plan 20129

**Interest acquired:** That of Max & Douglas Crawford and all other interests.

Published with the authority of VicRoads.

The Survey plan referred to in this notice may be viewed without charge at the office of Property Services Department, VicRoads, 4th Floor, North Building, 60 Denmark Street, Kew during the hours 9.00 am to 4.00pm.

Dated 7 February 2002

For and on behalf of VicRoads: GERRY TURNER, Manager – Property Services Department

### **Land Acquisition and Compensation Act 1986**

FORM 7 S.21 Reg. 16

Notice of Acquisition

Compulsory Acquisition of Interest in Land

The Roads Corporation (VicRoads), declares that by this notice it acquires the following interest in the land described as part of Parish of Jeetho West comprising 1032 square metres and being land described in Certificate of Title Volume 9615, Folio 015, shown as Parcel 32 on Roads Corporation Survey Plan 20129.

**Interest acquired:** That of Olive Rawlings and all other interests.

Published with the authority of VicRoads.

The Survey plan referred to in this notice may be viewed without charge at the office of Property Services Department, VicRoads, 4th Floor, North Building, 60 Denmark Street, Kew during the hours 9.00 am to 4.00pm. Dated 7 February 2002

For and on behalf of VicRoads: GERRY TURNER,

Manager – Property Services Department

#### Land Acquisition and Compensation Act 1986

FORM 7 S.2

Reg. 16

#### Notice of Acquisition

Compulsory Acquisition of Interest in Land

The Roads Corporation (VicRoads), declares that by this notice it acquires the following interest in the land described as part of Parish of Jeetho West comprising 7488 square metres and being land described in Certificate of Title Volume 8776, Folio 956, shown as Parcels 34 and 35 on Roads Corporation Survey Plan 20129.

**Interest acquired:** That of L. E. Webster and all other interests.

Published with the authority of VicRoads.

The Survey plan referred to in this notice may be viewed without charge at the office of Property Services Department, VicRoads, 4th Floor, North Building, 60 Denmark Street, Kew during the hours 9.00 am to 4.00pm.

Dated 7 February 2002

For and on behalf of VicRoads: GERRY TURNER, Manager – Property Services Department

#### Land Acquisition and Compensation Act 1986

FORM 7

S.21

Reg. 16

Notice of Acquisition

Compulsory Acquisition of Interest in Land

The Roads Corporation (VicRoads), declares that by this notice it acquires the following interest in the land described as part of Parish of Jeetho West comprising 1.368 hectares and being land described in Certificate of Title Volume 5390, Folio 817, shown as Parcel 43 on Roads Corporation Survey Plan 20130.

**Interest acquired:** That of R. N. C & L. J. Jones and all other interests.

Published with the authority of VicRoads.

The Survey plan referred to in this notice may be viewed without charge at the office of Property Services Department, VicRoads, 4th Floor, North Building, 60 Denmark Street, Kew during the hours 9.00 am to 4.00pm.

Dated 7 February 2002

For and on behalf of VicRoads: GERRY TURNER, Manager – Property Services Department

#### **Land Acquisition and Compensation Act 1986**

FORM 7

Reg. 16

Notice of Acquisition

Compulsory Acquisition of Interest in Land

The Roads Corporation (VicRoads), declares that by this notice it acquires the following interest in the land described as part of Parish of Jeetho West comprising 1228 square metres and being land described in Certificate of Title Volume 9476, Folio 860, shown as Parcels 54 and 55 on Roads Corporation Survey Plan 20131.

**Interest acquired:** That of O. R. Browne and all other interests.

Published with the authority of VicRoads.

The Survey plan referred to in this notice may be viewed without charge at the office of Property Services Department, VicRoads, 4th Floor, North Building, 60 Denmark Street, Kew during the hours 9.00 am to 4.00pm.

Dated 7 February 2002

For and on behalf of VicRoads: GERRY TURNER, Manager – Property Services Department

#### Land Acquisition and Compensation Act 1986

FORM 7

S.21 Reg. 16

Notice of Acquisition

Compulsory Acquisition of Interest in Land

The Roads Corporation (VicRoads), declares that by this notice it acquires the following interest in the land described as part of RESERVED FOR MUNICIPAL PURPOSES, Parish of Nunawading comprising 5364 square metres and being land described in Certificate of Title Volume 8924, Folio 850, shown as Parcel 5 on Roads Corporation Survey Plan 17939.

**Interest acquired:** That of Manningham City Council and all other interests.

Published with the authority of VicRoads.

The Survey plan referred to in this notice may be viewed without charge at the office of Property Services Department, VicRoads, 4th Floor, North Building, 60 Denmark Street, Kew during the hours 9.00 am to 4.00 pm.

Dated 7 February 2002

For and on behalf of VicRoads: GERRY TURNER, Manager – Property Services Department

#### Land Acquisition and Compensation Act 1986

FORM 7

S.21 Reg. 16

Notice of Acquisition

Compulsory Acquisition of Interest in Land

Roads Corporation (VicRoads), declares that by this notice it acquires the following interest in the land being PART of the land comprised in Certificate of Title Volume 8231, Folio 712, shown as Parcel 15 on Sheet 1 of Roads Corporation Survey Plan 20025A THE PART REQUIRED BEING A STRATA beneath the natural surface of the land shown as Parcel 15 on Sheet 2 of Roads Corporation Survey Plan 20025A

**Interest acquired:** That of Areti Kaloyannis & Peter Doa-phet Vosinthavong and all other interests.

Published with the authority of VicRoads.

The Survey plan referred to in this notice may be viewed without charge at the office of Property Services Department, VicRoads, 4th Floor, North Building, 60 Denmark Street, Kew during the hours 9.00 am to 4.00 pm.

Dated 24 January 2002

For and on behalf of VicRoads: GERRY TURNER, Manager – Property Services Department

#### Land Acquisition and Compensation Act 1986

FORM 7

S.21

Reg. 16

Notice of Acquisition

Compulsory Acquisition of Interest in Land

The Roads Corporation (VicRoads), declares that by this notice it acquires the following interest in the land described as part of RESERVED FOR MUNICIPAL PURPOSES, Parish of Nunawading comprising 5551 square metres and being land described in Certificate of Title Volume 9433, Folio 888, shown as Parcel 214 on Roads Corporation Survey Plan 17936A.

**Interest acquired:** That of Manningham City Council and all other interests.

Published with the authority of VicRoads.

The Survey plan referred to in this notice may be viewed without charge at the office of Property Services Department, VicRoads, 4th Floor, North Building, 60 Denmark Street, Kew during the hours 9.00 am to 4.00 pm.

Dated 7 February 2002

For and on behalf of VicRoads: GERRY TURNER, Manager – Property Services Department

#### Land Acquisition and Compensation Act 1986

FORM 7 S.21

Reg. 16

Notice of Acquisition

Compulsory Acquisition of Interest in Land

The Roads Corporation (VicRoads), declares that by this notice it acquires the following interest in the land described as part of RESERVED FOR MUNICIPAL PURPOSES, Parish of Nunawading comprising 4180 square metres and being land described in Certificate of Title Volume 9433, Folio 888, shown as Parcels 101 and 101A on Roads Corporation Survey Plan 20028A.

**Interest acquired:** That of Manningham City council and all other interests.

Published with the authority of VicRoads.

The Survey plan referred to in this notice may be viewed without charge at the office of Property Services Department, VicRoads, 4th Floor, North Building, 60 Denmark Street, Kew during the hours 9.00 am to 4.00 pm.

Dated 7 February 2002

For and on behalf of VicRoads: GERRY TURNER, Manager – Property Services Department

#### Planning and Environment Act 1987

**BAYSIDE PLANNING SCHEME** 

Notice of Approval of Amendment Amendment C1

The Minister for Planning has approved Amendment C1 to the Bayside Planning Scheme.

The Amendment comes into operation on the date this notice is published in the Government Gazette.

The Amendment:

- introduces the Special Building Overlay over various parts of the municipality to identify land liable to inundation by overland flows from the urban drainage system;
- amends Clause 21.12 of the Municipal Strategic Statement to strategically implement the introduction of the controls;
- deletes Public Use Zone 7 Other Public Use from land known as 37 Graham Road, Highett;
- deletes the Residential 1 Zone from land known as 32 Middleton Street, Highett.

A copy of the Amendment can be inspected, free of charge, during office hours, at the Department of Infrastructure, Customer Service Centre, Upper Plaza, Nauru House, 80 Collins Street, Melbourne and at the offices of the Bayside City Council, Royal Avenue, Sandringham.

PAUL JEROME Executive Director Planning, Heritage and Building Division Department of Infrastructure

#### **Planning and Environment Act 1987**

CASEY PLANNING SCHEME Notice of Approval of Amendment Amendment C40

The Minister for Planning has approved Amendment C40 to the Casey Planning Scheme.

The Amendment comes into operation on the date this notice is published in the Government Gazette.

The Amendment deletes the existing Public Acquisition Overlay (PAO1) and rezones those areas of land acquired by VicRoads, for the purpose of constructing a divided carriageway along Narre Warren—Cranbourne Road between Princes Highway and Gold Links Road, to Road Zone Category 1 (RDZ1).

A copy of the Amendment can be inspected, free of charge, during office hours, at the Department of Infrastructure, Planning Information Centre, Upper Plaza, Nauru House, 80 Collins Street, Melbourne and at the offices of the Casey City Council, Municipal Offices, Princes Highway, Narre Warren.

PAUL JEROME Executive Director Planning, Heritage and Building Division Department of Infrastructure

#### Planning and Environment Act 1987

DAREBIN PLANNING SCHEME Notice of Approval of Amendment Amendment C32

The Minister for Planning has approved Amendment C32 to the Darebin Planning Scheme

The Amendment comes into operation on the date this notice is published in the Government Gazette.

The Amendment:

 amends the Schedule to the Mixed Use Zone to increase the allowable retail floor area for land referred to as 1101–1181 Plenty Road, Bundoora and amends the Development Plan Overlay to reflect these changes.

A copy of the Amendment can be inspected, free of charge, during office hours, at the Department of Infrastructure, Planning Information Centre, Upper Plaza, Nauru House, 80 Collins Street, Melbourne and at the offices of the Darebin City Council, 274 Gower Street, Preston.

PAUL JEROME
Executive Director
Planning, Heritage and
Building Division
Department of Infrastructure

# Planning and Environment Act 1987 MARIBYRNONG PLANNING SCHEME

Notice of Approval of Amendment Amendment C18

The Minister for Planning has approved Amendment C18 to the Maribyrnong Planning Scheme.

The Amendment comes into operation on the date this notice is published in the Government Gazette.

The Amendment introduces a Public Acquisition Overlay over two small portion of land located at 198–200 Ballarat Road (north-east corner of Gordon Street) and 2001 Ballarat Road (south east corner of Gordon Street).

A copy of the Amendment can be inspected, free of charge, during office hours, at the Department of Infrastructure, Planning Information Centre, Upper Plaza, Nauru House, 80 Collins Street, Melbourne and at the offices of the Maribyrnong City Council, Napier Street, Footscray 3011.

PAUL JEROME Executive Director Planning, Heritage and Building Division Department of Infrastructure

# Planning and Environment Act 1987 MAROONDAH PLANNING SCHEME

Notice of Approval of Amendment

Amendment C24

The Minister for Planning has approved Amendment C24 to the Maroondah Planning Scheme.

The Amendment comes into operation on the date this notice is published in the Government Gazette.

The Amendment:

• rezones part of land known as 316–326 Bayswater Road, Bayswater North to a Residential 1 Zone.

The Minister has granted the following permit under Division 5, Part 4 of the Act: Permit No. M/2001/499.

Description of land: 316–326 Bayswater Road, Bayswater North.

A copy of the Amendment can be inspected, free of charge, during office hours, at the Department of Infrastructure, Customer Service Centre, Upper Plaza, Nauru House, 80 Collins Street, Melbourne and at the offices of the Maroondah City Council, Braeside Avenue, Ringwood.

PAUL JEROME Executive Director Planning, Heritage and Building Division Department of Infrastructure

#### Planning and Environment Act 1987

MITCHELL PLANNING SCHEME Notice of Approval of Amendment Amendment C22

The Minister for Planning has approved Amendment C22 to the Mitchell Planning Scheme.

The Amendment comes into operation on the date this notice is published in the Government Gazette.

The Amendment:

- amends the schedule and map to the Heritage Overlay to include the Victorian Railway Institute Building, Railway Place, Seymour;
- introduces a new reference document to Clause 22.01-1.

A copy of the Amendment can be inspected, free of charge, during office hours, at the Department of Infrastructure, Planning Information Centre, Upper Plaza, Nauru House, 80 Collins Street, Melbourne and the Northern Regional Office, 57 Lansell Street, Bendigo and at the offices of the Mitchell Shire Council, 113 High Street, Broadford.

PAUL JEROME Executive Director Planning, Heritage and Building Division Department of Infrastructure

#### Planning and Environment Act 1987

MITCHELL PLANNING SCHEME

Notice of Approval of Amendment Amendment C24

The Minister for Planning has approved Amendment C24 to the Mitchell Planning Scheme.

The Amendment comes into operation on the date this notice is published in the Government Gazette.

The Amendment rezones all of the land at 58–60 Tallarook Street, Seymour to a Public Use Zone, Other Public Use (PUZ7) to facilitate the redevelopment of the existing 24-hour Seymour Police Station on the land.

A copy of the Amendment can be inspected, free of charge, during office hours, at the Department of Infrastructure, Planning Information Centre, Upper Plaza, Nauru House, 80 Collins Street, Melbourne; the Northern Regional Office, 57 Lansell Street, Bendigo and at the offices of the Mitchell Shire Council, 113 High Street, Broadford.

PAUL JEROME Executive Director Planning, Heritage and Building Division Department of Infrastructure

#### **ORDERS IN COUNCIL**

#### Crown Land (Reserves) Act 1978

### NOTICE OF INTENTION TO REVOKE TEMPORARY RESERVATIONS

The Governor in Council under section 10 of the **Crown Land (Reserves) Act 1978** gives notice of intention to revoke the following temporary reservations:

DERGHOLM — The temporary reservation by Order in Council of 18 August, 1992 of an area of 8094 square metres of land being Crown Allotment 4A, Section 9, Township of Dergholm, Parish of Roseneath as a site for Public Purposes (Community Arts). — (Rs 9647).

WILLENABRINA — The temporary reservation by Order in Council of 17 June, 1924 of an area of 1.128 hectares of land in the Parish of Willenabrina as a site for Water Supply purposes. — (Rs 2556).

This Order is effective from the date on which it is published in the Government Gazette.

Dated 6 February 2002 Responsible Minister SHERRYL GARBUTT Minister for Environment and Conservation

HELEN DOYE
Clerk of the Executive Council

### Crown Land (Reserves) Act 1978

### REVOCATION OF TEMPORARY RESERVATIONS

The Governor in Council under section 10 of the **Crown Land (Reserves) Act 1978** revokes the following temporary reservations:

CARDIGAN — The temporary reservation by Order in Council of 9 February, 1993 of an area of 3.053 hectares of land being Crown Allotment 6D, Section 11, Parish of Cardigan as a site for Public Recreation, so far only as the portion containing 606 square metres as indicated by hatching on plan published in the Government Gazette on 20 December, page — 3260. — (Rs 4465).

CARNGHAM — The temporary reservation by Order in Council of 20 November, 1911 of an area of 2.023 hectares of land in Section 30, Parish of Carngham as a site for Watering purposes. — (2004208).

PORTLAND — The temporary reservation by Order in Council of 4 March, 1975 of an area of 1.537 hectares of land in Section 7, Parish of Portland (formally Crown Allotment 4A) as a site for Public Park and Public Recreation. — (Rs 4600).

YARRAWONGA — The temporary reservation by Order in Council of 11 May, 1886 of an area of 2 hectares, more or less, of land in the Parish of Yarrawonga as a site for Watering purposes. — (Rs 17061).

YIELIMA — The temporary reservation by Order in Council of 15 May, 1882 of an area of 3870 square metres of land in the Parish of Yielima as a site for Conservation of Water. — (08/05379).

This Order is effective from the date on which it is published in the Government Gazette.

Dated 6 February 2002 Responsible Minister SHERRYL GARBUTT Minister for Environment and Conservation

HELEN DOYE Clerk of the Executive Council

#### Crown Land (Reserves) Act 1978

### REVOCATION OF TEMPORARY RESERVATION

The Governor in Council under section 10 of the **Crown Land (Reserves) Act 1978** revokes the following temporary reservation:

BARWONGEMOONG — The temporary reservation by Order in Council of 19 July, 1966 of an area of 1.606 hectares of land in the Parish of Barwongemoong as a site for Public Purposes (State Forest Department purposes), revoked as to part by Orders in Council of 14 June, 1972 and 8 September, 1992 so far as the balance

remaining containing 1816 square metres, more or less. — (Rs 8492).

This Order is effective from the date on which it is published in the Government Gazette.

Dated 6 February 2002 Responsible Minister SHERRYL GARBUTT Minister for Environment and Conservation

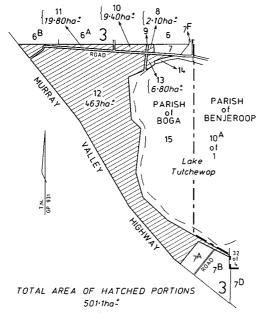
HELEN DOYE Clerk of the Executive Council

# Crown Land (Reserves) Act 1978 TEMPORARY RESERVATION OF CROWN LANDS

The Governor in Council under section 4(1) of the **Crown Land (Reserves) Act 1978** temporarily reserves the following Crown lands which in his opinion are required for the purposes mentioned:-

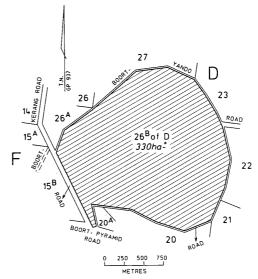
### MUNICIPAL DISTRICT OF THE GANNAWARRA SHIRE COUNCIL

BOGA — Management of wildlife and preservation of wildlife habitat, 501.1 hectares, more or less, being Crown Allotments 8, 10, 11, 12 and 13, Section 3, Parish of Boga as indicated by hatching on plan hereunder. (GP931) — (2011652).



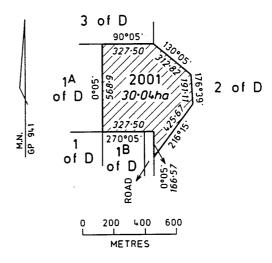
### MUNICIPAL DISTRICT OF THE LODDON SHIRE COUNCIL

BOORT — Management of wildlife and preservation of wildlife habitat, 330 hectares, more or less, being Crown Allotment 26B, Section D, Parish of Boort as indicated by hatching on plan hereunder. (GP937) — (06/L6-652).



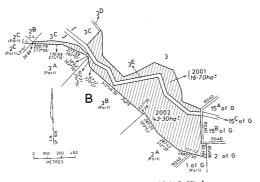
### MUNICIPAL DISTRICT OF THE BULOKE SHIRE COUNCIL

CORACK EAST — Management of wildlife and preservation of wildlife habitat, 30.04 hectares, being Crown Allotment 2001, No Section, Parish of Corack East as indicated by hatching on plan hereunder. (GP941) — (06P121679).



## MUNICIPAL DISTRICT OF THE GANNAWARRA SHIRE COUNCIL

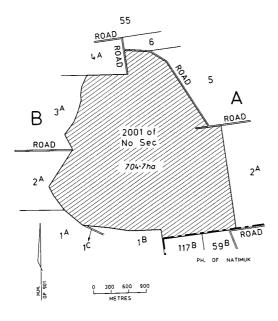
DARTAGOOK — Management of wildlife and preservation of wildlife habitat, 60 hectares, more or less, being Crown Allotments 2001 and 2002, Parish of Dartagook as indicated by hatching on plan hereunder. (GP939) — (06P132681).



TOTAL AREA OF HATCHED PORTIONS 60ha:

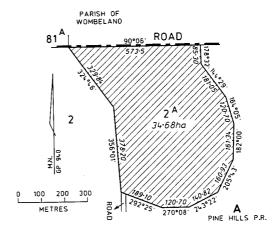
## MUNICIPAL DISTRICT OF THE RURAL CITY OF HORSHAM

DUCHEMBEGARRA — Management of wildlife and preservation of wildlife habitat, 704.7 hectares, being Crown Allotment 2001, No Section, Parish of Duchembegarra as indicated by hatching on plan hereunder. (GP901) — (02/L4-1688).



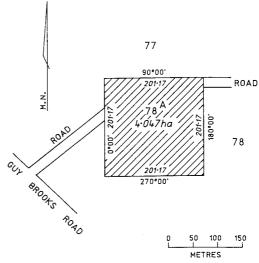
## MUNICIPAL DISTRICT OF THE WEST WIMMERA SHIRE COUNCIL

HARROW — Management of wildlife and preservation of wildlife habitat, 34.68 hectares, being Crown Allotment 2A, Parish of Harrow as indicated by hatching on plan hereunder. (GP940) — (0207203).



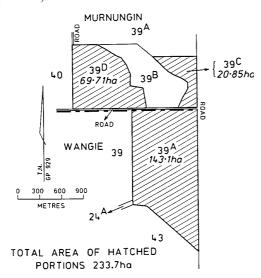
# MUNICIPAL DISTRICT OF THE WEST WIMMERA SHIRE COUNCIL

KOONIK KOONIK — Management of wildlife and preservation of wildlife habitat, 4.047 hectares, being Crown Allotment 78A, Parish of Koonik Koonik as indicated by hatching on plan hereunder. (K120[3]) — (0206251).



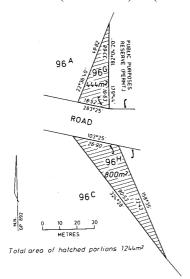
#### MUNICIPAL DISTRICTS OF THE RURAL CITY OF SWANHILL AND THE BULOKE SHIRE COUNCIL

MURNUNGIN and WANGIE — Management of wildlife and preservation of wildlife habitat, 233.7 hectares, being Crown Allotments 39D and 39C, Parish of Murnungin and Crown Allotment 39A, Parish of Wangie as indicated by hatching on plan hereunder. (GP929) — (014176).



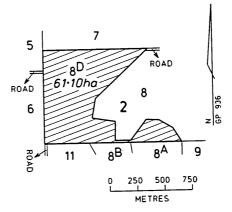
### MUNICIPAL DISTRICT OF THE CORANGAMITE SHIRE COUNCIL

NIRRANDA — Public purposes, 1244 square metres, being Crown Allotments 96G and 96H, Parish of Nirranda as indicated by hatching on plan hereunder. (Parish 3315) — (Rs 8600).



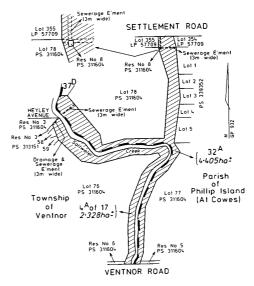
### MUNICIPAL DISTRICT OF THE CAMPASPE SHIRE COUNCIL

TURRUMBERRY NORTH — Management of wildlife and preservation of wildlife habitat, 61.10 hectares, being Crown Allotment 8D, Parish of Turrumberry North as indicated by hatching on plan hereunder. (GP936) — (06/L6-10672).



### MUNICIPAL DISTRICT OF THE BASS COAST SHIRE COUNCIL

VENTNOR and PHILLIP ISLAND — Protection of flora and fauna and as a site of natural interest, 6.733 hectares, more or less, being Crown Allotment 4A, Section 17, Township of Ventnor, Parish of Phillip Island and Crown Allotment 32A, Parish of Phillip Island (At Cowes) as indicated by hatching on plan hereunder. (GP932) — (Rs 31002).



TOTAL AREA OF HATCHED PORTIONS 6-733ha-

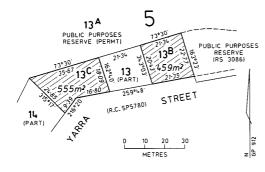
### MUNICIPAL DISTRICT OF THE BULOKE SHIRE COUNCIL

WANGIE — Management of wildlife and preservation of wildlife habitat, 103.8 hectares, more or less, being Crown Allotment 32A, Parish of Wangie as indicated by hatching on plan hereunder. (GP928) — (L5-1477).



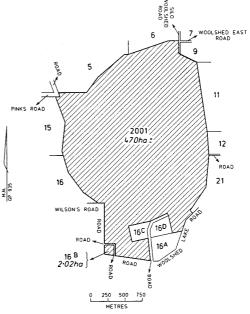
### MUNICIPAL DISTRICT OF THE CITY OF MANNINGHAM

WARRANDYTE — Public purposes, total area 1.014 hectares, being Crown Allotments 13B and 13C, Section 5, Township of Warrandyte, Parish of Warrandyte as indicated by hatching on plan hereunder. (W25[4]) — (Rs 11197).



### MUNICIPAL DISTRICT OF THE LODDON SHIRE COUNCIL

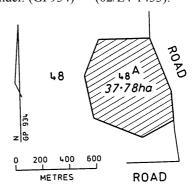
WYCHITELLA — Management of wildlife and preservation of wildlife habitat, 472.02 hectares, more or less, being Crown Allotments 2001 and 16B, Parish of Wychitella as indicated by hatching on plan hereunder. (GP935) — (06/L6-10670).



TOTAL AREA OF HATCHED PORTIONS 472-02ha:

### MUNICIPAL DISTRICT OF THE WEST WIMMERA SHIRE COUNCIL

WYTWARRONE — Management of wildlife and preservation of wildlife habitat, 37.78 hectares, being Crown Allotment 48A, Parish of Wytwarrone as indicated by hatching on plan hereunder. (GP934) — (02/L4-1433).



This Order is effective from the date on which it is published in the Government Gazette.

Dated 6 February 2002 Responsible Minister SHERRYL GARBUTT Minister for Environment and Conservation

HELEN DOYE Clerk of the Executive Council

#### Land Act 1958

#### CLOSURE OF UNUSED ROADS

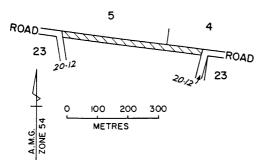
The Governor in Council under section 349 of the Land Act 1958 and with the concurrence in writing of the municipalities in which the roads are situated and the owners of land adjoining those roads closes the following unused roads:

### MUNICIPAL DISTRICT OF THE CITY OF BALLARAT

BALLARAT EAST — The road in the Township of Ballarat East, Parish of Ballarat shown as Crown Allotment 57A, Section 102 on Original Plan No. 121558 lodged in the Central Plan Office. — (05/0225).

### MUNICIPAL DISTRICT OF THE HORSHAM RURAL CITY COUNCIL

NURRABIEL — The road in the Parish of Nurrabiel as indicated by hatching on plan hereunder. (N103[6]) — (02/6459).



### MUNICIPAL DISTRICT OF THE BASS COAST SHIRE COUNCIL

WONTHAGGI — The road in the Township of Wonthaggi, Parish of Wonthaggi shown as Crown Allotment 2001 on Original Plan No. 121632 lodged in the Central Plan Office. — (12/L12-1364).

This Order is effective from the date on which it is published in the Government Gazette.

Dated 6 February 2002 Responsible Minister SHERRYL GARBUTT Minister for Environment and Conservation

HELEN DOYE Clerk of the Executive Council

#### Land Act 1958

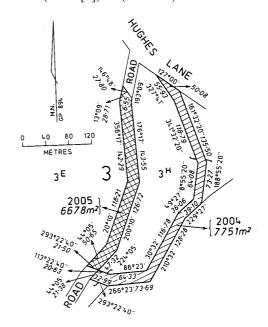
LAND ACCEPTED BY THE CROWN FOR ROAD PURPOSES IN EXCHANGE FOR CROWN LAND IN THE PARISH OF WANDILIGONG

The Governor in Council under Section 208 of the **Land Act 1958** accepts for road purposes -:

7751 square metres of land in the Parish of Wandiligong, County of Delatite being Crown Allotment 2004 as indicated by hatching on plan hereunder;

in exchange for -:

6678 square metres of land in the Parish of Wandiligong, County of Delatite being Crown Allotment 2005 as indicated by cross-hatching on the same plan. (W301[3]) — (L8-6370).



This Order is effective from the date on which it is published in the Government Gazette.

Dated 6 February 2002 Responsible Minister SHERRYL GARBUTT Minister for Environment and Conservation

HELEN DOYE Clerk of the Executive Council

#### Crown Land (Reserves) Act 1978

### INCORPORATION OF COMMITTEES OF MANAGEMENT AND APPOINTMENT OF CHAIRPERSONS

The Governor in Council under section 14A(1) of the **Crown Land (Reserves) Act 1978**, being satisfied that it is in the public interest to declare to be corporations the Committees of Management appointed under section 14(2) of the Act of the lands described in Column 1 of the schedule hereunder:-

- (a) declares that the Committees of Management shall be corporations;
- (b) assigns the names shown in Column 2 to the corporations; and under section 14B(3) of the Act, appoints the persons listed in Column 3 to be Chairpersons of the corporations.

#### **SCHEDULE**

Column 1 Reserve details	Column 2 Corporate name	Column 3 Chairperson
Dooen Recreation Reserve – The land in the Parish of Dooen temporarily reserved for Public Recreation by Order in Council of 11 April, 1989 (vide Government Gazette of 19 April, 1989 – page 899) [Rs 14054].	Dooen Recreation Reserve Committee of Management Incorporated	Michael SPEIRS
Killarney Recreation Reserve – The reserved Crown lands in the Parishes of Koroit and Yangery shown by red cross hatching, green colour and brown colour on Plan No. "K/30.8.1966" attached to Department of Natural Resources and Environment File Rs 9899.	Killarney Recreation Reserve Committee Incorporated	Andrew DOUGLAS
Fitzroy River Public Purposes Reserve – The reserved Crown lands in the Parish of Tyrendarra shown by red colour on Plan No. "A/1.8.1958" attached to Department of Natural Resources and Environment File Rs 7758.	Fitzroy River Public Purposes Reserve Incorporated	Barry Clive NICHOLLS
Lake Bolac Foreshore Reserve – Portion of the land in the Parish of Parupa temporarily reserved for Public purposes by Order in Council of 24 August, 1880 (vide Government Gazette of 27 August, 1880 – page 2152) [Rs 272]	Lake Bolac Foreshore Committee Incorporated	George MURRAY
Edenhope Flora and Fauna Reserve – The lands in the Township of Edenhope temporarily reserved for Public Purposes (Preservation of Flora) [Order in Council of 26 September, 1972; for Public Purposes (Preservation of Fauna) [Order in Council of 1 July, 1975; and for Preservation of Species of native plants [Order in Council of 11 August, 1992 [Rs 9669].	Edenhope Flora Reserve Committee of Management Incorporated	Rosalie May BERKIN

Column 1 Reserve details	Column 2 Corporate name	Column 3 Chairperson
Bills Gully Public Hall Reserve – The land in the Parish of Lawloit temporarily reserved for a Public Hall by Order in Council of 1 June, 1914 (vide Govt. Gazette of 10 June, 1914 – page 2399) [Rs 1265].	Bills Gully Hall and Reserve Committee Incorporated	John WALLIS
Camperdown Recreation Reserve – The remaining land in the Township of Camperdown temporarily reserved for Recreation purposes by Order in Council of 11 November, 1875 (vide Government Gazette of 19 November, 1875 – page 2169) and for Public Recreation by Order in Council of 24 September, 1912 (vide Government Gazette of 2 October, 1912 – page 4049 [Rs 370]	Leura Oval Committee of Management Incorporated	Don SKENE
Lords Raceway Reserve – Crown Allotment 348A, Parish of Sandhurst, temporarily reserved as a site for Public Purposes (Racecourse and Recreation) by Order in Council of 9 April, 1974 (vide Government Gazette of 19 April, 1974 – page 969) and Crown Allotment 339, Parish of Sandhurst, deemed to be temporarily reserved as a site for a Racecourse pursuant to the provisions of Section 127(3), Racing Act 1958 [Rs 9889].	Lords Raceway Committee of Management Incorporated	Noel MASSINA

This Order is effective from the date on which it is published in the Government Gazette.

Dated 6 February 2002 Responsible Minister SHERRYL GARBUTT Minister for Environment and Conservation

HELEN DOYE Clerk of the Executive Council

#### SUBORDINATE LEGISLATION ACT 1994 NOTICE THAT STATUTORY RULES ARE OBTAINABLE

Notice is hereby given under Section 17 (3) of the **Subordinate Legislation Act 1994** that the following Statutory Rules were first obtainable from Information Victoria, 356 Collins Street, Melbourne on the date specified:

4.	Statutory Rule:	Magistrates' Court General (Infringements) Regulations 2002
	Authorising Act:	Magistrates' Court Act 1989
	Date first obtainal	ble: 7 February 2002
	Code B	
5.	Statutory Rule:	Gas Safety (Gas Installation) (Amendment) Regulations 2002
	Authorising Act:	Gas Safety Act 1997
	Date first obtainal	ble: 7 February 2002
	Code A	

Statutory Rule: Health (Prescribed

Consultative

Councils) Regulations

2002

Authorising Act: Health Act 1958

Date first obtainable: 7 February 2002

Code A

7. Statutory Rule: Alcoholics and Drug-

dependent Persons Regulations 2002

Authorising Act: Alcoholics and Drug-

dependent Persons

Act 1968

Date first obtainable: 7 February 2002

Code A

8. Statutory Rule: Marine (Amendment)

Regulations 2002

Authorising Act: Marine Act 1988

Date first obtainable: 7 February 2002

Code A

Retail price will vary according to the number of pages in each special or periodical gazette. The table below sets out the prices that apply.

	No. of Pages	
	(Including cover	
Price Code	and blank pages)	Price*
A	1–16	\$3.15
В	17–32	\$4.70
C	33–48	\$6.45
D	49–96	\$10.00
E	97–144	\$13.00
F	145-192	\$15.40
G	193-240	\$17.50
Н	241-288	\$18.90
I	289-352	\$21.25
J	353-416	\$24.80
K	417–480	\$28.35
L	481-544	\$33.10
M	545-608	\$37.80
N	609-672	\$42.55
O	673–736	\$47.30
P	737–800	\$52.00

<sup>\*</sup>All Prices Include GST

#### ADVERTISERS PLEASE NOTE

As from 7 February 2002

The last Special Gazette was No. 24 dated 1 February 2002

The last Periodical Gazette was No. 1 dated 29 May 2001

CONTENTS	
	Page
Estates of Deceased Persons	179
Government and Outer Budget Sector	
Agencies Notices	184
Orders in Council	211
Acts — Crown Land (Reserves);	
Land	
Private Advertisements	179

The Victoria Government Gazette is published by The Craftsman Press Pty. Ltd. with the authority of the Government Printer for the State of Victoria © State of Victoria 2002

#### ISSN 0819-5471

This publication is copyright. No parts may be reproduced by any process except in accordance with the provisions of the Copyright Act.

Products and services advertised in this publication are not endorsed by The Craftsman Press Pty. Ltd. or the State of Victoria and neither of them accepts any responsibility for the content or the quality of reproduction. The Craftsman Press Pty. Ltd. reserves the right to reject any advertising material it considers unsuitable for government publication.

Address all enquiries to the Government Printer for the State of Victoria Government Information and Communications Branch Department of Premier and Cabinet Level 3, 356 Collins Street

Melbourne 3000

Victoria Australia

#### **RETAIL SALES**

Information Victoria Bookshop 356 Collins Street Melbourne 3000. Telephone enquiries 1300 366 356

City Graphics Level 1, 520 Bourke Street Melbourne 3000 Telephone enquiries (03) 9600 0977

Recommended Retail Price \$1.85 (includes GST)

### Government and Outer Budget Sector Agencies please note: STYLE REQUIREMENTS.

To ensure that material received can be reproduced, and that errors are minimised, the following guidelines are to be observed when submitting material by fax.

#### Fax resolution:

Material sent by fax should be transmitted using Fine Resolution (200 dots per inch by 200 dpi).

#### Font size:

Use 12 point (10 pitch) or larger.

#### Font Style:

Clear plain font styles, such as Helvetica, should be used.

#### **Graphics:**

Line drawings should be transmitted as large as possible to ensure clarity. Drawings up to A4 size sent by fax using Fine Resolution provide a good quality for reproduction.

#### Avoid

Italics, underlining and full justification.

Ensure document is square when sending as documents that are sent skewed are difficult to read and process.

