

Victoria Government Gazette

No. G 10 Thursday 7 March 2002

GENERAL

GENERAL AND PERIODICAL GAZETTE

Copy to: Gazette Officer

The Craftsman Press Pty. Ltd.

125 Highbury Road, Burwood Vic 3125

Telephone: (03) 9926 1233 Facsimile: (03) 9926 1292 DX: 32510 Burwood

Email: gazette@craftpress.com.au

Advertising Rates and Payment All prices include GST

Private Notices

Payment must be received in advance with advertisement details.

33 cents per word - Full page \$198.00.

Additional costs must be included in prepayment if a copy of the gazette is required. Copy Prices – Page \$1.65 – Gazette \$3.52 – Certified copy of Gazette \$3.85 (all prices include postage). *Cheques should be*

made payable to The Craftsman Press Pty. Ltd.

Government and Outer Budget Sector Agencies Notices Not required to prepay.

Advertisements may be faxed or sent via email with a cover sheet, marked to the attention of the Gazette Officer. Floppy Disks (Mac & PC) can also be accepted.

Costs can be calculated on the following basis:

Per Line Typeset

Single column \$1.71 Double column \$3.41 Full Page \$71.28

The Craftsman Press is pleased to offer a series of discounts from the typesetting costs.

- 1. Copy supplied on disk.
- 2. Copy supplied via email.
- 3. Artwork for forms and other material which require exact reproduction.

1. Copy supplied on disk.

Where a disk is supplied and there is minimum alteration required, 30% off.

Where a disk is supplied requiring extraneous matter stripped out and styles applied, 20% off.

2. Copy supplied via email.

Where a notice is sent via email and there is minimum alteration required, 25% off.

Where email is supplied requiring extraneous matter stripped out and styles applied, 15% off.

3. Artwork for forms and other material which requires exact reproduction.

Scanning and sizing of artwork for forms, to be reproduced in page format, 35% off.

Copy Deadline for General Gazette

9.30 a.m. Monday - (Private Notices)

9.30 a.m. Tuesday - (Government and Outer Budget

Sector Agencies Notices)

Advertisers should note:

- Late copy received at The Craftsman Press Pty. Ltd. after deadlines will be placed in the following issue of VGG, irrespective of any date/s mentioned in the copy (unless otherwise advised).
- Late withdrawal of advertisements (after client approval, before printing) will incur 50 per cent of the full advertising rate to cover typesetting, layout and proofreading costs.
- Proofs will be supplied only when requested or at the direction of the Gazette Officer.
- No additions or amendments to material for publications will be accepted by telephone.
- Orders in Council may be lodged prior to receiving assent with the Governor's or Clerk's signature. They will only be published once approved and signed.
- Accounts over 90 days will be issued with a letter of demand.
- Government and Outer Budget Sector Agencies please note: See style requirements on back page.

SPECIAL GAZETTES

Copy to: Gazette Officer

The Craftsman Press Pty. Ltd.

125 Highbury Road Burwood Vic 3125

Telephone: (03) 9926 1233 Facsimile: (03) 9926 1292

Email: gazette@craftpress.com.au

Advertising Rates and Payment

Private Notices

Full Page \$396.00

Payment must be received in advance with notice details. Government and Outer Budget Sector Agencies Notices

Typeset

Full Page \$96.25

Note:

The after hours number for Special Gazettes is:

Telephone: 0419 327 321

SUBSCRIPTIONS AND RETAIL SALES

Copies of the *Victoria Government Gazette* can be purchased from The Craftsman Press Pty. Ltd. by subscription.

The Victoria Government Gazette

General and Special - \$187.00 each year

General, Special and Periodical - \$249.70 each year

Periodical - \$124.30 each year

Subscriptions are payable in advance and accepted for a period of one year. All subscriptions are on a firm basis and refunds will not be given.

All payments should be made payable to The Craftsman Press Pty. Ltd. Subscription enquiries:

The Craftsman Press Pty. Ltd.

125 Highbury Road, Burwood Vic 3125

Telephone: (03) 9926 1233

INDEX TO PRIVATE ADVERTISERS

В	0
Birdsey, Dedman & Bartlett	Oakley White
Bayside Solicitors	Ogge & Lee
Borchard & Moore	P
F	Perillo Adami & Frank
F. McGrath & Co	Price Higgins
F. R. E. Dawson & Son	R
	Robert Green & Co
\mathbf{G}	Roberts Partners
G. W. H. Chambers	
Gray Friend & Long	Taylor Splatt & Partners
Н	\mathbf{W}
Henty Jepson & Kelly	Wilkins & Roche
J	
John Stewart	
L	
Lyttletons	
M	
Mal. Ryan & Glen	
Mills Oakley Lawyers	
Mosley & Palmer	
N	
Nicholas O'Donohue & Co	

PUBLICATION OF THE VICTORIA GOVERNMENT GAZETTE (GENERAL) EASTER HOLIDAYS

Please Note:

The Victoria Government Gazette for Easter week will be published on Thursday 4 April 2002.

Copy deadlines:

Private Advertisements

9.30am on Thursday 28 March 2002.

Government and Outer

Budget Sector Agencies Notices 9.30am on Tuesday 2 March 2002.

Where urgent gazettal is required after hours, arrangements should be made with the Government Gazette Officer on 0419 327 321.

JENNY NOAKES Government Gazette Officer

PRIVATE ADVERTISEMENTS

A Three-day course Melbourne

ation

Are you an auditor, by-laws officer, compliance officer, council inspector, equal opportunity officer, workplace inspector, internal fraud investigator or a person employed in a similar or supervisory or supportive role?

Are you required to investigate incidents, alleged or suspected breaches of legislation, policies, codes or procedures?

Do you wish to acquire or hone your investigation skills at a reasonable cost and in accord with

contemporary standards of best practice?
Then the Investigation Methods course offered by Education Design Systems Pty Limited (EDS) will

assist you in meeting those requirements.

Now in its 14th year, this course has a national reputation as a highly relevant professional development program which generates significant returns on investment for participants and their organisations. Persons who complete this course together with relevant work or industry experience will be considered for credit in the external graduate certificate courses in investigation offered by Charles Sturt University.

Dates:

Wednesday 10 to Friday 12 April 2002 - 9.00am to 4.00pm The Downtowner On Lygon Hotel, 66 Lygon Street, Carlton \$1100 (includes GST, handbook, morning & afternoon refreshments & certificate of attendance)

For further information and registration contact: EDS Secretariat, Conference Co-ordinators on Telephone: 02 6292 9000 - Facsimile: 02 6292 9002 - Email: conference@netinfo.com.au Website: www.eds.tc



Education Design Systems Pty Limited

ABN 65 008 665 432
A national training organisation incorporated in 1990 and endorsed in accord with International Standards AS/NZS ISO9001:2000



Excellence In Professional Development

Land Act 1958

NOTICE is hereby given that The Scout Association of Australia Victorian Branch, and The Girl Guides Association of Victoria have applied for a lease pursuant to Section 134 of the Land Act 1958 for a term of 21 years in respect of Allotment 26A, Section 30, Parish of Sandhurst at Eaglehawk containing 6913 square metres as a site for a Scout and Guide Hall.

Ref. No.0606314

EDWARD THOMAS GUINNESS, late of 79 Halifax Street, Brighton, Victoria, retired bank officer, deceased. Creditors, next-of-kin and others having claims against the estate of the deceased, who died on 18 October 2001, are required by the executors of the will, Chrysanne Ferguson and Melissa Jane Wills, to send particulars to them care of Birdsey Dedman & Bartlett of 166A Ryrie Street, Geelong, solicitors by 9 May 2002 after which date they may convey or distribute the assets

having regard only to the claims of which they then have notice.

Dated 28 February 2002

BIRDSEY, DEDMAN & BARTLETT, solicitors,

166A Ryrie Street, Geelong.

Creditors, next-of-kin and others having claims in respect of the estate of LAWRENCE JOSEPH HEVEY, late of 3 Grevillia Court, Frankston, Victoria, gentleman, deceased, who died on 14 July 2001, are to send particulars of their claims to the executor of the will, namely Rowland Douglas Hill, care of Bayside Solicitors, Suite 11, 395 Nepean Highway, Frankston by 9 May 2002 after which date he will distribute the assets of the estate having regard only to the claims of which he then has notice.

BAYSIDE SOLICITORS,

Suite 11, 395 Nepean Highway, Frankston 3199.

Re: MARIA CUIC (also known as Marica Cuic), late of 16 Gatcum Court, Noble Park, Victoria, widow, deceased. Creditors, next-of-kin and others having claims in respect of the estate of the deceased, who died on 2 December 2001, are required by the trustee, Iliya Cuic of 4 Bowman Street, Noble Park, Victoria, automotive electrician, son, to send particulars to the trustee by 6 May 2002 after which date the trustee may convey or distribute the assets, having regard only to the claims of which the trustee has notice.

BORCHARD & MOORE, solicitors, 44 Douglas Street, Noble Park 3174.

Re: WILMA JUNE OTTREY, late of Chelsea Private Nursing Home, 256 Station Street, Edithvale, Victoria, but formerly of 16 Whatley Street, Carrum, pensioner, deceased. Creditors, next-of-kin and others having claims in respect of the estate of the deceased, who died on 28 September 2001, are required by the trustee, Glenn Ian Downie of 3 Mayfair Court, Keysborough, Victoria, labourer, nephew, to send particulars to the trustee by 6 May 2002 after which date the trustee may convey or distribute the assets, having regard only to the claims of which the trustee has notice.

BORCHARD & MOORE, solicitors, 44 Douglas Street, Noble Park 3174.

Re: PETER JULIAN WILLIAM WHITE, (also known as Peter William White), late of 39 Wallarano Drive, Noble Park, Victoria, Anglican priest, deceased. Creditors, next-of-kin and others having claims in respect of the estate of the deceased, who died on 11 October 2001, are required by the trustee, Sandra Kaye Smith of 2 Marna Court, Noble Park, Victoria, home duties, sister, to send particulars to the trustee by 6 May 2002 after which date the trustee may convey or distribute the assets, having regard only to the claims of which the trustee has notice.

BORCHARD & MOORE, solicitors, 44 Douglas Street, Noble Park 3174.

Re: GEORGE CHARLES TILLEY. Creditors, next-of-kin and others having claims in respect of the estate of GEORGE CHARLES TILLEY, late of 5 Donald Crescent, Dromana,

Victoria, retired, deceased, who died on 28 November 2001, are required to send particulars thereof to Alan Clyde Diedrich and Jack Jessup, the executors of the will of the said deceased, care of the undermentioned solicitors within two months of the date of this notice, after which date the executors will distribute the assets to the persons entitled having regard only to the claims of which they then have notice.

F. McGRATH & CO., solicitors, 16 Beach Street, Dromana 3936.

RAY LEWIS COOK, late of Unit 5, 24 Parkside Street, Elsternwick, Victoria, retired jeweller, deceased. Creditors, next-of-kin and others having claims in respect of the estate of the deceased, who died on 17 December 2001, are required by John Lewis Beard of 14 Clarinda Street, Caulfield South, Victoria, retired communications engineer, the personal representative of the deceased, to send particulars to him care of his solicitors at the address set out below by 6 May 2002 after which date the personal representative may convey or distribute the assets having regard only to the claims of which he then has notice.

F.R.E. DAWSON & SON, solicitors, 7/83 William Street, Melbourne 3000. Solicitors for the personal representative.

BARBARA KATHERINE MARSHALL, late of 2/33 Bourke Street, Mentone. Creditors, next-of-kin and others having claims in respect of the estate of the deceased, who died on 19 December 2001, are required by the trustees, care of G.W.H. Chambers, solicitor of 338 Charman Road, Cheltenham, to send particulars to them by 8 May 2002 after which date the trustees may convey or distribute the assets, having regard only to the claims of which they then have notice.

G.W.H. CHAMBERS, solicitor, 338 Charman Road, Cheltenham 3192.

JOHN ERNEST HORNSBY POWELL, late of 6 Waratah Drive, Warragul, retired farmer, deceased. Creditors, next-of-kin and others having claims in respect of the estate of the deceased, who died on 14 January 2002, are required by the trustees, Ian Richard Brooks and Lindsay James Muirhead, to send

particulars of their claims to them care of the undersigned solicitors by 8 May 2002 after which date the trustees may convey or distribute the assets having regard only to the claims of which they then have notice.

GRAY FRIEND & LONG, solicitors, 70 Queen Street, Warragul 3820.

RUBY FRANCES MITCHELL, late of 7 Centre Road, Brighton East, Victoria, retired nursing sister, deceased. Creditors, next-of-kin and others having claims in respect of the estate of the deceased, who died on 10 July 2000, are required by the trustees, Equity Trustees Limited and Wilbur James Clough, to send particulars of the claims to them at 472 Bourke Street, Melbourne by 10 May 2002 after which date they will convey or distribute the estate having regard only to the claims of which they then have notice.

HENTY JEPSON & KELLY, solicitors, 4/84 William Street, Melbourne 3000.

Creditors, next-of-kin and others having claims in respect of the estate of MARGARET MARION NELSON late of 68–72 Chapman Street, North Melbourne, widow, deceased, who died on 30 January 2002, are requested to send particulars of their claims to the executor, Ronald Alfred John Nelson, care of the undermentioned legal practitioner by 6 May 2002 after which date he will distribute the assets having regard only to the claims of which he then has notice.

JOHN STEWART, legal practitioner, 290 Racecourse Road, Newmarket.

HAZEL ADAMS, late of Unit 71 Parkglen Retirement Village, Cheltenham Road, Keysborough, Victoria, widow, deceased. Creditors, next-of-kin and others having claims in respect of the estate of the deceased, who died on 8 December 2001, are required by the executor, David Ronald Adams, to send particulars to him care of the undermentioned solicitors by a date not later than two months from the date of publication hereof after which date the executor may convey or distribute the assets having regard only to the claims of which he then has notice.

LYTTLETONS, solicitors, 53 Marcus Road, Dingley.

WILLIAM CHARLES STEWART, late of 12 View Street, Mansfield, Victoria, retired, deceased. Creditors, next-of-kin and others having claims in respect of the estate of the deceased, who died on 16 September 2001, are required by the applicants for grant of representation in the estate, Gwendoline Joy Stewart and William John Stewart, to send particulars to them at the office of the undermentioned firm of solicitors by 12 June 2002 after which date the applicants for grant of representation may convey and distribute the assets having regard only to the claims of which they then have notice.

MAL. RYAN & GLEN, solicitors for the applicants, 9 High Street, Mansfield 3722.

Estate of JANUS MEDERIC GAETAN FRAILLON. Creditors, next-of-kin and others having claims in respect of the estate of JANUS MEDERIC GAETAN FRAILLON, deceased, late of 100 Church Street, Creswick, Victoria, retired medical practitioner, who died on 15 January 2002, are required by the executor, ANZ Executors & Trustee Company Limited, (ACN 006 132 332) of 530 Collins Street, Melbourne, Victoria, to send particulars to it by 7 May 2002 after which date it may convey or distribute the assets having regard only to the claims of which it then has notice.

MILLS OAKLEY LAWYERS, 131 Queen Street, Melbourne.

Re: MOLLIE ELISHA TRACY, late of 64 Forest Road, Orbost, Victoria, home duties. Creditors, next-of-kin and others having claims in respect of the estate of the deceased, who died on 30 June 2001, are required by David Hedley Tracy of 16 Monaro Street, Merimbula, New South Wales and Judith Ann Walcott of 3 Gordon Street, Orbost, Victoria, the executors, to send particulars to their solicitor within sixty days from the date of publication of this notice, after which date the executors may convey or distribute the assets having regard only to the claims of which they then have notice.

MOSLEY & PALMER, solicitors, P.O. Box 243, Orbost, Victoria 3888.

MAVIS ROBINSON, late of 31 Empress Avenue, Kingsville, Victoria, canteen manager, deceased. Creditors, next-of-kin and others having claims in respect of the estate of the deceased, who died on 9 October 2001,

are required by the executor, Bronwen Hanvey, of care of 100 Queen Street, Melbourne, Victoria, to send particulars to her by 8 May 2002 after which date she may convey or distribute the assets having regard only to the claims of which she then has notice.

NICHOLAS O'DONOHUE & CO. lawyers, 180 Queen Street, Melbourne 3000. Ref: CL 2020642.

Re: Estate ROBERT ELLIS ORGILL, deceased. Creditors, next-of-kin or others having claims in respect of the estate of ROBERT ELLIS ORGILL, late of Jetty Road, Toora, Victoria, farmer, who died on 24 November 2001, are to send particulars of their claim to the executors, Eric Leonard Orgill, Alan Alister Slaven and Vivienne Diana Slaven, care of the undermentioned solicitors by 15 May 2002 after which date the executors will distribute the assets having regard only to the claims of which notice has been received.

OAKLEY WHITE, solicitors, 65 Main Street, Foster 3960.

Creditors, next-of-kin and others having claims in respect of the estate of MARY VERONICA McPHEE, late of 70 Charles Street, Prahran, gentlewoman, deceased, who died on 5 September 2001, are required to send particulars of their claims to the executor, Jerry Chee Wee Lee, care of the undermentioned solicitors by 8 May 2002 after which date he will convey or distribute the assets, having regard only to the claims of which he then has notice

OGGE & LEE, solicitors, 403/34 Queens Road, Melbourne 3004.

Re: JOHN ANDREW McCRAITH, late of 118 Glass Street, Essendon, in the State of Victoria, company director, deceased. Creditors, next-of-kin and others having claims in respect of the estate of the deceased, who died on 20 April 2001, are required by the trustees, Colin John McCraith of 972 Lygon Street, Carlton North, in the State of Victoria, retired and Peter James Mapleback of 23 Rae Street, Hawthorn, in the said State, retired, to send particulars to the trustees by 7 May 2002 after which date the trustees may convey or distribute the assets having regard only to the claims of which the trustees have notice.

PERILLO ADAMI & FRANK, solicitors, 209 Nicholson Street, Footscray 3011.

Re: SHIRLEY RAE GRIFFITHS, late of 6 Guthrie Avenue, North Geelong, Victoria, home duties, deceased. Creditors, next-of-kin and others having claims in respect of the estate of the deceased, who died on 21 November 2001, are required by the trustee, John Bruce Bannister of 47 Yarra Street, Geelong, Victoria, solicitor, to send particulars to the trustee by 17 May 2002 after which date the trustee may convey or distribute the assets, having regard only to the claims of which the trustee has notice

PRICE HIGGINS, solicitors, 47 Yarra Street, Geelong 3220.

THOMAS ROBERT EDWARDS (also known as Thomas Roberts and Frank Roberts), late of 94 Nott Street, Port Melbourne, Victoria, investor, deceased. Creditors, next-of-kin and others having claims in respect of the estate of the deceased, who died on 5 January 2002, are required by the trustees, Noela Jean Chiang and Keith Ian Long, to send particulars to them care of Robert Green & Co., 549 Hampton Street, Hampton, Victoria, by 21 May 2002 after which date the trustees may convey or distribute the assets having regard only to the claims of which the trustees then have notice.

ROBERT GREEN & CO., solicitors, 549 Hampton Street, Hampton, Victoria.

Re: THELMA FRANCES PAIN, late of North Western District Private Nursing Home, South Circular Road, Tullamarine, but formerly of Unit 4, 26 Glass Street, Essendon, retired, deceased. Creditors, next-of-kin or others having claims in respect of the estate of the deceased, who died on 13 December 2001, are required by the trustees, Owen John Quayle, in the Will called Owen Quayle, advertising agent and Yvonne Quayle, gardener, both of 15 Naples Street, Mornington, Victoria, to send particulars to the trustees by 8 May 2002 after which date the trustees may convey or distribute the assets, having regard only to the claims of which the trustees then have notice.

ROBERTS PARTNERS, 216 Main Street, Mornington.

Creditors, next-of-kin or others having claims in respect of the estate of ELIZABETH DORIS MILGATE, late of Dava Lodge Nursing Home, 197 Bentons Road, Mornington, Victoria, widow, deceased, who died on 30 November 2001, are to send particulars of their claim to the

360

executor care of the undermentioned solicitors by 8 May 2002 after which date the executor will distribute the assets having regard only to the claims of which it then has notice.

TAYLOR SPLATT & PARTNERS, solicitors, 454 Nepean Highway, Frankston.

Creditors, next-of-kin or others having claims in respect of the estate of JOSEPH CHLOPEK, late of 33A The Avenue, Spotswood, Victoria, deceased, who died on 14 September 2001, are to send particulars of their claims to the executor, Mark John Kivinen, care of the undermentioned solicitors by 7 May 2002 after which date the executor will distribute the assets having regard only to the claims of which it then has notice.

WILKENS & ROCHE, solicitors, 43 Ferguson Street, Williamstown.

Creditors, next-of-kin or others having claims in respect of the estate of THOMAS WILSON PATTISON, late of 83 Parker Street, Williamstown, Victoria, deceased, who died on 28 August 2001, are to send particulars of their claims to the executor, Equity Trustees Limited, care of the undermentioned solicitors by 7 May 2002 after which date the executor will distribute the assets having regard only to the claims of which it then has notice.

WILKENS & ROCHE, solicitors, 43 Ferguson Street, Williamstown.

Unclaimed Moneys Act 1962

Register of Unclaimed Moneys held by the —

			Date
			when
	Total		Amount
	Amount	Description	firsi
	Due to	Of Unclaimed	became
Name of Owner on Books and Last Known Address	Owner	Money	Payable
CASTRAN GILBERT PTY	LTD		
	\$		
M. Sri Infan, E. Wongso & A. Salm, 5/55 Ross St, Toorak	824.00	Cheque	05/05/98
J. & D. Soon, 2/20 MacArthur Road, Parkville	335.00	"	26/06/98
J. Melrose, 9/28 York Street, St Kilda	827.00	"	29/06/98
Ministry of Housing, 5/63 Carlisle Street, St Kilda	303.50	"	14/07/98
Victor Tan, 10/12 Tivoli Road, South Yarra	296.00	"	01/08/98
Joseph Chan, 17/825 Park Street, Brunswick	455.00	"	10/11/97
01221			
CONTACT: CAREZ CRNKOVIC, PHONE: (03) 9827 1177.	•		

Unclaimed Moneys Act 1962

Register of Unclaimed Moneys held by the —

			Date
			when
	Total		Amount
	Amount	Description	first
	Due to	Of Unclaimed	became
Name of Owner on Books and Last Known Address	Owner	Money	Payable
CASTRAN GILBERT PTY	LTD		
	\$		
Eric Haughton, 660 Warrigal Road, East Malvern	100.00	Cheque	20/01/95
Kusni Arifin, 44 Hillcrest Street, Singapore	200.00	"	24/11/95
Mr Lap Lian Poh, 133 Newbridge Road, Singapore	100.00	"	09/01/96
Gull & Gilbert Trust	670.00	"	30/01/96
John Rashleigh Shaw, 6/19 Rosa Avenue, Templestowe	300.00	"	"
Peter Solomon, 218 Noble Street, Newtown	100.00	"	04/03/96
Tenosa Pty Ltd	100.00	"	30/08/96
Do Hong Phuong, 9 Brooks Crescent, Fitzroy North	500.00	"	23/10/96
John T. D. Lang, 2/70 Leicester Avenue, Glen Waverley	188.00	"	01/05/97
01223			

01223

CONTACT: GREG MASON, PHONE: (03) 9827 1177.

Unclaimed Moneys Act 1962

Register of Unclaimed Moneys held by the —

Name of Owner on Books and Last Known Address	Total Amount Due to Owner	Description Of Unclaimed Money	Date when Amount first became Payable
GANDEL RETAIL TRU	ST		
	\$		
Belburra Pty Ltd, PO Box 4052, Croydon	941.17	Cheque	08/10/99
Leo Albert Caligari, PO Box 136, Ivanhoe	287.95	"	"
Marcus Siegel, 6 Yanakie Crescent, Caulfield	163.17	>>	"
Yu Ling Wang, 163 O'Hea Street, Coburg	163.17	"	"
01247 CONTACT: CHRIS LOBB, PHONE: (03) 9205 1222.			

PROCLAMATIONS

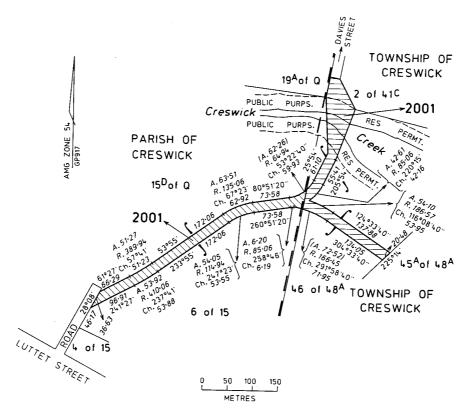
Land Act 1958

PROCLAMATION OF ROADS

I, John Landy, Governor of Victoria acting with the advice of the Executive Council and under section 25(3)(c) of the **Land Act 1958** proclaim as roads the following lands:

MUNICIPAL DISTRICT OF THE HEPBURN SHIRE COUNCIL

CRESWICK — The lands being Crown Allotment 2001, Township of Creswick and Crown Allotment 2001, Parish of Creswick as shown by hatching on plan hereunder. (GP917) — (05/05928).



MUNICIPAL DISTRICT OF THE MARIBYRNONG CITY COUNCIL

FOOTSCRAY — Crown Allotments 2002, 2003 and 2004, No Section, City of Footscray, Parish of Cut Paw Paw as shown on Original Plan No. 121666 lodged in the Central Plan Office. — (18/96/0023).

This Proclamation is effective from the date on which it is published in the Government Gazette. Given under my hand and the seal of Victoria on 5 March 2002.

(L.S.)

JOHN LANDY Governor By His Excellency's Command SHERRYL GARBUTT MP Minister for Environment and Conservation

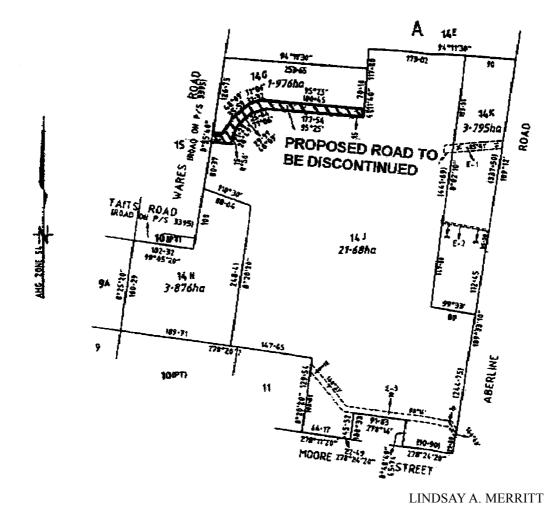
Chief Executive

GOVERNMENT AND OUTER BUDGET SECTOR AGENCIES NOTICES

WARRNAMBOOL CITY COUNCIL

Road Discontinuance of Unused Road Reserve within former Brierly Hospital Site, Warrnambool Under Section 206 and Schedule 10, Clause 3 of the Local Government Act 1989, the

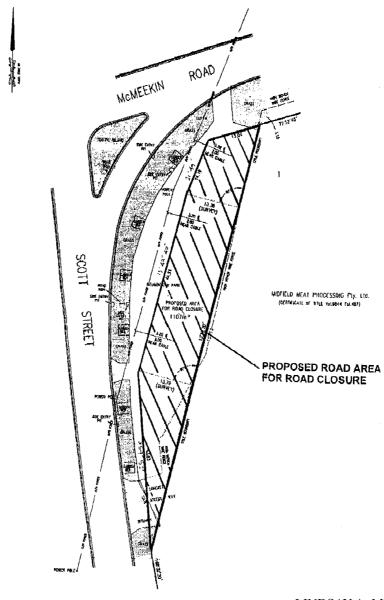
Under Section 206 and Schedule 10, Clause 3 of the **Local Government Act 1989**, the Warrnambool City Council at a meeting held on 18 February 2002, formed the opinion that the above section of road (refer enclosed plan) is not reasonably required for public use and resolved to discontinue the section of road with the transfer of land to Crown land.



WARRNAMBOOL CITY COUNCIL

Road Discontinuance of a Section of Unused Road Reserve South East Corner of McMeekin Road and Scott Street, Warrnambool

Under Section 206 and Schedule 10, Clause 3 of the **Local Government Act 1989**, the Warrnambool City Council at a meeting held on 18 February 2002, formed the opinion that the above section of road (refer enclosed plan) is not reasonably required for public use and resolved to discontinue the section of road with the sale and transfer of land to the adjoining property owner.



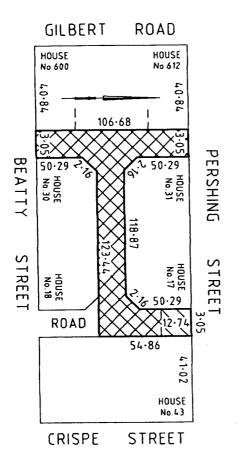
LINDSAY A. MERRITT Chief Executive

DAREBIN CITY COUNCIL

Road Discontinuance

Pursuant to Section 206 and Schedule 10, Clause 3 of the **Local Government Act 1989**, the Darebin City Council at its ordinary meeting held on 4 February, 2002, formed the opinion that the road at the rear of 600 to 612 Gilbert Road, 17 to 31 Pershing Street, 18 to 30 Beatty Street and part 37 to 43 Crispe Street, Reservoir, and shown hatched and cross-hatched on the plan below, is not reasonably required as a road for public use and resolved to discontinue the road and to sell the land from the road by private treaty to the abutting property owners.

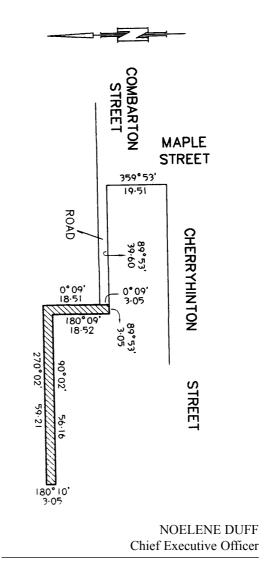
The section of road shown cross-hatched is to be sold subject to the right, power or interest held by Yarra Valley Water Limited, in the road in connection with any sewers, drains or pipes, under the control of that authority in or near the road.



PHILLIP SHANAHAN Chief Executive Officer

WHITEHORSE CITY COUNCIL Road Discontinuance

Pursuant to Section 206 and Schedule 10, Clause 3 of the **Local Government Act 1989**, the Whitehorse City Council has formed the opinion that the road at the rear of 2 to 6 Cherryhinton Street & 5 to 13 Cunningham Street, Box Hill, and shown by hatching on the plan below, is not reasonably required as a road for public use and resolved to discontinue the road and to sell the land from the road by private treaty to the abutting property owners.



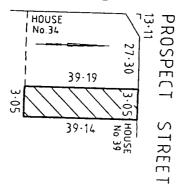
MORELAND CITY COUNCIL

Road Discontinuance

Pursuant to Section 206 and Schedule 10, Clause 3 of the **Local Government Act 1989**, the Moreland City Council at its ordinary meeting held on 25 February 2002, formed the opinion that the road adjacent to 39 Prospect Street, Pascoe Vale, and shown by hatching on the plan below, is not reasonably required as a road for public use and resolved to discontinue the road and to sell the land from the road by private treaty to the abutting property owner at 39 Prospect Street.

The road is to be sold subject to the right, power or interest held by Yarra Valley Water Limited, in the road in connection with any sewers, drains or pipes under the control of that authority in or near the road.

NORTHUMBERLAND ROAD



MARIA MERCURIO Chief Executive Officer



CITY OF KINGSTON ENVIRONMENT AND AMENITY (AMENDMENT) LOCAL LAW 2002

Kingston City Council is considering an amendment to its Environment and Amenity Local Law. Public submissions regarding the proposed amendment are now invited.

Proposed Local Law

Council proposes to make an amending local law, to be known as "Environmental and Amenity (Amendment) Local Law". The following information about the proposed local law is provided in accordance with Section 119 of the **Local Government Act 1989**.

Purpose of the Proposed Local Law

The purpose of this Local Law is to amend the Environment and Amenity Local Law in order to protect trees and vegetation within the municipal district; and provide for the peace, order and good governance of the municipal district. General Purport of the Proposed Local Law

The proposed local law, if made, will amend Parts 1 and 8, and Schedules 1, 7 and 8 of the Principal Local Law. For example, it will make it an offence for an owner or occupier of land to allow environmental weeds to be grown on that land, and will allow Council or an authorised officer to direct such persons to remove the weeds.

It will also make it an offence to interfere with certain trees on private property, namely trees and vegetation which are listed in Council's Significant Tree and Vegetation Register, trees with a maximum trunk circumference greater than 110 cm measured at their base and multi-stemmed trees where the sum total of their exterior stems equals a combined maximum trunk circumsference greater than 110cm measured at their base. In particular, a person must not remove, damage, destroy, prune, cut, trim or carry out works near such trees or vegetation, or direct, authorise or allow any such acts to be done, without a permit. The owner of private property on which such trees or vegetation are located is also guilty of an offence in these circumstances unless the owner can prove that the interference was undertaken by another party without authorisation. Council or an authorised officer may direct persons to replace a tree or vegetation that has been interfered with.

A copy of the proposed local law may be inspected at or obtained from the Council office at Brindisi Street, Mentone, Office hours are 8.30 am - 5.30 pm.

Any person affected by the proposed local law may make a submission relating to it, to the Council. All submissions received by the Council within 14 days of the publication of this notice will be considered in accordance with Section 223 of the Local Government Act 1989. Any person requesting to be heard in support of a written submission is entitled to appear before a meeting of the Council or a Council committee either personally or by a person acting on his or her behalf and will be notified of the date and time of the hearing. Any person wishing to be so heard must so indicate in their submission.

Submissions should be lodged at the above office of the Council or posted to Mr Wolfgang Klein, Vegetation Management Officer, City of

Kingston, PO Box 1000, Mentone 3194. Enquiries should be directed to Mr Klein on 9581 4897.

ROB SKINNER Chief Executive Officer

MOIRA SHIRE COUNCIL **Public Holidays Act 1993**

Moira Shire Council in accordance with Section 7(1)(b) of the **Public Holidays Act 1993**, resolved at its ordinary meeting held on 25 February 2002 to declare a half day public holiday from 12 noon on Wednesday 23 October 2002 for the Numurkah district in observance of the 115th Annual Numurkah Show.

Further, in accordance with Section 9(a) of the **Public Holidays Act 1993** a half day bank holiday will apply for the Numurkah district from 12 noon Wednesday 23 October 2002.

GAVIN CATOR Chief Executive Officer



PUBLIC NOTICE

Williamstown Festival – Restrictions Relating to Alcoholic Beverages

In accordance with clause 75 (1) of its Local Law No. 2 ("the Local Law"), the Hobsons Bay City Council ("Council") has designated an area in which no person may, at any time between 5pm on Saturday 23 March 2002 through to 10pm on Sunday 24 March 2002, consume any alcoholic beverage or have in his or her possession any alcoholic beverage.

Council now gives notice that the area so designated is as follows:

- Nelson Place footpath and roadway area extending from Pasco Street to Syme Street (excluding any businesses which may already be permitted to serve on the footpath and roadway area outside their restaurant/cafe etc).
- Cole Street and Parker Street roadways and footpaths from Nelson Place intersection to Aitken Street intersections (excluding existing permits as above).
- Commonwealth Reserve (excluding the designated gourmet food and wine area).

In accordance with Section 224A of the Local Government Act 1989, any member of the Victoria Police is authorised to enforce clause 75 of the Local Law in the designated area.

Any queries should be directed to Williamstown Festival Ltd on 9397 1352.

KEN McNAMARA Chief Executive Officer

Planning and Environment Act 1987

CARDINIA PLANNING SCHEME

Notice of Amendment Amendment C34

The Cardinia Shire Council has prepared Amendment C34 to the Cardinia Planning Scheme.

The Amendment affects land contained within the North-east development precinct as identified in the Pakenham Township Strategy.

More specifically the Amendment affects a number of titles situated between Army Road, Deep Creek, Princes Highway and the transmission lines.

The Amendment proposes to rezone approximately 100 hectares of land east of the former north–south bypass, between Mullane Road, Princes Highway and Deep Creek from part Rural Zone and part Public Park and Recreation Zone to Residential 1 Zone to allow the land to be developed for urban residential purposes.

The Amendment proposes to remove the Environmental Significance Overlay and include the majority of the land between Army Road, Mullane Road, Princes Highway and Deep Creek in a Development Plan Overlay.

The Development Contributions Plan Overlay applies to this land and no changes are proposed in this respect.

The Amendment can be inspected at: Cardinia Shire Council, Municipal Office, Henty Way, Pakenham and Department of Infrastructure, Customer Service Centre, Upper Plaza, Nauru House, 80 Collins Street, Melbourne.

Any person who is affected by the Amendment may make a submission in writing about the Amendment. Please note that under

the Freedom of Information Act any submission received is available for viewing by a member of the public.

Submissions must be sent to: Strategic Planner, Cardinia Shire Council, PO Box 7, Pakenham 3810 by 12 April 2002.

Planning and Environment Act 1987

EAST GIPPSLAND PLANNING SCHEME

Notice of Amendment Amendment C11

East Gippsland Shire Council has prepared Amendment C11 to the East Gippsland Planning Scheme

The Amendment applies to Lot 16 Plan of Subdivision 434081C, Leighton Bay Drive, Metung.

The Amendment would rezone the land from Low Density Residential Zone to Residential 1 Zone and remove the Incorporated Plan (IPO1) Overlay from the land.

The Amendment, explanatory report and associated documents, can be inspected, free of charge, during office hours, at: East Gippsland Shire Council, Bairnsdale Head Office, 273 Main Street, Bairnsdale, Vic. 3875; East Gippsland Shire Council, Lakes Entrance Office, Palmers Road, Lakes Entrance; Department of Infrastructure, Customer Service Centre, Upper Plaza, Nauru House, 80 Collins Street, Melbourne, Vic. 3000 and Department of Infrastructure, Eastern Region Office, 120 Kay Street, Traralgon, Vic. 3844.

Any persons affected by the Amendment may make a submission in writing, which must be sent to Nick Kearns, Strategic Planner, East Gippsland Shire Council, PO Box 1618, Bairnsdale, Vic. 3875 by 7 April 2002.

JOSEPH CULLEN Chief Executive

Planning and Environment Act 1987

FRANKSTON PLANNING SCHEME

Notice of Amendment Amendment C15

The Frankston City Council has prepared Amendment C15 to the Frankston Planning Scheme.

This Amendment proposes to: Rezone about 35 hectares of land and sea at the foot of Olivers Hill, Frankston from Public Conservation and Resource Zone to Public Park and Recreation

Zone. Include a range of boating related uses and development in the schedule to the Public Park and Recreation Zone. Include the 'Frankston Safe Boating Facilities' as an Incorporated Document in the planning Scheme.

The Amendment will facilitate and guide the development of a major boating facility that could range in scale from a safe boat harbour with regional boat ramp and limited commercial facilities through to a boat harbour with a substantial number of both wet and dry berths. restaurant and boat maintenance facilities. The Amendment requires the preparation and approval of a number of plans, including an environmental management plan and the modelling of sand movement, water circulation and wave movement. Strategic justification for development of the Frankston Safe Boating Facilities is provided in the Victorian Coastal Strategy 2002 and Council's Community Plan and Municipal Strategic Statement.

The Amendment can be inspected at: Frankston City Council, Town Planning Department, Civic Centre, corner of Davey & Young Streets, Frankston; Seaford Shop, 120 Nepean Highway, Seaford; Langwarrin Shop, Gateway Shopping Village, Cranbourne–Frankston Road, Langwarrin and Department of Infrastructure, Customer Service Centre, Nauru House, 80 Collins Street, Melbourne.

Submissions about the Amendment must be sent to: The Development Manager, Frankston City Council, PO Box 490, Frankston 3199 Attention: John Eichler by 12 April 2002.

NICK CHARALAMBAKIS Development Manager

Planning and Environment Act 1987

GREATER BENDIGO PLANNING SCHEME

Notice of Amendment

Amendment C29

The City of Greater Bendigo has prepared Amendment C29 to the Greater Bendigo Planning Scheme.

The Amendment proposes to:

- Make minor changes to the Municipal Strategic Statement to add to broad strategy regarding neighbourhood character and reference to the Residential Character Study;
- Introduce 15 new Residential Character Policies applying to various areas within the City of Bendigo, Strathfieldsaye and

Heathcote in the Local Planning Policy Framework;

- Alter the Schedule to the Residential 1 Zone to require a permit to construct or extend one dwelling on a lot of between 300 square metres and 500 square metres;
- Introduce the Neighbourhood Character Overlay and two Schedules 1 and 2.
 - Schedule 1 to the Overlay applies to land in parts of Central Bendigo, Golden Square, Flora Hill, Long Gully, Quarry Hill, Strathdale/Kennington, West Bendigo, Eaglehawk and Heathcote. This Schedule to the Overlay requires a permit for all buildings and works and to demolish or remove a building, and it varies ResCode standards at Clauses 54 and 55 of the planning scheme to set a maximum front fence height of 1.2 metres and require garages and car ports to be located behild the line of the dwelling.
 - Schedule 2 to the Overlay applies to land in Golden Square, Strathdale/Kennington and White Hills and requires a permit for all buildings and works and to demolish or remove a building and it varies ResCode standards at Clauses 54 and 55 of the planning scheme to set a maximum front fence height of 0.6 metre and require garages and car ports to be located behild the line of the dwelling; and
- Introduces the Significant Landscape Overlay and a Schedule 1 to the Overlay to land in parts of Heathcote, White Hills, West Bendigo, North Bendigo, Spring Gully, Flora Hill, Kangaroo Flat, Strathdale and Kennington. The Schedule to the Overlay requires a permit to remove, destroy or lop native trees, to construct a fence (other than post and wire style up to 1.5 metres), and for buildings and works where the total impervious site coverage exceeds 40%.
- Amends the Vegetation Protection Overlay, by removing parts of it where the Significant Landscape Overlay is proposed to be located.

The Amendment can be inspected at any of the following locations: City of Greater Bendigo, EDU Building, corner Lyttleton Terrace and Mundy Street, Bendigo; Department of Infrastructure, Northern Region, 57 Lansell Street, Bendigo and Department of Infrastructure, Customer Service Centre, Nauru House, 80 Collins Street, Melbourne.

Any persons affected by the Amendment may make a submission in writing. Submissions must be received by 10 May 2002 and must be addressed to: Chief Executive Officer, City of Greater Bendigo, PO Box 733, Lyttleton Terrace, Bendigo 3552.

Submissions should clearly state the grounds on which you support or oppose the Amendment and indicate whether you wish to be heard in respect of the submission at any subsequent panel hearing.

ANDREW PAUL Chief Executive Officer

Planning and Environment Act 1987

GREATER GEELONG PLANNING SCHEME

Notice of Amendment

Amendment C37

Notice of an Application for Planning Permit Applications 1086/01 & 1168/01

The land affected by the Amendment comprises locations within and surrounding the central city area currently zoned B4 including properties fronting Ryrie, Fenwick Myers, Gheringhap, Lt. Ryrie, Lt. Myers, McKillop, Yarra, Moorabool, Kerley & Keera Streets, Geelong. Please note all affected owners and occupiers will be individually notified.

The land affected by the planning permit applications is 46–48 Ryrie Street (1086/01) and 5–7 Fenwick Street (1168/01), Geelong.

The Amendment proposes to rezone the land from Business 4 to either Business 2 or Mixed Use Zone. It also changes the Local Policy on Retail Frontages.

The applications for a permit are to construct 2 & 3 storey dwellings with commercial premises fronting Ryrie Street.

The Council initiated this Amendment as a result of a review of the operation of the B4 Zones within and surrounding central city area.

The applicant for the permits is Javni Homes.

You may inspect the Amendment and the application; and any documents that support the Amendment and application; and the explanatory report about the Amendment and application at the following locations: City of Greater Geelong, Ground Floor, 131 Myers Street, Geelong 3220 or via the website www.geelongaustralia.com.au/comment; Department of Infrastructure, Office of Planning, VicRoads Office, 180 Fyans Street, South Geelong 3220 and Department of Infrastructure, Level 3 Plaza, Nauru House, 80 Collins Street, Melbourne 3000.

This can be done during office hours and is free of charge.

Any person who may be affected by the Amendment or by the granting of the permit may make a submission to the planning authority.

The closing date for submission is 15 April 2002. A submission must be addressed to Kristen Shaw, City of Greater Geelong, PO Box 104, Geelong 3220.

IAN McCARTNEY Co-Ordinator Strategic Planning

Planning and Environment Act 1987

GREATER SHEPPARTON PLANNING SCHEME

Notice of Amendment

Amendment C20

The City of Greater Shepparton has prepared Amendment C20 to the Greater Shepparton Planning Scheme.

The purpose of the Amendment is to rezone land at 379–391 Archer Street, Shepparton (being Lot 4 on LP 13551), from 'Rural Zone' (RUZ) to 'Residential 1 Zone' (R1Z).

The Amendment is available for public inspection, free of charge, during office hours at City of Greater Shepparton, 90 Welsford Street, Shepparton 3630 and Department of Infrastructure, Regional Office, 50–52 Clarke Street, Benalla 3672 and Department of Infrastructure, Customer Service Centre, Upper Plaza, Nauru House, 80 Collins Street, Melbourne 3000.

Submissions about the Amendment must be sent to Manager Planning, City of Greater Shepparton, Locked Bag 1000, Shepparton 3632, by Monday 8 April 2002.

Dated 25 February 2002

ERIC BRASLIS Manager Planning

Planning and Environment Act 1987

HOBSONS BAY PLANNING SCHEME

Notice of Amendment

Amendment C22

Hobsons Bay City Council has prepared Amendment C22 to the Hobsons Bay Planning Scheme.

The Amendment affects land (former RMIT land) at the corner of Princes Highway off Ramp and Kororoit Creek Road, Altona.

The Amendment proposes to:

- Rezone the former RMIT land (approximately 3.7 hectares) at the corner of Princes Highway off Ramp and Kororoit Creek Road from 'Public Use Zone 2 – Education' to Special Use Zone 4 (SUZ4).
- Apply Population Density Control 60 (PD60) to the above land.
- Rezone the balance of the former RMIT land (eastern part) from 'Public Use Zone 2 – Education (PUZ2)' to 'Public Conservation and Resource Zone (PCRZ)'.
- Incorporate additional planning provisions in Schedule 4 to the Special Use Zone to take into consideration the views of the Department of Natural Resources and Environment for any use and development of lands adjoining PCRZ containing native grassland.
- Incorporate additional planning controls/ guidelines in Schedule 4 to the Special Use Zone for the siting and design of industrial buildings and works and landscape areas on lands adjoining PCRZ containing native grassland.

You may inspect the Amendment, any documents that support the Amendment and the explanatory report about the Amendment at: Department of Infrastructure, Customer Service Centre, Upper Plaza, Nauru House, 80 Collins

Street, Melbourne; Hobsons Bay City Council, 115 Civic Parade, Altona; the Williamstown Library, 104 Ferguson Street, Williamstown; the Altona Library, 123 Queen Street, Altona; the Newport Library, 13 Mason Street, Newport and the Laverton Library, Shop 2, Central Square Shopping Centre, Laverton.

This can be done during office hours and is free of charge.

Any person who may be affected by the Amendment or by the granting of the permit may make a submission to the planning authority.

The closing date for submission is Tuesday 9 April 2002. A submission must be sent to: Mr Ken McNamara, Chief Executive Officer, Hobsons Bay City Council, PO Box 21, Altona, Vic. 3018.

KEN McNAMARA Chief Executive Officer

Planning and Environment Act 1987

HOBSONS BAY PLANNING SCHEME

Notice of Amendment Amendment C27

Hobsons Bay City Council has prepared Amendment C27 to the Hobsons Bay Planning Scheme.

The Amendment affects 1.06 hectares of land on the east side of Hall Street, at No. 144–150 Hall Street, Spotswood.

The Amendment proposes to:

- Rezone the land from Industrial 1 Zone (IN1Z) to Mixed Use Zone (MUZ);
- include the land within an Environmental Audit Overlay; and
- include the land within a Design and Development Overlay.

You may inspect the Amendment, any documents that support the Amendment and the explanatory report about the Amendment at: Department of Infrastructure, Customer Service Centre, Upper Plaza, Nauru House, 80 Collins Street, Melbourne; Hobsons Bay City Council, 115 Civic Parade, Altona; the Williamstown Library, 104 Ferguson Street, Williamstown; the Altona Library, 123 Queen Street, Altona; the Newport Library, 13 Mason Street, Newport and

the Laverton Library, Shop 2, Central Square Shopping Centre, Laverton.

This can be done during office hours and is free of charge.

Any person who may be affected by the Amendment or by the granting of the permit may make a submission to the planning authority.

The closing date for submission is Tuesday 9 April 2002. A submission must be sent to: Mr Ken McNamara, Chief Executive Officer, Hobsons Bay City Council, PO Box 21, Altona, Vic. 3018.

KEN McNAMARA Chief Executive Officer

Planning and Environment Act 1987

HUME PLANNING SCHEME

Notice of Amendment

Amendment C31

The Hume City Council has prepared Amendment C31 to the Hume Planning Scheme

The land affected by the Amendment is a triangular parcel of land known as Part Crown Section 6, Parish of Tullamarine on Certificate of Title Volume 8698, Folio 629 located at the southwest corner of Western Avenue and Wright Street, Westmeadows. The subject land is approximately 2 hectares in area and is located adjacent to the north side of the Tullamarine Freeway.

The Amendment proposes to rezone the land from Rural Zone to Business 3 Zone.

The Amendment was requested by SJB Planning Pty Ltd acting on behalf of Maizdale Pty Ltd.

You may inspect the Amendment; any documents which support the Amendment and, explanatory report about the Amendment at the office of the planning authority:

- Hume City Council, Broadmeadows Office, 1079 Pascoe Vale Road, Broadmeadows;
- Hume City Council, Sunbury Office, 36 Macedon Street, Sunbury and
- at the Department of Infrastructure, Planning Information Centre, Upper Plaza, at Nauru House, 80 Collins Street, Melbourne.

This can be done during office hours and is free of charge.

Any person who may be affected by the Amendment may make a submission to the planning authority.

The closing date for submissions is 9 April 2002. A submission must be in writing and sent to: Manager Planning and Environment, Hume City Council, PO Box 119, Broadmeadows 3047.

Should you have any queries about this matter please contact Aaron Chiles on telephone 9205 2376.

> DARRELL TRELOAR Chief Executive Officer

Planning and Environment Act 1987

MONASH PLANNING SCHEME

Notice of Amendment Amendment C12

The City of Monash has prepared Amendment C12 to the Monash Planning Scheme.

The Amendment affects land at 95A-97 Drummond Street, Oakleigh.

The Amendment proposes to rezone the subject land from Public Use Zone - Other Public Use (PUZ7) and Public Park and Recreation Zone (PPRZ) to Special Use Zone (4).

The Amendment can be inspected free of charge during office hours at the Department of Infrastructure, Planning Information Centre, Upper Plaza, Nauru House, 80 Collins Street, Melbourne and at the offices of the Monash City Council, 293 Springvale Road, Glen Waverley.

Submissions about the amendment must be sent to Jeffrey McAlpine, City of Monash, PO Box 1, Glen Waverley 3150, by 15 April 2002.

> DAVID CONRAN Chief Executive Officer

Planning and Environment Act 1987

SOUTHERN GRAMPIANS PLANNING SCHEME Notice of Amendment

Amendment C3

The Southern Grampians Shire has prepared Amendment C3 to the Southern Grampians Planning Scheme.

The Amendment proposes to amend the Southern Grampians Planning Scheme by rezoning the land at 30 Martin Street from Public Use Zone 3 to Residential 1 Zone.

The Amendment can be inspected at: Southern Grampians Shire, 1 Market Place, Hamilton 3300; Department of Infrastructure, Office of Planning, 180 Fyans Street, Geelong 3220 and Department of Infrastructure, Level 3 Plaza, Nauru House, 80 Collins Street, Melbourne 3000

Submissions about the Amendment must be sent to the Planning Department, Southern Grampians Shire, Locked Bag 685, Hamilton 3300 by Thursday 7th March 2002.

> **GEOFF KEARNS** Manager Regulatory Services

STATE TRUSTEES LIMITED ACN 064 593 148

Section 79

Notice is hereby given that State Trustees Limited, ACN 064 593 148 intends administering the estates of:-

EMILY FLORENCE BRENNAN, late of Flat 1, 3 Rosella Avenue, Boronia, widow, deceased, who died 14 January 2002, leaving a will dated 27 March 1968.

BRUCE FRANCIS XAVIER DOYLE, late of Edwards Lodge, 14 Barton Street, Reservoir, pensioner, deceased intestate, who died 27 January 2002.

Creditors, next-of-kin and others having claims against the abovementioned estates are required pursuant to Section 33 of the Trustee Act 1958 to send particulars of their claims against the abovementioned estates to State Trustees Limited, 168 Exhibition Street, Melbourne, Victoria, on or before 29 April 2002 after which date State Trustees Limited, ACN 064 593 148, may occur convey or distribute the assets.

Creditors, next-of-kin and others having claims against the estate of any of the undermentioned deceased persons are required to send particulars of their claims to State Trustees Limited, ACN 064 593 148, 168 Exhibition Street, Melbourne, Victoria 3000, the personal representative, on or before 9 May 2002 after which date State Trustees Limited may convey or distribute the assets having regard only to the claims of which State Trustees Limited then has notice.

- BASIC, Angelka, late of 10 Mary Crescent, Endeavour Hills, machine operator, who died 5 November 2001.
- BOHMER, Peter, late of 14 Blackmore Street, Sunshine North, retired, who died 31 December 2001.
- BRIDGE, Robert, late of Hobson Bay Nursing Centre, 33 Rymill Court, Altona North, who died 5 January 2002.
- COLYER, Lorraine June, late of Singleton Project Ararat, 68 Churchill Avenue, Ararat, who died 17 November 2001.
- JOHNSTON, Audrey Rose Doreen, but also known as Audrey Rose Doreen, late of Polwarth House, Miller Street, Colac, pensioner, who died 12 December 2001.
- PIERCE, Gladys Violet, late of 1 Anderson Avenue, Bentleigh East, retired, who died 4 January 2002.
- SCHICKERLING, Daryl, late of Stewart Lodge, 85 Stewart Street, Brunswick, who died 5 January 2002.
- THOMPSON, Dorothy Ellen, late of Killara Hostel, Rossiter Road, Koo Wee Rup, retired, who died 11 January 2002.

Dated at Melbourne, 26 February 2002

CATHY VANDERFEEN Manager, Estate Management State Trustees Limited

Creditors, next-of-kin and others having claims against the estate of any of the undermentioned deceased persons are required to send particulars of their claims to State Trustees Limited, ACN 064 593 148, 168 Exhibition Street, Melbourne, Victoria 3000, the personal representative, on or before 15 May 2002 after which date State Trustees Limited may convey or distribute the assets having regard only to the claims of which State Trustees Limited then has notice.

AGINSKI, Aron, late of Unit 2, 26 Prahran Grove, Elsternwick, retired upholsterer, who died on 14 January 2002.

- BASIC, Goran, late of 10 Maryrose Crescent, Endeavour Hills, who died 5 November 2001.
- BEAGLEY, Edward Pearson, late of 2 Sawmill Road, Huntly, retired, who died on 12 December 2001.
- EWINS, Robert Charles, late of Beechworth Hospital, Warner Road, Beechworth, pensioner, who died on 31 December 2001.
- JAMES, John Francis, late of Belvedere Park Nursing Home, 1 Profila Avenue, Sydenham, retired, who died on 12 January 2002.
- McWILLIAM, Edith Joan, late of 4 Eagle Street, Mornington, retired, who died on 29 November 2001.
- MONTGOMERY, Christina Gillan, late of St Georges Private Nursing Home, 13–19 Howard Street, Altona Meadows, retired, who died on 13 January 2002.
- RAGLAND, Elizabeth Ann, late of Unit 1, 17 Kennedy Street, Glenroy, who died on 14 December 2001.
- SEMMENS, Kelman, late of "Wyuna", Springhill Road, Kyneton, retired medical practitioner, who died on 6 October 2001.
- STAHL, Alice Winifred, late of 44 Hammond Street, Altona, who died on 28 December 2001.

Dated at Melbourne, 4 March 2002

CATHY VANDERFEEN Manager, Estate Management State Trustees Limited

STATE TRUSTEES LIMITED ACN 064 593 148

Section 79

- GEORGE HENRY BRISTER, also known as George Henry Tracy and George Henry Tracey, late of Flat 43, 21 Bangs Street, Windsor, retired metal polisher, who died on 29 October 2001.
- ERNEST JAMES FOO, late of 53 Darlington Grove, East Coburg, retired, who died on 16 August 2000.
- ALMA BEATRICE HARLAND, late of K15 Raleigh Street, Windsor, retired textile worker, deceased intestate, who died on 27 January 1993.

BONNIE JOYCE PENNINGTON, late of 2/68 Union Road, Ascot Vale, retired, deceased intestate, who died on 29 January 2002

LORRAINE EVELYN TRAYNOR, late of 1 Lording Street, Ferntree Gully, pensioner, deceased intestate, who died on 18 August 2001

Creditors, next-of-kin and others having claims against the abovementioned estates are required pursuant to Section 33 of the **Trustee Act 1958** to send particulars of their claims against the abovementioned estates to State Trustees Limited, 168 Exhibition Street, Melbourne, Victoria, on or before 15 May 2002 after which date State Trustees Limited, ACN 064 593 148, may convey or distribute the assets of the abovementioned estates having regard only to the claims of which it then has notice.

Children and Young Persons Act 1989 APPOINTMENT OF

HONORARY PROBATION OFFICERS

I. Laurie Harkin, Regional Director of

Gippsland Region of Human Services, under Section 34(4) of the **Children and Young Persons Act 1989** appoint the undermentioned persons as Honorary Probation Officers for the Children's Court in the State of Victoria for the period ending 31 December 2004.

Bob Quigg, 25 Hopetoun Avenue, Morwell, Vic. 3840; Don Myatt, 38 Crinigan Road, Morwell, Vic. 3840; Dianne Burns, 137 Seymour Street, Traralgon, Vic. 3844; Janice Johnson, 2 Maskrey Street, Traralgon, Vic. 3844; Tanya Kangerlaris, 36 Firmin Street, Traralgon, Vic. 3844; Janice Tyson, RMB 2735, Warragul, Vic. 3820; Kevin Tyson, RMB 2735, Warragul, Vic. 3820; Malcolm Urquhart, 107 Burke Street, Warragul, Vic. 3820; Pauline Gilbert, 15 Bagot Street, Warragul, Vic. 3820; Graham Perkins, 32 Langford Street, Moe, Vic. 3825; Jennifer Perkins, 32 Langford Street, Moe, Vic. 3825; Ron Petch, 4 Victory Court, Trafalgar, Vic. 3824; Barry Smith, 18 Gardiner Street, Wonthaggi, Vic. 3995; Christine Johnson, 24 Morey Street, Wonthaggi, Vic. 3995; Sandra Livingstone, 26 Southwell Avenue, North Newborough, Vic. 3825; Paul Scanlon, 4 Lyndon Crescent, Traralgon, Vic. 3844; Laurie Marks, 6 Green Street, Morwell, Vic. 3840; Alice Hughes, 12 Bellarine Crescent, Morwell, Vic. 3840; Huey Pepper, 12 Bellarine Crescent, Morwell, Vic. 3840; Andrew Maclean,

9 Gundaroo Place, Churchill, Vic. 3842. Dated 7 March 2002

> LAURIE HARKIN Regional Director

Country Fire Authority Act 1958 VARIATION OF FIRE DANGER PERIOD

In pursuance of the powers conferred by Section 4 of the Country Fire Authority Act 1958, I, Robert Gordon Seiffert, Chief Executive Officer of the Country Fire Authority, after consultation with the Secretary of Natural Resources and Environment, hereby vary the declaration of the Fire Danger Periods previously published in the Government Gazette by declaring that such Fire Danger Periods shall end in respect of the undermentioned Municipal Districts of Municipalities or parts of Municipalities specified.

To terminate from 01.00 hours on 11 March 2002:

Shire of Yarra Ranges (That portion not included in the Metropolitan Fire District), City of Knox, City of Manningham (That portion not included in the Metropolitan Fire District), City of Maroondah (That portion not included in the Metropolitan Fire District), City of Banyule (That portion not included in the Metropolitan Fire District), Shire of Nillumbik (That portion not included in the Metropolitan Fire District), Wellington Shire Council, Latrobe City Council.

To terminate from 01.00 hours on 12 March 2002:

Rural City of Swan Hill, Shire of Buloke, Shire of Yarriambiack: that part north of the wire netting fence.

R. SEIFFERT Chief Executive Officer

Health Services Act 1988

DECLARATION OF APPROVED QUALITY ASSURANCE BODY

I declare the Quality Assurance Committee, established by Mansfield District Hospital, is an approved quality assurance body under Section 139 for the purposes of part 7 of the **Health Services Act 1988**.

Dated 7 March 2002

JOHN THWAITES Minister for Health

Public Lotteries Act 2000

NOTICE OF MAKING OF RULES UNDER SECTION 9

Tattersall's Sweeps Pty Ltd ACN 081 925 662 of 615 St Kilda Road, Melbourne hereby gives notice of the making of the following Rules to be effective from 10 April 2002 in respect of the public lotteries known as Tattslotto, Super 66, OzLotto, Wednesday Tattslotto, Powerball, Tatts 2, Tatts Keno and The Pools:

- Definition of "Claim Period";
- Rule 14.3;
- Rule 14.16.

DUNCAN FISCHER Chief Executive Officer

Occupational Health & Safety Act 1985

CODE OF PRACTICE FOR TEMPORARY ELECTRICAL INSTALLATIONS ON BUILDING & CONSTRUCTION SITES (COP #6)

Notice of Revocation of Approval

On 26 February 2002, Robert Graham Cameron, the Minister for WorkCover, acting under section 55(3) of the **Occupational Health & Safety Act 1985**, revoked the approval of the Code of Practice for Temporary Electrical Installations on Building & Construction Sites (COP #6).

The Code of Practice ceases to be of effect at the end of the day on which this Notice is published in the Government Gazette.

The publication of this Notice has been authorised by Robert Graham Cameron, Minister for WorkCover.

Stamps Act 1958

NOTICE UNDER SECTION 40A

Pursuant to Section 40A of the **Stamps Act 1958** I hereby declare and make effective from 28 February 2002 that:

AP-437 Harts Corporate Services Limited, ABN 62 082 204 055, trading as Active Formation Secretariat

to no longer be an "authorised person" in relation to the stamping of transfers of land,

mortgages, bonds, debentures or covenants, marketable securities, leases, agreements to lease, assignments or transfers of lease and instruments of settlement.

DAVID POLLARD Commissioner of State Revenue

Subordinate Legislation Act 1994

NOTICE OF PREPARATION OF REGULATORY IMPACT STATEMENT

Water (Groundwater) Regulations 2002

Notice is given that, in accordance with section 11 of the **Subordinate Legislation Act 1994**, a Regulatory Impact Statement (RIS) has been prepared in relation to the Water (Groundwater) Regulations 2002.

The proposed Water (Groundwater) Regulations 2002 have been prepared to replace the Water (Application Fees) Regulations 1991.

The reason for and the objectives of the proposed Regulations are to:—

- a) prescribe fees relating to applications to issue and renew driller's licences under sections 311 and 315 of the Water Act 1989; and;
- b) require certain persons who take water from a bore for domestic and stock use to give the Minister notice of the amount taken under section 8 of the Water Act 1989.

The proposed Regulations re-make the Water (Application Fees) Regulations 1991 in essentially the same form, with minor amendments to facilitate a simplified fee structure.

The RIS assesses the costs and benefits of the proposed Regulations. It concludes that the benefits outweigh the costs, which are designed only to protect the States scarce and valuable water resources.

The RIS discusses possible alternatives to the proposed Regulations. The option of not setting fees is not considered feasible as it is contrary to the Acts intentions and is inconsistent with policies on recovering regulatory costs.

Copies of the RIS and the proposed Regulations may be obtained from the Department of Natural Resources and Environment by phoning the Customer Service Centre on 136 186, by visiting the Information Centre (Ground Floor, 8 Nicholson Street, East Melbourne between 8.30 am and 5.30 pm), or via the internet at http://www.nre.vic.gov.au/ris.

Public comments are invited on the RIS and accompanying Regulations. All comments must be in writing and be sent to Mr Randal Nott, Catchment and Water Division, Department of Natural Resources and Environment, PO Box 500, East Melbourne, Victoria, 3002 by no later than 5 pm on Friday, 5 April 2002. Submissions may also be emailed to Randal.Nott@nre.vic.gov.au.

SHERRYL GARBUTT Minister for Environment and Conservation

Transport Act 1983

VICTORIAN TAXI DIRECTORATE

Department of Infrastructure

Commercial Passenger Vehicle Applications

Notice is hereby given that the following applications will be considered by the Victorian Taxi Directorate, a division of the Department of Infrastructure after 10 April 2002.

Notice of any objection to the granting of an application should be forwarded to reach the Manager, Licensing & Certification, Victorian Taxi Directorate, Level 6, 14–20 Blackwood Street, North Melbourne (P.O. Box 666, North Melbourne 3051) not later than 4 April 2002.

Copies of objections are forwarded to the applicants.

It will not be necessary for interested parties to appear on the date specified, unless advised in writing by the Department.

S. W. Brown, Carrum Downs. Application to license four commercial passenger vehicles to be purchased in respect of the following:—

Make	Year of	Seating
	Manufacture	Capacity
Mercedes Wagon	2000	10
Mercedes Wagon	2001	11
Mercedes Wagon	2000	11
Mercedes Wagon	1999	11

To operate an airport shuttle service from 300 Wedge Road, Carrum Downs as follows:—

Commencing from the corner of Berwick– Cranbourne and Clyde–Five Ways Roads via Berwick–Cranbourne Road, Clyde Road, Lyall Road, Harkaway Road, King Road, Robinson Road, Heatherton Road, Belgrave—Hallam Road, Wellington Road, Lysterfield Road, Glenfern Road, Burwood Highway, Ferntree Gully Road, Stud Road, High Street Road, High Street, Burke Road, Princes Highway, Grange Road and North Road to Koornang Road, then 2km south of and parallel to Princes Highway to approximately the intersection of Greens Road and Frankston—Dandenong Road, then via Frankston—Dandenong Road, Thompsons Road, Dandenong—Hastings Road, Hall Road, Sladen Street and Berwick—Cranbourne Road to Clyde—Five Ways Road; and

Between the franchise region and Tullamarine Airport via Princes Highway/Dandenong Road or Burke Road, excluding the Melbourne CBD; and

Between the corner of Wedge Road and Taylors Road (Carrum Downs) and the franchise region via Taylors and Hall Roads; and

Between the franchise region at Dandenong and Oakleigh via Cheltenham Road, Centre Dandenong Road and Warrigal Road.

Note:-

- (i) Shared bus route with Eastside Bus Services at the following stops:—
 - Stud Park Shopping Centre;
 - Endeavour Hills Shopping Centre;
 - Glen Waverley Railway Station;
 - The Glen Shopping Centre;
 - Novatel Glen Waverley Hotel;
 - Mt Waverley Railway Station;
- (ii) This applicant currently operating under a temporary licence;
- (iii) This service is under contract to the Department of Infrastructure.
- S. A. Richardson, Colac. Application to license one commercial passenger vehicle to be purchased in respect of a 1989–1997 Ford stretched limousine with seating capacity for 7 passengers to operate a service from 16 Ross Street, Colac for the carriage of passengers for wedding parties, debutante balls, birthdays, hens and bucks nights, cabaret venues and anniversaries.

Dated 7 March 2002

ROBERT STONEHAM Manager – Operations Victorian Taxi Directorate

Water Act 1989

GOULBURN BROKEN CATCHMENT MANAGEMENT AUTHORITY

Pursuant to Sections 203 and 207 of the **Water Act 1989**, notice is hereby given that the Goulburn Broken Catchment Management Authority has declared flood levels for Euroa as shown on Plan No. 540215 without alteration following public exhibition.

A further opportunity is now available for any person who is aggrieved by the declaration to write to Sherryl Garbutt MP, the Hon the Minister for Environment and Conservation, seeking a review within one month from the date of publication of this notice.

W. J. O'KANE Chief Executive Officer

Subordinate Legislation Act 1994

NOTICE OF PREPARATION OF REGULATORY IMPACT STATEMENT

Trade Measurement (Amendment) Regulations 2002

Notice is given in accordance with section 11 of the **Subordinate Legislation Act 1994** that, a Regulatory Impact Statement (RIS) has been prepared for the proposed Trade Measurement (Amendment) Regulations 2002.

The Victorian Government in 1995 enacted the **Trade Measurement Act 1995** that adopted the model Uniform Trade Measurement Legislation (UTML) and the **Trade Measurement (Administration) Act 1995** that provides specific provisions for the administration of UTML in Victoria.

The objectives of the proposed regulations to be made under the **Trade Measurement Act** 1995 and **Trade Measurement** (Administration) Act 1995, are to:

- adopt nationally agreed amendments to the UTML relating to the verification and certification of measuring instruments, the measurement of precious stones and the measurement of pre-packed articles; and
- clarify existing requirements, correct discrepancies with the UTML, correct typographical errors, increase the range of Prescribed Offences and adjust the penalties applicable to some existing Prescribed Offences.

These regulations will ensure that:

- the Regulations are consistent with the Acts and the Regulations of the other States and Territories:
- businesses have greater flexibility in their operations in respect to measuring instruments and pre-packed articles;
- enforcement provisions are strengthened;
- existing requirements are clarified.

The RIS examines the costs and benefits of the proposed regulations and possible alternatives. It concludes that the proposed regulations are the most efficient method of achieving the objectives.

Copies of the RIS and the proposed Regulations may be obtained by:

- contacting Trade Measurement Victoria on (03) 9651 7818;
- collection from Trade Measurement Victoria, Level 2, 136 Exhibition Street, Melbourne between 8.30 am and 5.00 pm weekdays; and
- visiting the Internet at http:// www.tmv.vic.gov.au

Public comments are invited on the RIS and the accompanying Regulations. All comments must be in writing and received at the following address by no later than 5.00 pm on Monday 8 April 2002.

Mr Philip Hatton, Director – Trade Measurement Victoria, Department of State and Regional Development, Level 2, 136 Exhibition Street, Melbourne, Vic. 3000 (PO Box 4509RR, Melbourne, Vic. 3001.

All submissions will be treated as public documents.

Dated 22 February 2002

MARSHA THOMSON MP Minister for Small Business

Find information about Business Channel, your window to government business services, on the Internet at www.business.channel.vic.gov.au

COMMONWEALTH OF AUSTRALIA Petroleum (Submerged Lands) Act 1967

Notice of Grant of Pipeline Licence

A pipeline licence numbered 32 has been granted to Esso Australia Resources Pty Ltd (ABN 62 091 829 819) 12 Riverside Quay, Southbank, Melbourne, Vic. 3006 and BHP

Billiton Petroleum (Bass Strait) Pty Ltd (ABN 29 004 228 004) 600 Bourke Street, Melbourne, Vic. 3000, with the following route –

The route of the pipeline shall follow a straight line from a point adjacent to the Esso Bream 'A' Platform at approximately latitude 30° 30' 05" S, longitude 147° 46' 16" E to the point of intersection with the 3 nautical mile limit at approximately latitude 38° 13' 41" S, longitude 147° 28' 15" E.

Dated 13 November 2001

ROBERT KING
Manager Minerals and
Petroleum Regulation
Delegate of the Designated Authority
Pursuant to an Instrument of Delegation
dated 15 June 2001

COMMONWEALTH OF AUSTRALIA

Petroleum (Submerged Lands) Act 1967

Notice of Grant of Pipeline Licence

A pipeline licence numbered 31 has been granted to Basin Oil Pty Ltd (ABN 36000 628 017) Level 29, 44 St Georges Terrace, Perth, WA 6000, OMV Timor Sea Pty Ltd (ABN 70 064 126 138) Level 29, 44 St Georges Terrace, Perth, WA 6000, and Diamond Gas Resources Pty Ltd (ABN 58 007 440 664) Level 9, Chancery House, 37 St Georges Terrace, Perth, WA 6000, with the following route –

The pipeline shall commence from the Patricia 2 well (Latitude –38° 01' 51" S, Longitude 148° 26' 42" E) proceeding to the Baleen 3 well (Latitude –38° 00' 31" S, Longitude 148° 26' 16" E) to the point of intersection with the 3 nautical mile limit (Latitude –37° 51' 15" S, Longitude 148° 26' 09" E).

Dated 14 February 2002

ROBERT KING Manager Minerals and Petroleum Regulation Delegate of the Designated Authority

Pursuant to an Instrument of Delegation dated 15 June 2001

COMMONWEALTH OF AUSTRALIA Petroleum (Submerged Lands) Act 1967

Notice of Grant of Pipeline Licence

A pipeline licence numbered 30 has been granted to Dei Tasmania Holdings Pty Ltd (ABN 83 052 019) Level 33, Waterford Place, 1 Eagle Street, Brisbane, Qld 4000, with the following route –

The pipeline is to follow a straight line between the point of intersection with the 3 nautical mile limit at approximate latitude 38° 24' 50", longitude 147° 14' 15" and a point at approximate latitude 38° 30' 00", longitude 147° 18' 00". The pipeline route shall then follow a straight line between that point and the boundary of the Adjacent Area at approximate latitude 39° 12' 00", longitude 147° 06' 25".

Dated 19 November 2001

ROBERT KING
Manager Minerals and
Petroleum Regulation
Delegate of the Designated Authority
Pursuant to an Instrument of Delegation
dated 15 June 2001

STATE OF VICTORIA

Petroleum (Submerged Lands) Act 1982

Notice of Grant of Pipeline Licence

A pipeline licence numbered 30(V) has been granted to Dei Tasmania Holdings Pty Ltd (ACN 83 052 019) Level 33, Waterford Place, 1 Eagle Street, Brisbane, Qld 4000, with the following route –

The route of the pipeline is to follow a straight line from the high water mark on Ninety Mile Beach immediately east of Seaspray at approximate latitude 38° 22' 10", longitude 147° 14' 15" and to the point of intersection with the 3 nautical mile limit at approximate latitude 38° 24' 50", longitude 147° 14' 15".

Dated 8 November 2001

SCOTT ASHBY
Executive Director
Minerals and Petroleum
Delegate of the Minister for Energy
and Resources
Pursuant to an Instrument of Delegation
dated 28 September 2000

STATE OF VICTORIA

Petroleum (Submerged Lands) Act 1982

Notice of Grant of Pipeline Licence

A pipeline licence numbered 31(V) has been granted to Basin Oil Pty Ltd (ABN 36000 628 017) Level 29, 44 St Georges Terrace, Perth, WA 6000, OMV Timor Sea Pty Ltd (ABN 70 064 126 138), Level 29, 44 St Georges Terrace, Perth, WA 6000 and Diamond Gas Resources Pty Ltd (ABN 58 007 440 664) Level 9, Chancery House, 37 St Georges Terrace, Perth, WA 6000, with the following route –

The pipeline shall commence from the Victorian 3 nautical mile limit Latitude –37° 51' 15" S, Longitude 148° 26' 09" E) to the mean lower watermark (Latitude –37° 48' 15" S, Longitude 148° 26' 7" E) near Newmerella, Victoria.

Dated 14 February 2002

RICHARD ALDOUS
Executive Director
Energy and Minerals
Delegate of the Minister for Energy
and Resources
Pursuant to an Instrument of Delegation
dated 13 December 2001

STATE OF VICTORIA

Petroleum (Submerged Lands) Act 1982

Notice of Grant of Pipeline Licence

A pipeline licence numbered 32(V) has been granted to Esso Australia Resources Pty Ltd (ABN 62 091 829 819) 12 Riverside Quay, Southbank, Vic. 3006, BHP Billiton Petroleum (Bass Strait) Pty Ltd (ABN 29 004 228 004) 600 Bourke Street, Melbourne, Vic. 3000, with the following route –

The route of the pipeline shall follow a straight line from a point of intersection with the 3 nautical mile limit at approximate latitude 38° 213' 41" S, longitude 147° 28' 15" E to the high water mark along Ninety Mile Beach immediately east of Paradise Beach approximate latitude 38° 11' 06" S, longitude 147° 26' 10" E.

Dated 13 November 2001

SCOTT ASHBY
Executive Director
Minerals and Petroleum
Delegate of the Minister for Energy
and Resources
Pursuant to an Instrument of Delegation
dated 28 September 2000

STATE OF VICTORIA

Pipelines Act 1967

Variation of Pipeline L icence 132

I, Candy Broad, the Minister for Energy and Resources for the State of Victoria, hereby give notice in accordance with the provisions of Section 28A(1) of the **Pipelines Act 1967** (Vic.), the conditions of the Licence to Operate a Pipeline 132, granted to GasNet Australia (Operations) Pty Ltd of 180 Greens Road, Dandenong, Victoria 3175 are varied by the DELETING existing (1) Pipeline Specification of the Schedule of Conditions and SUBSTITUTING it with (1) Pipeline Specification the Schedule of Conditions listed below.

SCHEDULE

1. Pipeline Specification

Except as otherwise required by this Schedule, the pipeline shall be operated and maintained in accordance with Australian Standard AS 2885 – Parts 1 & 3 – 1997 and AS 2885 – Part 2 – 1995 and subsequent versions of these Standards, and the risks be managed to ALARP.

The pipeline shall have the following features:

- (a) Maximum Allowable Operating Pressure 7390 kPa;
- (b) Contents:- Gaseous Hydrocarbons;
- (c) Length:- 16.20 km;
- (d) Steel grade: API 5L Grade B;
- (e) Nominal diameter: 200 mm;
- (f) Wall thickness: 6.35 mm;
- (g) Depth of burial: 1.2 metres minimum;
- (h) External coating: Extruded Polyethylene with heat shrink sleeves;
- (i) A pressure control system;
- (i) A cathodic protection system;
- (k) Pigging facilities (if applicable).

Any variation to the above Pipeline Specification shall be approved by the Manager, Minerals and Petroleum Regulation, Department of Natural Resources and Environment (The Manager).

Dated 24 February 2002

CANDY BROAD Minister for Energy and Resources

Public Records Act 1973

DECLARATION OF RECORDS NOT AVAILABLE FOR PUBLIC INSPECTION

Whereas section 10 of the Public Records Act 1973 provides, inter alia, that:

the Minister by notice published in the Government Gazette may declare that any specified records or records of a specified class transferred or to be transferred from a public office to the Public Record Office shall not be available for public inspection for a period specified in the declaration, being a period of not more than 30 years, after the date of their transfer to the Public Record Office.

I, Mary Delahunty, Minister for the Arts, do now by this notice declare that the records listed on the schedule below shall not be available for public inspection for a period of 10 years from the date of their transfer to the Public Record Office.

Dated 20 February 2002

MARY DELAHUNTY MP Minister for the Arts

SCHEDULE

VPRS No.	VPRS Title
12495/P1	General Correspondence Files: Alpha-Numeric System 1986–1996

Planning and Environment Act 1987

CARDINIA PLANNING SCHEME

Notice of Approval of Amendment

Amendment C19

The Minister for Planning has approved Amendment C19 to the Cardinia Planning Scheme.

The Amendment comes into operation on the date this notice is published in the Government Gazette.

The Amendment updates the reference to the Gembrook Strategy in the local policy on the Gembrook Township (Clause 22.06) to take into account the amendment to the Strategy in December 2000 that addressed an inconsistency in the Strategy in relation to building setbacks in Main Street.

A copy of the Amendment can be inspected, free of charge, during office hours, at the Department of Infrastructure, Planning Information Centre, Upper Plaza, Nauru House, 80 Collins Street, Melbourne and at the offices of the Cardinia Shire Council, Municipal Offices, Henty Way, Pakenham.

PAUL JEROME Executive Director Planning, Heritage and Building Division Department of Infrastructure

Planning and Environment Act 1987

DELATITE PLANNING SCHEME Notice of Approval of Amendment Amendment C17

The Minister for Planning has approved Amendment C17 to the Delatite Planning Scheme.

The Amendment comes into operation on the date this notice is published in the Government Gazette.

The Amendment makes the following changes to the Delatite Planning Scheme:

 Substitute a new schedule 2 in the Environmental Significance Overlay, Lake Eildon Catchment.

A copy of the Amendment can be inspected, free of charge, during office hours, at the Department of Infrastructure, Customer Service Centre, Upper Plaza, Nauru House, 80 Collins Street, Melbourne and at the offices of the Delatite Shire, Fawkner Drive, Benalla 3672.

PAUL JEROME
Executive Director
Planning, Heritage and
Building Division
Department of Infrastructure
For the Minister for Planning

Planning and Environment Act 1987

LODDON PLANNING SCHEME Notice of Approval of Amendment Amendment C7

The Minister for Planning has approved Amendment C7 to the Loddon Planning Scheme.

The Amendment comes into operation on the date this notice is published in the Government Gazette

The Amendment inserts the Public Acquisition Overlay and Schedule into the Loddon Planning Scheme and applies the Public Acquisition Overlay to land known as Crown Allotments 3, 4, 5 and 6, Section D, Parish of Tarnagulla.

A copy of the Amendment can be inspected, free of charge, during office hours, at the Department of Infrastructure, Planning Information Centre, Upper Plaza, Nauru House, 80 Collins Street, Melbourne and Northern Regional Office, 57 Lansell Street, Bendigo and at the offices of the Loddon Shire Council, 41 High Street, Wedderburn.

PAUL JEROME Executive Director Planning, Heritage and Building Division Department of Infrastructure

Planning and Environment Act 1987 MANNINGHAM PLANNING SCHEME

Notice of Approval of Amendment

Amendment C4

The Minister for Planning has approved Amendment C4 to the Manningham Planning Scheme.

The Amendment comes into operation on the date this notice is published in the Government Gazette.

The Amendment rezones land on the south side of Doncaster Road, Doncaster between Hender Street and the Eastern Freeway for use and development of the land as a Transport Terminal (Park and Ride Facility). The Amendment rezones Lots 1 and 2 and Reserve No. 1PS343492L from a Road Zone and a Residential 1 Zone to a Road Zone and a Mixed Use Zone, so that a Road Zone applies to Lot 2 and Reserve No. 1 on PS343492L and a Mixed Use Zone applies to Lot 1 on PS343492L. In addition, the Amendment incorporates into the Schedule to the Mixed Use Zone, 0 square metres for Shop and 0 square metres for Office and Trade supplies for the land comprising Lot 1 on PS343492L.

The Minister has granted the following permit under Division 5, Part 4 of the Act:

Permit No.: 12071.

Description of land: Lot 1, Lot 2 and Reserve No. 1 on PS343492L being land at 404–412 Doncaster Road, Doncaster.

A copy of the Amendment and permit can be inspected, free of charge, during office hours, at the Department of Infrastructure, Planning Information Centre, Upper Plaza, Nauru House, 80 Collins Street, Melbourne and at the offices of the Manningham City Council, Civic Centre, 699 Doncaster Road, Doncaster.

PAUL JEROME Executive Director Planning, Heritage and Building Division Department of Infrastructure

Planning and Environment Act 1987 MARIBYRNONG PLANNING SCHEME

Notice of Approval of Amendment Amendment C26

The Minister for Planning has approved Amendment C26 to the Maribyrnong Planning Scheme.

The Amendment comes into operation on the date this notice is published in the Government Gazette.

The Amendment changes Clause 61 to state that the Maribyrnong Planning Scheme applies to that part of the Municipal district of Maribyrnong not in the Port of Melbourne Planning Scheme.

A copy of the Amendment can be inspected, free of charge, during office hours, at the Department of Infrastructure, Planning Information Centre, Upper Plaza, Nauru House, 80 Collins Street, Melbourne and at the offices of the Maribyrnong City Council, Napier Street, Footscray 3011.

PAUL JEROME
Executive Director
Planning, Heritage and
Building Division
Department of Infrastructure

Planning and Environment Act 1987

MITCHELL PLANNING SCHEME

Notice of Approval of Amendment Amendment C21

The Minister for Planning has approved Amendment C21 to the Mitchell Planning Scheme.

The Amendment comes into operation on the date this notice is published in the Government Gazette.

The Amendment introduces a Public Acquisition Overlay along the eastern bank of the Goulburn River to enable the completion of the Seymour Multi-Purpose Trail along the bank of the river and make administrative changes to Clauses 21 and 22.

A copy of the Amendment can be inspected, free of charge, during office hours, at the Department of Infrastructure, Planning Information Centre, Upper Plaza, Nauru House, 80 Collins Street, Melbourne; the Department of Infrastructure, Northern Region, 57 Lansell Street, Bendigo and at the offices of the Mitchell Shire Council, 113 High Street, Broadford.

PAUL JEROME
Executive Director
Planning, Heritage and
Building Division
Department of Infrastructure

Planning and Environment Act 1987

MONASH PLANNING SCHEME Notice of Approval of Amendment Amendment C30

The Minister for Planning has approved Amendment C30 to the Monash Planning Scheme.

The Amendment comes into operation on the date this notice is published in the Government Gazette.

The Amendment introduces the Minister for Planning as the responsible authority for administering and enforcing the Scheme for land known as Waverley Park, Mulgrave and described in Certificates of Title Volume 10172, Folio 938; Volume 7523, Folio 049; Volume 8062, Folio 152; Volume 2885, Folio 885; Volume 10040, Folio 536; Volume 8100, Folio 113; Volume 8955, Folio 878 and Volume 10040, Folio 537.

The Monash City Council remains as the responsible authority for administering and enforcing the Scheme in the remainder of the area covered by the Scheme.

A copy of the Amendment can be inspected, free of charge, during office hours, at the Department of Infrastructure, Planning Information Centre, Upper Plaza, Nauru House, 80 Collins Street, Melbourne; South East Metropolitan Office, Level 2, 12 Lakeside Drive, East Burwood and at the offices of the Monash City Council, 293 Springvale Road, Glen Waverley.

PAUL JEROME Executive Director Planning, Heritage and Building Division Department of Infrastructure

Planning and Environment Act 1987

MORELAND PLANNING SCHEME

Notice of Approval of Amendment Amendment C5

The Minister for Planning has approved Amendment C5 to the Moreland Planning Scheme.

The Amendment comes into operation on the date this notice is published in the Government Gazette.

The Amendment rezones land at 59–63 Gowanbrae Drive, Gowanbrae and described in Certificate of Title Volume 10387, Folio 858 from Residential 1 Zone to Business 1 Zone and

substitutes a new schedule to the Business 1 Zone to limit the amount of floor area able to be used for the purposes of a shop.

The Minister has granted the following permit under Division 5, Part 4 of the Act:

Permit No.: MPS 2000/0660.

Description of land: 59–63 Gowanbrae Drive, Gowanbrae and described in Certificate of Title Volume 10387, Folio 858.

A copy of the Amendment can be inspected, free of charge, during office hours, at the Department of Infrastructure, Planning Information Centre, Upper Plaza, Nauru House, 80 Collins Street, Melbourne and at the offices of the Moreland City Council, 90 Bell Street, Coburg.

PAUL JEROME Executive Director Planning, Heritage and Building Division Department of Infrastructure

Planning and Environment Act 1987

YARRA PLANNING SCHEME

Notice of Approval of Amendment Amendment C33

The Minister for Planning has approved Amendment C33 to the Yarra Planning Scheme.

The Amendment comes into operation on the date this notice is published in the Government Gazette.

The Amendment rezones land at part number 13, and numbers 21–105 (inclusive odd numbers only) Victoria Street, Fitzroy from the Business 3 Zone to the Mixed Use Zone, and includes land at part number 13 and numbers 21–73 (inclusive odd numbers only) Victoria Street, Fitzroy in the Environmental Audit Overlay.

A copy of the Amendment can be inspected, free of charge, during office hours, at the Department of Infrastructure, Planning Information Centre, Upper Plaza, Nauru House, 80 Collins Street, Melbourne and at the offices of the Yarra City Council, Richmond Town Hall, 333 Bridge Road, Richmond.

PAUL JEROME Executive Director Planning, Heritage and Building Division Department of Infrastructure

ORDERS IN COUNCIL

Cemeteries Act 1958

SCALE OF FEES

Order in Council

Under Section 17(1) of the **Cemeteries Act 1958**, and on the recommendation of the Minister for Health, the Governor-in-Council consents to the making of the Scales of Fees in respect of the following Public Cemetery Trusts:

Bridgewater

Cann River

Cohuna

Jeparit

Kyabram

Mildura

Preston

Strathbogie

Truganina

Werribee

Cemeteries Act 1958

SCALE OF FEES

By resolution of the Trust, the following fees apply in the Bridgewater Cemetery from the date of approval by the Governor in Council. All other fees are rescinded to the extent to which they conflict with this scale.

PUBLIC GRAVES	\$
Interment in grave without exclusive right (stillborn child)	50.00
Interment in grave without exclusive right (others)	70.00
Number or peg label	35.00
PRIVATE GRAVES	
Land 2.44m x 1.22m	110.00
Own selection of land (extra)	25.00
SINKING CHARGES FOR PRIVATE GRAVES	
Sinking grave 1.83m deep (6 feet)	Contract price + 10%
Each additional 0.3m (1 foot)	Contract price + 10%
Sinking oversize grave	Contract price + 10%
Cancellation of order to sink grave if commenced	Contract price + 10%
RE-OPENING CHARGES	
Re-open grave (no cover)	280.00
Re-open grave (with cover)	300.00
EXTRA CHARGES	
Interment outside prescribed hours, on Saturdays.	
Sundays or Public Holidays	90.00
Interment in private grave without due notice	100.00
MISCELLANEOUS CHARGES	
Interment fee	75.00

386	G 10	7 March 2002	Victoria Government Gazette
Certifi	cate of R	tight of Burial	25.00
Numbe	er plate o	or brick	35.00
Permis	sion to e	erect headstone or monument, flat rate	65.00
to erec Exhum	t any sto ning the 1	construct a brick grave or ne kerb, brick tile work or concrete remains of a body (when authorized) hes in private grave	65.00 950.00 65.00
	rial wall	1 6	140.00
		arranged through Trust	Contract price + 10% ALLAN BUNNETT, trustee MARK COGHLAN, trustee BRYAN RYAN, trustee

Cemeteries Act 1958

SCALE OF FEES

By resolution of the Trust, the following fees will apply in the Cann River Public Cemetery from the date of approval by the Governor in Council. All other fees are rescinded to the extent to which they conflict with this scale.

MONUMENTAL SECTION	Fee (not inc. GST)
	\$
Land, 2.44m x 1.22m	200.00
Sinking grave 1.83 m deep –	Contractor's price + 10% Administration fee
Administrative fee per interment	65.00
Re-opening grave (no cover)	194.00
Re-opening grave (with cover) (Family makes arrangements with Monumental Mase	N/A on)
Permission to erect a Headstone or Monument – 10%	6 of cost with a minimum of 54.00
Exhumation charge (when authorised)	860.00
Interment of Ashes (in existing grave)	30.00
Search fee per request	16.00
LAWN SECTION	
Lawn Grave 2.44m x 1.22m	300.00
First interment –	Contractor's price + 10% Admin. Fee
Second interment	Contractor's price + 10% Admin. Fee
Administration fee	65.00
Re-opening	110.00
Interment of Ashes (in existing grave)	30.00
Bronze Plaque –	Contract price + 10% Admin. Fee
Flower Container	N/A
Headstone –	Contract price + 10% Admin. Fee
	LESLEY BARKER, trustee
	GARY JAMES McKINNON, trustee
	ALLEN GEORGE BENNETT, trustee

Cemeteries Act 1958

SCALE OF FEES

By resolution of the Trust, the following fees will apply in the Cohuna Public Cemetery from the date of approval by the Governor in Council. All other fees are rescinded to the extent to which they conflict with this scale.

MONUMENTAL SECTION	\$
Land	738.00 plus digging contract fee
Re-open grave	450.00 plus digging contract fee
Re-open grave with cover	475.00 plus digging contract fee
Reservation fee	42.00
Niche wall	240.00
Plaque	Contract price
Reservation fee	18.00
LAWN SECTION	
Land	738.00 plus digging contract fee
Re-open grave	450.00 plus digging contract fee
Single grave for ashes	738.00 plus each interment of ashes at contract price

Interment in monumental or lawn area Saturday, Sunday or Public Holidays

120.00 extra

Saturday, Sunday or Public Holidays Permission to construct brickwork,

5% of total cost with a minimum \$20.00

stone or concrete on grave
Exhumation charge when authorissed

1,032.00 digging included in price

Plaques may be ordered through the Cemetery Trust

MARTIN DESMOND RYAN, trustee WILLIAM RONALD CALDER, trustee GEOFFREY GRAHAM BRUNS, trustee

Cemeteries Act 1958

SCALE OF FEES

By resolution of the Trust, the following fees will apply in the Jeparit Public Cemetery from the date of approval by the Governor in Council. All other fees are rescinded to the extent to which they conflict with this scale.

	AMOUNT	GST	TOTAL
	\$	\$	\$
Sinking of a grave to 1.8m	370.00	35.00	405.00
Sinking of a grave to 2.1m	400.00	38.00	438.00
Re-opening of a grave without a cover	300.00	28.00	328.00
Re-opening of a grave with a cover	320.00	30.00	350.00
Sinking of a child's grave	200.00	19.00	219.00
Permit to erect a headstone	20.00	2.00	22.00
	RONALI	D E. SMIT	TH, trustee
	RONAL	D J. GEI	ΓZ, trustee
	STANLEY F	R, WERNI	ER, trustee

GARY MAJOR, trustee

Cemeteries Act 1958

SCALE OF FEES

By resolution of the Trust, the following fees will apply in the Kyabram Public Cemetery from the date of approval by the Governor in Council. All other fees are rescinded to the extent to which they conflict with this scale.

they conflict with this searc.	
LAWN SECTIONS	\$
Land	515.00
Sinking and interment	350.00
Infant lawn (land & interment)	240.00
MONUMENTAL GRAVES	
Land 1.22m x 2.44m	255.00
Sinking and interment	290.00
CRYPTS	
Pre-cast concrete crypts	2,375.00
Interment and sealing	350.00
MAUSOLEUMS	
Interment and sealing	380.00
BRICK LINED GRAVES	
Brick lined graves	2,780.00
Interment and sealing	350.00
LAWN ASH AND TREE SECTIONS	
Site	170.00
Interment	115.00
NICHE WALL	
Site	115.00
Interment	60.00
MISCELLANEOUS CHARGES	
Re-open lawn or monumental (no cover)	315.00
Re-open monumental grave with ledger or concrete with chip	400.00
Ashes in a private grave	115.00
Weekend burial surcharge	150.00
Exhumation fee (when authorised)	900.00
Pre-purchase of any site. Gazetted fee plus administration fee	110.00
Permisstion to erect a monument	10% of total cost
	\$25.00 minimum
	CLIVE TOMS, trustee
	BRIAN JOHN SULLIVAN, trustee

500.00

Cemeteries Act 1958

SCALE OF FEES

By resolution of the Trust, the following fees will apply in the Mildura Cemetery Trust Public Cemetery from the date of approval by the Governor in Council. All other fees are rescinded to the extent to which they conflict with this scale.

MURRAY PINES CEMETERY

MAUSOLEUM FEES PER SINGLE CRYPT	\$
Level E	9,900.00
Level D	14,850.00
Level C	18,150.00
Level B	19,800.00
Level A	15,300.00
Note: All fees include GST	
OTHER FEES ARE	
* Deposit per single crypt	6,000.00

Interment Fee per burial
* Replaces previous Deposit

BRIAN JOHN GROGAN, trustee BRIAN TERRY COX, trustee ROSS THOMAS DOUGLASS, trustee

Cemeteries Act 1958

SCALE OF FEES

By resolution of the Trust, the following fees will apply in the Preston Public Cemetery from the time of approval by the Governor in Council. All other fees are rescinded to the extent to which they conflict with this scale.

Name/Description of Fee	Adjusted Fee Rounded Incl. GST
INTERMENT COSTS	\$
Interment in Earth Grave (to 2.13 m deep)	1,240.00
Interment of cremated remains into an earth grave	190.00
Interment in concrete lined grave	470.00
Interment in mausoleum	680.00
RIGHT OF BURIAL	
Earth Grave	1,490.00
Concrete Lined Grave	8,090.00
MAUSOLEUM UNITS (MINOR MAUSOLEUM) TANDEM CRYPTS	
(2 Interments – Corridor) Level F (Highest Level)	14,940.00
Level E	18,670.00
Level D	27,390.00
Level C	33,610.00

390 G 10 7 March 2002	Victoria Government Gazette
Level B	33,610.00
Level A (Lowest Level)	27,390.00
SLIDE-OVER CRYPTS	
(2 Interments – Light Court)	
Level F (Highest Level)	24,900.00
Level E	28,630.00
Level D	37,340.00
Level C	43,570.00
Level B	43,570.00
Level A (Lowest Level)	37,340.00
(MAJOR MAUSOLEUM)	
GROUND FLOOR	
WESTERN PLAINS GREY SINGLE CRYPTS	
Level F (Highest Level)	10,060.00
Level E	12,510.00
Level D	18,030.00
Level C	21,220.00
Level B	22,810.00
Level A (Lowest Level)	18,030.00
TANDEM CRYPTS	10,000.00
Level F (Highest Level)	15,450.00
Level E	19,130.00
Level D	27,720.00
Level C	32,620.00
Level B	35,070.00
Level A (Lowest Level)	27,720.00
COUCH CRYPTS	,
Level F (Highest Level)	12,390.00
Level E	15,330.00
Level D	22,200.00
Level C	26,120.00
Level B	28,080.00
Level A (Lowest Level)	22,200.00
ROSA AURORA	
SINGLE CRYPTS	
Level F (Highest Level)	13.250.00
Level E	16,310.00
Level D	23,670.00
Level C	27,840.00
Level B	29,920.00
Level A (Lowest Level)	23,670.00

Victoria Government Gazette	G 10	7 March 2002	391
COMPANION CRYPTS			
Level F (Highest Level)			30,290.00
Level E			37,400.00
Level D			54,210.00
Level C			63,770.00
Level B			68,560.00
Level A (Lowest Level)			54,210.00
MEMORIAL AREAS FOR CREMATED REMAINS			,
Wall Niche (excludes plaque and interment fee)			650.00
Rose Garden (excludes plaque and interment fee) Kerb – 1 interment			650.00
Individual Rose – 1 interment			810.00
- 2 interments			1,240.00
EXTRAS			1,210.00
Fixing Plaque on concrete pad on monument/earth grave			
Up to 380mm by 215mm			40.00
Exceeding 380mm by 215mm			50.00
MAUSOLEUM CHARGES			
Mausoleum vase/light unit (includes power for 5 years)			810.00
MONUMENT CHARGES			
Monument – Granite full roof			870.00
 Granite part roof or headstone 			560.00
 Concrete or granite kerbs only 			310.00
 Headstone only 			120.00
Concrete lined grave fee			250.00
Additional inscription			1.05
- up to 30 characters			1.25
- Over 30 characters			50.00
RENOVATIONS (determined by the Cemetery)			
- Minor			40.00
– Minor (with inscription)			90.00
- Major (includes re-levelling)			190.00
MISCELLANEOUS CHARGES			
Replacement of Right of Burial			40.00
Funerals conducted outside normal hours of operation			250.00
Funerals conducted on weekends or on Public Holidays			
(by agreement with the Cemetery)			500.00
Exhumations (excluding support and underpinning of surrounding monuments, etc.)			2,680.00
Use of Mausoleum Chapel			110.00
Additional Charge for After Hours or Weekends		\$45 (00 per ¹ / ₂ hr
	ROYCE	ANTHONY KE	=
		ARLENE KIARC	
		TER STEPHENS	ŕ
	ГĽ	TER STEFFENS	ori, musice

Cemeteries Act 1958

SCALE OF FEES

By resolution of the Trust, the following fees will apply in the Strathbogie Public Cemetery from the date of approval by the Governor in Council. All other fees are rescinded to the extent to which they conflict with this scale.

Interment of Ashes

\$
350.00
IAN BEATTIE, trustee
WILTON MACKRELL, trustee
NORMAN SMITH, trustee

Cemeteries Act 1958

SCALE OF FEES

By resolution of the Trust, the following fees will apply in the Truganina Public Cemetery from the date of approval by the Governor in Council. All other fees are rescinded to the extent to which they conflict with this scale.

FEE FOR RIGHT OF BURIAL	Cemetery Fee	G.S.T.	TOTAL
	\$	\$	\$
Earth grave – at need (monumental area)	1,100.00	110.00	11,210.00
Earth grave – pre need (monumental area)	1,200.00	120.00	1,320.00
INTERMENT FEES	Cemetery Fee	G.S.T.	TOTAL
	\$	\$	\$
Standard Weekdays (includes sinker or re-open)	850.00	85.00	935.00
Saturday/Public holidays (extra fee)	400.00	40.00	440.00
Interment outside normal hours (extra fee)	120.00	12.00	132.00
Ashes in a private grave	130.00	13.00	143.00
MISCELLANEOUS CHARGES	Cemetery Fee	G.S.T.	TOTAL
	\$	\$	\$
Certificate of Right of Burial (upon request)	25.00	2.50	27.50
Cancellation Fee (pre need/at need)	10% of	Where	~
	original price paid	applic	able
Oversize Coffin/Casket	120.00	12.00	132.00
Exhumation Fee (when authorised)	2,800.00	280.00	3,080.00
Attendance at Interment of Cremated Remains	50.00	5.00	55.00
Fees for all monumental work/additional inscription	10% of total	10%	
Domoval of Lodger	contract p 200.00		220.00
Removal of Ledger		20.00	220.00
Applicant selection	100.00	10.00	110.00

Victoria Government Gazette	G 10 7 Ma	rch 2002	393
Late Fee (Funeral Directors) more than 45 minutes	50.00	5.00	55.00
Baby in adult grave (pocket – extra fee)	100.00	10.00	110.00
Additional depth for 3rd interment (extra fee)	130.00	13.00	143.00
	DAV	ID McLARE	N, trustee
	KAR	EN ROBERT	S, trustee
		PETER ROS	SS, trustee

Cemeteries Act 1958

SCALE OF FEES

By resolution of the Trust, the following fees will apply in the Werribee Public Cemetery from the date of approval by the Governor in Council. All other fees are rescinded to the extent to which they conflict with this scale.

	Cemetery Fee	G.S.T.	TOTAL
	\$	\$	\$
Earth grave – at need (monumental area)	1,100.00	110.00	11,210.00
Earth grave – pre need (monumental area)	1,200.00	120.00	1,320.00
Lawn Memorial – at need	1200.00	120.00	1,320.00
Lawn Memorial – pre need	1,300.00	130.00	1,430.00
Concrete Lined Grave – at need (vault)	5,000.00	500.00	5,500.00
Concrete Lined Grave – pre need (vault)	5,500.00	550.00	6,050.00
Babies Grave	300.00	30.00	330.00
Shared Rose garden beds – at need	500.00	50.00	550.00
Shared Rose garden – pre need	550.00	55.00	605.00
Niche Wall – at need/pre need	400.00	40.00	440.00
INTERMENT FEES			
Standard Weekdays (includes: Re-Open Or Sinker)	850.00	85.00	935.00
Babies Section	250.00	25.00	275.00
Entombment (Mausoleum)	850.00	85.00	935.00
Saturdays/Public Holidays (extra)	400.00	40.00	440.00
Interment outside normal hours (extra)	120.00	12.00	132.00
Ashes interred in Rose Garden/Niche Wall	50.00	5.00	55.00
Ashes in a private grave	130.00	13.00	143.00
BRONZE PLAQUES			
Lawn dual design includes first name plate	580.00	58.00	638.00
Lawn single design	500.00	50.00	550.00
Photo $-3x4 - 5x9$ or $7x9$	200.00	20.00	220.00
Additional name plate	135.00	13.50	148.50
Book of Life	680.00	68.00	748.00
Book of Life additional Page	275.00	27.50	302.50
Niche Plate	140.00	14.00	154.00

394 G 10 7 March 2002	Victoria	Governmei	ıt Gazette
Bronze Rose Garden	230.00	23.00	253.00
Blue Rose Garden	190.00	19.00	209.00
Small teddy Bear	170.00	17.00	187.00
Medium Teddy Bear	200.00	20.00	220.00
Motifs (B size)/AIF/RAAN	30.00	3.00	33.00
Bronze Vases	115.00	11.50	126.50
Reserved Plaques	115.00	11.50	126.50
MISCELLANEOUS CHARGES			
Certificate of Right of Burial or Interment (upon request)	25.00	2.50	27.50
Cancellation Fee (earth/vault only) pre need/at need)	10% of original price paid	Where applic	
Oversize Coffin/Casket	120.00	12.00	132.00
Exhumation Fee (when authorised)	2,800.00	280.00	3,080.00
Attendance at Interment of Cremated Remains	50.00	5.00	55.00
Fees for all monumental work/additional inscription	10% of total contract p	10% orice	
Approved bronze memorial plaque supplied by others	100.00	10.00	110.00
Removal of ledger upon request	200.00	20.00	220.00
Applicant selection	100.00	10.00	110.00
Late Fee (Funeral Directors) more than 45 minutes	50.00	5.00	55.00
Collection of Ashes outside Municipality – upon request	30.00	3.00	33.00
Baby in adult grave (pocket – extra fee)	100.00	10.00	110.00
Additional depth for 3rd interment (extra fee)	130.00	13.00	143.00
Use of Chapel other than a Mausoleum interment	120.00	12.00	132.00
Administration/Renewal Fee for further 25 yr tenure	150.00	15.00	165.00
	DAVII) McLARI	EN, trustee
	KARE	N ROBER	ΓS, trustee
	P	ETER RO	SS, trustee

Cemeteries Act 1958

SCALE OF FEES

By resolution of the Trust, the following fees will apply in the Werribee Community Mausoleum located within the Werribee Public Cemetery from the date of approval by the Governor in Council. CHAPEL

PAIR	SINGLE	TRUE COMPANION
\$	\$	\$
28,000.00	14,000.00	20,000.00
35,000.00	17,500.00	26,000.00
42,000.00	21,000.00	31,000.00
48,000.00	24,000.00	36,000.00
48,000.00	24,000.00	36,000.00
42,000.00	21,000.00	31,000.00
	\$ 28,000.00 35,000.00 42,000.00 48,000.00 48,000.00	\$ \$ \$ \$ 28,000.00 14,000.00 35,000.00 17,500.00 42,000.00 21,000.00 48,000.00 24,000.00 48,000.00 24,000.00

aar aan

COLONNAI	DE .		
LEVEL	PAIR	SINGLE	TRUE COMPANION
	\$	\$	\$
F	18,000.00	9,000.00	13,000.00
E	24,000.00	12,000.00	18,000.00
D	30,000.00	15,000.00	22,000.00
C	35,000.00	17,500.00	26,000.00
В	35,000.00	17,500.00	26,000.00
A	30,000.00	15,000.00	22,000.00
COURT YAR	RD		
LEVEL	PAIR	SINGLE	
	\$	\$	
E	18,000.00	9,000.00	
D	25,000.00	12,500.00	
C	30,000.00	15,000.00	
В	32,000.00	16,000.00	
A	28,000.00	14,000.00	

All above Prices are Inclusive of GST, and do not include interment fee.

DAVID McLAREN, trustee KAREN ROBERTS, trustee PETER ROSS, trustee

Dated 5 March 2002 Responsible Minister HON JOHN THWAITES MP Minister for Health

HELEN DOYE Clerk of the Execustive Council

Wildlife Act 1975

REVOCATION AND CLASSIFICATION OF STATE GAME RESERVES AND NATURE CONSERVATION RESERVES

The Governor in Council, under section 15(2) of the Wildlife Act 1975-

- (a) revokes the classification of the State Game Reserve listed in Schedule 1;
- (b) classifies separately the State Wildlife Reserves listed in Schedule 2 as State Game Reserves from 11 March 2002 to 10 March 2003;
- (c) classifies separately the State Wildlife Reserves listed in Schedule 3 as State Game Reserves;
- (d) classifies separately the State Wildlife Reserve listed in Schedule 4 as Nature Conservation Reserves.

Dated 5 March 2002

Responsible Minister

SHERRYL GARBUTT

Minister for Environment and Conservation

HELEN DOYE Clerk of the Executive Council

SCHEDULE 1

Revocation of Classification as a State Game Reserve

Region	Name of Reserve	Section	Allotment	Parish
Port Phillip	Freshwater Swamp,			
-	Little River	5B	1C	Bulban

Made by Order of the Governor in Council on 30 October 1984 and published in the Government Gazette No 123 on 31 October 1984

SCHEDULE 2

Classification of State Wildlife Reserves as State Game Reserves from 11 March 2002 to 10 March 2003

Region	Name of Reserve	Section	Allotment	Parish	
Gippsland	Fresh-water Swamp,	_			
	Woodside Beach	2	18H	Balloong	
South West	Heard Lake	No section	1B	Lowan	
South West	Heard Lake	No section	35	Tooan	
South West	Lake Muirhead	7	D	Parrie Yalloak	
North West	Lake Wandella	C	12A	Meran	
South West	Lignum Swamp	No section	16	Murrandarra	
South West	Pot Brook	C	17A	Yallakar	
North West	Tang Tang Swamp	No section	133A	Dingee	
North West	Westblades Swamp	F	29B	Murrabit West	
North West	Westblades Swamp	F	29C	Murrabit West	
North West	Westblades Swamp	F	29D	Murrabit West	
Northern					
Irrigation	Lake Yando	C	2D	Boort	
SCHEDULE 3					

SCHEDULE 3

Classification of State Wildlife Reserves as State Game Reserves

Region	Name of Reserve	Section	Allotment	Parish or Township (T)
North West	Darragan Swamp	No Sec	2A	Nurrabiel (T)
North West	Haby's Swamp	No Sec	2001	Watchegatcheca
South West	Aire River	No Sec	6A	Otway
	4	CHEDIII E 4		

SCHEDULE 4

Classification of State Wildlife Reserves as Nature Conservation Reserves

Region	Name of Reserve	Section	Allotment	Parish
North West	Bradshaw Swamp	No Sec	3B	Rathscar
North West	Bradshaw Swamp	No Sec	3C	Rathscar
North West	Bradshaw Swamp	No Sec	3D	Rathscar
North West	Bradshaw Swamp	No Sec	3F	Rathscar
North West	Bradshaw Swamp	No Sec	3G	Rathscar
Port Phillip	Freshwater Swamp,			
-	Little River	5B	1C	Bulban
South West	Flax Mill Swamp	3	13A	Dowling Forest
Port Phillip	Salt Lagoon, St Leonards	1	20F	Paywit
Port Phillip	Salt Lagoon, St Leonards	E	27	Paywit

Local Government Act 1989

LOCAL COUNCIL ELECTIONS 2002 - CORRECTION OF VOTERS' ROLL

Order in Council

The Governor in Council under Section 43(1)(b) of the **Local Government Act 1989** DIRECTS THAT:

any error in the preparation, printing or copying of the voters' roll for the general election of the Port Phillip City Council to be held on 16 March 2002 is to be corrected in accordance with the attached Schedule

Dated 5 March 2002 Responsible Minister: BOB CAMERON MP Minister for Local Government

HELEN DOYE Clerk of the Executive Council

SCHEDULE

Voter's Roll Port Phillip City Council Corrected and Altered

The names and addresses provided in this schedule are to be deleted from the voters' roll for the Alma Ward and be included on the voters' roll for the Emerald Hill Ward for the Port Phillip City Council

Burke, Uri 114 Palmerston Cr. South Melbourne 3205 Burt, Graeme William 2/67-69 Palmerston Cr. South Melbourne 3205 Carter, Robert 8 Palmer St. South Melbourne 3205 Casdorff, Anthony John 66 Palmerston Cr. South Melbourne 3205 Casdorff, Timothy Peter 66 Palmerston Cr. South Melbourne 3205 Christodulaki, Irene 70 Palmerston Cr. South Melbourne 3205 70 Palmerston Cr. South Melbourne 3205 Christodulaki, Leon 3/67-69 Palmerston Cr. South Melbourne 3205 Colangelo, Rocco Comegna, Monica Carmel 108 Palmerston Cr. South Melbourne 3205 64 Palmerston Cr. South Melbourne 3205 Costa, Maria Costa, Reinaldino Costa 64 Palmerston Cr. South Melbourne 3205 Dostleben, Hildegard Charlotte 5/7-13 Palmer St. South Melbourne 3205 114 Palmerston Cr. South Melbourne 3205 Fischl, Stephen Fradkin, Barry Lionel 4/7-13 Palmer St. South Melbourne 3205 4/7-13 Palmer St. South Melbourne 3205 Fradkin, Pamela Joy Friend, Sally Ethel 6/7-13 Palmer St. South Melbourne 3205 Giemza, Peter George 51 Palmerston Cr. South Melbourne 3205 90 Palmerston Cres. South Melbourne 3205 Gilson, Simon Anthony Hennessy, Anne Mary Veronica 50 Palmerston Cr. South Melbourne 3205 Jackson, Andrew Ernest 32 Palmer St. South Melbourne 3205 Jackson, Judith Lynne 32 Palmer St. South Melbourne 3205 62 Palmerston Cr. South Melbourne 3205 Marton, Agnes 104 Palmerston Cr. South Melbourne 3205 Papachristodoulou, Angelo

104 Palmerston Cr. South Melbourne 3205 Papachristodoulou, Timoleon Yuan, Qian Min 3/7-13 Palmer St. South Melbourne 3205 76 Palmerston Cr. South Melbourne 3205 Reckas, Brian Anthony Salmon, Geoffrey Francis 48 Palmerston Cr. South Melbourne 3205 Smith, Kerry Denise 78 Palmerston Cr. South Melbourne 3205 Smith, Leslie Francis Bishop 78 Palmerston Cr. South Melbourne 3205 Speranza, Maria 28 Palmer St. South Melbourne 3205 3/7-13 Palmer St. South Melbourne 3205 Sun, Matthew Taitoko, Karen Lee 60 Palmerston Cr. South Melbourne 3205 Tat, Nhat 5 Palmer St. South Melbourne 3205 Taylor, Lois Anne 58 Palmerston Cr. South Melbourne 3205 Wallace, Quentin William Vaughan 1/93-95 Palmerston Cr. South Melbourne 3205

Wise, Russell James 3 Palmer St. South Melbourne 3205
Yam, Siu Ying 5 Palmer St. South Melbourne 3205
Xynas, Arthur 82 Palmerston Cr. South Melbourne 3205
Xynas, Lidia 82 Palmerston Cr. South Melbourne 3205
Zonneveld, Kees 2/7 Palmer St. South Melbourne 3205

The names and addresses provided in this schedule are to be deleted from the voters' roll for the Blessington Ward and be included on the voters' roll for the Albert Park Ward for the Port Phillip City Council

Magowan, John Liddell 68b Patterson St. Middle Park 3206

The names and addresses provided in this schedule are to be deleted from the voters' roll for the Emerald Hill Ward and be included on the voters' roll for the Albert Park Ward for the Port Phillip City Council

Ayres, Carmen 68c Patterson St. Middle Park 3206
Drummond, Roger 68c Patterson St. Middle Park 3206
Thomas, Sally Ann 24/107 Park St. St Kilda West 3182

The names and addresses provided in this schedule are to be deleted from the voters'roll for the Emerald Hill Ward and be included on the voters' roll for the St Kilda Ward for the Port Phillip City Council

Petrucelli, Dominic John 9/39 Wellington St. St Kilda Petrucelli, Linda 9/39 Wellington St. St Kilda

The names and addresses provided in this schedule are to be deleted from the voters' roll for the

Alma Ward

116 Palmerston Cr. South Melbourne 3205 Baskcomb, Candida Fleur V Bourke, Kylie Therese 90 Palmerston Cres. South Melbourne 3205 100 Palmerston Cres. South Melbourne 3205 Clift, Rowena Helen DiMattina, Paul Francis 60 Palmerston Cr. South Melbourne 3205 Gordon, Carol Ann 1/7-13 Palmer St. South Melbourne 3205 31 Palmer St. South Melbourne 3205 Logan, Peter John Lynch, Rita Eileen 120 Palmerston Cr. South Melbourne 3205 Murray, Sally Ann 84 Palmerston Cres. South Melbourne 3205 92 Palmerston Cr. South Melbourne 3205 Palaskas, Athanasios Papachristodoulou, Mileiadis 106 Palmerston Cr. South Melbourne 3205

Victoria Government Gazette	G 10 7 March 2002	399
Peace, Russell Alfred	54 Palmerston Cr. South Melbourne 3205	

Pescott, Miffany

98 Palmerston Cres. South Melbourne 3205

Planner, Carolyn Marie

86 Palmerston Cres. South Melbourne 3205

Prentice, Samuel Michael

102 Palmerston Cr. South Melbourne 3205

Savage, Judith

52 Palmerston Cr. South Melbourne 3205

Verner, Melissa

72 Palmerston Cr. South Melbourne 3205

Worrell, Phillip Leslie

80 Palmerston Cr. South Melbourne 3205

Worrell, Elizabeth Jane

80 Palmerston Cr. South Melbourne 3205

The names and addresses provided in this schedule are to be deleted from the voters' roll for the

Emerald Hill Ward

Stapleton, Anne Jane 68A Patterson St. Middle Park 3206

Parliamentary Committees Act 1968

EXTENSION OF REPORTING DATE OF DRUGS AND CRIME PREVENTION COMMITTEE Order in Council

The Governor in Council, under section 4F of the **Parliamentary Committees Act 1968**, approved that an Order in Council dated 18 April 2001 detailing Terms of Reference for the Drugs and Crime Prevention Committee be amended by replacing the words "the first day" with the words "the last day".

Dated 5 March 2002 Responsible Minister S BRACKS Premier

HELEN DOYE
Clerk of the Executive Council

Crown Land (Reserves) Act 1978

NOTICE OF INTENTION TO REVOKE TEMPORARY RESERVATION

The Governor in Council under section 10 of the **Crown Land (Reserves) Act 1978** gives notice of intention to revoke the following temporary reservation:

MORDIALLOC — The temporary reservation by Order in Council of 18 January, 1949 of an area of 726 square metres of land in Section 11, City of Mordialloc, Parish of Mordialloc as a site for Police and Court House purposes. — (Rs 6312).

This Order is effective from the date on which it is published in the Government Gazette.

Dated 5 March 2002 Responsible Minister SHERRYL GARBUTT Minister for Environment and Conservation

HELEN DOYE Clerk of the Executive Council

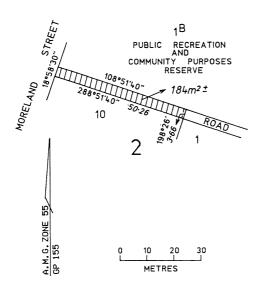
400

Crown Land (Reserves) Act 1978

NOTICE OF INTENTION TO REVOKE TEMPORARY RESERVATIONS

The Governor in Council under section 10 of the **Crown Land (Reserves) Act 1978** gives notice of intention to revoke the following temporary reservations:

FOOTSCRAY — The temporary reservation by Order in Council of 18 March, 1997 of an area of 5812 square metres of land being Crown Allotment 1B, Section 2, City of Footscray, Parish of Cut Paw Paw as a site for Public Recreation and Community Purposes, so far only as the portion containing 184 square metres, more or less, as indicated by hatching on plan hereunder. (F19[2]) — (Rs 37154).



YATPOOL — The temporary reservation by Order in Council of 23 November, 1914 of an area of 9561 square metres of land in Section 6, Township of Yatpool as a site for a State School. — (Rs 345).

This Order is effective from the date on which it is published in the Government Gazette.

Dated 5 March 2002 Responsible Minister SHERRYL GARBUTT Minister for Environment and Conservation

HELEN DOYE Clerk of the Executive Council

Crown Land (Reserves) Act 1978

REVOCATION OF TEMPORARY RESERVATIONS

The Governor in Council under section 10 of the **Crown Land (Reserves) Act 1978** revokes the following temporary reservations:

DERGHOLM — The temporary reservation by Order in Council of 18 August, 1992 of an area of 8094 square metres of land being Crown Allotment 4A, Section 9, Township of Dergholm, Parish of Roseneath as a site for Public Purposes (Community Arts). — (Rs 9647).

WILLENABRINA — The temporary reservation by Order in Council of 17 June, 1924 of an area of 1.128 hectares of land in the Parish of Willenabrina as a site for Water Supply purposes. — (Rs 2556).

This Order is effective from the date on which it is published in the Government Gazette.

Dated 5 March 2002 Responsible Minister SHERRYL GARBUTT Minister for Environment and Conservation

HELEN DOYE Clerk of the Executive Council

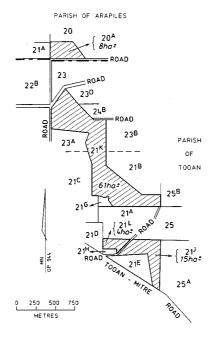
Crown Land (Reserves) Act 1978

TEMPORARY RESERVATION OF CROWN LANDS

The Governor in Council under section 4(1) of the **Crown Land (Reserves) Act 1978** temporarily reserves the following Crown lands which in his opinion are required for the purposes mentioned:—

MUNICIPAL DISTRICT OF THE RURAL CITY OF HORSHAM

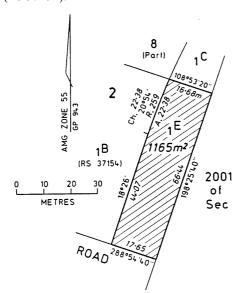
ARAPILES and TOOAN — Management of wildlife and preservation of wildlife habitat, 88 hectares, more or less, being Crown Allotment 20A, Parish of Arapiles and Crown Allotments 21J, 21K and 21L, Parish of Tooan as indicated by hatching on plan hereunder. (GP944) — (027129).



Total Area of Hatched Portions 88ha

MUNICIPAL DISTRICT OF THE MARIBYRNONG CITY COUNCIL

FOOTSCRAY — Public Recreation and Community Purposes, 1165 square metres, being Crown Allotment 1E, Section 2, City of Footscray, Parish of Cut Paw Paw as indicated by hatching on plan hereunder. (GP943) — (Rs 37154).



FOOTSCRAY — Public purposes, 1.633 hectares being Crown Allotment 2001, No Section, City of Footscray, Parish of Cut Paw Paw as shown on Original Plan No. 121666 lodged in the Central Plan Office. — (18/96/0023).

MUNICIPAL DISTRICT OF THE MOORABOOL SHIRE COUNCIL

MYRNIONG — Public purposes, 402 square metres being Crown Allotment 14C, Section B, Township of Myrniong, Parish of Myrniong as shown on Certified Plan No. 114977 lodged in the Central Plan Office. — (Rs 3977).

MUNICIPAL DISTRICT OF THE WELLINGTON SHIRE COUNCIL

SALE — Public purposes (Caravan Park and Tourist Information Centre), 5.666 hectares, being Crown Allotment 3, Section 11, Township of Sale, Parish of Sale as shown on Certified Plan No. 117666 lodged in the Central Plan Office. — (1505329).

This Order is effective from the date on which it is published in the Government Gazette.

Dated 5 March 2002 Responsible Minister SHERRYL GARBUTT Minister for Environment and Conservation

HELEN DOYE Clerk of the Executive Council

Crown Land (Reserves) Act 1978 PERMANENT RESERVATION OF CROWN LAND

The Governor in Council under section 4(1) of the **Crown Land (Reserves) Act 1978** permanently reserves the following Crown land which in his opinion is required for the purpose mentioned:—

MUNICIPAL DISTRICT OF THE MORNINGTON PENINSULA SHIRE COUNCIL

BITTERN — Conservation of an area of natural interest, 100 hectares, more or less, being Crown Allotment 84F, Parish of Bittern as shown on Plan LEGL./01-86 lodged in the Central Plan Office. — (Rs 802).

This Order is effective from the date on which it is published in the Government Gazette.

Dated 5 March 2002 Responsible Minister SHERRYL GARBUTT Minister for Environment and Conservation

HELEN DOYE Clerk of the Executive Council

Crown Land (Reserves) Act 1978

ASSIGNMENT OF NEW NAME TO INCORPORATED COMMITTEE OF MANAGEMENT

The Governor in Council under Section 14A(5) of the Crown Land (Reserves) Act 1978 assigns the new name "Mernda River Land Management Group Incorporated" to the corporation constituted as the "Mernda River Management Group Incorporated" under Section 14A(1) of the Crown Land (Reserves) Act 1978 by Order in Council of 14 November, 2001 and published in the Government Gazette on 15 November, 2001 – pages 2863 and 2864. — Rs 8345.

This Order is effective from the date on which it is published in the Government Gazette.

Dated 5 March 2002 Responsible Minister SHERRYL GARBUTT Minister for Environment and Conservation

HELEN DOYE Clerk of the Executive Council

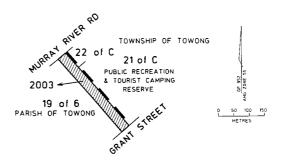
Land Act1958

CLOSURE OF UNUSED ROAD

The Governor in Council under section 349 of the **Land Act 1958** and with the concurrence in writing of the municipality in which the road is situated closes the following unused road:

MUNICIPAL DISTRICT OF THE TOWONG SHIRE COUNCIL

TOWONG — The road in the Parish of Towong being Crown Allotment 2003 as indicated by hatching on plan hereunder. (GP952) — (P204665).



This Order is effective from the date on which it is published in the Government Gazette.

Dated 5 March 2002 Responsible Minister SHERRYL GARBUTT Minister for Environment and Conservation

HELEN DOYE Clerk of the Executive Council

Land Act 1958

CLOSURE OF UNUSED ROADS

The Governor in Council under section 349 of the Land Act 1958 and with the concurrence in writing of the municipalities in which the roads are situated and the owners of land adjoining those roads closes the following unused roads:

MUNICIPAL DISTRICT OF THE HINDMARSH SHIRE COUNCIL

ANTWERP — The road in the Township of Antwerp, Parish of Katyil shown as Crown Allotment 2001 on Original Plan No. 121587 lodged in the Central Plan Office. — (02/3796).

MUNICIPAL DISTRICT OF THE TOWONG SHIRE COUNCIL

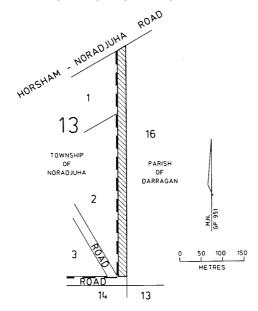
BOLGA — The road in the Parish of Bolga shown as Crown Allotment 2001, No Section on Original Plan No. 121659 lodged in the Central Plan Office. — (L8/6588).

MUNICIPAL DISTRICT OF THE ALPINE SHIRE COUNCIL

BRIGHT — The road in the Township of Bright, Parish of Bright shown as Crown Allotment 3A, Section E on Original Plan No. 121599 lodged in the Central Plan Office. — (L8/4579).

MUNICIPAL DISTRICT OF THE HORSHAM RURAL CITY COUNCIL

DARRAGAN — The road in the Parish of Darragan as indicated by hatching on plan hereunder. (GP951) — (02/4037).

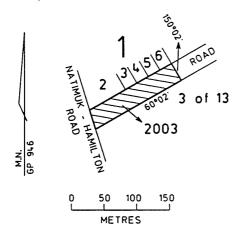


MUNICIPAL DISTRICT OF THE MILDURA RURAL CITY COUNCIL

MILDURA — The road in the Parish of Mildura shown as Crown Allotment 246B, Section B on Original Plan No. 121097 lodged in the Central Plan Office. — (L5-289).

MUNICIPAL DISTRICT OF THE HORSHAM RURAL CITY COUNCIL

NORADJUHA — The road in the Township of Noradjuha, Parish of Darragan as indicated by hatching on plan hereunder. (GP946) — (02/5579).



MUNICIPAL DISTRICT OF THE GOLDEN PLAINS SHIRE COUNCIL

WABDALLAH — The road in the Parish of Wabdallah shown as Crown Allotment 2001 on Original Plan No. 121643 lodged in the Central Plan Office. — (07/1453).

This Order is effective from the date on which it is published in the Government Gazette.

Dated 5 March 2002 Responsible Minister SHERRYL GARBUTT Minister for Environment and Conservation

HELEN DOYE Clerk of the Executive Council

VICTORIA

State Aid to Religion Abolition Act 1871

ACT NO. 391/1871 — SECOND SCHEDULE

A statement of trusts having been submitted by the head or authorised representative of the Uniting Church in Australia under the provisions of the "Act to provide for the abolition of State Aid to Religion" for allowance by the Governor in Council, the same was allowed by him on the Fifth day of March, 2002 and the following is the form in which such statement of trusts has been allowed.

STATEMENT OF TRUSTS

DESCRIPTION OF LAND -

Site for Presbyterian Place of Public Worship and Minister's dwelling temporarily reserved by Order in Council of 1 May, 1871 being 6072 square metres, Parish of Brewster, County of Ripon being Crown Allotment 1B, No Section.

Commencing at the north-western angle Crown Allotment 1, No Section, Parish of Brewster, bounded thence by a road bearing 0° 00' 102.80 metres; thence by the Western Highway bearing 94° 05' 60.55 metres; thence by allotment 1A bearing 180° 00' 98.37 metres, and thence by allotment 1 bearing 270° 00' 60.35 metres to the point of commencement. NAME OF TRUSTEES

The Uniting Church in Australia Property Trust (Victoria).

POWERS OF DISPOSITION

Such powers of disposition including powers of sale, lease or mortgage as are given to the Trustee by the Uniting Church in Australia Act No. 9021 of 1977 as amended.

PURPOSES TOWARDS WHICH PROCEEDS OF DISPOSITION ARE TO BE APPLIED –

To such Uniting Church in Australia purposes as shall be approved by the Synod of Victoria of the Uniting Church in Australia.

This Order is effective from the date on which it is published in the Government Gazette.

Dated 5 March 2002 Responsible Minister SHERRYL GARBUTT Minister for Environment and Conservation

HELEN DOYE Clerk of the Executive Council

SUBORDINATE LEGISLATION ACT 1994 NOTICE OF MAKING OF STATUTORY RULES

Notice is hereby given under Section 17 (2) of the Subordinate Legislation Act 1994 of the making of the following Statutory Rules:

13. Statutory Rule: Edvidence (Affidavits

and Statutory Declarations) (Amendments) Regulations 2002

Authorising Act: Edvidence Act 1958

Date of making: 14. Statutory Rule: Reference Areas

Advisory Committee Regulations 2002

5 March 2002

Authorising Act: Reference Areas Act

1978

Date of making: 5 March 2002 15. Statutory Rule: Health Services

(Residential Services)

Visitors Board

Elections Regulations

2002

Authorising Act: Health Services Act

1988

Date of making: 5 March 2002

16. Statutory Rule: Cancer (Reporting)

Regulations 2002

Authorising Act: Cancer Act 1958 Date of making: 5 March 2002

SUBORDINATE LEGISLATION ACT 1994 NOTICE THAT STATUTORY RULES ARE OBTAINABLE

Notice is hereby given under Section 17 (3) of the Subordinate Legislation Act 1994 that the following Statutory Rules were first obtainable from Information Victoria, 356 Collins Street, Melbourne on the date specified:

12. Statutory Rule: Road Safety (General)

(Drink Driving) Infringement) Regulations 2002

Authorising Act: Road Safety Act 1986

Date first obtainable: 5March 2002

Code A

Retail price will vary according to the number of pages in each special or periodical gazette. The table below sets out the prices that apply.

	No. of Pages	
	(Including cover	
Price Code	and blank pages)	Price*
A	1–16	\$3.15
В	17–32	\$4.70
C	33–48	\$6.45
D	49–96	\$10.00
E	97–144	\$13.00
F	145-192	\$15.40
G	193-240	\$17.50
Н	241-288	\$18.90
I	289-352	\$21.25
J	353-416	\$24.80
K	417–480	\$28.35
L	481-544	\$33.10
M	545-608	\$37.80
N	609–672	\$42.55
O	673–736	\$47.30
P	737–800	\$52.00

^{*}All Prices Include GST

ADVERTISERS PLEASE NOTE

As from 7 March 2002

The last Special Gazette was No. 42 dated 6 March 2002

The last Periodical Gazette was No. 1 dated 29 May 2001

CONTENTS Page Estates of Deceased Persons 356 Government and Outer Budget Sector 364 Agencies Notices Orders in Council 385 Acts — Cemeteries; Wildlife; Local Government Parliamentary Committees: Crown Land (Reserves); Land; State Aid to Religion Private Advertisements 356 Proclamations 366

The Victoria Government Gazette is published by The Craftsman Press Pty. Ltd. with the authority of the Government Printer for the State of Victoria © State of Victoria 2002

ISSN 0819-5471

This publication is copyright. No parts may be reproduced by any process except in accordance with the provisions of the Copyright Act.

Products and services advertised in this publication are not endorsed by The Craftsman Press Pty. Ltd. or the State of Victoria and neither of them accepts any responsibility for the content or the quality of reproduction. The Craftsman Press Pty. Ltd. reserves the right to reject any advertising material it considers unsuitable for government publication.

Address all enquiries to the Government Printer for the State of Victoria Government Information and Communications Branch Department of Premier and Cabinet Level 3, 356 Collins Street

Melbourne 3000 Victoria Australia

RETAIL SALES

Information Victoria Bookshop 356 Collins Street Melbourne 3000. Telephone enquiries 1300 366 356

City Graphics Level 1, 520 Bourke Street Melbourne 3000 Telephone enquiries (03) 9600 0977

Recommended Retail Price \$1.85 (includes GST)

Government and Outer Budget Sector Agencies please note: STYLE REQUIREMENTS.

To ensure that material received can be reproduced, and that errors are minimised, the following guidelines are to be observed when submitting material by fax.

Fax resolution:

Material sent by fax should be transmitted using Fine Resolution (200 dots per inch by 200 dpi).

Font size:

Use 12 point (10 pitch) or larger.

Font Style:

Clear plain font styles, such as Helvetica, should be used.

Graphics:

Line drawings should be transmitted as large as possible to ensure clarity. Drawings up to A4 size sent by fax using Fine Resolution provide a good quality for reproduction.

Avoid

Italics, underlining and full justification.

Ensure document is square when sending as documents that are sent skewed are difficult to read and process.

