

Victoria Government Gazette

By Authority of Victorian Government Printer

No. G 44 Thursday 29 October 2009

www.gazette.vic.gov.au

GENERAL

TABL	e of p	ROVISION	S	
Private Advertisements		Proclamatio	ons	2729
Land Act 1958 – VEC Network Pty Ltd 2724			t and Outer Budget Sector	
Dissolution of Partnership		Agenci	es Notices	2730
Whittlesea Video	2724	Orders in C	Council	2815
Estates of Deceased Persons		Acts:	Cemeteries and Crematoria	
A. B. Natoli Pty	2724		Crown Land (Reserves);	
Beckwith Cleverdon Rees	2724		Education and Training;	
Bruce M. Cook & Associates	2724		Forests;	
Cornwall Stodart	2724		Land;	
Dwyer Mahon & Robertson	2725		Local Government	
Engel & Partners Pty	2725			
Fischer McCrae	2725			
G. A. Black & Co.	2725			
GSM Lawyers	2725			
Hall & Wilcox	2725			
Harris & Chambers Lawyers	2725			
Klooger Forbes Hassett	2726			
Lynette Lesley Rowan	2726			
Lyttletons	2726			
McDonough & Co.	2726			
Moores Legal	2726			
Rennick & Gaynor	2727			
Roberts Beckwith Partners	2727			
Tivey & Holland	2727			
Trust Company Ltd	2727			
W. J. Gilbert & Co.	2727			
Wright Smiths	2728			
-				

Advertisers Please Note

As from 29 October 2009

The last Special Gazette was No. 375 dated 27 October 2009.

The last Periodical Gazette was No. 1 dated 3 June 2009.

How To Submit Copy

- See our webpage www.gazette.vic.gov.au
- or contact our office on 8523 4601 between 8.30 am and 5.30 pm Monday to Friday

Copies of recent Special Gazettes can now be viewed at the following display cabinet:

• 1 Treasury Place, Melbourne (behind the Old Treasury Building)

PUBLICATION OF THE VICTORIA GOVERNMENT GAZETTE (GENERAL) MELBOURNE CUP HOLIDAY (Tuesday 3 November 2009)

Please Note:

The Victoria Government Gazette for Melbourne Cup week (G45/09) will be published on **Thursday 5 November 2009**.

Copy deadlines:

Private Advertisements

9.30 am on Friday 30 October 2009

Government and Outer Budget Sector Agencies Notices

9.30 am on Monday 2 November 2009

Where urgent gazettal is required after hours, arrangements should be made with the Government Gazette Officer on 0419 327 321.

JENNY NOAKES Government Gazette Officer

VICTORIA GOVERNMENT GAZETTE

Subscribers and Advertisers

Our contact details are as follows:

Victoria Government Gazette Office Level 5, 460 Bourke Street Melbourne, Victoria 3000

PO Box 1957 Melbourne, Victoria 3001

DX 106 Melbourne

Telephone: (03) 8523 4601 Fax: (03) 9600 0478 Mobile (after hours): 0419 327 321

Email: gazette@bspg.com.au Website: www.gazette.vic.gov.au

> JENNY NOAKES Government Gazette Officer

PRIVATE ADVERTISEMENTS

Land Act 1958

Notice is hereby given that VEC Network Pty Ltd has applied for a lease pursuant to section 134 of the Land Act 1958 for a term of 21 years in respect of Allotment 2002, Parish of Kanawinka, for an emergency alerting system radio facility.

NOTICE PURSUANT TO SECTION 40 OF THE **PARTNERSHIP ACT 1958**

All those dealing with the Partnership 'Whittlesea Video' at 23 Beech Street, Whittlesea, take notice that Douglas James Campbell of 17 Nene Court, Whittlesea, gave notice pursuant to section 36(c) of the **Partnership Act 1958** to Amanda Jane Campbell of 381 Seventh Avenue, Eden Park, of his intention to dissolve the partnership trading as 'Whittlesea Video' trading at 23 Beech Street, Whittlesea, and from that date 16 October 2009, the partnership pursuant to section 36(c) is dissolved.

McNAB McNAB & STARKE, solicitors, 21 Gorge Road, South Morang 3752. Tel: 9404 1244 Ref: AFM 91486

Re: ANTE TAVRA, late of 47 Walpole Street, Kew, Victoria, retired, deceased.

Creditors, next-of-kin and others having claims in respect of the estate of the deceased, who died on 12 August 2009, are required by the trustees, Ivan Petelin and Jozica Petelin, to send particulars to the trustees, care of the undermentioned solicitors, by a date not later than two months from the date of publication hereof, after which date the trustees may convey or distribute the assets, having regard only to the claims of which the trustees have notice.

A. B. NATOLI PTY, solicitors, 24 Cotham Road, Kew 3101.

Re: KATHLEEN MARY HARTY, late of 2A Woodlands Avenue, Kew East, in the State of Victoria, home duties, deceased.

Creditors, next-of-kin and others having claims in respect of the estate of the abovenamed deceased, who died on 7 September 2009, are required to send particulars thereof to the executor, care of the undermentioned solicitors, on or before 31 December 2009, after which date the executor may convey or distribute the assets, having regard only to the claims of which he then has notice.

BECKWITH CLEVERDON REES, solicitors, 294 Collins Street, Melbourne 3000.

Re: WILLIAM JOSEPH THORPE, late of 9A Stewart Terrace, Macleod, in the State of Victoria, retired, deceased.

Creditors, next-of-kin and others having claims in respect of the estate of the abovenamed deceased, who died on 15 August 2009, are required to send particulars thereof to the executor, care of the undermentioned solicitors, on or before 31 December 2009, after which date the executor may convey or distribute the assets, having regard only to the claims of which he then has notice.

BECKWITH CLEVERDON REES, solicitors, 294 Collins Street, Melbourne 3000.

Re: ROBERT MALCOLM TURNBULL, deceased.

Creditors, next-of-kin and others having claims in respect of the estate of ROBERT MALCOLM TURNBULL, late of 181 Belford Road, East Kew, Victoria, company director, who died on 16 April 2009, are to send particulars of their claims to the personal representative/s, care of the undermentioned solicitors, by 30 December 2009, after which date the personal representative/s will distribute the assets, having regard only to the claims of which they then had notice.

BRUCE M. COOK & ASSOCIATES, solicitors, Level 1, 114 William Street, Melbourne 3000

Re: DOROTHY MARGARET JAMES, deceased.

Creditors, next-of-kin and others having claims in respect of the estate of the deceased, who died on 11 July 2009, are required by the trustee, John Francis Chamberlin, to send particulars of such claims to him, care of the undermentioned lawyers, by 30 December 2009, after which date the trustee may convey or distribute the assets, having regard only to the claims of which the trustee has notice.

CORNWALL STODART, lawyers,

Level 10, 114 William Street, Melbourne 3000.

Re: Estate of MURIEL EILEEN MAUD BENFIELD, deceased.

Creditors, next-of-kin or others having claims in respect of the estate of MURIEL EILEEN MAUD BENFIELD, late of 10 Byrnes Street, Swan Hill, Victoria, widow, deceased, who died on 19 August 2009, are to send particulars of their claim to the executors, care of the undermentioned legal practitioners, by 8 December 2009, after which the executors will distribute the assets, having regard only to the claims of which they then have notice.

DWYER MAHON & ROBERTSON,

legal practitioners,

Beveridge Dome, 194–208 Beveridge Street, Swan Hill 3585.

Creditors, next-of-kin and others who have claims in respect of the estate of MICHAEL JOHN HAYDON, late of 2/184 Grange Road, Glenhuntly, in the State of Victoria, deceased, who died on 29 July 2009, are to send particulars of their claims to the administrators, care of Engel & Partners Pty of 109 Main Street, Bairnsdale, by 29 December 2009, after which date it will distribute the assets, having regard only to the claims of which it then has notice.

ENGEL & PARTNERS PTY, legal practitioners, 109 Main Street, Bairnsdale 3875.

ARTHUR DAVID WRIGHT, late of Moira Shire Lodge, 59 Warkil Street, Cobram, Victoria, but formerly of 44 Walker Street, Donald, Victoria, retired, deceased.

Creditors, next-of-kin and others having claims in respect of the estate of the deceased, who died on 21 August 2005, are required by the trustee, Donald Peter McGregor, to send particulars to the trustee by 30 December 2009, care of the undermentioned solicitors, after which date the trustee may convey or distribute the assets, having regard only to the claims of which the trustee has notice.

FISCHER McCRAE, solicitors, Level 3, 389 Lonsdale Street, Melbourne 3000. Re: PHILLIP DANCER THANE, late of 50 Badger Creek Road, Healesville, but formerly of 137 Fisher Road, Dee Why in the State of New South Wales, taxation clerk, deceased.

Creditors, next-of-kin and others having claims in respect of the estate of the deceased, who died on 17 September 2009, are required by the trustee, Sylvia Chivers, to send particulars to her, care of the undersigned, by 28 December 2009, after which date the trustee may convey or distribute the assets, having regard only to the claims of which the trustee has notice.

G. A. BLACK & CO., solicitors, 222 Maroondah Highway, Healesville 3777.

Re: LIVIA SZYMICZEK, late of 350 Yarraview Road, Yarra Glen, Victoria, deceased.

Creditors, next-of-kin and others having claims in respect of the estate of the deceased, who died on 21 September 2007, are required to send particulars of their claims to the trustees, Martha Williams and Dora Flecknoe Brown, care of the undermentioned solicitors, by 15 January 2010, after which date the trustee may convey or distribute the assets, having regard only to the claims of which he then has notice.

GSM LAWYERS,

228 Smith Street, Collingwood 3066.

Re: ERIC NOEL CLARK, deceased.

Creditors, next-of-kin and others having claims in respect of the estate of the deceased, who died on 9 November 2008, are required by the trustees, Ross David Taylor and Noel James Batrouney, to send particulars to the trustees, care of the undermentioned solicitors, by 29 December 2009, after which date the trustees may convey or distribute the assets, having regard only to the claims of which the trustees have notice.

HALL & WILCOX, solicitor, Level 30, 600 Bourke Street, Melbourne 3000.

MARGARET BETTY CAMERON, late of Boyne Russell House, 184–186 Victoria Street, East Brunswick, home duties, deceased.

Creditors, next-of-kin and others having claims in respect of the estate of the deceased,

who died on 13 September 2009, are required by the trustee, care of Harris & Chambers Lawyers of 4/250 Charman Road, Cheltenham 3192, to send particulars to them by 30 December 2009, after which date the trustee may convey or distribute the assets, having regard only to the claims of which the trustee then has notice.

HARRIS & CHAMBERS LAWYERS, 4/250 Charman Road, Cheltenham 3192.

Re: LOUIS DUNN, late of 8 Wiringa Avenue, Camberwell, Victoria, retired, deceased.

Creditors, next-of-kin and others having claims in respect of the estate of the deceased, who died on 6 May 2009, are required by the trustee, Deborah Louise Dunn, care of the undermentioned lawyers, to send particulars to the trustee by 5 January 2010, after which date the trustee may convey or distribute the assets, having regard only to the claims of which the trustee has notice.

KLOOGER FORBES HASSETT, lawyers, Level 1, 1395 Toorak Road, Camberwell 3124.

RONALD EDWARD ROLLS, late of Woods Point Aged Care, 75–85 Orr Street, Yarrawonga, Victoria, and formerly of 45 McLeod Street, Yarrawonga, Victoria, retired department manager, deceased.

Creditors, next-of-kin and others having claims in respect of the estate of the deceased, who died on 14 July 2009, are required by the applicant for the grant of Probate of the Will of the deceased, Lynette Lesley Rowan of 11 Andyanna Court, Corowa, New South Wales, to send particulars to her by 20 January 2010, after which date the applicant for the grant of Probate of the Will of the deceased may convey or distribute the assets, having regard only to the claims of which she then has notice.

Dated 21 October 2009.

Re: FRANJO KINKELA, late of 8 Pine Street, Cheltenham, Victoria, retired builder, deceased.

Creditors, next-of-kin and others having claims in respect of the estate of the deceased, who died on 15 November 2008, are required by the executor, Vilim Frank Kinkela, to send particulars to him, care of the undermentioned solicitors, by a date not later than two months from the date of publication hereof, after which date the executor will convey or distribute the assets, having regard only to the claims of which he then has notice.

LYTTLETONS, solicitors, 53 Marcus Road, Dingley 3172.

GRAEME JOHN WAKELING, late of 30 Bilbul Avenue, Rosebud, Victoria, retired civil engineer, deceased.

Creditors, next-of-kin and others having claims in respect of the estate of the deceased, who died on 3 July 2009, are required by the executors, Valerie Irene Harris and Suzanne Mary Lyttleton, to send particulars to them, care of the undermentioned solicitors, by a date not later than two months from the date of publication hereof, after which date the executors may convey or distribute the assets, having regard only to the claims of which they then have notice.

LYTTLETONS, solicitors, 53 Marcus Road, Dingley 3172.

Re: DAVID ALISON SCHMUTTER, late of Main Drain Road, Iona, Victoria, farmer, deceased.

Creditors, next-of-kin and others having claims in respect of the estate of the deceased, who died on 11 July 2009, are required by the trustee, Keith Albert Schmutter, to send particulars to the trustee, care of the belowmentioned solicitors, by 5 January 2010, after which date the trustee may convey or distribute the assets, having regard only to the claims of which the trustee has notice.

McDONOUGH & CO., solicitors, 68 Seymour Street, Traralgon 3844.

Re: IOLENE MARJORIE DUNBAR, deceased.

Creditors, next-of-kin and others having claims in respect of the estate of the deceased, who died on 12 August 2009, are required by the trustee, ANZ Trustees Limited of Level 4, 100 Queen Street, Melbourne, Victoria, to send particulars to the trustee by 31 December 2009, after which date the trustee may convey or distribute the assets, having regard only to the claims of which the trustee has notice.

MOORES LEGAL, lawyers, 9 Prospect Street, Box Hill 3128.

Re: JOHN PETER MAYNES, late of Room 24, Silverwood, 105 Porter Street, Templestowe, Victoria, retired, deceased.

Creditors, next-of-kin and others having claims in respect of the estate of the deceased who died on 15 April 2009, are required by the executor, Kevin Joseph Maynes of 3 Stirling Court, Eltham North, Victoria, company director, to send particulars to them, care of the undersigned, by 29 December 2009, after which date he may convey or distribute the assets, having regard only to the claims of which he then has notice.

RENNICK & GAYNOR, solicitors, 431 Riversdale Road, Hawthorn East, Victoria.

431 Kiversdale Koad, Hawthorn East, victoria.

Re: LLOYD JOHN MAKIN, deceased.

Creditors, next-of-kin and others having claims in respect of the estate of the deceased, who died on 21 July 2009, are required by the trustee, Audrey Doreen Higgs, to send particulars of such claims to her, in care of the undermentioned lawyers, by 29 December 2009, after which date the trustee may convey or distribute the assets, having regard only to the claims of which the trustee has notice.

ROBERTS BECKWITH PARTNERS, lawyers, 16 Blamey Place, Mornington 3931.

Re: JOYCE MARGARET WHYTE, deceased.

Creditors, next-of-kin and others having claims in respect of the estate of the deceased, who died on 21 July 2009, are required by the trustee, Charles Edward Beckwith, to send particulars of such claims to him, in care of the undermentioned solicitors, by 29 December 2009, after which date the trustee may convey or distribute the assets, having regard only to the claims of which the trustee has notice.

ROBERTS BECKWITH PARTNERS, lawyers, 16 Blamey Place, Mornington 3931.

G 44 29 October 2009 2727

Re: GEOFFREY NORMAN WILSON, deceased.

Creditors, next-of-kin and others having claims in respect of the estate of the deceased, who died on 9 February 2009, are required by the trustee, Margaret Wilson, to send particulars of such claims to her, in care of the undermentioned lawyers, by 29 December 2009, after which date the trustee may convey or distribute the assets, having regard only to the claims of which the trustee has notice.

ROBERTS BECKWITH PARTNERS, lawyers, 16 Blamey Place, Mornington 3931.

BRENDA MAY WEBSTER, late of Ararat Retirement Village, 27 Albert Street, Ararat, widow, deceased.

Creditors, next-of-kin and others having claims in respect of the estate of the deceased, who died on 27 May 2009, are required by the executors, Rhonda Ann Bond and Daryl James Webster, care of the undermentioned solicitors, to send particulars to them by 29 December 2009, after which date the executors may convey or distribute the assets, having regard only to the claims of which they then have notice.

TIVEY & HOLLAND, solicitors, 97 Barkly Street, Ararat 3377.

AUDREY DOROTHY SIDES, late of 33 Bay Road, Sandringham, Victoria, retired, deceased.

Creditors, next-of-kin and others having claims in respect of the estate of the deceased, who died on 10 March 2009, are required by Trust Company Limited, ACN 004 027 749 (in the Will called Trust Company of Australia Limited, ACN 004 027 749), of 3/530 Collins Street, Melbourne, Victoria, the executor, to send particulars to it by 4 January 2010, after which date it may convey or distribute the assets, having regard only to the claims of which it then has notice.

NORMAN HARRY MARTIN, late of Aged Care Facility, Lightning Ridge, New South Wales, retired, deceased.

Creditors, next-of-kin and others having claims in respect of the estate of the deceased, who died on 12 September 2008, are required by the executor, Alexander Owen Keith Turner, to send particulars of their claims to Alexander Owen Keith Turner, care of the undersigned solicitors, by 29 December 2009, after which date the executor will convey or distribute the assets, having regard only to the claims of which he then has notice.

W. J. GILBERT & CO., lawyers,221 Glen Huntly Road, Elsternwick 3185.

Re: CLIFFORD EUGENE RICE, deceased.

Creditors, next-of-kin and others having claims in respect of the estate of the deceased, who died on 17 March 2009, are required by the trustee, Lindsay Kevin Warren, to send particulars to the trustee, care of the undermentioned solicitors, by 31 December 2009, after which date the trustee may convey or distribute the assets, having regard only to the claims of which the trustee has notice.

WRIGHT SMITHS, lawyers, 2 Seventh Avenue, Rosebud 3939.

PROCLAMATIONS

Electricity Industry Amendment (Premium Solar Feed-in Tariff) Act 2009 PROCLAMATION OF COMMENCEMENT

I, David de Kretser, Governor of Victoria, with the advice of the Executive Council and under section 2(1) of the Electricity Industry Amendment (Premium Solar Feed-in Tariff) Act 2009, fix 1 November 2009 as the day on which that Act comes into operation.

Given under my hand and the seal of Victoria on 27th October 2009.

(L.S.) DAVID DE KRETSER Governor By His Excellency's Command PETER BATCHELOR Minister for Energy and Resources

Greenhouse Gas Geological Sequestration Act 2008

PROCLAMATION OF COMMENCEMENT

I, David de Kretser, Governor of Victoria, with the advice of the Executive Council and under section 2(1) of the **Greenhouse Gas Geological Sequestration Act 2008**, fix 30 October 2009 as the day on which Part 1, section 14, Divisions 1 and 2 of Part 3 and sections 147 to 150 of that Act come into operation.

Given under my hand and the seal of Victoria on 27th October 2009.

(L.S.) DAVID DE KRETSER Governor By His Excellency's Command PETER BATCHELOR Minister for Energy and Resources

Justice Legislation Further Amendment Act 2009

PROCLAMATION OF COMMENCEMENT

I, David de Kretser, Governor of Victoria, with the advice of the Executive Council and under section 2(3) of the Justice Legislation Further Amendment Act 2009 fix:

(a) 30 October 2009 as the day on which Parts
 2, 5, 6 and the remaining provisions of Part
 9 (except Divisions 6 and 8 of that Part) of that Act come into operation; and

(b) 9 November 2009 as the day on which Division 6 of Part 9 of that Act comes into operation.

Given under my hand and the seal of Victoria on 27th October 2009.

(L.S.)	DAVID DE KRETSER
	Governor
	By His Excellency's Command
	BOB CAMERON
Minister for	Police and Emergency Services

Liquor Control Reform Amendment (Licensing) Act 2009

PROCLAMATION OF COMMENCEMENT

I, David de Kretser, Governor of Victoria, with the advice of the Executive Council and under section 2(2) of the Liquor Control Reform Amendment (Licensing) Act 2009 –

- (a) fix 29 October 2009 as the day on which sections 3, 27 and 29 of that Act come into operation; and
- (b) fix 1 January 2010 as the day on which the remaining provisions of that Act come into operation.

Given under my hand and the seal of Victoria on 27th October 2009.

(L.S.) DAVID DE KRETSER Governor By His Excellency's Command TONY ROBINSON Minister for Consumer Affairs

Major Transport Projects Facilitation Act 2009

PROCLAMATION OF COMMENCEMENT

I, David de Kretser, Governor of Victoria, with the advice of the Executive Council and under section 2(1) of the **Major Transport Projects Facilitation Act 2009**, fix 1 November 2009 as the day on which that Act comes into operation.

Given under my hand and the seal of Victoria on 27th October 2009.

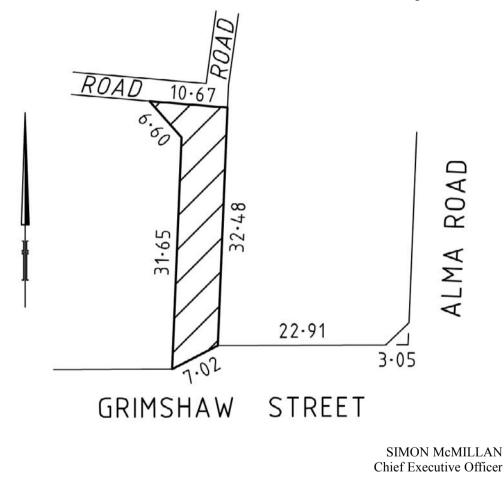
(L.S.)	DAVID DE KRETSER
	Governor
	By His Excellency's Command
	TIM PALLAS
	Minister for Roads and Ports

GOVERNMENT AND OUTER BUDGET SECTOR AGENCIES NOTICES

BANYULE CITY COUNCIL

Road Discontinuance

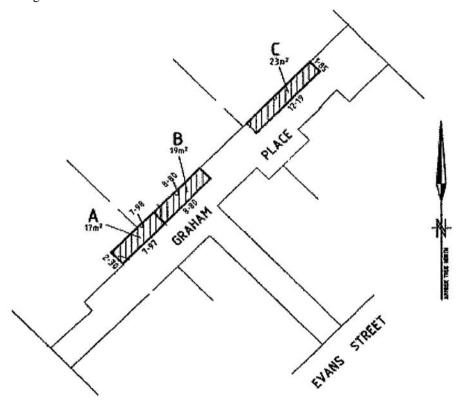
Pursuant to section 206 and clause 3 of schedule 10 of the Local Government Act 1989, Banyule City Council, at its ordinary meeting held on 18 May 2009, having formed the opinion that the section of road shown hatched on the plan below is not reasonably required as a road for public use, resolved to discontinue the section of 'road' and to sell the land to the abutting owners.



CITY OF PORT PHILLIP

Discontinuance of Road

Notice is hereby given that the Port Phillip City Council, at its ordinary meeting on 22 September 2008, formed the opinion that the section of road, shown hatched on the plan below, is not reasonably required as a road for public use and resolved to discontinue the road, and having advertised and served notices regarding the proposed discontinuance and hearing submissions under section 223 of the **Local Government Act 1989**, orders that the road at the rear 100, 104 and 112 Ross Street. Port Melbourne, be discontinued pursuant to section 206 and schedule 10, clause 3 of the said Act, and the land of the discontinued road be sold by private treaty to the owners of the land abutting the road.



MARK BRADY General Manager Corporate Services

WHITTLESEA CITY COUNCIL

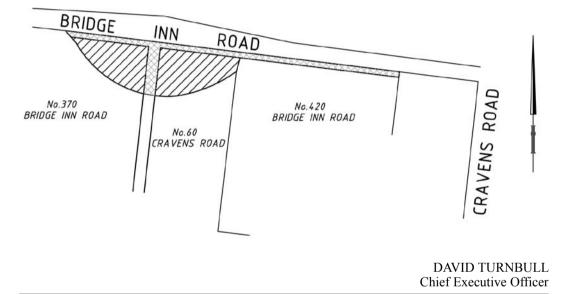
Erratum

Discontinuance of Road

380, 380A and 400 Bridge Inn Road, Wollert

Notice is hereby given that the notice published on Page 813 G14 of the Victoria Government Gazette dated 2 April 2009 was incorrect. The notice below replaces that notice.

At its meeting on 3 February 2009 and acting under section 206, clause 3 of schedule 10 of the **Local Government Act 1989**, Whittlesea City Council resolved to discontinue the sections of road shown hatched and cross-hatched on the diagram below. The land shown cross-hatched is to be retained for Municipal Purposes and land shown hatched is to be sold adjoining owners by private treaty.



MONASH CITY COUNCIL

Notice of Amendment to the Road Management Plan

Notice is hereby given that pursuant to section 55 of the **Road Management Act 2004**, Monash Council has adopted amendments to its Road Management Plan. The amendments were adopted and incorporated into the Road Management Plan on 27 October 2009. Copies of the amended Road Management Plan are available for inspection or can be obtained between the hours 9 am to 5 pm, Monday to Friday at the Civic Centre, 293 Springvale Road, Glen Waverley; and the Oakleigh Service Centre, 3 Atherton Road, Oakleigh; or can be downloaded from www.monash. vic.gov.au/services/roads.htm. Copies of the Code of Practice and any incorporated document, or any amendment to an incorporated document, as the case may be, may be inspected at the Civic Centre, Glen Waverley.

Land Acquisition and Compensation Act 1986

FORM 7

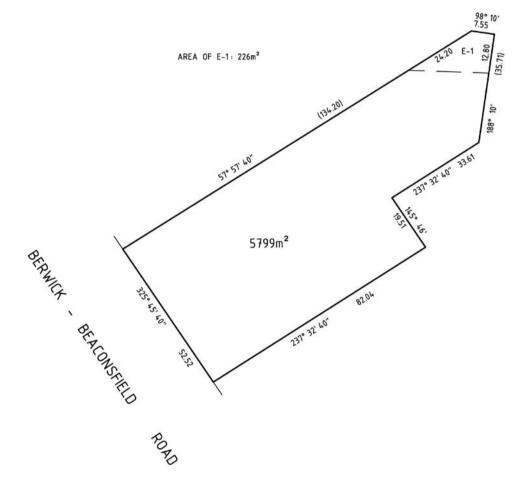
S. 21 Reg. 16

Notice of Acquisition

Compulsory Acquisition of Interest in Land

Cardinia Shire Council declares that by this notice it acquires a carriageway easement over the parcel of land marked 'E–1' on the plan below and comprising 226 m², being part of the land in Certificate of Title Volume 10628 Folio 582 and known as part Beaconsfield Central Hotel, Old Princes Highway, Beaconsfield.

Interest Acquired: P. D. N. Projects Pty Ltd, ACN 083 302 498, and all or any other interests in the land.



Published with the authority of the Cardinia Shire Council.

For and on behalf of the Cardinia Shire Council Signed GARRY McQUILLAN Chief Executive Officer Cardinia Shire Council

BASS COAST SHIRE COUNCIL

Meeting Procedure Local Law 2009

The Bass Coast Shire Council proposes to make Meeting Procedure Local Law 2009.

The purpose of the local law is to provide for the peace, order and good government of the Bass Coast Shire in a way that is complementary to the objectives in the Council Plan by providing for:

- (a) the election of the Mayor and Deputy Mayor and the Chairpersons of special committees;
- (b) the regulation of the use of the Common Seal of the Council; and
- (c) the regulation of proceedings at Council meetings and special committees.

The general purport of the Meeting Procedure Local Law 2009 is to provide for:–

- (a) the manner in which the Mayor, Deputy Mayor and Chairpersons of special committees are elected;
- (b) the procedures for and restriction of the use of the common seal of the Council;
- (c) the meeting procedures and administrations;
- (d) the procedures for motions and debate;
- (e) the manner of voting;
- (f) the keeping of minutes;
- (g) the conduct of question time and public comment;
- (h) the manner for receiving deputations; and
- (i) the manner in which the standards of conduct will be regulated.

A copy of the proposed Local Law can be inspected or obtained from any of the following Council Customer Service Centres: 76 McBride Avenue, Wonthaggi; 91–97 Thompson Avenue, Cowes; 16 A'Beckett Street, Inverloch; and 1504–1510 Bass Highway, Grantville (Grantville Transaction Centre).

A copy of the local law can also be downloaded from Council's website at www.basscoast.vic.gov.au

Any person affected by the proposed local law may make a submission to Council relating to the local law. Submissions received by the Council will be considered in accordance with section 223 of the **Local Government Act 1989**. Any person requesting to be heard in support of a written submission is entitled to appear before a meeting of the Council or Council Committee either personally or by a person acting on his or her behalf and will be notified of the time and date of the hearing.

Submissions addressed to the Chief Executive Officer must be lodged at Council's Municipal Offices at 76 McBride Avenue, Wonthaggi, or posted to the Bass Coast Shire Council, PO Box 118, Wonthaggi 3995. Alternatively, submissions can be emailed at basscoast@ basscoast.vic.gov.au. All submissions must be received by Council by the closing time of 5 pm on Thursday 26 November 2009.

Any enquires relating to the proposed local law can be directed to Mr Danny Luna, Corporate Services Director, on telephone 1300 BCOAST (226 278).

CASEY CITY COUNCIL

Notice is given that the Casey City Council has made 'Meeting Procedures and Use of the Common Seal Local Law (Further Amendment) Local Law' pursuant to the Local Government Act 1989 (the Act).

The purpose of the Local Law is set out as follows:

- A. amending Local Law No. 1 Meeting Procedures and Use of the Common Seal Local Law;
- B. regulating the conduct of meetings of Council, as required by section 91(1) of the Act;
- C. regulating and controlling the procedures regarding the conduct of meetings of Council; and
- D. providing for the administration of Council powers and functions.

The general purport of the Local Law is that it:

- amends the procedure for dealing with Notices of Motion, including allowing Supplementary Notices of Motion;
- amends the order of business at an Ordinary Council Meeting; and
- provides for a number of minor procedural amendments to Local Law No. 1.

A copy of the Local Law may be inspected at the Municipal Offices, Magid Drive, Narre Warren, or at the Customer Service Centre, Centro Cranbourne or Customer Service Centre, Amberly Park Drive, Narre Warren South.

> MIKE TYLER Chief Executive Officer

HIGH COUNTRY LIBRARY CORPORATION

Local Law No. 1

Meeting Procedures

Notice is given that at a meeting of the Board of High Country Library Corporation on 12 October 2009, the Board resolved to make a Local Law entitled 'Meeting Procedures' in accordance with Part 5 of the Local Government Act 1989. The purpose of the Local Law is to regulate:

- i) the use of the Corporation's Common Seal;
- ii) the election of the Chairperson of the Board; and
- iii) the proceedings of meetings of the Board of the Corporation and Committees of the Corporation.

A copy of the proposed Local Law can be obtained from the Corporation's branch libraries during normal library hours.

Any person affected by the proposed Local Law may make a written submission relating to the proposed Local Law under section 223 of the **Local Government Act 1989**. Submissions must be received by 27 November 2009. Persons making written submissions should clearly state whether they wish to be heard in support of their submission or not.

Submissions should be addressed to the Chief Executive Officer, High Country Library Corporation, 21 Docker Street, Wangaratta 3677, and lodged no later than 27 November 2009.

ELAINE RICHMOND Chief Executive Officer



Community Local Law

On 20 October 2009, Hobsons Bay City Council amended its Local Law known as the Hobsons Bay City Council 'Community Local Law'. The amendments are effective from 1 December 2009.

Purpose of the Local Law

• to provide a safe and healthy environment in which the residents of the municipal district enjoy a quality of life and use of municipal properties that meet the general expectations of the community;

- to prohibit, regulate and control activities which may be dangerous or unsafe or detrimental to the quality of life in the municipal district and behaviour which may be a nuisance or detrimental to health and safety or adverse to the enjoyment of municipal properties;
- to facilitate the provision of general public services, health and other community services, property services, recreational and cultural services, sale of goods and other services in a way which enhances the environment and quality of life in the municipal district; and
- to control nuisances and noise, odour and smoke emissions, and other discharges to the environment which may adversely affect the enjoyment of life, health, safety and welfare of persons within the municipal district.

General Purport of the Local Law

The changes provide for the following:

 Clause 38 – Unsightly Property and Clause 39 – Dangerous Land

Amended to allow Council Officers the power to enter a property to rectify an unlawful situation.

 Clauses 67, 68 and 69 Disposal of Waste Amended to control waste from commercial premises.

Amended to require the numbering of bins for all premises types.

Amended to prohibit bins obstructing footpaths.

• Clause 82 – Noise from Deliveries to Businesses

Amended to create an offence for the owner/ occupier of a business premises to allow noise associated with a delivery of goods to be audible in a residential premises during specified times.

 Clause 87 – Trees and Plants not to Obscure or Damage

Amended to create an offence for the owner/ occupier of a premises to allow any tree or plant to protrude at a height less than 3 metres from the level of the footpath or road so as to interfere with pedestrians or traffic.

• Clause 91, 92 and 93 – Vehicle Crossings Amended to control vehicles accessing properties without a properly constructed crossover. Amended to create an offence to enter land other than via a vehicle crossing.

Amended to create a requirement to obtain a permit for a temporary vehicle crossover.

- Clause 103 Occupation of Roads Amended to create an offence to modify a nature strip without a permit.
- Clause 113 and 114 Creates an offence to film (for commercial or non-personal purposes) on any council land without a permit.
- Clause 115 Display of Vehicles for Sale Amended to limit offences to display of vehicles on Council land and not roads.
- Clause 116(1) Outdoor Eating Facilities Amended to create an offence for operating contrary to the conditions of a permit.
- Clause 127 Regulation of Beach Waters Amended to control the activity of kite surfing by prohibiting the taking of a kite board onto the beach other than in a designated area.
- Penalties

Amended to link penalties for specific offences to Statutory Units rather than monetary amounts.

A copy of the amended Community Local Law may be inspected at or obtained from the Council office at 115 Civic Parade, Altona. Office hours are generally 8.00 am to 5.00 pm Monday to Friday. It may also be viewed on the Council's website, www.hobsonsbay.com.au

> BILL JABOOR Chief Executive Officer

HUME CITY COUNCIL

Notice of Intention to Make a Local Law

Notice is given pursuant to sections 119 and 223 of the **Local Government Act 1989** that the Hume City Council proposes to make a new Local Law to be known as the Governance Local Law -2009.

Purpose and general purport of the proposed Local Law is to:

- regulate and prohibit unauthorised use of the use of the Common Seal;
- provide that Council will adopt a Councillors' Code of Conduct to govern the conduct of Councillors, a Code of Good Governance to provide standards and guiding principles

for Councillors and a Code of Meeting Procedures to regulate the conduct of Council and Committee Meetings including public participation at meetings; and

• provide for penalties for not complying with a direction of the Mayor in accordance with the Code of Meeting Procedures.

Notice of Intention to make a:

- Code of Conduct;
- Code of Good Governance; and
- Code of Meeting Procedures.

Council intends to make the above codes to replace the existing codes of the same name and seeks public comment on the proposed codes.

A copy of the proposed Local Law and Codes can be obtained from the Council Customer Service Centres at 1079 Pascoe Vale Road, Broadmeadows, 36 Craigieburn Road West, Craigieburn and 59 Macedon Street, Sunbury or view on Council's website, www.hume.vic.gov.au

Any person may make a submission on the proposed Local Law and Codes to the Council. All submissions received by the Council on or before Friday 27 November 2009 will be considered in accordance with section 223(1) of the Local Government Act 1989, by a Committee of the Whole of Council.

If a person wishes to be heard in support of their submission they must include the request to be heard in the written submission and this will entitle them to appear in person, or by a person acting of their behalf, before a meeting of the Committee of the Whole of Council scheduled to be held on Monday 30 November 2009 commencing at 7.00 pm, in the Council Chamber, Hume Global Centre Broadmeadows, 1067 Pascoe Vale Road, Broadmeadows.

Written submissions should be marked 'Governance Local Law and Associated Codes' and addressed to the Chief Executive Officer, Hume City Council. The submissions can be posted to PO Box 119, Dallas, Victoria 3047 or delivered to any of Council's Customer Service Centres.

> DOMENIC ISOLA Chief Executive Officer



NOTICE UNDER SECTION 224A(2) OF THE LOCAL GOVERNMENT ACT 1989

Of Council Resolution to Prohibit and Restrict Possession and Consumption of Alcohol in Public Places within the City of Moreland

Notice is given under section 224A(2) of the Local Government Act 1989 ('the Act').

Clause 26 ('Clause 26') of the Moreland City Council General Local Law 2007 ('the Local Law') regulates the use, possession and consumption of alcohol.

At its meeting on 9 September 2009, in accordance with the provisions of Clause 26, Council resolved to:

- 1. prescribe that the consumption and possession of liquor is prohibited in all public places at all times within the boundaries of the City of Moreland; except
 - a) all parks and reserves in the City of Moreland, on weekends and all Victorian Public Holidays between the following times:
 - i. 11.00 am–6.00 pm Australian Eastern Standard Time;
 - ii. 11.00 am–10.00 pm Australian Eastern Daylight Savings Time; and
 - b) with the written consent of Council.
- 2. in accordance with section 224A of the Local Government Act 1989, authorise all members of the Victoria Police to enforce clause 26 of the Moreland City Council General Local Law 2007.

A copy of the Local Law and details of the Council resolution can be viewed online at www.moreland.vic.gov.au or inspected at, or obtained from, the Council Service Centres located at: Moreland Civic Centre, 90 Bell Street, Coburg; Brunswick Town Hall, 233 Sydney Road, Brunswick; and 796N Pascoe Vale Road, Glenroy.

Office hours are 8.30 am to 5.00 pm Monday to Friday, except public holidays.

PETER BROWN Chief Executive Officer



Road Management Act 2004

Adoption of Road Management Plan

In accordance with section 55 of the **Road Management Act 2004**, notice is hereby given that the Swan Hill Rural City Council, at its ordinary meeting of 20 October 2009, adopted an amended Road Management Plan.

The Plan sets out Council's standards in relation to inspection, maintenance and repair of municipal roads within the municipality, with regard to the type of road, the resources available and Council's policy and budgetary priorities.

Copies of Council's amended plan can be inspected or obtained from Council offices at 45 Splatt Street, Swan Hill; 72 Herbert Street, Robinvale; or accessed online at Council's website, www.swanhill.vic.gov.au

> DENNIS HOVENDEN Chief Executive Officer



Local Law No. 1 – 2005 Processes of Municipal Government (Meeting and Common Seal)

Notice is hereby given pursuant to section 119(3) of the Local Government Act 1989, that at its meeting on 6 October 2009, the Wellington Shire Council resolved to amend Local Law No.1 – 2005 Processes of Municipal Government (Meeting and Common Seal).

The purpose of this Local Law is to provide a mechanism to facilitate the good governance of the Shire, regulate and control the conduct of meetings, and provide a framework for the use of the Council Seal.

Copies of the Local Law are available at www.wellington.vic.gov.au or the Shire Service Centre at 70 Foster Street, Sale, during office hours from 8.30 am to 5.30 pm Monday to Friday.

> T. JOHNSON Chief Executive Officer



Road Management Act 2004

Notice of Proposed Amendment to Road Management Plan

In accordance with section 54(6) of the **Road Management Act (2004)** (Act), the Whitehorse City Council as the relevant road authority (Council) gives notice that it intends to amend its road management plan.

The purpose of the amendment is:

- to ensure that the standards in relation to, and the priorities to be given to, the construction, inspection, maintenance and repair of the roads and the classes of roads to which the road management plan applies are safe, efficient and appropriate for use by the community served by the Council;
- to improve the management system adopted by the Council in connection with its road management functions and its duty to inspect, maintain and repair public roads for which it is the coordinating road authority or the responsible road authority, based on policy and operational objectives and available resources; and
- to set more relevant and attainable standards and policies in relation to the discharge of the duties of the Council in the performance of its road management functions under the Act.

The general purport of the amendment is that:

- bicycle and off-road shared pathways in parks, reserves and ancillary areas will be subject to the road management plan;
- it will incorporate appropriate crossreferencing to the Council's Risk Management Policy and Strategy, the Council Plan made under the Local Government Act 1989 and other relevant policy documents;
- it will adopt revised road construction standards in order to reflect updated and revised drawings, specifications and procedures of the Council;
- to reflect current funding levels and resources, lower standards will be established (by

providing for less frequent inspections of a road and increasing the periods of time within which defects are to be repaired) in relation to roadways, pathways, road infrastructure and road-related infrastructure;

- it will provide for the determination of other standards dealing with administrative procedures within the Council, or changes of a machinery or declaratory nature, including changes consequential on a road ceasing to be, or becoming, a public road;
- it will provide for the determination of standards that deal with a road which has become a public road since the road management plan was originally made by the Council; and
- it will generally improve the manner in which the Council, utilising the road management plan as a policy document, carries out its road management functions.

The proposed amendment will apply to all of the roads, roadways, pathways, road infrastructure and road-related infrastructure and classes of roads, roadways, pathways, road infrastructure and road-related infrastructure within the municipal district of the Council for which the Council is the responsible road authority under the Act.

A copy of the proposed amendment may be inspected at or obtained from the Council's municipal offices, 379–397 Whitehorse Road, Nunawading 3131, or accessed on line by viewing the Council's Internet website at www. whitehorse.vic.gov.au and following the links.

Any person may make a submission on the proposed amendment to the Council by 5 pm on 27 November 2009.

Submissions must be in writing and addressed to the Manager Engineering and Environmental Services, Whitehorse City Council, Locked Bag 2, Nunawading DC, Victoria 3131, or delivered to the Council's municipal offices at the address referred to above.

Any enquiries about the proposed amendment can be directed to Mirjam Fabijanic on telephone 9262 6322 or email at mirjam. fabijanic@whitehorse.vic.gov.au

> NOELENE DUFF Chief Executive Officer

G 44 29 October 2009 2739

Planning and Environment Act 1987

BASS COAST PLANNING SCHEME

Notice of Preparation of Amendment

Amendment C110

Authorisation A01452

The Bass Coast Shire Council has prepared Amendment C110 to the Bass Coast Planning Scheme.

In accordance with section 8A(3) of the **Planning and Environment Act 1987**, the Minister for Planning authorised the Bass Coast Shire Council as planning authority to prepare the Amendment. The Minister also authorised the Bass Coast Shire Council to approve the Amendment under section 35B of the Act.

The land affected by the Amendment is 70 Cape Paterson–Inverloch Road, Inverloch (otherwise known as The RACV Inverloch Resort).

The Amendment proposes to rezone the land from Farming Zone to Special Use Zone Schedule 5.

You may inspect the Amendment, any documents that support the Amendment and the explanatory report about the Amendment at the following locations: at the office of the planning authority, Bass Coast Shire Council, free of charge during office hours; at the Bass Coast Shire Council website, www.basscoast.vic. gov.au; and at the Department of Planning and Community Development website www.dpcd. vic.gov.au/planning/publicinspection

Any person who may be affected by the Amendment may make a submission to the planning authority.

The closing date for submissions is 30 November 2009. A written submission must be sent to the Bass Coast Shire Council.

Creditors, next-of-kin and others having claims against the estate of any of the undermentioned deceased persons are required to send particulars of their claims to State Trustees Limited, ABN 68 064 593 148, 168 Exhibition Street, Melbourne, Victoria 3000, the personal representative, on or before 1 January 2010, after which date State Trustees Limited may convey or distribute the assets, having regard only to the claims of which State Trustees Limited then has notice.

- BLACKBURN, George William, late of 8 Short Street, Hampton East, Victoria 3188, who died on 30 March 2009.
- CONDON, Mavis Daphne, late of Ardmillan House, 84–98 Holmes Road, Moonee Ponds, Victoria 3039, retired, who died on 17 August 2009.
- READING, Alan, also known as Alan Bernard Reading, late of 139 Atherton Road, Oakleigh, Victoria 3166, who died on 11 August 2009.
- REDMOND, Kevin William, late of 1/57 McClelland Avenue, Lara, Victoria 3212, who died on 1 April 2009.
- ROWE, Jennifer Ellen, late of Bonbeach Aged Care Services, 440 Station Street, Bonbeach, Victoria 3196, who died on 12 July 2009.
- RUSSELL, Kathleen Muriel, late of 16 Nicol Avenue, Burnside, Victoria 3023, who died on 15 July 2009.
- Dated 23 October 2009

ROD SKILBECK Manager Executor and Trustee Services

Creditors, next-of-kin and others having claims against the estate of any of the undermentioned deceased persons are required to send particulars of their claims to State Trustees Limited, ABN 68 064 593 148, 168 Exhibition Street, Melbourne, Victoria 3000, the personal representative, on or before 30 December 2009, after which date State Trustees Limited may convey or distribute the assets, having regard only to the claims of which State Trustees Limited then has notice.

- BROWN, Walter Thomas, late of Unit 1, 22 Moodemere Street, Noble Park, Victoria 3174, who died on 3 October 2009.
- BURROWS, Claude Neil, late of Darley House Nursing Home, Banksia Street, Heidelberg West, Victoria 3081, pensioner, who died on 25 August 2009.
- JEFFREY, John Alan, late of Room 22, Knoxville Hostel, 428 Scoresby Road, Ferntree Gully, Victoria 3156, pensioner, who died on 8 August 2009.
- MURRAY, Alan Russell, late of Hope Aged Care, 34 Lux Way, Brunswick, Victoria 3056, retired, who died on 14 July 2009.

- O'BRIEN, Kenneth James, late of 3 Whim Place, Canadian, Victoria 3350, who died on 6 August 2009.
- ROWE, Norman Charles, late of Unit 1, 2 Strawbent Rise, Narre Warren, Victoria 3805, retired, who died on 4 August 2009.
- TAGLIONI, Gloria Michelina Josephine, also known as Gloria Taglione, late of Karana Hostel, 55 Walpole Street, Kew, Victoria 3101, pensioner, who died on 3 September 2009.
- Dated 21 October 2009

ROD SKILBECK Manager Executor and Trustee Services

Department of Treasury and Finance SALE OF CROWN LAND BY PUBLIC AUCTION On Friday 20 November 2009

at 12.30 pm on site

- **Reference:** F2005/00679.
- Address of Property: 2 Railway Avenue, Merbein.
- **Crown Description:** Crown Allotment 1, Section 4, Township and Parish of Merbein.
- **Terms of Sale:** 10% deposit, balance in 60 days or earlier by mutual agreement.

Area: 347 m².

- Officer Co-ordinating Sale: Andrew Martin, Land and Property Group, Commercial Division, Department of Treasury and Finance, 5/1 Treasury Place, Melbourne, Victoria 3002.
- Selling Agent: Collie & Tierney, 67 Lime Avenue, Mildura, Victoria 3500.

TIM HOLDING MP Minister for Finance, WorkCover and the Transport Accident Commission

Accident Towing Services Act 2007 ROADS CORPORATION

Tow Truck Application

Notice is hereby given that the following application will be considered by the Roads Corporation after 30 November 2009.

Notice of any objection to the granting of an application should be forwarded to reach the Director, Vehicle Management and Safety, Locked Bag 9000, Kew, Victoria 3101, not later than 26 November 2009.

It will not be necessary for interested parties to appear on the date specified, unless advised in writing.

Carlo Vidotto and Carjill Pty Ltd. Application for variation of conditions of tow truck licence numbers TOW474, TOW494, TOW496 and TOW696 which authorises the licensed vehicles to be managed, controlled and operated from a depot situated at 104 Dandenong Road, Frankston 3199 (depot 749), to change the depot address to 30–34 Moresby Avenue, Seaford 3198 (depot 850).

Dated 29 October 2009

DON HOGBEN Director Vehicle Management and Safety Road Safety and Network Access Roads Corporation

Adoption Act 1984

Under the functions and powers assigned to me by the Secretary to the Department of Human Services under section 8A(1) of the **Health Act 1958** in relation to section 5(2) of the **Adoption Act 1984**, I, Keith Smith, revoke approval of the following persons under section 5(1) and section 5(2) of the **Adoption Act 1984** as approved counsellors for the purposes of section 35 and section 87 of the **Adoption Act 1984**.

Names: Ms Carolyn Louise Poole and Ms Frances McAloon.

KEITH SMITH Manager Community Care Southern Metropolitan Region

Country Fire Authority Act 1958

DECLARATION OF FIRE DANGER PERIOD

In pursuance of the powers conferred by section 4 of the **Country Fire Authority Act 1958**, I, Mick Bourke, Chief Executive Officer of the Country Fire Authority, after consultation with the Secretary to the Department of Sustainability and Environment, hereby declare the following periods to be the Fire Danger Period in the municipal districts of the municipalities or parts of municipalities specified, commencing on the dates shown and, unless varied by subsequent declaration, ending at 0100 hours on 1 May 2010.

To commence from 0100 hours on 1 November 2009:

Colac Otway Shire

Corangamite Shire

MICK BOURKE Chief Executive Officer

Country Fire Authority Act 1958

DECLARATION OF FIRE DANGER PERIOD

In pursuance of the powers conferred by section 4 of the **Country Fire Authority Act 1958**, I, Mick Bourke, Chief Executive Officer of the Country Fire Authority, after consultation with the Secretary to the Department of Sustainability and Environment, hereby declare the following periods to be the Fire Danger Period in the municipal districts of the municipalities or parts of municipalities specified, commencing on the dates shown and, unless varied by subsequent declaration, ending at 0100 hours on 1 May 2010.

To commence from 0100 hours on 2 November 2009:

Swan Hill Rural City

Mildura Rural City

MICK BOURKE Chief Executive Officer

Land Acquisition and Compensation Act 1986

FORM 7	S. 21
	Reg. 16

Notice of Acquisition

Compulsory Acquisition of Interest in Land

The Minister for Environment and Climate Change, the Hon Gavin Jennings MLC (the Minister), declares that by this notice he acquires the following interest in the land described as Lot 211 on Plan of Subdivision 31246, contained in Certificate of Title Volume 8383 Folio 372.

Interest Acquired: That of Albert Victor Robinson and Eva Elizabeth Lundahl-Hegedus, and all other interests.

Published with the authority of the Minister. Dated 29 October 2009

For and on behalf of the Minister Signed SALLY BURGESS Acting Group Manager Public Land Services Department of Sustainability and Environment

Land Acquisition and Compensation Act 1986

FORM 7	S. 21
	Reg. 16

Notice of Acquisition

Compulsory Acquisition of Interest in Land

The Minister for Environment and Climate Change, the Hon Gavin Jennings MLC (the Minister), declares that by this notice he acquires the following interest in the land described as Lot 1 on Title Plan 176164V (formerly known as Lot 259 on Plan of Subdivision 13396), contained in Certificate of Title Volume 9173 Folio 612.

Interest Acquired: That of Ryszard Marian Baran and Carol Anne Baran, and all other interests.

Published with the authority of the Minister. Dated 29 October 2009

For and on behalf of the Minister Signed SALLY BURGESS Acting Group Manager Public Land Services Department of Sustainability and Environment

Land Acquisition and Compensation Act 1986

FORM 7	S. 21
	Reg. 16

Notice of Acquisition

Compulsory Acquisition of Interest in Land

The Southern and Eastern Integrated Transport Authority (SEITA) declares that by this notice it acquires the following interests in the land described as part of Lot 1 on Plan of Subdivision 110196 comprising 1.556 square metres and being part of the land contained in Certificate of Title Volume 9587 Folio 161 (shown as parcel 740 on Survey Plan 21919A):

Mornington Peninsula Electrics Pty Ltd, ACN 005 701 146 (as Registered Proprietor);

John Bell (as Occupant);

and all other interests.

Published with the authority of SEITA.

Dated 29 October 2009

For and on behalf of SEITA by its authorised officer Signed GREG HOLLAND Manager - Property

Land Acquisition and Compensation Act 1986

FORM 7	S. 21
	Reg. 16

Notice of Acquisition

Compulsory Acquisition of Interest in Land

The Southern and Eastern Integrated Transport Authority (SEITA) declares that by this notice it acquires the following interests in the land described as part of Lot D on Plan of Subdivision 404446G comprising 5.659 hectares and being part of the land contained in Certificate of Title Volume 10384 Folio 714 (shown as parcels 652 and 652D on Survey Plan 21916B):

Streetworks Pty Ltd, ACN 062 828 853 (as Registered Proprietor);

Helen Holmes (as Occupant);

and all other interests.

Published with the authority of SEITA.

Dated 29 October 2009

For and on behalf of SEITA by its authorised officer Signed GREG HOLLAND Manager - Property

Land Acquisition and Compensation Act 1986 FORM 7

S. 21

Reg. 16

Notice of Acquisition

Compulsory Acquisition of Interest in Land

The Southern and Eastern Integrated Transport Authority (SEITA) declares that by this notice it acquires the following interests in the land described as part of Lot 1 on Plan of Subdivision 203465N comprising 3.635 hectares and being part of the land contained

in Certificate of Title Volume 9686 Folio 211 (shown as parcel 701 on Survey Plan 21917B): Ross Tripodi (as Registered Proprietor);

Gaddi Pty Ltd, ACN 064 427 069 (as Registered Proprietor);

Michelle and Michael Steinmann (as Occupants);

and all other interests.

Published with the authority of SEITA.

Dated 29 October 2009

For and on behalf of SEITA by its authorised officer Signed GREG HOLLAND Manager – Property

Land Acquisition and Compensation Act 1986

FORM 7 S. 21 Reg. 16

Notice of Acquisition

Compulsory Acquisition of Interest in Land

The Southern and Eastern Integrated Transport Authority (SEITA) declares that by this notice it acquires the following interests in the land described as part of Lot 1 on Title Plan 597265Q comprising 2.885 hectares and being part of the land contained in Certificate of Title Volume 7079 Folio 697 (shown as parcels 651A, 651B and 651C on Survey Plan 21916B):

Christopher Bedelis and Eva Bedelis (as Registered Proprietors);

Helen Holmes (as Occupant);

and all other interests.

Published with the authority of SEITA.

Dated 29 October 2009

For and on behalf of SEITA by its authorised officer Signed GREG HOLLAND Manager – Property

INTERIM CREDITING RATE FOR STATE SUPERANNUATION FUND FROM 21 OCTOBER 2009

For the purposes of the sub-sections 46(1)and 58(1) of the **State Superannuation Act 1988**, sub-section 35(1) of the **Transport Superannuation Act 1988** and sub-section 37(1) of the **State Employees Retirement** **Benefits Act 1979**, the Emergency Services Superannuation Board has determined an annual rate of 0.00% to be applied as an interim crediting rate on exits on or after 21 October 2009.

MICHAEL DUNDON CEO

Subordinate Legislation Act 1994

NOTICE OF PREPARATION OF REGULATORY IMPACT STATEMENT

Charter of Human Rights and Responsibilities (Public Authorities) Regulations 2009

Notice is given in accordance with section 11 of the **Subordinate Legislation Act 1994** that a Regulatory Impact Statement (RIS) has been prepared to assess the impact of the proposed regulations.

Reason for and objectives of proposed statutory rule

Under the existing Charter of Human Rights and Responsibilities (Public Authorities) Interim Regulations 2008, the Adult Parole Board, the Youth Residential Board and the Youth Parole Board (the Boards) are declared not to be 'public authorities' for the purposes of the Charter of Human Rights and Responsibilities (the Charter). The effect of the Interim Regulations is to exempt the Boards from the operation of the Charter. The Interim Regulations expire on 29 December 2009; the problem that the proposed Regulations are designed to address is that immediate compliance with the Charter after that date will undermine the effective operation of the Boards.

The RIS assesses the costs and benefits of various alternatives and explains why the proposed Regulations are the preferred solution.

Summary of results of RIS

The RIS has concluded that the Boards should be exempted from the Charter for a further four-year period following the expiry of the existing Interim Regulations.

The proposed Regulations will declare the Boards not to be 'public authorities' for the purposes of the Charter from 28 December 2009 until 27 December 2013.

Availability of RIS

The RIS and draft Regulations can be obtained at www.justice.vic.gov.au or from the Human Rights Unit, Department of Justice, Level 24, 121 Exhibition Street, Melbourne, Victoria 3000.

Comments

Public comments or submissions can be made to the Human Rights Unit, Department of Justice, Level 24, 121 Exhibition Street, Melbourne, Victoria 3000. All comments must be made in writing, marked 'Parole Boards RIS' and received by 25 November 2009.

It should be noted that all comments and submissions received will be treated as public documents.

Water Act 1989

ESTABLISHMENT OF THE

ESKDALE WATER DISTRICT

Declaration 2009

I, Allan McPherson, Executive Director, Water Industry, Office of Water, Department of Sustainability and Environment, as the delegate of the Minister administering the **Water Act 1989**, make the following Declaration:

1. Citation

This Declaration is called the establishment of the Eskdale Water District Declaration 2009.

2. Authorising Provision

This Declaration is made under section 122T of the Water Act 1989.

3. Commencement

This Declaration takes effect from the date it is published in the Victoria Government Gazette.

4. Preliminary

The North East Region Water Corporation submitted the proposal for the establishment of the Eskdale Water District to the Minister on 29 September 2009. This proposal was approved under section 122S of the **Water Act 1989** as dated below.

5. Area of the Water District

The Eskdale Water District is created to include an area of land bounded by a red border on the Corporation's Map reference number ESK0001, a copy of which may be inspected at the office of the Corporation, situated at Level 1, 104 Hovell Street, Wodonga 3690.

Dated 22 October 2009

ALLAN McPHERSON Executive Director Water Industry Department of Sustainability and Environment (as delegate of the Minister)

Geographic Place Names Act 1998

NOTICE OF INTENTION TO REGISTER A GEOGRAPHIC NAME

The Registrar of Geographic Names hereby gives notice of intention to register the undermentioned place name(s) and/or amendments to the boundaries of the undermentioned localities. Any objections to the proposal(s) should be made in writing (stating the reasons therefor) and lodged with the Registrar within 30 days of publication of this notice. If no objections are lodged within this period, any newly proposed names will become the official names and/or any proposed locality boundary amendments will be registered in the Register of Geographic Names.

File No.	Naming Authority	Place Name	Location
LA/12/0031	East Gippsland Shire Council	Marlo, Newmerella and Corringle	As on version 4.8 of the plan showing the locality names and boundaries within the municipality. Copies of this plan may be inspected at the municipal offices or at the office of the Registrar of Geographic Names following registration.

Office of the Registrar of Geographic Names c/- **LAND** *VICTORIA* 17th Floor 570 Bourke Street Melbourne 3000

> JOHN E. TULLOCH Registrar of Geographic Names

Crown Land (Reserves) Act 1978

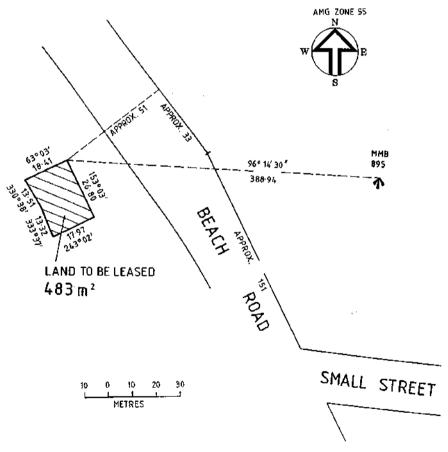
ORDER GIVING APPROVAL TO GRANT A LEASE UNDER SECTIONS 17D AND 17DA

Under sections 17D and 17DA of the **Crown Land (Reserves) Act 1978**, I, Gavin Jennings, Minister for Environment and Climate Change, being satisfied that there are special reasons which make the granting of a lease reasonable and appropriate in the particular circumstances and to do this will not be substantially detrimental to the use and enjoyment of any adjacent land reserved under the **Crown Land (Reserves) Act 1978**, approve the granting of a lease by the Bayside City Council for the purpose of a life saving club and associated activities over the area of Sandringham Beach Park described in the Schedule below and, in accordance with section 17D(3)(a) of the **Crown Land (Reserves) Act 1978**, state that –

- (a) there are special reasons which make granting a lease reasonable and appropriate in the particular circumstances; and
- (b) to do this will not be substantially detrimental to the use and enjoyment of any adjacent land reserved under the **Crown Land (Reserves) Act 1978**.

SCHEDULE

The land shown hatched on attached plan, being part of the land permanently reserved for Public Park by Order of the Governor in Council of 3 September 1888 (vide Government Gazette 7 September 1888 page 2783).





GAVIN JENNINGS MLC Minister for Environment and Climate Change

Fisheries Act 1995

FISHERIES NOTICE NO. 11/2009

I, Anthony Hurst, A/Executive Director Fisheries Victoria, as delegate of the Minister for Agriculture, make the following Fisheries Notice:

Dated 22 October 2009

ANTHONY HURST

A/Executive Director Fisheries Victoria

FISHERIES (SHRIMP) NOTICE NO. 11/2009

1. Title

This Notice may be cited as the Fisheries (Shrimp) Notice No. 11/2009.

2. Objectives

The objectives of this Notice are to set separate recreational catch limits for swimming shrimp (all species) and burrowing shrimp (all species including Bass yabby).

3. Authorising provision

This Notice is made under sections 68A and 152 of the Fisheries Act 1995 ('the Act').

4. Commencement

This Notice comes into operation on the 1 November 2009.

5. Catch limits

For the purposes of section 68A of the Act:

- (1) The catch limit with respect to the
 - (a) taking of swimming shrimp (all species) from Victorian waters; or
 - (b) possession of swimming shrimp (all species) in, on or next to Victorian waters –

is 0.5 litres.

- (2) The catch limit with respect to the -
 - (a) taking of burrowing shrimp (all species including Bass yabby) from Victorian waters; or
 - (b) possession of burrowing shrimp (all species including Bass yabby) in, on or next to Victorian waters –

is 100.

Note:

There are offences in sections 68A and 68B of the Act relating to taking or possessing fish in excess of the catch limit in this fisheries notice for that species of fish. Various penalties apply.

6. Exemption for commercial fishing

- (1) This fisheries notice does not apply to a person who takes or possesses fish of a species specified in the fisheries notice in a quantity in excess of the catch limit for that species of fish if
 - (a) the person
 - (i) is the holder of, or is acting on behalf of the holder of, an access licence authorising the taking and possession of that species of fish; and
 - (ii) takes or possesses the fish in accordance with the licence, the Act and these Regulations; or

- (b) the person
 - (i) is the holder of, or is acting on behalf of the holder of, an aquaculture licence authorising the hatching, rearing, breeding, growing or displaying of fish of that species; and
 - (ii) takes or possesses the fish in accordance with the licence, the Act and these Regulations; or
- (c) the person
 - (i) is the holder of, or is acting on behalf of the holder of, a general permit authorising the taking or possession of that species of fish in that quantity; and
 - (ii) takes or possesses the fish in accordance with the permit, the Act and these Regulations.
- (2) This fisheries notice does not apply to a person who possesses fish of a species specified in the fisheries notice in a quantity in excess of the catch limit for that species of fish, and which the person received from a person referred to in exemption (1).

7. Revocation

Unless sooner revoked, this Fisheries Notice will be automatically revoked 12 months after the day on which it comes into operation.

Private Agents Act 1966

NOTICE OF RECEIPT OF APPLICATIONS FOR LICENCES UNDER THE PROVISIONS OF THE **PRIVATE AGENTS ACT 1966 – 7494**

I, the undersigned, being the Registrar of the Magistrates' Court at Frankston, hereby give notice that applications, as under, have been lodged for hearing by the said Court on the date specified.

Any person desiring to object to any of such applications must:-

- (a) lodge with me a notice in the prescribed form of his/her objection and of the grounds thereof;
- (b) cause a copy of such notice to be served personally or by post upon the applicant at least three days before the hearing of the application; and
- (c) send or deliver
 - (i) where the objection is not made by the officer in charge of the police district in which the Court is situated a copy of the notice to such officer; and
 - (ii) where the objection is not made by the Registrar or Deputy Registrar a copy to the Registrar.

Full Name of Applicant or in the Case of a Firm or Corporation, of the Nominee	Name of Firm or Corporation	Address for Registration	Type of Licence	Date of Hearing
Clarrie Frederick Swan	Coastal Mercantile Pty Ltd	Level 1, Suite 10, 108–120 Young Street, Frankston	Commercial Sub-agents	1/12/2009

Dated at Frankston 20 October 2009

Health Professions Registration Act 2005

PSYCHOLOGISTS REGISTRATION BOARD OF VICTORIA

Schedule of Fees 2010

In accordance with section 140 of the Health Professions Registration Act 2005 (Vic.):

The Psychologists Registration Board of Victoria has fixed the following registration and other fees for the period 1 January 2010 to 31 December 2010.

The following fees are payable to the Board:

TYPE OF FEE	2010 FEE
Application for general registration	\$365
Application for provisional registration	\$180
Application for specific registration	\$365
Annual renewal of general registration	\$365
Application extension (continuous) of provisional registration	\$180
Annual renewal of non-practising registration	\$180
Late application for renewal of general registration	\$540
Application for general registration after a lapse in registration	\$540
Application and registration as a psychologist under the Mutual Recognition (Victoria) Act	\$365
Application and registration as a provisional psychologist under the Mutual Recognition (Victoria) Act	\$180
Certificate of Good Character	\$20
Registration certificate replacement (per copy)	\$20
Additional registration certificates (per copy)	\$20
Copy of the register	\$1,000
Extract of the register	\$50
Multiple extracts of the register – up to 20	\$300
Additional academic qualifications	\$100

Building Act 1993

DECLARATION BY MINISTER THAT PURSUANT TO SECTION 190 OF THE **BUILDING ACT 1993** THE BUILDING COMMISSION IS TO CARRY OUT THE FUNCTIONS OF A MUNICIPAL BUILDING SURVEYOR

Declaration

I, Justin Madden, Minister for Planning, and being the Minister responsible for the **Building** Act 1993 ('Act'), pursuant to section 190 of the Act, after having formed the opinion that it is in the public interest to do so, hereby declare that, in relation to the building work, building or land, for which Mr Albert Vivian Mitchell of Cairnlea, registered building practitioner number BS 1512, was appointed as a private building surveyor under the Act, as specified in Schedule 1, any or all of the functions of a municipal building surveyor under the Act and the Building Regulations 2006 are to be carried out by the Commission.

I declare that this Declaration also applies in relation to any other building work, building or land for which Mr Albert Vivian Mitchell of Cairnlea, registered building practitioner number BS 1074, was appointed as a private building surveyor under the Act which is not specified in Schedule 1 and in relation to which the Commission may carry out any or all of the functions of a municipal building surveyor.

I further declare that this Declaration remains in force until such time as it is varied or revoked by the Minister.

Dated 18 September 2009

JUSTIN MADDEN Minister for Planning

Site LOT Number	Site Street Number	Site Street	Site Suburb	Site Postcode
LOT 32	NO 97	FAWKNER STREET	ABERFELDIE	3040
LOT 118	NO 13	MAY STREET	ABERFELDIE	3040
LOT 279	NO 23	BEDFORD STREET	AIRPORT WEST	3042
	NO 2/47	BOWES AVENUE	AIRPORT WEST	3042
	NO 30	BOWES AVENUE	AIRPORT WEST	3042
LOT 292	NO 30	CRESWELL AVENUE	AIRPORT WEST	3042
	NO 43A	CRESWELL AVENUE	AIRPORT WEST	3042
LOT 45	NO 4	ETZEL STREET	AIRPORT WEST	3042
LOT 545	NO 80	MARSHALL ROAD	AIRPORT WEST	3042
LOT 579	NO 93	MOORE ROAD	AIRPORT WEST	3042
LOT 74	NO 41	NORTH STREET	AIRPORT WEST	3042
LOT 77	NO 47	NORTH STREET	AIRPORT WEST	3042
LOT 662	NO 137	VICTORY ROAD	AIRPORT WEST	3042
LOT 1-2-3	NO 9-11-13	VICTORY ROAD	AIRPORT WEST	3042
LOT 9	NO 11	BARCLAY STREET	ALBION	3020
LOT 102	NO 22	KEITH STREET	ALPHINGTON	3078
LOT 1	NO 58	GRIEVE PARADE	ALTONA	3018
	NO 5	HAMMOND STREET	ALTONA	3018
LOT 150	NO 26	KOOKABURRA STREET	ALTONA	3018
LOT 645	NO 11	MCINTYRE DRIVE	ALTONA	3018
LOT 27	NO 18	WREN STREET	ALTONA	3018
LOT 11	NO 10	CARRUTHERS COURT	ALTONA MEADOWS	3028
	NO 24	CRELLIN AVENUE SOUTH	ALTONA MEADOWS	3028
	NO 36	EDWARDS DRIVE	ALTONA MEADOWS	3028
LOT 256	NO 7	HUIA CLOSE	ALTONA MEADOWS	3028
LOT 172	NO 7	OCEAN COURT	ALTONA MEADOWS	3028
LOT 16	NO 17	REDDROP COURT	ALTONA MEADOWS	3028
LOT 1	NO 34	SOUTHWICK BOULEVARD	ALTONA MEADOWS	3028
LOT 880	NO 313	VICTORIA STREET	ALTONA MEADOWS	3028
LOT 468	NO 13	ANGUS AVENUE	ALTONA NORTH	3025
LOT 31	NO 14	EDWARD AVENUE	ALTONA NORTH	3025
LOT 1	NO 1\3	HUXTABLE AVENUE	ALTONA NORTH	3025
LOT 655	NO 2	MAXWELL AVENUE	ALTONA NORTH	3025
	NO 150	MCINTOSH ROAD	ALTONA NORTH	3025
LOT 20	NO 252	MILLERS ROAD	ALTONA NORTH	3025
LOT 543	NO 134	MILLS STREET	ALTONA NORTH	3025
LOT 86B	NO 335	MOUNT ROAD	ANAKIE	3221
LOT 1	NO 618	BALLARAT ROAD	ARDEER	3022
LOT 290	NO 106	MCLAUGHLIN STREET	ARDEER	3022
LOT 46 & 47	NO 41A	NICHOLSON PARADE	ARDEER	3022
LOT 11	NO 47	SUNHILL COURT	ARDEER	3022
LOT 301	NO 15	WEST STREET	ARDEER	3022
	NO 17	MYRNONG CRESCENT	ASCOT VALE	3032
LOT 1	NO 80	ORMOND ROAD	ASCOT VALE	3032
LOT 1	NO 2	RIVER AVENUE	ASCOT VALE	3032
LOT 333	NO 6	TOBRUK ROAD	ASHBURTON	3147

Site LOT Number	Site Street Number	Site Street	Site Suburb	Site Postcode
	NO 11	COLLYER COURT	ATTWOOD	3049
	NO 9	COLLYER COURT	ATTWOOD	3049
	NO 182	ERINBANK CRESCENT	ATTWOOD	3049
LOT 231	NO 2	FORBES COURT	ATTWOOD	3049
	NO 16	KINGS COLLEGE COURT	ATTWOOD	3049
LOT 84	NO 18	KINGS COLLEGE COURT	ATTWOOD	3049
LOT 49	NO 1	LLOYDS PLACE	ATTWOOD	3049
	NO 18	MADDINGLEY ROAD	ATTWOOD	3049
	NO 26	MADDINGLEY ROAD	ATTWOOD	3049
	NO 11	MARJON COURT	ATTWOOD	3049
LOT 72	NO 13	MARJON COURT	ATTWOOD	3049
	NO 39	STONEBRIDGE WAY	ATTWOOD	3049
LOT 156	NO 24	THREADNEEDLE STREET	ATTWOOD	3049
LOT 435	NO 12	TOLLKEEPERS PARADE	ATTWOOD	3049
	NO 2	TRUMPINGTON TERRACE	ATTWOOD	3049
LOT 12	NO 20	TRUMPINGTON TERRACE	ATTWOOD	3049
LOT 5	NO 6	TRUMPINGTON TERRACE	ATTWOOD	3049
LOT 1106	NO 26	WILLOWBANK WAY	ATTWOOD	3049
LOT 166	NO 18	ALEXANDER STREET	AVONDALE HEIGHTS	3034
LOT 141	NO 9	BRIGHTON COURT	AVONDALE HEIGHTS	3034
LOT 11	NO 33	BROWN STREET	AVONDALE HEIGHTS	3034
LOT 16	NO 1	CLIFT COURT	AVONDALE HEIGHTS	3034
LOT 36	NO 9	DAVIS AVENUE	AVONDALE HEIGHTS	3034
	NO 35	DOYLE STREET	AVONDALE HEIGHTS	3034
LOT 284	NO 56	INTERVALE DRIVE	AVONDALE HEIGHTS	3034
LOT 82	NO 11	JOHNSON STREET	AVONDALE HEIGHTS	3034
LOT 259	NO 25	LAKE STREET	AVONDALE HEIGHTS	3034
LOT 119	NO 13	MACEY AVENUE	AVONDALE HEIGHTS	3034
LOT 1	NO 113	NORTH ROAD	AVONDALE HEIGHTS	3034
LOT 307	NO 3	RAGLAN STREET	AVONDALE HEIGHTS	3034
	NO 53	THOMPSON STREET	AVONDALE HEIGHTS	3034
LOT 264	NO 18	WEYBURN PLACE	AVONDALE HEIGHTS	3034
LOT 205	NO 5	WINBROOK WAY	AVONDALE HEIGHTS	3034
LOT 50	NO 5	AUGUSTA PLACE	BACCHUS MARSH	3340
LOT 106	NO 7	CORREA COURT	BACCHUS MARSH	3340
LOT 9		COTTON COURT	BACCHUS MARSH	3340
LOT 61	NO 15	EGAN COURT	BACCHUS MARSH	3340
LOT 6	NO 43	GISBOURNE ROAD	BACCHUS MARSH	3340
LOT 76	NO 11	GOODENIA COURT	BACCHUS MARSH	3340
LOT 79		HOLTS LANE	BACCHUS MARSH	3340
LOT 186	NO 1	JEFFREYS COURT	BACCHUS MARSH	3340
LOT 2	NO 21	LERDERDERG STREET	BACCHUS MARSH	3340
LOT 10	NO 16	MCFARLAND STREET	BACCHUS MARSH	3340
LOT 71	NO 3	PIKE PLACE	BACCHUS MARSH	3340
LOT 18	NO 18/17	PILMER STREET	BACCHUS MARSH	3340
LOT 89	NO 10/17	RIVERSDALE CRESCENT	BACCHUS MARSH	3340
LOT 24	1.00	RIVERVIEW DRIVE	BACCHUS MARSH	3340

Site LOT Number	Site Street Number	Site Street	Site Suburb	Site Postcode
LOT 122	NO 3	SETON WAY	BACCHUS MARSH	3340
LOT 58	NO 41	SILVERDALE DRIVE	BACCHUS MARSH	3340
LOT 5	NO 3	SIMPSON STREET	BACCHUS MARSH	3340
LOT 59	NO 85	UNDERBANK BOULEVARD	BACCHUS MARSH	3340
LOT 10		WITTICK STREET	BACCHUS MARSH	3340
LOT 9	NO 4	ATKINSON STREET	BALLAN	3342
LOT 2	NO 13	BALLAN–GREENDALE ROAD	BALLAN	3342
LOT 2		COLES LANE	BALLAN	3342
LOT 2	NO 125	BALWYN ROAD	BALWYN	3103
	NO 3\-30	JURANG STREET	BALWYN	3103
LOT 51	NO 8	ILLAWARRA ROAD	BALWYN NORTH	3104
LOT 56	NO 58	URSA STREET	BALWYN NORTH	3104
LOT 28	NO 22	WILLIS STREET	BALWYN NORTH	3104
LOT 100	NO 30	KAROADINIA DRIVE	BELL POST HILL	3215
LOT 1	NO 6	TALBOT AVENUE	BENTLEIGH	3204
LOT 59	NO 19	WINDSOR AVENUE	BENTLEIGH	3204
LOT 1	NO 13	ANARTH ROAD	BENTLEIGH EAST	3165
LOT 23	NO 42	GARDINER STREET	BERWICK	3806
LOT 770	NO 6	LAWRENCE DRIVE	BERWICK	3806
LOT 10	NO 28	GENTLE ANNIE DRIVE	BLIND BIGHT	3980
LOT 18	NO 27	MACQUARIE CIRCLE	BRAESIDE	3195
LOT 486	NO 29	CARLTON STREET	BRAYBROOK	3019
LOT 62	NO 1	JADE COURT	BRAYBROOK	3019
LOT 149	NO 32	LILY STREET	BRAYBROOK	3019
LOT 66	NO 19	MARGARET CRESCENT	BRAYBROOK	3019
LOT 37	NO 43	MELON STREET	BRAYBROOK	3019
LOT 117	NO 5	MELROSE STREET	BRAYBROOK	3019
LOT 22	NO 15	STORES COURT	BRAYBROOK	3019
LOT 31	NO 10	WEST CENTRAL PARK AVENUE	BRAYBROOK	3019
LOT 88	NO 18	WINJEEL COURT	BRAYBROOK	3019
	NO 11	BREWER ROAD	BRIGHTON EAST	3187
	NO 13	CAPESTHORNE DRIVE	BRIMBANK GARDENS	3030
	NO 18	ACADEMY DRIVE	BROADMEADOWS	3047
LOT 152	NO 65	ACADEMY DRIVE	BROADMEADOWS	3047
LOT 10	NO 387	BARRY ROAD	BROADMEADOWS	3047
	NO 45	BLAIR STREET	BROADMEADOWS	3047
LOT 122	NO 45A	BLAIR STREET	BROADMEADOWS	3047
	NO 3	BOGONG COURT	BROADMEADOWS	3047
	NO 8	BOGONG COURT	BROADMEADOWS	3047
	NO 213	CAMP ROAD	BROADMEADOWS	3047
LOT 566	NO 314	CAMP ROAD	BROADMEADOWS	3047
	NO 318	CAMP ROAD	BROADMEADOWS	3047
	NO 426	CAMP ROAD	BROADMEADOWS	3047
LOT 562	NO 426	CAMP ROAD	BROADMEADOWS	3047
LOT 5	NO 10	COLIN COURT	BROADMEADOWS	3047

Site LOT Number	Site Street Number	Site Street	Site Suburb	Site Postcode
LOT 179	NO 17	COLUMBIA COURT	BROADMEADOWS	3047
LOT 79	NO 4	COOPER STREET	BROADMEADOWS	3047
LOT 151	NO 5	COOPER STREET	BROADMEADOWS	3047
	NO 6	COPE PLACE	BROADMEADOWS	3047
	NO 140	CUTHBERTH STREET	BROADMEADOWS	3047
	NO 32	ELECTRIC STREET	BROADMEADOWS	3047
	NO 68	ELECTRIC STREET	BROADMEADOWS	3047
	NO 56	GERBERT STREET	BROADMEADOWS	3047
	NO 166	GRAHAM STREET	BROADMEADOWS	3047
	NO 12	JENSEN ROAD	BROADMEADOWS	3047
LOT 317	NO 1	KATUNDGA CRESCENT	BROADMEADOWS	3047
LOT Shop 891–896	NO 45-55	KING STREET	BROADMEADOWS	3047
LOT 1	NO 85-87	KING STREET	BROADMEADOWS	3047
LOT 160	NO 115	KITCHENER STREET	BROADMEADOWS	3047
LOT 683	NO 101	LAHINCH STREET	BROADMEADOWS	3047
LOT 669	NO 86	LAHINCH STREET	BROADMEADOWS	3047
	NO 7	LONDON ROAD	BROADMEADOWS	3047
LOT 554	NO 11	MARTELL STREET	BROADMEADOWS	3047
	NO 13	MERRICKS STREET	BROADMEADOWS	3047
LOT 95	NO 13	MERRICKS STREET	BROADMEADOWS	3047
LOT 766	NO 6	ORTOLAN AVENUE	BROADMEADOWS	3047
	NO 5	PRINCETON PLACE	BROADMEADOWS	3047
LOT 483	NO 4	RYE STREET	BROADMEADOWS	3047
	NO 10	SEYMOUR STREET	BROADMEADOWS	3047
LOT 559	NO 11	STANHOPE STREET	BROADMEADOWS	3047
	NO 11	STANHOPE STREET	BROADMEADOWS	3047
LOT 976	NO 5	TALGARNO STREET	BROADMEADOWS	3047
	NO 3	TAWONGA STREET	BROADMEADOWS	3047
	NO 3	TIMBOON CRESCENT	BROADMEADOWS	3047
	NO 166	WIDFORD STREET	BROADMEADOWS	3047
	NO 225	WIDFORD STREET	BROADMEADOWS	3047
	NO 225	WIDFORD STREET	BROADMEADOWS	3047
	NO 14	WINCHESTER WAY	BROADMEADOWS	3047
LOT 99		WINCHESTER WAY	BROADMEADOWS	3047
LOT 118	NO 16	IRONBARK WAY	BROOKFIELD	3338
LOT 248	NO 36	IRONBARK WAY	BROOKFIELD	3338
	NO 3	MANNA GUM COURT	BROOKFIELD	3338
LOT 308		MANNAGUM COURT	BROOKFIELD	3338
LOT 97	NO 2	RUNNYMEADE LANE	BROOKFIELD	3338
LOT 100	NO 38	SPRINGBANK WAY	BROOKFIELD	3338
LOT 5178	NO 16	STANLEY CRESCENT	BROOKFIELD	3338
LOT 138	NO 68	CORRIGAN AVENUE	BROOKLYN	3012
LOT 86 & 87	NO 579	GEELONG ROAD	BROOKLYN	3012
	NO 54	MILLERS ROAD	BROOKLYN	3012
LOT 205	NO 30	STENHOUSE AVENUE	BROOKLYN	3012
LOT 1	NO 235	ALBION STREET	BRUNSWICK	3056

Site LOT Number	Site Street Number	Site Street	Site Suburb	Site Postcode
LOT 5	NO 200	BRUNSWICK ROAD	BRUNSWICK	3056
LOT 2	NO 30	CHARLES STREET	BRUNSWICK	3056
LOT 1	NO 5	ECKERSALL STREET	BRUNSWICK	3056
	NO 7	EDMENDS STREET	BRUNSWICK	3056
LOT 5	NO 5/21-25	GEORGE STREET	BRUNSWICK	3056
LOT 62	NO 1	HALL STREET	BRUNSWICK	3056
LOT 1	NO 14	MURDOCK STREET	BRUNSWICK	3056
LOT 1 & 2	NO 57	SHAMROCK STREET	BRUNSWICK	3056
	NO 22	WARBURTON STREET	BRUNSWICK	3056
	NO 129	BARKLY STREET	BRUNSWICK EAST	3057
LOT 1	NO 173	BLYTH STREET	BRUNSWICK EAST	3057
LOT 79	NO 61	KING STREET	BRUNSWICK EAST	3057
LOT SHOP 2	NO 99	LYGON STREET	BRUNSWICK EAST	3057
201 51101 2	NO 3	BAKERS PARADE	BRUNSWICK WEST	3055
LOT 2	NO 472	BRUNSWICK ROAD	BRUNSWICK WEST	3055
LOT 1	NO 74	BURNELL STREET	BRUNSWICK WEST	3055
LOT 8	NO 14	MARION AVENUE	BRUNSWICK WEST	3055
LOT 54	NO 185	MELVILLE ROAD	BRUNSWICK WEST	3055
LOT 25	NO 105	MOULE STREET	BRUNSWICK WEST	3055
LOT 54	NO 23	NEWMAN STREET	BRUNSWICK WEST	3055
LO1 34	NO 10	SHAMROCK STREET	BRUNSWICK WEST	3055
LOT 1	NO 10 NO 12	SHAMROCK STREET	BRUNSWICK WEST	3055
LOT 1	NO 12 NO 11	THISTLE STREET	BRUNSWICK WEST	3055
LOT 1	NO 11 NO 43	WAXMAN PARADE	BRUNSWICK WEST	3055
LOT 1	NO 43	WHITBY STREET	BRUNSWICK WEST	3055
	NO 49	BOURKE STREET	BULLA	3428
LOT 1	NO 157–159	BULLA ROAD	BULLA	3428
LOT 1	NO 44	BULLA ROAD	BULLA	3428
	NO 62	BULLA ROAD	BULLA	3428
	NO 155	BULLA–DIGGERS REST ROAD	BULLA	3428
LOT 280		LOEMANS ROAD	BULLA	3428
LOT 1	NO 14	TRAP STREET	BULLA	3428
	NO 5	ALFREDA AVENUE	BULLEEN	3105
LOT 49	NO 9	AMBERLEY COURT	BULLEEN	3105
LOT 2	NO 1	BIRRARUNG COURT	BULLEEN	3105
LOT 82	NO 9	KAMPMAN STREET	BULLEEN	3105
	NO 12	BALMORAL AVENUE	BUNDOORA	3083
LOT 291	NO 1	BARRIMAL WAY	BUNDOORA	3083
LOT 296		BARRIMAL WAY	BUNDOORA	3083
LOT 39	NO 16	BOADLE ROAD	BUNDOORA	3083
LOT 116	NO 39	BOADLE ROAD	BUNDOORA	3083
LOT 608	NO 102	BRAMBLE CRESCENT	BUNDOORA	3083
LOT 65	NO 18	DOIDGE STREET	BUNDOORA	3083
LOT 43	NO 127	EDMUND RISE	BUNDOORA	3083
LOT 69		GREENSTONE PLACE	BUNDOORA	3083
LOT 801		KELTY TERRACE	BUNDOORA	3083

Site LOT Number	Site Street Number	Site Street	Site Suburb	Site Postcode
LOT 158		LELEAN CLOSE	BUNDOORA	3083
LOT 30	NO 25	LENNOX CRESCENT	BUNDOORA	3083
LOT 228	NO 8	MACULATA GROVE	BUNDOORA	3083
LOT 89	NO 27	MAT RUSH AVENUE	BUNDOORA	3083
LOT 112	NO 8	MERLEWOOD COURT	BUNDOORA	3083
LOT 77	NO 17	OXFORD DRIVE	BUNDOORA	3083
LOT 728	NO 19	ROBUSTA AVENUE	BUNDOORA	3083
LOT 271	NO 8	SHAKESPEARE DRIVE	BUNDOORA	3083
LOT 1044	NO 15	SUNDEW STREET	BUNDOORA	3083
LOT 55	NO 6	TAMARA COURT	BUNDOORA	3083
LOT 1135	NO 116	ARBOUR BOULEVARD	BURNSIDE	3023
LOT 369		BATMAN STREET	BURNSIDE	3023
LOT 815	NO 8	BIMBADEEN STREET	BURNSIDE	3023
LOT 984		BINALONG COURT	BURNSIDE	3023
LOT 217	NO 16	BRUCE STREET	BURNSIDE	3023
LOT 213	NO 8	BRUCE STREET	BURNSIDE	3023
LOT 703		CARINYA BOULEVARD	BURNSIDE	3023
	NO 5	CENTENNIAL PLACE	BURNSIDE	3023
	NO 38	CHIFLEY CIRCUIT	BURNSIDE	3023
LOT 31	110 20	CHIFLEY CIRCUIT	BURNSIDE	3023
LOT 893	NO 9	COROWA CRESCENT	BURNSIDE	3023
201000	NO 12	CUNNINGHAM CHASE	BURNSIDE	3023
LOT 87		DEAKIN GROVE	BURNSIDE	3023
LOT 90		DEAKIN GROVE	BURNSIDE	3023
LOT 408		LAWSON PLACE	BURNSIDE	3023
LOT 102		LYONS AVENUE	BURNSIDE	3023
LOT 220		LYONS AVENUE	BURNSIDE	3023
LOT 719		MIKAYLA COURT	BURNSIDE	3023
LOT 1023		MILLPORT DRIVE	BURNSIDE	3023
LOT 491	NO 9	MONEGHETTI PLACE	BURNSIDE	3023
LOT 922	NO 8	NAROOMA AVENUE	BURNSIDE	3023
LOT 926	NO 4	PILBARA AVENUE	BURNSIDE	3023
LOT 1174	NO 14	SULLIVAN TERRACE	BURNSIDE	3023
L01 11/4	NO 56	TENTERFIELD DRIVE	BURNSIDE	3023
LOT 16		WATTLETREE COURT	BURNSIDE	3023
LOT 922		WEST HIGHLAND DRIVE	BURNSIDE	3023
LOT 923		WEST HIGHLAND DRIVE	BURNSIDE	3023
LOT 8	NO 163	WESTWOOD DRIVE	BURNSIDE	3023
LOT 1082	NO 295	WESTWOOD DRIVE	BURNSIDE	3023
LOT 752	110 200	WYLIE CIRCUIT	BURNSIDE	3023
LOT 753		WYLIE CIRCUIT	BURNSIDE	3023
LOT 803	NO 5	YALLAMBEE PLACE	BURNSIDE	3023
LOT 605	NO 13	ASHBRIDGE COURT	BURNSIDE HEIGHTS	3023
LOT 223	NO 13	COMO AVENUE	BURNSIDE HEIGHTS	3023
LOT 223	NO 23	CONNOR DRIVE	BURNSIDE HEIGHTS	3023
LOT 965		CONNOR DRIVE	BURNSIDE HEIGHTS	3023
LOT 632		CUNNINGHAM CHASE	BURNSIDE HEIGHTS	3023

Site LOT Number	Site Street Number	Site Street	Site Suburb	Site Postcode
LOT 648		CUNNINGHAM CHASE	BURNSIDE HEIGHTS	3023
LOT 649		CUNNINGHAM CHASE	BURNSIDE HEIGHTS	3023
LOT 457	NO 22	INVERELL STREET	BURNSIDE HEIGHTS	3023
LOT 436		IRONBARK GROVE	BURNSIDE HEIGHTS	3023
LOT 670		IRONBARK GROVE	BURNSIDE HEIGHTS	3023
LOT 673		IRONBARK GROVE	BURNSIDE HEIGHTS	3023
LOT 674		IRONBARK GROVE	BURNSIDE HEIGHTS	3023
LOT 52		KATRINA DRIVE	BURNSIDE HEIGHTS	3023
LOT 94	NO 7	KEN JAMES PLACE	BURNSIDE HEIGHTS	3023
LOT 710		LEICHARDT AVENUE	BURNSIDE HEIGHTS	3023
LOT 721		LEICHARDT AVENUE	BURNSIDE HEIGHTS	3023
LOT 722		LEICHARDT AVENUE	BURNSIDE HEIGHTS	3023
LOT 724		LEICHARDT AVENUE	BURNSIDE HEIGHTS	3023
LOT 725		LEICHARDT AVENUE	BURNSIDE HEIGHTS	3023
LOT 726		LEICHARDT AVENUE	BURNSIDE HEIGHTS	3023
LOT 727		LEICHARDT AVENUE	BURNSIDE HEIGHTS	3023
LOT 728		LEICHARDT AVENUE	BURNSIDE HEIGHTS	3023
LOT 723		LEICHARDT AVENUE	BURNSIDE HEIGHTS	3023
LOT 18	NO 6	MANNY PAUL CIRCUIT	BURNSIDE HEIGHTS	3023
LOT 562	NO 17	REDBOX CRESCENT	BURNSIDE HEIGHTS	3023
LOT 566		REDBOX CRESCENT	BURNSIDE HEIGHTS	3023
LOT 568		REDBOX CRESCENT	BURNSIDE HEIGHTS	3023
LOT 567		REDBOX CRESCENT	BURNSIDE HEIGHTS	3023
LOT 771	NO 25	STANTHORP STREET	BURNSIDE HEIGHTS	3023
LOT 298	NO 63	TENTERFIELD DRIVE	BURNSIDE HEIGHTS	3023
LOT 209		TENTERFIELD DRIVE	BURNSIDE HEIGHTS	3023
LOT 355		WATERSIDE DRIVE	BURNSIDE HEIGHTS	3023
LOT 701		WILKINS CRESCENT	BURNSIDE HEIGHTS	3023
LOT 791		WILKINS CRESCENT	BURNSIDE HEIGHTS	3023
LOT 792		WILKINS CRESCENT	BURNSIDE HEIGHTS	3023
LOT 796		WILKINS CRESCENT	BURNSIDE HEIGHTS	3023
LOT 510	NO 23	WILLS TERRACE	BURNSIDE HEIGHTS	3023
LOT 790		WYLIE AVENUE	BURNSIDE HEIGHTS	3023
LOT 741		WYLIE CIRCUIT	BURNSIDE HEIGHTS	3023
LOT 784		WYLIE CIRCUIT	BURNSIDE HEIGHTS	3023
LOT 1750	NO 52	BROOKGLAN BOULEVARDD	CAIRNLEA	3023
LOT 1821	NO 219	CAIRNLEA DRIVE	CAIRNLEA	3023
LOT 1993	NO 62	CAIRNLEA DRIVE	CAIRNLEA	3023
LOT 1587	110 02	COCHRANE STREET	CAIRNLEA	3023
LOT 1472	NO 2	ELFORD COURT	CAIRNLEA	3023
LOT 2910	NO 12	FADDIE STREET	CAIRNLEA	3023
LOT 1019	NO 37	HOMEBUSH ROAD	CAIRNLEA	3023
LOT 1395	NO 17	KIAMA PLACE	CAIRNLEA	3023
LOT 1393	NO 17	KIAMA PLACE	CAIRNLEA	3023
LOT 2333	NO 18	LAKEWOOD BOULEVARD	CAIRNLEA	3023
201 2000	NO 23	MINVI TERRACE	CAIRNLEA	3023
LOT 1070	NO 23	SALTMARSH PLACE	CAIRNLEA	3023

Site LOT Number	Site Street Number	Site Street	Site Suburb	Site Postcode
LOT 1895	NO 12	SHEARWATER COURT	CAIRNLEA	3023
LOT 2058	NO 1	SUNNYSIDE WAY	CAIRNLEA	3023
LOT 23	NO 9	TUSSOCK GROVE	CAIRNLEA	3023
LOT 89	NO 27	VICTORIA STREET	CAIRNLEA	3023
	NO 150	HIGHFIELD ROAD	CAMBERWELL	3124
	NO 1	AMCOR WAY	CAMPBELLFIELD	3061
	NO 337	BARRY ROAD	CAMPBELLFIELD	3061
	NO 357	BARRY ROAD	CAMPBELLFIELD	3061
LOT 13	NO 82	BARRY ROAD	CAMPBELLFIELD	3061
LOT 97	NO 42	BLACKWOOD CRESCENT	CAMPBELLFIELD	3061
	NO 44	BLACKWOOD CRESCENT	CAMPBELLFIELD	3061
LOT 81	NO 19	CAMPBELL STREET	CAMPBELLFIELD	3061
LOT 32	NO 1	FODEN AVENUE	CAMPBELLFIELD	3061
LOT 22	NO 61B	GENTLES AVENUE	CAMPBELLFIELD	3061
	NO 71	GENTLES AVENUE	CAMPBELLFIELD	3061
LOT 17	NO 56	MASON STREET	CAMPBELLFIELD	3061
	NO 91	MASON STREET	CAMPBELLFIELD	3061
	NO 43	RUSSELL STREET	CAMPBELLFIELD	3061
LOT 11	NO 59	RUSSELL STREET	CAMPBELLFIELD	3061
-	NO 69	SYCAMORE CRESCENT	CAMPBELLFIELD	3061
LOT 2	NO 119	MONT ALBERT ROAD	CANTERBURY	3126
LOT 551		ALPINE GARDENS	CAROLINE SPRINGS	3023
	NO 17	ASHBY LANE	CAROLINE SPRINGS	3023
LOT 234		ASTHIMA WAY	CAROLINE SPRINGS	3023
LOT 367		BARLOW CLOSE	CAROLINE SPRINGS	3023
LOT 95		BARRINGTON CIRCUIT	CAROLINE SPRINGS	3023
LOT 181	NO 25	BLENHEIM WAY	CAROLINE SPRINGS	3023
LOT 27	NO 21	BOTANICAL DRIVE	CAROLINE SPRINGS	3023
LOT 85	NO 59	BOTANICAL DRIVE	CAROLINE SPRINGS	3023
LOT 46	NO 9	BOTANICAL DRIVE	CAROLINE SPRINGS	3023
LOT 26		BOTANICAL DRIVE	CAROLINE SPRINGS	3023
LOT 28		BOTANICAL DRIVE	CAROLINE SPRINGS	3023
LOT 781		BUCKLEY WAY	CAROLINE SPRINGS	3023
LOT 161		CAESIA PLACE	CAROLINE SPRINGS	3023
LOT s13	NO 242	CAROLINE SPRINGS	CAROLINE SPRINGS	3023
		BOULEVARD		
LOT 545		CASSAN WAY	CAROLINE SPRINGS	3023
LOT 570		CASSAN WAY	CAROLINE SPRINGS	3023
LOT 348	NO 21	CASTLEMAINE WAY	CAROLINE SPRINGS	3023
LOT 611		CLARENDON WYND	CAROLINE SPRINGS	3023
LOT 612		CLARENDON WYND	CAROLINE SPRINGS	3023
LOT 694		CLARENDON WYND	CAROLINE SPRINGS	3023
LOT 653		CLARENDON WYND	CAROLINE SPRINGS	3029
LOT 607		CLEMENTSON DRIVE	CAROLINE SPRINGS	3023
LOT 456		COBBLESTONE GREEN	CAROLINE SPRINGS	3023
LOT 75		CONDAMINE TERRACE	CAROLINE SPRINGS	3023
LOT 76		CONDAMINE TERRACE	CAROLINE SPRINGS	3023

Site LOT Number	Site Street Number	Site Street	Site Suburb	Site Postcode
LOT 224		CONDER PLACE	CAROLINE SPRINGS	3023
LOT 421		DAINTREE RETREAT	CAROLINE SPRINGS	3023
LOT 422		DAINTREE RETREAT	CAROLINE SPRINGS	3023
LOT 5		DICKERSON WAY	CAROLINE SPRINGS	3023
LOT 233	NO 32	DOBELL CRESCENT	CAROLINE SPRINGS	3023
LOT 495		DUNEIRA GROVE	CAROLINE SPRINGS	3023
LOT 496		DUNEIRA GROVE	CAROLINE SPRINGS	3023
LOT 750	NO 37	DUNSTALL GARDENS	CAROLINE SPRINGS	3023
LOT 740	NO 24	EDGBASTON PARADE	CAROLINE SPRINGS	3023
LOT 575		FOREST GLADE WAY	CAROLINE SPRINGS	3023
LOT 578		FOREST GLADE WAY	CAROLINE SPRINGS	3023
LOT 42	NO 4	GARDENIA WAY	CAROLINE SPRINGS	3023
LOT 43		GARDENIA WAY	CAROLINE SPRINGS	3023
LOT 381		GILL PLACE	CAROLINE SPRINGS	3023
	NO 12	GISBORNE WAY	CAROLINE SPRINGS	3023
LOT 198		GISBORNE WAY	CAROLINE SPRINGS	3023
LOT 551		GLENMAGGIE CHASE	CAROLINE SPRINGS	3023
LOT 419	NO 9	HASCOMBE DRIVE	CAROLINE SPRINGS	3023
LOT 318		HEATON COURT	CAROLINE SPRINGS	3023
LOT 319		HEATON COURT	CAROLINE SPRINGS	3023
LOT 677		HIGHBURY CLOSE	CAROLINE SPRINGS	3023
LOT 681		HIGHBURY CLOSE	CAROLINE SPRINGS	3023
201001	NO 3	HUGHES AVENUE	CAROLINE SPRINGS	3023
LOT 79	NO 9	HUGHES AVENUE	CAROLINE SPRINGS	3023
LOT 779	NO 3	HUNTS CROSS WAY	CAROLINE SPRINGS	3023
LOT 787		HUNTS CROSS WAY	CAROLINE SPRINGS	3023
LOT 790		HUNTS CROSS WAY	CAROLINE SPRINGS	3023
LOT 824		HUNTS CROSS WAY	CAROLINE SPRINGS	3023
LOT 797		HUNTS WAY	CAROLINE SPRINGS	3023
LOT 490	NO 22	KOOYONG WAY	CAROLINE SPRINGS	3023
LOT 509	110 22	KOOYONG WAY	CAROLINE SPRINGS	3023
LOT 110		KOROROIT APPROACH	CAROLINE SPRINGS	3023
LOT 119		KOROROIT APPROACH	CAROLINE SPRINGS	3023
LOT 18		KOSCIUSZKO PLACE	CAROLINE SPRINGS	3023
LOT 267	NO 7	LAKE EYRE PLACE	CAROLINE SPRINGS	3023
LOT 210	NO 21	LAMBERTIA LOOP	CAROLINE SPRINGS	3023
LOT 210	NO 21	LINLITHGOW PARADE	CAROLINE SPRINGS	3023
LOT 448		MARANOA GROVE	CAROLINE SPRINGS	3023
LOT 598		MCCUBBIN WAY	CAROLINE SPRINGS	3023
LOT 782	NO 3	MERSEY LANE	CAROLINE SPRINGS	3023
LOT 782 LOT 783	NO 5	MERSEY LANE	CAROLINE SPRINGS	3023
LOT 783	NO 8	MORWELL GARDENS	CAROLINE SPRINGS	3023
LOT 588		MORWELL GARDENS	CAROLINE SPRINGS	3023
LOT 588 LOT 648		MORWELL GARDENS	CAROLINE SPRINGS	3023
LOT 532		MOUNT WAY	CAROLINE SPRINGS	3023
LOT 532			CAROLINE SPRINGS	3023
LOT 536 LOT 273	NO 4	MOUNT WAY NETHERTON PLACE	CAROLINE SPRINGS	3023

Site LOT Number	Site Street Number	Site Street	Site Suburb	Site Postcode
LOT 283		NETHERTON PLACE	CAROLINE SPRINGS	3023
LOT 514		NULLARBOR PLACE	CAROLINE SPRINGS	3023
LOT 517	NO 13	NULLARBOR PLACE	CAROLINE SPRINGS	3023
LOT 513		NULLARBOR PLACE	CAROLINE SPRINGS	3023
	NO 8	O' DONNELL DRIVE	CAROLINE SPRINGS	3023
LOT 470		OAKVIEW PARADE	CAROLINE SPRINGS	3023
LOT 582		OLSEN RETREAT	CAROLINE SPRINGS	3023
LOT 330	NO 2	ORSDALL CLOSE	CAROLINE SPRINGS	3023
LOT 175	NO 11	OTWAY GREEN	CAROLINE SPRINGS	3023
LOT 602	NO 13	PALFREY GREEN	CAROLINE SPRINGS	3023
LOT 354	NO 23	PARKIN AVENUE	CAROLINE SPRINGS	3023
LOT 96	NO 4	PARWAN COURT	CAROLINE SPRINGS	3023
LOT 30	NO 2	PATTERSON CLOSE	CAROLINE SPRINGS	3023
LOT 100		PEPPER TREE COURT	CAROLINE SPRINGS	3023
LOT 440		RISLEY CLOSE	CAROLINE SPRINGS	3023
LOT 236	NO 11	SHARROCK CLOSE	CAROLINE SPRINGS	3023
LOT 344		SIMPSON PLACE	CAROLINE SPRINGS	3023
LOT 353		SIMPSON PLACE	CAROLINE SPRINGS	3023
LOT 760	NO 5	ST JOHNS WALK	CAROLINE SPRINGS	3023
LOT 468		STOKE HEATH WAY	CAROLINE SPRINGS	3023
LOT 522	NO 29	STREETON AVENUE	CAROLINE SPRINGS	3023
LOT 110	NO 27	STUDLEY PARK WAY	CAROLINE SPRINGS	3023
LOT 54	NO 4	STUDLEY PARK WAY	CAROLINE SPRINGS	3023
LOT 285		TAMBORINE WAY	CAROLINE SPRINGS	3023
LOT 397		TAMBORINE WAY	CAROLINE SPRINGS	3023
LOT 553		THE AVENUE	CAROLINE SPRINGS	3023
LOT 369		THE PARKWAY	CAROLINE SPRINGS	3023
LOT 30	NO 8	TUCKER PLACE	CAROLINE SPRINGS	3023
LOT 29		TUCKER PLACE	CAROLINE SPRINGS	3023
LOT 220	NO 13	VERDON AVENUE	CAROLINE SPRINGS	3023
LOT 88		VIEWBANK WALK	CAROLINE SPRINGS	3023
LOT 223	NO 19	WYPERFELD CIRCUIT	CAROLINE SPRINGS	3023
LOT 386		WYPERFIELD CIRCUIT	CAROLINE SPRINGS	3023
LOT 628		YENDON CLOSE	CAROLINE SPRINGS	3023
LOT 634		YENDON CLOSE	CAROLINE SPRINGS	3023
LOT 626		YENDON CLOSE	CAROLINE SPRINGS	3023
LOT 27		BUSHLARK DRIVE	CARRUM DOWNS	3201
LOT 32	NO 40	SPENCER DRIVE	CARRUM DOWNS	3201
LOT 23	NO 185	BAMBRA ROAD	CAULFIELD	3162
LOT 16	NO 17	JACANA COURT	CHADSTONE	3148
	UNIT 1 NO 12–16	AXELTON STREET	CHELTENHAM	3192
LOT 2061		WESTFIELD SOUTHLAND SHOPPING CENTRE	CHELTENHAM	3192
LOT 356	NO 3	NORWICH CLOSE	CHIRNSIDE PARK	3116
LOT 17	NO 11	REGENCY RISE	CHIRNSIDE PARK	3116
LOT 2	NO 20	AUTUMN STREET	COBURG	3058

Site LOT Number	Site Street Number	Site Street	Site Suburb	Site Postcode
LOT 317	NO 38	BALLARD AVENUE	COBURG	3058
LOT 1	NO 2	BARRYS LANE	COBURG	3058
LOT 5 & 6	NO 246	BELL STREET	COBURG	3058
LOT 2	NO 10	BELLEVUE STREET	COBURG	3058
	NO 4	BLAIR STREET	COBURG	3058
LOT 91	NO 86	BRUCE STREET	COBURG	3058
LOT 21	NO 11	BUDD STREET	COBURG	3058
LOT 13		CATHERINE STREET	COBURG	3058
LOT 121 & 122	NO 7	COLLINS STREET	COBURG	3058
	NO 5	COPE STREET	COBURG	3058
LOT 5	NO 6	DARE STREET	COBURG	3058
LOT 49	NO 30	FARM ROAD	COBURG	3058
LOT 1	NO 11	FOWLER STREET	COBURG	3058
	NO 8	FRANK STREET	COBURG	3058
LOT 1	NO 21	GLADSTONE STREET	COBURG	3058
LOT 3	NO 109B	HARDING STREET	COBURG	3058
LOT 7	NO 1	HIGH STREET	COBURG	3058
LOT 35	NO 8	MARKS STREET	COBURG	3058
LOT 9	NO 11	MOLESWORTH STREET	COBURG	3058
LOT 1	NO 6	MONTIFORE STREET	COBURG	3058
LOT 27	NO 75	MORELAND ROAD	COBURG	3058
LOT 51	NO 177	MUNRO STREET	COBURG	3058
LOT 1	NO 192A	MUNRO STREET	COBURG	3058
LOT 1&2	NO 4	MURRAY STREET	COBURG	3058
LOT 2	NO 11-13	RENOWN STREET	COBURG	3058
LOT 102	NO 7	RODNEY AVENUE	COBURG	3058
	NO 9	ROLLAND STREET	COBURG	3058
LOT 1	NO 33	SALISBURY ST	COBURG	3058
LOT 6	NO 1	SOUDAN STREET	COBURG	3058
LOT 6	NO 2	SOUDAN STREET	COBURG	3058
LOT 1 & 2	NO 259-263	SYDNEY ROAD	COBURG	3058
LOT 66	NO 16	WATTLE GROVE	COBURG	3058
LOT 10	NO 15	ARARAT AVENUE	COBURG NORTH	3058
LOT 7	NO 7	ATHOL AVENUE	COBURG NORTH	3058
LOT 57	NO 12	DELTA AVENUE	COBURG NORTH	3058
LOT 4	NO 265	ELIZABETH STREET	COBURG NORTH	3058
LOT 1	NO 8	KINGSFORD AVENUE	COBURG NORTH	3058
	NO 30	LIVINGSTONE STREET	COBURG NORTH	3058
LOT 19	NO 13	LORENSEN AVENUE	COBURG NORTH	3058
LOT 20	NO 3	MCCOY STREET	COBURG NORTH	3058
LOT 2	NO 40	MCMAHONS ROAD	COBURG NORTH	3058
LOT 44	NO 464	BARRY ROAD	COOLAROO	3048
LOT 952	NO 127	KYABRAM STREET	COOLAROO	3048
LOT 793	NO 86	LONGFORD CRESCENT	COOLAROO	3048
	NO 16	MARCUS CRESCENT	COOLAROO	3048
	NO 22	RESERVOIR DRIVE	COOLAROO	3048

Site LOT Number	Site Street Number	Site Street	Site Suburb	Site Postcode
LOT 42	NO 7	WEST COURT	COOLAROO	3048
	NO 7	WEST COURT	COOLAROO	3048
LOT 129	NO 54	WESTMERE CRESCENT	COOLAROO	3048
	NO 10	WIMBA COURT	COOLAROO	3048
LOT 119	NO 13	NIGELLA AVENUE	CORIO	3214
	NO 28	KEDAH ROAD	COWES	3922
LOT 23	NO 11	ABBOTT COURT	CRAIGIEBURN	3064
	NO 8	ABERFELDIE PLACE	CRAIGIEBURN	3064
LOT 945		ABERFELDIE PLACE	CRAIGIEBURN	3064
	NO 16	ALDERCRESS CLOSE	CRAIGIEBURN	3064
LOT 663	NO 1	ALLINGTON LANE	CRAIGIEBURN	3064
LOT 662	NO 3	ALLINGTON LANE	CRAIGIEBURN	3064
LOT 661	NO 5	ALLINGTON LANE	CRAIGIEBURN	3064
LOT 660	NO 7	ALLINGTON LANE	CRAIGIEBURN	3064
LOT 659	NO 9	ALLINGTON LANE	CRAIGIEBURN	3064
LOT 1032	NO 12	AMESBURY AVENUE	CRAIGIEBURN	3064
LOT 273	NO 1	APPIN CLOSE	CRAIGIEBURN	3064
2012/0	NO 7	ARAPILES AVENUE	CRAIGIEBURN	3064
	NO 13	ARDSLEY CIRCUIT	CRAIGIEBURN	3064
	NO 42	ARDSLEY CIRCUIT	CRAIGIEBURN	3064
	NO 55	ARDSLEY CIRCUIT	CRAIGIEBURN	3064
	NO 60	ARDSLEY CIRCUIT	CRAIGIEBURN	3064
LOT 459	NO 8	ASHVILLE PLACE	CRAIGIEBURN	3064
LOT 2214	NO 16	ASTON STREET	CRAIGIEBURN	3064
LOT 2214	NO 10	AURA WAY	CRAIGIEBURN	3064
1213	NO 10	AURA WAY	CRAIGIEBURN	3064
LOT 1216	NO 15	AURA WAY	CRAIGIEBURN	3064
LOT 1210	NO 4 NO 12	AVON GRROVE	CRAIGIEBURN	3064
LOT 1805	NO 12 NO 3	BALLARAT COURT	CRAIGIEBURN	3064
LOT 1805	NO 4	BALLARAT COURT	CRAIGIEBURN	3064
LOT 1828 LOT 1807	NO 4	BALLARAT COURT	CRAIGIEBURN	3064
LOT 1807 LOT 1804		BALLARAT COURT	CRAIGIEBURN	3064
LOT 1804		BALLYBUNION AVENUE	CRAIGIEBURN	3064
LOT 2327	NO 44	BALYANG WAY	CRAIGIEBURN	3064
LOT 223	NO 44	BALYANG WAY	CRAIGIEBURN	3064
LOT 219	110 00	BALYANG WAY	CRAIGIEBURN	3064
LOT 219 LOT 221		BALYANG WAY BALYANG WAY	CRAIGIEBURN	3064
LOT 221 LOT 208	NO 34	BALYANY WAY	CRAIGIEBURN	3064
LUI 200	NO 54	BARLEY CROFT LANE	CRAIGIEBURN	3064
				3064
LOT 3116	NO 1 NO 1	BELFRY PLACE	CRAIGIEBURN	3064
LUI 3110		BELFRY PLACE	CRAIGIEBURN	
LOT 712	NO 11	BELLFIELD DRIVE	CRAIGIEBURN	3064
LOT 713	NO 21	BELLFIELD DRIVE	CRAIGIEBURN	3064
LOT 720	NO 69	BELLFIELD DRIVE	CRAIGIEBURN	3064
LOT 728	NO 70	BELLFIELD DRIVE	CRAIGIEBURN	3064
LOT 1918	NO 10 NO 24	BENSTON STREET BERRIMA CLOSE	CRAIGIEBURN CRAIGIEBURN	3064

Site LOT Number	Site Street Number	Site Street	Site Suburb	Site Postcode
	NO 30	BERRIMA CLOSE	CRAIGIEBURN	3064
LOT 326	NO 5	BERRIMA CLOSE	CRAIGIEBURN	3064
LOT 429	NO 8	BISLEY COURT	CRAIGIEBURN	3064
	NO 24	BLACK RANGE AVENUE	CRAIGIEBURN	3064
	NO 26	BLACK RANGE AVENUE	CRAIGIEBURN	3064
LOT 4803		BLACK RANGE AVENUE	CRAIGIEBURN	3064
LOT 4402	NO 6	BLAIRGOWRIE DRIVE	CRAIGIEBURN	3064
LOT 4427	NO 11	BLAIRGOWRIE DRIVE	CRAIGIEBURN	3064
	NO 15	BLAIRGOWRIE DRIVE	CRAIGIEBURN	3064
LOT 4430	NO 17	BLAIRGOWRIE DRIVE	CRAIGIEBURN	3064
	NO 19	BLAIRGOWRIE DRIVE	CRAIGIEBURN	3064
LOT 752	NO 6	BOODEREE WAY	CRAIGIEBURN	3064
LOT 805	NO 5	BOWMAN GLEN	CRAIGIEBURN	3064
LOT 806	NO 7	BOWMAN GLEN	CRAIGIEBURN	3064
LOT 1419	NO 30	BOWRAL LOOP	CRAIGIEBURN	3064
LOT 1217	NO 67	BOWRAL LOOP	CRAIGIEBURN	3064
	NO 116	BRIDGEWATER ROAD	CRAIGIEBURN	3064
LOT 3213	NO 16	BRIGHTON PLACE	CRAIGIEBURN	3064
LOT 28		BROOKSIDE COURT	CRAIGIEBURN	3064
	NO 37	BRUMMEL STREET	CRAIGIEBURN	3064
LOT 913	NO 19	BURRORA WAY	CRAIGIEBURN	3064
	NO 25	BURRORA WAY	CRAIGIEBURN	3064
LOT 931	NO 32	BURRORA WAY	CRAIGIEBURN	3064
LOT 926	NO 42	BURRORA WAY	CRAIGIEBURN	3064
LOT 922	NO 54	BURRORA WAY	CRAIGIEBURN	3064
LOT 936	NO 57	BURRORA WAY	CRAIGIEBURN	3064
	NO 4	CAMBRIC TERRACE	CRAIGIEBURN	3064
	NO 8	CAMBRIC TERRACE	CRAIGIEBURN	3064
LOT 313		CAMBRIC TERRACE	CRAIGIEBURN	3064
	NO 41	CANISBY WAY	CRAIGIEBURN	3064
LOT 2219	NO 35	CASCADE TERRACE	CRAIGIEBURN	3064
LOT 2218	NO 39	CASCADE TERRACE	CRAIGIEBURN	3064
	NO 43	CASCADE TERRACE	CRAIGIEBURN	3064
LOT 2206	NO 47	CASCADE TERRACE	CRAIGIEBURN	3064
	NO 53	CASCADE TERRACE	CRAIGIEBURN	3064
LOT 2203	NO 55	CASCADE TERRACE	CRAIGIEBURN	3064
LOT 2205		CASCADE TERRACE	CRAIGIEBURN	3064
LOT 621	NO 16	CASTLEBURY PLACE	CRAIGIEBURN	3064
	NO 12	CENTENNIAL PARK DRIVE	CRAIGIEBURN	3064
LOT 939	NO 50	CENTENNIAL PARK DRIVE	CRAIGIEBURN	3064
LOT 602		CENTENNIAL PARK DRIVE	CRAIGIEBURN	3064
LOT 601		CENTENNIAL PARK DRIVE	CRAIGIEBURN	3064
	NO 176	CENTRAL PARK AVENUE	CRAIGIEBURN	3064
LOT 1307	NO 204	CENTRAL PARK AVENUE	CRAIGIEBURN	3064
LOT 703	110 201	CENTRAL PARK AVENUE	CRAIGIEBURN	3064
	NO 34	CHELSWORTH LOOP	CRAIGIEBURN	3064
	NO 17	CHINNOCK COURT	CRAIGIEBURN	3064

Site LOT Number	Site Street Number	Site Street	Site Suburb	Site Postcode
	NO 23	CHINNOCK COURT	CRAIGIEBURN	3064
LOT 7	NO 2	CIMBERWOOD DRIVE	CRAIGIEBURN	3064
	NO 10	CLAREMONT STREET	CRAIGIEBURN	3064
LOT 1703	NO 17	CLASSIC PLACE	CRAIGIEBURN	3064
LOT 1705	NO 21	CLASSIC PLACE	CRAIGIEBURN	3064
LOT 1712	NO 22	CLASSIC PLACE	CRAIGIEBURN	3064
	NO 11	CONSORT PLACE	CRAIGIEBURN	3064
	NO 11	CORDYLINE GROVE	CRAIGIEBURN	3064
	NO 6	CORDYLINE GROVE	CRAIGIEBURN	3064
	NO 8	CORDYLINE GROVE	CRAIGIEBURN	3064
	NO 68	CORRINGA WAY	CRAIGIEBURN	3064
	NO 72	CORRINGA WAY	CRAIGIEBURN	3064
LOT 1222	NO 8	CORRINGA WAY	CRAIGIEBURN	3064
LOT 723		CORRINGA WAY	CRAIGIEBURN	3064
LOT 731		CORRINGA WAY	CRAIGIEBURN	3064
LOT 2909	NO 1	COVENTRY LANE	CRAIGIEBURN	3064
LOT 2911	NO 5	COVENTRY LANE	CRAIGIEBURN	3064
	NO 6	COVENTRY LANE	CRAIGIEBURN	3064
LOT 3406	NO 31	CRANWELL STREET	CRAIGIEBURN	3064
LOT 1120	NO 33	CREIGHTON WAY	CRAIGIEBURN	3064
LOT 177	NO 17	CRESTMONT TERRACE	CRAIGIEBURN	3064
	NO 22	CROPTON RISE	CRAIGIEBURN	3064
LOT 756		CROSSDALE GREEN	CRAIGIEBURN	3064
LOT 675	NO 29	DALWHINNIE CRESCENT	CRAIGIEBURN	3064
LOT 673	NO 33	DALWHINNIE CRESCENT	CRAIGIEBURN	3064
LOT 667	NO 14	DALWHINNIE CRESCENT	CRAIGIEBURN	3064
201007	NO 3	DENARAU PLACE	CRAIGIEBURN	3064
	NO 30	DIANNE AVENUE	CRAIGIEBURN	3064
LOT 3620	NO 7	DOVER COURT	CRAIGIEBURN	3064
201 3020	NO 22	EAGLEVIEW WAY	CRAIGIEBURN	3064
LOT 544	NO 2	EALING CLOSE	CRAIGIEBURN	3064
LOT 854	NO 8	EARL GROVE	CRAIGIEBURN	3064
LOT 880	NO 1	EARLSTON PLACE	CRAIGIEBURN	3064
201000	NO 16	EBONY CIRCUIT	CRAIGIEBURN	3064
LOT 5824	NO 19	EBONY CIRCUIT	CRAIGIEBURN	3064
201 3021	NO 20	EBONY CIRCUIT	CRAIGIEBURN	3064
LOT 5802	NO 40	EBONY CIRCUIT	CRAIGIEBURN	3064
LOT 5802	NO 42	EBONY CIRCUIT	CRAIGIEBURN	3064
LOT 5805	NO 42 NO 46	EBONY CIRCUIT	CRAIGIEBURN	3064
LOT 5805	NO 48	EBONY CIRCUIT	CRAIGIEBURN	3064
LOT 5820	0+011	EBONY CIRCUIT	CRAIGIEBURN	3064
LOT 5820		EBONY CIRCUIT	CRAIGIEBURN	3064
101 3034	NO 1	ELMS WAY	CRAIGIEBURN	3064
	NO 1 NO 3	ELMS WAY ELMS WAY	CRAIGIEBURN	3064
	NO 5	ELMS WAY ELMS WAY	CRAIGIEBURN	3064
LOT 346	NO 3 NO 4			3064
LOT 346	NO 4 NO 11	ELMVILLE PLACE ELSTERNWICK WAY	CRAIGIEBURN CRAIGIEBURN	3064

Site LOT Number	Site Street Number	Site Street	Site Suburb	Site Postcode
LOT 522	NO 25	ELSTERNWICK WAY	CRAIGIEBURN	3064
	NO 37	ELSTERNWICK WAY	CRAIGIEBURN	3064
LOT 317	NO 56	ELSTERNWICK WAY	CRAIGIEBURN	3064
LOT 520		ELSTERNWICK WAY	CRAIGIEBURN	3064
LOT 241	NO 20	EXCELSIOR HEIGHTS	CRAIGIEBURN	3064
LOT 25	NO 14	EXPORT ROAD	CRAIGIEBURN	3064
	NO 10	FARNHAM COURT	CRAIGIEBURN	3064
LOT 101	NO 1	FAWKNER LANE	CRAIGIEBURN	3064
LOT 105	NO 9	FAWKNER LANE	CRAIGIEBURN	3064
LOT 304	NO 51	FLAGSTAFF LOOP	CRAIGIEBURN	3064
	NO 11	FRESHWATER DRIVE	CRAIGIEBURN	3064
	NO 9	FRESHWATER DRIVE	CRAIGIEBURN	3064
LOT 5252		FRESHWATER DRIVE	CRAIGIEBURN	3064
LOT 1804	NO 15	GAINSBOROUGH DRIVE	CRAIGIEBURN	3064
LOT 1	NO 293	GARFIELD WAY	CRAIGIEBURN	3064
LOT 8	NO 18	GASOLINE WAY	CRAIGIEBURN	3064
LOT 636	NO 24	GRANGE RISE	CRAIGIEBURN	3064
201050	NO 29	GRANGE RISE	CRAIGIEBURN	3064
LOT 15	NO 17	GRASSLAND AVENUE	CRAIGIEBURN	3064
20112	NO 14	GREENHAM AVENUE	CRAIGIEBURN	3064
	NO 28	GREENHAM AVENUE	CRAIGIEBURN	3064
LOT 6009	NO 30	GREENHAM AVENUE	CRAIGIEBURN	3064
LOT 6010	NO 32	GREENHAM AVENUE	CRAIGIEBURN	3064
LOT 250	NO 22	GREENHILL PLACE	CRAIGIEBURN	3064
201 200	NO 54	GREVILLEA STREET	CRAIGIEBURN	3064
LOT 5816	NO 60	GREVILLEA STREET	CRAIGIEBURN	3064
101 3010	NO 60	GREVILLEA STREET	CRAIGIEBURN	3064
LOT 5814	NO 64	GREVILLEA STREET	CRAIGIEBURN	3064
LOT 5842		GREVILLEA STREET	CRAIGIEBURN	3064
201 5012	NO 16	GROVE ROAD	CRAIGIEBURN	3064
	NO 18	GROVE ROAD	CRAIGIEBURN	3064
	NO 33	GROVE ROAD GROVE ROAD	CRAIGIEBURN	3064
LOT 411	NO 35	GROVE ROAD GROVE ROAD	CRAIGIEBURN	3064
LOT 411	NO 37	GROVE ROAD	CRAIGIEBURN	3064
LOT 412	NO 39	GROVE ROAD	CRAIGIEBURN	3064
LOT 202	NO 6	GULLY WAY	CRAIGIEBURN	3064
LOT 202	NO 28	HAMILTON HUME PARADE	CRAIGIEBURN	3064
LOT 820	NO 50	HAMILTON HUME PARADE	CRAIGIEBURN	3064
LOT 820 LOT 1103	NO 30	HAMILTON HUME PARADE	CRAIGIEBURN	3064
LOT 1103	NO 86	HAMILTON HUME PARADE	CRAIGIEBURN	3064
LOT 1102 LOT 1502	NO 80	HAMILTON HUME PARADE	CRAIGIEBURN	3064
LOT 1502 LOT 1503	NO 89 NO 91	HAMILTON HUME PARADE	CRAIGIEBURN	3064
	NO 91 NO 49	HAMILION HUME PARADE	CRAIGIEBURN	3064
LOT 4303	NO 49 NO 9	HAMPTON STREET	CRAIGIEBURN	
LOT 3912				3064
I OT 010	NO 3	HAWTHORN LANE	CRAIGIEBURN	
LOT 819		HAWTHORN LANE	CRAIGIEBURN	3064
LOT 821		HAWTHORN LANE	CRAIGIEBURN	3064

Site LOT Number	Site Street Number	Site Street	Site Suburb	Site Postcode
LOT 109	NO 10	HEALESVILLE LOOP	CRAIGIEBURN	3064
LOT 108	NO 12	HEALESVILLE LOOP	CRAIGIEBURN	3064
	NO 17	HEALESVILLE LOOP	CRAIGIEBURN	3064
LOT 124	NO 3	HEALESVILLE LOOP	CRAIGIEBURN	3064
LOT 129	NO 49	HEALESVILLE LOOP	CRAIGIEBURN	3064
LOT 141		HEALESVILLE LOOP	CRAIGIEBURN	3064
LOT 126		HEALESVILLE LOOP	CRAIGIEBURN	3064
LOT 2116	NO 23	HEDGES STREET	CRAIGIEBURN	3064
LOT 2117	NO 25	HEDGES STREET	CRAIGIEBURN	3064
LOT 2118	NO 27	HEDGES STREET	CRAIGIEBURN	3064
	NO 29	HIGHBURY CIRCUIT	CRAIGIEBURN	3064
LOT 3650	NO 19	HIGHBURY CRICUIT	CRAIGIEBURN	3064
	NO 1	HIGHCLERE STREET	CRAIGIEBURN	3064
	NO 11	HIGHCLERE STREET	CRAIGIEBURN	3064
	NO 7	HIGHCLERE STREET	CRAIGIEBURN	3064
	NO 9	HIGHCLERE STREET	CRAIGIEBURN	3064
	NO 13	HIGHVIEW PLACE	CRAIGIEBURN	3064
	NO 4	HIGHVIEW PLACE	CRAIGIEBURN	3064
LOT 1121		HIGHVIEW PLACE	CRAIGIEBURN	3064
LOT 507		HOLBECK PLACE	CRAIGIEBURN	3064
LOT Shop No 1049	NO 146	HOTHLYN DRIVE	CRAIGIEBURN	3064
LOT 337	NO 86	HOTHLYN DRIVE	CRAIGIEBURN	3064
LOT 3307	NO 6	HOUGHTON COURT	CRAIGIEBURN	3064
	NO 8	HOUGHTON COURT	CRAIGIEBURN	3064
	NO 3	HOXTON CRESCENT	CRAIGIEBURN	3064
LOT 302	NO 6	HOXTON CRESCENT	CRAIGIEBURN	3064
	NO 18	HURLINGHAM WAY	CRAIGIEBURN	3064
	NO 24	HURLINGHAM WAY	CRAIGIEBURN	3064
	NO 42	HYDE PARK AVENUE	CRAIGIEBURN	3064
	NO 51	HYDE PARK AVENUE	CRAIGIEBURN	3064
LOT 3407		HYDE PARK AVENUE	CRAIGIEBURN	3064
LOT 124	NO 11	INNES PLACE	CRAIGIEBURN	3064
LOT 629	NO 3	IPSWICH PLACE	CRAIGIEBURN	3064
LOT 635	NO 8	IPSWICH PLACE	CRAIGIEBURN	3064
LOT 316	NO 10	JIRRAHLINGA TERRACE	CRAIGIEBURN	3064
LOT 313	NO 18	JIRRAHLINGA TERRACE	CRAIGIEBURN	3064
LOT 317	NO 8	JIRRAHLINGA TERRACE	CRAIGIEBURN	3064
	NO 1	KENNET WAY	CRAIGIEBURN	3064
LOT 6028	NO 11	KENNET WAY	CRAIGIEBURN	3064
	NO 6	KENNET WAY	CRAIGIEBURN	3064
	NO 2	KINGLAKE CRESCENT	CRAIGIEBURN	3064
	NO 30	KINGLAKE CRESCENT	CRAIGIEBURN	3064
	NO 32	KINGLAKE CRESCENT	CRAIGIEBURN	3064
	NO 63	KINGLAKE CRESCENT	CRAIGIEBURN	3064
LOT 822		KINGLAKE CRESCENT	CRAIGIEBURN	3064
LOT 3115	NO 2	LAGUNA PLACE	CRAIGIEBURN	3064

Site LOT Number	Site Street Number	Site Street	Site Suburb	Site Postcode
LOT 3113	NO 6	LAGUNA PLACE	CRAIGIEBURN	3064
LOT 806	NO 21	LAUDERDALE DRIVE	CRAIGIEBURN	3064
LOT 845	NO 27	LAUDERDALE DRIVE	CRAIGIEBURN	3064
	NO 31	LAUDERDALE DRIVE	CRAIGIEBURN	3064
	NO 23	LEWISHAM PLACE	CRAIGIEBURN	3064
LOT 1084	NO 3	MACCOLL STREET	CRAIGIEBURN	3064
LOT 1081	NO 9	MACCOLL STREET	CRAIGIEBURN	3064
LOT 903	NO 32	MALLACOOTA WAY	CRAIGIEBURN	3064
LOT 902	NO 34	MALLACOOTA WAY	CRAIGIEBURN	3064
LOT 5310	NO 13	MALLARD CIRCUIT	CRAIGIEBURN	3064
LOT 844	NO 25	MARCHMONT RISE	CRAIGIEBURN	3064
LOT 835	NO 7	MARCHMONT RISE	CRAIGIEBURN	3064
	NO 8	MARCHMONT RISE	CRAIGIEBURN	3064
LOT 834	NO 9	MARCHMONT RISE	CRAIGIEBURN	3064
-	NO 20	MAREEBA WAY	CRAIGIEBURN	3064
	NO 33	MAREEBA WAY	CRAIGIEBURN	3064
LOT 413	NO 54	MAREEBA WAY	CRAIGIEBURN	3064
	NO 66	MAREEBA WAY	CRAIGIEBURN	3064
LOT 319	NO 67	MAREEBA WAY	CRAIGIEBURN	3064
LOT 330	NO 85	MAREEBA WAY	CRAIGIEBURN	3064
LOT 331	NO 87	MAREEBA WAY	CRAIGIEBURN	3064
LOT 424		MAREEBA WAY	CRAIGIEBURN	3064
LOT 425		MAREEBA WAY	CRAIGIEBURN	3064
LOT 505	NO 42	MEDWAY ROAD	CRAIGIEBURN	3064
LOT 3605	NO 17	MIDDLESBOROUGH DRIVE	CRAIGIEBURN	3064
2012000	NO 2	MIDDLESBOROUGH DRIVE	CRAIGIEBURN	3064
LOT 3501	NO 29	MIDDLESBOROUGH DRIVE	CRAIGIEBURN	3064
LOT 3644	NO 30	MIDDLESBOROUGH DRIVE	CRAIGIEBURN	3064
LOT 3502	NO 31	MIDDLESBOROUGH DRIVE	CRAIGIEBURN	3064
LOT 3545	NO 50	MIDDLESBOROUGH DRIVE	CRAIGIEBURN	3064
LOT 3609	NO 9	MIDDLESBOROUGH DRIVE	CRAIGIEBURN	3064
LOT 3007		MIDLESBOROCON DRIVE	CRAIGIEBURN	3064
LOT 2412		MISSION HILL WAY	CRAIGIEBURN	3064
LOT 1589	NO 81	MITFORD CRESCENT	CRAIGIEBURN	3064
LOT 1387	NO 12	MITTAGONG RISE	CRAIGIEBURN	3064
LOT 923	NO 8	MITTAGONG RISE	CRAIGIEBURN	3064
LOT 925	NO 1	MONARCH WAY	CRAIGIEBURN	3064
101 123	NO 1 NO 21	MONARCH WAT MOONAH PLACE	CRAIGIEBURN	3064
LOT 1041	NO 17	MOONAN PLACE MOSMAN WAY	CRAIGIEBURN	3064
	NO 17 NO 68	MULBERRY PASS		3064
LOT 806 LOT 115	NO 08	NARACOORTE AVENUE	CRAIGIEBURN	3064
101 113	NO 59	NORTHLEIGH AVENUE	CRAIGIEBURN	3064
	NO 59 NO 6	NORTHLEIGH AVENUE	CRAIGIEBURN CRAIGIEBURN	3064
		NORTHSTEAD WAY		
	NO 7 NO 23	NORTHUMBERLAND	CRAIGIEBURN CRAIGIEBURN	3064 3064
	NO 29	CIRCUIT NORTHUMBERLAND CIRCUIT	CRAIGIEBURN	3064

Site LOT Number	Site Street Number	Site Street	Site Suburb	Site Postcode
LOT 3457	NO 51	NORTHUMBERLAND CIRCUIT	CRAIGIEBURN	3064
	NO 55	NORTHUMBERLAND CIRCUIT	CRAIGIEBURN	3064
	NO 70	NORTHUMBERLAND CIRCUIT	CRAIGIEBURN	3064
LOT 2903	NO 5	NOTTINGHAM CLOSE	CRAIGIEBURN	3064
LOT 22 & 23	NO 4-6	NOVA COURT	CRAIGIEBURN	3064
LOT 369	NO 15	OAKVILLE PLACE	CRAIGIEBURN	3064
LOT 362	NO 8	OAKVILLE PLACE	CRAIGIEBURN	3064
	NO 11	OLRIG GROVE	CRAIGIEBURN	3064
LOT 501	NO 10	OLYMPIC WAY	CRAIGIEBURN	3064
LOT 414		OLYMPIC WAY	CRAIGIEBURN	3064
LOT 417		OLYMPIC WAY	CRAIGIEBURN	3064
	NO 28	PADDINGTON STREET	CRAIGIEBURN	3064
	NO 7	PADDINGTON STREET	CRAIGIEBURN	3064
LOT 315	NO 23	PARRAMATTA WALK	CRAIGIEBURN	3064
LOT 116	NO 7	PARRAMATTA WALK	CRAIGIEBURN	3064
	NO 11	PEMBROKE CRESCENT	CRAIGIEBURN	3064
	NO 12	PENNY LANE	CRAIGIEBURN	3064
	NO 2	PENNY LANE	CRAIGIEBURN	3064
	NO 6	PENNY LANE	CRAIGIEBURN	3064
LOT 3348	NO 1	PERTH STREET	CRAIGIEBURN	3064
LOT 3514	NO 11	PERTH STREET	CRAIGIEBURN	3064
LOT 3347	NO 3	PERTH STREET	CRAIGIEBURN	3064
LOT 3346	NO 5	PERTH STREET	CRAIGIEBURN	3064
LOT 1529	NO 8	PETERLEE COURT	CRAIGIEBURN	3064
LOT 3	NO 17	PITMAN STREET	CRAIGIEBURN	3064
2010	NO 3	POOLE STREET	CRAIGIEBURN	3064
	NO 5	POOLE STREET	CRAIGIEBURN	3064
	NO 13	PRINCES CIRCUIT	CRAIGIEBURN	3064
LOT 3727	NO 23	PYMBLE GARDEN	CRAIGIEBURN	3064
LOT 3728	NO 25	PYMBLE GARDEN	CRAIGIEBURN	3064
LOT 35	NO 11	RAHEEN PLACE	CRAIGIEBURN	3064
LOT 39	NO 3	RAHEEN PLACE	CRAIGIEBURN	3064
LOT 3164	NO 3	RAMSGATE LANE	CRAIGIEBURN	3064
LOT 3005	NO 4	RAMSGATE LANE	CRAIGIEBURN	3064
LOT 464	NO 4	RAYFIELD AVENUE	CRAIGIEBURN	3064
LOT 624	NO 6	REAY DRIVE	CRAIGIEBURN	3064
201021	NO 4	REGAL RISE	CRAIGIEBURN	3064
LOT 301	NO 1	RENFREY PLACE	CRAIGIEBURN	3064
LOT 1206	NO 1 NO 3	ROANOKE GREEN	CRAIGIEBURN	3064
LOT 1200	NO 6	ROANOKE GREEN	CRAIGIEBURN	3064
LOT 1231	NO 10	ROYAL TERRACE	CRAIGIEBURN	3064
LOT 195	NO 10 NO 56	ROYAL TERRACE	CRAIGIEBURN	3064
LOT 105	NO 30	ROYAL TERRACE	CRAIGIEBURN	3064
LOT 2923	NO 20	ROYAL TERRACE ROYAL TROON WAY	CRAIGIEBURN	3064

Site LOT Number	Site Street Number	Site Street	Site Suburb	Site Postcode
LOT 18	NO 68	RUSHWOOD DRIVE	CRAIGIEBURN	3064
LOT 19	NO 70	RUSHWOOD DRIVE	CRAIGIEBURN	3064
LOT 1179	NO 7	SALCOMBE COURT	CRAIGIEBURN	3064
	NO 15	SCOTTSDALE COURT	CRAIGIEBURN	3064
	NO 16	SCOTTSDALE COURT	CRAIGIEBURN	3064
LOT 1905	NO 17	SCOTTSDALE COURT	CRAIGIEBURN	3064
LOT 2003	NO 25	SCOTTSDALE COURT	CRAIGIEBURN	3064
	NO 7	SCOTTSDALE COURT	CRAIGIEBURN	3064
LOT 3922	NO 18	SOMERSBY ROAD	CRAIGIEBURN	3064
	NO 20	SOMERSBY ROAD	CRAIGIEBURN	3064
	NO 27	SOMERSBY ROAD	CRAIGIEBURN	3064
	NO 29	SOMERSBY ROAD	CRAIGIEBURN	3064
LOT 4251	NO 43	SOMERSBY ROAD	CRAIGIEBURN	3064
LOT 4253	NO 47	SOMERSBY ROAD	CRAIGIEBURN	3064
LOT 288	NO 7	SPARKFORD ROAD	CRAIGIEBURN	3064
	NO 5	ST AGNES CLOSE	CRAIGIEBURN	3064
	NO 5	ST IVES PLACE	CRAIGIEBURN	3064
LOT 3540	NO 6	STAFFORD LINK	CRAIGIEBURN	3064
LOT 3539	NO 8	STAFFORD LINK	CRAIGIEBURN	3064
LOT 655	NO 18	STONELEIGH PLACE	CRAIGIEBURN	3064
LOT 128	NO 16	STUDLEY PARK WAY	CRAIGIEBURN	3064
LOT 127	NO 17	STUDLEY PARK WAY	CRAIGIEBURN	3064
	NO 3	STUDLEY PARK WAY	CRAIGIEBURN	3064
LOT 111	NO 8	STUDLEY PARK WAY	CRAIGIEBURN	3064
LOT 175	NO 4	SUNNYBROOK COURT	CRAIGIEBURN	3064
	NO 4	SUNNYBROOK COURT	CRAIGIEBURN	3064
	NO 12	SWALLOW STREET	CRAIGIEBURN	3064
	NO 6	SWALLOW STREET	CRAIGIEBURN	3064
	NO 14	SWANSEA COURT	CRAIGIEBURN	3064
LOT 1842	NO 29	SWINBURNE CLOSE	CRAIGIEBURN	3064
	NO 21	THE GREENWAY	CRAIGIEBURN	3064
LOT 841		THE GREENWAY	CRAIGIEBURN	3064
LOT 852		THE GREENWAY	CRAIGIEBURN	3064
	NO 3	THORNGROVE AVENUE	CRAIGIEBURN	3064
	NO 5	THORNGROVE AVENUE	CRAIGIEBURN	3064
LOT 1107	NO 16	TOURNAMENT RISE	CRAIGIEBURN	3064
LOT 310	NO 1	TREASURY PLACE	CRAIGIEBURN	3064
	NO 33	TROWARD HARVEY WAY	CRAIGIEBURN	3064
	NO 30	TUSMORE RISE	CRAIGIEBURN	3064
	NO 4	VALLEY COURT	CRAIGIEBURN	3064
LOT 713	NO 10	VILLAWOOD AVENUE	CRAIGIEBURN	3064
	NO 277	WATERVIEW BOULEVARD	CRAIGIEBURN	3064
LOT 5939	NO 289	WATERVIEW BOULEVARD	CRAIGIEBURN	3064
LOT 5847		WATERVIEW BOULEVARD	CRAIGIEBURN	3064
LOT 5118	NO 6	WATERWAY STREET	CRAIGIEBURN	3064
LOT 5119	NO 8	WATERWAY STREET	CRAIGIEBURN	3064
	NO 9	WATERWAY STREET	CRAIGIEBURN	3064

Site LOT Number	Site Street Number	Site Street	Site Suburb	Site Postcode
	NO 15	WATTLETREE STREET	CRAIGIEBURN	3064
	NO 19	WATTLETREE STREET	CRAIGIEBURN	3064
	NO 36	WATTLETREE STREET	CRAIGIEBURN	3064
	NO 1	WESTERFOLDS LOOP	CRAIGIEBURN	3064
LOT 510	NO 40	WESTERFOLDS LOOP	CRAIGIEBURN	3064
LOT 514		WESTERFOLDS LOOP	CRAIGIEBURN	3064
LOT 215		WESTERFOLDS LOOP	CRAIGIEBURN	3064
LOT 509		WESTERFOLDS LOOP	CRAIGIEBURN	3064
LOT 515		WESTERFOLDS LOOP	CRAIGIEBURN	3064
	NO 11	WILLANDRA AVENUE	CRAIGIEBURN	3064
LOT 321	NO 3	WILLANDRA AVENUE	CRAIGIEBURN	3064
LOT 323	NO 7	WILLANDRA AVENUE	CRAIGIEBURN	3064
	NO 11	WILLIAM HOVELL PASS	CRAIGIEBURN	3064
LOT 2019	NO 28	WILLIAM HOVELL PASS	CRAIGIEBURN	3064
LOT 260	NO 2	WINDROCK AVENUE	CRAIGIEBURN	3064
	NO 16	WISTERIA AVENUE	CRAIGIEBURN	3064
	NO 18	WISTERIA AVENUE	CRAIGIEBURN	3064
	NO 20	WISTERIA AVENUE	CRAIGIEBURN	3064
	NO 22	WISTERIA AVENUE	CRAIGIEBURN	3064
LOT 4705	110 22	WISTERIA AVENUE	CRAIGIEBURN	3064
LOT 4708		WISTERIA AVENUE	CRAIGIEBURN	3064
201 1/00	NO 20	WOKING STREET	CRAIGIEBURN	3064
	NO 20	WREN LANE	CRAIGIEBURN	3064
LOT 717	NO 23	WYPERFELD AVENUE	CRAIGIEBURN	3064
LOT 942	NO 1	YENGO PLACE	CRAIGIEBURN	3064
LOT 941	NO 1 NO 3	YENGO PLACE	CRAIGIEBURN	3064
LOT 248	NO 4	HIGHVIEW PLACE	CRAIGIEBURN HEIGHTS	3064
LOT 248	110 4	GREENBRIAR WAY	CRANBOURNE	3977
LOT 1005	NO 11	PEPPERBUSH CIRCUIT	CRANBOURNE	3977
LOT 1003		PEPPERBUSH CIRCUIT	CRANBOURNE	3977
LOT 1004 LOT 158	NO 78	SCARBOROUGH AVENUE	CRANBOURNE	3977
LOT 158 LOT 25	NO 78	DARTMOOR DRIVE	CRANBOURNE EAST	3977
LOT 25	NO 2	GREENMIST CRESCENT	CRANBOURNE SOUTH	3977
LOT IU	NO 28	CENTRAL PARKWAY	CRANBOURNE WEST	3977
	NO 28	ANTWERP STREET	DALLAS	3047
	NO 387	BARRY ROAD	DALLAS	3047
I OT 044	NO 7	BENALLA STREET	DALLAS	3047
LOT 944	NO 27	BERGER STREET	DALLAS	3047
LOT 412	NO 13	FOSTER STREET	DALLAS	3047
LOT 4	NO 3	FRANK STREET	DALLAS	3047
LOT 645	NO 30	KANIVA CRESCENT	DALLAS	3047
	NO 77	KING STREET	DALLAS	3047
	NO 85	KING STREET	DALLAS	3047
LOT 1	NO 85-87	KING STREET	DALLAS	3047
	NO 15	KOROIT AVENUE	DALLAS	3047
	NO 7	LISMORE STREET	DALLAS	3047
	NO 14	MCIVOR STREET	DALLAS	3047

Site LOT Number	Site Street Number	Site Street	Site Suburb	Site Postcode
	NO 18	MORWELL CRESCENT	DALLAS	3047
LOT 530	NO 30	MORWELL CRESCENT	DALLAS	3047
LOT 532	NO 34	MORWELL CRESCENT	DALLAS	3047
LOT 138	NO 19	MURTOA STREET	DALLAS	3047
LOT 9	NO 16	PYALONG CRESCENT	DALLAS	3047
	NO 160	RAILWAY CRESCENT	DALLAS	3047
	NO 13	ROMSEY CRESCENT	DALLAS	3047
LOT 322	NO 13	ROMSEY CRESCENT	DALLAS	3047
LOT 565	NO 19	ROSEDALE CRESCENT	DALLAS	3047
	NO 8	TEMPY COURT	DALLAS	3047
	NO 9	TEMPY COURT	DALLAS	3047
LOT 10	NO 53	WILLIAM AVENUE	DANDENONG	3175
LOT 17	NO 9	HOBLER PLACE	DARLEY	3340
LOT 74	NO 26	HORDER CRESCENT	DARLEY	3340
LOT 7	NO 2	MITCHELL COURT	DARLEY	3340
LOT 61	NO 64	NELSON STREET	DARLEY	3340
LOT 59	NO 68	NELSON STREET	DARLEY	3340
LOT 5	NO 78	ALBERT LANE	DAYLESFORD	3460
LOT 651	NO 14	CHESTER CRESCENT	DEER PARK	3023
LOT 520	NO 25	DALMUIR BOULEVARD	DEER PARK	3023
LOT 34	NO 59	DUMFRIES STREET	DEER PARK	3023
LOT 687	NO 44	DUNCOMBE PARK WAY	DEER PARK	3023
LOT 721	NO 45	DUNCOMBE PARK WAY	DEER PARK	3023
LOT 256	NO 1	GUM LEAF COURT	DEER PARK	3023
LOT 776	NO 14	JAPONICA COURT	DEER PARK	3023
LOT 28	NO 2	KYNOCH STREET	DEER PARK	3023
LOT 148	NO 20	LEWIN STREET	DEER PARK	3023
LOT 34	NO 9	MORVAL COURT	DEER PARK	3023
LOT 1214		O'CONNOR ROAD	DEER PARK	3023
LOT 34	NO 170	STATION ROAD	DEER PARK	3023
LOT 75	NO 11	WANSWORTH AVENUE	DEER PARK	3023
LOT 1	NO 1	WINDSOR BOULEVARD	DEER PARK	3023
LOT 353	NO 24	BASALT STREET	DELAHEY	3037
LOT 311	NO 23	FROST DRIVE	DELAHEY	3037
LOT 214	NO 33	KINGSLEY PLACE	DELAHEY	3037
LOT 173	NO 63	SHAKESPEARE DRIVE	DELAHEY	3037
LOT 2045	NO 5	WILLIS PLACE	DELAHEY	3037
LOT 723	NO 58	YEATS DRIVE	DELAHEY	3037
LOT 111	NO 5	ELIZA STREET	DERRIMUT	3030
LOT 1029	NO 14	FERNHURST AVENUE	DERRIMUT	3030
LOT 1025	NO 18	FERNHURST AVENUE	DERRIMUT	3030
LOT 1023	NO 26	FERNHURST AVENUE	DERRIMUT	3030
LOT 580	NO 17	LINCOLN DRIVE	DERRIMUT	3030
LOT 1018	NO 4	OAKHAM GLADE	DERRIMUT	3030
LOT 931	NO 17	PALMER PARADE	DERRIMUT	3030
LOT 771	NO 11	PORTCHESTER GREEN	DERRIMUT	3030
LOT 61	NO 16	WINDSOR BOULEVARD	DERRIMUT	3030

Site LOT Number	Site Street Number	Site Street	Site Suburb	Site Postcode
LOT 18	NO 14	ARRUNGA CLOSE	DIAMOND CREEK	3089
	NO 130	BROAD GULLY ROAD	DIAMOND CREEK	3089
LOT 3	NO 19	CURRAWONG COURT	DIAMOND CREEK	3089
LOT 27	NO 6	FANTAIL RISE	DIAMOND CREEK	3089
LOT 15		HENRY ARTHUR DRIVE	DIAMOND CREEK	3089
LOT 26	NO 11	KINGFISHER DRIVE	DIAMOND CREEK	3089
LOT 27	NO 9	KINGFISHER DRIVE	DIAMOND CREEK	3089
LOT 22		KINGFISHER DRIVE	DIAMOND CREEK	3089
LOT 29	NO 25	LANDEX COURT	DIAMOND CREEK	3089
LOT 85	NO 69	LORIKEET COURT	DIAMOND CREEK	3089
LOT 8	NO 13	LUSCOME DRIVE	DIAMOND CREEK	3089
	NO 155	BULLA–DIGGERS REST ROAD	DIGGERS REST	3427
LOT 24	NO 1176	COIMADAI ROAD	DIGGERS REST	3427
LOT 5	NO 185	DUNCANS LANE	DIGGERS REST	3427
LOT 156	NO 1	EUREKA ROAD	DIGGERS REST	3427
LOT 18		GLITTER ROAD	DIGGERS REST	3427
LOT 33		GLITTER ROAD	DIGGERS REST	3427
LOT 379	NO 69	PLUMPTON ROAD	DIGGERS REST	3427
LOT 53	NO 10	PUNJEL DRIVE	DIGGERS REST	3427
LOT 47	NO 22	PUNJEL DRIVE	DIGGERS REST	3427
LOT 29	NO 23	AISHA CRESCENT	DINGLEY	3172
LOT 20	NO 32	AISHA CRESCENT	DINGLEY VILLAGE	3172
LOT 1	NO 1	CRAIGLEA COURT	DONCASTER	3108
LOT 73	NO 4	GLENVIEW ROAD	DONCASTER	3108
LOT 2	NO 47	LISBETH AVENUE	DONVALE	3111
LOT 791		ALMORAH STREET	DOREEN	3754
LOT 792		ALMORAH STREET	DOREEN	3754
LOT 793		ALMORAH STREET	DOREEN	3754
LOT 810		BATAVIA WAY	DOREEN	3754
LOT 324	NO 8	BRAFORD DRIVE	DOREEN	3754
LOT 580	NO 84	BROOKWOOD AVENUE	DOREEN	3754
LOT 599		BROOKWOOD AVENUE	DOREEN	3754
LOT 414	NO 29	CAROME WAY	DOREEN	3754
LOT 667	NO 40	DOWNEY DRIVE	DOREEN	3754
LOT 14	NO 3	DROVERS COURT	DOREEN	3754
LOT 175	NO 9	FERGUSON DRIVE	DOREEN	3754
LOT 135	NO 272	FLAXEN HILLS ROAD	DOREEN	3754
LOT 277		GLENSHIRE GROVE	DOREEN	3754
LOT 311	NO 33	GUNGHALIN DRIVE	DOREEN	3754
LOT 39	NO 11	HOLSTEIN PLACE	DOREEN	3754
LOT 226		JORGENSEN AVENUE	DOREEN	3754
LOT 337	NO 28	LAKELAND DRIVE	DOREEN	3754
LOT 225	NO 2	MCCRAE DRIVE	DOREEN	3754
LOT 838	NO 20	MONDADALE DRIVE	DOREEN	3754
LOT 846		MONDADALE DRIVE	DOREEN	3754
LOT 150	NO 27	MONTROSE DRIVE	DOREEN	3754

Site LOT Number	Site Street Number	Site Street	Site Suburb	Site Postcode
LOT 151	NO 29	MONTROSE DRIVE	DOREEN	3754
LOT 432	NO 12	MULBERRY STREET	DOREEN	3754
LOT 100	NO 24	MULBERRY STREET	DOREEN	3754
LOT 426	NO 25	MULBERRY STREET	DOREEN	3754
LOT 169		MULBERRY STREET	DOREEN	3754
LOT 330		OAKRIDGE STREET	DOREEN	3754
	NO 45	ORCHARD ROAD	DOREEN	3754
LOT 219		ORCHARD ROAD	DOREEN	3754
LOT 290		ORCHARD ROAD	DOREEN	3754
LOT 293		ORCHARD ROAD	DOREEN	3754
LOT 218		ORCHARD ROAD	DOREEN	3754
LOT 275	NO 85	OVERLAND DRIVE	DOREEN	3754
	NO 98	OVERLAND DRIVE	DOREEN	3754
LOT 95		OVERLAND DRIVE	DOREEN	3754
LOT 532		RAMBLERS WAY	DOREEN	3754
LOT 533		RAMBLERS WAY	DOREEN	3754
LOT 411	NO 19	ROTHACKER RISE	DOREEN	3754
LOT 409	NO 23	ROTHACKER RISE	DOREEN	3754
LOT 165	NO 7	ROTHACKER RISE	DOREEN	3754
LOT 100		SERLE STREET	DOREEN	3754
LOT 150 LOT 178		SERLE STREET	DOREEN	3754
LOT 178 LOT 180		SERLE STREET	DOREEN	3754
LOT 180 LOT 184		SERLE STREET	DOREEN	3754
LOT 184		SERLE STREET	DOREEN	3754
LOT 212 LOT 224		SERLE STREET	DOREEN	3754
LOT 224 LOT 214		SERLE STREET	DOREEN	3754
LOT 214 LOT 222				
	NO 27	SERLE STREET	DOREEN	3754
LOT 154	NO 27	TARAWEERA ROAD	DOREEN	3754
LOT 819	NO 3	TEXTEL STREET	DOREEN	3754
LOT 54	NO 10	THOROUGHBRED BOULEVARD	DOREEN	3754
LOT 111	NO 21	VANTAGE POINT BOULEVARD	DOREEN	3754
LOT 129	NO 39	VANTAGE POINT BOULEVARD	DOREEN	3754
LOT 426	NO 18	WALKER DRIVE	DOREEN	3754
LOT 548	NO 27	WARRAWONG CIRCUIT	DOREEN	3754
LOT 268	NO 1	WATERWAY BOULEVARD	DOREEN	3754
LOT 274	NO 13	WATERWAY BOULEVARD	DOREEN	3754
LOT 7	NO 1	WOODSTOCK DRIVE	DOREEN	3754
LOT 51		ZANNON CRESCENT	DOREEN	3754
LOT 324	NO 25	COLLIN GROVE	DOREEN	3754
LOT 6	NO 4	GRUNER AVENUE	DOREEN	3754
LOT 316	NO 17	MOUNTAIN WAY	DOREEN	3754
LOT 5	NO 36	RYANS ROAD	ELTHAM	3095
LOT J	NO 4-6	GREVILLEA CLOSE	ELTHAM NORTH	3095
LOT 1 LOT 36	NO 4-0	MANNING ROAD	ELTHAM NORTH	3095
LUI 30	NO 91–93	DAVID COLLINS DRIVE	ELIHAM NORTH ENDEAVOUR HILLS	3802

Site LOT Number	Site Street Number	Site Street	Site Suburb	Site Postcode
LOT 1125	NO 9	BRADMAN TERRACE	EPPING	3076
LOT 662	NO 6	BRISTOL COURT	EPPING	3076
LOT 18		COULSTOCK STREET	EPPING	3076
	NO 20	DRYANDRA AVENUE	EPPING	3076
LOT 217	NO 16	ECHUCA WAY	EPPING	3076
LOT 301	NO 325	FINDON ROAD	EPPING	3076
LOT 531	NO 352	FINDON ROAD	EPPING	3076
LOT 307		GATESTONE ROAD	EPPING	3076
LOT 176	NO 16	GRANITE OUTLOOK	EPPING	3076
LOT 313	NO 6	IRONS COURT	EPPING	3076
LOT 33	NO 25	KNOLL TERRACE	EPPING	3076
LOT 1	NO 83	LONGWOOD DRIVE	EPPING	3076
LOT 323	NO 14	MAREBORNE STREET	EPPING	3076
LOT 164 &165	NO 90 & 92	MASERATI DRIVE	EPPING	3076
LOT 164		MASERATI DRIVE	EPPING	3076
LOT 7	NO 5	MEMORIAL AVENUE	EPPING	3076
LOT 24		NARIN COURT	EPPING	3076
LOT 391	NO 8	NORFOLK AVENUE	EPPING	3076
LOT 76		NORTH HAVEN DRIVE	EPPING	3076
LOT 3	NO 23	PINE VALE COURT	EPPING	3076
LOT 128	NO 14	QUARTZ GROVE	EPPING	3076
LOT 47	NO 2	SEVERN STREET	EPPING	3076
LOT 321	NO 3	SPOTTED FROG LANE	EPPING	3076
LOT 243	NO 11	TALL SEDGE STREET	EPPING	3076
LOT 247		TALL SEDGE STREET	EPPING	3076
LOT 187		TWO CREEKS DRIVE	EPPING	3076
LOT 20		WOTAN DRIVE	EPPING	3076
LOT 147		GREENFIELDS DRIVE	EPPING	3076
LOT 165	NO 12	CITY VIEW CRESCENT	EPPING NORTH	3076
LOT 12	NO 42	ABERDEEN STREET	ESSENDON	3040
LOT 5	NO 82	ALBION STREET	ESSENDON	3040
LOT 2	NO 1	BALLATER STREET	ESSENDON	3040
LOT 2	NO 113	BRADSHAW STREET	ESSENDON	3040
LOT 144	NO 27	COLLINS STREET	ESSENDON	3040
LOT 1	NO 129	COOPER STREET	ESSENDON	3040
LOT 45	NO 10	CRISP STREET	ESSENDON	3040
LOT 1	NO 2	DEAKIN STREET	ESSENDON	3040
LOT 137	NO 52	DEAKIN STREET	ESSENDON	3040
LOT 3	NO 86A	DEAKIN STREET	ESSENDON	3040
LOT 1	NO 11	FLOWER STREET	ESSENDON	3040
	NO 60	FORRESTER STREET	ESSENDON	3040
LOT 8	NO 66	GLASS STREET	ESSENDON	3040
LOT 0	NO 36	HOFFMANS ROAD	ESSENDON	3040
LOT 318	NO 9	JACKA STREET	ESSENDON	3040
LOT 1 & 2	NO 26	MACKAY STREET	ESSENDON	3040
LOT 32 & 39		MACKAY STREET	ESSENDON	3040

Site LOT Number	Site Street Number	Site Street	Site Suburb	Site Postcode
LOT 420	NO 48	MCCRAKEN STREET	ESSENDON	3040
	NO 1008	MT ALEXANDER ROAD	ESSENDON	3040
	NO 189	NAPIER STREET	ESSENDON	3040
LOT 117	NO 164	OGILVIE STREET	ESSENDON	3040
LOT 1	NO 10	PRINCE STREET	ESSENDON	3040
-	NO 16	ROBERTS STREET	ESSENDON	3040
LOT 5	NO 64	ROBERTS STREET	ESSENDON	3040
LOT 1	NO 109	ROSE STREET	ESSENDON	3040
LOT 1	NO 25	WARNER STREET	ESSENDON	3040
LOT 280	NO 16	DUFFY STREET	ESSENDON NORTH	3041
LOT 274	NO 4	DUFFY STREET	ESSENDON NORTH	3041
LOT 2	NO 5	RALEIGH GROVE	ESSENDON NORTH	3041
LOT 4	NO 5	RENOWN STREET	ESSENDON NORTH	3041
LOT 2	NO 41	ROYAL AVENUE	ESSENDON NORTH	3041
LOT 30	NO 42	ROYAL AVENUE	ESSENDON NORTH	3041
LOT 26	NO 29	VIEW STREET	ESSENDON WEST	3040
LOT 2	NO 905	EXFORD ROAD	EXFORD	3338
LOT 1	NO 1180	EXFORD ROAD	EYNESBURY	3338
LOT 2156		HEPBURN AVENUE	EYNESBURY	3338
LOT 2100		MALDON DRIVE	EYNESBURY	3338
LOT 2105	NO 179	GILLIES STREET	FAIRFIELD	3078
LOT 14	NO 179	GILLIES STREET	FAIRFIELD	3078
LOT 179	NO 63	LIALEETA ROAD	FAIRHAVEN	3231
LOT 179	NO 05	ARGYLE STREET	FAWKNER	3060
LOT 24	NO 9 NO 8	DOROTHY STREET	FAWKNER	3060
LUI 231				
LOT 1(NO 8	DOROTHY STREET	FAWKNER	3060
LOT 16	NO 7	ESTHER COURT	FAWKNER	3060
LOT 46	NO 27	HARE STREET	FAWKNER	3060
LOT 44	NO 44	HUDSON STREET	FAWKNER	3060
LOT 44	210.5	HUDSON STREET	FAWKNER	3060
LOT 223	NO 5	IRVIN COURT	FAWKNER	3060
LOT 21	NO 176	JUKES ROAD	FAWKNER	3060
LOT 2	NO 100	LYNCH ROAD	FAWKNER	3060
LOT 51	NO 18	MORAY STREET	FAWKNER	3060
	NO 43	MURRAY STREET	FAWKNER	3060
LOT 136	NO 48	MUTTON ROAD	FAWKNER	3060
LOT 1	NO 19	QUEENS PARADE	FAWKNER	3060
LOT 5	NO 4	ROHAN COURT	FAWKNER	3060
LOT 406	NO 32	SOMERLAYTON CRESCENT	FAWKNER	3060
LOT 15	NO 157	HOLDEN STREET	FITZROY NORTH	3068
LOT 39	NO 228	PARK STREET	FITZROY NORTH	3068
	NO 95	ALEXANDER ROAD	FLEMINGTON	3031
LOT 1	NO 149	GARDEN STREET	FOOTSCRAY	3011
LOT 6	NO 65	GEELONG ROAD	FOOTSCRAY	3011
LOT 13	NO 6	GOVAN STREET	FOOTSCRAY	3011
LOT 5	NO 5/115	NICHOLSON STREET	FOOTSCRAY	3011
	NO 63	NICHOLSON STREET	FOOTSCRAY	3011

Site LOT Number	Site Street Number	Site Street	Site Suburb	Site Postcode
	NO 22	CLIVE STREET	FOOTSCRAY WEST	3012
LOT 124	NO 26	EDGAR STREET	FOOTSCRAY WEST	3012
LOT 728	NO 17	FELSTEAD AVENUE	FOOTSCRAY WEST	3012
LOT 124	NO 11	HAMPTON PARADE	FOOTSCRAY WEST	3012
LOT 1	NO 3	HOPE STREET	FOOTSCRAY WEST	3012
LOT 1	NO 35	RUPERT STREET	FOOTSCRAY WEST	3012
LOT 9E	NO 57	RUPERT STREET	FOOTSCRAY WEST	3012
LOT 10	NO 185	SUNSHINE ROAD	FOOTSCRAY WEST	3012
LOT 36	NO 16	TUCKER STREET	FOOTSCRAY WEST	3012
LOT 59	NO 21	TUCKER STREET	FOOTSCRAY WEST	3012
LOT 40	NO 12	ROSE COURT	GEELONG	3220
LOT 26		CARINYA DRIVE	GISBORNE	3437
LOT 21		COLEMAN COURT	GISBORNE	3437
LOT 4	NO 600	COUANGALT ROAD	GISBORNE	3437
	NO 34	DIXON ROAD	GISBORNE	3437
LOT 66	NO 85	DUMBARTON WAY	GISBORNE	3437
LOT 41		DUMBARTON WAY	GISBORNE	3437
LOT 10	NO 8	FRANCIS CRESCENT	GISBORNE	3437
LOT 153	NO 21	FRITH ROAD	GISBORNE	3437
LOT 171	NO 32	HILLTOP WAY	GISBORNE	3437
LOT 90	NO 13	JACKSONS CREEK WAY	GISBORNE	3437
LOT 51	NO 35	JACKSONS CREEK WAY	GISBORNE	3437
LOT 74	NO 46	JACKSONS CREEK WAY	GISBORNE	3437
LOT 81	NO 3	MIRELLA COURT	GISBORNE	3437
LOT 20		MOUNT VISTA CLOSE	GISBORNE	3437
LOT 29		PARKVIEW STREET	GISBORNE	3437
LOT 19	NO 19	PINELEA GROVE	GISBORNE	3437
LOT 140	NO 6	RAILTON COURT	GISBORNE	3437
LOT 10	NO 5	VALLEY COURT	GISBORNE	3437
LOT 12		VERNON CLOSE	GISBORNE	3437
LOT 32	NO 19	WORCESTER ROAD	GISBORNE	3437
20132	NO 2	WORCESTER ROAD	GISBORNE	3437
LOT 281	NO 6	AYLESBURY CRESCENT	GLADSTONE PARK	3043
LOT 1935	NO 238	CARRICK DRIVE	GLADSTONE PARK	3043
2011/00	NO 81	CARRICK DRIVE	GLADSTONE PARK	3043
	NO 18	CASTLETON COURT	GLADSTONE PARK	3043
LOT 1768	NO 10	CORNWALL CLOSE	GLADSTONE PARK	3043
LOT 21	UNIT 2	GABRIELLE CRESCENT	GLADSTONE PARK	3043
1.07 (74	NO 20			20.42
LOT 674	NO 15	HARCOURT CRESCENT	GLADSTONE PARK	3043
L OT 22	NO 6	JOEL PLACE	GLADSTONE PARK	3043
LOT 38	NO 26	PAYNE STREET	GLADSTONE PARK	3043
	NO 63	THE CIRCUIT	GLADSTONE PARK	3043
LOT 1328	NO 82	WOLVERTON DRIVE	GLADSTONE PARK	3043
LOT 18	NO 8	HYSLOP STREET	GLEN IRIS	3146
	NO 235	SPRINGVALE ROAD	GLEN WAVERLY	3149
LOT 47	NO 10	SUBIACO COURT	GLEN WAVERLY	3149

Site LOT Number	Site Street Number	Site Street	Site Suburb	Site Postcode
LOT 431	NO 25	BINDI STREET	GLENROY	3046
LOT 420	NO 30	BINDI STREET	GLENROY	3046
LOT 404	NO 66	BINDI STREET	GLENROY	3046
LOT 227	NO 76	BINDI STREET	GLENROY	3046
LOT 18, 19	NO 70-74	CARDINAL ROAD	GLENROY	3046
& 20				
LOT 251	NO 53	COSMOS STREET	GLENROY	3046
LOT 42	NO 15	CROMWELL STREET	GLENROY	3046
	NO 25	CROMWELL STREET	GLENROY	3046
LOT 2	NO 174	DALEY STREET	GLENROY	3046
LOT 518	NO 20	DALEY STREET	GLENROY	3046
LOT 166	NO 89	EVELL STREET	GLENROY	3046
	NO 58	GLENROY ROAD	GLENROY	3046
LOT 26	NO 39	GOLF LINKS ROAD	GLENROY	3046
LOT 1	NO 20	GRANDVIEW STREET	GLENROY	3046
LOT 19	NO 33	GRANDVIEW STREET	GLENROY	3046
LOT 115	NO 8	GRANDVIEW STREET	GLENROY	3046
	NO 17	GRANVILLE STREET	GLENROY	3046
LOT 22	NO 19	GRANVILLE STREET	GLENROY	3046
	NO 14	HAROLD STREET	GLENROY	3046
LOT 24	NO 40	HARTINGTON STREET	GLENROY	3046
LOT 561	NO 50	HILDA STREET	GLENROY	3046
LOT 17	NO 113	HILTON STREET	GLENROY	3046
LOT 3	NO 121	HILTON STREET	GLENROY	3046
LOT 154 & 157	NO 50-42	ISLA AVENUE	GLENROY	3046
LOT 149 & 150	NO 54-56	ISLA AVENUE	GLENROY	3046
LOT 755	NO 120	JUSTIN AVENUE	GLENROY	3046
LOT 647	NO 83	JUSTIN AVENUE	GLENROY	3046
	NO 6	KALLIS DRIVE	GLENROY	3046
LOT 266	NO 16	KING STREET	GLENROY	3046
	NO 5	KING STREET	GLENROY	3046
	NO 46	LANGTON STREEET	GLENROY	3046
LOT 305	NO 48	LANGTON STREET	GLENROY	3046
LOT 101	NO 16	LEONARD AVENUE	GLENROY	3046
	NO 143	LOONGANA AVENUE	GLENROY	3046
	NO 46	MAUDE AVENUE	GLENROY	3046
LOT 2	NO 23	MELBOURNE AVENUE	GLENROY	3046
LOT 275	NO 49	MELBOURNE AVENUE	GLENROY	3046
LOT 244	NO 55	MELBOURNE AVENUE	GLENROY	3046
LOT 166	NO 7	MELBOURNE AVENUE	GLENROY	3046
LOT 2	NO 106	MIDDLE STREET	GLENROY	3046
LOT 580	NO 4	MORLEY STREET	GLENROY	3046
LOT 52	NO 78	PAGET AVENUE	GLENROY	3046
LOT 2	NO 758	PASCOE VALE ROAD	GLENROY	3046
LOT 2 LOT 14	NO 782	PASCOE VALE ROAD	GLENROY	3046

Site LOT Number	Site Street Number	Site Street	Site Suburb	Site Postcode
LOT 351	NO 893	PASCOE VALE ROAD	GLENROY	3046
LOT 81	NO 18	PATRICK STREET	GLENROY	3046
	NO 57	PECHAM STREET	GLENROY	3046
LOT 113	NO 73	PECHAM STREET	GLENROY	3046
LOT 107	NO 18	RESERVE COURT	GLENROY	3046
LOT 252	NO 33	SADIE STREET	GLENROY	3046
LOT 124	NO 5	SAMSOBN STREET	GLENROY	3046
	NO 2	SHEPHERD STREET	GLENROY	3046
LOT 167	NO 4	SHEPHERD STREET	GLENROY	3046
	NO 107	TARANA AVENUE	GLENROY	3046
LOT 130	NO 1	TASSELL STREET	GLENROY	3046
LOT 226	NO 30	VALENCIA STREET	GLENROY	3046
LOT 232	NO 107	VALLEY CRESCENT	GLENROY	3046
LOT 242	NO 87	VALLEY CRESCENT	GLENROY	3046
	NO 116	VIEW STREET	GLENROY	3046
LOT 470	NO 13	VIEW STREET	GLENROY	3046
LOT 129	NO 154	WEST STREET	GLENROY	3046
LOT 18	NO 72	WEST STREET	GLENROY	3046
LOT 21	NO 77	WEST STREET	GLENROY	3046
LOT 109	NO 31	WILLIAM STREET	GLENROY	3046
LOT 1	NO 7	WILLIAM STREET	GLENROY	3046
LOT 7	NO 18	YORK STREET	GLENROY	3046
LOT 6	NO 6	BALDERRIE COURT	GOWANBRAE	3043
LOT 219	NO 10	BLUEBELL CRESCENT	GOWANBRAE	3043
LOT 7	NO 5	CAROLINE RISE	GOWANBRAE	3043
LOT 333	NO 161	GOWANBRAE DRIVE	GOWANBRAE	3043
LOT 560	NO 19	HOLLY COURT	GOWANBRAE	3043
LOT 40		LANARK WAY	GOWANBRAE	3043
LOT 65	NO 1	MIRRIM PLACE	GOWANBRAE	3043
LOT 538	NO 17	ORCHID COURT	GOWANBRAE	3043
LOT 480	NO 1	PERTH COURT	GOWANBRAE	3043
LOT 483	NO 4	PERTH COURT	GOWANBRAE	3043
LOT 623	NO 45	PRIMULA BOULEVARD	GOWANBRAE	3043
LOT 259	NO 21	RUTHERGLEN CRESCENT	GOWANBRAE	3043
LOT 489	NO 40	RUTHERGLEN CRESCENT	GOWANBRAE	3043
LOT 457	NO 79	RUTHERGLEN CRESCENT	GOWANBRAE	3043
LOT 41	NO 12	BOOYAN CRESCENT	GREENSBOROUGH	3088
LOT 44		DIAMOND HIILLS DRIVE	GREENSBOROUGH	3088
LOT 2	NO 144	HENRY STREET	GREENSBOROUGH	3088
LOT 856	NO 3	ADDERLEY DRIVE	GREENVALE	3059
	NO 32	ADDERLEY DRIVE	GREENVALE	3059
LOT 1034	NO 34	ADDERLEY DRIVE	GREENVALE	3059
LOT 1031	NO 42	ADDERLEY DRIVE	GREENVALE	3059
	NO 12	ANNADALE MEWS	GREENVALE	3059
	NO 12	ARKLEY DRIVE	GREENVALE	3059
	NO 36	ARKLEY DRIVE	GREENVALE	3059
	NO 57	ARNCLIFFE BOULEVARD	GREENVALE	3059

Site LOT Number	Site Street Number	Site Street	Site Suburb	Site Postcode
	NO 12	BALLYMENA STREET	GREENVALE	3059
	NO 9	BARMAH GRANGE	GREENVALE	3059
LOT 3	NO 2	BARRYMORE ROAD	GREENVALE	3059
	NO 5	BARRYMORE ROAD	GREENVALE	3059
LOT 26	NO 67	BARRYMORE ROAD	GREENVALE	3059
	NO 10	BEECHWORTH AVENUE	GREENVALE	3059
	NO 12	BEECHWORTH AVENUE	GREENVALE	3059
LOT 433	NO 18	BEECHWORTH AVENUE	GREENVALE	3059
LOT 432	NO 20	BEECHWORTH AVENUE	GREENVALE	3059
LOT 431	NO 22	BEECHWORTH AVENUE	GREENVALE	3059
LOT 430	NO 24	BEECHWORTH AVENUE	GREENVALE	3059
LOT 429	NO 26	BEECHWORTH AVENUE	GREENVALE	3059
LOT 427	NO 30	BEECHWORTH AVENUE	GREENVALE	3059
	NO 32	BEECHWORTH AVENUE	GREENVALE	3059
	NO 34	BEECHWORTH AVENUE	GREENVALE	3059
LOT 602	NO 38	BEECHWORTH AVENUE	GREENVALE	3059
LOT 423	110 20	BIRCHWORTH AVENUE	GREENVALE	3059
LOT 837	NO 9	BRAE COURT	GREENVALE	3059
201 057	NO 18	CANDLEBARK DRIVE	GREENVALE	3059
LOT 222	NO 21	CANDLEBARK DRIVE	GREENVALE	3059
LOT 222	NO 4	CHEETHAM TERRACE	GREENVALE	3059
241	NO 4	CHEETHAM TERRACE	GREENVALE	3059
LOT 240		CHEETHAM TERRACE	GREENVALE	3059
LOT 240	NO 13	CLANRANALD WAY	GREENVALE	3059
LOT 5 LOT 1101	NO 13	CLARE BOULEVARD	GREENVALE	3059
LOT 1101 LOT 1315	NO 52	CLARE BOULEVARD	GREENVALE	3059
LOT 1313 LOT 1340	NO 97	CLARE BOULEVARD	GREENVALE	3059
LUI 1340	NO 97	CLARE BOULEVARD	GREENVALE	3059
LOT 4	110 97	CORONET AVENUE	GREENVALE	3059
LUI 4	NO 2	DORSET DRIVE	GREENVALE	3059
	NO 121	DUNFERMLINE AVENUE	GREENVALE	3059
LOT 05	NO 71	DUNFERMLINE AVENUE	GREENVALE	3059
LOT 85	NO 5	DUNFERMLINE AVENUE	GREENVALE	3059
LOT 024	NO 5	FAVERSHAM COURT	GREENVALE	3059
LOT 924	NO 37	FIRTH WAY	GREENVALE	3059
LOT 821	NO 11	FRASERBURGH CRESCENT	GREENVALE	3059
LOT 813	NO 26	FRASERBURGH CRESCENT	GREENVALE	3059
LOT 826	NO 4	FRASERBURGH CRESCENT	GREENVALE	3059
LOT 20	NO 9	GALASHIELS TERRACE	GREENVALE	3059
	NO 15	GALLOWAY COURT	GREENVALE	3059
LOT 1112	NO 20	GALLOWAY COURT	GREENVALE	3059
	NO 33	GLENCAIRN DRIVE	GREENVALE	3059
LOT 151	NO 38	HADDINGTON CRESCENT	GREENVALE	3059
	NO 25	HARTLEY CRESCENT	GREENVALE	3059
	NO 5	HAWKSTOWE CRESCENT	GREENVALE	3059
LOT 1209	NO 50	HELMSDALE CRESCENT	GREENVALE	3059
LOT 1205	NO 58	HELMSDALE CRESCENT	GREENVALE	3059

Site LOT Number	Site Street Number	Site Street	Site Suburb	Site Postcode
LOT 195	NO 49	HEVERSHAM GROVE	GREENVALE	3059
LOT 460	NO 7	KINLOCH GROVE	GREENVALE	3059
LOT 103	NO 3	KIRCALDY COURT	GREENVALE	3059
	NO 2	KIRKHAM DRIVE	GREENVALE	3059
	NO 39	KIRKHAM DRIVE	GREENVALE	3059
	NO 68	KIRKHAM DRIVE	GREENVALE	3059
	NO 78	KIRKHAM DRIVE	GREENVALE	3059
LOT 660	NO 85	KIRKHAM DRIVE	GREENVALE	3059
LOT 645		KIRKHAM DRIVE	GREENVALE	3059
LOT 711		KIRKHAM DRIVE	GREENVALE	3059
	NO 5	KOOMBA CRESCENT	GREENVALE	3059
	NO 7	KOOMBA CRESCENT	GREENVALE	3059
LOT 26	NO 2	KORAB PLACE	GREENVALE	3059
LOT 24	NO 6	KORAB PLACE	GREENVALE	3059
LOT 635	NO 17	LANGBOURNE COURT	GREENVALE	3059
201055	NO 9	LANGBOURNE COURT	GREENVALE	3059
	NO 2	LARGS COURT	GREENVALE	3059
LOT 36	NO 6	LINLITHGOW COURT	GREENVALE	3059
101 50	NO 11	LINLITHGOW WAY	GREENVALE	3059
	NO 19	LINLITHGOW WAY	GREENVALE	3059
	NO 15	LINLITHGOW WAY	GREENVALE	3059
	NO 4 NO 6	LINLITHGOW WAY	GREENVALE	3059
	NO 8	LOCHIEL COURT	GREENVALE	3059
	NO 8	LYSTERFIELD DRIVE	GREENVALE	3059
LOT 330	NO 23	MARENGO TERRACE	GREENVALE	3039
LUI 330				
LOT 27	NO 7	MARENGO TERRACE	GREENVALE	3059
LOT 27	NO 1	MARKHAM COURT	GREENVALE	3059
LOT 1171	NO 2	MONTE CARLO COURT	GREENVALE	3059
LOT 1151	210.11	MORAY STREET	GREENVALE	3059
	NO 11	MUIRHEAD COURT	GREENVALE	3059
	NO 9	MUIRHEAD COURT	GREENVALE	3059
	NO 1	NEWCASTLE COURT	GREENVALE	3059
LOT 605	NO 1	PIRIANDA COURT	GREENVALE	3059
LOT 903	NO 3	PORT PATRICK COURT	GREENVALE	3059
LOT 723	NO 4	ROCHEFORT COURT	GREENVALE	3059
LOT 248	NO 19	SERENDIP CRESCENT	GREENVALE	3059
	NO 44	SERENDIP CRESCENT	GREENVALE	3059
LOT 317		SERENDIP CRESCENT	GREENVALE	3059
	NO 15	SILVAN TERRACE	GREENVALE	3059
LOT 455	NO 10	SIMMINGTON CIRCUIT	GREENVALE	3059
LOT 333	NO 1	TERRICK COURT	GREENVALE	3059
LOT 295	NO 6	TRAFALGAR PLACE	GREENVALE	3059
LOT 230	NO 2	YARINGA COURT	GREENVALE	3059
LOT 235	NO 5	YARINGA COURT	GREENVALE	3059
LOT 213	NO 30	CANDLEBARK DRIVE	GREENVALE LAKES	3059
LOT 401	NO 15	LYSTERFIELD DRIVE	GREENVALE LAKES	3059
LOT 404	NO 21	LYSTERFIELD DRIVE	GREENVALE LAKES	3059

Site LOT Number	Site Street Number	Site Street	Site Suburb	Site Postcode
LOT 405	NO 23	LYSTERFIELD DRIVE	GREENVALE LAKES	3059
LOT 502	NO 5	LYSTERFIELD DRIVE	GREENVALE LAKES	3059
LOT 16	NO 43	CORONET AVENUE	GREENVALE RISE	3059
LOT 249		SERENDIP CRESCENT	GREENVALE RISE	3059
LOT 706		SNOWDEN PLACE	GREENVALE RISE	3059
LOT 186	NO 23	DICKINSON STREET	HADFIELD	3046
LOT 434	NO 20	EUCRA STREET	HADFIELD	3046
LOT 522	NO 48	FAIRMOUNT STREET	HADFIELD	3046
LOT 165	NO 27	LAWRENCE STREET	HADFIELD	3046
LOT 2	NO 106	MIDDLE STREET	HADFIELD	3046
LOT 85	NO 2	NEIL STREET	HADFIELD	3046
LOT 1	NO 108	NORTH STREET	HADFIELD	3046
LOT 1	NO 135	SOUTH STREET	HADFIELD	3046
LOT 13	NO 94	SOUTH STREET	HADFIELD	3046
	NO 38	SUTHERLAND STREET	HADFIELD	3046
LOT 74	NO 63	SUTHERLAND STREET	HADFIELD	3046
LOT 27	NO 39	THE LOOP	HADFIELD	3046
LOT 1	NO 20	TOYNE AVENUE	HAMLYN HEIGHTS	3215
LOT 144	NO 57	THE PARK WAY	HAMPTON PARK	3976
LOT 1	NO 30	LENNOX STREET	HAWTHORN	3122
	NO 100	MORANG ROAD	HAWTHORN	3122
LOT 3	NO 10	EDGAR STREET	HEIDELBERG	3084
LOT 249	NO 24	OUTWAITE ROAD	HEIDELBERG HEIGHTS	3081
LOT 11	NO 79	OUTWAITE ROAD	HEIDELBERG HEIGHTS	3081
LOT 315	NO 6	IRONBARK COURT	HIDDEN VALLEY	3756
LOT 17	NO 25	WALLAROO WAY	HIGHTON	3216
LOT 506	110 20	FEATHERPARK TERRACE	HILLCROFT	3752
LOT 22		ANETA AVENUE	HILLSIDE	3037
LOT 616	NO 12	ASHBURY GROVE	HILLSIDE	3037
LOT 601	NO 2	ASHRIDGE COURT	HILLSIDE	3037
LOT 233	NO 64	BEDINGHAM DRIVE	HILLSIDE	3037
LOT 255	NO 67	BEDINGHAM DRIVE	HILLSIDE	3037
LOT 233		BEDINGHAM DRIVE	HILLSIDE	3037
LOT 101	NO 34	BORONIA DRIVE	HILLSIDE	3037
LOT 70	NO 50	BRINDALEE WAY	HILLSIDE	3037
LOT 812	NO 13	CAMELOT PLACE	HILLSIDE	3037
LOT 37	NO 19	CASTLEWELLAN	HILLSIDE	3037
LOT 57	110 20	BOULEVARD	INLEGIDE	5057
	NO 60	CASTLEWELLAN BOULEVARD	HILLSIDE	3037
LOT 518	NO 52	DOMAIN DRIVE	HILLSIDE	3037
LOT 3027	NO 12	ELIZA COURT	HILLSIDE	3037
LOT 2442	NO 7	GLENVIEW COURT	HILLSIDE	3037
LOT 111	NO 20	GOURLAY ROAD	HILLSIDE	3037
LOT 1	NO 58	HANNAH AVENUE	HILLSIDE	3037
LOT 2328	NO 18	HILLCREST DRIVE	HILLSIDE	3037
LOT 3545	NO 95	HILLCREST DRIVE	HILLSIDE	3037

Site LOT Number	Site Street Number	Site Street	Site Suburb	Site Postcode
LOT 4516	NO 17	IMPERIAL COURT	HILLSIDE	3037
LOT 22	NO 105	JADE WAY	HILLSIDE	3037
LOT 34	NO 64	JADE WAY	HILLSIDE	3037
LOT 3035		KANMORE CRESCENT	HILLSIDE	3037
LOT 1359	NO 51	KENSWICK DRIVE	HILLSIDE	3037
LOT 4305	NO 5	KNIGHT COURT	HILLSIDE	3037
LOT 1	NO 21	LANCELOT COURT	HILLSIDE	3037
LOT 29	NO 3	LESLIE COURT	HILLSIDE	3037
LOT 36	NO 15	MELALEUCA COURT	HILLSIDE	3037
LOT 1623	NO 11	MELFIN DRIVE	HILLSIDE	3037
LOT 511		MELFIN DRIVE	HILLSIDE	3037
LOT 19	NO 8	O'HAIRE STREET	HILLSIDE	3037
LOT 2633	NO 26	PILGRIM DRIVE	HILLSIDE	3037
LOT 223	NO 12	REBECCA COURT	HILLSIDE	3037
LOT 102	NO 9	ROBINIA CLOSE	HILLSIDE	3037
	NO 62	ROYAL CRESCENT	HILLSIDE	3037
LOT 1804	NO 87	ROYAL CRESCENT	HILLSIDE	3037
LOT 109	NO 55	SARONVALE CRESCENT	HILLSIDE	3037
LOT 30	NO 6	SAYVEL CLOSE	HILLSIDE	3037
LOT 3121	NO 36	SPEARGRASS DRIVE	HILLSIDE	3037
LOT 16	NO 15	TIMELE DRIVE	HILLSIDE	3037
LOT 2315	NO 3	TWYFORD CLOSE	HILLSIDE	3037
LOT 2212	NO 16	UPTON DRIVE	HILLSIDE	3037
LOT 720	NO 23	VINE COURT	HILLSIDE	3037
LOT 713	NO 30	VINE COURT	HILLSIDE	3037
LOT 2121	NO 27	WELLINGTON DRIVE	HILLSIDE	3037
LOT 2809	NO 14	WETHERBY COURT	HILLSIDE	3037
LOT 91	NO 36	HAMMOND CIRCUIT	HOPETOUN PARK	3340
LOT 20		PARKSIDE DRIVE	HOPETOUN PARK	3396
	NO 25	RUXTON WAY	HOPETOUN PARK	3396
LOT 93	NO 8	ALLAWAH COURT	HOPPERS CROSSING	3029
LOT 21	NO 82	BELLBRIDGE DRIVE	HOPPERS CROSSING	3029
LOT 2	NO 86	BINDOWAN DRIVE	HOPPERS CROSSING	3029
LOT 779	NO 135	BIRCHWOOD BOULEVARD	HOPPERS CROSSING	3029
LOT 42	NO 38	BRONSON CIRCUIT	HOPPERS CROSSING	3029
LOT 671	NO 6	CARLING COURT	HOPPERS CROSSING	3029
LOT 115	NO 5	CHATEAU CLOSE	HOPPERS CROSSING	3029
LOT 68	NO 38	CLEVELAND DRIVE	HOPPERS CROSSING	3029
LOT 49	NO 12	DEVLIN DRIVE	HOPPERS CROSSING	3029
	NO 28	DURHAM CRESCENT	HOPPERS CROSSING	3029
LOT 1423	NO 5	GILDAN COURT	HOPPERS CROSSING	3029
LOT 1536	NO 36	GOLDEN ASH GROVE	HOPPERS CROSSING	3029
LOT 339	NO 13	HARRIS AVENUE	HOPPERS CROSSING	3029
LOT 51	NO 97	HEATHS ROAD	HOPPERS CROSSING	3029
LOT 1396	NO 14	HONEYSUCKLE PLACE	HOPPERS CROSSING	3029
	NO 67	HUNTINGFIELD DRIVE	HOPPERS CROSSING	3029
LOT 1576	NO 26	INCANA CLOSE	HOPPERS CROSSING	3029

Site LOT Number	Site Street Number	Site Street	Site Suburb	Site Postcode
LOT 418	NO 13	JARRAH COURT	HOPPERS CROSSING	3029
LOT 98	NO 29	LYNBRIDGE CRESCENT	HOPPERS CROSSING	3029
LOT 502	NO 3	MARCUS COURT	HOPPERS CROSSING	3029
LOT 1739	NO 9	MCKELLAR AVENUE	HOPPERS CROSSING	3029
LOT 445	NO 17	MCMURAY CRESCENT	HOPPERS CROSSING	3029
LOT 1524	NO 48	PRIESTLEY AVENUE	HOPPERS CROSSING	3029
LOT 406	NO 22	PRIORSWOOD DRIVE	HOPPERS CROSSING	3029
LOT 209	NO 46	PROVENCE GROVE	HOPPERS CROSSING	3029
LOT 708	NO 2	RUDKIN COURT	HOPPERS CROSSING	3029
LOT 109	NO 250	SAYERS ROAD	HOPPERS CROSSING	3029
LOT 236	NO 4	SHADA COURT	HOPPERS CROSSING	3029
LOT 2372	NO 21	SIER AVENUE	HOPPERS CROSSING	3029
LOT 829	NO 14	THISTLE CLOSE	HOPPERS CROSSING	3029
LOT 167	NO 16	TREVINO CLOSE	HOPPERS CROSSING	3029
LOT 71	NO 124	VIRGILIA DRIVE	HOPPERS CROSSING	3029
LOT 23	NO 81-89	WARRINGA CRESCENT	HOPPERS CROSSING	3029
LOT 817	NO 18	WILDFLOWER CRESCENT	HOPPERS CROSSING	3029
	NO 2	YENDA COURT	HOPPERS CROSSING	3029
LOT 2	NO 560	YEA ROAD	HUMEVALE	3757
2012	NO 158	LOHR AVENUE	INVERLOCH	3996
LOT 163	NO 122	SURF PARADE	INVERLOCH	3996
LOT 34	NO 7	CREMEAN AVENUE	IVANHOE	3079
LOT 25	NO 34	MILES STREET	IVANHOE	3079
LOT 1	NO 90	ORIEL ROAD	IVANHOE	3079
LOT 429	NO 13	BANNISTER STREET	JACANA	3047
201 12	NO 15	FOX COURT	JACANA	3047
LOT 355	NO 10	GAVIN STREET	JACANA	3047
201300	NO 16	LANDY ROAD	JACANA	3047
	NO 96	SUNSET BVD	JACANA	3047
LOT 17	NO 1340	HUME HIGHWAY	KALKALLO	3064
LOTI	NO 22	MALCOLM STREET	KALKALLO	3064
	NO 40	MITCHELL COURT	KALKALLO	3064
LOT 17	NO 40	BUNDEENA AVENUE	KEALBA	3021
LOTI	NO 2	ARABIN STREET	KEILOR	3036
LOT 10	NO 6	ARABIN STREET	KEILOR	3036
LOT 45	NO 26	AUGUSTINES WAY	KEILOR	3036
LOT 45 LOT 165	NO 18	BARWON AVENUE	KEILOR	3036
LOT 33	NO 18	MAPLEE COURT	KEILOR	3036
LOT 1241	NO 1001	OLD CALDER HIGHWAY	KEILOR	3036
LOT 281	NO 1001	MARINGA COURT	KEILOR DOWNS	3036
LOT 281	NO 18A	BEREMBONG DRIVE	KEILOR EAST	3033
2012	NO 18A	BOND COURT	KEILOR EAST	3033
	NO 11	BORDER STREET	KEILOR EAST	3033
	NO 11 NO 17	CHAPPELL PLACE	KEILOR EAST	3033
LOT 92	NO 17 NO 12	FAWKNER CRESCENT	KEILOR EAST KEILOR EAST	3033
LOT 92 LOT 442	NO 12 NO 19	HEATHERLEA CRESCENT	KEILOR EAST KEILOR EAST	3033
	1110 19	I HEATHERLEA UKESUEN I	KEILUK EASI	1 2022

Site LOT Number	Site Street Number	Site Street	Site Suburb	Site Postcode
LOT 66	NO 4	LAWRY COURT	KEILOR EAST	3033
LOT 184	NO 105	LINCOLN DRIVE	KEILOR EAST	3033
LOT 62	NO 4	LINCOLN DRIVE	KEILOR EAST	3033
	NO 1D	MEDWAY ROAD	KEILOR EAST	3033
LOT 102	NO 53	MILLERA ROAD	KEILOR EAST	3033
LOT 205	NO 98	RACHELLE ROAD	KEILOR EAST	3033
	NO 1A	ROBERTS STREET	KEILOR EAST	3033
LOT 72	NO 4	TALBOT STREET	KEILOR EAST	3033
	NO 90	THE CROSSWAY	KEILOR EAST	3033
LOT 120	NO 24	VISTA DRIVE	KEILOR EAST	3033
	NO 41	WESTGATE WAY	KEILOR EAST	3033
LOT 235	NO 13	WOORITE PLACE	KEILOR EAST	3033
LOT 13	NO 235	WOORITE PLACE	KEILOR EAST	3033
LOT 54	NO 26	SANTA MONICA DRIVE	KEILOR LODGE	3033
LOT 161	NO 10	OUINELLA CLOSE	KEILOR PARK	3033
LOT 1	NO 50	BELLAIR STREET	KENSINGTON	3031
LOT 136	NO 38	NEWTON STREET	KENSINGTON	3031
LOT 1	NO 146	PEEL STREET	KEW	3101
LOT 56	NO 19	STEVENS CLOSE	KEW	3102
LOT H07	NO 317	CHELTENHAM ROAD	KEYSBOROUGH	3173
LOT 117		HIDDEN GROVE	KEYSBOROUGH	3173
LOT 118		HIDDEN GROVE	KEYSBOROUGH	3173
LOT 47	NO 12	PUTT GROVE	KEYSBOROUGH	3173
LOT 5	NO 11	VILLERS ROAD	KEYSBOROUGH	3173
LOT 1	NO 70	PAYNES ROAD	KILMORE	3764
	NO 17	TOOTLE STREET	KILMORE	3764
LOT 25	NO 2	TIMONTHY COURT	KINGS PARK	3021
LOT 390	NO 29	BUNKER AVENUE	KINGSBURY	3083
	NO 37	CLUNES STREET	KINGSBURY	3083
	NO 7	GARDEN STREET	KINGSBURY	3083
LOT 1	NO 25	O'CONNELL STREET	KINGSBURY	3083
LOT 87	NO 26	PARKHAVEN AVENUE	KINGSBURY	3083
LOT 71	NO 23	SALTLEY STREET	KINGSVILLE SOUTH	3015
LOT 329	NO 21	DALRAY CRESCENT	KURUNJANG	3337
LOT 1174	NO 3	ERAMU PLACE	KURUNJANG	3337
LOT 53	NO 1893	GISBORNE–MELTON ROAD	KURUNJANG	3337
LOT 35	NO 281	GISBORNE-MELTON ROAD	KURUNJANG	3337
LOT 70	NO 41	HIGHFIELD WAY	KURUNJANG	3337
LOT 60	NO 4	JAQUE COURT	KURUNJANG	3337
LOT 14	NO 7	MCBURNIE DRIVE	KURUNJANG	3337
LOT 14	NO 5	PARKLEIGH DRIVE	KURUNJANG	3337
LOT 10	NO 24	SKIPTON STREET	KURUNJANG	3337
LOT 729	NO 35	TAWRIFFIC STREET	KURUNJANG	3337
LOT 729	NO 11	BANKSIA COURT	KYNETON	3444
LOT A, B, C		BARBOWER ROAD	KYNETON	3444
& D				

Site LOT Number	Site Street Number	Site Street	Site Suburb	Site Postcode
LOT 7		CAROLINE CHISHOLM DRIVE	KYNETON	3444
LOT 13		CAROLINE CHISHOLM DRIVE	KYNETON	3444
LOT 99	NO 21	CHIFLEY STREET	LALOR	3075
LOT 569	NO 50	CURTIN AVENUE	LALOR	3075
	NO 42	GILLWELL ROAD	LALOR	3075
LOT 456	NO 5	LASCELLES DRIVE	LALOR	3075
LOT 1	NO 23	MAY ROAD	LALOR	3075
LOT 107	NO 56	MONASH STREET	LALOR	3075
LOT 343	NO 34	NEWTON CRESCENT	LALOR	3075
LOT 4	NO 13A	SYDNEY ROAD	LALOR	3075
LOT 90	NO 29	VASEY AVENUE	LALOR	3075
LOT 267	NO 15	WELLINGTON CRESCENT	LALOR	3075
LOT 11	NO 14	LOUISE LANE	LANCEFIELD	3435
	NO 14	FOREST ROAD	LARA	3212
LOT 14	NO 14/86	PIPE ROAD	LAVERATON NORTH	3028
LOT 22	NO 126	ALMA AVENUE	LAVERTON	3028
LOT 23	NO 16	BALMORAL STREET	LAVERTON	3028
LOT 290	NO 11	HEFFERNAN STREET	LAVERTON	3028
LOT 279	NO 19	JOHN LECKY DRIVE	LAVERTON	3028
LOT 2	NO 800	MCPHERSON ROAD	LITTLE RIVER	3211
LOT 1	NO 200	ROTHWELL ROAD	LITTLE RIVER	3211
LOT 1	NO 11	RICHARDSON BOULEVARD	LORNE	3232
LOT 1204	NO 9	HAL PORTER TERRACE	LYNBROOK	3975
LOT 915		PATERSON DRIVE	LYNBROOK	3975
LOT 1349	NO 9	PRICHARD AVENUE	LYNBROOK	3975
LOT 1075	NO 105	LYNDHURST BOULEVARD	LYNDHURST	3975
LOT 9		GRESSWELL PARK DRIVE	MACLEOD	3085
LOT 2	NO 3	JOULES COURT	MACLEOD	3085
LOT 20	NO 6	LEIGH COURT	MACLEOD	3085
	NO 24	ALMA STREET	MAIDSTONE	3012
LOT 384	NO 167	BALLARAT ROAD	MAIDSTONE	3012
LOT 1	NO 182	BALLARAT ROAD	MAIDSTONE	3012
LOT 1	NO 37	INKERMAND STREET	MAIDSTONE	3012
LOT 54	NO 20	LINDENOW STREET	MAIDSTONE	3012
LOT 32	NO 15	MYRTLE DRIVE	MAIDSTONE	3012
	NO 29	OMAR STREET	MAIDSTONE	3012
	NO 52	PRIDAM STREET	MAIDSTONE	3012
LOT 15	NO 22	WIRILDA WAY	MAIDSTONE	3012
LOT 4	NO 39	YARDLEY STREET	MAIDSTONE	3012
LOT 42	NO 4	ADORI PLACE	MARIBYRNONG	3032
LOT 148	NO 51	CEDAR DRIVE	MARIBYRNONG	3032
LOT 521	NO 61	ENDEAVOUR DRIVE	MARIBYRNONG	3032
LOT 540		LAKESIDE CRESCENT	MARIBYRNONG	3032
LOT 416	NO 30	MAGAZINE WAY	MARIBYRNONG	3032
LOT 385		MAGAZINE WAY	MARIBYRNONG	3032

Site LOT Number	Site Street Number	Site Street	Site Suburb	Site Postcode
LOT 482		MAGAZINE WAY	MARIBYRNONG	3032
LOT 483		MAGAZINE WAY	MARIBYRNONG	3032
LOT 58	NO 5	MERLYN STREET	MARIBYRNONG	3032
LOT 1	NO 26	MIDDLE ROAD	MARIBYRNONG	3032
LOT 7	NO 37	MIDDLE ROAD	MARIBYRNONG	3032
LOT 57	NO 25	OAKLAND STREET	MARIBYRNONG	3032
LOT 11	NO 25	ROWE STREET	MARIBYRNONG	3032
LOT 6	NO 7	WARRIS ROAD	MARIBYRNONG	3032
LOT 505		WATERSIDE PLACE	MARIBYRNONG	3032
LOT 1	NO 8	WINDSOR STREET	MARIBYRNONG	3032
LOT 1087	NO 27	ASHLEIGH CRESCENT	MEADOW HEIGHTS	3048
LOT 1088 & 1089	NO 29–31	ASHLEIGH CRESCENT	MEADOW HEIGHTS	3048
1007	NO 9	BAILEYS COURT	MEADOW HEIGHTS	3048
	NO 2	BELAR COURT	MEADOW HEIGHTS	3048
	NO 30	BICENTENNIAL CRESCENT	MEADOW HEIGHTS	3048
LOT 4013	NO 2	BORDER PLACE	MEADOW HEIGHTS	3048
LOT 1458	NO 8	BRODIE COURT	MEADOW HEIGHTS	3048
LOT 87	NO 11	CANADIAN COURT	MEADOW HEIGHTS	3048
LOT 2356	NO 41	CASSINIA CRESCENT	MEADOW HEIGHTS	3048
LOT 737	NO 41	CASSINIA CRESCENT	MEADOW HEIGHTS	3048
LOT 721	NO 6	DENVER COURT	MEADOW HEIGHTS	3048
LOT 3005	NO 35	FUSCIA PLACE	MEADOW HEIGHTS	3048
	NO 20	GOLDEN ASH COURT	MEADOW HEIGHTS	3048
	NO 27	GOLDEN ASH COURT	MEADOW HEIGHTS	3048
	NO 3	GREEN VALLEY GROVE	MEADOW HEIGHTS	3048
LOT 2	NO 29	HUDSON CIRCUIT	MEADOW HEIGHTS	3048
	NO 29	HUDSON CIRCUIT	MEADOW HEIGHTS	3048
LOT 1648	NO 6	KAROONDA COURT	MEADOW HEIGHTS	3048
	NO 50	LIGHTWOOD CRESCENT	MEADOW HEIGHTS	3048
LOT 694	NO 10	LONGWOOD COURT	MEADOW HEIGHTS	3048
LOT 1573	NO 149-155	MALMSBURY DRIVE	MEADOW HEIGHTS	3048
LOT 370	NO 88	MALMSBURY DRIVE	MEADOW HEIGHTS	3048
LOT 1282	NO 22	OFFICER STREET	MEADOW HEIGHTS	3048
LOT 1390	NO 20	PARINGA BOULEVARD	MEADOW HEIGHTS	3048
	NO 20	PARINGA BOULEVARD	MEADOW HEIGHTS	3048
	NO 5	ROCKLANDS RISE	MEADOW HEIGHTS	3048
	NO 23	ROKEWOOD CRESCENT	MEADOW HEIGHTS	3048
	NO 24	ROKEWOOD CRESCENT	MEADOW HEIGHTS	3048
LOT 815	NO 49	ROKEWOOD CRESCENT	MEADOW HEIGHTS	3048
LOT 1	NO 1\97	SHANKLAND BOULEVARD	MEADOW HEIGHTS	3048
LOT 1903	NO 10	SHANKLAND BOULEVARD	MEADOW HEIGHTS	3048
LOT 2	NO 2\97	SHANKLAND BOULEVARD	MEADOW HEIGHTS	3048
LOT 1919	NO 29	SHANKLAND BOULEVARD	MEADOW HEIGHTS	3048
LOT 2	NO 8	SHANKLAND BOULEVARD	MEADOW HEIGHTS	3048
	NO 12	THEMEDA COURT	MEADOW HEIGHTS	3048
	NO 136	ELIZABETH STREET	MELBOURNE	3000

Site LOT Number	Site Street Number	Site Street	Site Suburb	Site Postcode
LOT 1	NO 65	SWANSTON STREET	MELBOURNE	3000
LOT 135	NO 11	ALKEMADE DRIVE	MELTON	3337
LOT 406	NO 30	ARCHER DRIVE	MELTON	3337
LOT 74	NO 11	BENJAMIN COURT	MELTON	3337
LOT 487	NO 9	BITTERN STREET	MELTON	3337
LOT 886		BLACK KNIGHT WAY	MELTON	3337
LOT 785		BLACK KNIGHT WAY	MELTON	3337
LOT 335	NO 9	BRIXTON PLACE	MELTON	3337
LOT 101		BROOKLYN ROAD	MELTON	3337
LOT 200	NO 11	CADROSS AVENUE	MELTON	3337
LOT 209	NO 12	CAHILL DRIVE	MELTON	3337
LOT 457	NO 43	CAHILL DRIVE	MELTON	3337
LOT 2	NO 27	CAMERON COURT	MELTON	3337
LOT 1		CANDLEBARK PLACE	MELTON	3337
LOT 2		CANDLEBARK PLACE	MELTON	3337
LOT 1213	NO 4	CANOPUS PLACE	MELTON	3337
LOT 45	NO 202	CENTENARY AVENUE	MELTON	3337
LOT 97	NO 319	CENTENARY AVENUE	MELTON	3337
LOT 22	NO 18	CHRISTINA CRESCENT	MELTON	3337
LOT 79		CHRISTINA CRESCENT	MELTON	3337
LOT 1	NO 30	CHRISTOPHER CRESCENT	MELTON	3337
LOT 5	NO 310	COBURNS ROAD	MELTON	3337
LOT 69	NO 14	CONNEMARRA CIRCUIT	MELTON	3337
LOT 33	NO 5	COVERNTRY PLACE	MELTON	3337
LOT 1163		CRAIGMORE PLACE	MELTON	3337
LOT 43	NO 35	CROXTON DRIVE	MELTON	3337
LOT 875		DALRAY CRESCENT	MELTON	3337
LOT 27	NO 38	DARLINGSFORD BOULEVARD	MELTON	3337
LOT 20	NO 54	DARLINGSFORD BOULEVARD	MELTON	3337
LOT 1	NO 57	DJERRIWARRH COURT	MELTON	3337
LOT 277	NO 9	DORSET PLACE	MELTON	3337
LOT 212	NO 19	FLEETWOOD CIRCUIT	MELTON	3337
LOT 62	NO 13	GALLERY AVENUE	MELTON	3337
LOT 185	NO 40	GAMALITE DRIVE	MELTON	3337
LOT 3	NO 6	GLOAMING RISE	MELTON	3337
LOT 191	NO 2	GREENHILLS DRIVE	MELTON	3337
LOT 61	NO 44	GRETAL GROVE	MELTON	3337
LOT 90	NO 73	GRETAL GROVE	MELTON	3337
LOT 520	NO 15	HARROWGATE COURT	MELTON	3337
LOT 514		HARROWGATE COURT	MELTON	3337
LOT 166	NO 1	HAYWOOD GROVE	MELTON	3337
LOT 23		HAYWOOD GROVE	MELTON	3337
LOT 73	NO 4	HEATHER COURT	MELTON	3337
LOT 1651	NO 29	HILTON WAY	MELTON	3337
LOT 62	NO 18	HODDLE COURT	MELTON	3337

Site LOT Number	Site Street Number	Site Street	Site Suburb	Site Postcode
LOT 32, 33,	NO 14-16	IRVING ROAD	MELTON	3337
34				
LOT 437	NO 1	JASMINE PLACE	MELTON	3337
LOT 122		JOLLEY RISE	MELTON	3337
LOT 22	NO 49	KILLARNEY DRIVE	MELTON	3337
LOT 27		KIM LANE	MELTON	3337
LOT 5251		KINGSMEAD PLACE	MELTON	3337
LOT 39	NO 9	KIRRA COURT	MELTON	3337
LOT 63	NO 36	KURRAJONG CRESCENT	MELTON	3337
LOT 97	NO 3	LAKESIDE COURT	MELTON	3337
LOT 98		LAKESIDE COURT	MELTON	3337
LOT 77		LAKEWOOD BOULEVARD	MELTON	3337
LOT 429	NO 1	LAWNWOOD COURT	MELTON	3337
LOT 48		LOMANDRA BOWL	MELTON	3337
LOT 79	NO 1	MACDOUGAL STREET	MELTON	3337
LOT 358	NO 6	MACDOUGAL STREET	MELTON	3337
LOT 433	NO 19	MADISON DRIVE	MELTON	3337
LOT 50	NO 10	MARINA DRIVE	MELTON	3337
LOT 296	NO 7	MARINA DRIVE	MELTON	3337
LOT 17	NO 13	MCBURNIE DRIVE	MELTON	3337
LOT 164		MCBURNIE DRIVE	MELTON	3337
LOT 165		MCBURNIE DRIVE	MELTON	3337
LOT 5064		MEADOW GLEN DRIVE	MELTON	3337
LOT 5432		NORTHGATE DRIVE	MELTON	3337
LOT 27	NO 22	PANGBOURNE AVENUE	MELTON	3337
LOT 9	110 22	PARKLEIGH DRIVE	MELTON	3337
LOT 9	NO 18	PRINCETON AVENUE	MELTON	3337
LOT 67	NO 5	PRODUCTION ROAD	MELTON	3337
LOT 5094	NO 45	RANFURLIE CIRCUIT	MELTON	3337
LOT 5091		RANFURLIE CIRCUIT	MELTON	3337
LOT 5091		RANFURLIE CIRCUIT	MELTON	3337
LOT 5092		RANFURLIE CIRCUIT	MELTON	3337
LOT 2034	NO 10	REGENT PLACE	MELTON	3337
LOT 2031	NO 7	REGENT PLACE	MELTON	3337
LOT 2033	NO 17	REVENUE STREET	MELTON	3337
LOT 458	NO 17 NO 29	RIVER VIEWS ROAD	MELTON	3337
LOT 132	NO 11	RIVER VIE WS ROAD	MELTON	3337
LOT 94		ROSLYN PARK DRIVE	MELTON	3337
LOT 96		ROSLYN PARK DRIVE	MELTON	3337
20170	NO 6	SANDLEWOOD PLACE	MELTON	3337
LOT 106		SANDLEWOOD PLACE	MELTON	3337
LOT 541	NO 13	SCARBOROUGH CRESCENT	MELTON	3337
LOT 541	NO 13 NO 39	SCOTT STREET	MELTON	
-				3337
LOT 133	NO 68 NO 40	SCOTT STREET	MELTON	3337
LOT 22		SECOND AVENUE	MELTON	3337
LOT 250	NO 9	SIRIUS WAY	MELTON	3337

Site LOT Number	Site Street Number	Site Street	Site Suburb	Site Postcode
LOT 174		SKIPTON STREET	MELTON	3337
	NO 5	SMOULT DRIVE	MELTON	3337
LOT 75	NO 52	SMOULT DRIVE	MELTON	3337
LOT 5378	NO 27	SOVEREIGN BOULEVARD	MELTON	3337
LOT 58	NO 5	SPRINGWOOD COURT	MELTON	3337
LOT 2053		STANFORD TERRACE	MELTON	3337
LOT 285		SUNRAY RISE	MELTON	3337
LOT 54	NO 4	THE EMBARKMENT BOULEVARD	MELTON	3337
LOT 2034	NO 16	THRICE LANE	MELTON	3337
LOT 2	NO 48	UNITT STREET	MELTON	3337
LOT 125		VALLEY VIEW GROVE	MELTON	3337
LOT 54		VALLEY VIEW GROVE	MELTON	3337
	NO 76	WESTLAKE DRIVE	MELTON	3337
LOT 5361		WESTLAKE DRIVE	MELTON	3337
LOT 521		WOTAN PLACE	MELTON	3337
LOT 308	NO 182	BROOKLYN ROAD	MELTON SOUTH	3338
LOT 78	NO 2	CAMPBELL COURT	MELTON SOUTH	3338
LOT 87	NO 22	DENNY PLACE	MELTON SOUTH	3338
LOT 377	NO 4	DUNROSSIL COURT	MELTON SOUTH	3338
	NO 26	FLINDERS ROAD	MELTON SOUTH	3338
LOT 353		GLENBROOK GARDENS	MELTON SOUTH	3338
LOT 74	NO 4	GREY BOX DRIVE	MELTON SOUTH	3338
LOT 75	NO 6	GREY BOX DRIVE	MELTON SOUTH	3338
LOT 77	NO 9	GREY BOX DRIVE	MELTON SOUTH	3338
LOT 506		HARROWGATE COURT	MELTON SOUTH	3338
LOT 172	NO 6	HUNGERFORD DRIVE	MELTON SOUTH	3338
LOT 65	NO 32	LAVARACK STREET	MELTON SOUTH	3338
	NO 5	MANSON DRIVE	MELTON SOUTH	3338
LOT 2	NO 29	MAPLEWOOD CLOSE	MELTON SOUTH	3338
LOT 91	NO 44	NEERIM STREET	MELTON SOUTH	3338
LOT 5	NO 1	RUPERTSWOOD DRIVE	MELTON SOUTH	3338
LOT 322	NO 13	RUSSELL COURT	MELTON SOUTH	3338
	NO 26	SPRINGBANK WAY	MELTON SOUTH	3338
LOT 168	NO 45	STANLEY CRESCENT	MELTON SOUTH	3338
LOT 45	NO 20	STRATHTULLOH CIRCUIT	MELTON SOUTH	3338
LOT 8		SWANEY COURT	MELTON SOUTH	3338
LOT 178	NO 1	WARATAH STREET	MELTON SOUTH	3338
LOT 535 &	NO 28	WILLS ROAD	MELTON SOUTH	3338
536				
LOT 886	NO 6	CATALINA PLACE	MELTON WEST	3337
LOT 193	NO 301	CENTENARY AVENUE	MELTON WEST	3337
LOT 33	NO 16	CHRISTINA CRESCENT	MELTON WEST	3337
LOT 462	NO 4	CORRIB COURT	MELTON WEST	3337
LOT 5146	NO 7	ELLESMERE GROVE	MELTON WEST	3337
LOT 111	NO 3	EVELYN CLOSE	MELTON WEST	3337
	NO 33	FAIRHAVEN BOULEVARD	MELTON WEST	3337

Site LOT Number	Site Street Number	Site Street	Site Suburb	Site Postcode
LOT 1044	NO 10	FERNEAUX PLACE	MELTON WEST	3337
LOT 78		GALLERY AVENUE	MELTON WEST	3337
LOT 4		GAMALITE DRIVE	MELTON WEST	3337
LOT 6		GAMALITE DRIVE	MELTON WEST	3337
LOT 29	NO 7	KIM LANE	MELTON WEST	3337
LOT 30		KIM LANE	MELTON WEST	3337
LOT 31		KIM LANE	MELTON WEST	3337
LOT 32		KIM LANE	MELTON WEST	3337
LOT 33		KIM LANE	MELTON WEST	3337
LOT 34		KIM LANE	MELTON WEST	3337
LOT 35		KIM LANE	MELTON WEST	3337
LOT 5059	NO 31	MEADOW GLEN DRIVE	MELTON WEST	3337
	NO 14	NODOSA GROVE	MELTON WEST	3337
LOT 37		OAKBANK COURT	MELTON WEST	3337
	NO 16	PARK LANE	MELTON WEST	3337
LOT 422		PARRIS AVENUE	MELTON WEST	3337
201 .22	NO 7	PAUL COURT	MELTON WEST	3337
LOT 24	NO 6	RAINSFORD PLACE	MELTON WEST	3337
LOT 5111	NO 2	RANFURLIE CIRCUIT	MELTON WEST	3337
LOT 5389	NO 11	ROSEDALE COURT	MELTON WEST	3337
201 3307	NO 13	ROSEDALE COURT	MELTON WEST	3337
LOT 2014	110 15	SOVEREIGN BOULEVARD	MELTON WEST	3338
LOT 2014 LOT 2049	NO 24	STABLEFORD CHASE	MELTON WEST	3337
LOT 2049 LOT 5168	110 24	SUNDERLAND WAY	MELTON WEST	3337
LOI 5108	NO 20	SURLA GROVE	MERLYNSTON	3337
LOT 593	NO 20	BALFOUR DRIVE	MERNDA	3754
LOT 595	NO 9	BALFOUR DRIVE	MERNDA	3754
LOT 394 LOT 115	NO 9 NO 22	BREADALBANE STREET	MERNDA	3754
LOT 115 LOT 605	1NO 22	CALLAWAY CRESCENT		3754
LOT 605		GOULBURN STREET	MERNDA	3754
	NO 13	HARRIERS STREET	MERNDA	
LOT 432			MERNDA	3754
LOT 508	NO 1	LANGDON DRIVE	MERNDA	3754
LOT 540	NO 19	LANGDON DRIVE	MERNDA	3754
LOT 541	NO 21	LANGDON DRIVE	MERNDA	3754
LOT 83	NO 14	PARISEL CIRCUIT	MERNDA	3754
LOT 90	NO 17	PERRY STREET	MERNDA	3754
LOT 205	NO 20	POWLETT STREET	MERNDA	3754
LOT 570	NO 26	RIORDAN CRESCENT	MERNDA	3754
LOT 573	NO 32	RIORDAN CRESCENT	MERNDA	3754
LOT 574	NO 34	RIORDAN CRESCENT	MERNDA	3754
	NO 18	ROMANVALE TERRACE	MERNDA	3754
LOT 222		ROWELL DRIVE	MERNDA	3754
LOT 219	NO 29	SUNNYBRAE DRIVE	MERNDA	3754
LOT 372		VIEWPOINT AVENUE	MERNDA	3754
LOT 320	NO 93	WATERVIEW DRIVE	MERNDA	3754
	NO 11	WESTGARTH ROAD	MERNDA	3754
	NO 13	WESTGARTH ROAD	MERNDA	3754

Site LOT Number	Site Street Number	Site Street	Site Suburb	Site Postcode
	NO 15	WESTGARTH ROAD	MERNDA	3754
LOT 355	NO 17	WESTGARTH ROAD	MERNDA	3754
	NO 7	WESTGARTH ROAD	MERNDA	3754
LOT 348	NO 3	WESTGARTH ROAD	MERNDA	3754
LOT 349	NO 5	WESTGARTH ROAD	MERNDA	3754
LOT 351	NO 9	WESTGARTH ROAD	MERNDA	3754
LOT 9	NO 85	DODEMIDE CIRCUIT	MERRIMU	3340
	NO 45	ARCADIA AVENUE	MICKLEHAM	3064
LOT 15	NO 45	ARCADIA AVENUE	MICKLEHAM	3064
LOT 32	NO 65	ARCADIA AVENUE	MICKLEHAM	3064
LOT 11	NO 30	CANOWINDRA CLOSE	MICKLEHAM	3064
	NO 45	CRANESBILL LANE	MICKLEHAM	3064
LOT 6	NO 5	JOLLY LANE	MICKLEHAM	3064
LOT 1	NO 490	MT. RIDLEY ROAD	MICKLEHAM	3064
	NO 315	OLD SYDNEY ROAD	MICKLEHAM	3064
	NO 2	VANESSA DRIVE	MICKLEHAM	3064
LOT 126	NO 14	ARTHUR PHILLIP WAY	MILL PARK	3082
LOT 234	NO 29	AUSTRALIS DRIVE	MILL PARK	3082
LOT 1113	NO 81	BUCKMASTER DRIVE	MILL PARK	3082
	NO 144	CENTENARY DRIVE	MILL PARK	3082
LOT 9168	NO 32	CHANDLER DRIVE	MILL PARK	3082
LOT 921	NO 5	FLINTOFF COURT	MILL PARK	3082
LOT 89	NO 120	GARDEN GROVE DRIVE	MILL PARK	3082
LOT 333	NO 61	GARDEN GROVE DRIVE	MILL PARK	3082
LOT 903	NO 6	GAZE COURT	MILL PARK	3082
LOT 1	NO 1	HAYLEY COURT	MILL PARK	3082
LOT 84	NO 16	HILLRISE COURT	MILL PARK	3082
LOT 92	NO 43	MAYBURY DRIVE	MILL PARK	3082
LOT 573	NO 38	PEUGEOT PURSUIT	MILL PARK	3082
LOT 218	NO 157	ROYCROFT AVENUE	MILL PARK	3082
LOT 8	UNIT 8 NO 2	STILLMAN DRIVE	MILL PARK	3082
LOT 580		VANBROOK WAY	MILL PARK	3082
LOT 1965	NO 24	WENDEN ROAD	MILL PARK	3082
LOT 245	NO 4	WHITE COURT	MILL PARK	3082
LOT 11	NO 13	KINGFORD STREET	MOE	3825
LOT 57		SHARNEE COURT	MOE	3825
LOT 18	NO 21	ADDISON STREET	MODE MOONEE PONDS	3039
LOT 10	NO 26	ARDMILLAN ROAD	MOONEE PONDS	3039
	NO 59	ATHOL STREET	MOONEE PONDS	3039
	NO 63	HOLMES ROAD	MOONEE PONDS	3039
LOT 203	NO 03	HUNTLEY STREET	MOONEE PONDS	3039
201200	NO 4	MCNAE STREET	MOONEE PONDS	3039
	NO 43	MOORE STREET	MOONEE PONDS	3039
	NO 674–676	MOOKE STREET MT. ALEXANDER ROAD	MOONEE PONDS	3039
LOT 1	NO 18	RAILWAY CRESCENT	MOONEE PONDS	3039
LOT 1 LOT 10	NO 18	STUART STREET	MOONEE PONDS	3039
	NO 4 NO 3	THE STRAND	MOONEE PONDS	3039

Site LOT Number	Site Street Number	Site Street	Site Suburb	Site Postcode
	NO 7	ATHOL STREET	MORELAND	3058
	NO 710	MOUNT MACEDON ROAD	MOUNT MACEDON	3441
LOT 1	NO 70	PINCHOFF LANE	MOUNT MACEDON	3441
LOT 68NI	NO 107	BUNGEELTAP SOUTH ROAD	MOUNT WALLACE	3352
LOT 21		GREENS ROAD	MT COTTRELL	3024
LOT 14		FINNIGAN COURT	MURCHISON	3610
	NO 2	DELACY COURT	NARRE WARREN SOUTH	3805
LOT 6	NO 3	GROSVENOR PLACE	NARRE WARREN SOUTH	3805
LOT 6		LONHRO COURT	NEW GISBORNE	3438
	NO 32	MORROW ROAD EAST	NEW GISBORNE	3438
LOT 17	NO 16	VERNON CLOSE	NEW GISBORNE	3438
LOT 1	NO 9	PITMAN STREET	NEWCOMB	3219
LOT 1& 2	NO 6	DAVIES STREET	NEWPORT	3015
LOT 60	NO 2	GORDON STREET	NEWPORT	3015
LOT 25	NO 40	GRAHAM STREET	NEWPORT	3015
LOT 29	NO 45	GRAHAM STREET	NEWPORT	3015
LOT 61	NO 4	HANSEN STREET	NEWPORT	3015
	NO 68	JUNCTION STREET	NEWPORT	3015
LOT 5	NO 1	MASON STREET	NEWPORT	3015
LOT 4	NO 8	ROSS STREET	NEWPORT	3015
LOT 35	NO 17	SAVIGE STREET	NEWPORT	3015
LOT 237	NO 56	GRANDVIEW ROAD	NIDDRIE	3042
LOT 7	NO 29	GROSVENOR STREET	NIDDRIE	3042
LOT 685	NO 95	HOTHAM ROAD	NIDDRIE	3042
LOT 17	NO 34	JACKSON STREET	NIDDRIE	3042
	NO 64	MURIEL STREET	NIDDRIE	3042
LOT 2	NO 35	RUTLAND STREET	NIDDRIE	3042
LOT 93	NO 31	SHAW STREET	NIDDRIE	3042
LOT 70	NO 32	SHAW STREET	NIDDRIE	3042
LOT 56	NO 4	SHAW STREET	NIDDRIE	3042
LOT 16	NO 22	FORSTER STREET	NOBLE PARK	3174
LOT 1	NO 2	GIDDINGS STREET	NORTH GEELONG	3215
LOT 1	NO 34	BASTING STREET	NORTHCOTE	3070
LOT 10	NO 85	CHRISTMAS STREET	NORTHCOTE	3070
LOT 69	NO 91	EMMALINE STREET	NORTHCOTE	3070
LOT 1	NO 1	GLADSTONE STREET	NORTHCOTE	3070
LOT 62	NO 38	HAWATERE STREET	NORTHCOTE	3070
LOT 1	NO 221	HIGH STREET	NORTHCOTE	3070
LOT 1	NO 7	HOPETOUN STREET	NORTHCOTE	3070
LOT 20	NO 72	ROSSMOYNE STREET	NORTHCOTE	3070
LOT 13	NO 3	CHRIS COURT	OAK PARK	3046
LOT 64	NO 4	CHRIS COURT	OAK PARK	3046
LOT 6	NO 106	DEVEREAUX STREET	OAK PARK	3046
LOT 2	NO 31	DEVENENCE STREET	OAK PARK	3046
LOT 2 LOT 319	NO 16	ETHEL STREET	OAK PARK	3046
LOT 1	NO 15	HERMIONE AVENUE	OAK PARK	3046
LOT 46	NO 13	HILLCREST ROAD	OAK PARK	3046

Site LOT Number	Site Street Number	Site Street	Site Suburb	Site Postcode
LOT 14	NO 18	JACARANDA STREET	OAK PARK	3046
LOT 157	NO 28	LEX GROVE	OAK PARK	3046
LOT 1	NO 4	MEAKER AVENUE	OAK PARK	3046
LOT 120	NO 23	NERISSA GROVE	OAK PARK	3046
	NO 680	PASCOE VALE ROAD	OAK PARK	3046
LOT L566 & 565		PASCOE VALE ROAD	OAK PARK	3046
	NO 107	SNELL GROVE	OAK PARK	3046
LOT 39	NO 39	STATION ROAD	OAK PARK	3046
LOT 412	NO 12	SYLVESTER STREET	OAK PARK	3046
	NO 112	VINCENT STREET	OAK PARK	3046
LOT 2	NO 14	WATT AVENUE	OAK PARK	3046
LOT 92	NO 122	WINIFRED STREET	OAK PARK	3046
LOT 38	NO 68	XAVIER STREET	OAK PARK	3046
LOT 47	NO 24	THE RIDGE	OAKLANDS JUNCTION	3063
LOT 2	NO 1-2	CONNEWARRE PLACE	OCEAN GROVE	3226
LOT 336	NO 8	ROSEBOURNE STREET	OCEAN GROVE	3226
LOT 41	NO 67	HALL STREET	ORMOND	3204
LOT 127	NO 41	QUEEN STREET	ORMOND	3204
LOT 67	NO 6	HUNTER LANE	PAKENHAM	3810
LOT 330	NO 1	MARQUIS COURT	PAKENHAM	3810
LOT 120	NO 22	ORCHARD VALLEY AVENUE	PAKENHAM	3810
LOT 200	NO 15	PAGE CLOSE	PAKENHAM	3810
LOT 2		SMITH ROAD	PARWAN	3340
LOT 6	NO 6	ARCHIBALD STREET	PASCOE VALE	3044
LOT 13	NO 29	ARNDT ROAD	PASCOE VALE	3044
	UNIT 2 NO 19	CALLANDER ROAD	PASCOE VALE	3044
LOT 10	NO 2	COLORADO STREET	PASCOE VALE	3044
LOT 3	NO 101	CUMBERLAND ROAD	PASCOE VALE	3044
LOT 52	NO 16	DALEY STREET	PASCOE VALE	3044
LOT 2	NO 178A	DERBY STREET	PASCOE VALE	3044
LOT 4	NO 229	DERBY STREET	PASCOE VALE	3044
LOT 58	NO 26	DOWNS STREET	PASCOE VALE	3044
LOT 9	NO 3	EARLS COURT	PASCOE VALE	3044
	NO 1	FARRINGTON STREET	PASCOE VALE	3044
LOT 7	NO 237	GAFFNEY STREET	PASCOE VALE	3044
LOT 55	NO 329	GAFFNEY STREET	PASCOE VALE	3044
LOT 24	NO 417	GAFFNEY STREET	PASCOE VALE	3044
LOT 10	NO 22	JOFFRE ROAD	PASCOE VALE	3044
LOT 8	NO 12	KAUMPLE STREET	PASCOE VALE	3044
	NO 7	KEVIN STREET	PASCOE VALE	3044
LOT 18	NO 10	LAKE AVENUE	PASCOE VALE	3044
	NO 10	LAKE AVENUE	PASCOE VALE	3044
	NO 131	LANDELLS ROAD	PASCOE VALE	3044
LOT 31	NO 135	LANDELLS ROAD	PASCOE VALE	3044
	NO 61	LANDELLS ROAD	PASCOE VALE	3044

Site LOT Number	Site Street Number	Site Street	Site Suburb	Site Postcode
LOT 47	NO 4	NORTHGATE STREET	PASCOE VALE	3044
LOT 1	NO 101	NORTHUMBERLAND ROAD	PASCOE VALE	3044
LOT 1	NO 94	NORTHUMBERLAND ROAD	PASCOE VALE	3044
	NO 94	NORTHUMBERLAND ROAD	PASCOE VALE	3044
LOT 86	NO 323	O'HEA STREET	PASCOE VALE	3044
LOT 44	NO 365	O'HEA STREET	PASCOE VALE	3044
LOT 37	NO 27	OLIVE GROVE	PASCOE VALE	3044
LOT 76	UNIT 176	PASCOE VALE GARDENS, DERBY STREET	PASCOE VALE	3044
LOT 42	NO 28	PLEASANT STREET	PASCOE VALE	3044
	UNIT 1 NO 14	PROSPECT STREET	PASCOE VALE	3044
LOT 27	NO 23	SIMS STREET	PASCOE VALE	3044
LOT 10	NO 27	SNELL GROVE	PASCOE VALE	3044
LOT 3	NO 8	STEWART STREET	PASCOE VALE	3044
LOT 2	NO 16	SUNBEAM STREET	PASCOE VALE	3044
LOT 9	NO 7	SUNSHINE STREET	PASCOE VALE	3044
	NO 3	SYLVAN GROVE	PASCOE VALE	3044
LOT 2	NO 48	SYLVAN GROVE	PASCOE VALE	3044
LOT 65	NO 5	VALE STREET	PASCOE VALE	3044
LOT 15	NO 33	WARATAH STREET	PASCOE VALE	3044
	NO 24	WESTGATE STREET	PASCOE VALE	3044
LOT 6	NO 17	WINDSOR STREET	PASCOE VALE	3044
LOT 24	NO 6	WINONA GROVE	PASCOE VALE	3044
LOT 1	NO 22	ANDERSON STREET	PASCOE VALE SOUTH	3044
LOT 311	NO 64	BALMORAL AVENUE	PASCOE VALE SOUTH	3044
LOT 96	NO 51	GRUNDY GROVE	PASCOE VALE SOUTH	3044
LOT 5	NO 34	HACKETT STREET	PASCOE VALE SOUTH	3044
LOT 1	NO 147	MELVILLE ROAD	PASCOE VALE SOUTH	3044
LOT 44	NO 365	O'HEA STREET	PASCOE VALE SOUTH	3044
-	NO 29	QUICK STREET	PASCOE VALE SOUTH	3044
LOT 3	NO 5	RAEBURN STREET	PASCOE VALE SOUTH	3044
LOT 521	NO 13	ROYAL PARADE	PASCOE VALE SOUTH	3044
LOT 522	NO 15	ROYAL PARADE	PASCOE VALE SOUTH	3044
LOT 176	NO 25	THE BOULEVARD	PASCOE VALE SOUTH	3044
2011/0	NO 30	WARD GROVE	PASCOE VALE SOUTH	3044
LOT 1&2	NO 57	WARD GROVE	PASCOE VALE SOUTH	3044
LOT 92	NO 2	MANNA MEWS	PLENTY	3090
LOT 1602	NO 55	BALTIMORE DRIVE	POINT COOK	3030
LOT 1395		BEACON AVENUE	POINT COOK	3030
LOT 2156		BRENNAN DRIVE	POINT COOK	3030
LOT 329	NO 8	BUCKMASTER GRANGE	POINT COOK	3030
LOT 1051	NO 6	CHARLTON PLACE	POINT COOK	3030
LOT 1031	NO 4	FAIRBRIDGE ROAD	POINT COOK	3030
LOT 2180	NO 9	INNISFAIL DRIVE	POINT COOK	3030
LOT 70 LOT 80	NO 11	LANCASTER DRIVE	POINT COOK	3030
LOT 57		LINCOLN HEATH BOULEVARD	POINT COOK	3030

Site LOT Number	Site Street Number	Site Street	Site Suburb	Site Postcode
LOT 76	NO 9	MAY GIBBS CIRCLE	POINT COOK	3030
LOT 956	NO 16	MCCAULEY STREET	POINT COOK	3030
LOT 1337	NO 73	NEPTUNE DRIVE	POINT COOK	3030
LOT 1336	NO 75	NEPTUNE DRIVE	POINT COOK	3030
LOT 1334	NO 79	NEPTUNE DRIVE	POINT COOK	3030
LOT 1332	NO 83	NEPTUNE DRIVE	POINT COOK	3030
LOT 1327	NO 93	NEPTUNE DRIVE	POINT COOK	3030
LOT 1	NO 454	POINT COOK ROAD	POINT COOK	3030
	SHOP 23	SANCTUARY LAKES CENTRE PTY LTD	POINT COOK	3030
LOT 249	NO 9	VERDURE STREET	POINT COOK	3030
LOT 26	NO 34	ALBERT STREET	PORT MELBOURNE	3207
LOT 112	NO 156	ROUSE STREET	PORT MELBOURNE	3207
LOT 11	NO 107	WILLIS STREET	PORTARLINGTON	3223
LOT 34	NO 28	BAYLISS STREET	PRESTON	3072
LOT 181	NO 14	BELGROVE STREET	PRESTON	3072
LOT 36	NO 115	BRUCE STREET	PRESTON	3072
LOT 10	NO 5	CONCORD STREET	PRESTON	3072
LOT 2	NO 61	ETON STREET	PRESTON	3072
LOT 31	NO 196	GOWER STREET	PRESTON	3072
LOT 29	NO 26	JAMES STREET	PRESTON	3072
LOT 3	NO 6	JESSIE STREET	PRESTON	3072
LOT 42	NO 6-8	KIMBER STREET	PRESTON	3072
LOT 37	NO 3	LARNE GROVE	PRESTON	3072
LOT 62	NO 2	LOVELACE STREET	PRESTON	3072
LOT 18	NO 36	MALPAS STREET	PRESTON	3072
LOT 212	NO 30	MATLOCK STREET	PRESTON	3072
LOT 1&2	NO 22	MILLER STREET	PRESTON	3072
LOT 11	NO 11	PAYWITT STREET	PRESTON	3072
LOT 3	NO 168	RAGLAN STREET	PRESTON	3072
LOT 1	NO 79	WOOD STREET	PRESTON	3072
LOT 2	NO 15	COLLINS STREET	PRESTON WEST	3072
	NO 75	LEICESTER STREET	PRESTON WEST	3072
LOT 22	NO 339	MURRAY ROAD	PRESTON WEST	3072
LOT 3	NO 91	REGENT STREET	PRESTON WEST	3072
LOT 19	NO 14	JULIA COURT	PYALONG	3521
LOT 119	NO 22	TENTERFIELD DRIVE	RAVENHALL	3023
	NO 20	ABERDEEN STREET	RESERVOIR	3073
LOT 2	NO 29	ASHLEY STREET	RESERVOIR	3073
	NO 27	AYR STREET	RESERVOIR	3073
LOT 15	NO 84	BARRY STREET	RESERVOIR	3073
LOT 2984	NO 51	BRAY STREET	RESERVOIR	3073
LOT 1	NO 157	BROADWAY ROAD	RESERVOIR	3073
	NO 12	CHEDDAR ROAD	RESERVOIR	3073
LOT 116	NO 35	COMPTON STREET	RESERVOIR	3073
	NO 104	CROOKSTON ROAD	RESERVOIR	3073
LOT 225	NO 71	CROOKSTON ROAD	RESERVOIR	3073

Site LOT Number	Site Street Number	Site Street	Site Suburb	Site Postcode
LOT 519	NO 34	DUMBARTON STREET	RESERVOIR	3073
LOT 1	NO 2B	ETHEL GROVE	RESERVOIR	3073
LOT 97	NO 16	EVANS CRESCENT	RESERVOIR	3073
LOT 1	NO 40	GELLIBRAND CRESCENT	RESERVOIR	3073
LOT 13	NO 678	GILBERT ROAD	RESERVOIR	3073
LOT 57	NO 1079	HIGH STREET	RESERVOIR	3073
	NO 931	HIGH STREET	RESERVOIR	3073
	NO 18	HORTON STREET	RESERVOIR	3073
LOT 55	NO 19	HOSKEN STREET	RESERVOIR	3073
LOT 1	NO 11	KEILOR AVENUE	RESERVOIR	3073
LOT 60	NO 15	KENNEDY STREET	RESERVOIR	3073
LOT 345	NO 55	LISTON AVENUE	RESERVOIR	3073
LOT 668	NO 15	MIRAND ROAD	RESERVOIR	3073
LOT 972	NO 3B	MORRIS STREET	RESERVOIR	3073
	NO 7	NOCTON STREET	RESERVOIR	3073
LOT 58	NO 68	O'CONNOR STREET	RESERVOIR	3073
LOT 2536	NO 138	RADFORD ROAD	RESERVOIR	3073
LOT 161	NO 60	ROYAL PARADE	RESERVOIR	3073
	NO 60	SESTON STREET	RESERVOIR	3073
LOT 190	NO 1A	TAYLOR AVENUE	RESERVOIR	3073
LOT 1	NO 2	TUNALEY PARADE	RESERVOIR	3073
LOT 185	NO 90	WHITELAW STREET	RESERVOIR	3073
LOT 95	NO 3	WRIGHT STREET	RESERVOIR	3073
	NO 59	ABINGER STREET	RICHMOND	3121
LOT 63	NO 3	JACKSON STREET	RICHMOND	3121
LOT 102		FILMER PLACE	RIDDELLS CREEK	3431
LOT 114		FILMER PLACE	RIDDELLS CREEK	3431
LOT 207		FILMER PLACE	RIDDELLS CREEK	3431
LOT 8	NO 86	GAP ROAD	RIDDELLS CREEK	3431
LOT 1	NO 82	MAIN ROAD	RIDDELLS CREEK	3431
LOT 15	NO 11	NOLANS ROAD	RIDDELLS CREEK	3431
LOT 4	NO 26	TROUATELLO WAY	RIDDELLS CREEK	3431
LOT 131	NO 29	ST DAVID STREET	RIPPLESIDE	3215
	NO 167-177	FAULKNERS ROAD	ROCKBANK	3335
LOT 74	NO 4	GREY BOX DRIVE	ROCKBANK	3335
LOT 1	NO 1967	KEILOR MELTON ROAD	ROCKBANK	3335
LOT 90	NO 7	IDA CRESCENT	ROMSEY	3434
LOT 206		LARISSA CLOSE	ROMSEY	3434
LOT 326	NO 18	MUIR COURT	ROMSEY	3434
LOT 317		SHAW DRIVE	ROMSEY	3434
LOT 16		STUARTFIELD AVENUE	ROMSEY	3434
LOT 33		STUARTFIELD AVENUE	ROMSEY	3434
LOT 5	NO 3	VALLEY VIEW COURT	ROMSEY	3434
LOT 184	NO 2	WHELANS PLACE	ROMSEY	3434
LOT 40	NO 6	CANTALA AVENUE	ROSANNA	3084
LOT 20	NO 14	SEVENTH AVENUE	ROSEBUD	3939
LOT 2	NO 201	PACES LANE	ROWSLEY	3340

Site LOT Number	Site Street Number	Site Street	Site Suburb	Site Postcode
	NO 12	AINSWORTH COURT	ROXBURGH PARK	3064
LOT 3777		AINSWORTH COURT	ROXBURGH PARK	3064
LOT 5240	NO 5	AMALFI COURT	ROXBURGH PARK	3064
LOT 2038	NO 14	AQUILA GROVE	ROXBURGH PARK	3064
	NO 9	AQUILA GROVE	ROXBURGH PARK	3064
	NO 2	ATLAS STREET	ROXBURGH PARK	3064
	NO 4	ATLAS STREET	ROXBURGH PARK	3064
LOT 4131	NO 1	AVONLEA COURT	ROXBURGH PARK	3064
	NO 17	BICKERTON WAY	ROXBURGH PARK	3064
LOT 4988	NO 4	BROADWAY STREET	ROXBURGH PARK	3064
LOT	NO 2-24	BROOKVALE COURT	ROXBURGH PARK	3064
5011-5022				
LOT 4995	NO 21	BRUSHWOOD CIRCUIT	ROXBURGH PARK	3064
LOT 4960	NO 6	BRUSHWOOD CIRCUIT	ROXBURGH PARK	3064
LOT 5001		BRUSHWOOD CIRCUIT	ROXBURGH PARK	3064
LOT 4906	NO 1	CEDARWOOD WAY	ROXBURGH PARK	3064
LOT 2027	NO 7	CENTAURUS AVENUE	ROXBURGH PARK	3064
LOT 4825	NO 9	CHESTERVILLE COURT	ROXBURGH PARK	3064
LOT 4828		CHESTERVILLE COURT	ROXBURGH PARK	3064
LOT 4564	NO 3	COLCHESTER CIRCUIT	ROXBURGH PARK	3064
LOT 4563	NO 5	COLCHESTER CIRCUIT	ROXBURGH PARK	3064
LOT 56	NO 15	CORONET AVENUE	ROXBURGH PARK	3064
	NO 21	CORONET AVENUE	ROXBURGH PARK	3064
LOT 6	NO 23	CORONET AVENUE	ROXBURGH PARK	3064
LOT 20	NO 51	CORONET AVENUE	ROXBURGH PARK	3064
	NO 4	DARNLEY PLACE	ROXBURGH PARK	3064
LOT 4247	NO 2	EBRO COURT	ROXBURGH PARK	3064
LOT 4743	NO 18	EDGEWOOD ROAD	ROXBURGH PARK	3064
LOT 4752	NO 7	EDGEWOOD ROAD	ROXBURGH PARK	3064
	NO 12	FAIRVIEW DRIVE	ROXBURGH PARK	3064
LOT 4611	NO 12	FLOWERDALE CRESCENT	ROXBURGH PARK	3064
LOT 3518	NO 2	GAUSSBERG WALK	ROXBURGH PARK	3064
LOT 4922	NO 13	GLENVIEW STREET	ROXBURGH PARK	3064
LOT 4917		GLENVIEW STREET	ROXBURGH PARK	3064
LOT 2821	NO 12	HAMMOND PLACE	ROXBURGH PARK	3064
201 2021	NO 5	HANNAM COURT	ROXBURGH PARK	3064
	NO 7	HANNAM COURT	ROXBURGH PARK	3064
LOT 4184	NO 7	HARMONY COURT	ROXBURGH PARK	3064
LOT 233	NO 14	HARVEY COURT	ROXBURGH PARK	3064
LOT 255	NO 14	HAWKER AVENUE	ROXBURGH PARK	3064
101 2303	NO 132	HAWKEK AVENUE HAYFIELD ROAD	ROXBURGH PARK	3064
LOT 4703	NO 132	HAYFIELD ROAD	ROXBURGH PARK	3064
101 7/03	NO 17 NO 57	HAYFIELD ROAD	ROXBURGH PARK	3064
	NO 59			3064
LOT 4879	NO 59	HAYFIELD ROAD HAYFIELD ROAD	ROXBURGH PARK	
			ROXBURGH PARK	3064
LOT 5053	NO 83	HAYFIELD ROAD	ROXBURGH PARK	3064

Site LOT Number	Site Street Number	Site Street	Site Suburb	Site Postcode
LOT 4806		HAYFIELD ROAD	ROXBURGH PARK	3064
LOT 4845		HAYFIELD ROAD	ROXBURGH PARK	3064
	NO 10	HURLEY RISE	ROXBURGH PARK	3064
LOT 3768	NO 13	HURLEY RISE	ROXBURGH PARK	3064
	NO 5	JAMIESON CLOSE	ROXBURGH PARK	3064
LOT 2646	NO 23	KENNEDY PARADE	ROXBURGH PARK	3064
	NO 72	KENNEDY PARADE	ROXBURGH PARK	3064
LOT 4769	NO 5	KINGDOM COURT	ROXBURGH PARK	3064
	NO 1	KORAB PLACE	ROXBURGH PARK	3064
LOT 713	NO 10	KORAB PLACE	ROXBURGH PARK	3064
LOT 3372	NO 21	LACHLAN CRESCENT	ROXBURGH PARK	3064
LOT 5252	NO 82	LAKESIDE DRIVE	ROXBURGH PARK	3064
LOT 5268	NO 88	LAKESIDE DRIVE	ROXBURGH PARK	3064
LOT 4788	NO 12	LIMERICK COURT	ROXBURGH PARK	3064
	NO 29	LIMPOPA SQUARE	ROXBURGH PARK	3064
LOT 3898	NO 31	LIMPOPA SQUARE	ROXBURGH PARK	3064
	NO 51	LIMPOPA SQUARE	ROXBURGH PARK	3064
LOT 4044	NO 11	LOCKWOOD DRIVE	ROXBURGH PARK	3064
201 1011	NO 26	LOCKWOOD DRIVE	ROXBURGH PARK	3064
LOT 4925	NO 64	LOCKWOOD DRIVE	ROXBURGH PARK	3064
LOT 4932	NO 79	LOCKWOOD DRIVE	ROXBURGH PARK	3064
LOT 4059		LOCKWOOD DRIVE	ROXBURGH PARK	3064
LOT 4910		LOCKWOOD DRIVE	ROXBURGH PARK	3064
LOT 5131	NO 1	LOMBARD STREET	ROXBURGH PARK	3064
LOT 2256	NO 2	LYNX AVENUE	ROXBURGH PARK	3064
LOT 2269	NO 3	LYNX AVENUE	ROXBURGH PARK	3064
LOT 3124	NO 11	MACKAY WALK	ROXBURGH PARK	3064
201 5124	NO 6	MADIGAN COURT	ROXBURGH PARK	3064
LOT 5110	NO 10	MAISIE COURT	ROXBURGH PARK	3064
LOI JIIU	NO 10	MAISIE COURT	ROXBURGH PARK	3064
LOT 4669	NO II	MALABAR STREET	ROXBURGH PARK	3064
LOT 708	NO 10	MARKHAM COURT	ROXBURGH PARK	3064
LOT 4326	NO 10	MARKHAM COOKI MCKEOWN CRESCENT	ROXBURGH PARK	3064
LOT 4320 LOT 2525	NO 105	MCPHERSON BOULEVARD	ROXBURGH PARK	3064
LOT 2525	NO 103	MCPHERSON BOULEVARD	ROXBURGH PARK	3064
LOT 2323 LOT 3216	NO 99	MELLOR RISE	ROXBURGH PARK	3064
LOT 3216 LOT 4134		MERRIVALE PLACE	ROXBURGH PARK	3064
LOT 4134 LOT 1747	NO 22	MURCHISON DRIVE	ROXBURGH PARK	3064
LOT 1/4/ LOT 3456	110 22	MURRAY WALK	ROXBURGH PARK	3064
101 3430	NO 6	ORLANDO DRIVE	ROXBURGH PARK	3064
LOT 2215	NO 6 NO 44			3064
LOT 3315	110 44	PAROO AVENUE	ROXBURGH PARK	
LOT 3318	NO 11	PAROO AVENUE	ROXBURGH PARK	3064
LOT 5073	NO 11	PEARTREE COURT	ROXBURGH PARK	3064
LOT 5119	NO 12	PEARTREE COURT	ROXBURGH PARK	3064
LOT 5077	NO 22	PEARTREE COURT	ROXBURGH PARK	3064
	NO 23	PINNOCK AVENUE	ROXBURGH PARK	3064
	NO 28	PINNOCK AVENUE	ROXBURGH PARK	3064

Site LOT Number	Site Street Number	Site Street	Site Suburb	Site Postcode
	NO 44	RAVENHILL BOULEVARD	ROXBURGH PARK	3064
	NO 8	REARDEN CRESCENT	ROXBURGH PARK	3064
LOT 4734		REDCLIFFS CRESCENT	ROXBURGH PARK	3064
LOT 3705		RIO GRANDE DRIVE	ROXBURGH PARK	3064
LOT 5243	NO 3	RIVERINA AVENUE	ROXBURGH PARK	3064
LOT 5234	NO 6	RIVERINA AVENUE	ROXBURGH PARK	3064
	NO 7	RIVERINA AVENUE	ROXBURGH PARK	3064
LOT 660	NO 52	ROSSITER AVENUE	ROXBURGH PARK	3064
	NO 30	ROSTRON WAY	ROXBURGH PARK	3064
LOT 3878	NO 10	SANDOVER DRIVE	ROXBURGH PARK	3064
	NO 53	SANDOVER DRIVE	ROXBURGH PARK	3064
LOT 3879	NO 8	SANDOVER DRIVE	ROXBURGH PARK	3064
LOT 3442	NO 17	SANTA CRUZ BOULEVARD	ROXBURGH PARK	3064
LOT 3442		SANTA CRUZ BOULEVARD	ROXBURGH PARK	3064
	NO 9	SHANNON GROVE	ROXBURGH PARK	3064
LOT 3419		SHANNON GROVE	ROXBURGH PARK	3064
2010.11	NO 12	SHORTRIDGE CIRCUIT	ROXBURGH PARK	3064
	NO 4	SNOWDEN PLACE	ROXBURGH PARK	3064
LOT 35		SNOWDEN PLACE	ROXBURGH PARK	3064
LOT 1894	NO 46	SOMMERVILLE DRIVE	ROXBURGH PARK	3064
201 1071	NO 14	STAINSBY CRESCENT	ROXBURGH PARK	3064
LOT 4780	NO 14	STATESMAN AVENUE	ROXBURGH PARK	3064
LOT 4763	NO 4	STATESMAN AVENUE	ROXBURGH PARK	3064
LO1 4705	NO 42	STATESMAN AVENUE	ROXBURGH PARK	3064
LOT 4767	110 42	STATESMAN AVENUE	ROXBURGH PARK	3064
LOT 4707		STATESMAN AVENUE	ROXBURGH PARK	3064
LOT 48/1 LOT 3081	NO 21	STILLWELL CRESCENT	ROXBURGH PARK	3064
LOT 3081	NO 28	STILLWELL CRESCENT	ROXBURGH PARK	3064
LOT 3115	NO 20	STILLWELL CRESCENT	ROXBURGH PARK	3064
LOT 5115	NO 7	TERRELL COURT	ROXBURGH PARK	3064
LOT 3915	NO 19	THAMES WAY	ROXBURGH PARK	3064
LOT 3913	NO 19	THAMES WAY	ROXBURGH PARK	3064
LOT 3918	NO 23	THAMES WAY	ROXBURGH PARK	3064
LOT 1956	NO 27	THE RIDGE	ROXBURGH PARK	3064
LOT 1938 LOT 2514	NO 6 NO 5	THOMAS STREET	ROXBURGH PARK	3064
	NO 5			
LOT 4047	NO 16	TIFFANY CRESCENT	ROXBURGH PARK	3064
LOT 4297	NO 16	TIGRIS COURT	ROXBURGH PARK	3064
LOT 4523	NO 15	TUSCANY COURT	ROXBURGH PARK	3064
	NO 36	VILLAWOOD AVENUE	ROXBURGH PARK	3064
	NO 42	VILLAWOOD AVENUE	ROXBURGH PARK	3064
	NO 58	VILLAWOOD AVENUE	ROXBURGH PARK	3064
I OT 51 (1	NO 71	VILLAWOOD AVENUE	ROXBURGH PARK	3064
LOT 5161	NO 77	VILLAWOOD AVENUE	ROXBURGH PARK	3064
LOT 5168		VILLAWOOD AVENUE	ROXBURGH PARK	3064
LOT 4965		VILLAWOOD AVENUE	ROXBURGH PARK	3064
LOT 5214	NO 23	WATERSEDGE WAY	ROXBURGH PARK	3064
LOT 5227	NO 30	WATERSEDGE WAY	ROXBURGH PARK	3064

Site LOT Number	Site Street Number	Site Street	Site Suburb	Site Postcode
LOT 5228	NO 32	WATERSEDGE WAY	ROXBURGH PARK	3064
	NO 32	WATERSEDGE WAY	ROXBURGH PARK	3064
LOT 5208		WATERSEDGE WAY	ROXBURGH PARK	3064
LOT 5217		WATERSEDGE WAY	ROXBURGH PARK	3064
LOT 4591	NO 1	WATTLEVIEW ROAD	ROXBURGH PARK	3064
LOT 518	NO 17	WESTERFOLDS LOOP	ROXBURGH PARK	3064
LOT 1285	NO 6	WHEATLEY AVENUE	ROXBURGH PARK	3064
	NO 19	WHILTSHIRE DRIVE	ROXBURGH PARK	3064
LOT 4406	NO 14	WILD CRESCENT	ROXBURGH PARK	3064
	NO 2	WILD CRESCENT	ROXBURGH PARK	3064
	NO 38	WILD CRESCENT	ROXBURGH PARK	3064
LOT 315	NO 15	CORONNA STREET	RYE	3941
LOT 2	NO 5	DRYDEN PLACE	SALE	3850
LOT 21	NO 34	JAMISON STREET	SEABROOK	3028
LOT 38	NO 80	ST ANTHONY COURT	SEABROOK	3028
LOT 1	NO 21	HENRY STREET	SEDDON	3011
LOT 106		FLEET STREET	SOMERTON	3062
LOT 1	NO 125–175	PATULLOS LANE	SOMERTON	3062
LOT 677	NO 13	AXA WAY	SOUTH KINGSVILLE	3752
LOT 29	NO 10	BELINDA COURT	SOUTH MORANG	3752
LOT 18	NO 23	BELINDA COURT	SOUTH MORANG	3752
LOT 5	NO 30	BELINDA COURT	SOUTH MORANG	3752
LOT 23	NO 6	BLOOMFIELD DRIVE	SOUTH MORANG	3752
LOT 320	NO 54	CAPRI CLOSE	SOUTH MORANG	3752
LOT 542		CORYMBIA GROVE	SOUTH MORANG	3752
LOT 628	NO 2	DOVE TERRACE	SOUTH MORANG	3752
LOT 628	110 2	DOVE TERRACE	SOUTH MORANG	3752
LOT 629		DOVE TERRACE	SOUTH MORANG	3752
LOT 630		DOVE TERRACE	SOUTH MORANG	3752
LOT 631		DOVE TERRACE	SOUTH MORANG	3752
LOT 632		DOVE TERRACE	SOUTH MORANG	3752
LOT 632		DOVE TERRACE	SOUTH MORANG	3752
201000	NO 14	EILDON CIRCUIT	SOUTH MORANG	3752
LOT 33	NO 2	ELLABELLA COURT	SOUTH MORANG	3752
20135	NO 6	EMBLING AVENUE	SOUTH MORANG	3752
LOT 504		FEATHERPARK TERRACE	SOUTH MORANG	3752
LOT 37	NO 10	FITZGERALD DRIVE	SOUTH MORANG	3752
LOT 38	NO 12	FITZGERALD DRIVE	SOUTH MORANG	3752
LOT 34	NO 4	FITZGERALD DRIVE	SOUTH MORANG	3752
LOT 34	NO 4 NO 6	FITZGERALD DRIVE	SOUTH MORANG	3752
LOT 55	NO 7	GLORY STREET	SOUTH MORANG	3752
LOT 9162	NO 14	GRANGE DRIVE	SOUTH MORANG	3752
LOT 4041		GRAVLIER WAY	SOUTH MORANG	3752
LOT 4041	NO 12	HANMER DRIVE	SOUTH MORANG	3752
LOT 11	NO 12 NO 34	HARMONY DRIVE	SOUTH MORANG	3752
LOT 44	NO 34 NO 36	HARMONY DRIVE	SOUTH MORANG	3752
LOT 43	NO 36 NO 38	HARMONY DRIVE	SOUTH MORANG	3752

Site LOT Number	Site Street Number	Site Street	Site Suburb	Site Postcode
LOT 4	NO 3	HAVEN CLOSE	SOUTH MORANG	3752
LOT 3	NO 5	HAVEN CLOSE	SOUTH MORANG	3752
LOT 2	NO 7	HAVEN CLOSE	SOUTH MORANG	3752
LOT 1	NO 9	HAVEN CLOSE	SOUTH MORANG	3752
LOT 305	NO 4	HILLSIDE TERRACE	SOUTH MORANG	3752
LOT 467	NO 5	JARDIER TERRACE	SOUTH MORANG	3752
LOT 9045	NO 29	JINDABYNE AVENUE	SOUTH MORANG	3752
LOT 7141	NO 9	KESTREL ROAD	SOUTH MORANG	3752
LOT 11	NO 19	KITCHIN ROAD	SOUTH MORANG	3752
LOT 49		KUMBA COURT	SOUTH MORANG	3752
LOT 929	NO 19	LEWINS RAIL AVENUE	SOUTH MORANG	3752
LOT 1002	NO 37	LEWINS RAIL AVENUE	SOUTH MORANG	3752
LOT 4172	NO 9	LYONS RISE	SOUTH MORANG	3752
LOT 4191		LYONS RISE	SOUTH MORANG	3752
LOT 631	NO 51	PANTON GAP DRIVE	SOUTH MORANG	3752
LOT 125		PLENTY ROAD	SOUTH MORANG	3752
LOT 1330	NO 28	POPPY DRIVE	SOUTH MORANG	3752
LOT 1316	NO 32	POPPY DRIVE	SOUTH MORANG	3752
LOT 1315	NO 34	POPPY DRIVE	SOUTH MORANG	3752
LOT 42	NO 3	SAIN COURT	SOUTH MORANG	3752
LOT 320	NO 12	SANDPIPER WAY	SOUTH MORANG	3752
LOT 1031	NO 3	SORREL COURT	SOUTH MORANG	3752
LOT 1036	NO 9	SORREL COURT	SOUTH MORANG	3752
LOT 309	NO 102	STAGECOACH BOULEVARD	SOUTH MORANG	3752
LOT 3	NO 7	THE LAKES BOULEVARD	SOUTH MORANG	3752
LOT 94	NO 32	THE STRAND	SOUTH MORANG	3752
LOT 95	NO 36	THE STRAND	SOUTH MORANG	3752
LOT 1758	NO 25	TUROSS CRESCENT	SOUTH MORANG	3752
LOT 1748	NO 5	TUROSS CRESCENT	SOUTH MORANG	3752
LOT 63	NO 4	VALLEY VIEW COURT	SOUTH MORANG	3752
LOT 1474	NO 145	VINCENT DRIVE	SOUTH MORANG	3752
LOT 88	NO 24	BIRMINGHAM STREET	SPOTSWOOD	3015
LOT 1	NO 1\25	DAVIS WAY	SPRINGVALE	3171
	NO 16	BALMORAL CLOSE	STALBANS	3021
LOT 2	NO 13	BATTEN STREET	STALBANS	3021
LOT 127	NO 36	BEAVER STREET	STALBANS	3021
LOT 1	NO 118	BIGGS STREET	STALBANS	3021
LOT 668	NO 44	CHEDGEY DRIVE	STALBANS	3021
LOT 152	NO 21	CRAIGIELEA AVENUE	STALBANS	3021
LOT 10	NO 13	ELIZABETH STREET	STALBANS	3021
LOT 5	NO 7	GEORGE STREET	STALBANS	3021
LOT 101	NO 21	GUNYAH MEWS	STALBANS	3021
LOT 332	NO 24	HARCOURT AVENUE	STALBANS	3021
LOT 20	NO 40	HENRY STREET	STALBANS	3021
LOT 20	NO 40	HENRY STREET	ST ALBANS ST ALBANS	3021
LOT 2830	NO 40	HOWARDSON CIRCUIT	ST ALBANS ST ALBANS	3021
LOT 2850	NO 23	JAMES STREET	ST ALBANS ST ALBANS	3021

Site LOT Number	Site Street Number	Site Street	Site Suburb	Site Postcode
LOT 2	NO 1\9	LESLIE STREET	STALBANS	3021
LOT 504	NO 69	LESTER AVENUE	STALBANS	3021
LOT 2	NO 217	MAIN ROAD EAST	STALBANS	3021
LOT 34	NO 125	POWER STREET	STALBANS	3021
LOT 958	NO 129	ST ALBANS ROAD	STALBANS	3021
LOT 349	NO 44	WALMER AVENUE	STALBANS	3021
LOT 3	NO 21	WEST ESPLANADE	STALBANS	3021
LOT 76	NO 7	YORK STREET	STALBANS	3021
LOT 1	NO 45	IVANHOE AVENUE	ST ALBANS EAST	3021
	NO 121	FITZROY STREET	ST KILDA	3182
	NO 11	BOURNIAN AVENUE	STRATHMORE	3041
LOT 106	NO 5	BOURNIAN AVENUE	STRATHMORE	3041
LOT 365	NO 56	BOURNIAN AVENUE	STRATHMORE	3041
LOT 932	NO 1	BROSNAN CRESCENT	STRATHMORE	3041
LOT 6	NO 70	CARNARVON ROAD	STRATHMORE	3041
LOT 343	NO 33	COLLEGIAN AVENUE	STRATHMORE	3041
LOT 36	NO 16	CRANWELL AVENUE	STRATHMORE	3041
LOT 783	NO 19	DAGONET STREET	STRATHMORE	3041
LOT 183	NO 30	GRAMMAR STREET	STRATHMORE	3041
LOT 96	NO 34	HAYES ROAD	STRATHMORE	3041
LOT 267	NO 44	HILLSYDE PARADE	STRATHMORE	3041
LOT 30	NO 19	KERNAN STREET	STRATHMORE	3041
	NO 5	KILBURN STREET	STRATHMORE	3041
LOT 19	NO 16	LIND STREET	STRATHMORE	3041
LOT 20	NO 50	LLOYD STREET	STRATHMORE	3041
LOT 611	NO 155	MASCOMA STREET	STRATHMORE	3041
LOT 928	NO 32	MASCOMA STREET	STRATHMORE	3041
LOT 875	NO 59	MASCOMA STREET	STRATHMORE	3041
LOT 105	NO 349	NAPIER STREET	STRATHMORE	3041
LOT 32	NO 43	ROLAND AVENUE	STRATHMORE	3041
LOT 75	NO 15	THE CROSSWAY	STRATHMORE	3041
LOT 950	NO 1	THOR STREET	STRATHMORE	3041
LOT 954	NO 10	THOR STREET	STRATHMORE	3041
LOT 32	NO 5	WICKHAM GROVE	STRATHMORE	3041
LOT 173	NO 15	WILLIAMSON AVENUE	STRATHMORE	3041
LOT 13	NO 258	WOODLAND STREET	STRATHMORE	3041
LOT 90	NO 32	YORK STREET	STRATHMORE	3041
LOT 401	NO 31	CARAVELLE CRESCENT	STRATHMORE HEIGHTS	3041
LOT 36	NO 1	CLAYTON ROAD	STRATHMORE HEIGHTS	3041
	NO 2	COWPER STREET	STRATHMORE HEIGHTS	3041
LOT 256	NO 326	MASCOMA STREET	STRATHMORE HEIGHTS	3041
LOT 66	NO 384	MASCOMA STREET	STRATHMORE HEIGHTS	3041
LOT 10	NO 114	ANDERSON ROAD	SUNBURY	3429
LOT 16	NO 72	ANDERSON ROAD	SUNBURY	3429
LOT 123	NO 18	ARCHER AVENUE	SUNBURY	3429
LOT 31	NO 36	ARCHER AVENUE	SUNBURY	3429
LOT 33	NO 40	ARCHER AVENUE	SUNBURY	3429

Site LOT Number	Site Street Number	Site Street	Site Suburb	Site Postcode
	NO 26	ARDCLONEY DRIVE	SUNBURY	3429
LOT 18	NO 28	BACKHAUS AVENUE	SUNBURY	3429
	NO 9	BALMORAL CIRCUIT	SUNBURY	3429
	NO 170	BELLEVIEW DRIVE	SUNBURY	3429
LOT 344	NO 61	BELLEVIEW DRIVE	SUNBURY	3429
	NO 9	BELLEVIEW DRIVE	SUNBURY	3429
LOT 2330		BELLEVIEW DRIVE	SUNBURY	3429
	NO 34	BLAXLAND DRIVE	SUNBURY	3429
LOT 100	NO 34	BLAXLAND DRIVE	SUNBURY	3429
LOT 122	NO 10	BLUEBUSH COURT	SUNBURY	3429
LOT 1523	NO 24	BRIARWOOD COURT	SUNBURY	3429
	NO 27	BUNDANOON AVENUE	SUNBURY	3429
	NO 31	BUNDANOON AVENUE	SUNBURY	3429
LOT 572		BURGE DRIVE	SUNBURY	3429
LOT 13	NO 2	CHURCHILL PLACE	SUNBURY	3429
	NO 2	CITRIODORA CRESCENT	SUNBURY	3429
LOT 391	NO 1	CLARET ASH DRIVE	SUNBURY	3429
LOT 1954	NO 8	CLYDE COURT	SUNBURY	3429
LOT 2041		CLYDE COURT	SUNBURY	3429
LOT 2184	NO 12	CLYDESDALE WAY	SUNBURY	3429
LOT 505	NO 3	COTTER PLACE	SUNBURY	3429
LOT 637	NO 32	COVER DRIVE	SUNBURY	3429
LOT 362	NO 65	COVER DRIVE	SUNBURY	3429
	NO 45	CURTIS AVENUE	SUNBURY	3429
LOT 717		CURTIS AVENUE	SUNBURY	3429
LOT 224	NO 12	DALKEITH COURT	SUNBURY	3429
	NO 37	DAVENPORT DRIVE	SUNBURY	3429
	NO 6	DAWN COURT	SUNBURY	3429
	NO 27	FINGLETON CRESCENT	SUNBURY	3429
LOT 560	NO 7	FINGLETON CRESCENT	SUNBURY	3429
LOT 401	NO 14	FULLBROOK DRIVE	SUNBURY	3429
LOT 63	NO 18	FULLWOOD DRIVE	SUNBURY	3429
LOT 60	NO 81	FULLWOOD DRIVE	SUNBURY	3429
LOT 9	NO 165	GELLIES ROAD	SUNBURY	3429
LOT 516	NO 27	GRAPEVIEW GROVE	SUNBURY	3429
	NO 12	GROUT COURT	SUNBURY	3429
LOT 484	NO 2	GROUT COURT	SUNBURY	3429
LOT 26	NO 105	HARKER STREET	SUNBURY	3429
	NO 29	HEATHERBRAE CRESCENT	SUNBURY	3429
LOT 503	NO 20	HIGGS CIRCUIT	SUNBURY	3429
	NO 66	HIGHGROVE DRIVE	SUNBURY	3429
LOT 295	NO 7	HOTHAM COURT	SUNBURY	3429
	NO 7	HOTHAM COURT	SUNBURY	3429
	NO 6	HOYLAKE COURT	SUNBURY	3429
	NO 4	HUME STREET	SUNBURY	3429
	NO 84	JACKSON STREET	SUNBURY	3429
LOT 31	NO 15	KATHRYN COURT	SUNBURY	3429

Site LOT Number	Site Street Number	Site Street	Site Suburb	Site Postcode
LOT 36	NO 5	KATHRYN COURT	SUNBURY	3429
LOT 9		KATHRYN COURT	SUNBURY	3429
LOT 1596	NO 24	LA PEROUSE CLOSE	SUNBURY	3429
LOT 32A	NO 480	LANCEFIELD ROAD	SUNBURY	3429
	NO 3	MANNING COURT	SUNBURY	3429
	NO 9	MARTENS COURT	SUNBURY	3429
LOT 5	NO 4	MAYFIN COURT	SUNBURY	3429
LOT 402	NO 70	MCEWEN DRIVE	SUNBURY	3429
LOT 167	NO 90	MCKELL AVENUE	SUNBURY	3429
	NO 32	MILLER STREET	SUNBURY	3429
LOT 26	NO 194	MITCHELLS LANE	SUNBURY	3429
	NO 241	MITCHELLS LANE	SUNBURY	3429
	NO 34	MITCHELLS LANE	SUNBURY	3429
LOT 1996	NO 15	MURDOCH COURT	SUNBURY	3429
LOT 1979		MURDOCH COURT	SUNBURY	3429
	NO 26	OLDBURY AVENUE	SUNBURY	3429
LOT 111	NO 3	OLDBURY AVENUE	SUNBURY	3429
LOT 4	NO 190	O'SHANASSY STREET	SUNBURY	3429
LOT 33	NO 100	PALMER ROAD	SUNBURY	3429
LOT 45	NO 180	PALMER ROAD	SUNBURY	3429
	NO 173	PHILLIP DRIVE	SUNBURY	3429
LOT 31	NO 175	PHILLIP DRIVE	SUNBURY	3429
	NO 25	PHILLIP DRIVE	SUNBURY	3429
	NO 84	PHILLIP DRIVE	SUNBURY	3429
	NO 17	POWLETT STREET	SUNBURY	3429
LOT 1	NO 341	RACECOURSE ROAD	SUNBURY	3429
LOT 1	NO 345	RACECOURSE ROAD	SUNBURY	3429
LOT 16	NO 10	RAINE COURT	SUNBURY	3429
	NO 12	RAINE COURT	SUNBURY	3429
	NO 14	RAINE COURT	SUNBURY	3429
LOT 13	NO 16	RAINE COURT	SUNBURY	3429
LOT 12	NO 18	RAINE COURT	SUNBURY	3429
	NO 6	RAINE COURT	SUNBURY	3429
LOT 585	NO 10	RED ROBIN LANE	SUNBURY	3429
	NO 14	REGHON DRIVE	SUNBURY	3429
	NO 139	RESERVOIR ROAD	SUNBURY	3429
	NO 198	RESERVOIR ROAD	SUNBURY	3429
	NO 200	RESERVOIR ROAD	SUNBURY	3429
	NO 475	RESERVOIR ROAD	SUNBURY	3429
LOT 11	NO 73	RESERVOIR ROAD	SUNBURY	3429
LOT 10	NO 75	RESERVOIR ROAD	SUNBURY	3429
LOT 10	NO 20	RICHARDSON STREET	SUNBURY	3429
LOT 717	NO 20	RITCHIE COURT	SUNBURY	3429
LOT 7	NO 15	ROLLING MEADOWS DRIVE	SUNBURY	3429
LOT 9	NO 19	ROLLING MEADOWS DRIVE	SUNBURY	3429
2017	NO 19	ROLLING MEADOWS DRIVE	SUNBURY	3429
	NO 21	RUPERTSDALE ROAD	SUNBURY	3429

Site LOT Number	Site Street Number	Site Street	Site Suburb	Site Postcode
LOT 208	NO 39	RUTHVEN STREET	SUNBURY	3429
LOT 1892	NO 16	RUYTON COURT	SUNBURY	3429
LOT 2050	NO 17	RUYTON COURT	SUNBURY	3429
LOT 2049	NO 19	RUYTON COURT	SUNBURY	3429
LOT 1893		RUYTON COURT	SUNBURY	3429
LOT 504	NO 7	SALESIAN COURT	SUNBURY	3429
	NO 17	SHETLAND WAY	SUNBURY	3429
LOT 35	NO 2	SILKY OAK DRIVE	SUNBURY	3429
LOT 1	NO 5	STARKIE ROAD	SUNBURY	3429
LOT 12	NO 25	STATION STREET	SUNBURY	3429
	NO 95	STATION STREET	SUNBURY	3429
LOT 1314	NO 45	STOCKWELL DRIVE	SUNBURY	3429
LOT 16	NO 5	STRINGER COURT	SUNBURY	3429
LOT 621	NO 12	SWIFT STREET	SUNBURY	3429
LOT 859	NO 7	THE LINK	SUNBURY	3429
LOT 901		THE OLD STOCK RUN	SUNBURY	3429
	NO 106	THE SKYLINE	SUNBURY	3429
LOT 704	NO 14	THE SKYLINE	SUNBURY	3429
LOT 710	NO 28	THE SKYLINE	SUNBURY	3429
201,10	NO 88	THE SKYLINE	SUNBURY	3429
LOT 434	NO 14	TREEFERN DRIVE	SUNBURY	3429
LOT 511 NO 17		TREEFERN DRIVE	SUNBURY	3429
	NO 24	TWIN CREEK COURT	SUNBURY	3429
	NO 40	VAUGHAN STREET	SUNBURY	3429
	NO 49	WATERSPRITE BOULEVARD	SUNBURY	3429
LOT 1869	NO 9	WESLEY COURT	SUNBURY	3429
LOT 1620	NO 42	WESTWARD HO DRIVE SUNBURY		3429
LOT 81	NO 11	WHEELER COURT	SUNBURY	3429
LOT 803	NO 13	WICKET STREET	SUNBURY	3429
LOT 761	NO 30	WICKET STREET	SUNBURY	3429
LOT 800	NO 7	WICKET STREET	SUNBURY	3429
LOT 10	NO 55C	CHARTER ROAD	SUNBURY EAST	3429
LOT 109	NO 22	GALLEON CRESCENT	SUNSET STRIP	3922
LOT 4	NO 4	CENTRE STREET	SUNSHINE	3020
LOT 48	NO 125	DUKE STREET	SUNSHINE	3020
LOT 1 & 2	NO 27	HAMPSHIRE ROAD	SUNSHINE	3020
LOT 1	NO 3	KATHLEEN COURT	SUNSHINE	3020
LOT 1	NO 113	BERKSHIRE ROAD	SUNSHINE NORTH	3020
LOT 2	NO 11	COOKE AVENUE	SUNSHINE NORTH	3020
LOT 138	NO 98	CUMBERLAND STREET	SUNSHINE NORTH	3020
LOT 130	NO 32	DUNKELD AVENUE	SUNSHINE NORTH	3020
LOT 325	NO 4	FULTON RETREAT	SUNSHINE NORTH	3020
_01040	NO 97	GLENGALA ROAD	SUNSHINE NORTH	3020
LOT 196	NO 29	ROMSEY AVENUE	SUNSHINE NORTH	3020
LOT 110	NO 8	TALBOT STREET	SUNSHINE NORTH	3020
	NO 5	URANA AVENUE	SUNSHINE NORTH	3020
LOT 503	NO 13	KINGSMEAD CLOSE	SUNSHINE WEST	3020

Site LOTSite StreetNumberNumber		Site Street	Site Suburb	Site Postcode	
LOT 67	NO 30	NORTHUMBERLAND ROAD	SUNSHINE WEST	3020	
LOT 30	NO 41	RAUTMA CRESCENT	SUNSHINE WEST	3020	
LOT 74	NO 9	SPROUL STREET	SUNSHINE WEST	3020	
LOT 596	NO 11	ALBERTINE CRESCENT	SYDENHAM	3037	
	NO 32	ORCHID SQUARE	SYDENHAM	3037	
LOT 191		TREASURY PLACE	SYDENHAM	3037	
LOT 1	NO 11	VICTORIA ROAD	SYDENHAM	3037	
LOT 580	NO 25	BUTTERFLY BOULEVARD	TARNEIT	3029	
LOT 928	NO 6	CADELL AVENUE	TARNEIT	3029	
LOT 23	NO 8	CAMELLIA COURT	TARNEIT	3029	
	NO 12	CITYVIEW CRESCENT	TARNEIT	3029	
LOT 67	NO 22	CITYVIEW CRESCENT	TARNEIT	3029	
LOT 65	NO 26	CITYVIEW CRESCENT	TARNEIT	3029	
LOT 340	NO 10	CORFU AVENUE	TARNEIT	3029	
LOT 324	NO 15	CORFU AVENUE	TARNEIT	3029	
LOT 66	NO 16	CREEKWOOD COURT	TARNEIT	3029	
LOT 450	NO 1	DELIAS ROAD	TARNEIT	3029	
LOT 106	NO 16	FRANCES BROWN WAY	TARNEIT	3029	
LOT 423	NO 43	HUMMINGBIRD BOULEVARD	TARNEIT	3029	
LOT 36	NO 6	LOCKYER COURT	TARNEIT	3029	
LOT 27	NO 29	MEADOW WAY	TARNEIT	3029	
LOT 14	NO 29	MOOROOKYLE AVENUE	TARNEIT	3029	
LOT 472	NO 76	PAPILLON PARADE	TARNEIT	3029	
LOT 302	NO 33	RIPPLESIDE TERRACE	TARNEIT	3029	
LOT 10		RIVERSDALE DRIVE	TARNEIT	3029	
LOT 9		RIVERSDALE DRIVE	TARNEIT	3029	
LOT 542	NO 925	SAYERS ROAD	TARNEIT	3029	
LOT 72	NO 7	ST PETER COURT	TARNEIT	3029	
LOT 71	NO 8	ST PETER COURT	TARNEIT	3029	
LOT 141	NO 7	SUNDIAL BOULEVARD	TARNEIT	3029	
LOT 526	NO 90	SUNSET VIEWS BOULEVARD	TARNEIT	3029	
LOT 1099	NO 39	WINONA CIRCUIT	TARNEIT	3029	
LOT 440	NO 13	ZIZINA AVENUE	TARNEIT	3029	
LOT 642	NO 19	MORAY CLOSE	TAYLORS CLOSE	3037	
LOT 3203	NO 47	ADDICOTT WAY	TAYLORS HILL	3037	
	NO 6	ADDICOTT WAY	TAYLORS HILL	3037	
LOT 3533	NO 9	BAN ARON COURT	TAYLORS HILL	3037	
LOT 1174	NO 37	BIRCHGROVE WAY	TAYLORS HILL	3037	
LOT 1126		BOND STREET	TAYLORS HILL	3037	
LOT 2350	NO 17	BUCHAN COURT	TAYLORS HILL	3037	
LOT 430	NO 14	COORONG COURT	TAYLORS HILL	3037	
LOT 423	NO 7	COORONG COURT	TAYLORS HILL	3037	
LOT 466	NO 4	DOMAIN WAY	TAYLORS HILL	3037	
LOT 688	NO 20	DORCAS LANE	TAYLORS HILL	3037	
LOT 3330	NO 63	GEORGE STREET	TAYLORS HILL	3037	
LOT 610	NO 10	HAWTHORN GROVE	TAYLORS HILL	3037	

Site LOT Number	Site Street Number	Site Street	Site Suburb	Site Postcode
LOT 2329	NO 8	HINDMARSH WAY	TAYLORS HILL	3037
LOT 431	NO 21	JAMIESON TERRACE	TAYLORS HILL	3037
LOT 1528	NO 45	JINDABYNE AVENUE	TAYLORS HILL	3037
LOT 405	NO 13	JOHNSTON WAY	TAYLORS HILL	3037
LOT 2431	NO 16	MARGARET PLACE	TAYLORS HILL	3037
LOT 2446	NO 10	MOSSBURY COURT	TAYLORS HILL	3037
LOT 1127	NO 21	RUTHERGLEN WAY	TAYLORS HILL	3037
LOT 93	NO 6	TAMBO CRESCENT	TAYLORS HILL	3037
LOT 319	NO 37	TAYLORS HILL BOULEVARD	TAYLORS HILL	3037
	NO 80	TAYLORS HILL BOULEVARD	TAYLORS HILL	3037
LOT 578	NO 84	TAYLORS HILL BOULEVARD	TAYLORS HILL	3037
LOT 14	NO 17	WATTLETREE DRIVE	TAYLORS HILL	3037
LOT 1493		WOOLWICH WAY	TAYLORS HILL	3037
LOT 1216	NO 16	WORONORA WAY	TAYLORS HILL	3037
LOT 534	NO 2	YANGA LANE	TAYLORS HILL	3037
LOT 1743	NO 32	ADMIRALS CRESCENT	TAYLORS LAKES	3038
LOT 1168	NO 29	BIRCHGROVE WAY	TAYLORS LAKES	3038
LOT 1948	NO 103	CHICHESTER DRIVE	TAYLORS LAKES	3038
LOT 2721	NO 12	ELGLINGTON COURT	TAYLORS LAKES	3038
LOT 885	NO 8	HAWEA COURT	TAYLORS LAKES	3038
LOT 29	NO 15	MARTENS COURT	TAYLORS LAKES	3038
LOT 783	NO 21	ROWLANDSON WAY	TAYLORS LAKES	3038
LOT 2	NO 32	ASTLEY STREET	TEMPLESTOWE	3107
LOT 74	NO 3	KILLARNEY ROAD	TEMPLESTOWE	3106
LOT 139/140	NO 55-57	ALEXANDER AVENUE	THOMASTOWN	3074
LOT 162	NO 6	CHARLTON PLACE	THOMASTOWN	3074
LOT 504	NO 8	LINTON DRIVE	THOMASTOWN	3074
LOT 28	NO 131	SPRING STREET	THOMASTOWN	3074
LOT 1	NO 120	BALLANTYNE STREET	THORNBURY	3071
	NO 96	CLARENDON STREET	THORNBURY	3071
	NO 3/128	COLLINS STREET	THORNBURY	3071
LOT 787		HIGH STREET	THORNBURY	3071
	NO 41	HUTTON STREET	THORNBURY	3071
LOT 2	NO 37	MILLER STREEET	THORNBURY	3071
LOT 308	NO 45	ARCHER DRIVE	TOOLERN VALE	3337
LOT 456	NO 25	HAYWOOD GROVE	TOOLERN VALE	3337
LOT 1	NO 534–544	BLACKHILL ROAD	TOOLERNVALE	3337
2011	NO 2/587A	TOORAK ROAD	TOORAK	3142
LOT 147	NO 45	BOSTON ROAD	TORQUAY	3228
LOT 973		KOOMEELA DRIVE	TORQUAY	3228
LOT 71B	NO 38	GLEEDS LANE	TRENTHAM EAST	3458
LOT 10	NO 10	BRIDGEWATER WAY	TRUGANINA	3029
LOT 10 LOT 1049	NO 10	CARISBROOK CIRCUIT TRUGANINA		3029
LOT 78	NO 20	CARISBROOK CIRCUIT TRUGANINA CINEL COURT TRUGANINA		3029
LOT 136		CUTHBERT AVENUE	TRUGANINA	3029
LOT 130	NO 50	GARD ROAD	TRUGANINA	3029
501.74	NO 7	GREENFINCH COURT	TRUGANINA	3029

Site LOTSite StreetNumberNumber		Site Street	Site Suburb	Site Postcode	
LOT 21		ROCKY GATE DRIVE	TRUGANINA	3029	
	NO 16	SWINBURNE COURT	TRUGANINA	3029	
LOT 49	NO 11	VASSAR COURT	TRUGANINA	3029	
	NO 6	STONYBROOK WAY	TRUGANINIA	3029	
LOT 154	NO 16	BIRCH AVENUE	TULLAMARINE	3043	
	NO 24	BIRCH AVENUE	TULLAMARINE	3043	
	NO 17	CATHERINE AVENUE	TULLAMARINE	3043	
	NO 56	CATHERINE AVENUE	TULLAMARINE	3043	
LOT 188	NO 5	DOROTHY STREET	TULLAMARINE	3043	
LOT 1071	NO 3	GILMORE PLACE	TULLAMARINE	3043	
LOT 183	NO 7	HANDSWORTH STREET	TULLAMARINE	3043	
	NO 5	KIRK COURT	TULLAMARINE	3043	
LOT 75	NO 121	MELROSE DRIVE	TULLAMARINE	3043	
LOT 74	NO 123	MELROSE DRIVE	TULLAMARINE	3043	
LOT 448	NO 30	SPRING STREET	TULLAMARINE	3043	
LOT 15	NO 31	TADSTAN DRIVE	TULLAMARINE	3043	
	NO 6	THERESA STREET	TULLAMARINE	3043	
LOT 2	NO 1	BANKSIA CRESCENT	ТҮАВВ	3913	
LOT 332	NO 19	ALMOND AVENUE	WALLAN	3756	
LOT 12 NO 12	NO 12	EDEN PLACE	WALLAN	3756	
	NO 27	HOPKINS WAY	WALLAN	3756	
LOT 1	NO 705	NORTHERN WAY	WALLAN	3756	
LOTI	NO 1251	BREWSTER WAY	WATERVALE	3037	
	NO 15	BODKIN AVENUE	WATSONIA	3087	
LOT 12	NO 31	HAKEA STREET	WATSONIA	3087	
LOT 12	NO 69	WATSONIA ROAD	WATSONIA	3087	
LOT 721	NO 13	BONUS COURT	WERRIBEE	3030	
LOT 24		BRENTWOOD DRIVE	WERRIBEE	3030	
LOT 90	NO 1	DONGOLA DRIVE	WERRIBEE	3030	
LOT 1	NO 985	DUNCANS ROAD	WERRIBEE	3030	
LOT 610	NO 21	EGAN CLOSE	WERRIBEE	3030	
LOT 82	NO 2	GARDEN COURT	WERRIBEE	3030	
LOT 654	NO 5	GOULDBURN COURT	WERRIBEE	3030	
LOT 104	NO 9	HAVEAUX STREET	WERRIBEE	3030	
LOT 589	NO 7	HAWKESBURY ROAD	WERRIBEE	3030	
LOT 2	NO 8	KITE COURT	WERRIBEE	3030	
LOT 13	NO 50	LATHAM STREET	WERRIBEE	3030	
LOT 443	NO 9	LEXINGTON COURT	WERRIBEE	3030	
LOT 24	NO 2	NICOLE COURT	WERRIBEE	3030	
LOT 1	NO 24	PARKER STREET	WERRIBEE	3030	
LOT 675	NO 76	PARRAMATTA ROAD	WERRIBEE	3030	
LOT 075	NO 70	PENGELLY STREET	WERRIBEE	3030	
LOT 2 LOT 16	NO 268	RIVERSDALE DRIVE	WERRIBEE	3030	
LOT 10	NO 200	ROBBS ROAD	WERRIBEE	3030	
LOT 320	NO 72	ROWES ROAD	WERRIBEE	3030	
LOT 320 LOT 404	NO 12	RUTMAN CLOSE	WERRIBEE	3030	
LOT 404 LOT 408	NO 16 NO 8	RUTMAN CLOSE	WERRIBEE	3030	

Site LOT Number	Site Street Number	Site Street	Site Suburb	Site Postcode
LOT 57	NO 8	SANDPIPER STREET	WERRIBEE	3030
LOT 100	NO 14	TWEED COURT	WERRIBEE	3030
LOT 194	NO 60	WESTLEIGH DRIVE	WERRIBEE	3030
LOT 20	NO 18	WILLOWTREE DRIVE	WERRIBEE	3030
LOT 24	NO 5	WILLOWTREE DRIVE	WERRIBEE	3030
LOT 1357	NO 19	BAYSIDE DRIVE	WERRIBEE SOUTH	3030
LOT 1	NO 1107	DUNCANS ROAD	WERRIBEE SOUTH	3030
LOT 3	UNIT 3 NO 11	ANDERSON STREET	WEST MELBOURNE	3003
LOT 3	NO 20	BLACK STREET	WESTMEADOWS	3049
		BROADMEADOWS VALLEY PARK	WESTMEADOWS	3049
LOT 17	NO 22	CAMPBELL STREET	WESTMEADOWS	3049
	NO 24	EYRE STREET	WESTMEADOWS	3049
	NO 24	FAWKNER STREET	WESTMEADOWS	3049
	NO 11	HESSE COURT	WESTMEADOWS	3049
	NO 14	HESSE COURT	WESTMEADOWS	3049
	NO 18	PASCOE STREET	WESTMEADOWS	3049
LOT 76	NO 4	SWAITH COURT	WESTMEADOWS	3049
	NO 36	WILLS STREET	WESTMEADOWS	3049
LOT 194	NO 28	TUDAWALI CRESCENT	WHEELERS HILL	3150
LOT 8	NO 3	ARNOLD STREET	WHITTLESEA	3757
LOT 3	NO 5/6	CORDELL COURT	WHITTLESEA	3757
	NO 14	MACMEIKAN STREET	WHITTLESEA	3757
LOT 8	NO 420	WILDWOOD ROAD	WILDWOOD	3429
LOT 1	NO 34	BAYVIEW STREET WILLIAMSTOWN		3016
LOT 1	NO 26	FORSTER STREET	WILLIAMSTOWN	3016
	NO 102	KOROROIT CREEK ROAD	WILLIAMSTOWN	3016
LOT 1	NO 147	MELBOURNE ROAD	WILLIAMSTOWN	3016
LOT 1, 2, 3,	NO 10	PENTLAND STREET	WILLIAMSTOWN	3016
LOT 1 & 2	NO 14	VICTORIA STREET	WILLIAMSTOWN	3016
LOT 1	NO 19	STUART DRIVE	WOODEND	3442
LOT 1129	NO 13	ARROWHEAD STREET	WYNDHAM VALE	3024
LOT 11	NO 11	BULOKE AVENUE	WYNDHAM VALE	3024
LOT 32	NO 7	BURGUNDY DRIVE	WYNDHAM VALE	3024
LOT 825	NO 14	EUCUMBENE ROAD	WYNDHAM VALE	3024
LOT 47	NO 22	GENTZEN DRIVE	WYNDHAM VALE	3024
LOT 2	NO 127	GREENS ROAD	WYNDHAM VALE	3024
LOT 224	NO 57	GREENS ROAD	WYNDHAM VALE	3024
	NO 11	LADY PENRHYN DRIVE	WYNDHAM VALE	3024
LOT 91	NO 13	LOLLIPOP DRIVE	WYNDHAM VALE	3024
LOT 152	NO 14	MINSTREL CLOSE	WYNDHAM VALE	3024
LOT 527	NO 6	NICHOLLII COURT	WYNDHAM VALE	3024
LOT 49	NO 16	OFFICER COURT WYNDHAM VALE		3024
LOT 660	NO 31	STRETTON PLACE	WYNDHAM VALE	3024
LOT 252	NO 14	WHITMORE PLACE	WYNDHAM VALE	3024
LOT 46	NO 13	GOULBURN GROVE	YALLAMBIE	3085

Site LOT Number	Site Street Number	Site Street	Site Suburb	Site Postcode
	NO 2110	PLENTY ROAD	YAN YEAN	3755
LOT 2	NO 66	BELL STREET	YARRA GLEN	3775
	NO 15	AGNES STREET	YARRAVILLE	3013
LOT 2	NO 67	ANDERSON STREET	YARRAVILLE	3013
	NO 5	BANOOL AVENUE	YARRAVILLE	3013
LOT 1	NO 126	BLACKWOOD STREET	YARRAVILLE	3013
LOT 1	NO 33	BLACKWOOD STREET	YARRAVILLE	3013
	NO 1	CECIL STREET	YARRAVILLE	3013
	NO 3	CECIL STREET	YARRAVILLE	3013
LOT 144	NO 32	FREAME STREET	YARRAVILLE	3013
LOT 21	NO 467	GEELONG ROAD	YARRAVILLE	3013
LOT 247	NO 60	SANDERSONS STREET	YARRAVILLE	3013
LOT 6	NO 1	SEVERN STREET	YARRAVILLE	3013
LOT 2	NO 2A	STANGER STREET	YARRAVILLE	3013
LOT 1	NO 71	TARRENGOWER STREET	YARRAVILLE	3013
LOT 1	NO 33	TONGUE STREET	YARRAVILLE	3013
LOT 2	NO 135	WILLIAMSTOWN ROAD	YARRAVILLE	3013
LOT 23 & 24	NO 8	OVENS STREET	YARRAVILLE WEST	3013

Planning and Environment Act 1987

BASS COAST PLANNING SCHEME

Notice of Approval of Amendment

Amendment C86

The Minister for Planning has approved Amendment C86 to the Bass Coast Planning Scheme.

The Amendment comes into operation on the date this notice is published in the Government Gazette.

The Amendment rezoned land at 85–87 Thompson Road, Cowes, from Residential 1 to Business 1 Zone. The Amendment also:

- deleted the Design Development Overlay Schedule 1;
- applied the Design Development Overlay Schedule 4; and
- deleted the Vegetation Protection Overlay Schedule 2.

The Minister has granted the following permit(s) under Division 5 Part 4 of the Act: Permit No. 060716.

Description of land: 85–87 Thompson Avenue, Cowes, Lots 9 and 10 PS10386 and Lot 4 PS24184.

A copy of the Amendment and permit/s can be inspected, free of charge, at the Department of Planning and Community Development website at www.dpcd.vic.gov.au/planning/publicinspection and free of charge, during office hours at the office of the Bass Coast Shire Council, 76 McBride Avenue, Wonthaggi.

> PETER ALLEN Executive Director Statutory Planning Systems Reform Department of Planning and Community Development

Planning and Environment Act 1987

BAW BAW PLANNING SCHEME

Notice of Approval of Amendment

Amendment C68

The Minister for Planning has approved Amendment C68 to the Baw Baw Planning Scheme.

The Amendment comes into operation on the date this notice is published in the Government Gazette.

The Amendment introduces Clause 35.08 – Rural Activity Zone and associated schedule into the Baw Baw Planning Scheme. The Amendment also rezones 155 Burnt Store Road, Drouin South, 6 Farrington Place, Warragul South, and 180 Lardners Track, Drouin East, from Farming Zone to Rural Activity Zone.

A copy of the Amendment can be inspected, free of charge, at the Department of Planning and Community Development website at www. dpcd.vic.gov.au/planning/publicinspection and free of charge, during office hours, at the offices of the Baw Baw Shire Council, 61 Smith Street, Warragul 3280.

> PETER ALLEN Executive Director Statutory Planning Systems Reform Department of Planning and Community Development

Planning and Environment Act 1987

GANNAWARRA PLANNING SCHEME

Notice of Approval of Amendment

Amendment C24

The Minister for Planning has approved Amendment C24 to the Gannawarra Planning Scheme.

The Amendment comes into operation on the date this notice is published in the Government Gazette.

The Amendment rezones Crown Allotments 73 and 74, Section D, Parish of Cohuna, Cohuna Island Road, Cohuna, from the Farming Zone to the Low Density Residential Zone, amends the Schedule to the Low Density Residential Zone, creates a new Schedule 5 to the Development Plan Overlay and applies the Development Plan Overlay (Schedule 5) to the land.

A copy of the Amendment can be inspected, free of charge, at the Department of Planning and Community Development website at www. dpcd.vic.gov.au/planning/publicinspection and free of charge, during office hours, at the offices of the Gannawarra Shire Council, Patchell Plaza, 47 Victoria Street, Kerang.

Planning and Environment Act 1987

GLEN EIRA PLANNING SCHEME Notice of Approval of Amendment

Amendment C66

The Glen Eira City Council approved Amendment C66 to the Glen Eira Planning Scheme on 25 September 2009.

The Amendment:

- rezones No. 14 Ripon Grove, Elsternwick, from Residential 1 Zone (R1Z) to a Business 1 Zone (B1Z);
- amends the Schedule to Clause 52.03, Specific Sites and Exclusions, to include a reference to an incorporated document relating to the subject site. The incorporated document restricts the use of the land for retail purposes unless it is in conjunction with land at 233–247 Glen Huntly Road, Elsternwick; and
- amends the Schedule to Clause 81 to include a reference to an incorporated document relating to the subject site.

The Amendment was approved by the Glen Eira City Council on 25 September 2009 in accordance with authorisation given by the Minister under section 11(1) of the **Planning and Environment Act 1987** on 24 November 2008. The authorisation has not been withdrawn.

The Amendment includes the following incorporated document Restriction Notice No. 1 – 14 Ripon Grove, Elsternwick.

A copy of the Amendment can be inspected, free of charge, during office hours, at the offices of the Glen Eira City Council, corner Glen Eira and Hawthorn Roads, Caulfield South 3162, and free of charge at the Department of Planning and Community Development website at www. dpcd.vic.gov.au/planning/publicinspection

> PETER ALLEN Executive Director Statutory Planning Systems Reform Department of Planning and Community Development

Planning and Environment Act 1987

HORSHAM PLANNING SCHEME

Notice of Approval of Amendment

Amendment C44

The Minister for Planning has approved Amendment C44 to the Horsham Planning Scheme. The Amendment comes into operation on the date this notice is published in the Government Gazette.

The Amendment rezones land in the vicinity of the Horsham Airport from the Farming Zone and Industrial 3 Zone to the Special Use Zone (Schedule 2).

A copy of the Amendment can be inspected, free of charge, at the Department of Planning and Community Development website at www. dpcd.vic.gov.au/planning/publicinspection and free of charge, during office hours, at the offices of the Horsham Rural City Council, Roberts Avenue, Horsham.

> PETER ALLEN Executive Director Statutory Planning Systems Reform Department of Planning and Community Development

Planning and Environment Act 1987

HUME PLANNING SCHEME

Notice of Approval of Amendment

Amendment C110

The Minister for Planning has approved Amendment C110 to the Hume Planning Scheme.

The Amendment comes into operation on the date this notice is published in the Government Gazette.

The Amendment introduces a policy neutral update and restructure of Clause 21 (Municipal Strategic Statement) of the Local Planning Policy Framework.

A copy of the Amendment can be inspected, free of charge, at the Department of Planning and Community Development website at www. dpcd.vic.gov.au/planning/publicinspection and free of charge, during office hours, at the offices of: Hume City Council, Broadmeadows Office, 1079 Pascoe Vale Road, Broadmeadows; Hume City Council, Sunbury Office, 40 Macedon Street, Sunbury; and Hume City Council, Craigieburn Office, Craigieburn Road West, Craigieburn.

Planning and Environment Act 1987 HUME PLANNING SCHEME

Notice of Approval of Amendment

Amendment C114

The Minister for Planning has approved Amendment C114 to the Hume Planning Scheme.

The Amendment comes into operation on the date this notice is published in the Government Gazette.

The Amendment:

- amends the schedule to clause 52.03 to include reference to 15 Donnybrook Road, Mickleham, and the associated incorporated document; and
- adds the incorporated document titled '15 Donnybrook Road, Mickleham – Internally Illuminated Business Identification Panel Sign, June 2009' to the schedule to 81.01.

A copy of the Amendment can be inspected, free of charge, at the Department of Planning and Community Development website at www. dpcd.vic.gov.au/planning/publicinspection and free of charge, during office hours, at the offices of the Hume City Council, 1079 Pascoe Vale Road, Broadmeadows, Victoria 3047.

> PETER ALLEN Executive Director Statutory Planning Systems Reform Department of Planning and Community Development

Planning and Environment Act 1987

LATROBE PLANNING SCHEME

Notice of Approval of Amendment

Amendment C11

The Minister for Planning has approved Amendment C11 to the Latrobe Planning Scheme.

The Amendment comes into operation on the date this notice is published in the Government Gazette.

The Amendment introduces an interim overlay to the four sites identified in the Latrobe City Heritage Study 2008 and which form part of exhibited Amendment C14 to the Latrobe Planning Scheme.

The four sites are currently proposed for inclusion within a Heritage Overlay, as exhibited by Amendment C14 to the Latrobe Planning Scheme. More specifically, the Amendment affects both residential dwellings and commercial buildings located at the following addresses:

- 1. residential dwelling, 62 Grey Street, Traralgon;
- 2. residential dwelling, 20 Gordon Crescent, Traralgon;
- 3. residential dwelling, 22 Gordon Crescent, Traralgon; and
- 4. commercial building, 178 Commercial Road, Morwell.

A copy of the Amendment can be inspected, free of charge, at the Department of Planning and Community Development website at www. dpcd.vic.gov.au/planning/publicinspection and free of charge, during office hours, at the offices of the Latrobe City Council, 141 Commercial Road, Morwell.

> PETER ALLEN Executive Director Statutory Planning Systems Reform Department of Planning and Community Development

Planning and Environment Act 1987

MELTON PLANNING SCHEME

Notice of Approval of Amendment

Amendment C64

The Minister for Planning has approved Amendment C64 to the Melton Planning Scheme.

The Amendment comes into operation on the date this notice is published in the Government Gazette.

The Amendment rezones land on the northeast corner of Taylors Road and Calder Park Drive from Residential 1 Zone to part Business 1 Zone and part Public Use Zone 6 and amends the schedule to the Business 1 Zone to enable the development of the Watervale Neighbourhood Activity Centre.

A copy of the Amendment can be inspected, free of charge, at the Department of Planning and Community Development website at www. dpcd.vic.gov.au/planning/publicinspection and free of charge, during office hours, at the offices of the Melton Shire Council, 232 High Street, Melton.

Planning and Environment Act 1987 STONNINGTON PLANNING SCHEME

Notice of Approval of Amendment

Amendment C105

The Stonnington City Council has approved Amendment C105 to the Stonnington Planning Scheme.

The Amendment comes into operation on the date this notice is published in the Government Gazette.

The Amendment affects land at 945–947 Dandenong Road, Malvern East (the site of the former Morton Ray Masonic Temple). The Amendment applies permanent heritage protection to this site.

The Amendment was approved by the Stonnington City Council on 14 October 2009, in accordance with authorisation given by the Minister under section 11(1) of the **Planning and Environment Act 1987**. The authorisation has not been withdrawn

A copy of the Amendment can be inspected, free of charge, during office hours, at the Department of Planning and Community Development website at www.dpcd.vic.gov.au/ planning/publicinspection and at the offices of the Stonnington City Council, corner of Greville and Chapel Streets, Prahran.

> PETER ALLEN Executive Director Statutory Planning Systems Reform Department of Planning and Community Development

Planning and Environment Act 1987

WELLINGTON PLANNING SCHEME

Notice of Approval of Amendment

Amendment C45

The Minister for Planning has approved Amendment C45 to the Wellington Planning Scheme.

The Amendment comes into operation on the date this notice is published in the Government Gazette.

The Amendment affects land bounded by Punt Lane, South Gippsland Highway, a disused railway line to the north and approximately 80 m south of McMillan Street in Sale.

The Amendment:

 rezones the majority of Lot 2 on TP321462G and Lots 1, 3 and 4 on TP321462G from the Public Use Zone – Schedule 7 (Other public uses) and the Public Park and Recreation Zone to the Public Use Zone – Schedule 2 (Education);

- rezones the north-east corner of Lot
 2 on TP321462G from Public Use Zone
 Schedule 7 (Other public uses) to the
 Industrial 1 Zone; and
- rezones Lots 1, 2, 3 and 4 on TP845559S from the Public Park and Recreation Zone to the Public Use Zone – Schedule 2 (Education).

A copy of the Amendment can be inspected, free of charge, at the Department of Planning and Community Development website at www. dpcd.vic.gov.au/planning/publicinspection and free of charge, during office hours, at the offices of the Wellington Shire Council,70 Foster Street, Sale.

> PETER ALLEN Executive Director Statutory Planning Systems Reform Department of Planning and Community Development

Planning and Environment Act 1987

WYNDHAM PLANNING SCHEME

Notice of Approval of Amendment

Amendment C116

The Minister for Planning has approved Amendment C116 to the Wyndham Planning Scheme.

The Amendment comes into operation on the date this notice is published in the Government Gazette.

The Amendment applies the Public Acquisition Overlay – Schedule 2 to land along the north side of Leakes Road in Laverton North to facilitate the future duplication of Leakes Road.

A copy of the Amendment can be inspected, free of charge, at the Department of Planning and Community Development website at www. dpcd.vic.gov.au/planning/publicinspection and free of charge, during office hours, at the offices of the Wyndham City Council, 45 Princes Highway, Werribee.

ORDERS IN COUNCIL

Crown Land (Reserves) Act 1978 INCORPORATION OF COMMITTEES OF MANAGEMENT AND APPOINTMENT OF CHAIRPERSON

Order in Council

Schedule G15/2009

The Governor in Council, under section 14A(1) of the **Crown Land (Reserves) Act 1978**, being satisfied that it is in the public interest to declare to be corporations the committees of management appointed under section 14(2) of the Act of the lands described in Column 3 hereunder:–

(a) declares that the committees of management shall be corporations;

(b) assigns the names shown in Column 1 to the corporations; and

under section 14B(3) of the Act, appoints the persons listed in Column 2 to be Chairperson of the corporations.

Column 1 Corporate name	Column 2 Chairman	Column 3 Crown Reserves currently managed by Committee
Granya Public Park Committee Incorporated	Glenn Robert LUKINS	Granya Public Park Reserve – The Crown land in the Parish of Bungil temporarily reserved as a Site for a Public Park by Order in Council of 1 May 1894 (vide Government Gazette of 4 May 1894 – page 1847) [Rs 2009].
Towong Soldiers Memorial Hall Reserve Committee Incorporated	Lynette Joy HEWATT	Towong Memorial Hall Reserve – Crown Allotments 19 and 20, Section A, Township of Towong, Parish of Towong temporarily reserved as a Site for Public Hall by Order in Council of 17 April 1924 (vide Government Gazette of 30 April 1924 – page 1719) [Rs 2918].
Murrayville Recreation Reserve Committee Incorporated	Graham Barry WYATT	Murrayville Recreation and Showgrounds Reserve – The Crown land in the Township of Murrayville, Parish of Danyo permanently reserved for Public Recreation and Showgrounds by Order in Council of 24 January 1967 (vide Government Gazette of 1 February 1967 – page 266) [Rs 2072].
Otway Coast Committee Incorporated	Norman Andrew BUCHANAN	Otway Coast and Recreation Reserves – The remaining Crown land in the Township of Apollo Bay (formerly Township of Krambruk), Parish of Krambruk temporarily reserved as a site for Cricket and other purposes of Public Recreation by Order in Council of 11 April 1933 (vide Government Gazette of 20 April 1933 – page 1257) [Rs 4197].

This Order is effective from the date on which it is published in the Government Gazette. Dated 27 October 2009 Responsible Minister GAVIN JENNINGS Minister for Environment and Climate Change

TOBY HALLIGAN Clerk of the Executive Council

Crown Land (Reserves) Act 1978

NOTICE OF INTENTION TO REVOKE TEMPORARY RESERVATIONS

Order in Council

The Governor in Council under section 10 of the **Crown Land (Reserves) Act 1978** gives notice of intention to revoke the following temporary reservations:

MORDIALLOC – The temporary reservation by Order in Council of 17 February 1953 of an area of 749 square metres, more or less, of land in Section 12, Parish of Mordialloc as a site for Police purposes. – (Rs 7069)

MORDIALLOC – The temporary reservation by Order in Council of 24 April 1979 of an area of 753 square metres, of land being Crown Allotment 2A, Section 12, Parish of Mordialloc as a site for Public Buildings. – (Rs 7069)

MORDIALLOC – The temporary reservation by Order in Council of 29 January 1959 of an area of 1164 square metres, more or less, of land in Section 12, Parish of Mordialloc as a site for Court House purposes. – (Rs 7782)

NAR-NAR-GOON – The temporary reservation by Order in Council of 28 August 1962 of an area of 3060 square metres, more or less, of land in the Parish of Nar-nar-goon as a site for Police purposes, revoked as to part by Order in Council of 11 August 1992 so far as the balance remaining containing 2029 square metres, more or less. – (Rs 8159)

NAR-NAR-GOON – The temporary reservation by Order in Council of 8 June 1999 of an area of 1031 square metres of land being Crown Allotment 43E, Parish of Nar-nar-goon as a site for Public purposes (Police purposes). – (Rs 8159)

This Order is effective from the date on which it is published in the Government Gazette.

Dated 27 October 2009

Responsible Minister

GAVIN JENNINGS Minister for Environment and

Climate Change

TOBY HALLIGAN Clerk of the Executive Council

Crown Land (Reserves) Act 1978 REVOCATION OF TEMPORARY RESERVATIONS

Order in Council

The Governor in Council under section 10 of the **Crown Land (Reserves) Act 1978** revokes the following temporary reservations:

WOODEND – The temporary reservation by Order in Council of 20 February 1923 of an area of 2023 square metres, more or less, of land in Section 2A, Township of Woodend, Parish of Woodend [formerly being Crown Allotment 9, Section 2A, town of Woodend] as a site for Police purposes, revoked as to part by Order in Council of 3 November 1993 so far only as the portion containing 132 square metres, being Crown Allotment 2003, Township of Woodend, Parish of Woodend as indicated by hatching on plan published in the Government Gazette of 24 September 2009 page 2524. – (Rs 02784)

YEA – The temporary reservation by Order in Council of 21 December 1868 of an area of 4047 square metres of land in Section 8, Township of Yea, Parish of Yea [formerly Crown Allotment 12, Section 8, town of Yea] as a site for Police purposes, revoked as to part by Orders in Council of 3 October 1989 and 8 March 1994 so far only as the portion containing 701 square metres being Crown Allotment 2005, Township of Yea, Parish of Yea as indicated by hatching on plan published in the Government Gazette of 24 September 2009 page 2524. – (Rs 14089)

This Order is effective from the date on which it is published in the Government Gazette.

Dated 27 October 2009 Responsible Minister GAVIN JENNINGS Minister for Environment and Climate Change

> TOBY HALLIGAN Clerk of the Executive Council

Crown Land (Reserves) Act 1978 TEMPORARY RESERVATION OF

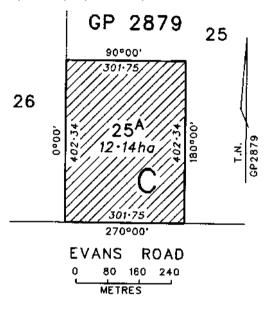
CROWN LAND

Order in Council

The Governor in Council under section 4(1) of the **Crown Land (Reserves) Act 1978** temporarily reserves the following Crown land which in his opinion is required for the purpose mentioned:-

MUNICIPAL DISTRICT OF THE YARRIAMBIACK SHIRE COUNCIL

LAEN – Conservation of an area of natural interest, area 12.14 hectares, being Crown Allotment 25A, Section C, Parish of Laen as indicated by hatching on plan GP2879 hereunder. – (GP2879) – (02L–5062)



This Order is effective from the date on which it is published in the Government Gazette. Dated 27 October 2009 Responsible Minister

GAVIN JENNINGS Minister for Environment and Climate Change

> TOBY HALLIGAN Clerk of the Executive Council

Crown Land (Reserves) Act 1978 Interpretation of Legislation Act 1984 AMENDMENT OF TEMPORARY RESERVATION – MERBEIN Order in Council

The Governor in Council under section 4(1) of the Crown Land (Reserves) Act 1978 and section 27 of the Interpretation of Legislation Act 1984 amends the following Order in Council:-

MERBEIN – Order in Council made on 18 December 1934 and published in the Government Gazette on 28 December 1934 page – 3013 of the temporary reservation of an area of 1.872 hectares, more or less, [4 acres 2 roods 20 perches] of land in the Township of Merbein, Parish of Merbein as a site for a Public Park and Plantation purposes, by deletion of the words 'Site for Public Park and Plantation purposes' and the substitution therefor of the words 'Public Recreation'.

File Ref: Rs 4422 [0102746]

This Order is effective from the date on which it is published in the Government Gazette.

Dated 27 October 2009

Responsible Minister

GAVIN JENNINGS

Minister for Environment and Climate Change

> TOBY HALLIGAN Clerk of the Executive Council

Land Act 1958

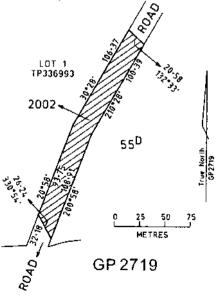
CLOSURE OF UNUSED ROAD

Order in Council

The Governor in Council under section 349 of the Land Act 1958 and with the concurrence in writing of the municipality in which the road is situated and the owners of land adjoining the road closes the following unused road:

MUNICIPAL DISTRICT OF THE YARRA RANGES SHIRE COUNCIL

BEENAK – The road in the Parish of Beenak being Crown Allotment 2002 as indicated by hatching on plan GP2719 hereunder. – (GP2719) – (12L12-1119)



This Order is effective from the date on which it is published in the Government Gazette. Dated 27 October 2009 Responsible Minister GAVIN JENNINGS Minister for Environment and

Climate Change

TOBY HALLIGAN Clerk of the Executive Council

Forests Act 1958

RESERVED FOREST DECLARED TO BE A FOREST RESERVE

Order in Council

The Governor in Council under section 50(1) of the **Forests Act 1958** sets aside and declares the following portions of reserved forest to be the Delatite Arm Forest Reserve:-

MUNICIPAL DISTRICT OF THE MANSFIELD SHIRE COUNCIL

HOWOUA WEST - Total area 2200 hectares, more or less, being Crown Allotments 1E, 1F, 2C, 2D, 2E, 99J, 99J1, 101K, 99L1, 99L2, 99L3, 101C, 101K, 108L, 108M1, 108M3, 108M6, 108M7, 108M8, 108M9, 108M10, 108M12, 108M14, 108N, 108P, 108M2, 108R, 108S, 2001, 2002, 2003, 2004, 2006, 2011, 2012, 2014, 2016, 2019, 2026, 2028, 2030, 2031, 2032, 2033, 2034, 2036, 2037, 2038 & 2065 of NO SECTION; Crown Allotments 1A, 1A1, 1H, 1H1, 1H2, 1H3, 1H4, 1H5, 1H6, 1H7, 1H8, 1H9, 1H10, 1H11, 1H12, 1H13, 1H14, 1H15, 1H16, 1H17, 1H18, 1H19, 1H20, 1H21, 1H22, 1H23, 1H24, 1H25, 1H26, 1H27, 1H28, 1H29, 1H30, 1H31, 1H32, 1H33, 1H34, 1H35, 1H36, 1H37, 1H38, 1H39, 1H40, 1H41, 1H42, 1H43, 1H44, 1H45, 1H46, 1H47, 1H48, 1H49, 1H50, 6B, 6C, 6D, 6E, 6G, 6G1, G62, 6G3 & 6G4, of Section A; Crown Allotment 5 of Section 27; and Crown Allotments 2A, 2B, 2C, & 2D of Section 28, Parish of Howqua West, as shown hatched on Plan No. LEGL./09-282 lodged in the Central Plan Office of the Department of Sustainability and Environment.

This Order is effective from the date on which it is published in the Government Gazette.

Dated 27 October 2009

Responsible Minister

GAVIN JENNINGS

Minister for Environment and Climate Change

> TOBY HALLIGAN Clerk of the Executive Council

Forests Act 1958

EXCISIONS FROM RESERVED FOREST

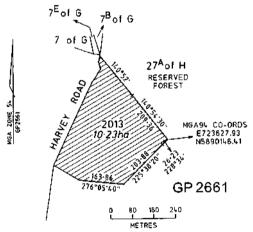
Order in Council

Schedule F1/2008

The Governor in Council under section 49(1) of the Forests Act 1958 authorises the permanent excision from reserved forest of the lands specified in this Order.

(Item 1) MOOLERR and ST ARNAUD – Area, 251 hectares, more or less, being Crown Allotments 2012 and 5A, Section 1A, Parish of Moolerr and Crown Allotments 12K and 12L, Section A1, Parish of St Arnaud as shown hatched on Plan LEGL./08–029 lodged in the Central Plan Office of the Department of Sustainability and Environment. – 06P125059)

(Item 2) GLENMONA – Area, 10.23 hectares, being Crown Allotment 2013, Parish of Glenmona as indicated by hatching on the plan hereunder. – GP2661 – (2016359)



MGA94 CO-ORDS ARE DERIVED FROM PM 30 (GLENMONA)

(Item 3) MORRL MORRL–Area, 1950 hectares, more or less, being Crown Allotment 21A, Section 3, and part Crown Allotment 2C, Section 3, Parish of Morrl Morrl as shown hatched on Plan LEGL./08–056 lodged in the Central Plan Office of the Department of Sustainability and Environment. – (0206626)

(Item 4) WARNGAR – Area, 2656 hectares, more or less, being Crown Allotments 13E, 13F, 13G and 13H, Section 1, 19A, Section 4A and 2003, Parish of Warngar as shown hatched on Plan LEGL./08-076 lodged in the Central Plan Office of the Department of Sustainability and Environment. – (06L6–1705S) (Item 5) MOIRA – Area, 4.984 hectares, being Crown Allotments 2003 and 2004, Parish of Moira as shown hatched on Plan LEGL./09–209 lodged in the Central Plan Office of the Department of Sustainability and Environment. – (09L7–5921)

Such excisions to come into effect on the fourteenth day after the publication of this Order in the Government Gazette.

Dated 27 October 2009

Responsible Minister

GAVIN JENNINGS MLC Minister for Environment and Climate Change

> TOBY HALLIGAN Clerk of the Executive Council

Cemeteries and Crematoria Act 2003

VARIATION OF ORDER ESTABLISHING THE NECROPOLIS SPRINGVALE TO INCLUDE ADDITIONAL CROWN LAND

Order in Council

The Governor in Council under section 4(4)(b) of the **Cemeteries and Crematoria Act** 2003, varies the Order made on 28 February 1901 identifying land to be used for the Springvale General Cemetery to include the reserved Crown land known as Crown allotment 2127, Parish of Dandenong, in the Necropolis Springvale, formally known as the Springvale General Cemetery.

This Order is effective from the date it is published in the Government Gazette.

Dated 27 October 2009 HON DANIEL ANDREWS MP Minister for Health

> TOBY HALLIGAN Clerk of the Executive Council

Local Government Act 1989

REVOCATION OF THE FRANKSTON CITY COUNCIL TREE PROTECTION LOCAL LAW 2008

Order in Council

The Governor in Council under section 123(1) of the Local Government Act 1989 revokes in whole the Frankston City Council Tree Protection Local Law 2008 (No. 14) that was published in the Government Gazette (No. G 24) on 12 June 2008.

This Order takes effect from the date it is made.

Dated 27 October 2009 Responsible Minister RICHARD WYNNE MP Minister for Local Government

> TOBY HALLIGAN Clerk of the Executive Council

Education and Training Reform Act 2006

APPOINTMENT OF A CHAIRPERSON TO THE ADULT, COMMUNITY AND FURTHER EDUCATION BOARD Order in Council

The Governor in Council under sections 3.3.10 and 3.3.11 and clause 2(1) to Schedule 2 of the **Education and Training Reform Act 2006** appoints Ms Rowena Allen as Chairperson of the Adult, Community and Further Education Board, from 1 November 2009 until 31 August 2012.

The terms and conditions of the appointment are contained in the attached Schedule.

Dated 27 October 2009 Responsible Minister JACINTA ALLAN, MP Minister for Skills and Workforce Participation

> TOBY HALLIGAN Clerk of the Executive Council

Education and Training Reform Act 2006

APPOINTMENT OF A CHAIRPERSON TO THE ADULT, COMMUNITY AND FURTHER EDUCATION BOARD SCHEDULE TO THE ORDER IN COUNCIL

1. Appointment Arrangements

The appointment is part-time.

2. Duties and Responsibilities of the Position

Section 3.3.3(1) of the **Education and Training Reform Act 2006** (the Act) states that the main functions of the Adult, Community and Further Education Board (the ACFE Board) are to plan for and promote adult learning, allocate resources, develop policies and advise the Minister for Skills and Workforce Participation on matters related to adult, community and further education.

3. Termination Arrangements

Clause 2(3) of Schedule 2 to the Act, stipulates that the office of a member becomes vacant if the member becomes bankrupt, is found guilty of an offence which is, or which would if committed in Victoria be, an indictable offence or is absent from 3 consecutive meetings of the Board without the leave of the Chairperson or in the case of the Chairperson without the Minister's leave.

4. Payment Provisions

Under clause 3(1) of Schedule 2 to the Act the members of the ACFE Board are entitled to receive the remuneration and fees that are fixed in the chairperson's instrument of appointment or are fixed from time to time by the Governor in Council. The current remuneration for the Chairperson of the Board is an annual salary of \$39,130. Under clause 3(2) to Schedule 2 of the Act, members are also entitled to receive the personal and travelling expenses that are fixed in the member's instrument of appointment or are fixed from time to time by the Governor in Council.

5. Superannuation Obligations

Superannuation will be paid in accordance with the Commonwealth Superannuation Guarantee (Administration) Act 1992.

6. Travel and Personal Expenses Arrangements

The trustees are entitled to travel and personal expense arrangements in accordance with Department of Planning and Community Development policy.

7. Leave Arrangements

There are no leave provisions for these part-time statutory positions.

8. Prior Service

Not applicable.

This page was left blank intentionally

SUBORDINATE LEGISLATION ACT 1994 NOTICE THAT STATUTORY RULES ARE OBTAINABLE

Notice is hereby given under Section 17(3) of the **Subordinate Legislation Act 1994** that the following Statutory Rules were first obtainable from Information Victoria, 505 Little Collins Street, Melbourne on the date specified:

Suc	et, wieldourne on the u	ate specificu.
124.	Statutory Rule:	Land Acquisition and Compensation Interim
		Regulations 2009
	Authorising Act:	Land Acquisition and Compensation Act 1986
	Date first obtainable: Code C	29 October 2009
125.	Statutory Rule:	Fair Trading (Information Standard) (Australian Builders Plate Standard) Regulations 2009
	Authorising Act:	Fair Trading Act 1999
	Date first obtainable: Code A	29 October 2009
126.	Statutory Rule:	Marine Amendment Regulations 2009
	Authorising Act:	Marine Act 1988
	Date first obtainable: Code A	29 October 2009
127.	Statutory Rule:	Road Management (General) and Road Management (Works and Infrastructure) Amendment Regulations 2009
	Authorising Act:	Road Management Act 2004
	Date first obtainable:	29 October 2009
	Code A	

128. Statutory Rule:	Road Safety (General) Amendment (Radar Device)
Authorising Act:	Regulations 2009 Road Safety Act 1986
Date first obtainable: Code A	29 October 2009

PRICING FOR SPECIAL GAZETTE, PERIODICAL GAZETTE AND VICTORIAN LEGISLATION

Retail price varies according to the number of pages in each Victoria Government Special Gazette, Victoria Government Periodical Gazette and Victorian legislation. The table below sets out the prices that apply.

	No. of Pages (Including cover	
Price Code	and blank pages)	Price*
А	1–16	\$3.80
В	17–32	\$5.70
С	33–48	\$7.80
D	49–96	\$12.20
Е	97–144	\$15.75
F	145-192	\$18.65
G	193-240	\$21.50
Н	241-288	\$22.90
Ι	289-352	\$25.75
J	353-416	\$30.10
K	417-480	\$34.35
L	481–544	\$40.10
М	545-608	\$45.80
Ν	609-672	\$50.55
0	673–736	\$57.25
Р	737-800	\$63.00
Q	801-865	\$68.50
R	866–930	\$73.00
S	931-995	\$78.00
Т	996-1060	\$83.00
U	1061-1125	\$88.00
V	1126-1190	\$93.00
# W	1191-1255	\$98.00
# X	1256-1320	\$103.00

* All prices include GST

Printed as two volumes

bluestar*print

The *Victoria Government Gazette* is published by Blue Star Print with the authority of the Government Printer for the State of Victoria

© State of Victoria 2009

This publication is copyright. No part may be reproduced by any process except in accordance with the provisions of the Copyright Act.

Address all enquiries to the Government Printer for the State of Victoria Level 2 1 Macarthur Street Melbourne 3002 Victoria Australia

How To Order				
	Mail Order	Victoria Government Gazette Level 5 460 Bourke Street Melbourne 3000 PO Box 1957 Melbourne 3001 DX 106 Melbourne		
Ì	Telephone	(03) 8523 4601		
FAX	Fax	(03) 9600 0478		
	email	gazette@bspg.com.au		
	Retail & Mail Sales	Victoria Government Gazette Level 5 460 Bourke Street Melbourne 3000 PO Box 1957 Melbourne 3001		
()	Telephone	(03) 8523 4601		
FAX	Fax	(03) 9600 0478		
	Retail Sales	Information Victoria 505 Little Collins Street Melbourne 3000		
Ì	Telephone	1300 366 356		
FAX	Fax	(03) 9603 9920		



Recommended Retail Price \$1.95 (includes GST)