

Victoria Government Gazette

By Authority of Victorian Government Printer

No. G 15 Thursday 9 April 2009

www.gazette.vic.gov.au

TABLE	OF F	PROVISIONS	
Private Advertisements		Sales by the Sheriff	
Diocese of Wangaratta	870	Philip George Paull & Debra Joy Paull	874
Dissolution of Partnership		Brendan Marcus McNally &	
Beaconsfield Winning Lotto	870	Sandra Kaye McNally	874
Estates of Deceased Persons		John Terence Holman &	
Aitken Partners Pty Ltd	870	Pamela Joan Holman	874
Armstrong Lawyers	870	Bobby Pahuja & Rashmi Pahuja	875
Basile & Co. Pty Ltd	870	Peter Bellerby	875
Beckwith Cleverdon Rees	870	<u> </u>	0/5
Birdsey, Dedman & Bartlett	870	Government and Outer Budget Sector	0.7
Brendan Holland & Michael Cahir	871	Agencies Notices	876
Bruce M. Cook & Associates	871	Orders in Council	912
David Stagg Tonkin & Co.	871	Acts:	
Dwyer & Willett Lawyers Pty Ltd	871	Borrowing and Investment Powers	
Featherbys	871	\mathcal{E}	
Fischer McCrae	871		
Goldsmiths	871		
Hall & Wilcox	872		
Harwood Andrews Lawyers	872		
Hill Legal	872		
John Curtain & Associates Pty	872		
Kim Bainbridge Legal Service Pty Ltd	872		
Macpherson + Kelley	873		
Patrick Cash & Associates	873		
Rennick & Gaynor	873		
Roberts Beckwith Partners	873		
Slater & Gordon	873		
Stidston & Williams Weblaw	874		

Advertisers Please Note

As from 9 April 2009

The last Special Gazette was No. 94 dated 7 April 2009. The last Periodical Gazette was No. 2 dated 31 October 2008.

How To Submit Copy

- See our webpage www.craftpress.com.au
- or contact our office on 9642 5808 between 8.30 am and 5.30 pm Monday to Friday

Copies of recent Special Gazettes can now be viewed at the following display cabinet:

• 1 Treasury Place, Melbourne (behind the Old Treasury Building)

PUBLICATION OF THE VICTORIA GOVERNMENT GAZETTE (GENERAL) EASTER HOLIDAYS 2009

Please Note:

The Victoria Government Gazette (General) published immediately after Easter (G16/09) will be published on **Thursday 16 April 2009**.

Copy deadlines:

Private Advertisements

9.30 am on Thursday 9 April 2009

Government and Outer

Budget Sector Agencies Notices

9.30 am on Tuesday 14 April 2009

Where urgent gazettal is required after hours, arrangements should be made with the Government Gazette Officer on 0419 327 321.

JENNY NOAKES Government Gazette Officer

VICTORIA GOVERNMENT GAZETTE

Subscribers and Advertisers

Our contact details are as follows:

Victoria Government Gazette Office Level 1, 520 Bourke Street Melbourne, Victoria 3000

PO Box 1957 Melbourne, Victoria 3001

DX 106 Melbourne

Telephone: (03) 9642 5808

Fax: (03) 9600 0478

Mobile (after hours): 0419 327 321

Email: gazette@craftpress.com.au Website: www.gazette.vic.gov.au

JENNY NOAKES Government Gazette Officer

PRIVATE ADVERTISEMENTS

DIOCESE OF WANGARATTA

Diocesan Synod

Notice is hereby given that the Bishop of the Diocese of Wangaratta has convened the Diocesan Synod for Friday 22 May at 3.30 pm at the Goulburn Ovens Institute of Technical and Further Education – Wangaratta Campus.

MR T. D. WILLIAMS Registrar

DISSOLUTION OF PARTNERSHIP

Notice is hereby given that the partnership between Lynda Pawlowsky and Frank Motaruolo trading as Beaconsfield Winning Lotto and known as Beaconsfield Village Lotto, Beaconsfield Village Lotteries and Beaconsfield Lotto Shop and conducting business at Shop 16, Beaconsfield Village Plaza, 55 Old Princes Highway, Beaconsfield 3807, was dissolved on 11 March 2009.

Re: IVO SERGIO BURATTI, late of 27 North Terrace, Clifton Hill, Victoria, retired electrician, deceased.

Creditors, next-of-kin and others having claims in respect of the estate of the deceased, who died on 8 October 2008, are required by the trustee, Jeanette Fay Buratti, to send particulars to her, care of the undersigned solicitors, by 10 June 2009, after which date the trustee may convey or distribute the assets, having regard only to the claims of which the trustee has notice

AITKEN PARTNERS PTY LTD, solicitors, Level 1, 114 William Street, Melbourne 3000.

Next-of-kin and others having claims in respect of the estate of PATRICK GEORGE VALLENCE, late of 1/6 Waratah Avenue, Tullamarine, retired, who died on 1 February 2009, are to send particulars of their claims to the executor, Brian Peter Coe, care of the undermentioned solicitors, by 10 July 2009, after which date the executor will distribute the assets, having regard only to the claims of which he then has notice.

ARMSTRONG LAWYERS, Level 7, 422 Little Collins Street, Melbourne 3000. Re: Estate of WILLIAM STANLEY CROSS, deceased.

In the estate of WILLIAM STANLEY CROSS, of 607 Benjeroop Road, Lake Charm 3581, in the State of Victoria, farmer, deceased.

Creditors, next-of-kin and all other persons having claims against the estate of the said deceased, are required by Franklin Cross, the executor of the Will of the said deceased, to send particulars of such claims to him, in care of the undermentioned solicitors, within two months from the date of publication of this notice, after which date he will distribute the assets, having regard only to the claims of which he then has notice.

BASILE & CO. PTY LTD, legal practitioners, 46 Wellington Street, Kerang, Victoria 3579.

PEGGY GERTRUDE BRISTER, also known as Peggy Brister, late of 23 Waverley Road, Chadstone, in the State of Victoria, retired, deceased.

Creditors, next-of-kin and others having claims in respect of the estate of the abovenamed deceased, who died on 1 February 2009, are required to send particulars thereof to the executor, care of the undermentioned solicitors, on or before 11 June 2009, after which date the executor may convey or distribute the assets, having regard only to the claims of which he then has notice.

BECKWITH CLEVERDON REES, solicitors, 294 Collins Street, Melbourne 3000.

LILIAN DELYS HENSHAW, late of 5 Culbin Avenue, Belmont, Victoria, widow, deceased.

Creditors, next-of-kin and others having claims against the estate of the deceased, who died on 31 August 2008, are required by the executors of the Will, Damon Henshaw and Stephen John Simmonds, to send particulars to them, care of Birdsey Dedman & Bartlett of 166a Ryrie Street, Geelong, solicitors, by 15 June 2009, after which date they may convey or distribute the assets, having regard only to the claims of which they then have notice.

Dated 3 April 2009

BIRDSEY, DEDMAN & BARTLETT, solicitors, 166a Ryrie Street, Geelong 3220.

Re: ALICK CROFT, late of Darvall Lodge Nursing Home, 521 Princes Highway, Clayton, pensioner, deceased.

Creditors, next-of-kin or others having claims in respect of the estate of the deceased, who died on 10 December 2008, are required by the trustee, Patricia Frances, to send particulars of their claims to the trustee, care of the undermentioned legal practitioners, by 10 June 2009, after which date the trustee may convey or distribute the assets, having regard only to the claims of which the trustee has notice.

BRENDAN HOLLAND & MICHAEL CAHIR, legal practitioners

130 Balcombe Road, Mentone 3194.

Re: ALFRED NELSON SMITH, deceased.

Creditors, next-of-kin and others having claims in respect of the estate of ALFRED NELSON SMITH, late of 817 Old Healesville Road, Healesville, Victoria, company director, who died on 29 January 2009, are to send particulars of their claims to the personal representative/s, care of the undermentioned solicitors, by 10 June 2009, after which date the personal representative/s will distribute the assets, having regard only to the claims of which they then had notice.

BRUCE M. COOK & ASSOCIATES, barristers and solicitors, Level 1, 114 William Street, Melbourne, Vic. 3000.

Notice to claimants re: ELSPETH MARY LITTLE, late of 76 Leith Park, 339 St Helena Road, St Helena, Victoria, home duties, deceased.

Creditors, next-of-kin and others having claims in respect of the estate of the deceased, who died on 24 December 2008, are required by Richard William Tonkin, executor of the estate of the deceased, to send particulars of their claim to the executor, care of David Stagg Tonkin & Co., 8–10 Flintoff Street, Greensborough 3088, before 1 July 2009, after which date he will distribute the estate, having regard only to the claims of which he then has notice.

Re: Estate of JAN MARIE FAWCETT, late of 14 Jolly Street, Wycheproof, Victoria, married woman, deceased.

Creditors, next-of-kin and others having claims in respect of the estate of the deceased, who died on 14 August 2007, are required by the trustee, Christopher George Fawcett, to send particulars to the trustee, in care of the undersigned, by 10 June 2009, after which date the trustee may convey or distribute the assets, having regard only to the claims of which the trustee has notice.

DWYER & WILLETT LAWYERS PTY LTD, 82 The Avenue, Ocean Grove, Victoria 3226.

Re: BRENDA RUTH SMITH, late of Unit 1, 47 Solander Street, Dromana, retired, deceased.

Creditors, next-of-kin and others having claims in respect of the estate of the deceased, who died on 27 December 2008, are required by the trustee, Kenneth Schelfhout, care of Featherbys Lawyers, 14 Ninth Avenue, Rosebud, retired, the son-in-law of the deceased, to send particulars to the trustee by 9 June 2009, after which date the trustee may convey or distribute the assets, having regard only to the claims of which the trustee has notice.

FEATHERBYS, lawyers, 14 Ninth Avenue, Rosebud 3939.

PETER ROY McGREGOR, late of 85–87 Chapman Avenue, Glenroy, Victoria, but formerly of Lancefield Road, Clarkefield, Victoria, farmer, deceased.

Creditors, next-of-kin and others having claims in respect of the estate of the deceased, who died on 30 October 2008, are required by the trustee, Donald Peter McGregor, to send particulars to the trustee by 9 June 2009, care of the undermentioned solicitors, after which date the trustee may convey or distribute the assets, having regard only to the claims of which the trustee has notice.

FISCHER McCRAE, solicitors, Level 3, 389 Lonsdale Street, Melbourne 3000.

MATTHEW EASTON WALKER, late of 39 Army Road, Boronia, in the State of Victoria.

Creditors, next-of-kin and others having claim in respect of the estate of the deceased, who died on 5 December 2008, are required by

the executor, Halina Therese Hart of 613 King Street, West Melbourne, in the said State, to send particulars to her, care of the undermentioned solicitors, by 17 June 2009, after which date the executor may convey or distribute the assets, having regard only to the claims of which she then has notice.

GOLDSMITHS, barristers and solicitors, 613 King Street, West Melboure 3003.

Re: JUDITH LOUISE WOOLLACOTT, late of Nirvana Nursing Home, 78 Nirvana Avenue, East Malvern, Victoria, retired dentist, deceased.

Creditors, next-of-kin and others having claims in respect of the estate of the deceased, who died on 6 July 2008, are required by the trustees, Sally Louise Trigg, Eric Peter Woollacott and Barrie James Woollacott, to send particulars to the trustees, care of their undermentioned solicitors, by 9 June 2009, after which date the trustees may convey or distribute the assets, having regard only to the claims of which the trustees have notice.

HALL & WILCOX, solicitor, Level 30, 600 Bourke Street, Melbourne 3000.

HENRY RUDOLF DRILING, also known as Henry Driling, late of 2 Kestrel Court, Norlane, Victoria, retired, deceased.

Creditors, next-of-kin and others having claims in respect of the estate of the deceased, who died on 8 January 2008, are required by Robert John Jeremiah and Geoffrey Banks Donovan, the executors of the deceased's estate, to send particulars to them, care of the undermentioned lawyers, by 8 June 2009, after which date the executors may convey or distribute the assets, having regard only to the claims of which they then have notice.

HARWOOD ANDREWS LAWYERS, 70 Gheringhap Street, Geelong 3220.

ISLA MARY WOOD, late of McKellar Centre, 45–95 Ballarat Road, North Geelong, Victoria, deceased.

Creditors, next-of-kin and others having claims in respect of the estate of the deceased, who died on 25 December 2008, are required

by Dennis William Woodland and Robert John Jeremiah, the executors of the deceased's estate, to send particulars to them, care of the undermentioned lawyers, by 8 June 2009, after which date the executors may convey or distribute the assets, having regard only to the claims of which they then have notice.

HARWOOD ANDREWS LAWYERS, 155 Mercer Street, Geelong 3220.

Creditors, next-of-kin and others having claims in respect of the estate of GUNTER GOSSEL, late of 34 Leslie Street, Frankston, Victoria, retired truck driver, deceased, who died on 22 February 2009, are to send particulars of their claims to Ingrid Christine Trebels, care of Hill Legal, Suite 2, Ground Floor, 346 Main Street, Mornington 3931, by 14 June 2009, after which date they will distribute the assets of the estate, having regard only to the claims of which they then have notice.

HILL LEGAL, lawyers, Suite 2, Ground Floor, 346 Main Street, Mornington, Vic. 3931.

Re: NANCY CONSTANCE ELMER, late of La Trobe Private Hostel, corner Plenty Road and Gremel Road, Reservoir, Victoria, home duties, deceased.

Creditors, next-of-kin and others having claims in respect of the deceased, who died on 5 February 2009, are required by Rodney Allan Elmer and Peter Charles Watmuff, the executors of the Will of the deceased, to send particulars of their claims to them, care of the undermentioned solicitors, by 20 June 2009, after which date they will convey or distribute the assets, having regard only to the claims of which they then have notice.

JOHN CURTAIN & ASSOCIATES PTY, solicitors,

Level 10, 575 Bourke Street, Melbourne 3000.

Re: GEORGE ARTHUR FREE, deceased.

Creditors, next-of-kin and others having claims in respect of the estate of the deceased, who died on 29 January 2009, are required by the trustees, Colin Gerard Schlitz and Ronald Oswald Free, to send particulars to them, care of the undersigned, by 10 June 2009, after which

date the trustees may convey or distribute the assets, having regard only to the claims of which they then have notice.

KIM BAINBRIDGE LEGAL SERVICE PTY LTD, trading as Garden & Green, lawyers, 4 McCallum Street, Swan Hill 3585.

Re: ERNEST JOHN McDOWALL, deceased

Creditors, next-of-kin and others having claims in respect of the estate of the deceased, who died on 14 March 2008, are required by the trustee, Dorothy Lois June McDowall, to send particulars to her, care of the undersigned, by 17 June 2009, after which date the trustee may convey or distribute the assets, having regard only to the claims of which she has notice.

KIM BAINBRIDGE LEGAL SERVICE PTY LTD, trading as Garden & Green, lawyers, 4 McCallum Street, Swan Hill 3585.

Re: LORRAINE ANNE WALTER, late of 18 Cromwell Street, Eltham, Victoria 3095, deceased.

Creditors, next-of-kin and others having claims in respect of the estate of the deceased, who died on 22 September 2008, are required by the trustees, Harry Philip Walter and Richard Alan Walter, care of 40–42 Scott Street, Dandenong, Victoria 3175, to send particulars to the trustees by 9 June 2009, after which date the trustees may convey or distribute the assets, having regard only to the claims of which the trustees have notice.

MACPHERSON + KELLEY, lawyers, 40–42 Scott Street, Dandenong 3175.

Re: ARTHUR JOHN SMEDLEY, late of 31 Hampstead Road, Maidstone, Victoria.

Creditors, next-of-kin and others having claims in respect of the estate of the deceased, who died on 9 October 2008, are required by the executor, Kerry Anne Price, to send particulars of their claim to her, care of the undermentioned solicitors, by 12 June 2009, after which date the executor may convey or distribute the assets, having regard only to the claims of which she may then have notice.

PATRICK CASH & ASSOCIATES, solicitors, 161 Nicholson Street, Footscray 3011.

Re: EILEEN MADELINE MARZORINI, late of Corpus Christi Aged Care, 80 Clayton Road, Clayton, Victoria, retired, deceased.

Creditors, next-of-kin and others having claims in respect of the estate of the deceased, who died on 3 September 2008, are required by the executors, Diana Kathleen Claire Chew of 26 Toirram Road, Mt Waverley, Victoria, retired, and Rebecca Sern Beng Chew of 19 Balmoral Avenue, Brunswick East, Victoria, deputy director, to send particulars to them, care of the undersigned, by 9 June 2009, after which date they may convey or distribute the assets, having regard only to the claims of which they then have notice.

RENNICK & GAYNOR, solicitors, 431 Riversdale Road, Hawthorn East 3123.

Re: ANNE ELIZABETH DAVIS, late of 9 Fulton Avenue, Mornington, home duties, deceased.

Creditors, next-of-kin and others having claims in respect of the estate of the deceased, who died on 20 January 2009, are required by the trustees, Graeme Alan Davis and Jeffrey Francis Davis, to send particulars of such claims to them, in care of the undermentioned solicitors, by 9 June 2009, after which date the trustees may convey or distribute the assets, having regard only to the claims of which the trustees have notice.

ROBERTS BECKWITH PARTNERS, lawyers, 16 Blamey Place, Mornington 3931.

Creditors, next-of-kin and others having claims in respect of the estate of ANGELA SHEILA STONE, deceased, late of 94 Bradshaw Street, Essendon, widow, who died on 2 October 2008, are requested to send particulars of their claims to the executors, Leslie Walter Collins and Michael Morley, care of the undersigned solicitors, by 19 June 2009, after which date they will convey or distribute the assets, having regard only to the claims of which they then have notice.

SLATER & GORDON, solicitors, 100 Paisley Street, Footscray 3011.

MARIEANNETTE CHALLMAN MILLER, late of 24 Kent Street, Mornington, Victoria, deceased.

Creditors, next-of-kin and others having claims in respect of the estate of the deceased, who died on 29 December 2008, are required by the executor, Sarah Challman Richardson, to send particulars to her, care of Stidston & Williams Weblaw, by 13 June 2009, after which date the executor may convey or distribute the assets, having regard only to the claims of which she then has notice.

STIDSTON & WILLIAMS WEBLAW, lawyers, Suite 1, 10 Blamey Place, Mornington 3931.

In the Supreme Court of the State of Victoria SALE BY THE SHERIFF

On Wednesday 22 April 2009 at 2.30 pm in the afternoon at the Sheriff's Office, 444 Swanston Street, Carlton (unless process be stayed or satisfied).

All the estate and interest (if any) of Philip George Paull of 8 Birkenhead Drive, Kilsyth, joint proprietor with Debra Joy Paull of an estate in fee simple in the land described on Certificate of Title Volume 08843 Folio 141, upon which is erected a dwelling known as 8 Birkenhead Drive, Kilsyth.

Registered Mortgage No. S800000T, Mortgage No. U833540M affect the said estate and interest.

Payment terms – Cash/Eftpos (Debit Cards only/no Credit Cards)/bank cheque or solicitors trust account cheque. Hammer price plus 10% GST must be paid in full at the fall of the hammer.

There are no exceptions to these arrangements. SW080071931

M. JACKSON Sheriff's Office Phone (03) 9947 1540

In the Supreme Court of the State of Victoria SALE BY THE SHERIFF

On Wednesday 6 May 2009 at 2.30 pm in the afternoon at the Sheriff's Office, 444 Swanston Street, Carlton (unless process be stayed or satisfied).

All the estate and interest (if any) of Brendan Marcus McNally of 30 Hiscock Gully Road, Mount Helen, joint proprietor with Sandra Kaye McNally of an estate in fee simple in the land described on Certificate of Title Volume 09763 Folio 885, upon which is erected a house known as 'Hiscock Hill Park', 30 Hiscock Gully Road, Mount Helen.

Registered Mortgage No. AF098006W affects the said estate and interest.

Driving directions from Ballarat Central, Stuart Street to Hiscock Gully Road, Mount Helen, Vic. 11.1 km – about 17 minutes. Head south on Midland Highway towards the township of Buninyong for 10.4 km, turn left at Hiscock Gully Road, continue on Hiscock Gully Road for 0.7 km. The property is located at 30 Hiscock Gully Road, Mount Helen. Refer to RACV Vic Roads Country Melways Edition 6, page 578 D2.

Payment terms – Cash/Eftpos (Debit Cards only/no Credit Cards)/bank cheque or solicitors trust account cheque. Hammer price plus 10% GST must be paid in full at the fall of the hammer.

There are no exceptions to these arrangements. SW080097726

M. JACKSON Sheriff's Office Phone (03) 9947 1540

In the Supreme Court of the State of Victoria SALE BY THE SHERIFF

On Wednesday 6 May 2009 at 2.30 pm in the afternoon at the Sheriff's Office, 444 Swanston Street, Carlton (unless process be stayed or satisfied).

All the estate and interest (if any) of John Terence Holman of 57/290 Tenth Street, Mildura, joint proprietor of an estate in fee simple as to 1 of a total of 51 equal undivided shares with Pamela Joan Holman in the land described on Certificate of Title Volume 09930 Folio 648, upon which is erected a dwelling known as 57/290 Tenth Street, Mildura.

Registered Lease No. P555546P affects the said estate and interest.

Driving directions to Tenth Street, Mildura. 1.3 km – about 3 minutes from Mildura Central, Head northwest on Sturt Highway, continue on Seventh Street, turn left at Pine Avenue, turn right at Tenth Street. The property is located at 57/290 Tenth Street, Mildura. Refer to RACV Vic Roads Country Melways page 535 N3.

Payment terms – Cash/Eftpos (Debit Cards only/no Credit Cards)/bank cheque or solicitors trust account cheque. Hammer price plus 10% GST must be paid in full at the fall of the hammer.

There are no exceptions to these arrangements. SW070094725

M. JACKSON Sheriff's Office Phone (03) 9947 1540

In the Supreme Court of the State of Victoria SALE BY THE SHERIFF

On Wednesday 6 May 2009 at 2.30 pm in the afternoon at the Sheriff's Office, 444 Swanston Street, Carlton (unless process be stayed or satisfied).

All the estate and interest (if any) of Bobby Pahuja of Lot 2, 13 Killarney Road, Templestowe Lower, as shown on Certificate of Title as Arun Kumar Pahuja, joint proprietor with Rashmi Pahuja of an estate in fee simple in the land described on Certificate of Title Volume 10370 Folio 390, upon which is erected a dwelling known as Lot 2, 13 Killarney Road, Templestowe Lower.

Registered Mortgage No. AE347794Q affects the said estate and interest.

Payment terms – Cash/Eftpos (Debit Cards only/no Credit Cards)/bank cheque or solicitors trust account cheque. Hammer price plus 10% GST must be paid in full at the fall of the hammer.

There are no exceptions to these arrangements.

SW080054122

M. JACKSON Sheriff's Office Phone (03) 9947 1540

In the County Court of the State of Victoria SALE BY THE SHERIFF

On Wednesday 6 May 2009 at 2.30 pm in the afternoon at the Sheriff's Office, 444 Swanston Street, Carlton (unless process be stayed or satisfied).

All the estate and interest (if any) of Peter Bellerby of Warrak Road, Ararat, sole proprietor of an estate in fee simple in the land described on Certificate of Title Volume 04642 Folio 297, upon which is erected a house known as 46 Elizabeth Street, Nyah West.

Registered Mortgage No. AB208548L and Caveat No. AE327725Y affect the said estate and interest.

The township of Nyah West is located by travelling from Swan Hill in a north-west direction along the Murray Valley Highway for approx 26 kms. Monash Avenue is situated on the left hand side of the Murray Valley Highway. Turn left on to Monash Avenue, travel 3 kms to the township of Nyah West, after the railway crossing turn left into Station Street, right into Gray Street, left into Black Street and at the end is Elizabeth Street. The property is located at no. 46 Elizabeth Street, Nyah West. Refer to RACV Country Melways Edition 6, page 588 C3.

Payment terms – Cash/Eftpos (Debit Cards only/no Credit Cards)/bank cheque or solicitors trust account cheque. Hammer price plus 10% GST must be paid in full at the fall of the hammer.

There are no exceptions to these arrangements.

CW080077618

M. JACKSON Sheriff's Office Phone (03) 9947 1540

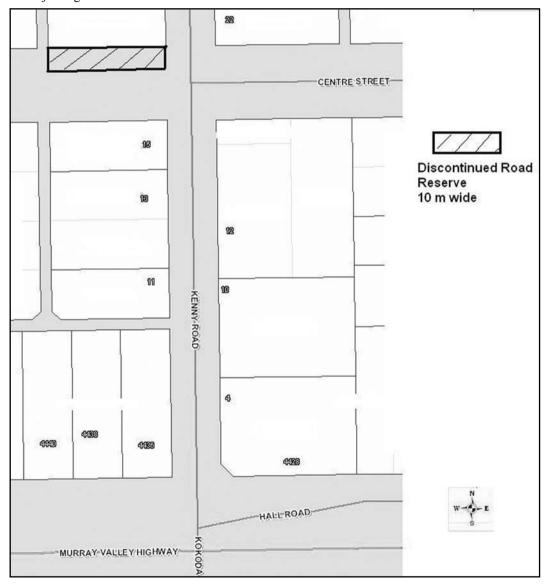
GOVERNMENT AND OUTER BUDGET SECTOR AGENCIES NOTICES

MOIRA SHIRE COUNCIL

Partial Road Discontinuance

Centre Street, west off Kenny Road, Yarroweyah

At its meeting on 16 March 2009, Moira Shire Council, acting under section 206, clause 3 of schedule 10 of the **Local Government Act 1989**, resolved to discontinue part of the road reserve running west off Kenny Road, Yarroweyah, as shown on the plan below. The land is to be sold to the adjoining land owners.

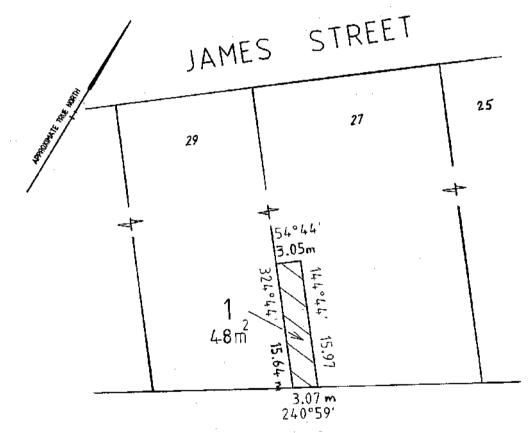


GARY ARNOLD Chief Executive Officer



Discontinuance and Sale of Lane Adjacent to 27 James Street, Dromana

Pursuant to section 206 and schedule 10, clause 3 of the **Local Government Act 1989**, the Mornington Peninsula Shire Council has formed the opinion that the lane adjacent to 27 James Street, Dromana, as shown hatched on the plan below, is not reasonably required as a road for public use. The Shire has resolved to discontinue the lane and sell it by private treaty to the adjoining owner for consolidation with the adjoining title.



MORNINGTON PENINSULA FREEWAY

0710/020/164

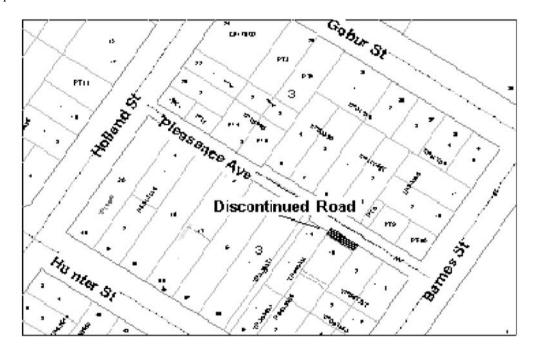
MICHAEL KENNEDY Chief Executive Officer



Road Discontinuance

Pleasance Avenue, Euroa

Further to the resolution of Council at its meeting of 25 November 2008, notice is given that the parcel of land shown below has now been discontinued as a road.



KEVIN HANNAGAN Chief Executive Officer



Notice is given, in accordance with section 112(2) of the **Local Government Act 1989**, that Banyule City Council has made amendments to its Meetings Procedures Code (2005).

The purpose of the Meetings Procedures Code (2005) is to regulate the proceedings of meetings of the Council and special committees, and is incorporated by reference into the Council's Conduct of Meetings Local Law.

Amendments to the Code relate to a change to the Order of Business of the Ordinary Meetings of Council, to include an acknowledgement of the Wurundjeri People and the consideration of confidential matters. Also amended is the process for giving notice of special meetings to correlate with the changes made to the **Local Government Act 1989** in relation to the public notice period requirements.

Copies of the Meetings Procedures Code (2005) may be inspected at the Ivanhoe Service Centre, 275 Upper Heidelberg Road, Ivanhoe; Rosanna Service Centre, 44 Turnham Avenue, Rosanna; and Greensborough Service Centre, 9–13 Flintoff Street, Greensborough.

SIMON McMILLAN Chief Executive Officer

CASEY CITY COUNCIL

Review of a Road Management Plan Public Notice Inviting Submissions

In accordance with the provisions of the Road Management Act 2004 and the Road Management (General) Regulations 2005, the City of Casey gives notice that it is reviewing its Road Management Plan and invites public submissions on this review. The City of Casey Road Management Plan applies to all roads within the City of Casey's boundaries for which the Council is the Responsible Road Authority, as identified in the Council's register of public roads.

The purpose of the review is to ensure that the standards and priorities in relation to the inspection, maintenance and repair of the roads and classes of roads to which Council's Road Management Plan applies are safe, efficient and appropriate, and reflect Council's current priorities and strategies.

Council's current Road Management Plan and Register of Public Roads can be inspected at the Council Offices on the corner of Magid Drive and Princes Highway, Narre Warren 3805, or obtained at the Council's website (www.casey.vic.gov.au/publicnotices).

Any person may make a written submission on the proposed review by 8 May 2009.

A person who has made a written submission and requested that they be heard in support of their submission, is entitled to appear in person or by a person acting on their behalf before a meeting of Council or a committee of Council, the day, time and place of which will be advised.

Submissions should be addressed to the Chief Executive Officer, Casey City Council, PO Box 1000, Narre Warren, Victoria 3805.



Local Law 7 - Parking

Council, at its meeting of 1 April 2009, resolved to propose to set aside Local Law 7.

The objective of this Local Law is to provide for the safe and efficient management and control of parking.

The reasons for setting aside the Local Law are as follows:

- management and control of parking is now provided for by Road Rules – Victoria;
- activities in the Multi Storey Car Park can be controlled by other State Legislation and Local Laws 3, 5 and 10; and
- management of residential parking can be regulated by policy.

Any person affected by the proposed changes can make a written submission. All submissions will be considered in accordance with section 223 of the Local Government Act 1989.

A copy of the draft Residential Parking Policy can be obtained from the Council Offices at Lyttleton Terrace and High Street, Heathcote. Or visit Council's notice board on Council's internet site at www.bendigo.vic.gov.au

The closing date for submissions is 5.00 pm, 30 April 2009. All submissions should be addressed to Neville Zimmer, Manager Parking and Animal Control, PO Box 733, Bendigo 3550.



Notice of Intention to Make a Local Law

Notice is given pursuant to sections 119 and 223 of the **Local Government Act 1989** that the Melbourne City Council ('Council') proposes to make a new local law pursuant to Part 5 of the **Local Government Act 1989** to be known as the Environment Local Law 2009 ('the Local Law').

The Local Law is generally in the form of the Council's Environment Local Law 1999 (which sunsets on 30 June 2009) other than to correct minor formatting issues and remove spent provisions.

Purpose: The purposes of the Local Law are to:

- (a) provide for the peace, order and good government of the municipality;
- (b) control, protect and conserve the environment;
- (c) control, protect and maintain the amenity of the municipality;
- (d) provide standards and conditions for certain activities in relation to the physical and visual environment within the municipality; and
- (e) adopt, apply and ensure compliance with the Council's Environment Management Plan.

General Purport: The general purport of the Local Law is as follows:

- (a) Part 2 of the Local Law contains provisions that aim to promote responsible land management throughout the municipality via the Council's Environment Management Plan which sets performance standards designed to involve the least burden and the greatest advantage on the community. The Environment Management Plan is incorporated into the Local Law.
- (b) Part 3 of the Local Law contains provisions to allow for variations to be made to the Environment Management Plan in relation to specific premises at the request of the owner or occupier of the premises.
- (c) Part 4 of the Local Law contains provisions that allow for variations to be made to the Environment Management Plan in relation to specific premises at the direction of an authorised officer
- (d) Part 5 of the Local Law contains provisions relating to the enforcement of the Local Law and prescribes the penalties for offences and for infringement notices.
- (e) Part 6 of the Local Law provides for the delegation of the Council's powers, duties and functions under the Local Law to members of Council staff.

A copy of the Local Law can be obtained from the Council Offices (Front Desk, Melbourne Town Hall Administration Building, Swanston Street, Melbourne). Office hours are generally 8.00 am to 6.00 pm Monday to Friday excepting public holidays.

Any person may make a submission on the Local Law to the Council. All submissions received by the Council within 28 days after the publication of this notice will be considered in accordance with section 223(1) of the **Local Government Act 1989**, by the Council's Submissions (Section 223) Committee ('Committee'). Any person who has made a written submission to Council and has requested to be heard in support of the written submission is entitled to appear in person, or by a person acting on his or her behalf, before a meeting of the Committee, scheduled to be held on 1 May 2009, commencing at 3.00 pm, in the Melbourne Town Hall, Administration Building, Swanston Street, Melbourne.

Written submissions should be marked 'Environment Local Law 2009' and addressed to the Manager Legal Services, Melbourne City Council, Town Hall, 90 Swanston Street, Melbourne 3000, or PO Box 1603, Melbourne 3001.

DR KATHY ALEXANDER Chief Executive Officer



Notice of Intention to Make a Local Law

Notice is given pursuant to sections 119 and 223 of the **Local Government Act 1989** that the Melbourne City Council ('Council') proposes to make a new local law pursuant to Part 5 of the **Local Government Act 1989** to be known as the Activities Local Law 2009 ('the proposed Local Law').

The Local Law is generally in the form of the Council's Activities Local Law 1999 (which sunsets on 30 June 2009) other than to:

- make necessary changes arising from changes in legislation;
- incorporate the limited remaining provisions of the Public Amenities Local Law 1999 (which also sunsets on 30 June 2009) operating in the Docklands Area; and
- correct minor formatting issues and remove spent provisions.

Purpose: The purposes of the Local Law are to:

- (a) promote a physical and social environment free from hazards to health, in which the residents of and visitors to the municipality can enjoy a quality of life that meets the general expectations of the community;
- (b) control noise, behaviour, liquor consumption, animals, spruiking, busking, advertising sign, works and obstructions on roads, street trading, the use of toy vehicles and other activities;
- (c) protect the use of public places and control activities in or near them;
- (d) provide for safety in public places;
- (e) regulate and manage the legitimate display of street art, in or within view from, a public place so as to facilitate a vibrant urban culture;
- (f) provide for, control and manage the use of premises and vehicles in particular circumstances:
- (g) control, prevent and abate nuisances; and
- (h) provide for the peace, order and good government of the municipality.

General Purport: The general purport of the Local Law is as follows:

- (a) Part 2 of the Local Law contains provisions which aim to protect the amenity of public places for all citizens by controlling behaviour in public places and by prohibiting persons from causing damage to public places or acting in a socially unacceptable manner.
- (b) Part 3 of the Local Law aims to provide for the responsible management of public places so as to enhance the enjoyment of them by the general public, especially during major events.
- (c) Part 4 of the Local Law contains provisions which aim to enhance the appearance of streets and public places by controlling the placement of advertising signs in public places and on and between buildings and street art in, or within view from, a public place within the municipality and the placement of goods and the like in public places.
- (d) Part 5 of the Local Law contains provisions which aim to manage and facilitate responsible trading and entertainment on streets and public places to increase the attractiveness and comfort of these places, by controlling the soliciting of gifts and money, busking, selling and other behaviour on public places.
- (e) Part 6 of the Local Law contains provisions which aim to minimise the impact of works on roads on the amenity of the municipality and its residents by ensuring that obstructions do not interfere with the public's reasonable use of roads.

- (f) Part 7 of the Local Law contains provisions imposing building standards in respect to the Docklands Area.
- (g) Part 8 of the Local Law contains provisions which aim to control behaviour on bodies of water including Victoria Harbour.
- (h) Part 9 of the Local Law contains provisions which aim to improve the amenity of the municipality, in particular residential areas, by preventing nuisances caused by building works.
- (i) Part 10 of the Local Law contains provisions which aim to ensure that the appearance of buildings in the municipality is consistent with an image of the municipality that is safe, attractive and well maintained by controlling premises that have been allowed to reach a dilapidated, unsightly or dangerous condition.
- (j) Part 11 of the Local Law contains provisions to provide for the making of clear signage of road names and street numbers to assist in the management of the municipality and assist emergency services.
- (k) Part 12 of the Local Law contains provisions that aim to regulate and prohibit activities in public places not elsewhere covered by the Local Law to improve the amenity of the municipality and to protect other assets of the Council (such as pedestrian service signs).
- (l) Part 13 of the Local Law contains provisions relating to the granting of permits under the Local Law.
- (m) Part 14 of the Local Law contains provisions relating to the enforcement of the Local Law and prescribes the penalties for offences and for infringement notices.
- (n) Part 15 of the Local Law provides for the delegation of the Council's powers, duties and functions under the Local Law to members of Council staff.

A copy of the Local Law can be obtained from the Council Offices (Front Desk, Melbourne Town Hall Administration Building, Swanston Street, Melbourne). Office hours are generally 8.00 am to 6.00 pm Monday to Friday excepting public holidays.

Any person may make a submission on the Local Law to the Council. All submissions received by the Council within 28 days after the publication of this notice will be considered in accordance with section 223(1) of the **Local Government Act 1989**, by the Council's Submissions (Section 223) Committee ('Committee'). Any person who has made a written submission to Council and has requested to be heard in support of the written submission is entitled to appear in person, or by a person acting on his or her behalf, before a meeting of the Committee, scheduled to be held on 1 May 2009, commencing at 3.00 pm, in the Melbourne Town Hall, Administration Building, Swanston Street, Melbourne.

Written submissions should be marked 'Activities Local Law 2009' and addressed to the Manager Legal Services, Melbourne City Council, Town Hall, 90 Swanston Street, Melbourne 3000, or PO Box 1603, Melbourne 3001.

DR KATHY ALEXANDER Chief Executive Officer



Notice of Making of a Local Law

Notice is given pursuant to section 119 of the **Local Government Act 1989** that, at its meeting on 31 March 2009, the Melbourne City Council ('Council') resolved to amend its Activities Local Law (No. 1 of 1999) ('the Principal Local Law') by making a local law pursuant to Part 5 of the **Local Government Act 1989** to be known as the Activities Amendment (Street Art) Local Law 2009 (No. 1 of 2009) ('the Local Law').

Purpose of the Local Law

The purpose of the Local Law is to amend the Principal Local Law in order to:

- clarify the process for regulating and managing the legitimate display of street art, in or within view from, a public place;
- ensure consistency with the **Graffiti Prevention Act 2007**; and
- provide for the peace, order and good government of the municipality.

The general purport of the Local Law

The Local Law amends Parts 1 and 2 of the Principal Local Law to alter the current permit system in respect to street art to ensure the regulatory process is consistent with the **Graffiti Prevention Act 2007**.

A copy of the Local Law can be obtained from the Council Offices, Front Desk, Melbourne Town Hall Administration Building, Swanston Street, Melbourne. Office hours are generally 8.00 am to 6.00 pm Monday to Friday excepting public holidays.

DR KATHY ALEXANDER Chief Executive Officer



Making of Meeting Procedure Local Law No. 8

Notice is hereby given that pursuant to section 119 of the **Local Government Act 1989**, the Council, at a meeting held on Wednesday, 1 April 2009, resolved to make the following Local Law:

Meeting Procedure Local Law No. 8

The purpose and general purport of this Local Law is to:-

- facilitate the good governance of Council through its formal meeting procedures and the election of Mayor; and
- regulate the use of Council's Common Seal.

Any person may obtain a copy of the proposed Local Law No. 8 at the Council Service Centres situated at 15 Stead Street, Ballan, or 197 Main Street, Bacchus Marsh, during normal office hours.

Any person affected by the proposed Local Law may make a submission relating to the proposed Local Law in accordance with section 223 of the Local Government Act 1989.

ROBERT DOBRZYNSKI Chief Executive Officer



Moreland City Council

Road Management Act 2004

Review of Road Management Plan

In accordance with section 54(5) of the **Road Management Act 2004** (Act), the Moreland City Council (Council) gives notice that it intends to conduct a review of its Road Management Plan (Review).

The purpose of the review, consistent with the role, functions and responsibilities of the Council as a road authority under the Act, is to ensure that the standards in relation to, and the priorities to be given to the inspection, maintenance and repair of the roads and the classes of the road to which the Council's Road Management Plan applies are safe, efficient and appropriate for the use by the community served by the Council.

The review will apply to all of the roads and classes of roads to which the Road Management Plan applies.

A copy of the Council's current road management plan may be inspected at or obtained from the Council's Municipal Offices at the Civic Centre, 90 Bell Street, Coburg 3058, or accessed online by viewing the Council's website www.moreland.vic.gov.au and following the links.

Any person may make a submission on the proposed review to Council during the public submission period from 13 April until 12 May 2009.

A person who has made a submission and requested that they be heard in support of their submission is entitled to appear in person or by a person acting on their behalf before a meeting of a committee of Council at 6.00 pm on 27 May 2009 at the Civic Centre.

Any enquiries about the proposed review can be directed to George Stefanidis, Coordinator Asset Management by calling 9240 1173 or by emailing gstefanidis@moreland.vic.gov.au

PETER BROWN Chief Executive Officer



Notice under section 224A(2) of the Local Government Act 1989 ('the Act')

Clause 26 ('clause 26') of the Moreland City Council General Local Law 2007 ('the Local Law') regulates the use, possession and consumption of alcohol.

At its meeting on 11 February 2009, in accordance with the provisions of Clause 26, Council resolved to prescribe the following public place to be a place where the consumption and possession of liquor will be prohibited at all times:

- a) all of Patience Street, Hadfield, between West Street and Volga Street; and
- b) all of Volga Street, Hadfield, between Patience Street and Middle Street; and
- c) all of Middle Street, Hadfield, between Volga Street and West Street; and
- d) all of West Street, Hadfield, between Middle Street and Patience Street; and
- e) the area bounded by:
 - i. Patience Street, Hadfield from West Street to Volga Street;
 - ii. Volga Street. Hadfield from Patience Street to Middle Street:
 - iii. Middle Street, Hadfield from Volga Street to West Street;
 - iv. West Street, Hadfield from Middle Street to Patience Street.

The Council again gives notice under section 224(2) of the Act that any Police Officer may enforce clause 26 of the Local Law.

A copy of the Local Law and details of the Council resolution can be viewed online at www.moreland.vic.gov.au or inspected at, or obtained from, the Council Service Centres located at: Moreland Civic Centre, 90 Bell Street, Coburg; Brunswick Town Hall, 233 Sydney Road, Brunswick; and 796N Pascoe Vale Road, Glenroy.

Office hours are 8.30 am to 5.00 pm Monday to Friday except public holidays.

PETER BROWN Chief Executive Officer



Road Management Act 2004

Proposed Amendment of Road Management Plan

In accordance with section 54(5) and section 54(6) of the **Road Management Act 2004** (Act), the Wyndham City Council (Council) gives notice that it has completed a review of its Road Management Plan and that as a result of the findings of the review, it intends to amend its Road Management Plan.

The purpose and general purport of the proposed amendment is to:

- clarify its Road Management System in respect of Council discharging its duty to inspect, maintain and repair public roads for which it is responsible;
- continue to maintain a sustainable inspection and maintenance program by better aligning its levels of service with available resources;
 and
- ensure that the standards in relation to and the priorities to be given to the inspection, maintenance and repair of its public roads are safe, efficient and appropriate for use by its community.

The proposed amendment will affect all the roads and the classes of roads to which Council's Road Management Plan applies.

A copy of the final report of the review and of the proposed amendment may be inspected at or obtained from the Council's Municipal Offices at 45 Princes Highway, Werribee, or accessed online by viewing the Council's website www. wyndham.vic.gov.au and following the links.

Any person may make a written submission on the proposed amendment to the Council by no later than Monday 11 May 2009.

Any enquiries about the proposed amendment can be directed to Mr Tony Mangiardi, Asset Management Co-ordinator on telephone 8734 5402 or by e-mail at tony.mangiardi@wyndham.vic.gov.au

PETER MARSHALL Chief Executive Officer

Planning and Environment Act 1987

BASS COAST PLANNING SCHEME

Notice of Preparation of Amendment Amendment C98

Authorisation A01288

The Bass Coast Shire Council has prepared Amendment C98 to the Bass Coast Planning Scheme.

In accordance with section 8A(3) of the **Planning and Environment Act 1987**, the Minister for Planning authorised the Bass Coast Council as planning authority to prepare the Amendment.

The land affected by the Amendment includes land in the following visually significant coastal landscapes:

- Phillip Island Western and Southern Coast;
- Phillip Island Eastern Coast;
- Kilcunda to Inverloch Coast; and
- Venus Bay Peninsula and Anderson Inlet (part).

The Amendment proposes to implement the recommendations of the Coastal Spaces Landscape Assessment Study (CSLAS).

To implement the recommendations of this project, the Amendment proposes to: introduce policy direction and guidance into the Municipal Strategic Statement (MSS); and introduce four new schedules to the Significant Landscape Overlay.

You may inspect the Amendment, any documents that support the Amendment and the explanatory report about the Amendment, free of charge, at the following locations: during office hours, at the office of the planning authority, Bass Coast Shire Council, 76 McBride Avenue, Wonthaggi 3995; Bass Coast Shire Council Customer Service Centre, 91–97 Thompson Avenue, Cowes 3922; Bass Coast Customer Service Centre, 3 Reilly Street, Inverloch 3996; at the Bass Coast Shire website www.basscoast. vic.gov.au; and at the Department of Planning and Community Development website www.dpcd.vic.gov.au/planning/publicinspection

Any person who may be affected by the Amendment may make a submission to the planning authority.

The closing date for submissions is Tuesday 12 May 2009. A submission must be sent to: Bass Coast Shire Council, Strategic Planning Department, PO Box 118, Wonthaggi, Victoria 3995.

Planning and Environment Act 1987

BAW BAW PLANNING SCHEME

Notice of Preparation of Amendment

Amendment C69

Authorisation A01300

The Baw Baw Shire Council has prepared Amendment C69 to the Baw Baw Planning Scheme.

In accordance with section 8A(3) of the **Planning and Environment Act 1987**, the Minister for Planning authorised the Baw Baw Council as planning authority to prepare the Amendment.

The land affected by the Amendment is

- all land affected by the Environmental Significance Overlay;
- 50 Stoll Road, Jindivick, being Lot 3 PS534320D Parish of Jindivick;
- 100 Petschank Road, Jindivick, being Part Lot 1 TP246548 and Lot 1 TP330098 Parish of Jindivick;
- 216 Gleeson Road, Jindivick, being Part Lots 1 and 2 TP441657 Parish of Jindivick;
- 2301 Main Neerim Road, Neerim South, being Part Lot 1 TP608715 Parish of Neerim;
- 2303 Main Neerim Road, Neerim South, being Part Lot 1 TP682844 and Part Lot 2 TP682844 Parish of Neerim;
- 151 Nayook Powelltown Road, Nayook, being Part Lot 5 TP817087 Parish of Nayook; and
- 215 Nayook Powelltown Road, Nayook, being Part CA62 Parish of Nayook.

The Amendment proposes to

- amend the schedules to the Environment Significant Overlays (ESO1, ESO2 and ESO3) to exempt the requirement for a permit to remove, destroy or lop vegetation if it is dead or diseased, a noxious weed or non-native vegetation;
- delete the Restructure Overlay schedule RO4 from part Lot 3 PS534320D, part Lot 1 TP246548, part Lot 1 TP330098, part Lots 1 and 2 TP441657, part Lot 1 TP608715, part Lot 1 TP682844 and part Lot 2 TP682844 and the Restructure Overlay schedule RO1 from part Lot 5 TP817087 and part CA62 Parish of Nayook and revise Clause 45.05 to show revision date to both plans;

- apply the Restructure Overlay schedule RO4 to part of Lot 3 PS534320D Parish of Jindivick; and
- amend the Incorporated Document Schedule to Clause 81.01 to include the revision date of February 2009 to both the Nayook and Reservoir Restructure Allotment Plans.

You may inspect the Amendment, any documents that support the Amendment and the explanatory report about the Amendment, free of charge, at the following locations: during office hours, at the offices of the Baw Baw Shire Council, 61 Smith Street, Warragul, Young Street, Drouin, and the Baw Baw Technology Centre, Princes Highway, Trafalgar; and at the Department of Planning and Community Development website www.dpcd.vic.gov.au/planning/publicinspection

Any person who may be affected by the Amendment may make a submission to the planning authority.

The closing date for submissions is Monday 11 May 2009. A submission must be sent to the Baw Baw Shire Council, PO Box 304, Warragul 3820.

DAVID A. POWELL Chief Executive Officer

Planning and Environment Act 1987

EAST GIPPSLAND PLANNING SCHEME

Notice of Preparation of Amendment

Amendment C70

Authorisation A01206

The East Gippsland Shire Council has prepared Amendment C70 to the East Gippsland Planning Scheme.

In accordance with section 9(2) of the **Planning and Environment Act 1987**, the Minister for Planning authorised the East Gippsland Shire Council as planning authority to prepare the Amendment.

The land affected by the Amendment is at 27 Swan Reach Road, Swan Reach, as described in Volume 8943 and Folio 407.

The Amendment proposes to:

 rezone the land from Farming Zone (Schedule 1) to Township Zone; and delete the Design and Development Overlay (Schedule 7 – Highway Corridors, Princes Highway and Great Alpine Road).

You may inspect the Amendment, any documents that support the Amendment and the explanatory report about the Amendment, free of charge, at the offices of the East Gippsland Shire Council, 273 Main Street, Bairnsdale, and at the Department of Planning and Community Development website www.dpcd.vic.gov.au/planning/publicinspection from 9 April 2009.

Any person who may be affected by the Amendment may make a submission to the planning authority.

The closing date for submissions is 11 May 2009. A submission must be sent to the East Gippsland Shire Council, PO Box 1618, Bairnsdale, Victoria 3875.

STEVE KOZLOWSKI Chief Executive Officer

Planning and Environment Act 1987

MORNINGTON PENINSULA PLANNING SCHEME

Notice of Preparation of Amendment Amendment C105 Authorisation A01237

The Mornington Peninsula Shire Council has prepared Amendment C105 to the Mornington Peninsula Planning Scheme.

In accordance with section 8A(3) of the **Planning and Environment Act 1987**, the Minister for Planning authorised the Mornington Peninsula Shire Council as planning authority to prepare the Amendment.

The land affected by the Amendment is along the Tanti Creek, in Mornington, and within the Flinders township. The Amendment affects some but not all lots in the following streets in Mornington and Flinders:

Mornington:

Esplanade, Marchington Avenue, Shelbourne Court, Tanti Avenue, Morell Street, Bath Street, Barkly Street, Caldwell Street, Herbert Street, Nepean Highway, Richardson Drive, Watt Road, Creek Road, Yuilles Road.

Flinders:

Bass Street, Barker Street, Bluff Avenue, Coastal Drive, Coastal Court, Panton Road, Northcote Street, Crossman Court, Double Creek Road, Bass Street, Bennie Court, Cook Street, Cove Lane, Wood Street, Darley Court, Glen Road, Gordon Street, The Esplanade, Hopetoun Street,

King Street, Rest Drive, Spindrift Avenue, Young Street, Glenvale Road, Boneo Road, Vale Street.

The Amendment proposes to introduce the following additional planning controls:

- a new Local Policy (Landslide Susceptibility) at Clause 22.19 dealing with erosion matters;
- a new Floodway Overlay and Schedule;
- for land in vicinity of Tanti Creek:
 - application of an Erosion Management Overlay (Schedules 4 and 5) (EMO);
 - application of the Land Subject to Inundation Overlay (LSIO);
 - application of a new Floodway Overlay (FO); and
 - the extension and widening of the existing Environmental Significance Overlay Schedule 17 (ESO17 – Streamlines).
- for select land in Flinders township:
 - Erosion Management Overlay (Schedules 4 and 5).

Associated technical amendments are made to the planning scheme including changes to the Municipal Strategic Statement to recognise the above measures and Clause 61.03 to refer to new planning scheme maps.

You may inspect the Amendment, any documents that support the Amendment and the explanatory report about the Amendment, free of charge, at the following locations: during office hours, at the office of the planning authority, at the offices of the Mornington Peninsula Shire Council: 2 Queen Street, Mornington; 21 Marine Parade, Hastings or 90 Besgrove Street, Rosebud; at the Mornington Peninsula Shire Council website, www.mornpen.vic.gov.au; and at the Department of Planning and Community Development website www.dpcd.vic.gov.au/planning/publicinspection

Any person who may be affected by the Amendment may make a submission to the planning authority.

The closing date for submissions is 11 May 2009. A submission must be sent to Manager Strategic Planning, Mornington Peninsula Shire, Private Bag 1000, Rosebud 3939.

ALLAN COWLEY Manager – Strategic Planning Mornington Peninsula Shire Council

Planning and Environment Act 1987

STONNINGTON PLANNING SCHEME

Notice of Preparation of Amendment Amendment C105 Authorisation AO1268

The Stonnington Council has prepared Amendment C105 to the Stonnington Planning Scheme.

In accordance with section 8A(3) of the **Planning and Environment Act 1987**, the Minister for Planning authorised the Stonnington Council as planning authority to prepare the Amendment.

The land affected by the Amendment is the former Morton Ray Masonic Temple at Nos. 945–947 Dandenong Road, Malvern East.

The Amendment proposes to apply permanent heritage protection to this site.

You may inspect the Amendment, any documents that support the Amendment and the explanatory report about the Amendment, free of charge, at the following locations: during office hours, at the office of the planning authority, Stonnington City Council, corner Chapel and Greville Streets, Prahran; and at the Department of Planning and Community Development website www.dpcd.vic.gov.au/planning/publicinspection

Any person who may be affected by the Amendment may make a submission. Submissions must be made in writing giving the submitter's name and contact address; and clearly state the grounds on which the Amendment is supported or opposed and indicate what changes (if any) the submitter wishes to make.

Name and contact details of submitters are required for Council to consider submissions and to notify such persons of the opportunities to attend Council meetings and any public hearings held to consider submissions. In accordance with the **Planning and Environment Act 1987**, Council must make available for inspection a copy of any submission made. For further information on Council's Privacy Policy please call 8290 1333 or visit Council's website – www.stonnington.vic.gov.au

The closing date for submissions is 15 May 2009. A submission must be sent to the Strategic Planning Unit, City of Stonnington, PO Box 21, Prahran 3181.

STUART DRAFFIN Acting Manager Strategic Planning

Planning and Environment Act 1987

WHITTLESEA PLANNING SCHEME

Notice of Preparation of Amendment
Amendment C77

Authorisation A0797

The Roads Corporation (VicRoads) has prepared Amendment C77 to the Whittlesea Planning Scheme.

In accordance with section 9(2) of the **Planning and Environment Act 1987**, the Minister for Planning authorised the Roads Corporation as planning authority to prepare the Amendment.

The land affected by the Amendment is in the City of Whittlesea along the proposed new alignment for the extension of Findon Road between Plenty Road and Gorge Road in South Morang.

The Amendment proposes to:

- apply a Public Acquisition Overlay Schedule 2 (PAO2) to the land to be reserved for the purposes of acquiring land to enable the future construction of the Findon Road extension between Plenty Road and Gorge Road:
- delete the Development Plan Overlay Schedule 6 (DPO6) from the land where the PAO2 is to be applied;
- delete the Vegetation Protection Overlay Schedule 1 (VPO1) from the land where the PAO2 is to be applied; and
- insert a new schedule to Clause 52.17 Native Vegetation to exempt the subject area from requiring a planning permit to remove, destroy or lop native vegetation for works undertaken by or on behalf of VicRoads.

You may inspect the Amendment, commencing on 9 April 2009, any documents that support the Amendment and the explanatory report about the Amendment, free of charge, at the following locations: during office hours, at VicRoads offices at 499 Ballarat Road, Sunshine, Victoria 3020 or at 60 Denmark Street, Kew, Victoria 3124; or at the Whittlesea City Council Office at 25 Ferres Boulevard (enter from McDonalds Road), South Morang, Victoria 3752; or at the Department of Planning and Community Development website www. dpcd.vic.gov.au/planning/publicinspection

Any person who may be affected by the Amendment may make a submission to the planning authority.

The closing date for submissions is 18 May 2009. All submissions must be sent to VicRoads, Private Bag 4000, Sunshine, Victoria 3020.

Creditors, next-of-kin and others having claims against the estate of any of the undermentioned deceased persons are required to send particulars of their claims to State Trustees Limited, ABN 68 064 593 148, 168 Exhibition Street, Melbourne, Victoria 3000, the personal representative, on or before 9 June 2009, after which date State Trustees Limited may convey or distribute the assets, having regard only to the claims of which State Trustees Limited then has notice.

- BOEHM, Anselm Andrew Richard, late of Mount View Aged Care Facility, 1 Austin Avenue, Terang, Victoria 3264, pensioner, who died on 6 December 2008.
- BULLOCK, Elfreda, late of P. S. Hobson Nursing Home, 311 Gillies Street, Wendouree, Victoria 3355, pensioner, who died on 18 December 2008.
- DOCRAT, Yunus, late of 6 Katandra Place, Doncaster East, Victoria 3109, manager, who died on 5 December 2008.
- DRYBURGH, Dorothy Mary, late of 2 Colthur Street, Reservoir, Victoria 3073, retired factory worker, who died on 5 August 2008.
- HOWELL, Jean, late of Hurlingham Private Nursing Home, 68 Union Street, Brighton East, Victoria 3187, home duties, who died on 31 January 2009.
- LANE, Emily Maud, late of Unit 2, 40 Tara Drive, Frankston, Victoria 3199, home duties, who died on 8 January 2009.
- MANISON, Jean, late of 8 Marjory Street, Yarraville, Victoria 3013, retired hospitality worker, who died on 10 January 2009.
- McKINNON, Rebecca Maya, 6 Carramar Drive, Sutton Grange, Victoria 3448, teacher, who died on 28 December 2008.
- MELBOURNE, Ronald, late of Glenroy Nursing Home, 83–87 Chapman Avenue, Glenroy, Victoria 3046, who died on 5 December 2008.

- MILLER, Jean Elise, late of Unit 3, 14 Lorne Parade, Mont Albert, Victoria 3127, retired, who died on 31 July 2008.
- RUMBOLD, Cecily Joyce, late of Langford Grange, 105 Berwick–Cranbourne Road, Cranbourne, Victoria 3977, pensioner, who died on 26 April 2008.
- WILLEMSTEIN, Vivienne Edith, late of Parkdale House Private Nursing Home, 43–45 Herbert Street, Parkdale, Victoria 3195, who died on 28 November 2008.

Dated 31 March 2009

ROD SKILBECK Manager Executor and Trustee Services

Creditors, next-of-kin and others having claims against the estate of any of the undermentioned deceased persons are required to send particulars of their claims to State Trustees Limited, ABN 68 064 593 148, 168 Exhibition Street, Melbourne, Victoria 3000, the personal representative, on or before 12 June 2009, after which date State Trustees Limited may convey or distribute the assets, having regard only to the claims of which State Trustees Limited then has notice.

- BADCOCK, Lloyd Vernon, late of Merv Irvine Nursing Home, 1231 Plenty Road, Bundoora, Victoria 3083, gentleman, who died on 13 December 2008.
- HOWE, Joan, formerly of 29 Bourke Street, Reservoir, but late of Ian Brand Nursing Home, 1231 Plenty Road, Bundoora, Victoria 3083, retired, who died on 28 September 2008.
- KERR, Melba May, late of 3 Loma Court, Tarneit, Victoria 3029, pensioner, who died on 13 December 2008.
- TATE, Francis, late of Homebush Hall Special Accommodation, McIvor Highway, Junortoun, Victoria 3551 who died on 6 January 2009.
- WHYTE, Alexander Parker, late of 58 Anderson Street, Newport, Victoria 3015, retired, who died on 10 October 2008.

Dated 3 April 2009

ROD SKILBECK Manager Executor and Trustee Services

Country Fire Authority Act 1958

VARIATION OF FIRE DANGER PERIOD

In pursuance of the powers conferred by section 4 of the **Country Fire Authority Act 1958**, I, Michael Wootten, Acting Chief Executive Officer of the Country Fire Authority, after consultation with the Secretary to the Department of Sustainability and Environment, hereby vary the declaration of the Fire Danger Periods previously published in the Government Gazette by declaring that such Fire Danger Periods shall end in respect of the undermentioned Municipal Districts of Municipalities or parts of Municipalities specified.

To terminate from 0100 hours on 14 April 2009:

Hindmarsh Shire (Remainder)

Yarriambiack Shire (Part, that part north of the line described by the following roads:—Dimboola/Minyip Road, Stawell/Warracknabeal Road, Loats Road, Donald/Murtoa Road)

West Wimmera Shire (Part, that part north of the line described by the following roads:— Elliots Road, Northern Break, McDonald Highway)

MICHAEL WOOTTEN Acting Chief Executive Officer

Education and Training Reform Act 2006

NOTICE OF MAKING OF ORDER UNDER SECTION 2.3.2

An Order of the Minister for Education was made on 30 March 2009 under section 2.3.2(6) of the **Education and Training Reform Act 2006** making amendment to the constituting Order of Mooroopna North Primary School Council, being Schedule 1 of the Order 3 August 1976 constituting Mooroopna North Primary School Council.

HON BRONWYN PIKE, MP Minister for Education

Education and Training Reform Act 2006

NOTICE OF MAKING OF ORDER UNDER SECTION 2.3.2

An Order of the Minister for Education was made on 30 March 2009 under section 2.3.2(6) of the **Education and Training Reform Act** 2006 making amendment to the constituting

Order of Lockwood Primary School Council, being Schedule 1 of the Order 3 August 1976 constituting Lockwood Primary School Council.

HON BRONWYN PIKE, MP Minister for Education



Heritage Act 1995

NOTICE OF REGISTRATION

As Executive Director for the purpose of the **Heritage Act 1995**, I give notice under section 46 that the Victorian Heritage Register is amended by including the Heritage Register Number 2200 in the category described as Heritage Place.

Westerfield 72–114 Robinsons Road Frankston South Frankston City

EXTENT

- All of the land marked L1 on Diagram 2200 held by the Executive Director being all of the land described in Certificates of Title Volume 8184 Folio 576, Volume 8196 Folio 139 and Volume 8252 Folio 551 and part of the land described in Volume 9603 Folio 584.
- 2. All the buildings marked B1–4 and features marked F1–2 on Diagram 2200 held by the Executive Director.

General: The landscape, the main driveway, the plantings and the eastern bushland

- B1 House
- B2 Caretaker's cottage
- B3 Drying shed
- B4 Pump shed
- F1 Elevated water tank
- F2 Dam

Dated 9 April 2009

RAY TONKIN Executive Director



Heritage Act 1995

NOTICE OF REGISTRATION

As Executive Director for the purpose of the **Heritage Act 1995**, I give notice under section 46 that the Victorian Heritage Register is amended by including the Heritage Register Number 2203 in the category described as Heritage Place.

Japanese Tea House 675 Esplanade Mornington Mornington Peninsula Shire

EXTENT

- 1. All of the building known as the Japanese Tea House marked B1 on Diagram 2203 held by the Executive Director.
- 2. All of the land marked L1 on Diagram 2203 held by the Executive Director being part of the land described in Certificate of Title Volume 8320 Folio 236.

Dated 9 April 2009

RAY TONKIN Executive Director



Heritage Act 1995

NOTICE OF REGISTRATION

As Executive Director for the purpose of the **Heritage Act 1995**, I give notice under section 46 that the Victorian Heritage Register is amended by including the Heritage Register Number 2202 in the category described as Heritage Place.

Daylesford Botanic Gardens Central Springs Road and Fraser Street and Hill Street and Daly Street Daylesford Hepburn Shire

EXTENT

 All the buildings marked as follows on Diagram 2202 held by the Executive Director:

- B1 Curator's House
- **B2** Alf Headland Conservatory
- B3 Pioneers' Memorial Tower
- 2. All the features marked as follows on Diagram 2202 held by the Executive Director:
 - F1 Fernery and Cascade
 - F2 Circular Day Basin
 - F3 Oval Reservoir
 - F4 Lower Service Basin
 - F5 Cannon
 - F6 World War 1 German Mortar
- All the pathways and roads marked P1 on Diagram 2202 held by the Executive Director.
- 4. All the land known as Daylesford Botanic Gardens marked L1 on Diagram 2202 held by the Executive Director being Crown Allotments 12A, 31A, 40, 41, 42, 45A, 45B, 55A, 64, 65 and 66, Section 37, Township of Daylesford, Parish of Wombat.
- The object known as the William Sangster 'Plan for Public Gardens Daylesford' 1884 held in the Hepburn Shire Council offices.

Dated 9 April 2009

RAY TONKIN Executive Director



Heritage Act 1995

NOTICE OF REGISTRATION

As Executive Director for the purpose of the **Heritage Act 1995**, I give notice under section 46 that the Victorian Heritage Register is amended by including the Heritage Register Number 0045 in the category described as Heritage Place.

Christ Church School Building 54 Central Springs Road Daylesford Hepburn Shire

EXTENT

1. All of the structure shown as B1 on diagram 45 held by the Executive Director.

2. All of the land shown L1 on diagram 45 held by the Executive Director being part of the land described in Certificate of Title Volume 08794 Folio 442.

Dated 9 April 2009

RAY TONKIN Executive Director

Project Development and Construction Management Act 1994

DECLARATION OF OFFICE TO WHICH PART 4 APPLIES

I, John Mansfield Brumby, Premier of Victoria, declare that the Victorian Bushfire Reconstruction and Recovery Authority is an office to which Part 4 of the **Project Development and Construction Management Act 1994** applies. This declaration is made pursuant to section 3 of the **Project Development and Construction Management Act 1994**.

Under section 11 of the **Public Administration Act 2004**, on 11 February 2009 the Governor in Council established the Victorian Bushfire Reconstruction and Recovery Authority as an Administrative Office in relation to the Department of Premier and Cabinet.

This declaration is made after consulting with the Administrative Office Head, Victorian Bushfire Reconstruction and Recovery Authority.

This declaration takes effect on the date on which it is made.

Date: 27 March 2009

HON JOHN BRUMBY MP Premier of Victoria

Road Safety Act 1986

APPROVAL UNDER SECTION 92(3)(ic)

Bushfires burned in various parts of Victoria in late January and in February 2009, resulting in a large number of displaced, missing persons and in many deaths. It is important for family and friends of those persons and for the Victorian community that the displaced, the missing and the deceased are located and identified and where able to are reunited with their families either through personal contact or by identification of remains.

To assist in this, I, Tim Pallas, Minister for Roads and Ports, under section 92(3)(ic) of the **Road Safety Act 1986**, approve information held by the Roads Corporation being disclosed to and used by Victoria Police for the purpose of enabling Victoria Police to locate and contact individuals as part of its response to the bushfires that burned in various parts of Victoria in late January and in February 2009 –

- (i) for the purpose of locating missing persons (including deceased persons) for noncommercial humanitarian purposes; or
- (ii) for the purpose of facilitating the reunion of families and friends for non-commercial humanitarian purposes.

This approval takes effect from the date of publication and expires on 31 December 2009. Dated 30 March 2009

TIM PALLAS MP Minister for Roads and Ports



Water Act 1989

MELBOURNE WATER CORPORATION

Making of By-Law No. 2:

Waterways, Land and Works Protection and Management

In accordance with section 287ZI of the **Water Act 1989**, Melbourne Water Corporation gives notice of the making of 'By-law No. 2: Waterways, Land and Works Protection and Management' on 21 March 2009. The by-law has effect from 9 April 2009.

The purpose and general purport of the by-law is to meet the following objectives:

- a. management, protection and use of land, waterways and works under the management and control of Melbourne Water;
- b. preventing or minimising the silting up, injury to or pollution of designated waterways or designated land or works including prohibiting the deposit of material in or near them;
- prohibiting or regulating the removal of any material from land forming part of a designated waterway or designated land or works;

- d. regulating activities carried out on land forming part of designated waterways or designated land or works:
- e. the general management and control of any designated waterways or designated land or works.

This by-law will replace the former by-law known as 'By-law No. 2: Waterways and Drainage Protection' SR No.113/1998, which was revoked on 21 August 2008.

A copy of the by-law may be inspected, free of charge, at Melbourne Water Corporation's offices at 100 Wellington Parade, East Melbourne, Victoria, during ordinary business hours (9.00 am – 5.00 pm on weekdays). The by-law may also be inspected via Melbourne Water Corporation's website at www.melbournewater.com.au

JANE DENTON Corporate Secretary and Legal Counsel Melbourne Water Corporation

Private Agents Act 1966

NOTICE OF RECEIPT OF APPLICATIONS FOR LICENCES UNDER THE PROVISIONS OF THE **PRIVATE AGENTS ACT 1966 – 7494**

I, the undersigned, being the Registrar of the Magistrates' Court at Melbourne hereby give notice that applications, as under, have been lodged for hearing by the said Court on the date specified.

Any person desiring to object to any of such applications must:—

- (a) lodge with me a notice in the prescribed form of his/her objection and of the grounds thereof:
- (b) cause a copy of such notice to be served personally or by post upon the applicant at least three days before the hearing of the application; and
- (c) send or deliver
 - (i) where the objection is not made by the officer in charge of the police district in which the Court is situated a copy of the notice to such officer; and
 - (ii) where the objection is not made by the Registrar or Deputy Registrar a copy to the Registrar.

Full Name of Applicant or in the case of a Firm or Corporation, of the Nominee	Name of Firm or Corporation	Address for Registration	Type of Licence
Naveen De Silva	Probe Group P/L	214 Balaclava Road, Caulfield North 3161	Commercial Sub-Agents Licence

Dated at Melbourne 1 March 2009

DEBRA GALLUCCI Registrar Magistrates' Court of Victoria

Private Agents Act 1966

NOTICE OF RECEIPT OF APPLICATIONS FOR LICENCES UNDER THE PROVISIONS OF THE **PRIVATE AGENTS ACT 1966 – 7494**

I, the undersigned, being the Registrar of the Magistrates' Court at Melbourne hereby give notice that applications, as under, have been lodged for hearing by the said Court on the date specified.

Any person desiring to object to any of such applications must:—

- (a) lodge with me a notice in the prescribed form of his/her objection and of the grounds thereof;
- (b) cause a copy of such notice to be served personally or by post upon the applicant at least three days before the hearing of the application; and
- (c) send or deliver
 - (i) where the objection is not made by the officer in charge of the police district in which the Court is situated a copy of the notice to such officer; and
 - (ii) where the objection is not made by the Registrar or Deputy Registrar a copy to the Registrar.

Full Name of Applicant or in the case of a Firm or Corporation, of the Nominee	Name of Firm or Corporation	Address for Registration	Type of Licence
Amanda J. Robert	Recoveries Corporation Pty Ltd	Level 7, 505 Little Collins Street, Melbourne, Vic. 3000	Commercial Sub-Agents Licence
Amanda J. Fiteni	Recoveries Corporation Pty Ltd	Level 7, 505 Little Collins Street, Melbourne, Vic. 3000	Commercial Sub-Agents Licence
Aashish Kumar	Recoveries Corporation Pty Ltd	Level 7, 505 Little Collins Street, Melbourne, Vic. 3000	Commercial Sub-Agents Licence
Shalini S. Dsouza	Recoveries Corporation Pty Ltd	Level 7, 505 Little Collins Street, Melbourne, Vic. 3000	Commercial Sub-Agents Licence
Rachel B. Constant	Australian Receivables Ltd	363 King Street, Melbourne, Vic. 3000	Commercial Sub-Agents Licence
Tamara L. Dumbleton	Australian Receivables Ltd	363 King Street, Melbourne, Vic. 3000	Commercial Sub-Agents Licence

Dated at Melbourne 1 March 2009

DEBRA GALLUCCI Registrar Magistrates' Court of Victoria

Water Act 1989

BULK ENTITLEMENT (RIVER MURRAY – SNOWY ENVIRONMENTAL RESERVE) FURTHER AMENDMENT ORDER 2009

I, Tim Holding, Minister for Water, under section 44 of the **Water Act 1989** make the following Order –

1. Title

This Order is called the Bulk Entitlement (River Murray – Snowy Environmental Reserve) Further Amendment Order 2009.

2. Preliminary

The Bulk Entitlement (River Murray – Snowy Environmental Reserve) Order 2004 (the Bulk Entitlement Order) was made by the Minister on 23 December 2004 and notified in the Victoria Government Gazette S 284 dated 30 December 2004 at page 16. This environmental entitlement held by the Minister for Environment is being used so that water can be retained in other parts of the River Murray system to provide increased environmental flows in the Snowy River.

The Bulk Entitlement Order was amended by the Bulk Entitlement (River Murray – Snowy Environmental Reserve) Amendment Order 2006 made by the Minister for Water and published in the Victoria Government Gazette G6 dated 8 February 2007 at page 205 to change the Loddon River streamflow threshold at Appin South specified in sub-clause 13.1(b) of the Bulk Entitlement Order to reflect the changed flow regime due to increased environmental flow requirements specified in the Bulk Entitlement (Loddon River – Environmental Reserve) Order 2005.

3. Purpose

The purpose of this Order is to further amend the Bulk Entitlement Order to increase by 706 ML the Snowy Environmental Reserve entitlements specified in Schedules 1 and 4 to the BE Order

4. Authorising provisions

This Order is made in accordance with section 44 of the Water Act 1989.

5. Commencement

This Order comes into operation on the day it is published in the Victoria Government Gazette.

6. Amendment to Schedule 1

For Schedule 1 to the Bulk Entitlement Order substitute

'SCHEDULE 1: TABLES ALLOCATING SHARES OF RIVER MURRAY WATER AVAILABLE (clauses 6, 12 of the BE Order)

Table 1: High-Reliability Entitlements (GL)

llear are		High Reliability				Off-take co	ommitmen	ts for high a	eliability sec	asonal deter	minations of		
User gro	Ф	Entitlements		10%	20%	30%	40%	50%	60%	70%	8D%	90%	100%
		246.072	At farm.	24 607	49.214	73.522	38,429	123.036	147.643	172 250	196.358	ZZ1,465	246 072
	Murray Valley		Losses	61,569	83,139	84,708	\$5,278	87.847	89.417	91.986	92,556	94.125	565
				106,177	132.353	158.530	184.707	210,883	237.060	263.237	289,413	315,590	341.767
	Torrumbarry	357.427	At farm:	35 743	71 485	107,228	142 971	178 713	214 456	250 198	285 941	321,684	357 427
	: Carunitary		Lesses	126 766	128 179	129 593	131,006	132,420	133 834	135 247	136 661	138 075	139 488
Goulburn-Hurray Water	Pental Is	5.428		0540	1 086	1 628	2.171	2,714	3 257	3 800	4 342	4 885	5.428
CODE STATES				163.051	200,750	238,449	276.148	313.848	351,547	389.246	435,945	454,644	502,343
		11.137	Ad faire	1.114	2.727	3341	4 455	5 569	E 682	7.796	8 910	10 023	11,137
	Hyah		Losses.	0,500	0.5 00	0.500	0 500	0,500	0,500	0,600	0.500	0 500	0,500
				1,614	2.721	3.841	4.955	6,069	7.182	8.296	9.410	10,523	11.637
	Diverters. Dartmouth Nyah	77,452		7.745	15,490	23,236	30.981	54.216	54.216	54.216	61.962	69.707	77.452
		98.752	At larm.	9 876	19 752	29 529	39 505	49 381	59.257	99,133	79 010	88.886	96 762
	Irrigation districts		Losses	7700	7,790	7 700	7 700	7,700	7,700	7 700	7.700	7 700	7.700
				17.576	27,452	37,329	47,295	57.081	66,957	76,833	86,710	96,586	106,462
LMURW - Irrigation	Millewa.	0.820	At farm:	0 082	0.164	0 246	0.328	0,490	0.492	0.574	0.858	0.738	0.820
CHOKI) - IIIIgouoii	Carwarp, & Yelta		Losses	5,380	5.380	5 3B0	5.380	5 380	5 369	5.380	5 380	5 380	5.380
	,			5,462	5,544	5.626	5,708	5.790	5,872	5,954	6.036	6.118	6.200
	Diverters, Hyah- S.A.	303.142		30,314	50,628	90.943	121.257	151,571	181,885	212.199	242.514	272.828	303,142
		66.243	At farm	6.624	13 249	19 373	26 497	33,122	39 746	46 371	52,994	59 61 9	66 243
FNIT			105365	12 000	12 000	12 000	12 000	12 000	12 (00)	12 000	12 000	12.000	12.00X
				18.624	25.249	31.873	38,497	45.122	51.746	58.370	64.994	71,619	78.243
Grampians Wimmera Ma	lee Water	3,492		0.349	9.698	1,048	1.397	1,746	2.095	2.444	2.794	3,143	3.492
LAURW - Urban		29.342	River	2,934	5.868	8.803	11.737	14,671	17.605	20.539	23,474	26.408	29.342
EMORES VEILER		1.960	Chamnel	0.1 % 5	0.392	9.588	0.784	0.980	1,176	1,372	1,568	1,764	1,960
Coliban Water		5.055	River	0.506	1.011	1.517	2.022	2.528	3,033	3,539	1.044	4.550	5.055
Conton PANCI		1.230	Channe	0.123	0.246	Q.369	0.492	0.615	0.738	0.861	0,984	1.107	1.230
Goulburn Valley Water		3.607	Raer	0.361	0.721	1.082	1.443	1.804	2.164	2.525	2,886	3.246	3,607
		0.128	Channei	0.043	0.026	0.038	0.051	0.064	0.077	0.090	0.102	0.115	0.120
North East Y/ater		12.794	Rher	1,279	2.559	3.838	5.117	6,397	7.676	8.955	10,235	11.514	12.794
Environment Minister - Fl		27.680	Rier	2,760	5.520	8,280	11.040	13.800	16.560	19.320	22.080	24.840	27.600
Environment Minister - S	nowy EWR	7.694	Rier	0.769	1,539	2,308	3,078	3,847	4.616	5.386	6.155	6.925	7.694
Total		1,259.384		359,854	488.775	617.696	746,618	891.030	1,012,207	1,133.383	1,262.304	1,391,225	1,520,147

Table 2: Low-Reliability Entitlements (GL)

User gro	in.	Low Reliability				Off-take	commitmen	ts for low r	eliability sea	sonal deter	minations of		
doct gree		Entitlements		10%	28%	3/%	40%	50%	60%	70%	80%	90%	100%
		111.599	At larm.	¥1,160	22,320	32.480	44 639	55 799	65 959	78 119	89,279	100.439	111 599
	Munay Valley		Losses:	4 340	8 680	13 019	17.360	21 700	26 040	36,380	34 720	39.060	13 399
				15.500	J1.00	46.499	61.999	77,499	92,999	108,499	123,999	139,499	154,998
	Torrumbarry	157.206	Al farm	15.721	31441	47 162	62 382	78 603	94 324	110.044	125.755	141 436	167 20B
Goulbum-Murray Weter			Lasses	15,500	31 (Độ)	46.499	61.999	77.499	92,993	100 499	123,999	139,498	154 998
	Pental Is	2,594		0 259	0.519	0.778	1.000	1 297	1.557	1 816	2 075	2.335	2 594
				31,480	62.960	94.44	125.920	157.399	188,879	220,359	251.839	283,319	314,799
	Murray diverters	13.598		1300	2.720	4.079	5.439	8,759	8 159	9,519	10 878	12,238	13 598
	Mitta diverters	6.310		0.631	1.262	1 893	2 524	3 155	3786	4.177	5.048	5 679	6 310
_				1,991	3,902	5.972	7.963	9.954	11.915	13.936	15,926	17,917	19.908
Environment Minister - Snowy EWR		99,045		9,905	19.809	29.714	39,618	49.523	59,427	69.332	79.236	89.141	99.045
Total		394,352		58.875	117.750	176.624	235.500	294,375	353.250	412.125	471,001	529.875	588,749
Off-take commitments for		ry enoughens	iltom Talila 1)	1520,853	1520.853	1520.853	1520.853	1520,853	1520.853	1520.853	1520.853	1520.853	1520,853
	Total off-tal	e commitments		1579.728	1638.504	1897,477	1756,353	1815.228	1874.103	1932,979	1991.854	2050.728	2109.603

Notes:

- All volumes in Table 1 and Table 2 are based on the volumes specified in Schedule 1 to the Conversion Amending Notice 2007 and amended as per the changes from this amendment (i.e. the volumes do not take into account any permanent water trades that occurred between July 2007 and present).
- 2. Seasonal determinations in both Table 1 and Table 2 may be made in intervals of say 1% by interpolation between the values shown, not just in the 10% intervals shown.
- 3. Murray Valley and Torrumbarry have fixed losses of 80.000 GL and 125.352 GL (including 0.352 GL for Tresco) respectively, plus two variable loss components as follows:
 - for high-reliability rights, variable loss varies from zero at zero seasonal determination, increasing linearly to 18.018 GL for Murray Valley and to 23.923 GL for Torrumbarry at a seasonal determination of 100%;
 - b) Environment Minister; R Murray EWR = (((Murray Valley + Torrumbarry low reliability entitlements)/0.72) + Pental Is + Murray diverters + Mitta diverters) * 0.2/0.8; (note: /0.8 converts to full low rel entitlement *0.2 is 20% for env & 0.72 is the efficiency which only applies to Murray Valley & Torrumbarry.'

7. Amendment to Schedule 4

For Schedule 4 to the Bulk Entitlement Order substitute

'SCHEDULE 4: ENVIRONMENTAL ENTITLEMENT (clause 6.1 of the BE Order)

Table 1: High-Security Entitlements

Item No.	Origin of Entitlement	Annual Volume (GL)	Comment
1	Woorinen District	1.500	Woorinen pipeline savings of 2,100 ML less 600 ML needed to meet local environmental requirements (1,000 ML = 1 GL)
2	Murray system	5.488	Component of savings from Improved Measurement of Small Volume supplies to Irrigation Districts on the Murray system
3	Murray system	0.706	North-East Catchment Management Authority's surrender of high reliability water share purchased from Mitta diverter in April 2007
	TOTAL	7.694	Amended Snowy Environmental Reserve

Dated 27 March 2009

Responsible Minister TIM HOLDING Minister for Water

Water Act 1989

BULK ENTITLEMENT (RIVER MURRAY – GOULBURN–MURRAY WATER) CONVERSION ORDER 1999

Amending Notice 2009

I, Tim Holding, Minister for Water, under section 45 of the **Water Act 1989** give the following Notice –

1. Citation

This Notice may be cited as the Bulk Entitlement (River Murray – Goulburn–Murray Water) Amending Notice 2009.

2. Preliminary

The Bulk Entitlement (River Murray – Goulburn–Murray Water) Conversion Order 1999 (the BE Order) was made by the Governor in Council on 17 June 1999 and notified in the Victoria Government Gazette G24 dated 17 June 1999 at page 1421.

The BE Order was amended by the Bulk Entitlement (River Murray – Goulburn–Murray Water) Conversion Amendment Order 2005 made by the Governor in Council and published in the Victoria Government Gazette G3 dated 20 January 2005 at page 140 to reflect the water savings which were realised from the commissioning of a pipeline to supply the Woorinen Irrigation District from the River Murray.

The BE Order was further amended by the Bulk Entitlement (River Murray – Goulburn–Murray Water) Conversion Further Amendment Order 2007 made by the Governor in Council and published in the Victoria Government Gazette G5 dated 1 February 2007 at page 166 to change the Loddon River streamflow threshold at Appin South specified in sub-clause 13.1(b) of the BE Order to reflect the changed flow regime due to increased environmental flow requirements specified in the Bulk Entitlement (Loddon River – Environmental Reserve) Order 2005.

The BE Order was further amended by a Conversion Amending Notice 2007 made by the delegate of the Minister to reflect the changes to the BE Order as a consequence of the River Murray becoming a declared system. Notice of the making of this notice was published in the Victoria Government Gazette S144 dated 29 June 2007 at page 1.

3. Purpose

The purpose of this Notice is to make amendments to the BE Order that are necessary as a consequence of North East Catchment Management Authority's surrender of its water shares in the Mitta Mitta basin, the consequence of which is a reduction in Goulburn–Murray Water's high reliability entitlement associated with Dartmouth–Nyah diverters by 706 ML and low reliability entitlement associated with Mitta diverters by 339 ML.

4. Authorising provisions

This Notice is given in accordance with section 45 of the Water Act 1989.

5. Commencement

This Notice comes into effect on the day that the Bulk Entitlement (River Murray – Snowy Environmental Reserve) Amendment Order 2009 is published in the Government Gazette.

6. Amendment of Schedule 1

For Schedule 1 to the BE Order substitute

'SCHEDULE 1: TABLES ALLOCATING SHARES OF RIVER MURRAY WATER AVAILABLE (clauses 6, 12 of the BE Order)

Table 1: High-Reliability Entitlements (GL)

User	Gracia.	High Reliability	·			Off-take (commitmen	ts for high-	reliability se	asonal dete	rminations o	f	
0361	Arosh	Entitlements		10%	20%	30%	40%	50%	60%	70%	80%	90%	100%
		246.072	At farm	24.697	49.214	73,822	98,423	123 036	147643	172 250	196.863	221 465	246.072
ļ	Murray Valley	·	Losses	91 569	83,139	94 70E	36 27S	87 847	89 417	90 986	92 556	94,125	95.695
				106.177	132,353	158.530	184.701	210.883	237.060	263.237	289,413	315.590	341.767
	Fortumbarry	357,427	Al fam.	3£ 743	71 485		142 971	178 713	214,458	250,199	285.941	321 864	357,427
	- Grandory		Losses	126 766	128 179	129 593	131.00	132 420	133 834	135 247	136.661	138 975	139 488
Goulburn-Murray Wab	Pental Is	5.428		0.643	1 186	1. 6 28	2.171	27%	3 257	3 804	4,342	4.835	5 428
Control Halding 1150	"			163.051	200,750	238.449	276,148	313.848	351.547	389.246	426,945	464.644	
		11.137	At farm.	1.114	2 227	3,341	4 455	5,569	6,662	7 796	8 9 1 0	16 023	11 137
	Hyah		Losses	0.500	0.500	6 500	0.500	0,500	0 500	9 500	9.500	0.500	0.500
				1.614	2.721	3,841	4.955	6.069	7.162	8.296	9,410	10.523	11.637
	Diverters, Dartmouth Hyah	77,452		7.745	15,490	23.236	30.981	54.216	54.216	54,216	61.962	69.707	77.452
		98,762	Al famir	9,876	19 752	29,629	39 5 65	49 381	59257	63,133	79 010	88 986	98,762
	irrigation districts	· · · · ·]	Losses	7.700	7 700	7 700	7 700	7,700	7.700	7.708	7 70G	7.700	7 700
				17.576	27.452	37.329	47.205	57.081	66,957	76.833	86,710	96.586	106,452
LMURW Irrigation	Millewa.	0.820	At fami:	0 032	0.164	0 246	0.328	9.4t0	0.492	0.574	0 656	0.738	0.820
Emonar - Inigation	Carwarp, & Yelta		LDSSES	5.330	5.380	5.380	5 389	5 380	5 330	5,360	5 360	5 380	 5.380
	Cumarp, a Teno			5,462	5.544	5.626	5.708	5,790	5.872	5.954		6.118	6.200
	Diverters, Nyah- S.A.	303.142		30.314	60.628	90.943	121,257	151,571	181.885	212.199	242.514	272.828	303,142
		66.243	At tarm	6 624	13 249	19.873	26 497	33 122	39 746	46 370	52 994	59 819	66 243
FAIT		.	Lasses	12 000	12 0 00)	12,000	12 000	12.000	12 000	12 000	12 000	12 000	12 000
		· · · · i	i	18.624	25.249	31.873	18,497	45.122	51.746	58.370	64.994	71.519	78.243
Grampians Wimmers I	lallee Water	3,492		0.349	0.698	1.148	1,397	1.746	2.095	2.444	2.794	3.143	3.492
LMURW - Orban		29.342	Rh€r	2.934	5.868	8.803	11.737	14.671	17,605	20.539	23,474	26,408	29.342
ENGILIF - GIDBH		1.960	Спаппе	0.196	0.392	0.588	0.784	0.980	1.176	1.372	1,568	1,764	1,960
Coliban Water	Ī	5.055	River	0.506	1.011	1.517	2.022	2,528	3.033	3,539	4.044	4,550	5.055
CONTROL ANGLE		1,230	Channel	0.123	0.246	0.369	0.492	0.615	0.738	0.861	0.984	1.107	1.230
Goulburn Valley Water		3,607	Piver 1848	0.361	0.721	1.082	1,443	1.804	2.164	2,525	2.886	3.246	3.607
		D.128	Channel	0.013	0.026	0.038	0.051	0.064	0.077	0.090	0.102	0.115	0.128
North East Water		12.794	River	1.279	2.559	3.838	5.117	6.397	7.676	8.955	10,235	11,514	12.794
Environment Minister		27,600	Fig.e.	2.760	5.520	8.280	11,040	13.800	16,560	19,320	22.080	24.840	27.600
nvironment Minister -	Snowy EWR	7.694	Air a	0.769	1.539	2,308	3.078	3,847	4.616	5.386	6.155	6.925	7,694
Total	i	1,259.384		359.854	488.775	617,696	746,618	891.030	1.012.207	1,133.383	1,262,304	1,391,225	1,520,147

Table 2: Low-Reliability Entitlements (GL)

liser gro	to.	Low Reliability			•	Off-take o	ommitmen	ts for low n	eliability sea	sonal deter	minations of		
raset Alfo	4 ————————————————————————————————————	Entitlements		10%	20%	30%	40%	53%	60%	70%	80%	90%	100%
		111.599	Al farm.	11 160	22 320	33 480	44,639	66,799	66 959	79 119	89.279	10ī 43§	111 599
	Murray Valley		Losses	4341	8 680	13 119	17 360	21 700	26.040	30,300	34,720	39 (£0)	43 399
				15,500	31,000	46,499	61,999	77,499	92.999	108.499	123,999	139,499	154.998
	Torrumbarry	157.206	At farm	15.721	31,441	47 152	62 882	78 603	91 324	110,144	125,765	141,486	157,206
Goulbum Murray Water	EVICUENCE IN		Losses.	15,500	31 AXC	48,488	61 999	77 499	92,959	108,495	123,999	139,498	154 998
ovalous reality evalue	Pental Is	2,594		0.259	0 519	6.778	1.033	1297	157	1819	2.075	2 335	2 :94
				31,480	62,960	94.440	125.920	157,399	188.879	220.359	251.839	283,319	314,799
	Murray diverters	13,598		1,350	2 720	1 079	5,439	5 799	8 159	9 51 9	10 878	12 239	13.598
	Mitta diverters	6.310		0.631	1.262	1.893	2 524	3 165	3 766	1.417	5 (48	5. 6 79	6310
				1,991	3,982	5.972	7.963	9.951	11,945	13.936	15.926	17,917	19,908
Environment Minister - Snowy EWR		99.IM5		9.905	19,809	29.714	19.618	49.523	59,427	69.332	79.236	89.141	99.045
Total		390,352		58.875	117.750	176,624	235.500	294.375	353,250	412.125	471,001	529.875	588,749
Off-take commitments for	100% high reliabili	ty entitlements	ifrom Takke 1:	1520.853	1520.853	1520,853	1520.853	1520,853	1520.853	1520.853	1520.853	1520.853	1520.853
	Total off-tal	e commitments		1579.728	1638.604	1697.477	1756,353	1815.228	1874.103	1932.979	1991.854	2059,728	2109.603

Notes:

- All volumes in Table 1 and Table 2 are based on the volumes specified in Schedule 1 to the Conversion Amending Notice 2007 and amended as per the changes from this amendment (i.e. the volumes do not take into account any permanent water trades that occurred between July 2007 and present).
- 2. Seasonal determinations in both Table 1 and Table 2 may be made in intervals of say 1% by interpolation between the values shown, not just in the 10% intervals shown.
- 3. Murray Valley and Torrumbarry have fixed losses of 80.000 GL and 125.352 GL (including 0.352 GL for Tresco) respectively, plus two variable loss components as follows:
 - for high-reliability rights, variable loss varies from zero at zero seasonal determination, increasing linearly to 18.018 GL for Murray Valley and to 23.923 GL for Torrumbarry at a seasonal determination of 100%;
 - b) Environment Minister; R Murray EWR = (((Murray Valley + Torrumbarry low reliability entitlements)/0.72) + Pental Is + Murray diverters + Mitta diverters) * 0.2/0.8; (note: /0.8 converts to full low rel entitlement *0.2 is 20% for env & 0.72 is the efficiency which only applies to Murray Valley & Torrumbarry.'

902

7. Amendment of Clause 1 to Schedule 5

For Clause 1 to Schedule 5 to the BE Order substitute

'1. Supply of water to holders of entitlements issued in respect of the Murray water system for taking from the Murray water system

(a) High reliability entitlements

Description of Entitlement	Nominal Volume	Comment
	(ML)	
MURRA	Y VALLEY	
G-MW retail customers		
Water shares	245,492.5	Includes D&S
Supplies by Agreement	579.4	
Fixed loss M Valley	80,000.0	As per current Murray BE's
Var loss M Valley @ 100%	15,694.6	As per current Murray BE's
Other	0.0	
Total	341,766.5	
Other BEs		
Katamatite	84.0	Supplies to Goulb Vall Water; Goulb Vall Water's R Murray Entitlements
Picola	44.0	Supplies to Goulb Vall Water; Goulb Vall Water's R Murray Entitlements
Total	128.0	
Total Murray Valley (excluding Broken Ck)	341,894.5	
Total Murray Valley (including Broken Ck)	388,320.4	
BROKE	N CREEK	
G-MW retail customers		
Water shares Broken Ck	26,623.3	
Broken Ck Supplies by Agreement	4.3	
Loss allowance Broken Ck	12,999.2	
Total	39,626.8	
Other BEs		
Numurkah (Broken Ck)	5,593.0	Supplies to Goulb Vall Water; Goulb Vall Water's R Murray Entitlements
Nathalia (Broken Ck)	1,206.0	Supplies to Goulb Vall Water; Goulb Vall Water's R Murray Entitlements
Total	6,799.0	
Total	46,425.8	These are Murray entitlements with most of water supplied from the Goulburn system and only top up from the Murray therefore are not included in S1

Description of Entitlement	Nominal Volume	Comment	
	(ML)		
TORRUMBARRY (including Woorinen and Tresco)			
G-MW retail customers			
Water Shares Kerang/Cohuna and Swan Hill	334,268.4	includes D&S	
Water shares Woorinen	12,519.0	includes D&S	
Water shares Tresco	8,119.3	includes D&S	
Supplies by Agreement	2,520.1		
Fixed loss excl Tresco	125,000.0	As per current Murray BE's	
Fixed loss Tresco	352.0	As per current Murray BE's	
Variable loss at 100% alloc	14,136.2	Shares (Ker/Coh+SwH+Woo+Tre+Fxd Loss Tre)*(0.28/0.72)-Fxd Loss excl Tre	
Other	0.0		
Total	496,915.0		
Other BEs			
Cohuna	677.0	Supplies to Coliban Water; Coliban Water's R Murray Entitlements	
Gunbower	131.0		
Leitchville	422.0		
Kerang	2,100.0	Supplies to LMW; LMW's R Murray Entitlements	
Murrabit	60.0		
Flora and Fauna	27,600.0	Max BE of 27.5 GL	
Snowy R Murray Env Water Allocation	7,694.0	Includes 706 ML as per BE (R Murray - Snowy EWR) Amendment Order 2009	
Total	38,684.0		
Total Torrumbarry	535,599.0		
NYAH IRRIGA	TION DIST	RICT	
G-MW retail customers			
Water Shares	10,600.2	Includes D&S	
Fixed loss	500.0		
Other	37.0	Includes 37 ML SBA	
Total Nyah	11,137.2		
PENTAL ISLA	ND DIVERT	TERS	
G-MW retail customers			
Water Shares	5,426.0		
Other	2.0	Commercial and industrial	
Total Pental Island	5,428.0		

Description of Entitlement	Nominal Volume	Comment
	(ML)	
PRIVATE DIVE	RSIONS – M	IITTA
G-MW retail customers		
Water shares	13,272.5	706 ML deduction to reflect purchase of Mitta diverter licence by NECMA and surrender to Murray Snowy EWR; Excludes Pent Is.
Other	0.0	Includes Recreation & Community & Commercial & Industrial
Total Private Diversions	13,272.5	
PRIVATE DIVERSIONS (OTHER)		
G-MW retail customers		
Water shares	62,072.7	Excludes Mitta & Pent Is
Other	2,082.7	Includes Recreation & Community & Commercial & Industrial
Total Private Diversions	64,155.4	

(b) Low reliability entitlements

Description of Entitlement	Nominal	Comment		
	Volume			
MURRA	(ML) Y VALLEY			
G-MW retail customers				
Water shares	111,598.7			
Supplies by Agreement	0.0			
Var loss M Valley @ 100%	43,399.5	=(Water shares+Supp by Agr)*28/72		
Other	0.0			
Total Murray Valley (excluding Broken Creek)	154,998.2			
Total Murray Valley (including Broken Creek)	171,745.7			
BROKE	N CREEK	I		
G-MW retail customers				
Water shares Broken Ck	12,058.2			
Loss allowance Broken Ck	4,689.3	=(B104)*28/72		
Total	16,747.5			
Other BEs				
Murray EWR based on Broken Creek (20% sales deal)	3,014.6			
Total Other BEs	19,762.1			

Description of Entitlement	Nominal Volume (ML)	Comment
TORRUMBARRY (inclu	, ,	nen and Tresco)
G-MW retail customers		
Water Shares Kerang/Cohuna and Swan Hill	151,538.8	
Water shares Woorinen	5,667.6	
Water shares Tresco	0.0	
Supplies by Agreement	0.0	
Variable loss @ 100%	61,135.8	=(Water shares+Supp by Agr)*28/72
Other	0.0	
Total Retail Customers	218,342.2	
Other BEs		
Murray EWR (20% sales deal)	99,045.5	BE(R Murray - Flora & Fauna) Further Amend Order 2007
Total Other BEs	99,045.5	
Total Torrumbarry	317,387.7	
NYAH IRRIGA	TION DIST	RICT
G-MW retail customers		
Water Shares	0.0	
Fixed loss	0.0	
Other	0.0	
Total Nyah	0.0	
PENTAL ISLA	ND DIVERS	IONS
G-MW retail customers		
Water Shares	2,594.4	
Fixed loss	0.0	
Other	0.0	
Total Pental Island	2,594.4	
PRIVATE DIVERSIONS – MITTA		
G-MW retail customers		
Water shares	6,309.8	339 ML deduction to reflect purchase of Mitta diverter licence by NECMA and surrender to Murray Snowy EWR
Other	0.0	Surrender to Murray Showy LWK
Total Private Diversions	6,309.8	

Description of Entitlement	Nominal Volume (ML)	Comment
PRIVATE DIVERSIONS (OTHER)		
G-MW retail customers		
Water shares	13,598.3	Excludes Mitta & Pental Island
Other	0.0	
Total Private Diversions	13,598.3	

Dated 27 March 2009

Responsible Minister TIM HOLDING Minister for Water

Planning and Environment Act 1987

BANYULE PLANNING SCHEME

Notice of Approval of Amendment Amendment C85

The Minister for Planning has approved Amendment C85 to the Banyule Planning Scheme.

The Amendment comes into operation on the date this notice is published in the Government Gazette.

The Amendment deletes Schedule 9 to the Design and Development Overlay – Interim Neighbourhood Centre Height Limit Area which expired on 31 March 2009 from the municipality's Neighbourhood Activity Centres and makes consequential changes to the associated planning scheme maps.

A copy of the Amendment can be inspected, free of charge, at the Department of Planning and Community Development website at www. dpcd.vic.gov.au/planning/publicinspection and free of charge, during office hours, at the offices of the Banyule City Council Service Centres, 9–13 Flintoff Street, Greensborough, 275 Upper Heidelberg Road, Ivanhoe, and 44 Turnham Avenue, Rosanna.

PETER ALLEN
Executive Director
Statutory Planning Systems Reform
Department of Planning and
Community Development

Planning and Environment Act 1987

BAYSIDE PLANNING SCHEME Notice of Approval of Amendment Amendment C83

The Minister for Planning has approved Amendment C83 to the Bayside Planning Scheme.

The Amendment comes into operation on the date this notice is published in the Government Gazette.

The Amendment applies to two sites located within Bayside City Council known as 25–29 and 31 Abbott Street, Sandringham.

The Amendment rezones the subject land from Residential 1 Zone to Public Use Zone 7 – Other Public Use.

A copy of the Amendment can be inspected, free of charge, at the Department of Planning and Community Development website at www. dpcd.vic.gov.au/planning/publicinspection and free of charge, during office hours, at the offices of the Bayside City Council, 76 Royal Avenue, Sandringham.

PETER ALLEN
Executive Director
Statutory Planning Systems Reform
Department of Planning and
Community Development

Planning and Environment Act 1987

GREATER DANDENONG PLANNING SCHEME

Notice of Approval of Amendment Amendment C83

The Minister for Planning has approved Amendment C83 to the Greater Dandenong Planning Scheme.

The Amendment comes into operation on the date this notice is published in the Government Gazette.

The Amendment rezones land known as 6–10 Leonard Avenue, the rear of 2–4 and 6–10 Leonard Avenue and 1 Noble Street, Noble Park, from a Residential 2 Zone to a Business 1 Zone. A number of minor ordinance corrections are also made to Clauses 21.04 and 21.06, the Schedules to Clause 34.01 and Clause 36.01 and Schedule 5 to Clause 43.04 of the Greater Dandenong Planning Scheme. The corrections are:

- The heritage references in the evaluation of development applications in Strategies at Clause 21.04–5 are changed to include consideration of the Heritage Overlay and 'The City of Greater Dandenong Heritage Study Stage 1 (1998) and the City of Greater Dandenong Heritage Study and Heritage Places (as exhibited in 2003) Part 1 (Revised Environmental History) and Part 2 (Evaluation of the Significance of Heritage Places)'. The study documents are also included as reference documents at Clause 21.04–5 and 21.06.
- Redundant provisions from the Schedules to Clause 34.01 (Business 1 Zone) and Clause 36.01 (Public Use Zone) are removed. These

entries relating to the Dandenong Market and Dandenong Plaza Shopping Centre are removed as they no longer apply in these zones.

- Schedule 5 to Clause 43.04 (Development Plan Overlay) is modified to allow the specified open space contribution, for the purposes of Clause 52.01 of the Scheme, to be provided as follows:
 - 16.7% for open space and drainage purposes in accordance with the approved Development Plan to the satisfaction of the responsible authority;
 - 3.3% as a cash contribution.

A copy of the Amendment can be inspected, free of charge, at the Department of Planning and Community Development website at www. dpcd.vic.gov.au/planning/publicinspection and free of charge, during office hours, at the offices of the Greater Dandenong City Council, Municipal Offices, 39 Clow Street, Dandenong Street, Dandenong.

PETER ALLEN
Executive Director
Statutory Planning Systems Reform
Department of Planning and
Community Development

Planning and Environment Act 1987

KINGSTON PLANNING SCHEME

Notice of Approval of Amendment Amendment C127

The Minister for Planning has approved Amendment C127 to the Kingston Planning Scheme.

The Amendment comes into operation on the date this notice is published in the Government Gazette.

The Amendment deletes Schedule 11 to the Design and Development Overlay – Interim Neighbourhood Centre Height Limit Area which expired on 31 March 2009 from the municipality's Neighbourhood Activity Centres and makes consequential changes to the associated planning scheme maps.

A copy of the Amendment can be inspected, free of charge, at the Department of Planning and Community Development website at www.

dpcd.vic.gov.au/planning/publicinspection and free of charge, during office hours, at the offices of the City of Kingston, Level 1, 1230 Nepean Highway, Cheltenham.

PETER ALLEN Executive Director Statutory Planning Systems Reform Department of Planning and Community Development

Planning and Environment Act 1987

MARIBYRNONG PLANNING SCHEME

Notice of Approval of Amendment Amendment C74

The Minister for Planning has approved Amendment C74 to the Maribyrnong Planning Scheme.

The Amendment comes into operation on the date this notice is published in the Government Gazette.

The Amendment corrects and updates the scheme by amending DPO6, rezoning land from Residential 1 Zone to Public Park and Recreation Zone and amending Clause 22.11.

A copy of the Amendment can be inspected, free of charge, at the Department of Planning and Community Development website at www. dpcd.vic.gov.au/planning/publicinspection and free of charge, during office hours, at the Maribyrnong City Council, Town Hall, corner Hyde and Napier Streets, Footscray.

PETER ALLEN
Executive Director
Statutory Planning Systems Reform
Department of Planning and
Community Development

Planning and Environment Act 1987

MAROONDAH PLANNING SCHEME

Notice of Approval of Amendment Amendment C100

The Minister for Planning has approved Amendment C100 to the Maroondah Planning Scheme

The Amendment comes into operation on the date this notice is published in the Government Gazette.

The Amendment deletes Schedule 6 to the Design and Development Overlay – Interim Neighbourhood Centre Height Limit Area which expired on 31 March 2009 from the municipality's Neighbourhood Activity Centres and makes consequential changes to the associated planning scheme maps.

A copy of the Amendment can be inspected, free of charge, at the Department of Planning and Community Development website at www. dpcd.vic.gov.au/planning/publicinspection and free of charge, during office hours, at the offices of the City of Maroondah, City Offices Service Centre, Braeside Avenue, Ringwood, Civic Square Service Centre, Civic Square, Croydon, and Eastland Service Centre, Level 2, Eastland Shopping Centre, Ringwood.

PETER ALLEN
Executive Director
Statutory Planning Systems Reform
Department of Planning and
Community Development

Planning and Environment Act 1987 MORELAND PLANNING SCHEME

Notice of Approval of Amendment Amendment C82

The Minister for Planning has approved Amendment C82 to the Moreland Planning Scheme.

The Amendment comes into operation on the date this notice is published in the Government Gazette.

The Amendment C82 will make changes to the planning scheme maps No. 11 and 12 Public Acquisition Overlay Map No. 1 (PAO1). The Amendment removes parcels of land and introduces parts of land parcels to the PAO1, to identify land to be acquired by a public authority (Roads Authority).

A copy of the Amendment can be inspected, free of charge, at the Department of Planning and Community Development website at www. dpcd.vic.gov.au/planning/publicinspection and free of charge, during office hours, at the offices of the Moreland City Council, 90 Bell Street, Coburg.

PETER ALLEN
Executive Director
Statutory Planning Systems Reform
Department of Planning and
Community Development

Planning and Environment Act 1987

STONNINGTON PLANNING SCHEME

Notice of Approval of Amendment Amendment C90

The Minister for Planning has approved Amendment C90 to the Stonnington Planning Scheme.

The Amendment comes into operation on the date this notice is published in the Government Gazette.

The Amendment applies heritage controls to the Union Street Precinct, Armadale, by including the Precinct in the Schedule to the Heritage Overlay, on an interim basis, and identifying the land on the Planning Scheme Map as HO377.

A copy of the Amendment can be inspected, free of charge, at the Department of Planning and Community Development website at www. dpcd.vic.gov.au/planning/publicinspection and free of charge, during office hours, at the offices of the Stonnington City Council, corner of Chapel Street and Greville Street, Prahran.

PETER ALLEN
Executive Director
Statutory Planning Systems Reform
Department of Planning and
Community Development

Planning and Environment Act 1987

WANGARATTA PLANNING SCHEME

Notice of Approval of Amendment Amendment C31

The Rural City of Wangaratta Council has approved Amendment C31 to the Wangaratta Planning Scheme.

The Amendment comes into operation on the date this notice is published in the Government Gazette.

The Amendment rezones land at 9–11 Esmond Street, Wangaratta, from Public Park and Recreation Zone to Residential 1 Zone to allow for residential development on the land.

The Amendment was approved by the Rural City of Wangaratta Council on 31 March 2009 in accordance with authorisation given by the Minister under section 11(1) of the **Planning and Environment Act 1987** on 7 May 2008. The authorisation has not been withdrawn.

A copy of the Amendment can be inspected, free of charge, at the Department of Planning and Community Development website at www.dpcd.vic.gov.au/planning/publicinspection and free of charge, during office hours, at the offices of the Rural City of Wangaratta Council, 62–68 Ovens Street, Wangaratta.

PETER ALLEN
Executive Director
Statutory Planning Systems Reform
Department of Planning and
Community Development

Planning and Environment Act 1987

WELLINGTON PLANNING SCHEME

Notice of Approval of Amendment

Amendment C52

The Wellington Shire Council has approved Amendment C52 to the Wellington Planning Scheme.

The Amendment is corrective in nature and rezones land where there has been a mapping error. The Amendment also applies a Development Plan Overlay Schedule 1 to the subject land.

The Amendment applies the following changes:

Location	Land description	Changes
Port Albert	Unnamed road, joining the Yarram–Port Albert and Old Port Foreshore Roads (parallel but west of Fitzroy Road)	Rezone part of the land from Farming Zone (FZ) to Residential 1 Zone (R1Z) and apply a Development Plan Overlay Schedule 1 (DPO1) requirement to the land.

The Amendment was approved by the Wellington Shire Council on 25 March 2009 in accordance with the authorisation given by the Minister under section 11(1) of the **Planning and Environment Act 1987** on 17 October 2008. The authorisation has not been withdrawn.

A copy of the Amendment can be inspected, free of charge, during office hours, at the offices of the Wellington Shire Council, Port of Sale Civic Centre, 70 Foster Street, Sale, or the Yarram Customer Centre, 156 Grant Street, Yarram 3971, and free of charge at the Department of Planning and Community Development website at www.dpcd.vic.gov.au/planning/publicinspection

PETER ALLEN
Executive Director
Statutory Planning Systems Reform
Department of Planning and Community Development

Planning and Environment Act 1987

WHITTLESEA PLANNING SCHEME

Notice of Approval of Amendment

Amendment C97

The Minister for Planning has approved Amendment C97 to the Whittlesea Planning Scheme.

The Amendment comes into operation on the date this notice is published in the Government Gazette.

The Amendment rezones land at 121 Trawalla Avenue, Thomastown, from Special Use Zone 4 – Extractive Industry to Industrial 1 Zone.

The Minister has granted the following permit(s) under Division 5 Part 4 of the Act: Permit No. 710076.

Description of land: 121 Trawalla Avenue, Thomastown.

A copy of the Amendment and permit/s can be inspected, free of charge, at the Department of Planning and Community Development website at: www.dpcd.vic.gov.au/planning/publicinspection and free of charge, during office hours at the office of the Whittlesea City Council, Ferres Boulevard, South Morang.

PETER ALLEN
Executive Director
Statutory Planning Systems Reform
Department of Planning and
Community Development

Planning and Environment Act 1987 WHITTLESEA PLANNING SCHEME

Notice of Approval of Amendment

Amendment C108

The Minister for Planning has approved Amendment C108 to the Whittlesea Planning Scheme.

The Amendment comes into operation on the date this notice is published in the Government Gazette.

The Amendment:

- introduces a new schedule to the Comprehensive Development Zone (Schedule 6 – Lyndarum Neighbourhood Activity Centre);
- rezones the land from the Residential 1 Zone (R1Z) to Comprehensive Development Zone
 Schedule 6 (CDZ6); and
- incorporates the Lyndarum Neighbourhood Activity Centre Comprehensive Development Plan into the Whittlesea Planning Scheme.

A copy of the Amendment can be inspected, free of charge, at the Department of Planning and Community Development website at www. dpcd.vic.gov.au/planning/publicinspection and free of charge, during office hours, at the offices of the Whittlesea City Council, Ferres Boulevard, South Morang.

PETER ALLEN
Executive Director
Statutory Planning Systems Reform
Department of Planning and
Community Development

Planning and Environment Act 1987

BAW BAW PLANNING SCHEME

Notice of Lapsing of Amendment Amendment C40

Pursuant to section 30(1)(a) of the **Planning** and Environment Act 1987, Amendment C40 to the Baw Baw Planning Scheme has lapsed.

The proposed Amendment affected land within a 926 radius of the Emergency Medical Service helipad at Warragul Hospital. The Amendment proposed to introduce the Design and Development Overlay (DDO) and accompanying map into the Baw Baw Planning Scheme, insert two new schedules to the DDO, and to include the Department of Human Services as a statutory referral authority in relation to the DDO schedules.

Amendment C40 lapsed on 1 February 2009.

PETER ALLEN
Executive Director
Statutory Planning Systems Reform
Department of Planning and
Community Development

ORDERS IN COUNCIL

Borrowing and Investments Powers Act 1987

APPROVAL BY THE GOVERNOR IN COUNCIL OF INVESTMENT POWERS FOR AUSTRALIAN CENTRE FOR THE MOVING IMAGE

Order in Council

The Governor in Council pursuant to section 20 of the **Borrowing and Investment Powers Act 1987**, on the recommendation of the Treasurer, hereby approves Australian Centre for the Moving Image investing its money in the manner described in the Schedule attached to this Order, with effect from and including the date it is published in the Government Gazette.

Dated 7 April 2009 Responsible Minister JOHN LENDERS MP Treasurer

RYAN HEATH Clerk of the Executive Council

Schedule to the Order in Council

AUSTRALIAN CENTRE FOR THE MOVING IMAGE INVESTMENT POWERS

Approved Manner of Investment

Overnight and term deposits with the Treasury Corporation of Victoria.

SUBORDINATE LEGISLATION ACT 1994 NOTICE THAT STATUTORY RULES ARE OBTAINABLE

Notice is hereby given under Section 17(3) of the **Subordinate Legislation Act 1994** that the following Statutory Rules were first obtainable from Information Victoria, 505 Little Collins Street, Melbourne on the date specified:

31.	Statutory Rule:	Subordinate
	·	Legislation
		(Electricity Safety
		(Installations)
		Regulations
		1999 - Extension
		of Operation)
		Regulations 2009
	Authorising Act:	Subordinate
		Legislation
		Act 1994
	Date first obtainable:	9 April 2009
	Code A	
32.	Statutory Rule:	Electricity Safety
		(Stray Current
		Corrosion)
		Regulations 2009
	Authorising Act:	Electricity Safety
		Act 1998
	Date first obtainable:	9 April 2009
	Code B	

PRICING FOR SPECIAL GAZETTE, PERIODICAL GAZETTE AND VICTORIAN LEGISLATION

Retail price varies according to the number of pages in each Victoria Government Special Gazette, Victoria Government Periodical Gazette and Victorian legislation. The table below sets out the prices that apply.

	No. of Pages	
	(Including cover	
Price Code	and blank pages)	Price*
A	1–16	\$3.80
В	17–32	\$5.70
C	33–48	\$7.80
D	49–96	\$12.20
E	97–144	\$15.75
F	145–192	\$18.65
G	193–240	\$21.50
Н	241–288	\$22.90
I	289–352	\$25.75
J	353-416	\$30.10
K	417–480	\$34.35
L	481-544	\$40.10
M	545-608	\$45.80
N	609–672	\$50.55
O	673–736	\$57.25
P	737–800	\$63.00

^{*}All Prices Include GST

craftsmanpress



The Victoria Government Gazette is published by The Craftsman Press Pty Ltd with the authority of the Government Printer for the State of Victoria

© State of Victoria 2009

This publication is copyright. No part may be reproduced by any process except in accordance with the provisions of the Copyright Act.

Address all enquiries to the Government Printer for the State of Victoria
Level 2 1 Macarthur Street
Melbourne 3002
Victoria Australia

How To Order			
	Mail Order	Victoria Government Gazette Level 1 520 Bourke Street Melbourne 3000 PO Box 1957 Melbourne 3001	
		DX 106 Melbourne	
②	Telephone	(03) 9642 5808	
FAX	Fax	(03) 9600 0478	
	email	gazette@craftpress.com.au	
	Retail & Mail Sales	Victoria Government Gazette Level 1 520 Bourke Street Melbourne 3000 PO Box 1957 Melbourne 3001	
②	Telephone	(03) 9642 5808	
FAX	Fax	(03) 9600 0478	
	Retail Sales	Information Victoria 505 Little Collins Street Melbourne 3000	
②	Telephone	1300 366 356	
FAX	Fax	(03) 9603 9920	



Recommended Retail Price \$1.95 (includes GST)