

## Victoria Government Gazette

By Authority of Victorian Government Printer

## No. G 44 Thursday 31 October 2013

www.gazette.vic.gov.au

TAB	LE OF F	PROVISIONS	
Private Advertisements		Government and Outer Budget Sec	
Dissolution of Partnership		Agencies Notices	2656
Duvel Pty Ltd	2562	Orders in Council	2687
Estates of Deceased Persons		Acts: Crown Land (Reserve	s);
Bowlen Dunstan & Associates	2562	Education and Trainin	* *
Davis Lawyers	2562	Major Sporting Events	-
G. A. Black & Co.	2562	Victorian Plantations (	Corporation;
Jafer Lawyers	2562	Victorian Grants Com	mission
Lyttletons	2562	Obtainables	2694
Mills Oakley Lawyers	2563		
Moores Legal	2563		
Patrick Cash & Associates	2563		
Pearce Webster Dugdales	2563		
Peter A. Lunn & Co.	2563		
RMS Lawyers	2563		
Russell Pellicano Carlei	2563		
Sandhurst Trustees Limited	2564		
Stidston Warren Lawyers	2564		
Nguyen Tran	2564		
Sales by the Sheriff			
William Robert Boyd	2564		
Simon Roy Pearce	2564		

#### **Advertisers Please Note**

As from 31 October 2013

The last Special Gazette was No. 382 dated 29 October 2013. The last Periodical Gazette was No. 1 dated 13 June 2013.

#### **How To Submit Copy**

- See our webpage www.gazette.vic.gov.au
- or contact our office on 8523 4601 between 8.30 am and 5.30 pm Monday to Friday

#### Copies of recent Special Gazettes can now be viewed at the following display cabinet:

• 1 Treasury Place, Melbourne (behind the Old Treasury Building)

## PUBLICATION OF THE VICTORIA GOVERNMENT GAZETTE (General) MELBOURNE CUP HOLIDAY WEEK 2013

#### Please Note New Deadlines for General Gazette G45/13:

The Victoria Government Gazette (General) for Melbourne Cup week (G45/13) will be published on **Thursday 7 November 2013**.

#### Copy deadlines:

**Private Advertisements** 

9.30 am on Friday 1 November 2013

Government and Outer

Budget Sector Agencies Notices

9.30 am on Monday 4 November 2013

#### Office Hours:

The Victoria Government Gazette Office is open during normal office hours over the holiday period, i.e. 8.30 am to 5.30 pm Monday to Friday, excluding public holidays.

Where urgent gazettal is required after hours, arrangements should be made with the Government Gazette Officer on 0419 327 321.

JENNY NOAKES Government Gazette Officer

#### **PRIVATE ADVERTISEMENTS**

#### DISSOLUTION OF PARTNERSHIP

Notice is hereby given, pursuant to section 36 of the **Partnership Act 1958**, that the partnership previously subsisting between Duvel Pty Ltd ACN 149 672 417 as trustee for the Christopoulos Family Trust and Kevmatt Hospitality Investments Pty Ltd ACN 149 744 614 as trustee for the Kevin Hunt Family Trust No. 2, carrying on the business described as 'Village Melbourne' and 'Ormond Hall' reception hall at 557 St Kilda Road, Melbourne, has been dissolved by mutual consent as from the close of business on 16 October 2013.

NORMA FLORENCE CHAPMAN, late of Bluecross Residential Care, Waterdale Road, Ivanhoe, widow, deceased.

Creditors, next-of-kin and all others having claims in respect of the estate of the abovenamed deceased, who died on 21 November 2012, are required by the executor, Melda Robinson, to send particulars to their claims to the trustee, care of the undermentioned solicitors, by a date not later than 60 days from the date of publication hereof, after which date the executors may convey or distribute the assets, having regard only to the claims of which they then have notice.

BOWLEN DUNSTAN & ASSOCIATES PTY, ACN 068 823 192 solicitors for the applicant, 38 Beetham Parade, Rosanna 3084.

#### Re: MARK ROBERT KING, deceased.

Creditors, next-of-kin and others having claims in respect of the estate of the deceased, who died on 2 December 2012, are required by the administrator, Janine Lynne King, to send particulars to the trustee, care of Davis Lawyers, PO Box 1169, Melbourne, Victoria 3001, by 28 January 2014, after which date the trustee may convey or distribute the assets, having regard only to the claims of which the trustees have notice.

DAVIS LAWYERS, lawyers, Level 15, 200 Queen Street, Melbourne 3000. Re: ELIZABETH FROST, late of 'Auburn House', 98 Camberwell Road, Hawthorn, Victoria, deceased.

Creditors, next-of-kin and others having claims in respect of the estate of the deceased, who died on 11 October 2013, are required by the trustee, Lynette Frost, to send particulars to her, care of the undersigned, by 31 December 2013, after which date the trustee may convey or distribute the assets, having regard only to the claims of which the trustee has notice.

G. A. BLACK & CO., solicitors, 222 Maroondah Highway, Healesville 3777.

Re: JOHN PHILLIP WELLS, late of Unit 12, 61–63 Barries Road, Melton, Victoria, retired gentleman, deceased.

Creditors, next-of-kin and others having claims in respect of the estate of the deceased, who died on 19 March 2013, are required by the trustee, Elvis Jafer of 56 Pascoe Vale Road, Moonee Ponds, Victoria, to send particulars to the trustee by 31 December 2013, after which date the trustee may convey or distribute the assets, having regard only to the claim of which the trustee has notice.

JAFER LAWYERS, 56 Pascoe Vale Road, Moonee Ponds, Victoria 3039.

Re: JOYCE ELFREDA KEATS, late of Greenwood Manor, 617 Lower Dandenong Road, Dingley, Victoria, retired, deceased.

Creditors, next-of-kin and others having claims in respect of the estate of the deceased, who died on 15 August 2013, are required by the executor, Valerie Joyce Glenn, to send particulars to her, care of the undermentioned solicitors, by a date not later than two months from the date of publication hereof, after which date the executor may convey or distribute the assets, having regard only to the claims of which she then has notice.

LYTTLETONS, solicitors, 53 Marcus Road, Dingley 3172.

Re: BETTY ALICE FOLETTA, late of 14/17 Marshall Avenue, Kew, Victoria.

Creditors, next-of-kin and others having claims in respect of the estate of the deceased, who died on 2 September 2013, are required to send particulars of their claims to the executors, care of Level 6, 530 Collins Street, Melbourne, Victoria 3000, by 30 December 2013, after which date the executors may convey or distribute the assets, having regard only to the claims of which they may then have notice.

MILLS OAKLEY LAWYERS, Level 6, 530 Collins Street, Melbourne 3000.

#### Re: EILEEN SHIRLEY MYERS, deceased.

Creditors, next-of-kin and others having claims in respect of the estate of the deceased, who died on 19 July 2013, are required by the trustee, Equity Trustees Limited of Level 2, 575 Bourke Street, Melbourne, Victoria to send particulars to the trustee by 30 December 2013, after which date the trustee may convey or distribute the assets, having regard only to the claims of which the trustee has notice.

MOORES LEGAL, lawyers, 9 Prospect Street, Box Hill 3128.

Re: ALICE MAY McCALLUM, late of 15/40 Anderson Road, Sunshine, Victoria 3011.

Creditors, next-of-kin and others having claims in respect of the estate of the deceased, who died on 23 July 2013, are requested by the executor, Wendy Anne Kennedy, to send particulars of their claim to her, care of the undermentioned solicitors, by 31 December 2013, after which date the executor may convey or distribute the assets, having regard only to the claims of which she may then have notice.

PATRICK CASH & ASSOCIATES, solicitors, 40 Droop Street, Footscray 3011.

## Re: GWENNETH MAY CASHMORE, deceased.

Creditors, next-of-kin and others having claims in respect of the estate of the deceased, who died on 5 September 2012, are required by the trustees, Edward John Burton and Ian Desmond Giblin, to send particulars to them care of the undermentioned solicitors by 8

January 2014, after which date they may convey or distribute the assets, having regard only to the claims of which they then have notice.

PEARCE WEBSTER DUGDALES, solicitors, 4th Floor, 379 Collins Street, Melbourne 3000.

DENISE ALCOTT FOWLER, late of 7/62 King George Parade, Dandenong, teacher, deceased.

Creditors, next-of-kin and others having claims in respect of the Will of the abovenamed deceased, who died on 4 April 2013, are required by the executor, Mandy Kane, care of Dandenong Corporate Centre, 329 Thomas Street, Dandenong, Victoria 3175, to send particulars of their claims to her by 2 January 2014, after which date the executor may convey or distribute the assets, having regard only to the claims of which she then has notice. Probate was granted in Victoria on 21 August 2013.

Dated 21 October 2013
PETER A. LUNN & CO., lawyers,
Dandenong Corporate Centre,
329 Thomas Street, Dandenong, Victoria 3175.

Re: SHIRLEY YVONNE FRY, late of Unit 5, 300 Elgar Road, Box Hill South, Victoria, deceased.

Creditors, next-of-kin and others having claims in respect of the estate of the deceased, who died on 4 November 2012, are required by the trustee, Roger Michael Stansfield, to send particulars to the trustee within two months from the date of publication of this notice, after which date the trustee may convey or distribute the assets, having regard only to the claims of which the trustee has notice.

RMS LAWYERS, 101 Bay Street, Brighton, Victoria 3186.

Re: Estate of MR ALEXANDER IVIE FISHER (in the Will called Alexander Ivie Frederick Fisher), late of Bayview Aged Care, 1295 Frankston–Dandenong Road, Carrum Downs, Victoria, widowed, deceased.

Creditors, next-of-kin and others having claims in respect of the estate of the deceased, who died on 15 July 2013, are required by Jeanette Marion Fisher, the trustee of the estate of the deceased, to send particulars of

their claims to her, care of the undermentioned lawyers, by 20 January 2014, by which date the trustee may convey or distribute the assets, having regard only to the claims of which the trustee has notice.

RUSSELL PELLICANO CARLEI, lawyers, 43 Atherton Road, Oakleigh, Victoria 3166.

## Re: GILBERT JOHN GLADMAN, deceased.

Creditors, next-of-kin and others having claims in respect of the estate of the deceased, who died on 29 March 2013, are required by the trustee, Sandhurst Trustees Limited, ACN 004 030 737 of 18 View Street, Bendigo, Victoria, to send particulars to the trustee by 31 December 2013, after which date the trustee may convey or distribute the assets, having regard only to the claims of which the trustee has notice.

SANDHURST TRUSTEES LIMITED, 18 View Street, Bendigo 3550.

#### Re: CATHARINE JEAN PYE, deceased.

Creditors, next-of-kin and others having claims in respect of the estate of the deceased, who died on 4 August 2013, are required by the trustee, Sandhurst Trustees Limited, ACN 004 030 737, of 18 View Street, Bendigo, Victoria, to send particulars to the trustee by 31 December 2013, after which date the trustee may convey or distribute the assets, having regard only to the claims of which the trustee has notice.

SANDHURST TRUSTEES LIMITED, 18 View Street, Bendigo 3550.

STANLEY GORDON TRUEMAN, late of 24–28 Moorooduc Highway, Frankston South, Victoria, deceased.

Creditors, next-of-kin and others having claims in respect of the estate of the deceased, who died on 8 June 2013, are required by the executors, John Selwyn Trueman of 53 Main Creek Road, Red Hill, Victoria, Patricia Lesley Craighead of 2 Glover Close, Mooroolbark, Victoria and Ann Elizabeth Trueman of 5/18–20 Myola Street, Carrum, Victoria to send particulars to them, care of Stidston Warren Lawyers by 5 January 2014, after which date the executor may convey or distribute the assets, having regard only to the claims of which they then have notice.

STIDSTON WARREN LAWYERS, Suite 1, 10 Blamey Place, Mornington 3931. Re: CHUONG NGUYEN TRAN of 1 Murray Street, St Albans, Victoria 3021.

Creditors, next-of-kin and all others having claims in respect of the deceased, who died on 15 October 2012, are required by the administrators, Phuong Tran and Loan Huynh, of Shop 14a/100 Furlong Road, Cairnlea Town Centre, Victoria 3023, to send particulars of such claims to the said administrators by 23 December 2013, after which date the administrators will distribute the assets, having regard only to the claims of which they have notice.

## ADVERTISEMENT OF AUCTION BY THE SHERIFF

On Thursday 5 December 2013 at 1.30 pm in the afternoon at the Sheriff's Office, 444 Swanston Street, Carlton (unless process be stayed or satisfied).

All the estate and interest (if any) of William Robert Boyd of 27 Stewart Street, Beveridge, sole proprietor of an estate in fee simple in the land described in Certificate of Title Volume 09186 Folio 615, upon which is erected a residential house known as 21 Kirkbride Way, Craigieburn, will be auctioned by the Sheriff.

Registered Mortgage (Dealing Number AK160646U), Registered Caveat (Dealing Number AK203141S), Covenant F999017, Covenant H038841 affects the said estate and interest. The Sheriff is unable to provide access to this property.

Terms: 10% deposit on the fall of the hammer. Balance within 14 days unless as stated in particulars of sale in contract of sale. Payment is by cheque only.

Please contact Sheriff's Asset Administration Services on (03) 8684 8612 or realestatesection@justice.vic.gov.au for an information sheet on Sheriff's auctions, a contract of sale and any other enquiries.

**SHERIFF** 

## ADVERTISEMENT OF AUCTION BY THE SHERIFF

On Thursday 5 December 2013 at 1.30 pm in the afternoon at the Sheriff's Office, 444 Swanston Street, Carlton (unless process be stayed or satisfied).

All the estate and interest (if any) of Simon Roy Pearce of Unit 2, 258 Ballarat Road, Footscray, sole proprietor of an estate in fee simple in the land described in Certificate of Title Volume 08938 Folio 673, upon which is erected a unit and known as Unit 3, 258 Ballarat Road, Footscray, and Certificate of Title Volume 08938 Folio 697, which is an accessory unit (car park) and known as Unit 26 on Strata Plan 003172 Ballarat Road, Footscray, will be auctioned by the Sheriff.

Registered Mortgage (Dealing Number U858694Y), Registered Caveat (Dealing Number AG075446M), Registered Caveat (Dealing Number AJ479814F) and Owners Corporation Plan RP003172 affects the said estate and interest. The Sheriff is unable to provide access to this property.

Terms: 10% deposit on the fall of the hammer. Balance within 14 days unless as stated in particulars of sale in contract of sale. Payment is by cheque only.

Please contact Sheriff's Asset Administration Services on (03) 8684 8612 or realestate section@justice.vic.gov.au for an information sheet on Sheriff's auctions, a contract of sale and any other enquiries.

**SHERIFF** 

## GOVERNMENT AND OUTER BUDGET SECTOR AGENCIES NOTICES

#### CASEY CITY COUNCIL

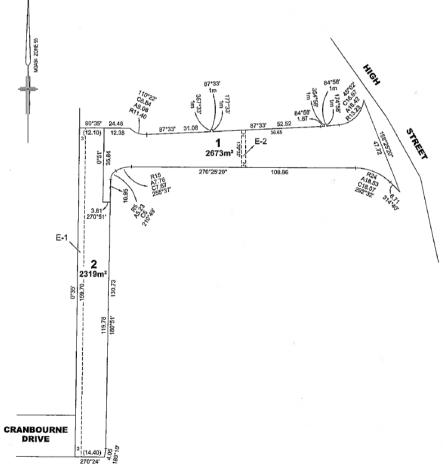
#### Road Discontinuance

At its meeting on 17 September 2013 and acting under clause 3 of schedule 10 to the **Local Government Act 1989** (Act), Casey City Council resolved to discontinue the road shown as lot 1 and lot 2 on the plan below (Road), and transfer:

- lot 1 of the road to the adjoining owners, being Centro MCS Manager Limited ACN 051 908 984 and ISPT Pty Limited ACN 064 041 283; and
- lot 2 of the road to itself.

The road is to be transferred subject to any right, power or interest held by South East Water as to the land marked 'E-1' in connection with any sewers, drains or pipes under the control of that authority in or near the road.

The road is to be transferred subject to any right, power or interest held by SPI Electricity Pty Ltd ACN 064 651 118 as to the land marked 'E-2' in connection with any pipes, wires or cables under the control of that authority in or near the road.



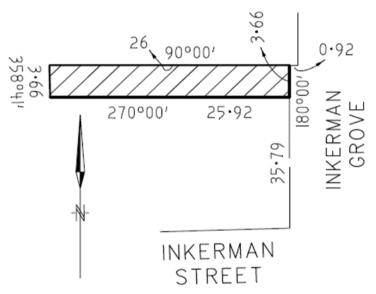
MIKE TYLER Chief Executive Officer Casey City Council

#### CITY OF PORT PHILLIP

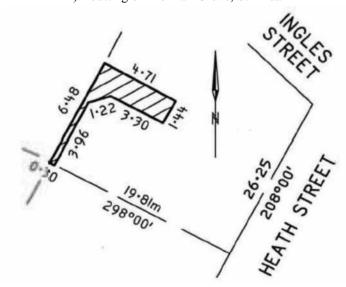
#### Discontinuance of Road

Notice is hereby given that the Port Phillip City Council, at its ordinary meeting on 22 October 2013, formed the opinion that the sections of road, shown hatched on the plans below, are not reasonably required as roads for public use and resolved to discontinue those sections of road.

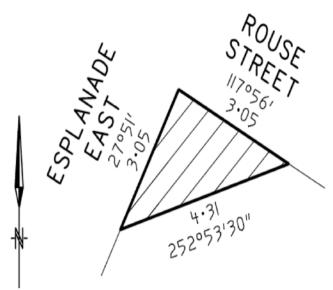
Having advertised and served notices regarding the proposed discontinuance and hearing submissions under Section 223 of the **Local Government Act 1989**, Port Phillip City Council orders that the sections of road at the front of 8 Inkerman Grove, St Kilda, to the rear of 155 Heath Street, Port Melbourne, and the splay to the front of 71 Rouse Street, Port Melbourne, be discontinued pursuant to Section 206 and Schedule 10, Clause 3 of the said Act, and the land of the discontinued roads be sold by private treaty to the respective owners of the land abutting the road.



1) Abutting 8 Inkerman Grove, St Kilda



2) Abutting 155 Heath Street, Port Melbourne



3) Splay abutting 71 Rouse Street, Port Melbourne

MARK GALLON Acting General Manager City and Infrastructure Services



#### NOTICE UNDER DOMESTIC ANIMALS ACT 1994

Notice is given that at its meeting on 16 October 2013 Council resolved to make the following Order under section 26(2) of the **Domestic Animals Act 1994**:

- 1. That dogs must be restrained by a lead in all public places (other than those in private ownership) in Bass Coast Shire with the exception of the following designated off leash areas:
  - a) Ventnor, beach between Graydens Road West and access point at Ventnor Beach Road;
  - b) Cowes, Blue Gum Reserve in Dunsmore Road;
  - c) Wonthaggi, Strickland Street Reserve;
  - d) San Remo, Foots Beach between Foots car park and Foots Lookout;
  - e) Inverloch, beach and car park area east of Grandview Grove to Cuttriss Street;
  - f) Inverloch, beach area between Abbott Street and Ramsey Boulevard carpark adjacent to Holt Court;
  - g) Inverloch, inland reserve at the end of Inlet Court, Queenscliff Drive, Headland Way and Somerset Place:
  - h) Inverloch, inland reserve at the end of Endeavour Place between Mariner Place, Regatta Place and Artisan Way.
- 2. That between 1 December and 30 April each year (inclusive), dogs are not permitted on beaches under the management of Bass Coast Shire Council during the following times:
  - a) at Inverloch between the hours of 8.00 am and 8.00 pm;
  - b) in areas other than Inverloch between the hours of 10.00 am and 5.00 pm and 8.00 pm and 7.00 am.

ALLAN BAWDEN Chief Executive Officer



### Colac Otway

#### NAMING OF UNNAMED ROAD RESERVE AS 'ROWS LANE' BARONGAROOK WEST

Notice is hereby given that the Colac Otway Shire, at its Council meeting held on 23 October 2013, resolved to name the unnamed road reserve located between the properties addressed as 125 Ackerleys Road West and 1160 Irrewillipe Road, Barongarook West, as 'Rows Lane' Barongarook West, in accordance with the provisions of Clause 5 Schedule 10 of the Local Government Act 1989.

A public consultation process was conducted in accordance with the provisions of the **Local Government Act 1989** to ensure there was community support for the naming. There was no opposition to the proposal.

The new name shall take effect from the date of publication of this notice.

ROB SMALL Chief Executive Officer



## NOTICE OF INTENTION TO MAKE A LOCAL LAW

Governance Local Law 2013 – Council Meeting Procedure

Notice is given that at the Ordinary Council Meeting of the Glenelg Shire Council held on 22 October 2013, Council proposed to make a Local Law titled 'Governance Local Law 2013 – Council Meeting Procedure' (the Local Law).

The following information about the Local Law is provided in accordance with section 119(2) of the Local Government Act 1989 (the Act):

#### **Objectives:**

The objectives of this Local Law are to:

 a. provide a mechanism to facilitate the good governance of Glenelg Shire Council through its formal meeting procedure to ensure effective and efficient Council decisions are made in a manner which promotes the effectiveness of local government in the Glenelg Shire and within the Australian system of Government;

- b. promote and encourage community leadership by Glenelg Shire Council consistent with the community's views and expectations;
- c. promote and encourage community participation in local government; and
- d. incorporate by reference:
  - Glenelg Shire Council Meeting Procedure; and
  - Glenelg Shire Council Election of the Mayor Procedure;
- e. regulate and control the use of the Common Seal: and
- f. revoke Governance Local Law 2006 Council Meeting Procedure.

A copy of the proposed Local Law is available from Glenelg Shire Council Offices, Cliff Street Portland, Edgar Street Heywood or Henty Street Casterton or on Council's website at www.glenelg.vic.gov.au

Council will consider written submissions received within 28 days of the publication of this notice, in accordance with Section 223 of the Local Government Act 1989.

Any person lodging a written submission may request to be heard in support of their submission and shall be entitled to be heard in person or by a person acting on their behalf before a meeting of the Council's Hearing of Submissions Committee to be held on Tuesday 3 December 2013 at 2 pm in the Council Chambers, Glenelg Shire Municipal Offices. Please indicate if you would like to attend this meeting when making your submission.

All submissions should be addressed to the Chief Executive Officer, Glenelg Shire Council, PO Box 152, Portland 3305 and must be received prior to 5 pm Thursday 28 November 2013.

Enquiries should be directed to Greg Burgoyne, Group Manager Corporate Services on (03) 5522 2219.

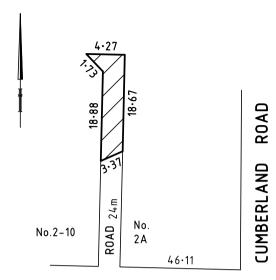
SHARON KELSEY Chief Executive Officer

#### MORELAND CITY COUNCIL

#### Erratum

Road Discontinuance – Coburg City Council Victoria Government Gazette G15 15 April 1992 – Page 936

Notice is hereby given that the plan published on page 936 of the Victoria Government Gazette G15 dated 15 April 1992 was incorrect. The plan shown below replaces that previously published.



#### PROSPECT STREET

PETER BROWN Chief Executive Officer



#### Road Management Act 2004

ADOPTION ROAD MANAGEMENT PLAN

In accordance with the **Road Management** Act 2004 and Road Management General Regulations 2005, West Wimmera Shire Council has conducted a review of its Road Management Plan (RMP).

Version 3 of Council's RMP was adopted at the ordinary meeting of Council on 17 October 2013.

The purpose of the plan is to identify the relevant standards that Council will apply to the inspection and maintenance of the roads to which Council's Road Management Plan applies having regard to the available resources.

A copy of Council's Road Management Plan may be viewed on Council's website at www. westwimmera.vic.gov.au/Publications & Forms or can be inspected at Council's offices at 49 Elizabeth Street Edenhope or 25 Baker Street Kaniva, during normal office hours.

> MARK CROUCH Chief Executive Officer



#### NOTICE OF MAKING OF LOCAL LAW

Meetings Procedures and Common Seal Local Law 2013

Council has made a local law titled Meetings Procedures and Common Seal Local Law 2013.

This process was conducted in accordance with the Local Government Minister's Guidelines for Local Laws Manual, which was introduced to increase the involvement and awareness of the community in the making of local laws, as well as ensuring that Councils apply a robust, transparent and consistent approach.

The purpose and general purport of the local law is to:

- (a) Regulate proceedings for the election of the Mayor
- (b) Regulate proceedings of Ordinary and Special Meetings of Council
- (c) Regulate proceedings of Special Committees
- (d) Promote and encourage community participation in the system of local government by providing mechanisms within the meeting arrangements, for the Council to ascertain the community's views and expectations
- (e) Regulate and control the use of Council's Common Seal
- (f) Revoke Local Law No. 14 Meeting Procedures and Common Seal.

The local law, together with Council's Local Laws Community Impact Statement, is available for viewing on Council's website at www.whitehorse.vic.gov.au

Council invited community comment and submissions and none were received.

A copy of the local law is also available for inspection at, and obtainable from, Council's Customer Service Centre, 379–397 Whitehorse Road, Nunawading, phone 9262 6333. Inspect the document at this address between 9 am and 5 pm.

Any person requiring further information concerning the local law should contact Manager of Civic Services Tony De Fazio on 9262 6339.

## Planning and Environment Act 1987 BALLARAT PLANNING SCHEME Notice of Preparation of Amendment Amendment C164 Authorisation A02617

The Ballarat City Council has prepared Amendment C164 to the Ballarat Planning Scheme

In accordance with section 8A(3) of the **Planning and Environment Act 1987**, the Minister for Planning authorised the Ballarat City Council as planning authority to prepare the Amendment.

The land affected by the Amendment is 200, 200A and 200B Victoria Street, Ballarat East.

The Amendment proposes to:

- rezone 200 Victoria Street, Ballarat East, from Special Use Zone 5 (SUZ5) to part General Residential Zone (GRZ), part Commercial 1 Zone (CZ1) and part Mixed Use Zone (MUZ);
- rezone 200A & 200B Victoria Street, Ballarat East, from Residential 1 Zone to General Residential Zone;
- apply Heritage Overlay HO196 to parts of 200 Victoria Street;
- apply a Development Plan Overlay (DPO9) to the whole of the site (200, 200A & 200B Victoria Street):
- apply an Environmental Audit Overlay (EAO) to the whole of the site (200, 200A & 200B Victoria Street);
- amend Clauses 21.03 & 21.04 to update the maps to include this site;
- amend Heritage Overlay Schedule 177 (HO177) as it applies to the site (200 Victoria Street);
- amend Clause 21.10 Reference Documents to include the 'City of Ballarat Heritage Citation: Former Ballarat Orphanage 2012';
- amend the Incorporated Document 'Ballarat Heritage Precincts Study Part A 2006 Statements of Significance' in the form of 'Ballarat Heritage Precincts Study Part A 2013 Statements of Significance (revised October 2013)', to remove the rear part of the site as indicated in the new HO177 and to delete any written reference to the rear part of 200 Victoria Street and Damascus College; and

amend the Incorporated Document 'Ballarat Planning Scheme Heritage Control 2004 – Incorporated Plan (revised, 2008)' in the form of 'Ballarat Planning Scheme Heritage Control 2013 – Incorporated Plan (revised October 2013)' to reference the mature 2 x elm trees and magnolia tree on the site's Victoria Street frontage.

The person who requested the Amendment is St Quentin Consulting on behalf of Victoria Street Developments Pty Ltd, with the additional HO196 (and associated Reference Document) proposed to be applied at Council's request.

You may inspect the Amendment, any documents that support the Amendment and the explanatory report about the Amendment, free of charge, at the following locations: during office hours, at the office of the planning authority, City of Ballarat, Town Hall, 225 Sturt Street, Ballarat, Victoria 3350; at the City of Ballarat website, www.ballarat.vic.gov.au; and at the Department of Transport, Planning and Local Infrastructure website, www.dpcd.vic.gov.au/planning/publicinspection

Any person who may be affected by the Amendment may make a submission to the planning authority.

The closing date for submissions is Monday 16 December 2013. A submission must be sent to the City of Ballarat, Town Hall, 225 Sturt Street, Ballarat, Victoria 3350.

JESSIE KEATING Acting Manager City Strategy



### Colac Otway

Planning and Environment Act 1987 COLAC OTWAY PLANNING SCHEME

Notice of Preparation of Amendment Amendment C76

Authorisation A02649

The Colac Otway Shire Council has prepared Amendment C76 to the Colac Otway Planning Scheme.

In accordance with section 8A (3) of the **Planning and Environment Act 1987**, the Minister for Planning authorised the Colac Otway Shire Council as planning authority to prepare the Amendment.

The land affected by the Amendment is land within the township of Birregurra.

The Amendment proposes to implement the recommendations of the Birregurra Structure Plan 2013 and the Birregurra Neighbourhood Character Study 2012. The Birregurra Structure Plan 2013 confirms the current town boundary and recommends rezoning to acknowledge existing land use and to ensure the commercial core of the township is secured to provide longer term options for retail and commercial uses.

The introduction of the Design and Development Overlay over various precincts will protect and encourage the preferred town character and introduce a greater level of control in relation to fundamental neighbourhood character considerations such as building setbacks, site coverage and building height. The Vegetation Protection Overlay will be introduced to areas recognised as having vegetation which contributes to a strong landscape presence.

You may inspect the Amendment, any documents that support the Amendment and the explanatory report about the Amendment, free of charge, at the following locations: during office hours, at the customer service centres of the planning authority, Colac Otway Shire Council, 2–6 Rae Street, Colac, and 69-71 Nelson Street, Apollo Bay; at Council's Sustainable Planning and Development office at 101-105 Gellibrand Street, Colac; at the Colac Community Library & Learning Centre at 173 Queen Street, Colac; during opening hours at the Birregurra Post Office at 65 Main Street, Birregurra; at the Colac Otway Shire website, www.colacotway.vic.gov.au; and at the Department of Transport, Planning Local Infrastructure and website, www.dpcd.vic.gov.au/planning/publicinspection

Any person who may be affected by the Amendment may make a submission to the planning authority. Submissions must be made in writing giving the submitter's name and contact address, clearly stating the grounds on which the Amendment is supported or opposed and indicating what changes (if any) the submitter wishes to make.

Name and contact details of submitters are required for Council to consider submissions and to notify such persons of the opportunity to attend Council meetings and any public hearing held to consider submissions. In accordance with the **Planning and Environment Act 1987**, Council must make available for inspection a copy of any submissions made.

A community information session has also been scheduled where the contents of the Amendment will be presented and Council officers will be available to answer any questions. Community members with an interest in the Amendment are encouraged to attend: Thursday 21 November 2013, 5.30 pm – 7 pm at Birregurra Community Health Centre.

The closing date for submissions is 13 December 2013. A submission must be sent to the Colac Otway Shire Council at PO Box 283, Colac, Victoria 3250 or by email to inq@colacotway.vic.gov.au

ROB SMALL Chief Executive Officer

#### Planning and Environment Act 1987

DAREBIN PLANNING SCHEME

Notice of Preparation of Amendment Amendment C122

Authorisation A02636

The Darebin City Council has prepared Amendment C122 to the Darebin Planning Scheme.

In accordance with section 8A(3) of the **Planning and Environment Act 1987**, the Minister for Planning authorised the Darebin City Council as planning authority to prepare the Amendment.

The land affected by the Amendment is 196, 198 and 200 Beavers Road, Northcote.

The Amendment proposes to facilitate the transition of a former industrial area to residential use by:

- rezoning 196 Beavers Road, Northcote, from Industrial 3 to Public Use 2:
- rezoning 198 and 200 Beavers Road, Northcote, from Industrial 3 to Residential Growth Zone;
- applying the Development Plan Overlay 12 to the land and introducing Schedule 12 to the overlay to guide the future development and use of the land; and
- applying the Environmental Audit Overlay to the land.

You may inspect the Amendment, any documents that support the Amendment and the explanatory report about the Amendment, free

of charge, at the following locations: during office hours, at the office of the planning authority, Darebin City Council, 274 Gower Street, Preston, and at Northcote Library, 32–38 Separation Street, Northcote; at the Planning Services Consultation website, www.yoursaydarebin.com.au; or at the Department of Planning and Community Development website, www.dpcd.vic.gov.au/planning/publicinspection

Any person who may be affected by the Amendment may make a submission to the planning authority. Submissions must be made in writing giving the submitter's name and contact address, clearly stating the grounds on which the Amendment is supported or opposed and indicating what changes (if any) the submitter wishes to make.

Name and contact details of submitters are required for Council to consider submissions and to notify such persons of the opportunity to attend Council meetings and any public hearing held to consider submissions. In accordance with the **Planning and Environment Act 1987**, Council must make available for inspection a copy of any submissions made.

The closing date for submissions is 12 December 2013. A submission must be sent to Planning Services Consultation, Darebin City Council, PO Box 91, Preston, Victoria 3072.

You can also lodge a submission online at www.yoursaydarebin.com.au or via email at planningservices@darebin.vic.gov.au

Enquiries should be directed to Planning Services on (03) 8470 8768.

RASIAH DEV Chief Executive

#### Planning and Environment Act 1987

DAREBIN PLANNING SCHEME Notice of Preparation of Amendment Amendment C127 Authorisation A02635

The Darebin City Council has prepared Amendment C127 to the Darebin Planning Scheme.

In accordance with section 8A(3) of the **Planning and Environment Act 1987**, the Minister for Planning authorised the Darebin City Council as planning authority to prepare the Amendment.

The land affected by the Amendment lies south of Beavers Road, north of Arthurton Road and east of the Merri Creek, Northcote, being 167–177 Beavers Road, 148–170 Arthurton Road and 2–6 Goldsmith Grove.

The Amendment proposes to facilitate the transition of a former industrial area to a business and mixed use area by:

- rezoning of the land from Industrial 3 to Commercial 1;
- applying the Development Plan Overlay 12 to the land and introducing Schedule 12 to the overlay to guide the future development and use of the land; and
- applying the Environmental Audit Overlay to the land.

You may inspect the Amendment, any documents that support the Amendment and the explanatory report about the Amendment, free of charge, at the following locations: during office hours, at the office of the planning authority, Darebin City Council, 274 Gower Street, Preston, and at Northcote Library, 32–38 Separation Street, Northcote; at the Planning Services Consultation website, www.yoursaydarebin.com.au; and at the Department of Transport, Planning and Local Infrastructure website, www.dpcd.vic.gov.au/planning/publicinspection

Any person who may be affected by the Amendment may make a submission to the planning authority. Submissions must be made in writing giving the submitter's name and contact address, clearly stating the grounds on which the Amendment is supported or opposed and indicating what changes (if any) the submitter wishes to make.

Name and contact details of submitters are required for Council to consider submissions and to notify such persons of the opportunity to attend Council meetings and any public hearing held to consider submissions. In accordance with the **Planning and Environment Act 1987**, Council must make available for inspection a copy of any submissions made.

The closing date for submissions is 12 December 2013. A submission must be sent to Planning Services Consultation, Darebin City Council, PO Box 91, Preston, Victoria 3072.

You can also lodge a submission online at www.yoursaydarebin.com.au or via email at planningservices@darebin.vic.gov.au

Enquiries should be directed to Planning Services on (03) 8470 8768.

RASIAH DEV Chief Executive

# Planning and Environment Act 1987 FRANKSTON PLANNING SCHEME Notice of Preparation of Amendment Amendment C95 Authorisation A02639

The Frankston City Council has prepared Amendment C95 to the Frankston Planning Scheme.

In accordance with section 8A(3) of the **Planning and Environment Act 1987**, the Minister for Planning authorised the Frankston City Council as planning authority to prepare the Amendment.

The land affected by the Amendment is all residential land in the current Residential 1 Zone, all land in the current Low Density Residential Zone and land within the Ebdale Precinct in the current Commercial 1 Zone.

The Amendment proposes to introduce the Neighbourhood Residential Zone, General Residential Zone and Residential Growth Zone to various areas in the municipality.

The Amendment also proposes to introduce a new schedule to the Low Density Residential Zone and modify schedule four to the Design and Development Overlay to remove the minimum lot size control.

You may inspect the Amendment, any documents that support the Amendment and the explanatory report about the Amendment, free of charge, at the following locations: during office hours, at the office of the planning authority, Frankston City Council (Civic Centre, 30 Davey Street, Frankston); at the Frankston City Council website, www.frankston.vic.gov. au; or at the Department of Transport, Planning and Local Infrastructure website, www.dpcd.vic.gov.au/planning/publicinspection

Any person who may be affected by the Amendment may make a submission to the planning authority. Submissions must be made in writing giving the submitter's name and contact address, clearly stating the grounds on which the Amendment is supported or opposed and indicating what changes (if any) the submitter wishes to make.

Name and contact details of submitters are required for Council to consider submissions and to notify such persons of the opportunity to attend Council meetings and any public hearing held to consider submissions. In accordance with the **Planning and Environment Act 1987**, Council must make available for inspection a copy of any submissions made.

The closing date for submissions is Friday 13 December 2013. A submission must be sent to Strategic Planning Unit – Amendment C95, Frankston City Council, PO Box 490, Frankston 3199. Or email to: correspondence@frankston. vic.gov.au (Please include Amendment C95 in the subject line).

DENNIS HOVENDEN Chief Executive Officer Frankston City Council

#### Planning and Environment Act 1987

GOLDEN PLAINS PLANNING SCHEME

Notice of Preparation of Amendment Amendment C61

Authorisation A02618

The Golden Plains Shire Council has prepared Amendment C61 to the Golden Plains Planning Scheme.

In accordance with section 8A(3) of the **Planning and Environment Act 1987**, the Minister for Planning authorised the Golden Plains Shire Council as planning authority to prepare the Amendment.

The land affected by the Amendment is Lot 13 PS608426 Bykersmas Road, Smythesdale, which is the former Yellowglen winery site.

The Amendment proposes to rezone the land to Low Density Residential Zone, apply a Development Plan Overlay – Schedule 14 and remove the Design and Development Overlay –Schedule 7 that applies to the site.

You may inspect the Amendment, any documents that support the Amendment and the explanatory report about the Amendment, free of charge, at the following locations: during office hours, at the office of the planning authority, Golden Plains Shire Council, 2 Pope Street Bannockburn, Victoria 3331; or at the Department of Transport, Planning and Local Infrastructure website, www.dpcd.vic.gov.au/planning/publicinspection

Any person who may be affected by the Amendment may make a submission to the planning authority. Submissions must be made in

writing giving the submitter's name and contact address, clearly stating the grounds on which the Amendment is supported or opposed and indicating what changes (if any) the submitter wishes to make.

Name and contact details of submitters are required for Council to consider submissions and to notify such persons of the opportunity to attend Council meetings and any public hearing held to consider submissions. In accordance with the **Planning and Environment Act 1987**, Council must make available for inspection a copy of any submissions made.

The closing date for submissions is 6 December 2013. A submission must be sent to the Planning Department, Golden Plains Shire, PO Box 111, Bannockburn, Victoria 3331.

ROD NICHOLLS Chief Executive Officer

#### Planning and Environment Act 1987

GREATER GEELONG PLANNING SCHEME

Notice of Preparation of Amendment

Amendment C299
Authorisation A02619

The City of Greater Geelong Council has prepared Amendment C299 to the Greater Geelong Planning Scheme.

In accordance with section 8A(3) of the **Planning and Environment Act 1987**, the Minister for Planning authorised the Greater Geelong City Council as planning authority to prepare the Amendment.

The land affected by the Amendment is 77–79 Draper Street and 128–130 Asbury Street East, Ocean Grove (Council owned ex-netball courts).

The Amendment proposes to rezone the land from Public Park and Recreation zone to General Residential zone and apply Design and Development Overlay 14 to the land to be rezoned.

You may inspect the Amendment, any documents that support the Amendment and the explanatory report about the Amendment, free of charge, at the following locations: during office hours, at Greater Geelong City Council, Brougham Street Customer Service Centre, Ground Floor, 100 Brougham Street,

Geelong – 8.00 am to 5.00 pm weekdays; during office hours, at Greater Geelong City Council, Ocean Grove Customer Service Centre, corner of Presidents Avenue and The Avenue, Ocean Grove – 9.00 am – 5.00 pm weekdays; 'Have Your Say' section of the City's website, www.geelongaustralia.com.au/council/yoursay; or at the Department of Planning and Community Development website, www.dpcd.vic.gov.au/planning/publicinspection

Any person who may be affected by the Amendment may make a submission to the planning authority.

For further information call Ian McCartney (Tuesday – Thursday) on 5272 4842.

The closing date for submissions is Monday 2 December 2013.

Submissions must be in writing and sent to The Coordinator, Strategic Implementation Unit, City of Greater Geelong, PO Box 104, Geelong, Victoria 3220; or by email to strategicplanning@geelongcity.vic.gov.au

#### PETER SMITH

#### Coordinator Strategic Implementation

Please be aware that all submissions received will be made publicly available for consideration as part of the planning process. Submissions can be viewed at City of Greater Geelong, Ground Floor, 100 Brougham Street, Geelong, until the end of two months after the Amendment comes into operation or lapses. Anonymous submissions will not be considered.

#### Planning and Environment Act 1987

## GREATER SHEPPARTON PLANNING SCHEME

Notice of the Preparation of an Amendment to a Planning Scheme and Notice of an Application for Planning Permit Given Under Section 96C of the

#### Planning and Environment Act 1987

Amendment C140

Authorisation A02623

Planning Permit Application 2013-172

The land affected by the Amendment is 4 and 5 Waterbird Court, Kialla (lots 4 and 5 on PS426092).

The land affected by the permit application is 4 and 5 Waterbird Court, Kialla (Lot 4 and 5 on PS426092S) and Lot B PS636772.

The Amendment proposes to amend the Schedule to the Rural Living Zone (RLZ) to create lots below the current minimum lot size for subdivision and to rezone a portion of the land to the Special Use Zone (SUZ) with a new Schedule 10 to the Special Use Zone (SUZ10) to facilitate the development of the land for a school.

The application is for a permit for three lot subdivision of the land and creation of drainage and water supply easements.

The person who requested the Amendment is Conceptz Pty Ltd on behalf of the Roman Catholic Trust Corporation – Diocese of Sandhurst.

The applicant for the permit is Mr Tom Sexton, Catholic Education Office – Diocese of Sandhurst.

You may inspect the Amendment, the explanatory report about the Amendment, the application, and any documents that support the Amendment and the application, including the proposed permit, free of charge, at the following locations: during office hours, at the office of the planning authority, Greater Shepparton City Council, 90 Welsford Street, Shepparton; at the Department of Transport, Planning and Local Infrastructure website, www.dpcd.vic.gov.au/planning/publicinspection; and at the Greater Shepparton City Council website, www.greatershepparton.com.au

Any person who may be affected by the Amendment or by the granting of the permit may make a submission to the planning authority.

The closing date for submissions is Monday 2 December 2013. Any submissions must be sent to the Greater Shepparton City Council, Locked Bag 1000, Shepparton, Victoria 3632.

COLIN KALMS Manager Planning

#### Planning and Environment Act 1987

KNOX PLANNING SCHEME Notice of Preparation of Amendment

Amendment C129

Authorisation AO2630

The Knox City Council has prepared Amendment C129 to the Knox Planning Scheme.

In accordance with section 8A(3) of the **Planning and Environment Act 1987**, the Minister for Planning authorised the Knox City Council as planning authority to prepare the Amendment.

The land affected by the Amendment is Ferntree Gully Village Neighbourhood Activity Centre.

The Amendment proposes to implement the draft Ferntree Gully Village Structure Plan to the Ferntree Gully Village Neighbourhood Activity Centre.

You may inspect the Amendment, any documents that support the Amendment and the explanatory report about the Amendment, free of charge, at the following locations: Council's webpage, www.knox.vic.gov.au; Council's Customer Service Building and Planning counter at Knox Council Civic Centre, 511 Burwood Highway, Wantirna South, weekdays 8.30 am to 5 pm (except Tuesdays: 8.30 am to 8 pm); Ferntree Gully Library, 1010 Burwood Highway, Ferntree Gully Monday – Wednesday 10.00 am - 8.00 pm, Thursday - Friday 10.00 am - 5.30 pm and Saturday 10.00 am - 1.00 pm. A public display of the Draft Structure Plan and associated Planning Scheme Amendment will be held between 10.00 am and 2.00 pm. Saturday 30 November at the Mountain District Learning Centre, 13–15 The Avenue, Ferntree Gully.

The Planning Scheme Amendment documentation will also be available on the Department of Transport, Planning and Local Infrastructure website at www.dpcd.vic.gov.au/planning/publicinspection

Any person who may be affected by the Amendment may make a submission to the planning authority. Submissions must be made in writing giving the submitter's name and contact address, clearly stating the grounds on which the Amendment is supported or opposed and indicating what changes (if any) the submitter wishes to make.

Name and contact details of submitters are mandatory for Council to consider submissions and to notify such persons of the opportunity to attend Council meetings and any public hearing held to consider submissions. In accordance with the **Planning and Environment Act 1987**, Council must make available for inspection a copy of any submissions made.

The closing date for submissions is 5.00 pm, Monday 9 December 2013. A submission must be to City Futures, Knox City Council, Reply Paid 70243, Wantirna South, Victoria 3152 (no stamp required) or email psamendments@knox.vic.gov.au

ANGELO KOURAMBAS Director – City Development

## Planning and Environment Act 1987 MARIBYRNONG PLANNING SCHEME

Notice of Preparation of Amendment
Amendment C129
Authorisation A02622

The Maribyrnong City Council has prepared Amendment C129 to the Maribyrnong Planning Scheme.

In accordance with section 8A(3) of the **Planning and Environment Act 1987**, the Minister for Planning authorised the Maribyrnong City Council as planning authority to prepare the Amendment.

The land affected by the Amendment is 20 Geelong Road, Footscray.

The Amendment proposes to apply a Heritage Overlay (HO207) to the land.

You may inspect the Amendment and any supporting documents, free of charge, at the following locations, during office hours: Maribyrnong City Council – Town Hall Reception Area, Corner Hyde and Napier Streets, Footscray, 3011; or Footscray Library – 56 Paisley Street, Footscray.

The Amendment can also be inspected, free of charge, on the Maribyrnong City Council website, www.maribyrnong.vic.gov.au and at the Department of Transport, Planning and Local Infrastructure's website, www.dpcd.vic.gov.au/planning/publicinspection

Any person who may be affected by the Amendment may make a submission to the planning authority.

The closing date for submissions is 2 December 2013. A submission must be sent to: Manager City Strategy, Maribyrnong City Council, PO Box 58, Footscray, Victoria 3011.

VINCE HAINING Chief Executive Officer



Planning and Environment Act 1987

MANNINGHAM PLANNING SCHEME

Notice of Preparation of Amendment Amendment C101

Authorisation AO2663

The Manningham City Council has prepared Amendment C101 to the Manningham Planning Scheme.

In accordance with section 8A(3) of the **Planning and Environment Act 1987**, the Minister for Planning authorised the Manningham City Council as planning authority to prepare the Amendment.

The land affected by the Amendment is the Eastern Golf Course site located at 463–535 Doncaster Road, Doncaster. The land is described as Lot 1 on TP943785, Lot 1 on PS447621 and Lot 11 on LP136562.

The Amendment proposes to change the Manningham Planning Scheme by:

- rezoning the site from the Residential 3 Zone to the Residential Growth Zone with (Schedule 1):
- applying a Development Plan Overlay (Schedule 3) to the site;
- reducing the extent of the Heritage Overlay (HO 43) and amending the Schedule to the Heritage Overlay to specify that tree controls apply to three trees;
- amending the Environmental Significance Overlay (Schedule 5) by including an additional exemption for the removal of nominated trees;
- deleting the Design and Development Overlay (Schedule 1) applying to part of the site; and
- amending Clause 22.17 'Eastern Golf Course Key Redevelopment Site Policy' to delete the Application Requirements, and make minor changes to the Decision Guidelines.

You may inspect the Amendment, any documents that support the Amendment and the explanatory report about the Amendment, free of charge, at the following locations: during office hours, at the office of the planning authority, Manningham City Council, 699 Doncaster Road, Doncaster; at the Manningham website at www.whatmattersmanningham.com. au/easterngolfcourse; at the Doncaster/The Pines/Bulleen/Warrandyte branch libraries; or at the Department of Transport, Planning and Local Infrastructure website, www.dpcd.vic. gov.au/planning/publicinspection

Any person who may be affected by the Amendment may make a submission to the planning authority. Submissions must be made in writing giving the submitter's name and contact address, clearly stating the grounds on which the Amendment is supported or opposed and indicating what changes (if any) the submitter wishes to make.

Name and contact details of submitters are required for Council to consider submissions and to notify such persons of the opportunity to attend Council meetings and any public hearing held to consider submissions. In accordance with the **Planning and Environment Act 1987**, Council must make available for inspection a copy of any submissions made.

The closing date for submissions is Friday 13 December 2013.

A submission must be sent to: Manager Economic and Environmental Planning, Manningham City Council, PO Box 1, Doncaster, Victoria 3108; or submitted online at www.whatmattersmanningham.com.au/easterngolfcourse

ROB SPARGO Acting Chief Executive Officer

#### Planning and Environment Act 1987

MELBOURNE PLANNING SCHEME
Notice of Preparation of Amendment
Amendment C208
Authorisation A02566

The Melbourne City Council has prepared Amendment C208 to the Melbourne Planning Scheme.

In accordance with section 8A(3) of the **Planning and Environment Act 1987**, the Minister for Planning authorised the Melbourne City Council as planning authority to prepare the Amendment.

The land affected by the Amendment is the:

- City North Structure Plan Area which is generally bounded by Grattan Street, Swanston Street, A'Beckett Street, William Street, Capel Street, Courtney Street and Harcourt Street; and
- Southbank Structure Plan Area which is generally bounded by the Yarra River, St Kilda Road, Dorcas Street, Kings Way and the Westgate Freeway.

The Amendment proposes to apply the Development Contributions Plan Overlay (DCPO) to the two urban renewal areas of Southbank and City North.

The Amendment will:

- 1. Apply the Development Contributions Plan Overlay and associated new Schedules to land commonly known as Southbank (DCPO2) and City North (DCPO3).
- 2. Amend the Municipal Strategic Statement by inserting a new Clause 21.10-1 with an objective and strategy regarding the funding of infrastructure.
- 3. Insert a new Incorporated Document titled 'City North and Southbank DCPs SGS Economics and Planning September 2013' into the Schedule to Clause 81.01 of the Planning Scheme.

You may inspect the Amendment, any documents that support the Amendment and the explanatory report about the Amendment, free of charge, at the following locations: during office hours, at the office of the planning authority, the City of Melbourne, Level 3, 240 Little Collins Street, Melbourne; or at the City of Melbourne website, www.melbourne.vic.gov. au/planningamendments; or at the Department of Transport, Planning and Local Infrastructure website, www.dpcd.vic.gov.au/planning/publicinspection

Any person who may be affected by the Amendment may make a submission to the planning authority. Submissions must be made in writing giving the submitter's name and contact address, clearly stating the grounds on which the Amendment is supported or opposed and indicating what changes (if any) the submitter wishes to make

Name and contact details of submitters are required for Council to consider submissions and to notify such persons of the opportunity to attend Council meetings and any public hearing held to consider submissions. In accordance with the **Planning and Environment Act 1987**, Council must make available for inspection a copy of any submissions made.

The closing date for submissions is 16 December 2013. A submission must be sent to dcpoC208@melbourne.vic.gov.au or Robyn Hellman, Coordinator Local Policy, Strategic Planning, City of Melbourne, PO Box 1603, Melbourne, Victoria 3001.

MELBOURNE PLANNING SCHEME

Notice of Preparation of Amendment Amendment C215

Authorisation AO2573

The Melbourne City Council has prepared Amendment C215 to the Melbourne Planning Scheme.

In accordance with section 8A(3) of the **Planning and Environment Act 1987**, the Minister for Planning authorised the Melbourne City Council as planning authority to prepare the Amendment.

The land affected by the Amendment is within the Kensington area.

The Amendment implements the recommendations of two recent Kensington heritage reviews and proposes to:

- introduce heritage protection to new buildings by identifying them as Heritage Places (precincts and individual places) in the Heritage Overlay;
- transfer a number of existing Heritage Places (precincts and individual places) into new Heritage Places (precincts) and allocate Heritage Overlay reference numbers;
- amend building gradings and streetscapes of some existing Heritage Places; and
- remove one existing Heritage Place (individual place) from the Heritage Overlay.

The Amendment also alters the policy at Clause 22.05 – Heritage Places Outside the Capital City Zone Policy to include the Kensington Heritage Reviews 2013 as policy reference, updates Schedule 43.01 to the Heritage Overlay to include new Heritage Places and amend existing Heritage Places' reference numbers, updates the Schedule to Clause 81.01 by amending the Heritage Inventory to include the new Heritage Places and updated individual building and streetscape gradings, and inserts the document titled 'Kensington Heritage Review Statements of Significance 2013' as a new Incorporated Document.

You may inspect the Amendment, any documents that support the Amendment and the explanatory report about the Amendment, free of charge, at the following locations: during office hours, at the office of the planning authority, City

of Melbourne, Planning and Building Reception Counter, Level 3, 240 Little Collins Street, Melbourne, and at the City of Melbourne website, www.melbourne.vic.gov.au/planningamendments; or at the Department of Transport, Planning and Local Infrastructure website, www.dpcd.vic.gov.au/planning/publicinspection

Any person who may be affected by the Amendment may make a submission to the planning authority. Submissions must be made in writing giving the submitter's name and contact address, clearly stating the grounds on which the Amendment is supported or opposed and indicating what changes (if any) the submitter wishes to make.

Name and contact details of submitters are required for Council to consider submissions and to notify such persons of the opportunity to attend Council meetings and any public hearing held to consider submissions. In accordance with the **Planning and Environment Act 1987**, Council must make available for inspection a copy of any submissions made.

The closing date for submissions is 6 December 2013. A submission must be sent to kensingtonheritagec215@melbourne.vic.gov.au or Robyn Hellman, Coordinator Local Policy, Strategic Planning, City of Melbourne, PO Box 1603, Melbourne, Victoria 3001.

#### Planning and Environment Act 1987

MOONEE VALLEY PLANNING SCHEME

Notice of Preparation of Amendment

Amendment C136

Authorisation A02645

The Moonee Valley City Council has prepared Amendment C136 to the Moonee Valley Planning Scheme.

In accordance with section 8A(3) of the **Planning and Environment Act 1987**, the Minister for Planning authorised the Moonee Valley City Council as planning authority to prepare the Amendment.

The land affected by the Amendment is:

- 14–50 Munro Street, Ascot Vale (even numbers only)
- 2–22 Roxburgh Street, Ascot Vale (even numbers only)

- 2–16 Rothwell Street, Ascot Vale (even numbers only)
- Kevin Street, Ascot Vale
- 2–8 Glaswood Street, Ascot Vale (even numbers only)
- Brunton Street, Ascot Vale
- 11A–27 St Leonards Road, Ascot Vale (odd numbers only).

The Amendment proposes to apply the Schedule 5 and Schedule 6 to the Neighbourhood Character Overlay (NCO5 and NCO6) and amend Schedule 11 to the Design and Development Overlay (DDO11).

You may inspect the Amendment, any documents that support the Amendment and the explanatory report about the Amendment, free of charge, at the following locations: during office hours, at the office of the planning authority, Moonee Valley City Council, Civic Centre, 9 Kellaway Avenue, Moonee Ponds; at the Department of Transport, Planning and Local Infrastructure website, www.dpcd.vic.gov.au/planning/publicinspection and also on Council's website www.mvcc.vic.gov.au

Any person who may be affected by the Amendment may make a submission to the planning authority.

The closing date for submissions is Friday 6 December 2013. A submission must be sent to the Strategic Planning Department, Moonee Valley City Council, PO Box 126, Moonee Ponds, Victoria 3039.

NEVILLE SMITH Chief Executive

#### Planning and Environment Act 1987

STRATHBOGIE PLANNING SCHEME

Notice of Preparation of Amendment

Amendment C69

Authorisation A02644

The Strathbogie Council has prepared Amendment C69 to the Strathbogie Planning Scheme.

In accordance with section 8A(3) of the Planning and Environment Act 1987, the Minister for Planning authorised the Strathbogie Shire Council as planning authority to prepare the Amendment.

The land affected by the Amendment is Lobbs Lane, Nagambie (comprising Lots 1–6 on TP341538, Lots 71A3, 71B1, 71B2 and 71B3 on TP290415 and Lot 1 on TP133882).

The Amendment proposes to rezone the land from Farming Zone to Low Density Residential Zone and apply a Development Plan Overlay.

You may inspect the Amendment, any documents that support the Amendment and the explanatory report about the Amendment, free of charge, at the following locations: during office hours, at the office of the planning authority, Strathbogie Shire Council, 109A Binney Street, Euroa; during business hours, at the Nagambie Library, 352 High Street, Nagambie; at the Department of Transport, Planning and Local Infrastructure website, www.dpcd.vic.gov.au/planning/publicinspection; or at the Strathbogie Shire Council website, www.strathbogie.vic.gov.au

Any person who may be affected by the Amendment may make a submission to the planning authority. Submissions must be made in writing giving the submitter's name and contact address, clearly stating the grounds on which the Amendment is supported or opposed and indicating what changes (if any) the submitter wishes to make.

Name and contact details of submitters are required for Council to consider submissions and to notify such persons of the opportunity to attend Council meetings and any public hearing held to consider submissions. In accordance with the **Planning and Environment Act 1987**, Council must make available for inspection a copy of any submissions made.

The closing date for submissions is Monday 2 December 2013. A submission must be sent to the Strathbogie Shire, PO Box 177, Euroa, Victoria 3666.

STEVE CRAWCOUR Chief Executive Officer



## Planning and Environment Act 1987 WELLINGTON PLANNING SCHEME Notice of Preparation of Amendment Amendment C72

Authorisation A02605

The Wellington Shire Council has prepared Amendment C72 to the Wellington Planning Scheme.

In accordance with section 8A(3) of the **Planning and Environment Act 1987**, the Minister for Planning authorised the Wellington Council as planning authority to prepare the Amendment.

The land affected by the Amendment is the township of Heyfield and its direct surrounds.

The Amendment proposes to implement the recommendations of the 'Heyfield Structure Plan (2011) including update on Firebrace Road (2013)'. The Amendment amends the Municipal Strategic Statement and the Design and Development Overlay 8; rezones land; applies the Development Plan Overlay 1, Design and Development Overlay 8 and Environmental Audit Overlay; deletes redundant controls and amends consequential changes in the Wellington Planning Scheme. The Amendment inserts two new reference documents titled 'Heyfield Structure Plan (December 2011) including update on Firebrace Road (August 2013)' and 'Infrastructure Design Manual (IDM)'.

You may inspect the Amendment, any documents that support the Amendment and the explanatory report about the Amendment, free of charge, at the following locations: during office hours, at the office of the planning authority, Wellington Shire Council, 70 Foster Street, Sale; 296 Commercial Road, Yarram or 42 McFarlane Street, Heyfield; or at the Department of Transport, Planning and Local Infrastructure website, www.dpcd.vic.gov.au/planning/publicinspection

Any person who may be affected by the Amendment may make a submission to the planning authority. Submissions must be made in writing giving the submitter's name and contact

address, clearly stating the grounds on which the Amendment is supported or opposed and indicating what changes (if any) the submitter wishes to make.

Name and contact details of submitters are required for Council to consider submissions and to notify such persons of the opportunity to attend Council meetings and any public hearing held to consider submissions. In accordance with the **Planning and Environment Act 1987**, Council must make available for inspection a copy of any submissions made.

The closing date for submissions is 16 December 2013. A submission must be sent to the Wellington Shire Council, Strategic Planning, PO Box 506, Sale, Victoria 3850.

DAVID MORCOM Chief Executive Officer



#### Planning and Environment Act 1987

WELLINGTON PLANNING SCHEME

Notice of Preparation of Amendment Amendment C82

Authorisation A02609

The Wellington Shire Council has prepared Amendment C82 to the Wellington Planning Scheme

In accordance with section 8A(3) of the **Planning and Environment Act 1987**, the Minister for Planning authorised the Wellington Council as planning authority to prepare the Amendment.

The Minister also authorised the Wellington Shire Council to approve the Amendment under section 35B of the Act.

The land affected by the Amendment is Lot J, Parish of Glencoe (69 Andrews Road, Longford).

The Amendment proposes to rezone land at 69 Andrews Road, Longford, from Farming Zone to Rural Living Zone (Schedule 5) and applies Development Plan Overlay (Schedule 6).

You may inspect the Amendment, any documents that support the Amendment and the explanatory report about the Amendment, free of charge, at the following locations: during office hours, at the office of the planning authority, Wellington Shire Council, 70 Foster Street, Sale, or corner of 296 Commercial Road, Yarram; or at the Department of Transport, Planning and Local Infrastructure website, www.dpcd.vic.gov.au/planning/publicinspection

Any person who may be affected by the Amendment may make a submission to the planning authority. Submissions must be made in writing giving the submitter's name and contact address, clearly stating the grounds on which the Amendment is supported or opposed and indicating what changes (if any) the submitter wishes to make.

Name and contact details of submitters are required for Council to consider submissions and to notify such persons of the opportunity to attend Council meetings and any public hearing held to consider submissions. In accordance with the **Planning and Environment Act 1987**, Council must make available for inspection a copy of any submissions made.

The closing date for submissions is 16 December 2013. A submission must be sent to the Wellington Shire Council, Strategic Planning, PO Box 506, Sale, Victoria 3850.

DAVID MORCOM Chief Executive Officer



#### Planning and Environment Act 1987 WELLINGTON PLANNING SCHEME

Notice of the Preparation of an Amendment to a Planning Scheme and Notice of an Application for Planning Permit Given Under Section 96C of the

#### Planning and Environment Act 1987

Amendment C83

Authorisation A02611

Planning Permit Application P370/2012

The land affected by the Amendment and by the application is Lots 38 and 41, Parish of Glencoe (Andrews Road, Longford).

The Amendment proposes to rezone the land from Farming Zone to Rural Living Zone (Schedule 1).

The application is for a permit to subdivide the land into 33 lots.

The person who requested the Amendment and applied for the permit is NBA Group Pty Ltd on behalf of Cobb Road Pty Ltd.

You may inspect the Amendment, the explanatory report about the Amendment, the application, and any documents that support the Amendment and the application, including the proposed permit, free of charge, at the following locations: during office hours, at the office of the planning authority, Wellington Shire Council, 70 Foster Street, Sale, or corner of 296 Commercial Road, Yarram; or at the Department of Transport, Planning and Local Infrastructure website, www.dpcd.vic.gov.au/planning/publicinspection

Any person who may be affected by the Amendment may make a submission to the planning authority. Submissions must be made in writing giving the submitter's name and contact address, clearly stating the grounds on which the Amendment is supported or opposed and indicating what changes (if any) the submitter wishes to make.

Name and contact details of submitters are required for Council to consider submissions and to notify such persons of the opportunity to attend Council meetings and any public hearing held to consider submissions. In accordance with the **Planning and Environment Act 1987**, Council must make available for inspection a copy of any submissions made.

The closing date for submissions is 16 December 2013. A submission must be sent to the Wellington Shire Council, Strategic Planning, PO Box 506, Sale, Victoria 3850.

DAVID MORCOM Chief Executive Officer

Creditors, next-of-kin and others having claims against the estate of any of the undermentioned deceased persons are required to send particulars of their claims to State Trustees Limited, ABN 68 064 593 148, 168 Exhibition Street, Melbourne, Victoria 3000, the personal representative, on or before 3 January 2014, after which date State Trustees Limited may convey or distribute the assets, having regard only to the claims of which State Trustees Limited then has notice.

- BROWN, Robert James, late of Unit 1/68 Dorking Road, Box Hill, Victoria 3128, retired, deceased, who died on 19 July 2013.
- FISHER, Lois Jean, late of Sandhurst Aged Care, 20 Herbert Road, Carrum Downs, Victoria 3201, pensioner, deceased, who died on 21 August 2013.
- GOMBIK, Ludovit, late of Ascot House, 468 Middleborough Road, Blackburn, Victoria 3130, retired, deceased, who died on 9 July 2013.
- MATTHEWS, Peter Francis, late of 34 Jackson Drive, Langwarrin, Victoria 3910, pensioner, deceased, who died on 7 June 2013.
- SIMANDL, Zdenka, late of Bupa Bonbeach Aged Care, Facility 53–59 Broadway, Bonbeach, Victoria 3196, deceased, who died on 7 August 2013.

Dated 25 October 2013

STEWART MacLEOD Manager

#### **Country Fire Authority Act 1958**

#### VARIATION OF FIRE DANGER PERIOD

In pursuance of the powers conferred by section 4 of the **Country Fire Authority Act 1958**, I, Euan Ferguson, Chief Officer of the Country Fire Authority, after consultation with the Secretary to the Department of Environment and Primary Industry, hereby vary the declaration of the Fire Danger Periods previously published in the Government Gazette by declaring that such Fire Danger Periods shall end in respect of the undermentioned Municipal Districts of Municipalities or parts of Municipalities specified.

To terminate from 0100 hours on 4 November 2013:

- Municipality: Mildura Rural City Council
- Municipality: Swan Hill Rural City Council
- Municipality: Yarriambiack Shire Council, that part north of the line described by the following: Galaquil West Road and Galaquil East Road. (Formerly known as The Wire Netting Fence).

EUAN FERGUSON AFSM Chief Officer

#### Forests Act 1958

#### DETERMINATION OF FIREWOOD COLLECTION AREAS

I, Andrew Morrow, District Manager Otway Land and Fire District, Department of Environment and Primary Industries, make the following determination under section 57U of the **Forests Act 1958**.

#### **Definitions**

In this determination and with reference to a numbered item in the table in the determination:

- (a) closing date, being the date of revocation of the determination of a firewood collection area, means the date specified in column 6 of the item;
- (b) opening date, being the date on which the determination of a firewood collection area comes into operation, means the date specified in column 5 of the item or, if no date is specified, the date on which this determination is published in the Government Gazette.

#### **Determination**

Each area of State forest shown hatched on a plan lodged in the Central Plan Office of the Department of Environment and Primary Industries, the number of which is shown in column 1 of an item in the table in this determination, is a firewood collection area for the purposes of section 57U of the **Forests Act 1958**, effective from the opening date for that area until the closing date for that area (inclusive).

Item	Column 1	Column 2	Column 3	Column 4	Column 5	Column 6
no.	LEGL no.	DSE region	DSE district	Name of firewood collection area	Opening date	Closing date
1.	LEGL./12-236	Barwon South West	Otway	Boorook Firewood	02/11/2013	30/11/2013
2.	LEGL./12-237	Barwon South West	Otway	Centre Firewood	02/11/2013	30/11/2013
3.	LEGL./12-239	Barwon South West	Otway	Thompipe Firewood	02/11/2013	30/11/2013
4.	LEGL./13-306	Barwon South West	Otway	Westwood Ground Firewood	02/11/2013	30/11/2013
5.	LEGL./13-307	Barwon South West	Otway	Wickham & Neck Ground Firewood	02/11/2013	30/11/2013
6.	LEGL./13-379	Barwon South West	Otway	Gravel & Yahoo Ground Firewood	02/11/2013	30/11/2013

Table - Firewood collection areas

#### **Notes**

- 1. The information in columns 2, 3 and 4 of the table is for information only.
- 2. **DEPI** means Department of Environment and Primary Industries.
- 3. The legal plan of any firewood collection area may be obtained from the Central Plan Office of the DEPI see <a href="https://www.landata.vic.gov.au/tpc/">https://www.landata.vic.gov.au/tpc/</a>. Maps of firewood collection areas that are open from time to time may be obtained from <a href="https://www.depi.vic.gov.au/firewood">www.depi.vic.gov.au/firewood</a>.
- 4. There are no firewood collection areas open outside the firewood collection seasons as defined in the **Forests Act 1958**.

Dated 28 October 2013

ANDREW MORROW

District Manager, Otway Land and Fire District Department of Environment and Primary Industries as delegate of the Secretary to the Department of Environment and Primary Industries

#### **Gas Industry Act 2001**

#### NOTICE OF TERMINATION OF GAS DISTRIBUTION LICENCE

The Essential Services Commission issued a Gas Distribution Licence to Alinta Asset Management Pty Ltd (ABN 52 104 352 650), now known as ZNX (2) Pty Ltd (ABN 52 104 352 650), on 10 June 2009.

The terms of the licence stated that the licence is terminated if an operating services agreement terminates. The relevant operating services agreement terminated on 30 June 2013. The licence was terminated on 30 June 2013 in accordance with its terms.

DR RON BEN-DAVID Chairperson

#### **Geographic Place Names Act 1998**

#### NOTICE OF REGISTRATION OF GEOGRAPHIC NAMES

The Registrar of Geographic Names hereby gives notice of the registration of the undermentioned place names.

#### **Road Naming:**

Change Request Number	Road Name	Locality	Proposer & Location
62197	Granada Grove	Doreen	Whittlesea City Council To extend the existing Granada Grove further north to intersect with Lacombe Boulevard.
62552	Olea Lane	Locksley	Strathbogie Shire Council The road traverses south from Avenel–Longwood Road.
62563	Coulter Lane	Wahring	Strathbogie Shire Council The road traverses south east from Wahring–Euroa Road.
62564	Preston Lane	Wahring	Strathbogie Shire Council The road traverses east from Browns Road.
62565	Baker Lane	Avenel	Strathbogie Shire Council The road traverses south from Upton Road.
62566	Beacon Lane	Locksley	Strathbogie Shire Council The road traverses north from Nagambie–Locksley Road.
62568	Daniher Lane	Miepoll	Strathbogie Shire Council The road traverses east from Arcadia Two Chain Road.
62570	Library Lane	Euroa	Strathbogie Shire Council The road traverses north east from McGuinness Street.
62719	Gundog Lane	Belmont & Breakwater	Greater Geelong City Council Formerly known as part Breakwater Road. The road traverses west from Tucker Street.
63116	Watford Avenue	Cranbourne West	Casey City Council Formerly known as Raffles Avenue. The road traverses east from Elmsford Crescent.
N/A	Peninsula Link Freeway	Carrum Downs Frankston North Frankston Frankston South Langwarrin Langwarrin South Baxter Moorooduc Mount Martha	Linking Melbourne Authority Commencing at the interchange of East Link and the Mornington Peninsula Freeway in Carrum Downs, traversing south for 25 kilometres, and terminating at the Mornington Peninsula Freeway in Mount Martha.

#### **Feature Naming:**

Place Name	Naming Authority & Location
Stephens Creek	Macedon Ranges Shire Council Commences within Lot 1 CP1623170 on the eastern slope of Mount Gisborne then in a generally north-north east direction travels for a distance of 5.2 kilometres to form a confluence with Jacksons Creek at Lot 1 TP95226 downstream of the Calder Freeway. For further details see map at www.dse.vic.gov.au/namingplaces
Nappers Corner	Wellington Shire Council (Long-standing name) At the intersection of Princes Highway, Myrtlebank Road and Bengworden Road, Sale.

Office of Geographic Names Land Victoria 570 Bourke Street Melbourne 3000

> JOHN E. TULLOCH Registrar of Geographic Names

### Land Acquisition and Compensation Act 1986

FORM 7

S. 21(a) Reg. 16

#### Notice of Acquisition

Compulsory Acquisition of Interest in Land

The Roads Corporation (VicRoads), declares that by this notice it acquires the following interest in the land described as part of Lot 1 on Title Plan 224908H (formerly known as part of Crown Allotment 31) and part of Lot 1 on Title Plan 884982K (formerly known as part of Crown Allotment 60A), Parish of Carrajung, comprising 4773 square metres and being part of the land described in Certificate of Title Volume 08271 Folio 581 and part of the land described in Certificate of Title Volume 06103 Folio 513, shown as Parcels 20 and 21 on Survey Plan 22865.

**Interest Acquired**: That of Grand Ridge Plantations Pty Ltd (formerly known as A.P.M Forests Pty Ltd) and all other interests.

Published with the authority of VicRoads.

For and on behalf of VicRoads

Signed NATALIE LAWLOR

Name Natalie Lawlor Dated 31 October 2013

#### Land Acquisition and Compensation Act 1986 FORM 7

S. 21(a) Reg. 16

#### Notice of Acquisition

#### Compulsory Acquisition of Interest in Land

The Roads Corporation (VicRoads), declares that by this notice it acquires the following interest in the land described as part of Lot 1 on Title Plan 180126F, Parish of Carrajung, comprising 7453 square metres and being part of the land described in Certificate of Title Volume 09374 Folio 594, shown as Parcel 1 on Survey Plan 22864.

Interest Acquired: That of Eaglevale Investments (Vic) Pty Ltd and all other interests.

Published with the authority of VicRoads.

For and on behalf of VicRoads Signed NATALIE LAWLOR Name Natalie Lawlor

Dated 31 October 2013

#### Petroleum Act 1998

## NOTICE IN ACCORDANCE WITH SECTION 122 FOR THE GRANT OF AN EXPLORATION PERMIT

Exploration Permit: PEP150

Grant Date: 27 August 2013

Permit Holder(s): Origin Energy Resources Limited and Mawson Petroleum Pty

Limited

Description of Area: 3212 km<sup>2</sup> over the townships of Heywood and Macarthur

Reason for Grant: Ranked the highest as to the merit of the work program and the

likelihood of the work program being carried out.

#### Work Program:

Year	Year Start	Year End	Work Program	Indicative Expenditure
1	26 Aug 2013	25 Aug 2014	50 km of 2D seismic and PSDM studies	\$225,000
2	26 Aug 2014	25 Aug 2015	One well	\$700,000
3	26 Aug 2015	25 Aug 2016	Geological and geophysical studies	\$50,000
4	26 Aug 2016	25 Aug 2017	50 km 2D seismic	\$225,000
5	26 Aug 2017	25 Aug 2018	One well	\$700,000
		,	TOTAL	\$1,900,000

Dated 24 October 2013

DAVID BOOTHROYD

Manager Earth Resources Tenements

Delegate of the Minister

#### Petroleum Act 1998

NOTICE IN ACCORDANCE WITH SECTION 122 FOR THE GRANT OF AN EXPLORATION PERMIT

Exploration Permit: PEP171

Grant Date: 27 August 2013

Permit Holder(s): Beach Energy Limited & Somerton Energy Pty Limited

Description of Area: 1973.85 km<sup>2</sup> over the township of Casterton

Reason for Grant: Ranked the highest as to the merit of the work program and the

likelihood of the work program being carried out.

#### Work Program:

Year	Year Start	Year End	Work Program	Indicative Expenditure
1	26 Aug 2013	25 Aug 2014	Geological and geophysical studies. Prospectivity evaluation and reprocess existing seismic data	\$175,000
2	26 Aug 2014	25 Aug 2015	Shoot 100 km <sup>2</sup> 3D seismic survey	\$2,200,000
3	26 Aug 2015	25 Aug 2016	Integration of seismic data with geological and geophysical studies	\$6,000,000
			Drill one (1) exploration well	
			Engineering studies and artificial fracture stimulation	
4	26 Aug 2016	25 Aug 2017	Geological, geophysical and engineering studies	\$500,000
5	26 Aug 2017	25 Aug 2018	Drill one (1) well	\$5,000,000
			Geological, geophysical and engineering studies	
			TOTAL	\$13,875,000

Dated 24 October 2013

DAVID BOOTHROYD Manager Earth Resources Tenements Delegate of the Minister

#### Petroleum Act 1998

## NOTICE IN ACCORDANCE WITH SECTION 122 FOR THE GRANT OF AN EXPLORATION PERMIT

Exploration Permit: PEP175

Grant Date: 18 April 2013

Permit Holder(s): Bass Strait Oil Company Limited

Description of Area: 1419 km2 over the townships of Hawkesdale and Woolsthorpe

Reason for Grant: Ranked the highest as to the merit of the work program and the

likelihood of the work program being carried out.

#### Work Program:

Year	Year Start	Year End	Work Program	Indicative Expenditure
1	18 Apr 2013	17 Apr 2014	Data Acquisition Mapping Evaluate Leads Prospectivity Evaluation	\$250,000
2	18 Apr 2014	17 Apr 2015	Prepare for Seismic Acquisition/ Seismic Reprocessing as required	\$350,000
3	18 Apr 2015	17 Apr 2016	Acquire, Process and Interpret 150 km 2D (or 3D equivalent)	\$750,000
4	18 Apr 2016	17 Apr 2017	Drill one well	\$3,500,000

Year	Year Start	Year End	Work Program	Indicative Expenditure
5	18 Apr 2017	17 Apr 2018	Re-assessment of tenement and preparation of drilling for possible extension	\$250,000
			TOTAL	\$5,100,000

Dated 24 October 2013

DAVID BOOTHROYD Manager Earth Resources Tenements Delegate of the Minister

#### Road Safety Act 1986

DECLARATION UNDER SECTION 99B(4) IN RELATION TO NON-ROAD ACTIVITIES IN GEELONG FOR THE RUN GEELONG ON SUNDAY 17 NOVEMBER 2013

#### 1. Purpose

The purpose of this Declaration is to exempt participants in the Run Geelong from specified provisions of the **Road Safety Act 1986** and regulations under that Act with respect to the Event, which is a non-road activity to be conducted on roads listed in Table 2 on Sunday 17 November 2013.

#### 2. Authorising provision

This notice is made under section 99B(4) of the **Road Safety Act 1986**. Section 99B(4) provides that the Minister may, on the application of a person proposing to conduct a non-road activity on a highway, by notice published in the Government Gazette, declare that specified provisions of the **Road Safety Act 1986** and of the regulations made under that Act do not apply with respect to the non-road activity specified in the notice during the period specified in the notice.

#### 3. Commencement

This notice takes effect on Sunday 17 November 2013 at 6.00 am.

#### 4. Expiry

This notice expires on Sunday 17 November 2013 at 11.00 am.

#### 5. Definitions

In this notice, unless the context or subject-matter otherwise requires –

- (a) 'Event' means the Run Geelong, to be held on 17 November 2013; and
- (b) 'Participants' means participants in the Event, including officers, members and authorised agents of Rapid Ascent, whose presence is reasonably required to ensure the safe conduct of the Event.

#### 6. Declaration

I, Peter Todd as delegate of the Minister for Roads, under section 99B(4) of the **Road Safety Act 1986** declare that the provisions of the **Road Safety Act 1986** and regulations specified in Table 1 do not apply to Participants engaged in activities forming part of the Event on the highway specified in column 1 of Table 2 on the date and during the period specified in column 2 of Table 2.

## Table 1 Provisions of the Road Safety Act 1986 and regulations under that Act that do not apply to participants in the Event

#### **Road Safety Road Rules 2009**

Rule 230	Crossing a road – General
Rule 231	Crossing a road at pedestrian lights
Rule 232	Crossing a road at traffic lights
Rule 238	Pedestrians travelling along a road (except in or on a wheeled recreational device or toy

#### Table 2

Column 1 Highway	Column 2 Date and time
Western Beach Road between Moorabool Street and The Esplanade The Esplanade between Western Beach Road and Wattletree Road Wattletree Road between The Esplanade and Melbourne Road Service Lane Melbourne Road Service Lane between Wattletree Road and Drumcondra Avenue Drumcondra Avenue Drumcondra Avenue and Glenleith Avenue Beach Parade between Drumcondra Avenue and Glenleith Avenue Glenleith Avenue between Beach Parade and Midland Highway (Church Street) Midland Highway (Church Street) between Glenleith Avenue and Pakington Street Pakington Street between Midland Highway (Church Street) and O'Connell Street between Pakington Street and Madden Avenue Madden Avenue between O'Connell Street and Corio-Waurn Ponds Road (Latrobe Terrace) Corio-Waurn Ponds Road (Latrobe Terrace) between Madden Avenue and Brougham Street Brougham Street between Corio-Waurn ponds Road (Latrobe Terrace) and Mercer Street Mercer Street between Mercer Street and Moorabool Street Moorabool Street and Moorabool Street Myers Street between Moorabool Street and Bellerine Street Mercer Street between Moorabool Street and Bellerine Street Mercer Street between Moorabool Street and Bellerine Street Mercer Street between Moorabool Street and Bellerine Street Moorabool Street between Eastern Beach Road and Myers Street Mercer Street between Moorabool Street and Bellerine Street Moorabool Street between Moorabool Street and Bellerine Street Mercer Street between Moorabool Street and Bellerine Street Moorabool Street between Moorabool Street and Hearne Parade Podbury Crescent, Upper Hearne Parade Upper Eastern Beach Road between Garden Street and Bellerine Street Eastern Beach Road between Bellerine Street and Street and Bellerine	Sunday 17 November 2013 between 6.00 am and 11.00 am
L	

Dated 18 October 2013

PETER TODD Acting Chief Executive Roads Corporation Delegate Of The Minister For Roads

#### ARARAT PLANNING SCHEME

Notice of Approval of Amendment

Amendment C27

The Minister for Planning has approved Amendment C27 to the Ararat Planning Scheme.

The Amendment comes into operation on the date this notice is published in the Government Gazette.

The Amendment applies the Public Acquisition Overlay Schedule 1 and amends the Schedules to Clause 52.03 and 81.01 to incorporate the 'Western Highway Project: Section 2 – Beaufort to Ararat Incorporated Document, July 2013' into the Ararat Planning Scheme to facilitate duplication of the Western Highway between Beaufort and Ararat.

A copy of the Amendment can be inspected, free of charge, at the Department of Transport, Planning and Local Infrastructure website at www.dpcd.vic.gov.au/planning/publicinspection and free of charge, during office hours, at the offices of the Ararat Rural City Council, Corner Vincent and High Street, Ararat.

JOHN PHILLIPS
Director
Planning and Building Systems
Department of Transport, Planning and Local Infrastructure

#### Planning and Environment Act 1987

BANYULE PLANNING SCHEME Notice of Approval of Amendment Amendment C97

The Minister for Planning has approved Amendment C97 to the Banyule Planning Scheme.

The Amendment comes into operation on the date this notice is published in the Government Gazette.

The Amendment extends the expiry date of the interim Vegetation Protection Overlay – Schedule 5 until 31 May 2014.

A copy of the Amendment can be inspected, free of charge, at the Department of Transport, Planning and Local Infrastructure website at www.dpcd.vic.gov.au/planning/publicinspection and free of charge, during office hours, at the offices of the Banyule City Council at the Rosanna Service Centre, 44 Turnham Avenue, Rosanna, the Greensborough Service Centre, 9–13 Flintoff Street, Greensborough, and the Ivanhoe Service Centre, 275 Upper Heidelberg Road, Ivanhoe.

JOHN PHILLIPS
Director
Planning and Building Systems
Department of Transport, Planning and Local Infrastructure

#### BOROONDARA PLANNING SCHEME

Notice of Approval of Amendment Amendment C158

The Minister for Planning has approved Amendment C158 to the Boroondara Planning Scheme.

The Amendment comes into operation on the date this notice is published in the Government Gazette.

The Amendment updates the Local Heritage Policy to provide guidance in matters that are not currently covered by the policy, and to provide addition guidance in matters that are not covered in sufficient detail.

A copy of the Amendment can be inspected, free of charge, at the Department of Transport, Planning and Local Infrastructure website at www.dpcd.vic.gov.au/planning/publicinspection and free of charge, during office hours, at the offices of the Boroondara City Council, 8 Inglesby Road, Camberwell.

JOHN PHILLIPS
Director
Planning and Building Systems
Department of Transport, Planning and Local Infrastructure

#### Planning and Environment Act 1987

#### BOROONDARA PLANNING SCHEME

Notice of Approval of Amendment Amendment C187

The Minister for Planning has approved Amendment C187 to the Boroondara Planning Scheme.

The Amendment comes into operation on the date this notice is published in the Government Gazette.

The Amendment extends the expiry date of HO573, HO578 and HO579 to 31 July 2014.

A copy of the Amendment can be inspected, free of charge, at the Department of Transport, Planning and Local Infrastructure website at www.dpcd.vic.gov.au/planning/publicinspection and free of charge, during office hours, at the offices of the Boroondara City Council, 8 Inglesby Road, Camberwell, Victoria 3124.

JOHN PHILLIPS
Director
Planning and Building Systems
Department of Transport, Planning and Local Infrastructure

#### CORANGAMITE PLANNING SCHEME

Notice of Approval of Amendment Amendment C31

The Minister for Planning has approved Amendment C31 to the Corangamite Planning Scheme.

The Amendment comes into operation on the date this notice is published in the Government Gazette.

The Amendment rezones land at 29–31 Morris Street, Port Campbell, to part Mixed Use Zone and part Public Use Zone Schedule 6, deletes the Design and Development Overlay Schedules (DDO2 and DDO3) from most of the land and applies DDO2 to part of the land. The Amendment also rezones part of 18 Tregea Street, Port Campbell (Allotment 9B) to Mixed Use Zone, deletes DDO3 and applies DDO2 to Allotment 9B, and rezones 30 Morris Street, Port Campbell (Allotment 2008) to Public Conservation and Resource Zone.

The Minister has granted the following permit under Division Five Part Four of the Act:

Permit No.	Description of land
2012/176	29–31 Morris Street, Port Campbell

A copy of the Amendment and permit can be inspected, free of charge, at the Department of Transport, Planning and Local Infrastructure website at www.dpcd.vic.gov.au/planning/publicinspection and free of charge, during office hours, at the offices of the Corangamite Shire Council, 181 Manifold Street, Camperdown.

JOHN PHILLIPS
Director
Planning and Building Systems
Department of Transport, Planning and Local Infrastructure

#### Planning and Environment Act 1987

#### GREATER GEELONG PLANNING SCHEME

Notice of Approval of Amendment Amendment C286

The Minister for Planning has approved Amendment C286 to the Greater Geelong Planning Scheme.

The Amendment comes into operation on the date this notice is published in the Government Gazette

The Amendment introduces Schedule 15 to the Special Use Zone (SUZ15) – Private Education Centre to the planning scheme and rezones land at 105 Creamery Road and part of 65 Creamery Road, Bell Post Hill to SUZ15.

The Minister has granted the following permit(s) under Division 5 Part 4 of the Act:

Permit No.	Description of land
1304–2012	65 and 105 Creamery Road, Bell Post Hill

A copy of the Amendment and permit/s can be inspected, free of charge, at the Department of Transport, Planning and Local Infrastructure website at www.dpcd.vic.gov.au/planning/publicinspection and free of charge, during office hours, at the offices of the City of Greater Geelong Council, 100 Brougham Street, Geelong, Victoria 3220.

JOHN PHILLIPS

Director

Planning and Building Systems

Department of Transport, Planning and Local Infrastructure

#### MANNINGHAM PLANNING SCHEME

Notice of Approval of Amendment Amendment C99

The Minister for Planning has approved Amendment C99 to the Manningham Planning Scheme.

The Amendment comes into operation on the date this notice is published in the Government Gazette.

The Amendment rezones 7 Huggins Road, Donvale, from a Public Park and Recreation Zone to a Residential 1 Zone and removes redundant Public Acquisition Overlays from 249 Templestowe Road, Templestowe Lower, 95–99 Fitzsimons Lane, Templestowe, and 15–17 Homestead Road, Templestowe.

A copy of the Amendment can be inspected, free of charge, at the Department of Transport, Planning and Local Infrastructure website at www.dpcd.vic.gov.au/planning/publicinspection and free of charge, during office hours, at the offices of the Manningham City Council, 699 Doncaster Road. Doncaster.

JOHN PHILLIPS
Director
Planning and Building Systems
Department of Transport, Planning and Local Infrastructure

#### Planning and Environment Act 1987

#### MOONEE VALLEY PLANNING SCHEME

Notice of Approval of Amendment Amendment C131

The Minister for Planning has approved Amendment C131 to the Moonee Valley Planning Scheme.

The Amendment comes into operation on the date this notice is published in the Government Gazette.

The Amendment introduces a new Local Planning Policy for Licensed Premises at Clause 22.04, makes changes to Clause 21.07 of the Municipal Strategic Statement (MSS) through the inclusion of new strategies and objectives for licensed premises and includes the Licensed Premises Policy Background Paper 2012 and Design Guidelines for Licensed Premises 2009 as reference documents in Clause 21.07-9 of the MSS.

A copy of the Amendment can be inspected, free of charge, at the Department of Transport, Planning and Local Infrastructure website at www.dpcd.vic.gov.au/planning/publicinspection and free of charge, during office hours, at the offices of the Moonee Valley City Council, Moonee Valley Civic Centre, 9 Kellaway Avenue, Moonee Ponds.

JOHN PHILLIPS
Director
Planning and Building Systems
Department of Transport, Planning and Local Infrastructure

#### Planning and Environment Act 1987

#### MOONEE VALLEY PLANNING SCHEME

Notice of Approval of Amendment Amendment C135

The Minister for Planning has approved Amendment C135 to the Moonee Valley Planning Scheme.

The Amendment comes into operation on the date this notice is published in the Government Gazette.

The Amendment deletes Schedule 1 to Clause 43.04 which applies to part of the Moonee Ponds Activity Area. The Amendment also updates Clause 61.03 to the Moonee Valley Planning Scheme and deletes the corresponding overlay map.

A copy of the Amendment can be inspected, free of charge, at the Department of Transport, Planning and Local Infrastructure website at www.dpcd.vic.gov.au/planning/publicinspection and free of charge, during office hours, at the offices of the Moonee Valley City Council, Civic Centre, 9 Kellaway Avenue. Moonee Ponds.

JOHN PHILLIPS
Director
Planning and Building Systems
Department of Transport, Planning and Local Infrastructure

#### Planning and Environment Act 1987

PYRENEES PLANNING SCHEME Notice of Approval of Amendment Amendment C37

The Minister for Planning has approved Amendment C37 to the Pyrenees Planning Scheme.

The Amendment comes into operation on the date this notice is published in the Government Gazette.

The Amendment applies the Public Acquisition Overlay Schedule 1 and amends the Schedules to Clause 52.03 and 81.01 to incorporate the 'Western Highway Project: Section 2 – Beaufort to Ararat Incorporated Document, July 2013' into the Pyrenees Planning Scheme to facilitate duplication of the Western Highway between Beaufort and Ararat.

A copy of the Amendment can be inspected, free of charge, at the Department of Transport, Planning and Local Infrastructure website at www.dpcd.vic.gov.au/planning/publicinspection and free of charge, during office hours, at the offices of the Pyrenees Shire Council, 5 Lawrence Street, Beaufort.

JOHN PHILLIPS
Director
Planning and Building Systems
Department of Transport, Planning and Local Infrastructure

# Planning and Environment Act 1987

#### STRATHBOGIE PLANNING SCHEME

Notice of Approval of Amendment
Amendment C57

The Minister for Planning has approved Amendment C57 to the Strathbogie Planning Scheme.

The Amendment comes into operation on the date this notice is published in the Government Gazette.

The Amendment rezones 58–64 Brock Street, Euroa, from Public Use Zone 7 (Other Public Use) to Residential 1 Zone.

A copy of the Amendment can be inspected, free of charge, at the Department of Transport, Planning and Local Infrastructure website at www.dpcd.vic.gov.au/planning/publicinspection and free of charge, during office hours, at the offices of the Strathbogie Shire Council, 109A Binney Street, Euroa.

JOHN PHILLIPS
Director
Planning and Building Systems
Department of Transport, Planning and Local Infrastructure

# Planning and Environment Act 1987

#### WYNDHAM PLANNING SCHEME

Notice of Approval of Amendment

Amendment C184

The Minister for Planning has approved Amendment C184 to Wyndham Planning Scheme.

The Amendment comes into operation on the date this notice is published in the Government Gazette.

The Amendment makes changes which affect land on Tarneit Road, Sayers Road and Bethany Road, Hoppers Crossing.

The Amendment applies an interim Design and Development Overlay Schedule 9 (DDO9) to the affected land to apply design requirements, including a 20 metre front setback to enable the future construction of a service road. The expiry date for DDO9 is 1 December 2014.

A copy of the Amendment can be inspected, free of charge, at the Department of Transport, Planning and Local Infrastructure website at www.dpcd.vic.gov.au/planning/publicinspection and free of charge, during office hours, at the offices of the Wyndham City Council, Civic Centre, 45 Princes Highway, Werribee.

JOHN PHILLIPS
Director
Planning and Building Systems
Department of Transport, Planning and Local Infrastructure

#### ORDERS IN COUNCIL

#### Crown Land (Reserves) Act 1978

MELBOURNE PARKS AND GARDENS (JOINT TRUSTEE RESERVES)
(AMENDMENT) REGULATIONS NO. 2/2013

Order in Council

The Governor in Council, under section 13 of the Crown Land (Reserves) Act 1978, being satisfied that there are special reasons justifying the Regulations, approves the making of the following Regulations by the Minister for Environment and Climate Change and the Melbourne City Council as Joint Trustees of Carlton Gardens.

Dated 29 October 2013

Responsible Minister

RYAN SMITH

Minister for Environment and Climate Change

YVETTE CARISBROOKE Clerk of the Executive Council

#### Crown Land (Reserves) Act 1978

MELBOURNE PARKS AND GARDENS (JOINT TRUSTEE RESERVES) (AMENDMENT) REGULATIONS NO. 2/2013

The Minister for Environment and Climate Change and the Melbourne City Council make the following Regulations:

#### 1. Title

These Regulations may be cited as the Melbourne Parks and Gardens (Joint Trustee Reserves) (Amendment) Regulations No. 2/2013.

#### 2. Objective

The objective of these Regulations is to amend the Melbourne Parks and Gardens (Joint Trustee Reserves) Regulations 1994<sup>1</sup> to increase the entrance fee by \$2.00 to \$27.00 per person for entry into the Melbourne International Flower and Garden Show held in the Carlton Gardens.

#### 3. Authorising provision

These Regulations are made under section 13 of the Crown Land (Reserves) Act 1978.

#### 4. Commencement

These Regulations come into operation on the day that they are published in the Government Gazette.

#### 5. Amendment to Regulation 19

In regulation 19(2) of the Melbourne Parks and Gardens (Joint Trustee Reserves) Regulations 1994, for '\$25.00' substitute '\$27.00'.

<sup>1</sup>The Melbourne Parks and Gardens (Joint Trustee Reserves) Regulations 1994 published in the Government Gazette on 12 January 1995 (pages 94–102) and subsequent amendments published in the Government Gazettes of 5 March 1996 (S17 pages 2–3), 16 April 1996 (S37 pages 1–2), 15 January 1997 (S5 page 1), 26 November 1998 (S138 page 1), 20 December 2001 (page 3264), 2 April 2002 (S56 page 1), 30 March 2006 (S98 page 1), 24 January 2008 (page 177), Special Gazette (S92 21 March 2012). Special Gazette (S104 27 March 2012) and 31 January 2013 (page 207).

THE HON RYAN SMITH MP

Minister for Environment and Climate Change

GEOFF LAWLER Acting Chief Executive Officer as delegate for and on behalf of MELBOURNE CITY COUNCIL

#### **Education and Training Reform Act 2006**

# APPOINTMENT OF CHAIRPERSON TO THE ADULT MULTICULTURAL EDUCATION SERVICES BOARD

Order in Council

The Governor in Council under clause 13 of the Constitution of Adult Multicultural Education Services Order 2013, dated 3 September 2013 (made pursuant to section 33.3.28 of the **Education and Training Reform Act 2006** (the Act)), and in accordance with section 3.3.33(1)(a) and clause 2(1) of Schedule 2 of the Act, appoints Graham Sherry as Chairperson of the Adult Multicultural Education Services Board.

The terms and conditions of the appointment are contained in the attached Schedule.

Dated 29 October 2013

Responsible Minister:

THE HON. PETER HALL, MLC Minister for Higher Education and Skills

Minister responsible for the Teaching Profession

YVETTE CARISBROOKE Clerk of the Executive Council

#### **Education and Training Reform Act 2006**

APPOINTMENT OF CHAIRPERSON TO THE ADULT MULTICULTUAL EDUCATION SERVICES BOARD SCHEDULE TO THE ORDER IN COUNCIL

#### 1. Appointment Arrangements

The appointment is part-time.

#### 2. Period of Appointment

The period of appointment is from 1 November 2013 to 21 September 2016 (both dates inclusive).

#### 3. Duties and responsibilities of the position

Under section 3.3.30 of the Act, functions of the AMES Board include ensuring AMES is managed efficiently and effectively through the development and implementation of, and operational compliance with, strategic and operational plans and statements of corporate intent. It should determine policies relating to employment of staff and develop and issue directions for the administration and management of AMES by the chief executive officer and staff. It should advise and report on AMES to the Minister and Secretary and perform other functions conferred on it by or under the Act or an Order in Council as detailed in section 3.3.30(h)(i)(ii). It may also perform any of its aforementioned functions within and outside Victoria and outside Australia.

## 4. Termination Arrangements

Clause 2(3) of Schedule 2 to the Act, stipulates that the office of a member becomes vacant if the member becomes bankrupt, is found guilty of an offence which is, or which would if committed in Victoria be, an indictable offence or is absent from 3 consecutive meetings of the Board without the leave of the Chairperson or in the case of the Chairperson without the Minister's leave.

# 5. Payment Provisions

Under clause 3(1) of Schedule 2 to the Act the members of the ACFE Board are entitled to receive the remuneration and fees that are fixed in the member's instrument of appointment or are fixed from time to time by the Governor in Council. The current remuneration for an eligible Chairperson is a sitting fee of \$438 per full day Board commitment. Mr Sherry is eligible for remuneration.

#### 6. Superannuation Obligations

Superannuation will be paid in accordance with the Commonwealth Superannuation Guarantee (Administration) Act 1992.

#### 7. Travel and Personal Expenses arrangements

Under clause 3(1) of Schedule 2 to the Act the members of the AMES Board are entitled to receive the personal and travelling expenses that are fixed in the member's instrument of appointment or are fixed from time to time by the Governor in Council. Expenses will be paid in accordance with normal public service practices.

#### 8. Leave Arrangements

There are no leave provisions for this part-time statutory position.

#### 9. Prior Service

Not applicable.

#### **Major Sporting Events Act 2009**

MAJOR SPORTING EVENT ORDER 2013, 2014, 2015, 2016 AND 2017 MELBOURNE CUP CARNIVALS

Order in Council

The Governor in Council, under section 7 of the **Major Sporting Events Act 2009** (the 'Act'), specifies each of the matters at Column 2 in Table 1 in accordance with the corresponding section of the Act in Column 1.

Table 1: Melbourne Cup Carnival events held at Flemington Racecourse				
Column 1 - Section and Description		Column 2 - Matter Specified		
8(1)(a)	Major sporting events:	Victoria Derby Day		
		Melbourne Cup Day		
		Oaks Day		
		Stakes Day		
8(1)(b)	Event venue:	Flemington Racecourse		
8(2)(b)	Event area:	The land adjacent to Flemington Racecourse and indicated as an Event Area on the plan LEGL./13-247 lodged in the Central Plan Office.		
8(2)(e)	Crowd management period:	7:00 a.m. to 12 midnight on the day of each major sporting event in the years 2013 - 2017		
8(2)(i)	Parts of the Act that apply to the major sporting events specified in this table:	Part 4 (Crowd Management)		

This Order takes effect on the day that it is published in the Government Gazette.

Dated 29 October 2013

Responsible Minister:

HUGH DELAHUNTY MP

Minister for Sport and Recreation

YVETTE CARISBROOKE Clerk of the Executive Council

# **Victorian Plantations Corporation Act 1993**

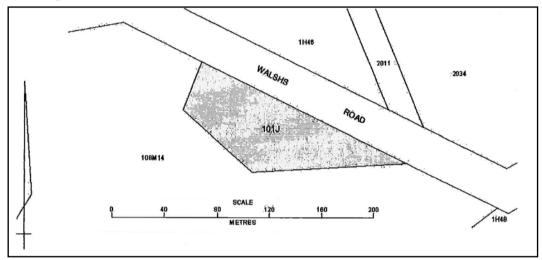
# VESTED LAND TO REVERT TO THE CROWN

#### Order in Council

The Governor in Council under section 17(2) of the **Victorian Plantations Corporation Act 1993** divests the land in the Parish of Howqua West as described in the schedule hereunder and revests the subject land in the Crown:

#### **SCHEDULE**

HOWQUA WEST - Crown Allotment 101J, Parish of Howqua West as shaded grey on the attached plan



File reference -06/3055-07

This Legislative Instrument is effective from the date on which it is published in the Government Gazette.

Dated 29 October 2013

Responsible Minister

RYAN SMITH

Minister for Environment and Climate Change

YVETTE CARISBROOKE Clerk of the Executive Council

#### Victoria Grants Commission Act 1976

#### APPOINTMENT OF MEMBERS TO THE VICTORIA GRANTS COMMISSION

Order in Council

The Governor in Council under section 3(2) of the Victoria Grants Commission Act 1976 appoints Mr Michael Ulbrick and Ms Julie Eisenbise as members of the Victoria Grants Commission from 1 November 2013 to 31 October 2016; and under section 6(1) of the Victoria Grants Commission Act 1976, determines that remuneration, travelling and other allowances are payable in accordance with the Schedule attached; and under section 6(2) of the Victoria Grants Commission Act 1976, determines that the appointees hold office in accordance with the terms and conditions contained in the Schedule attached.

Dated 22 October 2013
Responsible Minister:
JEANETTE POWELL MP
Minister for Local Government

YVETTE CARISBROOKE Clerk of the Executive Council

#### Victoria Grants Commission Act 1976

APPOINTMENT OF MEMBERS TO THE VICTORIA GRANTS COMMISSION SCHEDULE TO THE ORDER IN COUNCIL

#### 1. Appointment Arrangements

The appointment is on a part-time basis.

#### 2. Period of Appointment

1 November 2013 to 31 October 2016.

# 3. Duties and Responsibilities of the Position

Under the Victoria Grants Commission Act 1976 (the Act), the primary function of the Victoria Grants Commission (the Commission) is to allocate general revenue assistance provided by the Commonwealth Government to municipal councils in Victoria in accordance with the Local Government (Financial Assistance) Act 1995 (Cth) and the approved national distribution principles.

The responsibilities of the position include:

- the discharge of the functions, powers and duties of the Commission;
- making recommendations to the Minister with respect to the allocation of general revenue assistance among councils;
- hold public hearings in connection with the recommendations;
- receive and review written submissions from councils in connection with the recommendations:
- active participation in the determination and administration of a formula for the allocation of Commonwealth funds to councils in accordance with the National Principles under the **Local Government (Financial Assistance) Act 1995** (Cth).
- active participation in a regular programme of communication and liaison with the Victorian local government sector to ensure that the sector is fully informed as to the Commission's role and methodology and that the Commission is aware of relevant issues affecting councils and the broader community;
- participate in meetings with individual councils to explain how their grant allocations have been determined;

- attend meetings of the Commission and contribute to discussions on funding methodology;
- regularly review grant allocation formula to ensure its relevance to local government and the State's circumstances; and
- liaise with stakeholders to measure success of the funding formula.

#### 4. Termination Arrangements

Sections 7 and 8 of the Act provide for the suspension, removal, and the vacation of Office of members of the Commission.

#### 5. Payment Provisions

Remuneration is payable to eligible Commission members at a rate of \$400 per full sitting day, or \$200 per half sitting day.

Mr Michael Ulbrick and Ms Julie Eisenbise are each eligible to receive remuneration.

## 6. Superannuation Obligations

Superannuation will be paid out in accordance with the Commonwealth Superannuation Guarantee (Administration) Act 1992.

#### 7. Travel and Personal Expenses Arrangements

Travelling and other allowances for each member of the Commission are payable at a rate equal to the out of pocket expenses actually and necessarily incurred by that member in the exercise of the functions, powers, or duties of the Commission, but not exceeding the reasonable allowance expense amounts determined by the Commissioner of Taxation for the income year in which the allowance is claimed.

# 8. Leave Arrangements

Not applicable.

#### 9. Prior Service

Not applicable.

This page was left blank intentionally

# SUBORDINATE LEGISLATION ACT 1994 NOTICE THAT STATUTORY RULES ARE OBTAINABLE

Notice is hereby given under section 17(3) of the **Subordinate Legislation Act 1994** that the following Statutory Rules were first obtainable from the Victorian Government Bookshop, Level 20, 80 Collins Street, Melbourne on the date specified:

129. Statutory Rule: Charter of Human

Rights and Responsibilities (Public Authorities) Regulations 2013

Authorising Act: Charter of Human

Rights and Responsibilities Act 2006

Date first obtainable: 22 October 2013

Code A

130. Statutory Rule: Major Transport

Projects Facilitation (Notification) Regulations 2013

Authorising Act: Major Transport

Projects

Facilitation Act

2009

Date first obtainable: 22 October 2013

Code A

# PRICING FOR SPECIAL GAZETTE, PERIODICAL GAZETTE AND VICTORIAN LEGISLATION

Retail price varies according to the number of pages in each Victoria Government Special Gazette, Victoria Government Periodical Gazette and Victorian legislation. The table below sets out the prices that apply.

Price Code	No. of Pages (Including cover and blank pages)	Price*
A	1–16	\$3.90
В	17–32	\$5.85
С	33–48	\$8.00
D	49–96	\$12.60
Е	97–144	\$16.25
F	145–192	\$19.25
G	193–240	\$22.20
Н	241–288	\$23.60
I	289–352	\$26.60
J	353–416	\$31.00
K	417–480	\$35.40
L	481–544	\$41.30
M	545–608	\$47.20
N	609–672	\$52.20
О	673–736	\$59.00
P	737–820	\$65.00
#Q	821–886	\$70.70
#R	887–950	\$75.40
#S	951–1016	\$80.50
#T	1017–1080	\$85.50
#U	1081–1146	\$90.65
#V	1147–1210	\$96.00
#W	1211–1276	\$101.00
#X	1277–1340	\$106.45
#Y	1341–1406	\$111.25

Price Code	No. of Pages (Including cover and blank pages)	Price*
#Z	1407–1470	\$116.50
#ZA	1471–1536	\$122.00
#ZB	1537–1610	\$126.70
#ZC	1611–1666	\$132.00
#ZD	1667–1730	\$137.00
#ZE	1731–1796	\$142.50
#ZF	1797–1860	\$147.65
#ZG	1861–1926	\$152.50
#ZH	1927–1990	\$158.00
#ZI	1991–2056	\$163.00

<sup>\*</sup> All prices include GST # Printed as two volumes

# 

The Victoria Government Gazette is published by Blue Star Print with the authority of the Government Printer for the State of Victoria

© State of Victoria 2013

This publication is copyright. No part may be reproduced by any process except in accordance with the provisions of the Copyright Act.

Address all enquiries to the Government Printer for the State of Victoria
Level 2, 1 Macarthur Street
Melbourne 3002
Victoria Australia

How To Order				
	Mail Order	Victoria Government Gazette Level 5, 460 Bourke Street Melbourne 3000		
		PO Box 1957 Melbourne 3001		
		DX 106 Melbourne		
	Telephone	(03) 8523 4601		
FAX	Fax	(03) 9600 0478		
	email	gazette@bluestargroup.com.au		
	Retail & Mail Sales	Victoria Government Gazette Level 5, 460 Bourke Street Melbourne 3000 PO Box 1957 Melbourne 3001		
	Telephone	(03) 8523 4601		
FAX	Fax	(03) 9600 0478		
	Retail Sales	Victorian Government Bookshop Level 20, 80 Collins Street Melbourne 3000		
	Telephone	1300 366 356		
FAX	Fax	(03) 9208 3316		



Recommended Retail Price \$2.10 (includes GST)