

## Victoria Government Gazette

By Authority of Victorian Government Printer

## No. G 13 Thursday 28 March 2013

www.gazette.vic.gov.au

TABLE	OF F	PROVISIONS	
Private Advertisements Dissolution of Partnership Edge Loyalty Systems Pty Ltd Fit! Gym Health	637 637	Sales by the Sheriff Jovan Dojcinovski Steven Dojcinovski	641 642
Estates of Deceased Persons A. B. Natoli Pty	637	Government and Outer Budget Sector Agencies Notices	643
Aughtersons Charles Morgan & Associates Davis Lawyers	637 637 638 638	Orders in Council  Acts: Crown Land (Reserves);  EastLink Project;  Public Prosections	683
De Marco Lawyers Donald & Ryan Lawyers Dwyer Mahon & Robertson Goldsmiths	638 639 639	Obtainables	688
Hicks Oakley Chessell Williams John Burgess & Co. Kingston Lawyers Pty Ltd	639 639 639		
Lyttletons Margaret L. Willett Pietrzak Solicitors	639 639		
Rigby Cooke Roberts Beckwith Partners Sandhurst Trustees Limited	640 640 640		
Slater & Gordon Stidston Warren Lawyers	640 641		
The Trust Company (Legal Services) Pty Ltd T. J. Mulvany & Co. Williams Winter	641 641 641		

## **Advertisers Please Note**

As from 28 March 2013

The last Special Gazette was No. 109 dated 27 March 2013.

The last Periodical Gazette was No. 1 dated 14 June 2012.

## **How To Submit Copy**

- See our webpage www.gazette.vic.gov.au
- or contact our office on 8523 4601
   between 8.30 am and 5.30 pm Monday to Friday

## Copies of recent Special Gazettes can now be viewed at the following display cabinet:

• 1 Treasury Place, Melbourne (behind the Old Treasury Building)

## PUBLICATION OF THE VICTORIAN GOVERNMENT GAZETTE (General) EASTER WEEK 2013

#### Please Note New Deadlines for General Gazette G14/13:

The Victoria Government Gazette (General) for Easter week (G14/13) will be published on **Thursday 4 April 2013.** 

## Copy deadlines:

**Private Advertisements** 

9.30 am on Thursday 28 March 2013

Government and Outer

Budget Sector Agencies Notices

9.30 am on Tuesday 2 April 2013

## Office Hours:

The Victoria Government Gazette Office is open during normal office hours over the holiday period, i.e. 8.30 am to 5.30 pm Monday to Friday, excluding public holidays.

Where urgent gazettal is required after hours, arrangements should be made with the Government Gazette Officer on 0419 327 321.

JENNY NOAKES Government Gazette Officer

# PUBLICATION OF THE VICTORIAN GOVERNMENT GAZETTE (General) ANZAC DAY WEEK 2013 (Thursday 25 April 2013) PLEASE NOTE THE GENERAL GAZETTE G17/13

PLEASE NOTE THE GENERAL GAZETTE G17/13 WILL BE PUBLISHED ON FRIDAY 26 APRIL 2013:

The Victoria Government Gazette (General) for ANZAC week (G17/13) will be published on **FRIDAY 26 APRIL 2013**.

## Copy deadlines:

**Private Advertisements** 

9.30 am on Monday 22 April 2013

Government and Outer

**Budget Sector Agencies Notices** 

9.30 am on Tuesday 23 April 2013

## Office Hours:

The Victoria Government Gazette Office is open during normal office hours over the holiday period, i.e. 8.30 am to 5.30 pm Monday to Friday, excluding public holidays.

Where urgent gazettal is required after hours, arrangements should be made with the Government Gazette Officer on 0419 327 321.

JENNY NOAKES Government Gazette Officer

## **VICTORIA GOVERNMENT GAZETTE**

## **Subscribers and Advertisers**

## Our contact details are as follows:

Victoria Government Gazette Office Level 5, 460 Bourke Street Melbourne, Victoria 3000

PO Box 1957 Melbourne, Victoria 3001

DX 106 Melbourne

Telephone: (03) 8523 4601 Fax: (03) 9600 0478

Mobile (after hours): 0419 327 321

Email: gazette@bluestargroup.com.au Website: www.gazette.vic.gov.au

JENNY NOAKES Government Gazette Officer

## **PRIVATE ADVERTISEMENTS**

## Partnership Act 1958 (Vic.)

PARTNERSHIP BETWEEN EDGE LOYALTY SYSTEMS PTY LTD (ABN 96 138 299 288) AND BEST CONNECTIONS PTY LTD (ABN 42 093 117 554)

In accordance with the above Act, notice is hereby given on behalf of Edge Loyalty Systems Pty Ltd (ABN 96 138 299 288), of 658 Church Street, Richmond, Victoria 3121, member of the Best Restaurants of Australia partnership (to the extent that the parties were in a partnership) which hitherto carried on a Gift Card business, that the partnership was dissolved on 3 March 2013.

Dated 20 March 2013

This notice was inserted by HOLDING REDLICH LAWYERS, Level 8, 555 Bourke Street, Melbourne 3000, on behalf of Edge Loyalty Systems Pty Ltd.

### DISSOLUTION OF PARTNERSHIP

To whom it may concern, the partnership known as Fit! Gym Health, between Fit! Gym Narre Warren Pty Ltd (ACN 153 915 096) as trustee for the David Flanagan Trading Trust No. 3 and Fitbiz Australia Pty Ltd (ACN 161 243 894) as trustee for the Altamura Family Trust, which operated from premises at Ground Floor, 361 Nepean Highway, Parkdale, Victoria 3195, was dissolved on 19 March 2013.

RICHMOND & BENNISON, lawyers, 493 Main Street, Mordialloc 3195, Ph: 9580 8311.

Re: PASQUALE DE SANCTIS, late of 50 Brougham Street, Kew, Victoria, retired machine operator, deceased.

Creditors, next-of-kin and others having claims in respect of the estate of the deceased, who died on 10 December 2012, are required by the trustee, Mario Angelucci, to send particulars to the trustee, care of the undermentioned solicitors, by a date not later than two months from the date of publication hereof, after which date the trustee may convey or distribute the assets, having regard only to the claims of which he has notice.

A. B. NATOLI PTY, solicitors, 24 Cotham Road, Kew, 3101.

Re: EDITH GEORGINA HUMPHRYS, late of Olivet Nursing Home, Rupert Street, Ringwood, deceased.

Creditors, next-of-kin and others having claims in respect of the estate of the deceased, who died on 22 October 2012, are required by the trustee, Paul Morris Natoli, to send particulars to the trustee, care of the undermentioned solicitors, by a date not later than two months from the date of publication hereof, after which date the trustee may convey or distribute the assets, having regard only to the claims of which he has notice.

A. B. NATOLI PTY, solicitors, 24 Cotham Road, Kew 3101.

RODERICK BARRY GADSDEN, late of Coogee Aged Care Facility, 7 Coogee Street, Boronia, Victoria, butcher, deceased.

Creditors, next-of-kin and others having claims in respect of the estate of the abovenamed deceased, who died on 24 June 2012, are required by the executor, Shane Barry Gadsden, care of Messrs Aughtersons, 267 Maroondah Highway, Ringwood, Victoria, to send particulars thereof to him, care of the Office of Messrs Aughtersons, 267 Maroondah Highway, Ringwood, Victoria, within sixty days from the date of publication of this notice, after which the executor will distribute the estate, having regard only to claims of which he has notice.

AUGHTERSONS, solicitors, 267 Maroondah Highway, Ringwood, Victoria 3134.

CHEE WAI LEE, late of 8 Felicia Grove, Forest Hill, in the State of Victoria, draftsman.

Creditors, next-of-kin and all others having claims in respect of the deceased, who died on 31 January 2012, are required by the executor, Dr Sam Wu, care of Charles Morgan & Associates of 164 Myrtle Street, Myrtleford, in the State of Victoria, to send particulars of such claims to the said executor by the date 2 months after the date of this advertisement, after which date the executor will distribute the assets, having regard only to the claims of which he has notice.

CHARLES MORGAN & ASSOCIATES, 164 Myrtle Street, PO Box 255, Myrtleford, Victoria 3737, Tel. (03) 5752 1280, Fax. (03) 5752 1286.

BRUCE MAXWELL LE GASSICK, late of 426 Albert Street, Brunswick, in the State of Victoria, bricklayer.

Creditors, next-of-kin and all others having claims in respect of the deceased, who died on 2 September 2012, are required by the executors, Jacqueline Maree Cerini, Nicole Suzanne Le Gassick and Charles Robert Conwy Morgan, all of 164 Myrtle Street, Myrtleford, in the State of Victoria, to send particulars of such claims to the said executors by the date 2 months after the date of this advertisement, after which date the executors will distribute the assets, having regard only to the claims of which they have notice.

CHARLES MORGAN & ASSOCIATES, 164 Myrtle Street, Myrtleford, Victoria 3737, Tel. (03) 5752 1280, Fax. (03) 5752 1286.

## Re: LALOMA DE SILVA DEEGAN, deceased.

Creditors, next-of-kin and others having claims in respect of the estate of the deceased, who died on 14 August 2012, are required by the trustee, John Peter Deegan, to send particulars to the trustee, care of Davis Lawyers, PO Box 1169, Melbourne, Victoria 3001, by 4 June 2013, after which date the trustee may convey or distribute the assets, having regard only to the claims of which the trustee has notice.

DAVIS LAWYERS, lawyers, Level 15, 200 Queen Street, Melbourne 3000.

Re: RONALD KEITH AUCHETTL, late of 201 Fifth Avenue, Eden Park, Victoria, retired trade teacher, deceased.

Creditors, next-of-kin and others having claims in respect of the estate of the deceased, who died on 3 December 2012, are required by the trustee, Lynette Grace Auchettl, to send particulars to the trustee, care of the undermentioned solicitors, within sixty days from the publication hereof, after which date the trustee may convey or distribute the assets, having regard only to the claims of which the trustee has notice.

DE MARCO LAWYERS, 794A Pascoe Vale Road, Glenroy 3046.

Re: MARJORIE EMMA JOHNSON, late of Colton Close Nursing Home, 19 York Street, Glenroy, Victoria, domestic duties, deceased.

Creditors, next-of-kin and others having claims in respect of the estate of the deceased, who died on 26 November 2012, are required by the trustee, Jill Maree Cook, to send particulars to the trustee, care of the undermentioned solicitors, within sixty days from the publication hereof, after which date the trustee may convey or distribute the assets, having regard only to the claims of which the trustee has notice.

DE MARCO LAWYERS, 794A Pascoe Vale Road, Glenroy 3046.

Re: NATALE PIRRONE, late of 7 Lewis Street, Glenroy, Victoria, pensioner, deceased.

Creditors, next-of-kin and others having claims in respect of the estate of the deceased, who died on 10 January 2013, are required by the trustees, Sebastiana Cavuoto and Vincent John Pirrone, to send particulars to the trustees, care of the undermentioned solicitors, within sixty days from the publication hereof, after which date the trustees may convey or distribute the assets, having regard only to the claims of which the trustees have notice.

DE MARCO LAWYERS, 794A Pascoe Vale Road, Glenroy 3046.

## Re: MABEL ISOBEL WILSON, deceased.

Creditors, next-of-kin and others having claims in respect of the estate of MABEL ISOBEL WILSON, late of 62 Bath Road, Glen Iris, Victoria, retired, deceased, who died on 27 September 2012, are required by the executor to send particulars of their claim to him, care of the undermentioned solicitors, by 13 September 2013, after which date the said executor will distribute the assets of the deceased, having regard only to the claims of which he then shall have notice.

DONALD & RYAN LAWYERS, solicitors, 304 High Street, Kew 3101.

## Re: Estate of WILLIAM CHARLES RUMBOLD, deceased.

Creditors, next-of-kin or others having claims in respect of the estate of WILLIAM CHARLES RUMBOLD, late of 2130 Boort–Kerang Road, Leaghur, Victoria, farmer, deceased, who died on 1 February 2012, are to send particulars of their claim to the executors,

care of the undermentioned legal practitioners, by 3 June 2013, after which the executors will distribute the assets, having regard only to the claims of which they then have notice.

DWYER MAHON & ROBERTSON, legal practitioners, Beveridge Dome, 194–208 Beveridge Street, Swan Hill 3585.

PETER HYNEK FOSTER, late of 131 Richmond Terrace, Richmond, in the State of Victoria, deceased.

Creditors, next-of-kin and others having claims in respect of the estate of the deceased, who died on 31 August 2012, are required by the executor, Anthony Peter Foster, to send particulars to him, care of the undermentioned solicitors, by 18 June 2013, after which date the executor may convey or distribute the assets, having regard only to the claims of which he then has notice.

GOLDSMITHS, lawyers, 613 King Street, West Melbourne 3003.

## Re: Estate PATRICIA ELIZABETH HUGHES.

Creditors, next-of-kin and others having claims against the estate of PATRICIA ELIZABETH HUGHES, late of 417 Ferntree Gully Road, Notting Hill, Victoria, retired nurse, deceased, who died on 18 January 2012, are requested to send particulars of their claims to the executor, care of the undermentioned lawyers, by Monday 27 May 2013, after which date he will distribute the assets, having regard only to the claims of which he then has notice.

HICKS OAKLEY CHESSELL WILLIAMS, The Central 1, Level 2, Suite 17, 1 Ricketts Road, Mount Waverley 3149.

Re: FLORENCE EUNICE WALKER, late of 123–127 Whalley Drive, Wheelers Hill, Victoria, widow, deceased.

Creditors, next-of-kin and others having claims in respect of the estate of the deceased, who died on 17 September 2012, are requested by the trustees to send particulars of their claim to the trustees, at the office of the trustees' solicitors, John Burgess & Co., solicitors, 255 Springvale Road, Springvale, Victoria 3171, by 3 June 2013, after which date the trustees may convey or distribute the assets, having regard only to the claims of which the trustees have notice.

Re: FRANCIS NOEL BARWICK, late of 129 Coleman Parade, Glen Waverley, Victoria, retired, deceased.

Creditors, next-of-kin and others having claims in respect of the estate of FRANCIS NOEL BARWICK, deceased, who died on 14 August 2012, are required by the trustee to send particulars of their claim to the undermentioned firm by 31 May 2013, after which date the trustee will convey or distribute assets, having regard only to the claims of which he then has notice.

KINGSTON LAWYERS PTY LTD, solicitors, 8 Station Road, Cheltenham, Victoria 3192.

HEDWIG BUNGE, late of 16 Aurora Court, Springvale South, Victoria, retired factory worker, deceased.

Creditors, next-of-kin and others having claims in respect of the estate of the deceased, who died on 26 January 2013, are required by the executor, Carl Joachim Bunge, to send particulars to him, care of the undermentioned solicitors, by a date not later than two months from the date of publication hereof, after which date the executor may convey or distribute the assets, having regard only to the claims of which he then has notice.

LYTTLETONS, solicitors, 53 Marcus Road, Dingley 3172.

Re: Estate of RACHEL COOKE, late of 368 Myers Street, East Geelong, in the State of Victoria, office worker, deceased.

Creditors, next-of-kin and others having claims in respect of the estate of the deceased, who died on 15 October 2012, are required by the trustees, Ian David Cooke, Stephanie Speight and Linda Aldridge, to send particulars to the trustees, in care of the undersigned, by 29 May 2013, after which date the trustees may convey or distribute the assets, having regard only to the claims of which the trustees have notice.

MARGARET L. WILLETT, lawyer, PO Box 2196, Spotswood, Victoria 3015.

Creditors, next-of-kin and others having claims in respect to the estate of STANISLAW BARTCZAK, late of 322 Corrigan Road, Keysborough, Victoria, machine operator,

deceased, who died on 16 February 2013, are required to send particulars of such claims to the administrator, care of the undermentioned solicitors, by 27 May 2013, after which date the administrator will convey or distribute the assets, having regard only to the claims of which the administrator then has notice.

PIETRZAK SOLICITORS, 222 LaTrobe Street, Melbourne 3000.

Creditors, next-of-kin or others having claims in respect of the estate of MARJORY JANE GOODWIN, deceased, of Unit B6, Gilgunya Village, 23 Harding Street, Coburg, Victoria, who died on 26 November 2012, are to send particulars of their claims to the executors, care of the undermentioned solicitors, by 29 May 2013, after which date the executors will distribute the assets, having regard only to the claims of which the executors then have notice.

#### RIGBY COOKE,

Level 13, 469 La Trobe Street, Melbourne, Victoria 3000.

### Re: EMIL MAX TURK, deceased.

Creditors, next-of-kin and others having claims in respect of the estate of the deceased, who died on 22 January 2013, are required by the trustee, Elaine Patricia Turk, to send particulars of such claims to her, in care of the undermentioned lawyers, by 29 May 2013, after which date the trustee may convey or distribute the assets, having regard only to the claims of which she then has notice.

ROBERTS BECKWITH PARTNERS, lawyers, 16 Blamey Place, Mornington, Victoria 3931.

## Re: PATRICIA MARY BUCKELL, deceased.

Creditors, next-of-kin and others having claims in respect of the estate of the deceased, who died on 27 January 2013, are required by the trustee, Sandhurst Trustees Limited, ACN 004 030 737, of 18 View Street, Bendigo, Victoria, to send particulars to the trustee by 28 May 2013, after which date the trustee may convey or distribute the assets, having regard only to the claims of which the trustee has notice.

SANDHURST TRUSTEES LIMITED, 18 View Street, Bendigo 3550.

Re: RICHARD HARRINGTON BULLOWS, deceased.

Creditors, next-of-kin and others having claims in respect of the estate of the deceased, who died on 25 October 2012, are required by the trustee, Sandhurst Trustees Limited, ACN 004 030 737, of 18 View Street, Bendigo, Victoria, to send particulars to the trustee by 28 May 2013, after which date the trustee may convey or distribute the assets, having regard only to the claims of which the trustee has notice.

SANDHURST TRUSTEES LIMITED, 18 View Street, Bendigo 3550.

## Re: SHANE THOMAS RALEIGH, deceased.

Creditors, next-of-kin and others having claims in respect of the estate of the deceased, who died on 19 July 2012, are required by the trustee, Sandhurst Trustees Limited, ACN 004 030 737, of 18 View Street, Bendigo, Victoria, to send particulars to the trustee by 28 May 2013, after which date the trustee may convey or distribute the assets, having regard only to the claims of which the trustee has notice.

SANDHURST TRUSTEES LIMITED, 18 View Street, Bendigo 3550.

## Re: MARION MARY EMMA STEPHENS, deceased.

Creditors, next-of-kin and others having claims in respect of the estate of the deceased, who died on 15 October 2012, are required by the trustee, Sandhurst Trustees Limited, ACN 004 030 737, of 18 View Street, Bendigo, Victoria, to send particulars to the trustee by 28 May 2013, after which date the trustee may convey or distribute the assets, having regard only to the claims of which the trustee has notice.

SANDHURST TRUSTEES LIMITED, 18 View Street, Bendigo 3550.

## Re: ONWARD FRANCIS PAGE TARRANT, deceased.

Creditors, next-of-kin and others having claims in respect of the estate of ONWARD FRANCIS PAGE TARRANT, deceased, late of 239 High Street, Lower Templestowe, gentleman, who died on 21 September 2012, are requested to send particulars of their claims

to the executor, Vincent Thomas Ryan, care of the undersigned solicitors, by 3 June 2013, after which date he will convey or distribute the assets, having regard only to the claims of which he then has notice.

SLATER & GORDON, solicitors, 100 Paisley Street, Footscray 3011.

JENNET SPENCER, late of 4 Moore Street, Mount Martha, Victoria, deceased.

Creditors, next-of-kin and others having claims in respect of the estate of the deceased, who died on 23 September 2012, are required by the administrator, Peter Thomas Spencer, of 4 Moore Street, Mount Martha, to send particulars to him, care of Stidston Warren Lawyers, by 2 June 2013, after which date the administrator may convey or distribute the assets, having regard only to the claims of which he then has notice.

STIDSTON WARREN LAWYERS, Suite 1, 10 Blamey Place, Mornington 3931.

MERVYN JOHN PIMBLETT BASSETT, late of Old Colonists' Association, Leith Park, 339 St Helena Road, St Helena, Victoria, retired teacher, deceased.

Creditors, next-of-kin and others having claims in respect of the estate of the deceased, who died on 23 October 2012, are required by The Trust Company Limited, ACN 004 027 749, of 3/530 Collins Street, Melbourne, Victoria, the executor, to send particulars to it by 31 May 2013, after which date it may convey or distribute the assets, having regard only to the claims of which it then has notice.

THE TRUST COMPANY (LEGAL SERVICES) PTY LTD,

3/530 Collins Street, Melbourne, Victoria 3000.

SHIRLEY MAY HUNTER, late of Aberdeen Aged Care, 1 Aberdeen Street, Reservoir, Victoria, deceased.

Creditors, next-of-kin and others having claims in respect of the estate of the abovenamed deceased, who died on 15 August 2012, are required to send particulars of their claims to the administrator, Valma Elsie Martin, care of the undermentioned solicitors, within 60 days from the date of publication of this notice, after which

date the said administrator will distribute the assets, having regard only to the claims of which she then has notice.

T. J. MULVANY & CO., lawyers, Suite 5.01, Level 5, 45 William Street, Melbourne, Victoria 3000.

HAROLD GEORGE MACKRELL, late of 121–127 Westgarth Street, Northcote, retired, deceased.

Creditors, next-of-kin and others having claims in respect of the estate of the abovenamed deceased, who died on 1 April 2012, are required by Marie Esther Mackrell and Fiona Mary Mackrell, the executors of the Will of the deceased, to send particulars of their claims to the executors, care of the undermentioned solicitors, by 27 May 2013, after which date they will convey or distribute the assets of the estate, having regard only to the claims of which they then have notice.

WILLIAMS WINTER, solicitors, Level 7, 555 Lonsdale Street, Melbourne 3000.

## ADVERTISEMENT OF AUCTION BY THE SHERIFF

On Thursday 9 May 2013 at 1.30 pm in the afternoon at the Sheriff's Office, 444 Swanston Street, Carlton (unless process be stayed or satisfied).

All the estate and interest (if any) of Jovan Dojcinovski of 13 Waterford Avenue, Norlane, joint proprietor with Javorka Dojcinovski of an estate in fee simple in the land described on Certificate of Title Volume 09222 Folio 614 upon which is erected a residential dwelling known as 13 Waterford Avenue, Norlane.

Registered Mortgage (Dealing No. AD039288J), Registered Caveat (Dealing No. AJ296935L) affect the said estate and interest.

Terms: 10% deposit on the fall of the hammer. Balance within 14 days unless as stated in particulars of sale in contract. Cheque only.

Please contact Sheriff's Asset Administration Services on (03) 8684 8612 or realestate section@justice.vic.gov.au for an information sheet on Sheriff's auctions, a contract of sale and any other enquiries.

**SHERIFF** 

## ADVERTISEMENT OF AUCTION BY THE SHERIFF

On Thursday 9 May 2013 at 1.30 pm in the afternoon at the Sheriff's Office, 444 Swanston Street, Carlton (unless process be stayed or satisfied).

All the estate and interest (if any) of Steven Dojcinovski of 3 Kendra Street, North Geelong, sole proprietor of an estate in fee simple in the land described on Certificate of Title Volume 11080 Folio 491 upon which is erected a residential dwelling known as 3 Kendra Street, North Geelong.

Registered Mortgage (Dealing No. AF657959V), Registered Caveat (Dealing No. AJ297019S) affect the said estate and interest.

Terms: 10% deposit on the fall of the hammer. Balance within 14 days unless as stated in particulars of sale in contract. Cheque only.

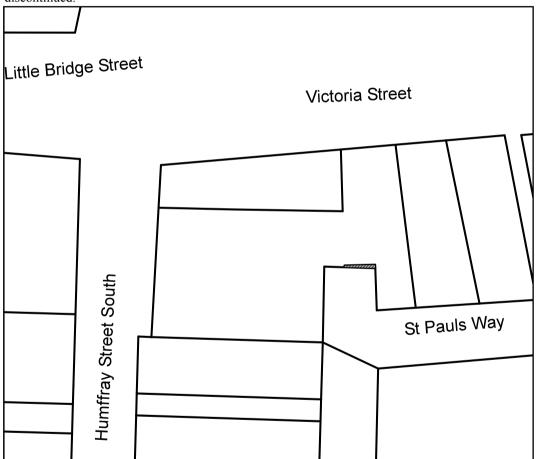
Please contact Sheriff's Asset Administration Services on (03) 8684 8612 or realestatesection@justice.vic.gov.au for an information sheet on Sheriff's auctions, a contract of sale and any other enquiries.

**SHERIFF** 

## GOVERNMENT AND OUTER BUDGET SECTOR AGENCIES NOTICES



Ballarat City Council, at its ordinary meeting of Wednesday 27 February 2013, resolved to discontinue an unused portion of road located adjoining allotments 11 and 12A section N, Township of Ballarat. By this notice and in accordance with sections 223 and 206, clause 3 of Schedule 10 of the **Local Government Act 1989**, the road portion shown as hatched on the plan below is discontinued.

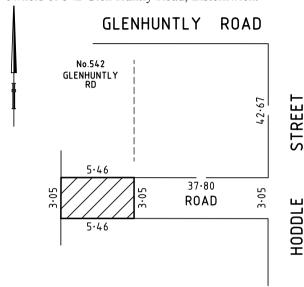


ANTHONY SCHINCK Chief Executive Officer

## GLEN EIRA CITY COUNCIL

### Road Discontinuance

Pursuant to section 206 and schedule 10, clause 3 of the **Local Government Act 1989**, the Glen Eira City Council, at its meeting held on 19 March 2013, formed the opinion that the road at the rear of 542 Glen Huntly Road, Elsternwick, shown hatched on the plan below, is not reasonably required as a road for public use and resolved to discontinue the road and to sell the land from the road by Private Treaty to the owners of 542 Glen Huntly Road, Elsternwick.



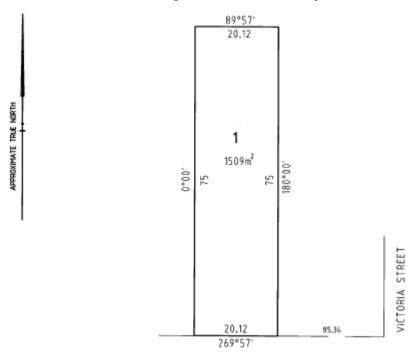
ANDREW NEWTON Chief Executive Officer





## DISCONTINUANCE AND SALE OF PART OF ALFRED STREET, HASTINGS

At its Council meeting on 19 December 2011, and acting under clause 3 of schedule 10 to the **Local Government Act 1989**, Mornington Peninsula Shire Council resolved to discontinue part of the road described as Alfred Street, Hastings, shown outlined on the plan below.



ELIZABETH STREET

12-039231

DR MICHAEL KENNEDY OAM Chief Executive Officer



#### Road Management Act 2004

## REVIEW OF ROAD MANAGEMENT PLAN

In accordance with section 54(5) of the **Road Management Act 2004** ('the Act'), the Shire of Campaspe ('Council') gives notice that it intends to conduct a review of its Road Management Plan ('the Review').

The purpose of the Review, consistent with the role, functions and responsibilities of Council as a road authority under the Act, is to ensure that the standards in relation to the inspection, identification and repair of defects on roads and road related infrastructure to which Council's Road Management Plan (RMP) applies are safe, efficient and appropriate for use by the community served by the Council.

The Review will apply to all of roads and classes of roads to which Council's RMP applies.

A copy of the Council's current RMP and proposed RMP may be inspected at or obtained from any of Council's Service Centres or accessed online via Council's website, www.campaspe.vic.gov.au, and following the links.

Any person may make a submission on the proposed Review. A submission addressed to the Design & Road Services Manager, Shire of Campaspe, PO Box 35, Echuca, Victoria 3564, must be in writing and must be received by Council by the submission deadline of 4.00 pm, 30 April 2013.

Any enquiries regarding the Review can be directed to Ollie McNulty, Design & Roads Services Manager or Danny Moloney, Road Services Team Leader on telephone 5481 2209 or by email to 'shire@campaspe.vic.gov.au'.

KEITH BAILLIE Chief Executive Officer



## Road Management Act 2004

REVIEW OF ROAD MANAGEMENT PLAN

In accordance with section 54 of the **Road Management Act 2004** (Act), the Hobsons Bay City Council (Council) gives notice that it intends to conduct a review of its Road Management Plan (review).

The purpose of the review, consistent with the role, functions and responsibilities of the Council as a road authority under the Act, is to ensure that standards in relation to, and the priorities to be given to, the inspection, maintenance and repair of the roads and the classes of road to which the Council's Road Management Plan applies are safe, efficient and appropriate for use by the community served by the Council.

A copy of the Council's current Road Management Plan may be inspected at the Hobsons Bay Civic Centre, 115 Civic Parade, Altona (8.00 am to 5.00 pm, Monday to Friday except public holidays), or accessed online by viewing the Council's website at www.hobsonsbay.vic.gov.au and following the links.

Any person wishing to make a submission regarding the proposed review can do so by forwarding it to the Director of Works & Assets, Hobsons Bay City Council, PO Box 21, Altona 3018, or by email to customerservice@hobsonsbay.vic.gov.au no later than 5.00 pm on Wednesday 1 May 2013.

Any enquiries about the proposed review can be directed to Gary Lee on telephone 9932 1105 or by email at glee@hobsonsbay.vic.gov.au

CHRIS EDDY Acting Chief Executive Officer



## REVIEW OF SOUTHERN GRAMPIANS SHIRE COUNCIL ROAD MANAGEMENT PLAN

Southern Grampians Shire Council is required to undertake a review of its Road Management Plan which sets out Council's standards in relation to inspections, maintenance and repair of its roads having regard to the type of road resources available and Council's budgetary and policy priorities.

The purpose of the review is to ascertain if any current standards should be changed and to update the plan to take into account changes in Council's Road Management Policies and practices. Council's current plan was adopted on 14 October 2009 and is available for inspection at the Market Place Business Centre in Hamilton. It is also available for viewing on Council's website, www.sthgrampians.vic.gov. au/roadmanagementplan

In accordance with section 223 of the Local Government Act 1989, submissions regarding this proposal may be made. Written submissions will be accepted up until 29 April 2013 and should be addressed to the Chief Executive Officer, Southern Grampians Shire Council, Locked Bag 685, Hamilton 3300.

Any person requesting to be heard in support of their written submission is entitled to appear before a meeting of the Council or be represented by a person acting on their behalf and will be notified of the time and the date of the hearing.

For further information please contact Council's Manager Engineering and Projects on (03) 5573 0256.

## Planning and Environment Act 1987

BOROONDARA PLANNING SCHEME

Notice of Preparation of Amendment Amendment C108

Authorisation A02071

The Boroondara City Council has prepared Amendment C108 to the Boroondara Planning Scheme.

In accordance with section 8A(3) of the **Planning and Environment Act 1987**, the Minister for Planning authorised the Boroondara City Council as planning authority to prepare the Amendment.

The land affected by the Amendment is the Balwyn Neighbourhood Activity Centre, as defined by the Balwyn Structure Plan 2009 (updated 2011); and 30 Neighbourhood Activity Centres and three Enterprise Corridors, as defined by the Boroondara Activity Centres Strategy 2011.

The Amendment proposes to give effect to the land use, built form and urban design policy directions of the Balwyn Structure Plan 2009 (updated 2011) and Boroondara Activity Centres Strategy 2011, and provide mandatory maximum building heights.

The Amendment proposes to:

- amend Clause 21.01 'Setting the Scene';
- amend the following policies to remove reference to the transitional arrangements and expiry date associated with the interim (Amendment C107) controls:
  - Clause 22.04 'Discretionary Uses in Residential Areas Policy';
  - Clause 22.08 'Balwyn Neighbourhood Activity Centre Policy';
  - Clause 22.10 'Neighbourhood Centres and Enterprise Corridors Land Use Policy';
  - Clause 22.12 'Neighbourhood Centres and Enterprise Corridors Urban Design Policy';
- amend Clause 22.16 'Out of Centre Development Proposals Policy' to modify the introduction and remove reference to the expiry date associated with the interim (Amendment C107) controls;
- amend the following Schedules to the Design and Development at Clause 43.02 to provide maximum building heights in both metres and storeys, remove reference to the transitional arrangements and expiry date, and make ancillary changes to the interim (Amendment C107) controls:
  - Schedule 16 to the Design and Development Overlay (DDO16) for the Balwyn Neighbourhood Activity Centre – Level 1:
  - Schedule 17 to the Design and Development Overlay (DDO17) for the Neighbourhood Activity Centres – Level 2:
  - Schedule 18 to the Design and Development Overlay (DDO18) for the Neighbourhood Activity Centres – Level 3; and
  - Schedule 20 to the Design and Development Overlay (DDO20) for the Enterprise Corridors.

You may inspect the Amendment, any documents that support the Amendment and the explanatory report about the Amendment, free of charge, at the following locations: during office hours, at the office of the planning authority, Boroondara City Council, 8 Inglesby Road, Camberwell (First Floor – Planning Customer Service Counter); Ashburton Library, 154

High Street, Ashburton; Balwyn Library, 336 Whitehorse Road, Balwyn; Camberwell Library, 340 Camberwell Road, Camberwell; Hawthorn Library, 584 Glenferrie Road, Hawthorn; and Kew Library, corner Cotham Road and Civic Drive. Kew.

The Amendment can also be inspected, free of charge, online at the Boroondara City Council's website at www.boroondara.vic. gov.au/your-say; and Department of Planning and Community Development's website at www.dpcd.vic.gov.au/planning/publicinspection

Any person who may be affected by the Amendment may make a submission to the planning authority.

The closing date for submissions is Friday 10 May 2013.

A submission must be sent to the Strategic Planning Department, City of Boroondara, Private Bag 1, Camberwell, Victoria 3124, or by email to strategic.planning@boroondara.vic.gov.au

PHILLIP STORER Chief Executive Officer

## Planning and Environment Act 1987

COLAC OTWAY PLANNING SCHEME

Notice of Preparation of Amendment Amendment C70

Authorisation A02484

The Colac Otway Shire Council has prepared Amendment C70 to the Colac Otway Planning Scheme.

In accordance with section 8A(3) of the **Planning and Environment Act 1987**, the Minister for Planning authorised the Colac Otway Shire Council as planning authority to prepare the Amendment.

The Amendment affects areas and sites of biodiversity value which have been identified and mapped throughout the Colac Otway Shire.

The Amendment proposes to update the mapping for biodiversity values and assets across the Shire and the provisions of the Colac Otway Planning Scheme relating to biodiversity protection and enhancement.

Further information on the Amendment can be obtained from Council's website at www.colacotway.vic.gov.au and the Department of Planning and Community Development website, www.dpcd.vic.gov.au/planning/publicinspection

Alternatively, you may inspect hard copies and CDs of the Amendment, any documents that support the Amendment and the explanatory report about the Amendment, free of charge, at the following locations: during office hours. at the customer service centres of the planning authority. Colac Otway Shire Council, at 2-6 Rae Street, Colac, and 69-71 Nelson Street, Apollo Bay; during office hours, at Council's Sustainable Planning and Development office at 101-105 Gellibrand Street, Colac; during office hours, at the Colac Community Library & Learning Centre at 173 Queen Street, Colac; and at the Department of Planning and Community Development website, www.dpcd.vic.gov.au/ planning/publicinspection

Any person who may be affected by the Amendment may make a submission to the planning authority.

The closing date for written submissions is 1 May 2013. A submission must be sent to the Colac Otway Shire Council at PO Box 283, Colac, Victoria 3250 or by email to inq@colacotway.vic.gov.au

ROB SMALL Chief Executive Officer

## Planning and Environment Act 1987

GREATER BENDIGO PLANNING SCHEME

Notice of Preparation of Amendment Amendment C189

Authorisation A02413

The Greater Bendigo City Council has prepared Amendment C189 to the Greater Bendigo Planning Scheme.

In accordance with section 8A(3) of the **Planning and Environment Act 1987**, the Minister for Planning authorised the Greater Bendigo City Council as planning authority to prepare the Amendment.

The land affected by the Amendment is 52 Edward Street, Bendigo, 72 Queen Street, Bendigo, and 27 Pallett Street, Golden Square.

The Amendment proposes to amend Map Nos. 19HO and 22HO and the Schedule to the Heritage Overlay to include the three properties within the Heritage Overlay, due to their heritage significance.

You may inspect the Amendment, any documents that support the Amendment and the explanatory report about the Amendment, free of charge, at the following locations: during office hours, at the office of the planning authority, the Planning Department Office, City of Greater Bendigo, Hopetoun Mill, 15 Hopetoun Street, Bendigo; or at the City of Greater Bendigo website, www.bendigo.vic.gov.au; or at the Department of Planning and Community Development website, www.dpcd.vic.gov.au/planning/publicinspection

Any person who may be affected by the Amendment may make a submission to the planning authority.

The closing date for submissions is 30 April 2013. A submission must be sent to the City of Greater Bendigo Planning Department, PO Box 733, Bendigo, Victoria 3550, or by email to psamendments@bendigo.vic.gov.au

CRAIG NIEMANN Chief Executive Officer



## Planning and Environment Act 1987

MOONEE VALLEY PLANNING SCHEME

Notice of Preparation of Amendment Amendment C130

Authorisation A02489

The Moonee Valley City Council has prepared Amendment C130 to the Moonee Valley Planning Scheme.

In accordance with section 8A(3) of the **Planning and Environment Act 1987**, the Minister for Planning authorised the Moonee Valley City Council as planning authority to prepare the Amendment.

The Amendment affects all trees identified in the Draft Moonee Valley Significant Tree Register Review 2012.

The Amendment proposes to implement the findings of the Draft Moonee Valley City Council Significant Tree Register Review 2012. This includes:

 amending Clause 21.03 (Sustainable Environment) of the Moonee Valley Planning Scheme within the Municipal Strategic Statement;

- introducing Schedule 2 to the Environmental Significance Overlay for Significant Trees into the Moonee Valley Planning Scheme; and
- applying the Environmental Significance Overlay to all trees included in the Draft Moonee Valley Significant Tree Register Review 2012, including each tree's respective tree protection zone.

You may inspect the Amendment, any documents that support the Amendment and the explanatory report about the Amendment, free of charge, at the following locations: during office hours, at the office of the planning authority, Moonee Valley City Council, Civic Centre, 9 Kellaway Avenue, Moonee Ponds; and at the Department of Planning and Community Development website, www.dpcd.vic.gov.au/planning/publicinspection

Any person who may be affected by the Amendment may make a submission to the planning authority.

The closing date for submissions is Friday 3 May 2013. A submission must be sent to the Strategic Planning Department, Moonee Valley City Council, PO Box 126, Moonee Ponds, Victoria 3039.

NEVILLE SMITH Chief Executive

Creditors, next-of-kin and others having claims against the estate of any of the undermentioned deceased persons are required to send particulars of their claims to State Trustees Limited, ABN 68 064 593 148, of 168 Exhibition Street, Melbourne, Victoria 3000, the personal representative, on or before 30 May 2013, after which date State Trustees Limited may convey or distribute the assets, having regard only to the claims of which State Trustees Limited then has notice.

FLEMING, Joan Josephine, late of Princess Margaret Aged Care Facility, 3 Cloris Avenue, Beaumaris, Victoria 3193, retired, deceased, who died on 4 November 2012.

JOHNSON, Lois Noel, late of Eastwood In The Grounds Of Kingston Centre, Warrigal Road, Cheltenham, Victoria 3192, retired, deceased, who died on 27 February 2013.

- WARREN, Amelia Doris, late of 9 Winmalee Drive, Glen Waverley, Victoria 3150, pensioner, deceased, who died on 19 December 2012.
- WEST, Peter Conway, late of 34 Lowan Avenue, Templestowe Lower, Victoria 3107, minister, deceased, who died on 23 October 2012.

WILLIAMS, Joyce, late of 12 Cashin Street, Inverloch, Victoria 3996, home duties, deceased, who died on 16 November 2012.

Dated 21 March 2013

STEWART MacLEOD

Manager

## Associations Incorporation Reform Act 2012

SECTION 135

I, David Betts, Deputy Registrar of Incorporated Associations under the **Associations Incorporation Reform Act 2012** (the Act), under delegation provided by the Registrar, hereby give notice that, pursuant to section 135(3) of the Act, I intend to cancel the incorporation of the incorporated associations mentioned below:

Chisholm Union of TAFE Students Inc. Dated 28 March 2013

DAVID BETTS Deputy Registrar of Incorporated Associations PO Box 4567 Melbourne, Victoria 3001

## Children's Services Act 1996

NOTICE OF EXEMPTION

Under section 29A(2) of the **Children's Services Act 1996**, the Secretary, Department of Education and Early Childhood Development, hereby declares that Bridie Knight Childcare Centre, licence ID 2703, is exempt from the qualified staff member requirements as set out in regulations 55(2)(a)(ii), 55(2)(b)(ii) and 55(3) of the Children's Services Regulations 2009.

Under section 25P(1) of the **Children's Services Act 1996**, the Secretary, Department of Education and Early Childhood Development, also imposes the following additional conditions on Bridie Knight Childcare Centre, licence id 2703:

- 1. No more than one nominated staff member can be counted in the child/qualified staff ratios on one day per week.
- 2. The nominated staff member is enrolled in and studying for an approved post-secondary early childhood qualification.
- 3. The nominated staff member is mentored by a qualified early childhood person.
- 4. Details of the nominated staff member's enrolment and progress towards attaining an approved post-secondary early childhood qualification must be held on the nominated staff member's staff record.
- 5. The licensee must advise the Department of Education and Early Childhood Development within 48 hours of any changes that will prevent the service from complying with the exemption and its conditions.

This exemption and these additional conditions remain in force until 31 December 2014 unless revoked earlier.

Dated 19 March 2013

RICHARD BOLT Secretary

## Coastal Management Act 1995

NOTICE OF APPROVAL OF MANAGEMENT PLAN

Management Plan for Woodside Beach Foreshore Reserve

The Management Plan for the Woodside Beach Foreshore Reserve has been approved pursuant to section 32 of the Coastal Management Act 1995.

The Management Plan takes effect on the date this notice is published in the Government Gazette.

The Management Plan provides for the management of 10.5 ha of coastal Crown land in the area of the Woodside Beach township.

A copy of the Management Plan may be inspected free of charge during office hours at the office of the Department of Sustainability and Environment, 310 Commercial Road, Yarram.

MIKE TIMPANO Regional Director Gippsland Department of Sustainability and Environment

## Coastal Management Act 1995

## NOTICE OF APPROVAL OF MANAGEMENT PLAN

Management Plan for Marlay Point Foreshore Reserve

The Management Plan for the Marlay Point Foreshore Reserve has been approved pursuant to section 32 of the Coastal Management Act 1995.

The Management Plan takes effect on the date this notice is published in the Government Gazette

The Management Plan provides for the management of 2 ha of coastal Crown land in the area of Marlay Point on Lake Wellington.

A copy of the Management Plan may be inspected free of charge during office hours at the office of the Department of Sustainability and Environment, 310 Commercial Road, Yarram

MIKE TIMPANO Regional Director Gippsland Department of Sustainability and Environment

### Coastal Management Act 1995

## NOTICE OF APPROVAL OF MANAGEMENT PLAN

Management Plan for Loch Sport Crown Reserves

The Management Plan for Loch Sport Crown Reserves has been approved pursuant to section 32 of the Coastal Management Act 1995.

The Management Plan takes effect on the date this notice is published in the Government Gazette.

The Management Plan provides for the management of 122 ha of coastal Crown land in the area of the Loch Sport township on Lake Victoria

A copy of the Management Plan may be inspected free of charge during office hours at the office of the Department of Sustainability and Environment, 310 Commercial Road, Yarram.

MIKE TIMPANO Regional Director Gippsland Department of Sustainability and Environment

## Coastal Management Act 1995

G13

## NOTICE OF APPROVAL OF MANAGEMENT PLAN

Management Plan for Lang Lang Foreshore Reserve

The Management Plan for Lang Lang Foreshore Reserve has been approved pursuant to section 32 of the Coastal Management Act 1995.

The Management Plan takes effect on the date this notice is published in the Government Gazette.

The Management Plan provides for the management of 45 ha of coastal Crown land in the area of the Lang Lang Foreshore Reserve.

A copy of the Management Plan may be inspected free of charge during office hours at the office of the Department of Sustainability and Environment, 71 Hotham Street, Traralgon.

MIKE TIMPANO

Regional Director Gippsland Department of Sustainability and Environment

## Coastal Management Act 1995

## NOTICE OF APPROVAL OF MANAGEMENT PLAN

Management Plan for Lakes Entrance Foreshore Reserve

The Management Plan for Lakes Entrance Foreshore Reserve has been approved pursuant to section 32 of the Coastal Management Act 1995

The Management Plan takes effect on the date this notice is published in the Government Gazette.

The Management Plan provides for the management of 129 ha of coastal Crown land in the area of the Lakes Entrance Foreshore Reserve.

A copy of the Management Plan may be inspected free of charge during office hours at the office of the Department of Sustainability and Environment, 574 Main Street, Bairnsdale.

MIKE TIMPANO

Regional Director Gippsland Department of Sustainability and Environment

## Co-operatives Act 1996

#### AUTHORISATION

Section 61 of the **Co-operatives Act** 1996 (the Act) provides that any guarantee or agreement authorised by Division 6 of the Act to be executed or entered into by the Treasurer may be executed or entered into for and on behalf of the Treasurer by any person whom the Treasurer may authorise in writing.

I, Kim Wells, Treasurer for the State of Victoria (which office shall where the context admits or requires include my successors in office and any person acting as the Treasurer) pursuant to section 61 of the Act AUTHORISE any person who is for the time being Director, Assistant Director and Senior Analyst, Financial Assets and Liabilities Group of the Department of Treasury and Finance or any person who occupies any of those offices temporarily to execute or enter into on my behalf as Treasurer any guarantee or agreement authorised by Division 6 of the Act PROVIDED that such guarantee or agreement shall not be given in respect of any matter that is outside established Departmental policy and practice, or which by its extraordinary nature is more appropriately referred to myself as Treasurer.

My authorisation is subject to the following conditions:

- 1. every guarantee or agreement to be executed or entered into under this instrument must be approved by the Treasurer;
- 2. the power must be exercised personally; and
- 3. every guarantee or agreement to be executed or entered into under this instrument must be recorded in a register maintained by DTF.

This authorisation remains valid until revoked.

The revocation of some or all of this authorisation does not affect the validity of any guarantee or agreement made in reliance on it.

This instrument replaces all previous Authorisations made under section 61 of the Act. Any guarantee or agreement authorised by Division 6 of the Act, executed or entered into pursuant to any such previous Authorisation made under section 61 of the Act, remains valid. Dated 12 March 2013

KIM WELLS MP Treasurer

## **Country Fire Authority Act 1958**

### VARIATION OF FIRE DANGER PERIOD

In pursuance of the powers conferred by section 4 of the Country Fire Authority Act 1958, I, Mick Bourke, Chief Executive Officer of the Country Fire Authority, after consultation with the Secretary to the Department of Sustainability and Environment, hereby vary the declaration of the Fire Danger Periods previously published in the Government Gazette by declaring that such Fire Danger Periods shall end in respect of the undermentioned Municipal Districts of Municipalities or parts of Municipalities specified.

To terminate from 0100 hours on 2 April 2013:

Campaspe Shire Council

MICK BOURKE Chief Executive Officer

## **Education and Training Reform Act 2006**

NOTICE OF ORDER

Goorambat Primary School Council

Notice is given that an Order under sub-section (6) of section 2.3.2 of the **Education** and **Training Reform Act 2006** has been made and takes effect on 1 April 2013.

The general purpose of the Order (No. 642) is to dissolve Goorambat Primary School Council three months after that date.

THE HON. MARTIN DIXON, MP Minister for Education

### **Education and Training Reform Act 2006**

NOTICE OF ORDER

Thornton Primary School Council

Notice is given that an Order under sub-section (6) of section 2.3.2 of the **Education** and **Training Reform Act 2006** has been made and takes effect on 1 April 2013.

The general purpose of the Order (No. 641) is to dissolve Thornton Primary School Council three months after that date.

THE HON. MARTIN DIXON, MP Minister for Education

#### **Electoral Act 2002**

## CHANGE TO REGISTER OF POLITICAL PARTIES

In accordance with section 51(5)(e) of the **Electoral Act 2002**, I hereby give notice of the following change to the Register of Political Parties.

Name of registered political party: Australian Labor Party – Victorian Branch.

New address: 438 Docklands Drive, Docklands.

Dated 20 March 2013

E. A. WILLIAMS Victorian Electoral Commission

## Crown Land (Reserves) Act 1978

## REVOCATION OF DETERMINATION OF FIREWOOD COLLECTION AREA

I, Peter Livitsanis, District Manager, Northern Rivers, Parks Victoria, as delegate of the Secretary to the Department of Sustainability and Environment, under section 21P of the Crown Land (Reserves) Act 1978, revoke the determination of the firewood collection area described in item 1 of the table in the determination made under section 21P of the Crown Land (Reserves) Act 1978 on 1 March 2013 and published in the Government Gazette No. G 10, page 466, on 7 March 2013

This revocation comes into operation on the date on which it is published in the Government Gazette.

Dated 25 March 2013

PETER LIVITSANIS
District Manager, Northern Rivers
Parks Victoria
as delegate of the Secretary to the
Department of Sustainability and Environment

#### PUBLIC NOTICE CONCERNING NEIGHBOURHOOD SAFER PLACES

Five public land reserves established under the **Crown Land (Reserves) Act 1978** have been identified as meeting the Country Fire Authority Assessment Guidelines for neighbourhood safer places. As the Minister responsible for the **Crown Land (Reserves) Act 1978**, I consent to the use of the following reserves as Neighbourhood Safer Places.

Reserve No.	Municipality	Township Name	General Location	Description
0102812 & 0102815	Swan Hill	Swan Hill	Swan Hill Showgrounds & Alan Gardens Recreation Reserve	McCallum Street, Swan Hill 3585
0102693	Mildura	Ouyen	Blackburn Park	Corner Farrell Street (Calder Highway) and Hughes Street (Mallee Highway), Ouyen 3490
0102941	Mildura	Merbein	Kenny Park	Bounded by Calder Highway (3rd Street), Smith Street and Box Street (Enter: Corner Smith Street and Box Street), Merbein 3505

0102834	Mildura	Parish of Mullroo	Johansen Park	Lake Park Road (near Sturt Highway), Cullulleraine 3496
0304141	Southern Grampians	Penshurst	Senior Citizens Clubrooms	71A Bell Street, Penshurst 3289

Dated 12 March 2013

654

JENNY PEQUIGNOT Executive Director, Land Division

### Fisheries Act 1995

## FISHERIES NOTICE NO. 3/2013

I, Anthony Hurst, Executive Director Fisheries Victoria, as delegate of the Minister for Agriculture and Food Security and having undertaken consultation in accordance with section 3A of the **Fisheries Act 1995**, make the following Fisheries Notice under section 152 of the Act:

Dated 15 March 2013

ANTHONY HURST Executive Director Fisheries Victoria

FISHERIES (REVOCATION OF FISHERIES NOTICES) NOTICE NO. 3/2013

## 1. Title

This Fisheries Notice may be cited as the Fisheries (Revocation of Fisheries Notices) Notice No. 3/2013.

## 2. Purpose

The purpose of this Fisheries Notice is to revoke several Fisheries Notices which will be made redundant by amendments made to the Fisheries Regulations 2009.

## 3. Authorising provision

This Fisheries Notice is made under section 152 of the **Fisheries Act 1995**.

#### 4. Commencement

This Fisheries Notice comes into operation on 1 April 2013.

## 5. Revocation of Fisheries Notices

The following Fisheries Notices are revoked:

Fisheries (Blue Groper) Notice No. 4/2012

Fisheries (Cape Liptrap Coastal Park Pipis) Notice No. 5/2012

Fisheries (European Green Shore Crab) Notice No. 6/2012

Fisheries (Recreational Reef Trial Exclusion Zone) Notice No. 7/2012

Fisheries (Silver Trevally) Notice No. 8/2012

Fisheries (Shrimp) Notice No. 11/2012

Fisheries (Recreational bait net prohibition) Notice No. 13/2012

#### Fisheries Act 1995

#### FISHERIES NOTICE NO. 4/2013

I, Anthony Hurst, Executive Director Fisheries Victoria, as delegate of the Minister for Agriculture and Food Security and having undertaken consultation in accordance with section 3A of the **Fisheries Act 1995** (the Act), make the following Fisheries Notice under section 152 of the Act: Dated 26 March 2013

ANTHONY HURST Executive Director Fisheries Victoria

## FISHERIES (WESTERN ABALONE ZONE) NOTICE NO. 4/2013

#### 1. Title

This Notice may be cited as the Fisheries (Western Abalone Zone) Notice No. 4/2013.

## 2. Objectives

The objective of this Notice is to fix minimum size limits and closed areas for blacklip and greenlip abalone in the western abalone zone.

## 3. Authorising provision

This Notice is made under section 152 of the Act.

#### 4. Commencement

This Notice comes into operation on 1 April 2013.

#### 5. Definitions

In this Fisheries Notice -

western abalone zone means all Victorian waters west of longitude 142° 31′ East.

### 6. Minimum sizes for abalone taken from the western abalone zone

For the purposes of the Act, the minimum size with respect to –

- (a) the taking of blacklip or greenlip abalone from the western abalone zone is 130 millimetres; and
- (b) the possession of blacklip or greenlip abalone in, on or next to waters in the western abalone zone is 130 millimetres.

**Notes:** There are offences in sections 68A and 68B of the Act relating to taking or possessing fish of a species that are less than the minimum size specified for that species of fish in this Notice. Various penalties apply.

Under section 152(3), of the Act, if a provision of this Notice is inconsistent with any regulations the Fisheries Notice prevails to the extent of the inconsistency. The general size limits specified in the Fisheries Regulations 2009 will continue to apply in circumstances where the size limits specified in clause 6 do not apply.

## 7. Closed seasons

- (1) For the purposes of section 67 of the Act, the closed season for all species of abalone in the waters specified in column 1 of the Schedule is specified in column 2 of the Schedule corresponding to those waters and applies to the persons or class of person specified in column 3 of the Schedule corresponding to those waters.
- (2) For the purposes of section 67 of the Act
  - (a) the taking of abalone from the waters specified in Column 1 of the Schedule; or
  - (b) the possession of abalone in, on or next to the waters specified in Column 1 of the Schedule during the period specified as the closed season for those waters in Column 2 of the Schedule by a person specified in Column 3 of the Schedule corresponding to those waters; is prohibited.

**Note:** Contravention of any prohibition under section 67 of the Act set out in this Fisheries Notice is an offence under section 67(3) of the Act. A maximum penalty of 100 penalty units or 6 months imprisonment or both applies.

- (3) A person who contravenes the prohibition in sub-clause (2) is liable to a further penalty
  - (a) in the case of a first offence, a penalty not exceeding 0.5 of a penalty unit for each fish taken or possessed in contravention of the prohibition;
  - (b) in the case of a subsequent offence, a penalty not exceeding 1 penalty unit for each fish taken or possessed in contravention of the prohibition.

## Schedule

Column 1	Column 2	Column 3	
Waters closed	Period of closed season	Person or class of person to whom closed season applies	
Victorian waters —  (a) directly north of the Discovery Bay Marine Park extending to longitude 140°57.983′E (South Australian border). This includes reef code 1.01;  (b) bounded by latitude 38°22.804′S and longitude 141°28.403′E. This includes reef code 1.08;  (c) between longitude 141°33.077'E and longitude 141°36.781′E. This includes reef codes 2.04-2.07;  (d) bounded by latitude 38°23.692′S and longitude 141°40.634′E. This includes reef codes 2.11-2.13. Note this does not include waters north of latitude 38°20.658′S and east of longitude 141°38.905′E (i.e. reef code 2.16);  (e) between longitude 141°45.846′E to longitude 142°02.472′E .This includes reef code 2.14.  (f) from the high water mark to a depth of 30 metres extending clockwise around Lady Julia Percy Island from longitude 142°00.812′E. This includes	1 April 2013 to 31 March 2014	The holder, or person acting under, an abalone fishery access licence	
reef codes 3.01-3.04.  (g) extending from latitude 38°20.92′S to longitude 141°45.846′E (i.e. reef codes 1.02-2.16). This excludes any reef codes already closed in subsections (a) to (f) and waters contained in the Discovery Bay National Marine Park.	Once total catch from this area reaches 29.50 tonne.	The holder, or person acting under, an abalone fishery access licence	
(h) north of latitude 38°22.824′S and east of longitude 142°16.335′E extending to longitude 142°31′E (i.e. reef codes 3.09-3.13 including 3.14). This excludes any reef codes already closed in subsections (a) to (f).	Once total catch from this area reaches 10.10 tonne.	The holder, or person acting under, an abalone fishery access licence	
(i) between longitudes 142°05.05′E and 142°08.434′E. This includes reef code 3.05.	Once catch reaches 5.40 tonne.	The holder, or person acting under, an abalone fishery access licence	
(j) between longitudes 142°08.434′E and 142°10.515′E. This includes reef code 3.06.	Once catch reaches 2.20 tonne.	The holder, or person acting under, an abalone fishery access licence	
(k) between longitudes 142°10.515′E and142°14.289′E. This includes reef code 3.07.	Once catch reaches 4.50 tonne.	The holder, or person acting under, an abalone fishery access licence	

Column 1 Waters closed	Column 2 Period of closed season	Column 3 Person or class of person to whom closed season applies
(1) extending from longitude 142°14.289′E to waters west of longitude142°16.335′E and south of latitude 38°22.824′S. This includes reef code 3.08.	Once catch reaches 2.20 tonne.	The holder, or person acting under, an abalone fishery access licence

#### 8. Revocation

Unless sooner revoked, this Notice will be revoked on 31 March 2014.

## Fisheries Act 1995

### FISHERIES NOTICE NO. 5/2013

I, Anthony Hurst, Executive Director Fisheries Victoria, as delegate of the Minister for Agriculture and Food Security and having undertaken consultation in accordance with section 3A of the **Fisheries Act 1995** (the Act), make the following Fisheries Notice under section 152 of the Act: Dated 26 March 2013

ANTHONY HURST Executive Director Fisheries Victoria

## FISHERIES (CENTRAL ABALONE ZONE) NOTICE NO. 5/2013

### 1. Title

This Notice may be cited as the Fisheries (Central Abalone Zone) Notice No. 5/2013.

## 2. Objectives

The objective of this Notice is to fix minimum size limits for blacklip and greenlip abalone taken under an Abalone Fishery Access Licence in the central abalone zone.

## 3. Authorising provision

This Notice is made under section 152 of the Act.

## 4. Commencement

This Notice comes into operation on 1 April 2013.

### 5. Definitions

In this Fisheries Notice –

## size zone –

- (a) in relation to blacklip abalone means any of the areas described in paragraphs (a) to (j) in column 1 of Schedule 1 in clause 6: and
- (b) in relation to greenlip abalone means any of the areas described in paragraphs (a) to (b) in column 1 of Schedule 2 in clause 7 of this Notice.

## 6. Minimum sizes for blacklip abalone taken from the central abalone zone

For the purposes of the Act, the minimum size with respect to the taking of blacklip abalone by the holder of an Abalone Fishery (Central Zone) Access Licence, or a person acting under the licence, from Victorian waters as specified in column 1 of Schedule 1 is the size specified for those waters in Column 2 of Schedule 1.

**Notes:** There are offences in sections 68A and 68B of the Act relating to taking or possessing fish of a species that are less than the minimum size specified for that species of fish in this Notice. Various penalties apply.

Under section 152(3), of the Act, if a provision of this Notice is inconsistent with any regulations the Fisheries Notice prevails to the extent of the inconsistency. The general size limits specified in the Fisheries Regulations 2009 will continue to apply in circumstances where the size limits specified in clause 6 do not apply.

## Schedule 1

Co	lumn 1	Column 2
Wa	iters taken from	Minimum size (Millimetres)
	between longitude 142°30.498′E and longitude 143°58.008′E (i.e. mouth of the Hopkins River to Lorne). This includes reef codes 4.01 through to 8.02.	123
b)	between longitude 143°58.008′E and longitude 144°43.14′E (i.e. Lorne to St Leonards Pier). This includes reef codes 8.03 through to 10.05.	110
c)	Port Phillip Bay reef codes 11.01 through to 11.18.	105
d)	between longitude 144°42.834′E and latitude 38°19.134′S north to a depth of 10 metres and extending west around to the south side of Point Nepean and to a depth of 30 metres, and then south-east to latitude 38°28.616′S (i.e. Portsea Pier to the south-east end of Fingal Beach). This includes reef codes 12.01 through to 12.05.	120
e)	between latitude 38°28.616'S and longitude 145°9.138'E (i.e. south-east end of Fingal Beach to Penguin Parade). This includes reef codes 12.06 through to 14.04.	115
f)	between longitude 145°9.138′E and latitude 38°32.814′S (i.e. Penguin Parade to Woolamai Surf Club). This includes reef codes 14.05 through to 14.08.	113
g)	between latitude 38°32.814′S, and the line extending from longitude 145°33.57′E and latitude 38°39.12′S to longitude 145°32.4′E and latitude 38°40.47′S (i.e. Woolamai Surf Club to Coal Point). This included reef codes 14.09 through to 15.02.	115
h)	between longitude 145°55.32′E and longitude 146°2.418′E (i.e. Cape Liptrap Lighthouse to Waratah Bay Township). This included reef codes 16.04 through to 16.06.	105
i)	between longitude 146°2.418′E and longitude 148°E (i.e. Waratah Bay Township to Lakes Entrance, excluding the Seal Island Group). This includes reef codes 16.07 through to 18.09, excluding 18.08.	115
j)	Shellback Island, Norman Island, Great Glennie Island, Dannevig Island, Citadel Island and McHugh Island. This includes reef codes 17.10 through to 17.13.	120

Coordinate Datum used: WGS84

## 7. Minimum sizes for greenlip abalone taken from the central abalone zone

For the purposes of the Act, the minimum size with respect to the taking of greenlip abalone by the holder of an Abalone Fishery (Central Zone) Access Licence, or a person acting under the licence, from Victorian waters as specified in column 1 of Schedule 2 is the size specified for those waters in Column 2 of Schedule 2.

**Notes:** There are offences in sections 68A and 68B of the Act relating to taking or possessing fish of a species that are less than the minimum size specified for that species of fish in this Notice. Various penalties apply.

Under section 152(3), of the Act, if a provision of this Notice is inconsistent with any regulations the Fisheries Notice prevails to the extent of the inconsistency. The general size limits specified in the Fisheries Regulations 2009 will continue to apply in circumstances where the size limits specified in clauses 6 and 7 do not apply.

#### Schedule 2

Column 1	Column 2
Waters taken from	Minimum size (Millimetres)
Victorian marine waters –	
a) between longitude 142°30.498′E and longitude 144°38.88′E (i.e. mouth of the Hopkins River to Point Nepean).	145
b) between longitude 144°38.88′E and longitude 148°E (i.e. Point Nepean to Lakes Entrance)	150

## 8. Abalone not to be taken from more than one size zone

- (1) For the purposes of section 67 of the Act
  - a) the taking of blacklip abalone or greenlip abalone under an Abalone Fishery Access Licence from more than one size zone on any fishing trip; or
  - b) the possession of blacklip abalone or greenlip abalone taken from more than one size zone onboard any boat being used under an Abalone Fishery Access Licence; or
  - c) the landing of of blacklip abalone or greenlip abalone taken under an Abalone Fishery Access Licence from more than one size zone;

is prohibited.

**Note:** Contravention of any prohibition under section 67 of the Act set out in this Fisheries Notice is an offence under section 67(3) of the Act. A maximum penalty of 100 penalty units or 6 months imprisonment or both applies.

- (2) A person who contravenes the prohibition in sub-clause (1) is liable to a further penalty
  - a) in the case of a first offence, a penalty not exceeding 0.5 of a penalty unit for each fish taken, possessed or landed in contravention of the prohibition;
  - b) in the case of a subsequent offence, a penalty not exceeding 1 penalty unit for each fish taken, possessed or landed in contravention of the prohibition.

## 9. Revocation

Unless sooner revoked, this Notice will be revoked on 31 March 2014.

## Fisheries Act 1995

### FISHERIES NOTICE NO. 6/2013

I, Anthony Hurst, Executive Director Fisheries Victoria, as delegate of the Minister for Agriculture and Food Security and having undertaken consultation in accordance with section 3A of the **Fisheries Act 1995** (the Act), make the following Fisheries Notice under section 152 of the Act: Dated 26 March 2013

ANTHONY HURST Executive Director Fisheries Victoria

## FISHERIES (EASTERN ABALONE ZONE) NOTICE NO. 6/2013

#### 1. Title

This Notice may be cited as the Fisheries (Eastern Abalone Zone) Notice No. 6/2013.

## 2. Objectives

The objective of this Notice is to fix minimum size limits for blacklip abalone taken under an Abalone Fishery Access Licence in the eastern abalone zone.

## 3. Authorising provision

This Notice is made under section 152 of the Act.

### 4. Commencement

This Notice comes into operation on 1 April 2013.

### 5. Definitions

660

In this Fisheries Notice –

**size zone** means any of the areas described in paragraphs (a) to (e) in column 1 of Schedule 1 in clause 6 of this Notice.

### 6. Minimum sizes for blacklip abalone taken from the eastern abalone zone

For the purposes of the Act, the minimum size with respect to the taking of blacklip abalone from Victorian waters as specified in column 1 of Schedule 1 is the size specified for those waters in Column 2 of Schedule 1.

#### Schedule 1

Schedule 1	
Column 1 Waters taken from	Column 2 Minimum size (Millimetres)
Victorian marine waters —  a) between longitudes 148°52.242′E and 149°18.558′E which includes reef codes; Pearl Point (22.08), Tamboon Reef (22.09), Clinton Rocks (22.10), Point Hicks (23.01) and Whaleback (23.02).	125
b) between longitudes 149°18.558′E and 149°27.204′E which includes reef codes; Mueller (23.03), Petrel point (23.04) and Island Point (127).	127
c) between longitudes 149°27.204′E and 149°32.76′E which includes reef codes; Big Rame (23.06), The Skerries (24.01, 24.02) and Easby Creek (24.03).	138
d) between longitudes 149°32.76′E and 149°39.372′E which includes reef codes; Red River (24.04), Secret Reef (24.05), Sand patch Point (24.06), Sand patch Point Lee (24.07) and Benedore (24.08).	127
e) between longitude 149°39.372′E and a straight line connecting coordinates longitude 149°40′35.90″E, latitude 37°41′2.89″S and longitude 149°41′22.46″E, latitude 37°41′27.66″S i.e. reef code Little Rame (24.09).	115

Coordinate Datum used: WGS84

**Notes:** There are offences in sections 68A and 68B of the Act relating to taking or possessing fish of a species that are less than the minimum size specified for that species of fish in this Notice. Various penalties apply.

Under section 152(3), of the Act, if a provision of this Notice is inconsistent with any regulations the Fisheries Notice prevails to the extent of the inconsistency. The general size limits specified in the Fisheries Regulations 2009 will continue to apply in circumstances where the size limits specified in clause 6 do not apply.

## 7. Abalone not to be taken from more than one size zone

- (1) For the purposes of section 67 of the Act
  - a) the taking of blacklip abalone under an Abalone Fishery Access Licence from more than one size zone on any fishing trip; or
  - b) the possession of blacklip abalone taken from more than one size zone onboard any boat being used under an Abalone Fishery Access Licence; or
  - c) the landing of of blacklip abalone taken under an Abalone Fishery Access Licence from more than one size zone;

is prohibited.

Note: It is an offence under section 67(3) of the Fisheries Act 1995 to fail to comply with a prohibition.

- (2) A person who contravenes the prohibition in sub-clause (1) is liable to a further penalty
  - a) in the case of a first offence, a penalty not exceeding 0.5 of a penalty unit for each fish taken, possessed or landed in contravention of the prohibition;
  - b) in the case of a subsequent offence, a penalty not exceeding 1 penalty unit for each fish taken, possessed or landed in contravention of the prohibition.

#### 8. Revocation

Unless sooner revoked, this Notice will be revoked on 31 March 2014.

### Fisheries Act 1995

### FURTHER QUOTA ORDER FOR THE ABALONE FISHERY

- I, Anthony Hurst, Executive Director Fisheries Victoria, as delegate of the Minister for Agriculture and Food Security and having undertaken consultation in accordance with section 3A of the **Fisheries Act 1995** (the Act), make the following Further Quota Order under section 66D of the Act:
- 1. This Order applies for the period commencing on 1 April 2013 and ending on 31 March 2014 ('the quota period').
- 2. The total allowable catch for blacklip abalone in the western abalone zone for the quota period is 49.0 tonnes of unshucked blacklip abalone.
- 3. The total allowable catch for blacklip abalone in the central abalone zone for the quota period is 279.0 tonnes of unshucked blacklip abalone.
- 4. The total allowable catch for blacklip abalone in the eastern abalone zone for the quota period is 432.5 tonnes of unshucked blacklip abalone.
- 5. The total allowable catch for greenlip abalone in the western abalone zone for the quota period is 0 tonnes of unshucked greenlip abalone.
- 6. The total allowable catch for greenlip abalone in the central abalone zone for the quota period is 3.4 tonnes of unshucked greenlip abalone.
- 7. The quantity of fish comprising an individual blacklip abalone quota unit in the western abalone zone for the quota period is 175.00 kilograms of unshucked blacklip abalone.
- 8. The quantity of fish comprising an individual blacklip abalone quota unit in the central abalone zone for the quota period is 410.29 kilograms of unshucked blacklip abalone.
- 9. The quantity of fish comprising an individual blacklip abalone quota unit in the eastern abalone zone for the quota period is 940.21 kilograms of unshucked blacklip abalone.
- 10. The quantity of fish comprising an individual greenlip abalone quota unit in the western abalone zone for the quota period is 0.00 kilograms of unshucked greenlip abalone.
- 11. The quantity of fish comprising an individual greenlip abalone quota unit in the central abalone zone for the quota period is 100.00 kilograms of unshucked greenlip abalone.

This Order commences on 1 April 2013 and remains in force until 31 March 2014.

Dated 26 March 2013

ANTHONY HURST Executive Director Fisheries Victoria

#### Food Act 1984

## REGISTRATION OF A FOOD SAFETY PROGRAM TEMPLATE

- I, Pauline Ireland, as delegate of the Secretary to the Department of Health, under section 19DB of the **Food Act 1984** (the Act) –
- 1. state that the template entitled 7-Eleven Food Safety Program Manual Version 5 (the template) is registered for use; and
- 2. specify that this template is suitable for use by food businesses trading as **7-Eleven** carried out at, on or from class 2 food premises.

In this instrument –

'class 2 food premises' means food premises declared to be class 2 food premises under section 19C of the Act.

This instrument takes effect on the date it is published in the Government Gazette.

Dated 22 March 2013

PAULINE IRELAND
Assistant Director
Food Safety and Regulation

### Food Act 1984

## REVOCATION OF REGISTRATION OF A FOOD SAFETY PROGRAM TEMPLATE

- I, Pauline Ireland, as delegate of the Secretary to the Department of Health
- (a) noting that the **7-Eleven Food Safety Program Version 4** was registered under section 19DB of the **Food Act 1984** (the Act) in a notice published in the Government Gazette on 13 January 2011;
- (b) revoke the registration of that food safety program template under section 19DB of the Act.

This revocation takes effect on the date this notice is published in the Government Gazette. Dated 22 March 2013

PAULINE IRELAND
Assistant Director
Food Safety and Regulation

#### Forests Act 1958

## DETERMINATION OF FIREWOOD COLLECTION AREAS

I, Graeme Taylor, District Manager, Heyfield, Department of Sustainability and Environment, make the following determination under section 57U of the **Forests Act 1958**.

#### **Definitions**

In this determination and with reference to a numbered item in the table in the determination:

- (a) *closing date*, being the date of revocation of the determination of a firewood collection area, means the date specified in column 6 of the item;
- (b) *opening date*, being the date on which the determination of a firewood collection area comes into operation, means the date specified in column 5 of the item or, if no date is specified, the date on which this determination is published in the Government Gazette.

#### Determination

Each area of State forest shown hatched on a plan lodged in the Central Plan Office of the Department of Sustainability and Environment, the number of which is shown in column 1 of an item in the table in this determination, is a firewood collection area for the purposes of section 57U of the **Forests Act 1958**, effective from the opening date for that area until the closing date for that area (inclusive).

Item	Column 1	Column 2	Column 3	Column 4	Column 5	Column 6
no.	LEGL no.	DSE region	DSE district	Name of firewood collection area	Opening date	Closing date
1	LEGL./12-345	Gippsland	Heyfield	Dargo	28/03/2013	30/06/2013
2	LEGL./13-119	Gippsland	Heyfield	Gibraltar Range	28/03/2013	30/06/2013

Table - Firewood collection areas

#### Notes

- 1. The information in columns 2, 3 and 4 of the table is for information only.
- 2. **DSE** means Department of Sustainability and Environment.
- 3. The legal plan of any firewood collection area may be obtained from the Central Plan Office of the DSE see <a href="https://www.landata.vic.gov.au/tpc/">https://www.landata.vic.gov.au/tpc/</a>. Maps of firewood collection areas that are open from time to time may be obtained from <a href="https://www.dse.vic.gov.au/firewood">www.dse.vic.gov.au/firewood</a>.
- There are no firewood collection areas open outside the firewood collection seasons as defined in the Forests Act 1958.

Dated 22 March 2013

GRAEME TAYLOR
District Manager, Heyfield
Department of Sustainability and Environment
as delegate of the Secretary to the
Department of Sustainability and Environment

### Forests Act 1958

### DETERMINATION OF FIREWOOD COLLECTION AREA

I, Michael Blackall, Acting District Manager Ovens, Department of Sustainability and Environment, make the following determination under section 57U of the **Forests Act 1958**.

#### **Definitions**

In this determination and with reference to a numbered item in the table in the determination:

- (a) *closing date*, being the date of revocation of the determination of a firewood collection area, means the date specified in column 6 of the item;
- (b) *opening date*, being the date on which the determination of a firewood collection area comes into operation, means the date specified in column 5 of the item or, if no date is specified, the date on which this determination is published in the Government Gazette.

#### **Determination**

Each area of State forest shown hatched on a plan lodged in the Central Plan Office of the Department of Sustainability and Environment, the number of which is shown in column 1 of an item in the table in this determination, is a firewood collection area for the purposes of section 57U of the **Forests Act 1958**, effective from the opening date for that area until the closing date for that area (inclusive).

Table	– Fire	wood	collect	ion	areas
 _					

Item	Column 1	Column 2	Column 3	Column 4	Column 5	Column 6
no.	LEGL no.	DSE region	DSE district	Name of firewood collection area	Opening date	Closing date
1	LEGL./13-145	North East	Ovens	Moyhu Timber Reserve	28/03/2013	30/06/2013

#### Notes

- 1. The information in columns 2, 3 and 4 of the table is for information only.
- 2. **DSE** means Department of Sustainability and Environment.

- 3. The legal plan of any firewood collection area may be obtained from the Central Plan Office of the DSE see <a href="https://www.landata.vic.gov.au/tpc/">https://www.landata.vic.gov.au/tpc/</a>. Maps of firewood collection areas that are open from time to time may be obtained from <a href="https://www.dse.vic.gov.au/firewood">www.dse.vic.gov.au/firewood</a>.
- 4. There are no firewood collection areas open outside the firewood collection seasons as defined in the **Forests Act 1958**.

Dated 25 March 2013

MICHAEL BLACKALL
Acting District Manager, Ovens
Department of Sustainability and Environment
as delegate of the Secretary to the
Department of Sustainability and Environment

## **Geographic Place Names Act 1998**

## NOTICE OF REGISTRATION OF GEOGRAPHIC NAMES

The Registrar of Geographic Names hereby gives notice of the registration of the undermentioned place names.

Feature Naming:

Change Request Number	Place Name	Naming Authority and Location
50659		Hobsons Bay City Council 95–105 Railway Avenue, Laverton 3028.

## Road Naming:

Change Request Number	Road Name	Locality	Proposer and Location
52182	Farley Road	Heathcote	Greater Bendigo City Council The road traverses west from Northern Highway.
53273	Marine Drive	Torquay	Surf Coast Shire Council Formerly known as part Nautical Rise. The road traverses west from Offshore Drive.
53279	Kuwarrk Lane	Torquay	Surf Coast Shire Council The road traverses east from Wadawurrung Way.
53290	Appleby Street	Curlewis	Greater Geelong City Council Formerly known as part Coriyule Road. The road traverses west from Jetty Road.

Office of Geographic Names Land Victoria 570 Bourke Street Melbourne 3000

JOHN E. TULLOCH Registrar of Geographic Names

#### **Health Services Act 1988**

#### HEALTH PURCHASING VICTORIA

**Purchasing Policy** 

Patient Food Preparation and Distribution

Notice of a Purchasing Policy Exemption

#### Overview

On 29 November 2007 Health Purchasing Victoria ('HPV') issued a purchasing policy ('the Policy') requiring that each health service named in the policy obtain its pre-prepared patient food from one of two Central Production Units ('CPUs') at Austin Health and Southern Health.

Pursuant to section 134A of the **Health Services Act 1988** (Vic.), HPV, now grants exemptions to this policy to Royal Victorian Eye and Ear Hospital ('RVEEH') and Royal Children's Hospital ('RCH'). Both exemptions become effective from the date of publication in the Government Gazette. RVEEH is exempted from the Policy until 30 October 2018 due to constraints in the current infrastructure on-site at RVEEH. RCH is exempted indefinitely from the Policy as RCH has its own kitchen facilities to provide the service of food preparation and distribution.

## Mineral Resources (Sustainable Development) Act 1990

#### DEPARTMENT OF PRIMARY INDUSTRIES

Exemption of Land from a Licence

I, David Boothroyd, Manager Earth Resources Tenements, pursuant to section 7 of the **Mineral Resources (Sustainable Development) Act 1990** and under delegation from the Minister for Energy and Resources, hereby exempt all that Crown land situated within the boundaries of exploration licence applications 5470, 5471 and 5472 from being subject to a licence application under the **Mineral Resources (Sustainable Development) Act 1990**.

Dated 21 March 2013

DAVID BOOTHROYD

Manager Earth Resources Tenements Earth Resources Regulation Victoria

## **Land Acquisition and Compensation Act 1986**

FORM 7

S. 21(a) Reg. 16

## Notice of Acquisition

Compulsory Acquisition of Interest in Land

The Roads Corporation (VicRoads) declares that by this notice it acquires the following interest in the land described as part of Crown Allotment 13C, Parish of Trawalla, comprising 3291 square metres and being land described in Certificate of Title Volume 7029 Folio 603, shown as Parcel 133 on Survey Plan 22442D.

Interest Acquired: That of Dynamic Flight Park Pty Ltd (ACN 088415712) and all other interests

Published with the authority of VicRoads.

For and on behalf of VicRoads

Signed NATALIE LAWLOR

Name Natalie Lawlor Dated 28 March 2013

## Land Acquisition and Compensation Act 1986

FORM 7

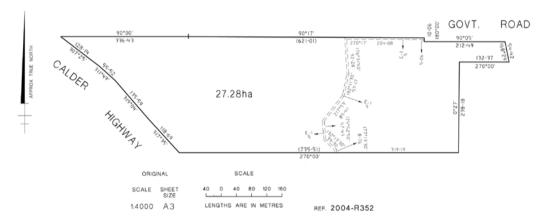
S. 21(a) Reg. 16

## Notice of Acquisition

Compulsory Acquisition of Interest in Land

The Coliban Region Water Corporation (ABN 96 549 082 363) of 37–45 Bridge Street, Bendigo 3550, declares that by this notice it acquires the following interest in the land described as Lot 1 on Title Plan 235249L, being more particularly contained within Certificate of Title Volume 5561, Folio 149:

An Easement for a Pipeline for Water Supply purposes over that part of the land shown as 'E-1' on the Plan of Creation of Easement (Ref 2004-R352) which is annexed hereto.



Published with the authority of the Coliban Region Water Corporation.

For and on behalf of the Coliban Region Water Corporation

Signed Andrew Cooney

Name ANDREW COONEY

Corporate Secretary

Dated 28 March 2013

## Plant Biosecurity Act 2010

## ORDER DECLARING A RESTRICTED AREA NEAR BURONGA (NSW) FOR THE CONTROL OF QUEENSLAND FRUIT FLY

I, Peter Walsh, Minister for Agriculture and Food Security, under section 32 of the **Plant Biosecurity Act 2010** make the following Order declaring a restricted area for the control of Queensland Fruit Fly and specifying the prohibitions, restrictions and requirements which are to operate in the restricted area.

Dated 18 March 2013

PETER WALSH MLA Minister for Agriculture and Food Security

## 1. Objective

The objective of this Order is to declare a restricted area for the control of Queensland Fruit Fly in Victoria, near Buronga (NSW), and to specify the prohibitions, restrictions and requirements which are to operate in the restricted area.

G13

## 2. Authorising provisions

This Order is made under section 20 of the Plant Biosecurity Act 2010.

### 3. Definition

In this Order -

**'accreditation program'** means any program under which a person is permitted to issue an assurance certificate, including any procedures available under the Interstate Certification Assurance (ICA) Scheme;

'Act' means the Plant Biosecurity Act 2010;

**'authorised person'** means a person authorised by the Department of Primary Industries;

'inspector' means a person authorised as an inspector under the Act;

'Queensland Fruit Fly' means the exotic pest Bactrocera tryoni (Froggatt); and

'Queensland Fruit Fly host material' means any fruit or vegetable listed in Schedule 1.

## 4. Restricted area for the control of Queensland Fruit Fly

The restricted area for the control of Queensland Fruit Fly is declared to be the area described in Schedule 2.

## 5. Prohibitions, restrictions and requirements

- (1) The removal from the restricted area into any part of Victoria of any Queensland Fruit Fly host material is prohibited.
- (2) Subclause (1) does not apply if the Queensland Fruit Fly host material is
  - (a) packed, labelled and certified in accordance with any conditions prescribed by an accreditation program administered by the Department of Primary Industries; or
  - (b) accompanied by a plant health declaration issued by an authorised person declaring that the host material has been treated in a manner approved by the Director, Plant Biosecurity and Product Integrity or the Plant Biosecurity Manager; or
  - (c) accompanied by a plant health certificate issued by an inspector certifying that the host material has been treated in a manner approved by the Director, Plant Biosecurity and Product Integrity or the Plant Biosecurity Manager.
- (3) The owners and occupiers of land described in Schedule 3 must give an inspector access to such land for the purposes of inspection, deployment of any lures or traps, application of any treatment or performance of any other actions which are necessary for the eradication or prevention of spread of the pest.
- (4) The owners or occupiers of land described in Schedule 3 must, on instruction from an inspector, strip Queensland Fruit Fly host materials from plants, collect and dispose of waste material, or treat the material in a manner approved by the Director, Plant Biosecurity and Product Integrity or the Plant Biosecurity Manager.

## 6. Verification of Consignments

Any Queensland Fruit Fly host material removed from the restricted area in accordance with clause 5(2), and the accompanying certificate or declaration, must be:

- (1) presented to an inspector for inspection; or
- (2) verified by a person accredited to do so by the Department of Primary Industries.

## Schedule 1

Abiu Eggplant Nectarine Feijoa Acerola Orange Apple Fig Passionfruit Apricot Goji Berry **Pawpaw** Granadilla Avocado Peach Babaco Peacharine Grape Banana Grapefruit Pear Black Sapote Grumichama Pepino Blackberry Guava Persimmon Blueberry Hog Plum Plum Boysenberry Jaboticaba Plumcot Brazil Cherry Jackfruit Pomegranate Breadfruit Jew Plum Prickly Pear Pummelo Caimito (Star Apple) Ju Jube Cape Gooseberry Kiwifruit Ouince Capsicum Lemon Rambutan Carambola (Starfruit) Lime Raspberry Rollinia Cashew Apple Loganberry Casimiroa (White Sapote) Santol Longan Cherimoya Loquat Sapodilla Cherry Lychee Shaddock Chilli Mandarin Soursop Citron Strawberry Mango

Cocoa Berry Mangosteen Sweetsop (Sugar Apple)

CumquatMedlarTamarilloCustard AppleMiracle FruitTangeloDateMulberryTomato

Durian Nashi Wax Jambu (Rose Apple)

## Schedule 2

The area of land in Victoria within a radius of fifteen kilometres of the outbreak epicentre at 142.18479° East, 34.16898° South.

## Schedule 3

The area of land in Victoria within a radius of one and a half kilometres of the outbreak epicentre at 143.142.18479° East, 34.16898° South.

Note: Section 33 of the **Plant Biosecurity Act 2010** provides that a person is guilty of an offence and liable for a penalty not exceeding 60 penalty units in the case of a natural person, and 300 penalty units in the case of a body corporate, for moving any host material from a restricted area contrary to any restrictions, unless authorised to do so by a permit issued by an Inspector.

#### Water Act 1989

#### PUBLIC NOTICE

Emergency Management Plan

City West Water Corporation (City West Water)

Notice under Section 159C of the Water Act 1989

City West Water has amended its Emergency Management Plan under section 159B of the **Water Act 1989**, which has regard to the obligations contained in its Statement of Obligation, made by the Minister for Water under section 4I of the **Water Industry Act 1994**.

City West Water

Website: www.citywestwater.com.au

Telephone: 131 691

Postal address: Locked Bag 350, Sunshine, Victoria 3020



# EXCISION OF LAND FROM SPECIFIED LOWER MURRAY URBAN AND RURAL WATER CORPORATION IRRIGATION DISTRICTS

The Lower Murray Urban and Rural Water Corporation Board by resolution diminishes the extent of the Merbein Irrigation District and the First Mildura Irrigation District by removing the parcels of land as described below from each specified District.

## MERBEIN IRRIGATION DISTRICT

Plan of Subdivision PS522945C Version 3

Lots 1 to 10 and Reserve No. 1 and

Road Reserve R1

Lot 1 LP111599, Lot 1 LP200424

Plan of Subdivision PS522946A V4

Lots 11 to 16. Reserve No. 1 and

Road Reserve R1

Lot 1 TP318537 and CA 2E

River Avenue, Baines Court and Munro Court

Being Crown Allotment Parts 1, 2 and 2E

Section A, Parish of Mildura

## Total Area 8.830 ha

Plan of Subdivision PS513109S Version 5

Lots 4 to 11 and Road Reserve R1

Lot 1 LP80259

Lot 1 LP213254

Plan of Subdivision PS542486V Version 6

Lots 2 to 11 and Road Reserve R1

McEdward Street, Clifton Hill and Garret Court

Being Crown Allotment Parts 3 and 4

Section A. Parish of Mildura

Total Area 8.81 ha

#### FIRST MILDURA IRRIGATION DISTRICT

Lot 2 Plan of Subdivision LP142802

Lot 6 Plan of Subdivision PS 535169

Lot 1 Plan of Subdivision TP 248266

Ontario Avenue and Riverside Avenue, Mildura

#### Total Area 4.447 ha

Lot 3 Plan of Subdivision PS 625768Y

Cureton Avenue, Mildura

#### Total Area 0.887 ha

Lot 1 to 4 Plan of Subdivision PS 642721F

Benetook Avenue, Mildura

#### Total Area 3.364 ha

Lot 1 Plan of Subdivision TP676259V

San Mateo Avenue, Mildura

#### Total Area 1.011 ha

Lots 1 to 80, Reserve No. 1 and

Road Reserves R1

Plan of Subdivision PS642720H V4

Eastside Drive, Mildura

#### Total Area 7.303 ha

Plan of Subdivision PS534497L V4

Reserve No. 1 +

Plan of Subdivision PS541868S V1

Lots 2 to 46, CM1, CM2

Road Reserves R1 +

Plan of Subdivision PS547142D V1 Lot 1 +

Plan of Subdivision PS609471Q V3

Lots 1 to 5, 20, 23 and S3

Road Reserves R1 +

Plan of Subdivision PS 641571

Lots 21 and 22

Road Reserves R1

Philippa Crescent and Ontario Park Drive

Total Area 12.139 ha

RON LEAMON Managing Director

#### Wildlife Act 1975

## WILDLIFE (PROHIBITION ON GAME HUNTING) NOTICE NO. 2/2013

I, Peter Walsh, Minister for Agriculture and Food Security, and I, Ryan Smith, Minister for Environment and Climate Change, make the following Notice:

Dated 14 March 2013

PETER WALSH MLA

Minister for Agriculture and Food Security

Dated 15 March 2013

RYAN SMITH MP

Minister for Environment and Climate Change

## 1. Objective

The objective of this Notice is to prohibit absolutely the taking, destroying or hunting in Victoria of Sambar Deer (*Cervus unicolor*) with the use of certain equipment during a specified period.

## 2. Authorising provision

This Notice is made under section 86 of the Wildlife Act 1975.

## 3. Hunting Sambar Deer with the use of certain hounds prohibited

The taking, destroying or hunting of Sambar Deer in the circumstances where a hound listed in the table below is used, is prohibited from 1 April 2013 until 4 April 2013, inclusive.

Hounds (Common Name)	
Bloodhound	
Beagle	
Harrier	

#### 4. Contravention of Notice

A person must not contravene any part of this Notice.

Penalty: 25 penalty units.

#### Wildlife Act 1975

## WILDLIFE (PROHIBITION ON GAME HUNTING) NOTICE NO. 3/2013

I, Peter Walsh, Minister for Agriculture and Food Security, and I, Ryan Smith, Minister for Environment and Climate Change, make the following Notice:

## PETER WALSH MLA

Minister for Agriculture and Food Security

Dated 21 March 2013

RYAN SMITH MP

Minister for Environment and Climate Change

Dated 21 March 2013

## 1. Objective

The objective of this Notice is to prohibit absolutely the taking, destroying or hunting in Victoria of certain taxa of game duck during a specified period at a specified location.

## 2. Authorising provision

This Notice is made under section 86 of the Wildlife Act 1975.

## 3. Reference to a taxon of game duck

For the purposes of this notice, a reference to a taxon of game duck is a reference to a game bird specified in the table below.

Common Name	Scientific Name	
Australasian (Blue-winged) Shoveler	Anas rhynchotis	
Pink-eared Duck	Malacorhynchus membranaceus	
Hardhead (White-eyed) Duck	Aythya australis	
Pacific Black Duck	Anas superciliosa	
Chestnut Teal	Anas castanea	
Grey Teal	Anas gibberifrons	
Australian Shelduck (Mountain Duck)	Tadorna tadornoides	
Australian Wood Duck (Maned Duck)	Chenonetta jubata	

## 4. Hunting of game duck prohibited

The taking, destroying or hunting of any taxon of game duck is prohibited from the beginning of 29 March 2013 until 10 June 2013, inclusive, in the areas described in the Schedule.

## 5. Contravention of Notice

A person must not contravene any part of this Notice.

Penalty: 25 penalty units.

## Schedule

In the area indicated by the grid coordinates below and bounded on the north by Towns Road; bounded on the west by Barraport South Road; bounded on the south by Bakers, Catumnal Dam and Curran Roads; and, bounded on the east by Osborne and Boort–Quambatook Roads, north-west of the Township of Boort in the municipality of Buloke.



674

## Planning and Environment Act 1987

#### BANYULE PLANNING SCHEME

Notice of Approval of Amendment

Amendment C89

The Minister for Planning has approved Amendment C89 to the Banyule Planning Scheme.

The Amendment comes into operation on the date this notice is published in the Government Gazette.

The effect of the Amendment is to extend the expiry date of Clause 22.02 which gives effect to the Residential Neighbourhood Character Policy on an interim basis until 30 June 2013.

A copy of the Amendment can be inspected, free of charge, at the Department of Planning and Community Development website at www.dpcd.vic.gov.au/planning/publicinspection and free of charge, during office hours, at the offices of the Banyule City Council Service Centres, 9–13 Flintoff Street, Greensborough; 275 Upper Heidelberg Road, Ivanhoe, and 44 Turnham Avenue, Rosanna.

JOHN PHILLIPS
Director
Planning and Building Systems
Department of Planning and Community Development

## Planning and Environment Act 1987

BAW BAW PLANNING SCHEME Notice of Approval of Amendment Amendment C96

The Minister for Planning has approved Amendment C96 to the Baw Baw Planning Scheme.

The Amendment comes into operation on the date this notice is published in the Government Gazette.

The Amendment rezones the land from Industrial 1 Zone and Business 4 Zone to Special Use Zone 5, removes the Development Plan Overlay Schedule 6 from the land and modifies the Warragul Structure Plan in clause 22.02.1 to show the revised zone.

A copy of the Amendment can be inspected, free of charge, at the Department of Planning and Community Development website at www.dpcd.vic.gov.au/planning/publicinspection and free of charge, during office hours, at the offices of Baw Baw Shire Council, Customer Service Centre, 61 Smith Street, Warragul.

#### **BULOKE PLANNING SCHEME**

Notice of Approval of Amendment

Amendment C26

The Minister for Planning has approved Amendment C26 to the Buloke Planning Scheme.

The Amendment comes into operation on the date this notice is published in the Government Gazette

The Amendment:

- rezones land at 4 Learmonth Street, Charlton, from Township Zone and Business 1 Zone to Public Use Zone 3 (Health & Community);
- deletes the HO10 (Former State School) and amends the boundaries of the HO9 (Town Centre) on Map 40HO; and
- amends the Schedule to the Heritage Overlay to correct an error in the heading of the sixth column and to remove the heritage place HO10;

to facilitate the construction of a new hospital for Charlton.

The Minister has granted the following permit(s) under Division 5 Part 4 of the Act:

Permit No.	Description of Land	
486/12	4 Learmonth Street, Charlton	

A copy of the Amendment and permit/s can be inspected, free of charge, at the Department of Planning and Community Development website at www.dpcd.vic.gov.au/planning/publicinspection and free of charge, during office hours, at the offices of the Buloke Shire Council, 1 High Street, Charlton

JOHN PHILLIPS
Director
Planning and Building Systems
Department of Planning and Community Development

## Planning and Environment Act 1987

GLEN EIRA PLANNING SCHEME

Notice of Approval of Amendment

Amendment C93

The Minister for Planning has approved Amendment C93 to the Glen Eira Planning Scheme.

The Amendment comes into operation on the date this notice is published in the Government Gazette.

The Amendment removes Clause 22.04 'Commercial Centres Policy' from the Glen Eira Planning Scheme and transfers one policy statement from Clause 22.04-3 'Policy' to Clause 21.06-2 'Business' of the Municipal Strategic Statement. It also deletes any reference to the Commercial Centres Policy in the Municipal Strategic Statement.

A copy of the Amendment can be inspected, free of charge, at the Department of Planning and Community Development website at www.dpcd.vic.gov.au/planning/publicinspection and free of charge, during office hours, at the offices of the Glen Eira City Council, corner Hawthorn and Glen Eira Roads, Caulfield, and on Council's website at www.gleneira.vic.gov.au

#### 676

#### **Planning and Environment Act 1987**

#### GOLDEN PLAINS PLANNING SCHEME

Notice of Approval of Amendment
Amendment C58

The Minister for Planning has approved Amendment C58 to the Golden Plains Planning Scheme.

The Amendment comes into operation on the date this notice is published in the Government Gazette.

The Amendment makes various mapping corrections, applies the Design and Development Overlay Schedule 5 to areas in Batesford and Inverleigh and updates the Schedule to the Farming Zone, Schedules 5 and 9 to the Design and Development Overlay and Schedule 11 to the Development Plan Overlay to improve useability and insert a new permit exemption.

A copy of the Amendment can be inspected, free of charge, at the Department of Planning and Community Development website at www.dpcd.vic.gov.au/planning/publicinspection and free of charge, during office hours, at the offices of the Golden Plains Shire Council, 2 Pope Street, Bannockburn.

JOHN PHILLIPS
Director
Planning and Building Systems
Department of Planning and Community Development

## Planning and Environment Act 1987

HEPBURN PLANNING SCHEME Notice of Approval of Amendment Amendment C55

The Hepburn Shire Council has approved Amendment C55 to the Hepburn Planning Scheme.

The Amendment comes into operation on the date this notice is published in the Government Gazette.

The Amendment seeks to rezone the land at Crown Allotment 6 Section 41C Township and Parish of Creswick, which is privately owned, from Public Park and Recreation Zone to Residential 1 Zone.

The Amendment was approved by the Hepburn Shire Council on 26 February 2013 in accordance with authorisation given by the Minister under section 11(1) of the **Planning and Environment Act 1987** on 6 March 2012. The authorisation has not been withdrawn.

The Amendment includes the following incorporated document:

- List of changes to the Hepburn Planning Scheme
- Explanatory Report
- Instruction Sheet
- Part of Planning Scheme Map 20.

A copy of the Amendment can be inspected, free of charge, at the Department of Planning and Community Development website at www.dpcd.vic.gov.au/planning/publicinspection and free of charge, during office hours, at the offices of the Hepburn Shire Council.

#### HEPBURN PLANNING SCHEME

Notice of Approval of Amendment

Amendment C57

The Hepburn Shire Council has approved Amendment C57 to the Hepburn Planning Scheme.

The Amendment comes into operation on the date this notice is published in the Government Gazette.

The Amendment rezones the land affected by the Amendment from Farming Zone (FZ) to Public Use Zone 5 (Cemetery/Crematorium).

The Amendment was approved by the Hepburn Shire Council on 26 February 2013 in accordance with authorisation given by the Minister under section 11(1) of the **Planning and Environment Act** 1987 on 25 September 2012. The authorisation has not been withdrawn.

The Amendment includes the following incorporated document:

- List of changes to the Hepburn Planning Scheme
- Explanatory Report
- Instruction Sheet
- Part of Planning Scheme Map 36.

A copy of the Amendment can be inspected, free of charge, at the Department of Planning and Community Development website at www.dpcd.vic.gov.au/planning/publicinspection and free of charge, during office hours, at the offices of the Hepburn Shire Council.

JOHN PHILLIPS
Director
Planning and Building Systems
Department of Planning and Community Development

#### Planning and Environment Act 1987

#### KNOX PLANNING SCHEME

Notice of Approval of Amendment

Amendment C110

The Minister for Planning has approved Amendment C110 to the Knox Planning Scheme.

The Amendment comes into operation on the date this notice is published in the Government Gazette.

The Amendment makes a number of zoning changes to correct mapping anomalies within the Municipality, removes redundant controls and updates the titles of various reference documents throughout the Scheme. The Amendment also updates various provisions of Scheme to reflect State policy on bushfire matters.

A copy of the Amendment can be inspected, free of charge, at the Department of Planning and Community Development website at www.dpcd.vic.gov.au/planning/publicinspection and free of charge, during office hours, at the offices of the Knox City Council, 511 Burwood Highway, Wantirna South.

## LATROBE PLANNING SCHEME Notice of Approval of Amendment Amendment C65

The Minister for Planning has approved Amendment C65 to the Latrobe Planning Scheme.

The Amendment comes into operation on the date this notice is published in the Government Gazette.

The Amendment applies the Public Acquisition Overlay Schedule 1 and 4, relocates the Heritage Overlay for the Strzelecki Memorial, and amends Clauses 45.01, 52.03 and 81.01 to incorporate the 'Princes Highway Duplication, Traralgon East to Kilmany, Incorporated Document November 2012' into the planning scheme to allow the duplication of the Princes Highway between Traralgon East and Kilmany.

A copy of the Amendment can be inspected, free of charge, at the Department of Planning and Community Development website at www.dpcd.vic.gov.au/planning/publicinspection and free of charge, during office hours, at the offices of the Latrobe City Council, 141 Commercial Road, Morwell.

JOHN PHILLIPS
Director
Planning and Building Systems
Department of Planning and Community Development

## Planning and Environment Act 1987

#### MARIBYRNONG PLANNING SCHEME

Notice of Approval of Amendment Amendment C89

The Minister for Planning has approved Amendment C89 to the Maribyrnong Planning Scheme.

The Amendment comes into operation on the date this notice is published in the Government Gazette.

The Amendment rezones 125 and 129–155 Francis Street, Yarraville, from Industrial 3 Zone to part Residential 1 Zone and part Public Park and Recreation Zone, removes the Heritage Overlay (HO124), applies the Environmental Audit Overlay to the land and applies the Development Plan Overlay Schedule 15 to part of the land.

A copy of the Amendment can be inspected, free of charge, at the Department of Planning and Community Development website at www.dpcd.vic.gov.au/planning/publicinspection and free of charge, during office hours, at the offices of Maribyrnong City Council, corner Hyde and Napier Streets, Footscray.

#### MELBOURNE PLANNING SCHEME

## Notice of Approval of Amendment

Amendment C194

The Minister for Planning has approved Amendment C194 to the Melbourne Planning Scheme.

The Amendment comes into operation on the date this notice is published in the Government Gazette.

The land affected by the Amendment is to be known as 70 Southbank Boulevard, Southbank (with a site address of 115–221 City Road, across three titles, being Lot 1 and Lot 2 on Plan of Subdivision 334458M and Crown Allotment 45 to 50A, Section 81 of PC354099Q).

The Amendment proposes to include a new Incorporated Document at the Schedule to Clauses 52.03 and 81.01 to provide for development of Australia 108 at 70 Southbank Boulevard, Southbank.

A copy of the Amendment can be inspected, free of charge, at the Department of Planning and Community Development website at www.dpcd.vic.gov.au/planning/publicinspection and free of charge, during office hours, at the offices of the Melbourne City Council, Level 3, 240 Little Collins Street, Melbourne.

JOHN PHILLIPS
Director
Planning and Building Systems
Department of Planning and Community Development

## Planning and Environment Act 1987

MORELAND PLANNING SCHEME

Notice of Approval of Amendment

Amendment C83

The Minister for Planning has approved Amendment C83 to the Moreland Planning Scheme.

The Amendment comes into operation on the date this notice is published in the Government Gazette.

#### The Amendment:

- applies an Erosion Management Overlay to approximately 2,400 properties in Gowanbrae, Glenroy, Oak Park, Brunswick West, Brunswick East, Pascoe Vale, Pascoe Vale South, Coburg, Coburg North and Fawkner;
- introduces the Erosion Management Overlay and the Schedule to the Erosion Management Overlay into the Moreland Planning Scheme;
- amends Clause 21.05 and the Schedule to Clause 61.03; and
- amends the Schedule to Clause 81.01 to include the 'Geotechnical Declaration and Verification Form, Moreland City Council, November 2012' as an incorporated document in the Moreland Planning Scheme.

A copy of the Amendment can be inspected, free of charge, at the Department of Planning and Community Development website at www.dpcd.vic.gov.au/planning/publicinspection and free of charge, during office hours, at the offices of the Moreland City Council, Moreland Citizens Service Centre, 90 Bell Street, Coburg.

#### WARRNAMBOOL PLANNING SCHEME

Notice of Approval of Amendment Amendment C70

The Minister for Planning has approved Amendment C70 to the Warrnambool Planning Scheme.

The Amendment comes into operation on the date this notice is published in the Government Gazette.

The Amendment rezones land at 154 Raglan Parade from Residential 1 Zone to Business 1 Zone, deletes Design and Development Overlay Schedule 4 and Development Plan Overlay Schedule 1 from the land, amends the Schedule to the Business 1 Zone and amends Clause 21.07-4 of the Municipal Strategic Statement.

The Minister has granted the following permit under Division 5 Part 4 of the Act:

Permit No.	Description of Land	
129/2011	154 Raglan Parade, Warrnambool	

A copy of the Amendment and permit/s can be inspected, free of charge, at the Department of Planning and Community Development website at www.dpcd.vic.gov.au/planning/publicinspection and free of charge, during office hours, at the offices of the Warrnambool City Council, 25 Liebig Street, Warrnambool.

JOHN PHILLIPS
Director
Planning and Building Systems
Department of Planning and Community Development

#### Planning and Environment Act 1987

## WELLINGTON PLANNING SCHEME

Notice of Approval of Amendment

Amendment C76

The Minister for Planning has approved Amendment C76 to the Wellington Planning Scheme.

The Amendment comes into operation on the date this notice is published in the Government Gazette.

The Amendment applies the Public Acquisition Overlay Schedule 1 and amends Clauses 45.01, 52.03 and 81.01 to incorporate the Princes Highway Duplication, Translgon East to Kilmany, Incorporated Document November 2012 into the planning scheme to allow the duplication of the Princes Highway between Translgon East and Kilmany.

A copy of the Amendment can be inspected, free of charge, at the Department of Planning and Community Development website at www.dpcd.vic.gov.au/planning/publicinspection and free of charge, during office hours, at the offices of the Wellington Shire Council, 70 Foster Street, Sale.

JOHN PHILLIPS
Director
Planning and Building Systems

Department of Planning and Community Development

#### WHITEHORSE PLANNING SCHEME

Notice of Approval of Amendment

Amendment C108

The Minister for Planning has approved Amendment C108 to the Whitehorse Planning Scheme.

The Amendment comes into operation on the date this notice is published in the Government Gazette.

The Amendment introduces a new Clause 22.17 – Gaming and changes Clause 21.06 – Housing and Clause 21.07 – Economic Development.

A copy of the Amendment can be inspected, free of charge, at the Department of Planning and Community Development website at www.dpcd.vic.gov.au/planning/publicinspection and free of charge, during office hours, at the offices of the Whitehorse City Council, 379–397 Whitehorse Road. Nunawading.

JOHN PHILLIPS
Director
Planning and Building Systems
Department of Planning and Community Development

## Planning and Environment Act 1987

## WHITEHORSE PLANNING SCHEME

Notice of Approval of Amendment

Amendment C150

The Minister for Planning has approved Amendment C150 to the Whitehorse Planning Scheme.

The Amendment comes into operation on the date this notice is published in the Government Gazette.

The Amendment facilitates the Mitcham Road and Rooks Road grade separation project by rezoning part of the project area to a Public Use Zone Schedule 4 (Transport) and incorporating the 'Mitcham Road and Rooks Road Rail Separation Project Incorporated Document, November 2012' into the Whitehorse Planning Scheme.

A copy of the Amendment can be inspected, free of charge, at the Department of Planning and Community Development website at www.dpcd.vic.gov./au/planning/publicinspection and free of charge, during office hours, at the offices of the Whitehorse City Council, Civic Centre, 379 Whitehorse Road, Nunawading.

CARDINIA PLANNING SCHEME

Notice of Ratification of Amendment

Amendment C104

Amendment C104 to the Cardinia Planning Scheme has been ratified by Parliament under sections 46AG and 46AH of the **Planning and Environment Act 1987**.

The Amendment comes into operation on the date this notice is published in the Government Gazette.

#### The Amendment:

- rezones the land at 13 and 15 Wheeler Road, 310 Snell Road, Maryknoll, from a Green Wedge Zone to a Low Density Residential Zone;
- applies the Design and Development Overlay Schedule 1 (DDO1) to 13 and 15 Wheeler Road, and 310 Snell Road, Maryknoll; and
- amends the Schedule to the Low Density Residential Zone to specify a minimum lot size in Maryknoll of 0.8 ha.

A copy of the Amendment can be inspected, free of charge, at the Department of Planning and Community Development website at www.dpcd.vic.gov.au/planning/publicinspection and free of charge, during office hours, at the offices of the Cardinia Shire Council.

## ORDERS IN COUNCIL

## Crown Land (Reserves) Act 1978

## NOTICE OF INTENTION TO REVOKE TEMPORARY RESERVATIONS

Order in Council

The Governor in Council under section 10 of the **Crown Land (Reserves) Act 1978** gives notice of intention to revoke the following temporary reservations:

OXLEY – The site in the Parish of Oxley, being Crown Allotment 3A, Sec 8A, containing 1720 square metres, more or less, deemed to be set apart as a site for a State School. – (09L7-6412) WYCHITELLA – The temporary reservation by Order in Council of 6 February, 2002 of an area of 472 hectares, more or less, of land being Crown Allotments 2001 & 16B, Parish of Wychitella as a site for Management of wildlife preservation of wildlife habitat, so far only as the portion containing 10.4 hectares, more or less, shown as Crown Allotment 2026, Parish of Wychitella on plan LEGL./12-037 lodged in the Central Plan Office of the Department of Sustainability and Environment. - (06L6-10670)

TRAGOWEL – The temporary reservation by Order in Council of 15 November, 1988 of an area of 137 hectares, more or less, of land in the Parish of Tragowel as a site for Management of Wildlife, **so far only as** the portion containing 2.9 hectares, more or less, being Crown Allotment 2119, Parish of Tragowel as shown hatched on Plan No. LEGL./12-020 lodged in the Central Plan Office of the Department of Sustainability and Environment. – (Rs 13965)

TRAGOWEL – The temporary reservation by Order in Council of 1 June, 1915 of an area of 9.3 hectares, more or less, of land in the Parish of Tragowel as a site for Public Recreation. – (Rs 0773)

This Legislative Instrument is effective from the date on which it is published in the Government Gazette.

Dated 26 March 2013 Responsible Minister RYAN SMITH Minister for Environment and Climate Change

BONNIE TAYLOR Acting Clerk of the Executive Council

## Crown Land (Reserves) Act 1978

## REVOCATION OF TEMPORARY RESERVATIONS

Order in Council

The Governor in Council under section 10 of the **Crown Land (Reserves) Act 1978** revokes the following temporary reservations:

DERRIMUT – The temporary reservation by Order in Council of 8 April, 1889 of an area of 8044 square metres, more or less, of land in the Parish of Derrimut (formerly being part of Crown Allotment 5, Section 21) as a site for a State School. – (Rs 37134)

GUNBOWER – The temporary reservation by Order in Council of 17 October, 1885 of an area of 16.19 hectares, more or less, of land in Section 5, Parish of Gunbower as a site for Public Purposes, revoked as to part by Order in Council of 29 April, 1969 so far as the balance remaining containing 9.3 hectares, more or less. – (Rs 4507)

KINYPANIAL – The temporary reservation by Order in Council of 30 August, 2005 of an area of 13 hectares, more or less, of land being Crown Allotment 26A, Parish of Kinypanial as a site for Public purposes. – (06L6-10929)

WHITFIELD – The temporary reservation by Order in Council of 25 October, 1886 of an area of 109.80 hectares, more or less, of land in the Parish of Whitfield as a site for Public purposes. – (Rs 2395)

WHITFIELD and WHITFIELD SOUTH – The temporary reservation by Order in Council of 21 January, 1931 of an area of 192.52 hectares, more or less, of land in the Parishes of Whitfield and Whitfield South as a site for Public purposes. – (Rs 4095)

This Legislative Instrument is effective from the date on which it is published in the Government Gazette.

Dated 26 March 2013 Responsible Minister RYAN SMITH Minister for Environment and Climate Change

BONNIE TAYLOR Acting Clerk of the Executive Council

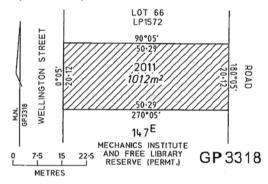
## Crown Land (Reserves) Act 1978 TEMPORARY RESERVATION OF CROWN LANDS

Order in Council

The Governor in Council under section 4(1) of the **Crown Land (Reserves) Act 1978** temporarily reserves the following Crown lands which in his opinion are required for the purposes mentioned:—

# MUNICIPAL DISTRICT OF THE EAST GIPPSLAND SHIRE COUNCIL

BAIRNSDALE – Public Recreation; area 1012 square metres, being Crown Allotment 2011, Parish of Bairnsdale as indicated by hatching on plan GP3318 hereunder. – (GP3318) – (16L9-5817)



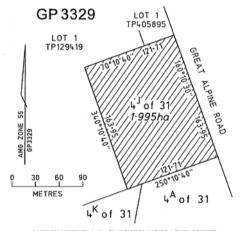
## MUNICIPAL DISTRICTS OF THE SOUTH GIPPSLAND & WELLINGTON SHIRE COUNCILS

HEDLEY, ALBERTON, ALBERTON WEST, TOORA, WELSHPOOL & WONGA WONGA SOUTH – Public Purposes (Rail Trail), being Crown Allotments 2004 & 2020, Parish of Wonga Wonga South and Crown Allotments 2032, 2034 & 2036, Parish of Toora [total area 45.3 hectares, more or less], as shown outlined red on Plan No. LEGL./12-005 lodged in the Central Plan Office of the Department of Sustainability and Environment; Crown Allotments 2005, 2037, 2039 & 2042, Parish of Toora and Crown Allotments 2009, 2010 & 2013, Parish of Welshpool [total area 62.6 hectares. more or less], as shown outlined red on Plan No. LEGL./12-006 lodged in the Central Plan Office of the Department of Sustainability and Environment: Crown Allotment 22E, Section B & Crown Allotment 2014, Parish of Welshpool and Crown Allotment 1A, Section 5 & Crown Allotment 2002, Township of Hedley, Parish of Welshpool and Crown Allotments 72B & 2019, Parish of Alberton West [total area 38.9 hectares.

more or less], as shown outlined red on Plan No. LEGL./12-009 lodged in the Central Plan Office of the Department of Sustainability and Environment; and Crown Allotments 2003, 2021 & 2022, Parish of Alberton West and Crown Allotments 2001, 2010 & 2011, At Alberton, Parish of Alberton East [total area 40.2 hectares, more or less], as shown outlined red on Plan No. LEGL./12-010 lodged in the Central Plan Office of the Department of Sustainability and Environment. – (152000791)

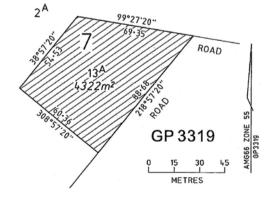
# MUNICIPAL DISTRICT OF THE ALPINE SHIRE COUNCIL

BARWIDGEE – Public Recreation and Conservation of an area of natural interest, area 1.995 hectares, being Crown Allotment 4J, Section 31, Parish of Barwidgee as indicated by hatching on plan GP3329 hereunder. – (GP3329) – (1109479)



MUNICIPAL DISTRICT OF THE CITY OF WODONGA

BONEGILLA – Conservation of an area of natural interest; area 4322 square metres, being Crown Allotment 13A, Section 7, Parish of Bonegilla as indicated by hatching on plan GP3319 hereunder. – (GP3319) – (L8-7908)



# MUNICIPAL DISTRICT OF THE GANNAWARRA SHIRE COUNCIL


MACORNA – Propagation or management of wildlife or the preservation of wildlife habitat; total area 14 hectares, more or less, being Crown Allotments 2154, 2159, 2160 & 2168, Parish of Gannawarra as shown coloured green on Plan No. LEGL./12-021 lodged in the Central Plan Office of the Department of Sustainability and Environment. – (0607487)

## MUNICIPAL DISTRICT OF THE SWAN HILL RURAL CITY COUNCIL

WINNAMBOOL – Conservation of an area of natural interest; area 10.61 hectares, being Crown Allotment 2001, Parish of Winnambool as shown hatched on Plan No. LEGL./11-074 lodged in the Central Plan Office of the Department of Sustainability and Environment. – (2019506)

# MUNICIPAL DISTRICT OF THE LODDON SHIRE COUNCIL

WYCHITELLA – Propagation or management of wildlife or the preservation of wildlife habitat; area 12.48 hectares, being Crown Allotment 16A, Parish of Wychitella as indicated by hatching on plan GP3312 hereunder. – (GP3312) – (062012174)



MUNICIPAL DISTRICT OF THE RURAL CITY OF WANGARATTA

WHITFIELD and WHITFIELD SOUTH – Conservation of an area of natural beauty; being Crown Allotment 41A, Section 1, Parish of Whitfield (area 42 hectares, more or less) and Crown Allotment 2014, Parish of Whitfield South (area 1034 hectares, more or less) as shown hatched on Plan No. LEGL./10-263 lodged in the Central Plan Office of the Department of Sustainability and Environment. – (1107183)

This Legislative Instrument is effective from the date on which it is published in the Government Gazette

Dated 26 March 2013 Responsible Minister RYAN SMITH Minister for Environment and Climate Change

BONNIE TAYLOR Acting Clerk of the Executive Council

## Crown Land (Reserves) Act 1978

# SPECIFY PURPOSE OF PERMANENTLY RESERVED CROWN LANDS

Order in Council

The Governor in Council under section 4(5) of the **Crown Land (Reserves) Act 1978** specifies that the following Crown land, which is permanently reserved for an unspecified purpose, be permanently reserved for the purposes of propagation or management of wildlife or the preservation of wildlife habitat:—

# MUNICIPAL DISTRICT OF THE GANNAWARRA SHIRE COUNCIL

MACORNA - Crown Allotments 2162 & 2165, Parish of Macorna (total area 17.8 hectares, more or less) as coloured pink on plan No. LEGL./12-021 lodged in the Central Plan Office of the Department of Sustainability and Environment and being portion of the bed and banks of Pyramid Creek being part of the land permanently reserved for Public purposes by Order in Council of 23 May, 1881 (vide Government Gazette of 27 May, 1881 - page 1389) and Crown Allotments 2163, 2164, 2166 & 2167, Parish of Macorna (total area 25.6 hectares, more or less) as coloured vellow on plan No. LEGL./12-021 lodged in the Central Plan Office of the Department of Sustainability and Environment and being portion of the bed and banks of Pyramid Creek being the land permanently reserved for Public purposes by Order in Council of 25 September, 1973 (vide Government Gazette of 3 October, 1973 – page 3390).

File Ref: 0607487

This Legislative Instrument is effective from the date on which it is published in the Government Gazette.

Dated 26 March 2013 Responsible Minister RYAN SMITH Minister for Environment and

Climate Change

BONNIE TAYLOR Acting Clerk of the Executive Council

#### Crown Land (Reserves) Act 1978

DISSOLUTION OF INCORPORATED COMMITTEES OF MANAGEMENT

Order in Council

The Governor in Council under section 14A(7) of the **Crown Land (Reserves) Act 1978** dissolves the incorporated committees of management described hereunder:–

- the 'Neerim North Soldiers Memorial Reserve Incorporated' (constituted by Order in Council of 12 July, 2005 vide Government Gazette of 14 July, 2005 – page 1580); File Ref: Rs 9804 [1504348];
- 2. the 'Spicer Reserve (St Andrews) Committee of Management Incorporated' (constituted by Order in Council of 19 July, 2005 vide Government Gazette of 21 July, 2005 page 1622; File Ref: Rs 13340 [1204986];
- 3. the 'Mernda River Management Group Incorporated' (constituted by Order in Council of 11 September, 2001 vide Government Gazette of 13 September, 2001 page 2330; File Ref: Rs 4347 [06COM6680]; and
- 4. the 'Spring Valley Recreation Reserve Incorporated' (constituted by Order in Council of 16 March, 1999 vide Government Gazette of 18 March, 1999 pages 692 & 693); File Ref: Rs 0400 [0902272].

This Legislative Instrument is effective from the date on which it is published in the Government Gazette.

Dated 26 March 2013 Responsible Minister RYAN SMITH Minister for Environment and Climate Change

BONNIE TAYLOR Acting Clerk of the Executive Council

## EastLink Project Act 2004

# REVOCATION OF RESERVATION ON TERMINATION OF LICENCE

Order in Council

The Governor in Council under section 99(2) of the **EastLink Project Act 2004** ('the Act'), on the recommendation of the Minister for Roads, given in accordance with section 99(1) of the Act:

- subject to paragraph (2), revokes the temporary reservations of land described in paragraphs (1) and (2) of the Order in Council under section 99 of the Act that was published in Government Gazette G23 of 10 June 2010, pg. 1195, on the termination of the licences as to that land:
- excludes from the revocation of temporary reservations referred to in paragraph (1) above, the land referred to in paragraphs (1) and (2) of the Order in Council under section 99 of the Act that was published in Government Gazette G23 of 10 June 2010, pg. 1195, which was not licensed under section 90 of the Act as at 10 June 2010; and
- specifies that under section 101 of the Act, the land referred to in paragraph (1) above that was a freeway, arterial road, a non-arterial State road or a municipal road before publication of this Order, continues to be a freeway, arterial road, a non-arterial State road or a municipal road after publication of this Order.

This Order comes into effect from the date it is published in the Government Gazette.

Dated 26 March 2013

Responsible Minister:

TERRY MULDER MP Minister for Roads

BONNIE TAYLOR Acting Clerk of the Executive Council

## **Public Prosecutions Act 1994**

## CONTINUATION OF RIGHT TO A PENSION

Order in Council

The Governor in Council, under section 35(2) of the **Public Prosecutions Act 1994**, determines that the right of

## Geoffrey Michael Horgan SC

to a pension in the same circumstances and at the same rates and on the same terms and conditions as a judge of the County Court shall not be suspended while he holds any office or place of profit as a consultant to the Independent Broad-based Anti-corruption Commission.

Dated 26 March 2013 Responsible Minister: ROBERT CLARK MP Attorney-General

BONNIE TAYLOR Acting Clerk of the Executive Council

This page was left blank intentionally

688

G 13

This page was left blank intentionally

## SUBORDINATE LEGISLATION ACT 1994 NOTICE THAT STATUTORY RULES ARE OBTAINABLE

Notice is hereby given under section 17(3) of the **Subordinate Legislation Act 1994** that the following Statutory Rules were first obtainable from the Victorian Government Bookshop, Level 20, 80 Collins Street, Melbourne on the date specified:

34. Statutory Rule: Criminal

Organisations

Control

Regulations 2013

Authorising Act: Criminal

Organisations Control Act 2012

Date first obtainable: 22 March 2013

Code B

35. Statutory Rule: Magistrates'

Court General Civil Procedure (Certification Amendments) Rules 2013

Authorising Act: Magistrates' Court

Act 1989

Date first obtainable: 26 March 2013

Code A

# PRICING FOR SPECIAL GAZETTE, PERIODICAL GAZETTE AND VICTORIAN LEGISLATION

Retail price varies according to the number of pages in each Victoria Government Special Gazette, Victoria Government Periodical Gazette and Victorian legislation. The table below sets out the prices that apply.

Price Code	No. of Pages (Including cover and blank pages)	Price*
A	1–16	\$3.90
В	17–32	\$5.85
С	33–48	\$8.00
D	49–96	\$12.60
Е	97–144	\$16.25
F	145–192	\$19.25
G	193–240	\$22.20
Н	241–288	\$23.60
I	289–352	\$26.60
J	353–416	\$31.00
K	417–480	\$35.40
L	481–544	\$41.30
M	545–608	\$47.20
N	609–672	\$52.20
О	673–736	\$59.00
P	737–820	\$65.00
#Q	821–886	\$70.70
#R	887–950	\$75.40
#S	951–1016	\$80.50
#T	1017–1080	\$85.50
#U	1081–1146	\$90.65
#V	1147–1210	\$96.00
#W	1211–1276	\$101.00
#X	1277–1340	\$106.45
#Y	1341–1406	\$111.25

Price Code	No. of Pages (Including cover and blank pages)	Price*
#Z	1407–1470	\$116.50
#ZA	1471–1536	\$122.00
#ZB	1537–1610	\$126.70
#ZC	1611–1666	\$132.00
#ZD	1667–1730	\$137.00
#ZE	1731–1796	\$142.50
#ZF	1797–1860	\$147.65
#ZG	1861–1926	\$152.50
#ZH	1927–1990	\$158.00
#ZI	1991–2056	\$163.00

<sup>\*</sup> All prices include GST # Printed as two volumes

## 

The Victoria Government Gazette is published by Blue Star Print with the authority of the Government Printer for the State of Victoria

© State of Victoria 2013

How To Order

This publication is copyright. No part may be reproduced by any process except in accordance with the provisions of the Copyright Act.

Address all enquiries to the Government Printer for the State of Victoria Level 2, 1 Macarthur Street Melbourne 3002 Victoria Australia

now to Order		
	Mail Order	Victoria Government Gazette Level 5, 460 Bourke Street Melbourne 3000 PO Box 1957 Melbourne 3001 DX 106 Melbourne
	Telephone	(03) 8523 4601
FAX	Fax	(03) 9600 0478
	email	gazette@bluestargroup.com.au
	Retail & Mail Sales	Victoria Government Gazette Level 5, 460 Bourke Street Melbourne 3000 PO Box 1957 Melbourne 3001
	Telephone	(03) 8523 4601
FAX	Fax	(03) 9600 0478
	Retail Sales	Victorian Government Bookshop Level 20, 80 Collins Street Melbourne 3000
	Telephone	1300 366 356
FAX	Fax	(03) 9208 3316



Victoria Government Gazette

Recommended Retail Price \$2.00 (includes GST)