

Victoria Government Gazette

No. S 243 Friday 11 July 2014

By Authority of Victorian Government Printer

Road Management Act 2004

ROAD DECLARATIONS

VicRoads, pursuant to sections 11 and 14 of the **Road Management Act 2004**, upon publication of this notice revokes, declares or renames the roads described in Schedule A and on the plans attached. VicRoads also authorises or withdraws the access points described in Schedule B and on the plans attached.

The effects of these Road Declarations on road names are described in Table 1.

SCHEDULE A

FREEWAY

- a) Those parts of Western Ring Road identified by hatching on the plans numbered GP21780 and GP21781 are revoked or declared as described in the legend in the said plans.
- b) Those parts of Western Freeway identified by hatching on the plans numbered GP21781, GP21782, GP21783, GP21784, GP21785, GP21785A, GP21786, GP21787, GP21788 and GP21789 are revoked or declared as described in the legend in the said plans.

ARTERIAL ROAD

- c) That part of Drummond Street identified by hatching on the plan numbered GP308AR is revoked as described in the legend in the said plan.
- d) That part of Urquhart Street identified by hatching on the plan numbered GP308AR is revoked as described in the legend in the said plan.
- e) Those parts of Fitzgerald Road identified by hatching on the plans numbered GP21780A and GP21780B are declared as described in the legend in the said plans.
- f) Those parts of Keilor–Derrimut Road identified by hatching on the plan numbered GP21783A are declared as described in the legend in the said plan.
- g) Those parts of Truganina–Seabrook Road identified by hatching on the plans numbered GP21785B, GP23145, GP23146 and GP23147 are declared as described in the legend in the said plans.
- h) Those parts of Footscray-Caroline Springs Road identified by hatching or heavy solid line on the plans numbered GP21788A and GP301AR are declared or renamed as described in the legend in the said plans.

MUNICIPAL ROAD

- i) That part of Drummond Street identified by hatching on the plan numbered GP56MU is declared as described in the legend in the said plan.
- j) That part of Urquhart Street identified by hatching on the plan numbered GP56MU is declared as described in the legend in the said plan.
- k) That part of Middle Road identified by hatching on the plan numbered GP21785C is declared as described in the legend in the said plan.
- 1) Those parts of Riding Boundary Road identified by hatching on the plan numbered GP21786A are declared as described in the legend in the said plan.
- m) Those parts of Palm Springs Road identified by hatching on the plan numbered GP21790 are declared as described in the legend in the said plan.

SCHEDULE B

Plan No. (Identifier)	Purpose of Access Point	Authorised Users
GP21780 (AA4)	Emergency Access	Emergency Services Only
GP21780 (AAW1)	Withdrawn	N/A
GP21782 (AA1)	Emergency and Gas Utility Access	Emergency Services and Gas Utility Only
GP21782 (AA7)	Emergency, Gas and Water Utilities Access	Emergency Services, Gas and Water Utilities Only
GP21782 (AA8)	Emergency, Gas and Water Utilities Access	Emergency Services, Gas and Water Utilities Only
GP21783 (AA10)	Emergency Access	Emergency Services Only
GP21783 (AA11)	Emergency and Gas Utility Access	Emergency Services and Gas Utility Only
GP21783 (AA12)	Water Utility Access	Water Utility Only
GP21784 (AA13)	Emergency and Gas Utility Access	Emergency Services and Gas Utility Only
GP21785 (AA15)	Emergency and Gas Utility Access	Emergency Services and Gas Utility Only
GP21785A (AA16)	Emergency Access	Emergency Services Only
GP21785A (AA17)	Emergency Access	Emergency Services Only
GP21786 (AA18)	Emergency Access	Emergency Services Only
GP21786 (AA19)	Railway Access	Railway Authority Only
GP21786 (AA20)	Railway Access	Railway Authority Only
GP21788 (AA23)	Emergency Access	Emergency Services Only
GP21789 (AAW2)	Withdrawn	N/A
GP21789 (AAW3)	Withdrawn	N/A
GP21789 (AAW4)	Withdrawn	N/A

The access points are authorised for the time being only and VicRoads may withdraw the authorisation at any time it so desires.

TABLE 1

EFFECTS ON ROAD NAMES

- 1. Names in Column 2 are existing Vicmap Address names, which are unaffected by this notice.
- 2. Names in Column 1 are for VicRoads administrative purposes only and are independent of names in Column 2.
- 3. Names in Column 2 may not apply to the whole length of the road and are for general information only.

FREEWAYS

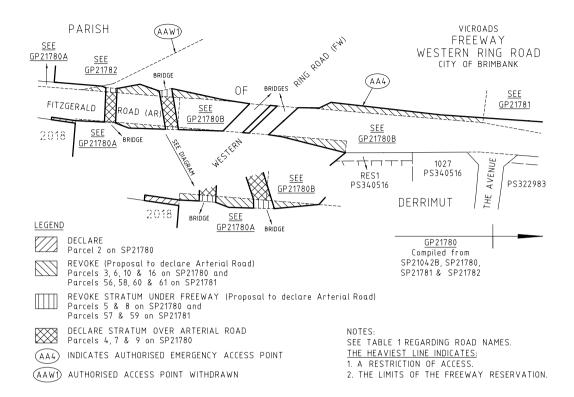
GP Number	VicRoads Administrative Road Name Column 1	Vicmap Address Road Name (for property addressing purposes) Column 2
GP21780 GP21781	Western Ring Road Note: VicRoads administrative road name (Western Ring Road) ceases where revoked.	Not Applicable
GP21781 GP21782 GP21783 GP21784 GP21785 GP21785A GP21786 GP21787 GP21788 GP21788	Western Freeway Note: VicRoads administrative road name (Western Freeway) ceases where revoked.	Not Applicable

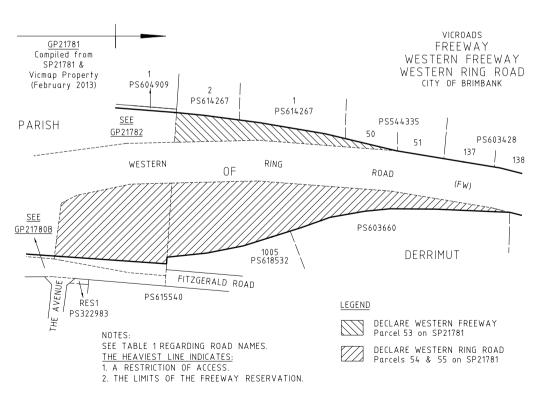
ARTERIAL ROADS

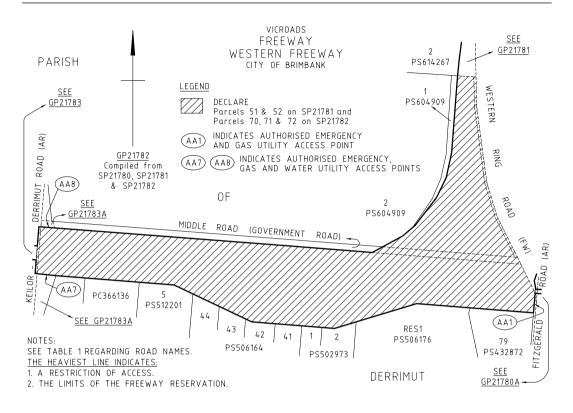
GP Number	VicRoads Administrative Road Name Column 1	Vicmap Address Road Name (for property addressing purposes) Column 2
GP308AR	Drummond Street Note: VicRoads administrative road name (Drummond Street) ceases where revoked.	Drummond Street
GP308AR	Urquhart Street Note: VicRoads administrative road name (Urquhart Street) ceases where revoked.	Urquhart Street
GP21780A GP21780B	Fitzgerald Road	Fitzgerald Road
GP21783A	Keilor-Derrimut Road	Mt Derrimut Road
GP21785B GP23145 GP23146 GP23147	Truganina-Seabrook Road	Robinsons Road Palmers Road
GP21788A GP301AR	Footscray—Caroline Springs Road Note: VicRoads administrative road name (Western Highway) ceases where renamed.	Christies Road Ballarat Road Western Highway

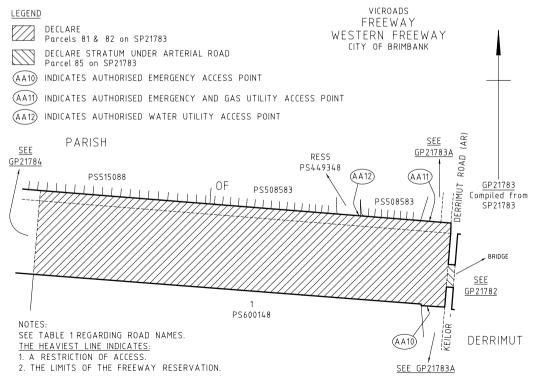
MUNICIPAL ROADS

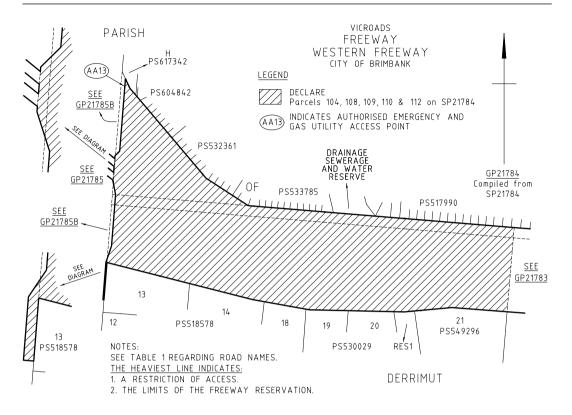
GP Number	VicRoads Administrative Road Name Column 1	Vicmap Address Road Name (for property addressing purposes) Column 2
GP56MU	Not applicable	Drummond Street Urquhart Street
GP21785C GP21786A	Not applicable	Not detailed – Road boundary adjustment only
GP21790	Not applicable	Palm Springs Road

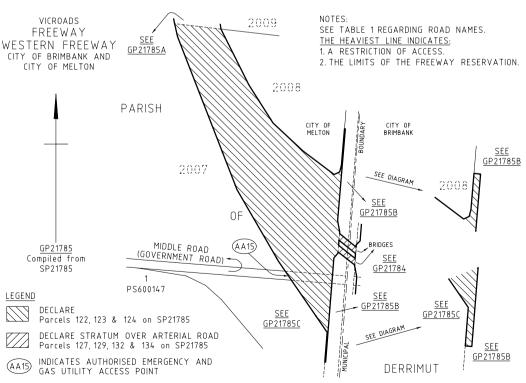


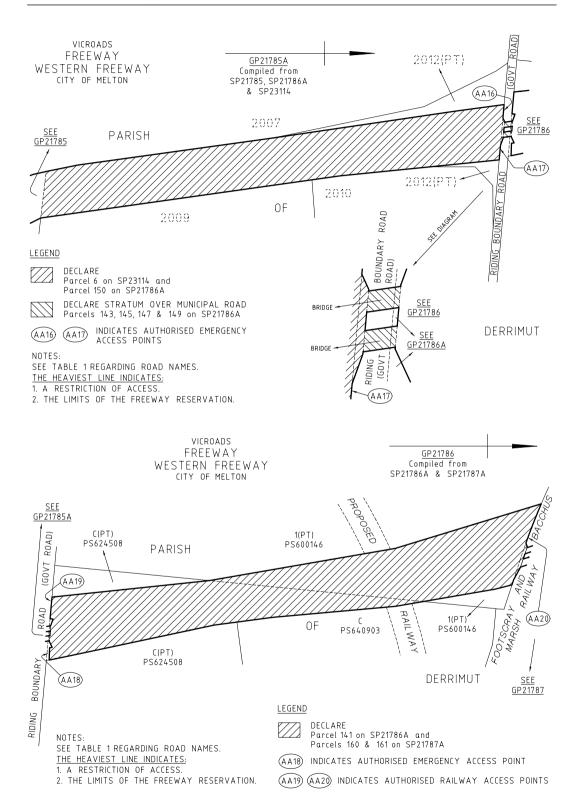


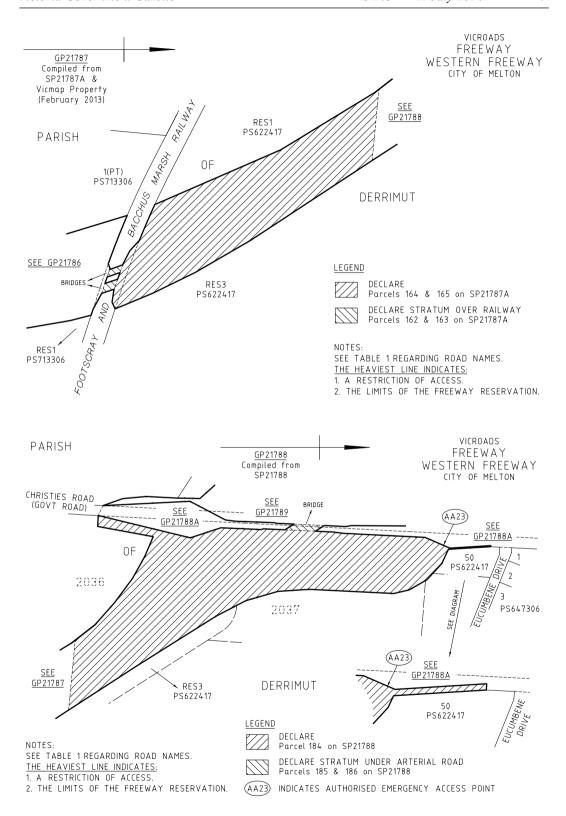


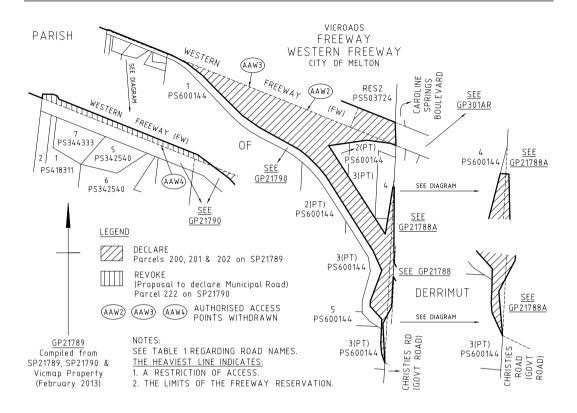


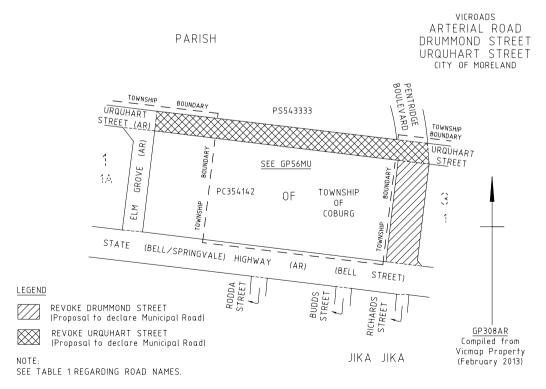


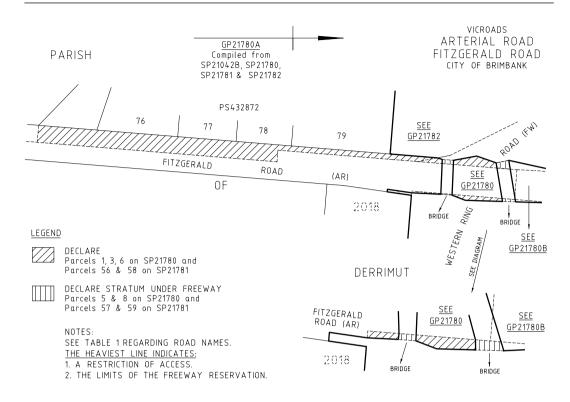


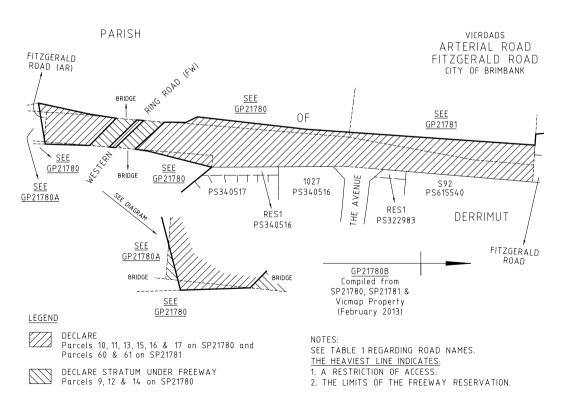


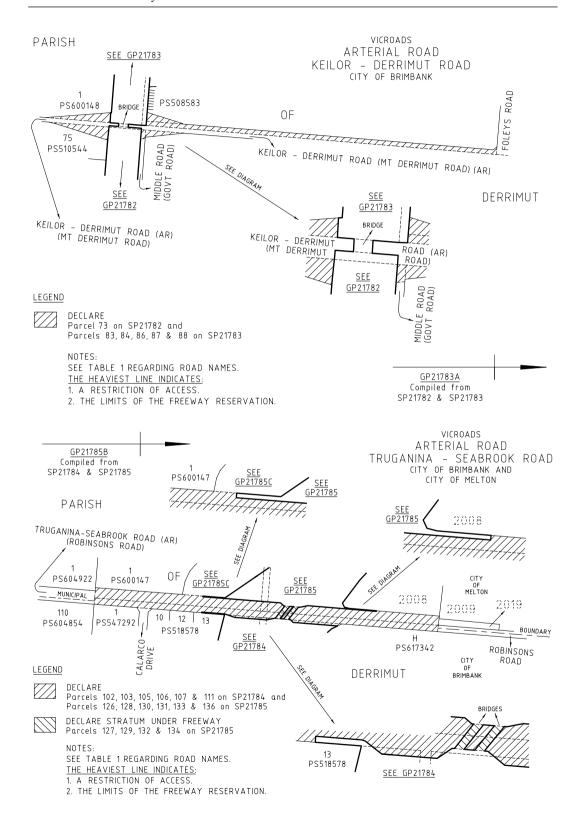


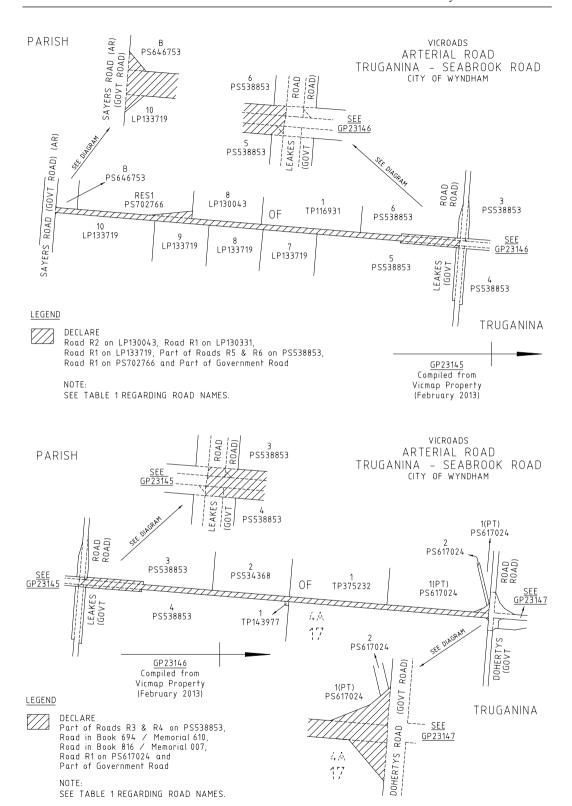








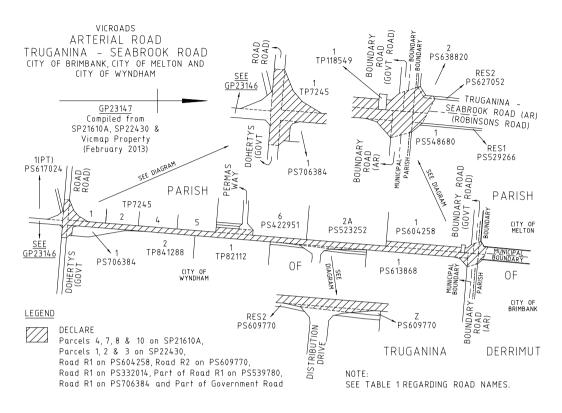


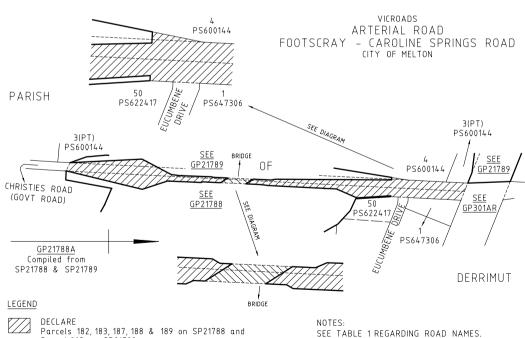


Parcel 203 on SP21789

DECLARE STRATUM OVER FREEWAY

Parcels 185 & 186 on SP21788

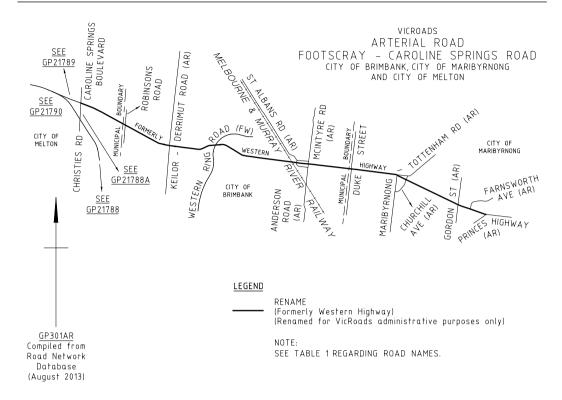


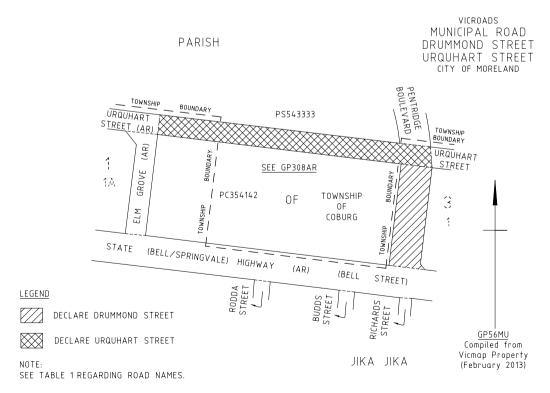


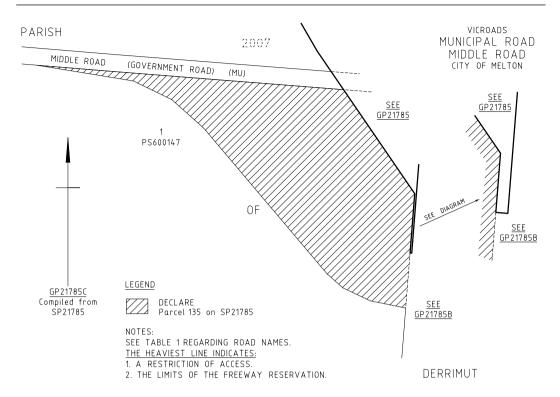
THE HEAVIEST LINE INDICATES:

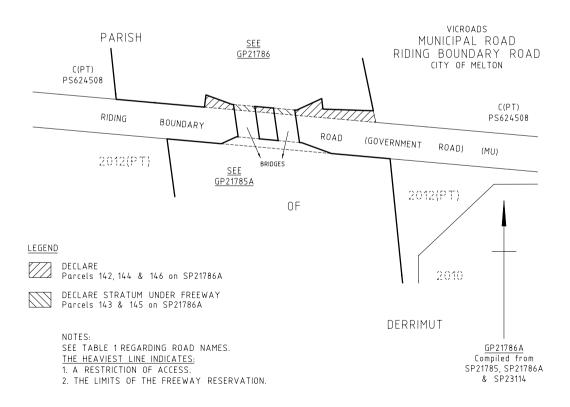
1. A RESTRICTION OF ACCESS.

2. THE LIMITS OF THE FREEWAY RESERVATION.

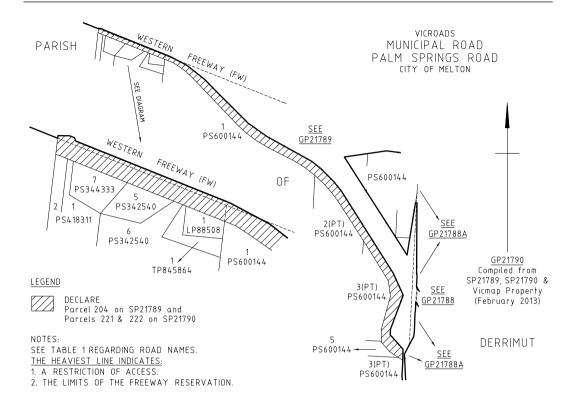








Victoria Government Gazette S 243 11 July 2014 17



Dated 8 July 2014

PETER TODD Chief Operating Officer VicRoads This page was left blank intentionally

19

This page was left blank intentionally

bluestar***PRINT

The Victoria Government Gazette is published by Blue Star Print with the authority of the Government Printer for the State of Victoria

© State of Victoria 2014

This publication is copyright. No part may be reproduced by any process except in accordance with the provisions of the Copyright Act.

Address all enquiries to the Government Printer for the State of Victoria
Level 2, 1 Macarthur Street
Melbourne 3002
Victoria Australia

How To Order			
	Retail & Mail Sales	Victoria Government Gazette Level 5, 460 Bourke Street Melbourne 3000	
		PO Box 1957 Melbourne 3001	
	Telephone	(03) 8523 4601	
FAX	Fax	(03) 9600 0478	
	email	gazette@bluestargroup.com.au	
	CIII	guzette tegoraestargroup.com.uu	