

# Victoria Government Gazette

By Authority of Victorian Government Printer

No. G 29 Thursday 17 July 2014

www.gazette.vic.gov.au

TABLE OF PROVISIONS						
Private Advertisements		Taits Legal	1533			
Howard Mortgage Fund	1529	Tivey & Holland	1533			
Horward Wholesale Mortgage Fund	1529	Tragear & Harris Lawyers	1534			
Howard Mortgage Plus Trust	1529	Willis Simmonds Lawyers	1534			
Dissolution of Partnership		Wollerman Shacklock Lawyers	1534			
AJ, PJ, JG and AL Car	1529	Sales by the Sheriff				
James Dean Timber Floors	1529	Davide Altobelli	1534			
Roy Higgins & Wylie Dalziel Racing	1529	Nigel Barr and Remonna Ann Barr	1535			
Estates of Deceased Persons	1520	Marilyn Dawn Knight	1535			
A. B. Natoli Pty	1529	Glenn William Traeger	1536			
Adams & Garde Solicitors	1530	Gleini William Traeger	1330			
Aitken Partners Pty Ltd Arthur J. Dines & Co.	1530	Government and Outer Budget Sector				
	1530	Agencies Notices	1537			
Borchard & Moore	1530	Obtainables	1600			
Charlesworth Josem Partners Pty Ltd	1530					
D. J. Calabro` Dr Patricia Duke	1531					
	1531					
David Hamlet	1531					
Dwyer Mahon & Robertson	1531					
Featherbys Lawyers	1531					
Fischer McCrae	1531					
Garden & Green	1531					
Glenister Steinfort & Co.	1532					
Lorraine Jones & Associates	1532					
Mahons with Yuncken & Yuncken	1532					
Mills Oakley Lawyers	1532					
Nicholas O'Donohue & Co.	1532					
Roberts Beckwith Partners	1533					
Septimus Jones & Lee	1533					
Spencer Law Partners	1533					

# **Advertisers Please Note**

As from 17 July 2014

The last Special Gazette was No. 246 dated 15 July 2014.

The last Periodical Gazette was No. 1 dated 18 June 2014.

# **How To Submit Copy**

- See our webpage www.gazette.vic.gov.au
- or contact our office on 8523 4601
   between 8.30 am and 5.30 pm Monday to Friday

# Copies of recent Special Gazettes can now be viewed at the following display cabinet:

1 Treasury Place, Melbourne (behind the Old Treasury Building)

# **PRIVATE ADVERTISEMENTS**

#### **Trustee Act 1958**

Notice of Intended Distribution Howard Mortgage Fund ARSN 090 464 074

Creditors and others having claims in respect of the Howard Mortgage Fund, ARSN 090 464 074, are required by the responsible entity, Fidante Partners Limited, ABN 94 002 835 592, AFSL 234668, of Level 15, 255 Pitt Street, Sydney, NSW 2000, to send particulars to it by 17 September 2014, after which date the responsible entity may convey or distribute the assets, having regard only to the claims of which it then has notice.

Dated 17 July 2014

#### Trustee Act 1958

Notice of Intended Distribution Howard Wholesale Mortgage Fund ARSN 093 720 159

Creditors and others having claims in respect of the Howard Wholesale Mortgage Fund, ARSN 093 720 159, are required by the responsible entity, Fidante Partners Limited, ABN 94 002 835 592, AFSL 234668, of Level 15, 255 Pitt Street, Sydney, NSW 2000, to send particulars to it by 17 September 2014, after which date the responsible entity may convey or distribute the assets, having regard only to the claims of which it then has notice.

Dated 17 July 2014

#### Trustee Act 1958

Notice of Intended Distribution Howard Mortgage Plus Trust ARSN 091 029 248

Creditors and others having claims in respect of the Howard Mortgage Plus Trust, ARSN 091 029 248, are required by the responsible entity, Fidante Partners Limited, ABN 94 002 835 592, AFSL 234668, of Level 15, 255 Pitt Street, Sydney, NSW 2000, to send particulars to it by 17 September 2014, after which date the responsible entity may convey or distribute the assets, having regard only to the claims of which it then has notice.

Dated 17 July 2014

# DEED OF DISSOLUTION OF PARTNERSHIP

By mutual consent, effective 5 May 2014, Phyllis Jean Car has withdrawn from and is no longer associated with conducting the farming partnership trading as AJ, PJ, JG and AL Car, ABN 72 836 182 826, previously conducted by Anton John (Tony) Car, Phyllis Jean Car, John Gregory Car and Annabel Louise Car, of Archies Creek, Victoria. John Gregory Car and Annabel Louise Car will conduct said business hereafter and have assumed all of the due obligations of said business incurred, both heretofore and hereafter, and are entitled to all assets of said business.

# NOTICE OF DISSOLUTION OF PARTNERSHIP

Notice is hereby given that the business partnership previously subsisting between Dean Rawlings of 5 Eton Square, Wantirna 3152, and James Orpwood of 6A Joroma Place, Wonga Park 3115, trading as James Dean Timber Floors at 5 Eton Square, Wantirna 3152, was dissolved on 30 June 2014.

Dated 2 July 2014 DEAN RAWLINGS

The partnership of 'Roy Higgins & Wylie Dalziel Racing' dissolved as of 8 March 2014.

DISSOLUTION OF PARTNERSHIP

Re: THELMA IRENE BOORER, late of 3 Valda Court, Cranbourne, home duties, deceased.

Creditors, next-of-kin and others having claims in respect of the estate of the deceased, who died on 13 January 2014, are required by the trustee, Garry Francis Boorer, to send particulars to the trustee, care of the undermentioned solicitors, by a date not later than two months from the date of publication hereof, after which date the trustee may convey or distribute the assets, having regard only to the claims of which he has notice.

A. B. NATOLI PTY, solicitors, 24 Cotham Road, Kew 3101.

Re: MARINA (MARY) KANARIS, late of 19/276 Dorset Road, Croydon, deceased.

Creditors, next-of-kin and others having claims in respect of the estate of the deceased, who died on 5 May 2012, are required to send particulars of their claims to the executor, care of Adams & Garde Solicitors, PO Box 2107, Moorabbin, Victoria 3189, by 24 September 2014, after which date the executor may convey or distribute the assets, having regard only to the claims of which he may then have notice.

ADAMS & GARDE SOLICITORS, 42 Station Street, Moorabbin, Victoria 3189.

Re: PETER NUGENT, deceased.

Creditors, next-of-kin and others having claims in respect of the estate of the deceased, who died on 30 March 2014, are required by the trustee, Paul Joseph Dillon, to send particulars to him, care of the undersigned solicitors, by 17 September 2014, after which date the trustee may convey or distribute the assets, having regard only to the claims of which the trustee has notice.

AITKEN PARTNERS PTY LTD, solicitors, Level 28, 140 William Street, Melbourne 3000.

SYLVIA LAMONT, late of 11 Mattea Court, Reservoir 3073, in the State of Victoria, pensioner, deceased.

Creditors, next-of-kin and others having claims in respect of the estate of the deceased, who died on 9 June 2014, are required by the executor, Russell Stuart Lamont, care of Arthur J. Dines & Co., solicitors, 2 Enterprise Drive, Bundoora, in the said State, to send particulars to him by 17 September 2014, after which date the executor may convey or distribute the assets, having regards only to claims to which he has notice.

Dated 9 July 2014 ARTHUR J. DINES & CO., solicitors, 2 Enterprise Drive, Bundoora 3083.

DIMKO NOVACEVSKI (in the Will and also known as Dimko Novacesvki), late of 20 Freemans Road, Altona North, in the State of Victoria, pensioner, deceased.

Creditors, next-of-kin and others having claims in respect of the estate of the deceased, who died on 21 August 2013, are required by the executor, Bill Novacevski, care of Arthur J. Dines & Co., solicitors, 2 Enterprise Drive, Bundoora, in the said State, to send particulars to him by 17 September 2014, after which date the executor may convey or distribute the assets, having regards only to claims to which he has notice.

Dated 9 July 2014 ARTHUR J. DINES & CO., solicitors, 2 Enterprise Drive, Bundoora 3083.

VLADIMIR STOJCEVSKI (also known as Vlade Stojcevski), late of 1 Delta Court, Thomastown, in the State of Victoria, pensioner, deceased.

Creditors, next-of-kin and others having claims in respect of the estate of the deceased, who died on 5 December 2013, are required by the executors, Tode Stojcevski and Pera Angeleska, care of Arthur J. Dines & Co., solicitors, 2 Enterprise Drive, Bundoora, in the said State, to send particulars to them by 17 September 2014, after which date the executors may convey or distribute the assets, having regards only to claims to which they have notice.

Dated 9 July 2014 ARTHUR J. DINES & CO., solicitors, 2 Enterprise Drive, Bundoora 3083.

# Re: PAUL CHRISTIAN BOYD, deceased.

Creditors, next-of-kin and others having claims in respect of the estate of the deceased, who died on 6 July 2013, are required by the trustee, Noknoi Boyd, care of 44 Douglas Street, Noble Park, Victoria, to send particulars to the trustee by 6 October 2014, after which date the trustee may convey or distribute the assets, having regard only to the claims of which the trustee has notice.

BORCHARD & MOORE, solicitors, 44 Douglas Street, Noble Park 3174.

Re: LOUIS JOSHUA ABRAHAMS, late of 1 St Ninians Court, Brighton, Victoria.

Creditors, next-of-kin and others having claims in respect of the estate of the deceased, who died on 27 February 2014, are required to send particulars of their claims to the executors, care of PO Box 235, South Melbourne, Victoria

3205, by 17 October 2014, after which date the executors may convey or distribute the assets, having regard only to the claims of which they may then have notice.

CHARLESWORTH JOSEM PARTNERS PTY LTD, lawyers, 17 Yarra Place, South Melbourne 3205.

#### Re: Estate VASILIKI LUCAS, deceased.

Creditors, next-of-kin and others having claims in respect of the estate of the deceased, who died on 11 April 2014, are required by the trustee, John Lucas, to send particulars to him, care of the undersigned, by 8 August 2014, after which date the trustee may convey or distribute the assets, having regard only to the claims of which he then has notice.

D. J. CALABRO', consultant lawyer and attorney, Wings of Justice Chambers, Suite 14, Level 1, 270 Campbell Street, Swan Hill, Victoria 3585.

HARPAL SINGH SEKHON, late of 106 Gamon Street, Yarraville in Victoria, medical practitioner.

Creditors, next-of-kin and others having claims in respect of the estate of the deceased, who died on 14 December 2012, are required by the trustee, Marguerite Anne Darmody, to send particulars to her, care of the undermentioned solicitor, by 30 September 2014, after which date the trustee may distribute the assets, having regard only to the claims of which she then has notice.

Dated 17 July 2014 DR PATRICIA DUKE, lawyer, 40 Story Street, Parkville 3052.

Re: STANLEY ROBERT HAMLET, late of 17 Boyd Street, Blackburn South, Victoria, retired, deceased.

Creditors, next-of-kin and others having claims in respect of the estate of the deceased, who died on 7 November 2013, are required by the executor, David Hamlet, to send particulars of such claims to him, at the undermentioned address, within sixty days from the date of publication of this notice, after which date the executor will distribute the assets, having regard only to the claims of which he then has notice.

# DAVID HAMLET,

Level 21, 30 Mary Street, Brisbane, QLD 4002.

#### Re: Estate of MARJORIE ALICE RITCHIE.

Creditors, next-of-kin or others having claims in respect of the estate of MARJORIE ALICE RITCHIE, late of Alcheringa Hostel, 2–14 Boree Drive, Swan Hill, in the State of Victoria, widow, deceased, who died on 6 April 2014, are to send particulars of their claim to the executors, care of the undermentioned legal practitioners, by 22 September 2014, after which the executors will distribute the assets, having regard only to the claims of which they then have notice.

DWYER MAHON & ROBERTSON, legal practitioners, Beveridge Dome, 194–208 Beveridge Street, Swan Hill 3585.

#### Re: EDWARD FRANCIS SMITH, deceased.

Creditors, next-of-kin and others having claims in respect of the estate of the deceased, who died on 3 Janury 2014, are required by the trustees, Justin David Hosking and Craig Matthew Hosking, care of Featherbys Lawyers of 14 Ninth Avenue, Rosebud, Victoria, to send particulars to the trustees by 18 September 2014, after which date the trustees may convey or distribute the assets, having regard only to the claims of which the trustees have notice.

FEATHERBYS LAWYERS, solicitors, 14 Ninth Avenue, Rosebud 3939.

BETTY ROSALIND BRAND, late of Montclair Hostel, 18 Montclair Avenue, Brighton, Victoria, home duties, deceased.

Creditors, next-of-kin and others having claims in respect of the estate of the deceased, who died on 30 January 2014, are required by the trustees, David Lindsay Brand, Michael Antony Brand and Lindsay Gordon Walker, to send particulars to the trustees by 17 September 2014, care of the undermentioned solicitors, after which date the trustees may convey or distribute the assets, having regard only to the claims of which the trustees have notice.

FISCHER McCRAE, solicitors, Level 3, 389 Lonsdale Street, Melbourne 3000.

# Re: Estate NITA JOY COX, deceased.

Creditors, next-of-kin and others having claims in respect of the estate of the deceased, who died on 6 April 2014, are required by the trustees, Joy Lorraine Hansen and Rhonda O'Brien, to send particulars to them, care of the

undersigned, by 5 September 2014, after which date the trustees may convey or distribute the assets, having regard only to the claims of which they then have notice.

GARDEN & GREEN, lawyers, 4 McCallum Street, Swan Hill, Victoria 3585.

GILLIAN MARY MARSDEN, late of 70 Lancefield-Kilmore Road, Kilmore, Victoria, retired nursing sister, deceased.

Creditors, next-of-kin and others having claims in respect of the Will of the abovenamed deceased, who died on 19 November 2013, are required by the executor, Ian Wray Glenister, care of Suite 1, 47 Burgundy Street, Heidelberg, Victoria, to send particulars of their claims to him by 1 October 2014, after which date the executor may convey or distribute the assets and distribute the estate, having regard only to the claims of which he then has notice. Probate was granted in Victoria on 12 May 2014.

GLENISTER STEINFORT & CO., solicitors, Suite 1, 47 Burgundy Street, Heidelberg, Victoria 3084.

Fax: (03) 9457 6821.

# Re: GWENDA MAY GRAY, deceased.

Creditors, next-of-kin and others having claims in respect of the estate of the deceased, who died on 13 March 2014, are required by the trustee, Lorraine Jones of 900 Main Road, Eltham, Victoria, solicitor, to send particulars to the trustee by 12 September 2014, after which date the trustee may convey or distribute the assets, having regard only to the claims of which the trustee has notice.

LORRAINE JONES & ASSOCIATES, solicitors, 900 Main Road, Eltham 3095.

Re: LUIGI DALPRA, late of 4 Dickerson Avenue, Mill Park, Victoria, deceased.

Creditors, next-of-kin and others having claims in respect of the estate of the deceased, who died on 30 December 2013, are required by the trustee, Jude Caspersz, to send particulars to the trustee, care of the undermentioned solicitors, by Thursday 11 September 2014, after which date the trustee may convey or distribute

the assets, having regard only to the claims of which the trustee then has notice.

MAHONS with Yuncken & Yuncken, solicitors, Shop 26, The Stables Shopping Centre, 314–360 Childs Road, Mill Park 3082. AJM:EW:21400065 //

Re: VERONICA MARY MURPHY, late of Pioneer Village Aged Care, 16–24 Herlihys Road, Templestowe Lower, Victoria, retired, deceased.

Creditors, next-of-kin and others having claims in respect of the estate of the deceased, who died on 20 September 2013, are required by the trustees, Terry Elizabeth Johnston and Nicholas Patrick Johnston, to send particulars to the trustees, care of the undermentioned solicitors, by 19 September 2014, after which date the trustees may convey or distribute the assets, having regard only to the claims of which the trustees then have notice.

MAHONS with Yuncken & Yuncken, solicitors, Suite 101/177 Surrey Road, Blackburn 3130. CD:JM:2140662

Re: ALISON MARY KENNEDY, late of Noel Miller Centre, 9–15 Kent Street, Glen Iris, Victoria.

Creditors, next-of-kin and others having claims in respect of the estate of the deceased, who died on 15 September 2013, are required to send particulars of their claims to the executor, care of Equity Trustees Limited, of GPO Box 2307, Melbourne, Victoria 3001, by 15 September 2014, after which date the executor may convey or distribute the assets, having regard only to the claims of which it may then have notice.

MILLS OAKLEY LAWYERS, Level 6, 530 Collins Street, Melbourne 3000.

Re: DOUGLAS ARTHUR JAMES JORDAN, deceased, late of 31 Barnett Street, Kensington, Victoria, retired tram conductor.

Creditors, next-of-kin and others having claim in respect of the estate of the deceased, who died on 19 May 2014, are required by the executor, Francis James Lynch, and Michael John Clarebrough, the directors of Nodco Pty

Ltd, ACN 088 262 506, of Level 29, 140 William Street, Melbourne, Victoria, to send particulars to them by Thursday 25 September 2014, after which date they may convey or distribute the assets, having regard only to the claims of which they have notice.

NICHOLAS O'DONOHUE & CO., (Nodco Pty Ltd), lawyers, Level 29, 140 William Street, Melbourne 3000. Ref: MAC:2094931

Re: JUNE ROSE MAHONEY, deceased, late of 56 Mt Dandenong Road, Ringwood East, Victoria, formerly of 1 Abelia Street, Nunawading, Victoria, dressmaker/artist/home duties.

Creditors, next-of-kin and others having claim in respect of the estate of the deceased, who died on 9 December 2013, are required by the executor, Francis James Lynch, and Michael John Clarebrough, the directors of Nodco Pty Ltd, ACN 088 262 506, of Level 29, 140 William Street, Melbourne, Victoria, to send particulars to them by Thursday 25 September 2014, after which date they may convey or distribute the assets, having regard only to the claims of which they have notice.

NICHOLAS O'DONOHUE & CO., (Nodco Pty Ltd), lawyers, Level 29, 140 William Street, Melbourne 3000. Ref: MAC:2094653

#### Re: RONA MARY POWELL, deceased.

Creditors, next-of-kin and others having claims in respect of the estate of the deceased, who died on 21 April 2014, are required by the trustees, John Vincent Powell and Mark Stephen Powell, to send particulars of such claims to them, in care of the undermentioned lawyers, by 18 September 2014, after which date the trustees may convey or distribute the assets, having regard only to the claims of which they then have notice.

ROBERTS BECKWITH PARTNERS, lawyers, 16 Blamey Place, Mornington, Victoria 3931.

#### Re: PAMELA HELEN MEYERS, deceased.

Creditors, next-of-kin and others having claims in respect of the estate of the deceased, who died on 23 January 2014, are required by Margaret Nella Pulford and Peter O'Connell,

the trustees of the estate of the deceased, to send particulars of their claims to them, care of the undermentioned solicitors, by 12 September 2014, after which date the trustees may convey or distribute the assets, having regard only to the claims of which the trustees have notice.

SEPTIMUS JONES & LEE, solicitors, Level 5/99 William Street, Melbourne 3000.

Creditors, next-of-kin and others having claims in respect of the Will of ANNABERARDINA ROMIG, in the Will called Anna B. Romig, late of 1 Zena Drive, South Morang, in the State of Victoria, deceased, who died on 8 June 2013, are requested to send particulars of their claims to the beneficiaries under the said Will of the deceased. Stephanie Ann Romig, in the Will called Stephanie A. Romig and Mark Ross Romig, in the Will called Mark R. Romig, care of the undermentioned legal practitioner, by 26 September 2014, after which date they will distribute the assets, having regard only to the claims of which they then have notice.

SPENCER LAW PARTNERS, Level 1, 280 Spencer Street, Melbourne, Victoria 3000.

Re: CECIL ALEXANDER BOYLE, late of Heathpatch Road, Mepunga, Victoria, deceased.

Creditors, next-of-kin and others having claims in respect of the estate of the deceased, who died on 3 July 2013, are required by the executors to send particulars to them, care of the undermentioned solicitors, by 16 September 2014, after which date they may convey or distribute the assets, having regard only to the claims of which they then have notice.

TAITS LEGAL,

121 Kepler Street, Warrnambool, Victoria 3280.

WILLIAM JOSEPH YOUNG, late of 12 Swan Street, Lara, retired boiler maker, deceased.

Creditors, next-of-kin and others having claims in respect of the estate of the deceased, who died on 7 December 2013, are required by the executor, John William Young, care of the

undermentioned solicitors, to send particulars to him by 18 September 2014, after which date the executor may convey or distribute the assets, having regard only to the claims of which he then has notice.

TIVEY & HOLLAND, solicitors, 97 Barkly Street, Ararat 3377.

Re: ENID ALICE RANSOME, late of Villa Maria Aged Care, 89 Avebury Drive, Berwick, Victoria 3806, widow, deceased.

Creditors, next-of-kin and others having claims in respect of the estate of the deceased, who died 24 April 2014, are required by the executors, Lynette Anne Iacuone, Geoffrey Neil Ransome and Marita Gail O'Connor, to send particulars to them, care of the undermentioned solicitors, by 19 September 2014, after which date the executors may convey and distribute the assets, having regard only to the claims of which they then have notice.

TRAGEAR & HARRIS LAWYERS, 1/23 Melrose Street, Sandringham 3191.

Re: The estate of TREVOR EDWIN DAVIS, late of St Leighs, 33 Bay Street, Sandringham, Victoria.

Creditors, next-of-kin and others having claims in respect of the estate of the deceased, who died on 17 February 2014, are required by the executors, Lindsay David Davis and Meredith Anne McPherson, to send particulars to them, care of the undersigned solicitors, by 9 September 2014, after which date the trustee may convey or distribute the assets, having regard only to the claims of which the trustee has notice.

WILLIS SIMMONDS LAWYERS, legal practitioners, 6/1 North Concourse, Beaumaris 3193.

Re: The estate of JOYCE LILIAN HOUGHTON, late of Karinya Grove, 3 Aberdeen Road, Sandringham, Victoria.

Creditors, next-of-kin and others having claims in respect of the estate of the deceased, who died on 5 May 2014, are required by the executor, Harold Hughdore Houghton, to send particulars to him, care of the undersigned

solicitors, by 30 September 2014, after which date the trustee may convey or distribute the assets, having regard only to the claims of which the trustee has notice.

WILLIS SIMMONDS LAWYERS, legal practitioners, 6/1 North Concourse, Beaumaris 3193.

Re: The estate of DONALD ARTHUR McKERCHAR, late of Sandfield Aged Care, 161a Centre Dandenong Road, Cheltenham, Victoria.

Creditors, next-of-kin and others having claims in respect of the estate of the deceased, who died on 27 March 2014, are required by the executor, Robert Jack Kind, to send particulars to him, care of the undersigned solicitors, by 30 September 2014, after which date the trustee may convey or distribute the assets, having regard only to the claims of which the trustee has notice.

WILLIS SIMMONDS LAWYERS, legal practitioners, 6/1 North Concourse, Beaumaris 3193.

MARGARET CHADWICK, late of Villa Maria Aged Care Residence, 89–93 Avebury Drive, Berwick, Victoria, deceased.

Creditors, next-of-kin and others having claims in respect of the estate of the abovenamed deceased, who died on 3 April 2014, are required by the executor, Peter George Wollerman, care of Wollerman Shacklock Lawyers, of 8 Gloucester Avenue, Berwick, Victoria 3806, to send particulars of their claims to him by 15 September 2014, after which date the executor may convey or distribute the assets and distribute the estate, having regard only to the claims of which he then has notice. Grant of Probate was granted in Victoria on 26 June 2014.

WOLLERMAN SHACKLOCK LAWYERS, 8 Gloucester Avenue, Berwick 3806.

# ADVERTISEMENT OF AUCTION BY THE SHERIFF

On Thursday 21 August 2014 at 1.30 pm in the afternoon at the Sheriff's Office, 444 Swanston Street, Carlton (unless process be stayed or satisfied).

All the estate and interest (if any) of Davide Altobelli of 18 Ester Drive, Mill Park, sole proprietor of an estate in fee simple in the land described in Certificate of Title Volume 10231 Folio 022, upon which is erected a residential dwelling and known as 18 Ester Drive, Mill Park, will be auctioned by the Sheriff.

Registered Mortgage (Dealing Number AE358127V) affects the said estate and interest. The Sheriff is unable to provide access to this property.

Terms: 10% deposit on the fall of the hammer. Balance within 14 days unless as stated in particulars of sale in contract of sale. Payment is by cheque only.

Please contact Sheriff's Asset Administration Services by email at realestatesection@justice. vic.gov.au for an information sheet on Sheriff's auctions, a contract of sale and any other enquiries.

**SHERIFF** 

# ADVERTISEMENT OF AUCTION BY THE SHERIFF

On Thursday 21 August 2014 at 1.30 pm in the afternoon at the Sheriff's Office, 444 Swanston Street, Carlton (unless process be stayed or satisfied).

All the estate and interest (if any) of Nigel Barr and Remonna Ann Barr of 27 Dundas Road, Inglewood, Western Australia, as shown on Certificate of Title as Nigel Morrison Barr and Remonna Ann Barr, joint proprietors of an estate in fee simple in the land described in the following properties:

Firstly, Certificate of Title Volume 11155 Folio 208, upon which is erected a residential unit and known as Unit 208, Level 2, 99 A'Beckett Street, Melbourne, will be auctioned by the Sheriff.

Registered Mortgage (Dealing Number AH651304P), Owners Corporation 1 Plan No. PS602481A and Owners Corporation 2 Plan No. PS602481A affect the said estate and interest. The Sheriff is unable to provide access to this property.

Secondly, Certificate of Title Volume 11155 Folio 227, upon which is erected a residential unit and known as Unit 310, Level 3, 99 A'Beckett Street, Melbourne, will be auctioned by the Sheriff.

Registered Mortgage (Dealing Number AH651304P), Owners Corporation 1 Plan No. PS602481A and Owners Corporation 2 Plan No. PS602481A affect the said estate and interest. The Sheriff is unable to provide access to this property.

Note: Both properties will be sold as 1 (one) Lot.

Terms: 10% deposit on the fall of the hammer. Balance within 14 days unless as stated in particulars of sale in contract of sale. Payment is by cheque only.

Please contact Sheriff's Asset Administration Services by email at realestatesection@justice. vic.gov.au for an information sheet on Sheriff's auctions, a contract of sale and any other enquiries.

SHERIFF

# ADVERTISEMENT OF AUCTION BY THE SHERIFF

On Thursday 21 August 2014 at 1.30 pm in the afternoon at the Sheriff's Office, 444 Swanston Street, Carlton (unless process be stayed or satisfied).

All the estate and interest (if any) of Marilyn Dawn Knight of 659 Cureton Avenue, Nichols Point, sole proprietor of an estate in fee simple in 1 of a total 2 equal and undivided shares registered as Tenants in Common with sole proprietor Rodney Thomas Knight as to 1 of a total 2 equal and undivided shares and being the land described in Certificate of Title Volume 10642 Folio 448, upon which is erected a residential dwelling and known as 659 Cureton Avenue, Nichols Point, will be auctioned by the Sheriff.

Registered Mortgage (Dealing Number V078426D), Registered Caveat (Dealing Number AK630279C), Covenant T920311L and Agreement Section 173 **Planning and Environment Act 1987** T631062P affect the said estate and interest. The Sheriff is unable to provide access to this property.

Terms: 10% deposit on the fall of the hammer. Balance within 14 days unless as stated in particulars of sale in contract of sale. Payment is by cheque only.

Please contact Sheriff's Asset Administration Services by email at realestatesection@justice. vic.gov.au for an information sheet on Sheriff's auctions, a contract of sale and any other enquiries.

**SHERIFF** 

# ADVERTISEMENT OF AUCTION BY THE SHERIFF

On Thursday 21 August 2014 at 1.30 pm in the afternoon at the Sheriff's Office, 444 Swanston Street, Carlton (unless process be stayed or satisfied).

All the estate and interest (if any) of Glenn William Traeger of Whalers Cove, 49 The Boulevard, Patterson Lakes, sole proprietor of an estate in fee simple in the land described in Certificate of Title Volume 09847 Folio 832, upon which is erected a residential dwelling and known as 49 The Boulevard, Patterson Lakes, will be auctioned by the Sheriff.

Registered Mortgage (Dealing Number U797999B), Registered Caveat (Dealing Number AF869188Q) and Owners Corporation Plan No. CS001613N affect the said estate and interest. The Sheriff is unable to provide access to this property.

Terms: 10% deposit on the fall of the hammer. Balance within 14 days unless as stated in particulars of sale in contract of sale. Payment is by cheque only.

Please contact Sheriff's Asset Administration Services by email at realestatesection@justice. vic.gov.au for an information sheet on Sheriff's auctions, a contract of sale and any other enquiries.

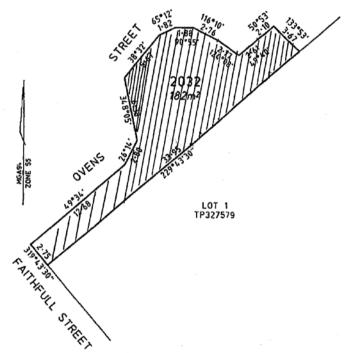
**SHERIFF** 

# GOVERNMENT AND OUTER BUDGET SECTOR AGENCIES NOTICES



# DISCONTINUANCE OF ROAD - OVENS STREET, WANGARATTA

Pursuant to section 206 and Schedule 10, Clause 3 of the **Local Government Act 1989** the Wangaratta Rural City Council, at its meeting held on 15 July 2014, formed the opinion that a section of Ovens Street, Wangaratta, as shown hatched on the plan below, is not reasonably required as a road for public use and resolved to discontinue this portion. Upon being discontinued, this portion of road will vest in the Crown.



In accordance with section 223 of the **Local Government Act 1989**, any person may make a submission on the proposed discontinuance. Submissions must be in writing, addressed to the Chief Executive Officer, PO Box 238, Wangaratta, and must be received by the Council on or before Monday 18 August 2014.

A person making a submission may request to be heard in person in support of their submission. Further details on the proposed road closure can be obtained by contacting Mr Wayne Stafford, Governance Officer at the Wangaratta Government Centre, 62–68 Ovens Street, Wangaratta, (03) 5722 0888.

BRENDAN McGRATH Chief Executive Officer



# COMMUNITY AMENITY (AMENDMENT) LOCAL LAW NO. 1 OF 2014

Notice is hereby given that the Rural City of Wangaratta, at its Ordinary Meeting of 15 July 2014, considered further amendments to Local Law Community Amenity (Amendment) Local Law No. 1 of 2014.

The purpose of Community Amenity (Amendment) Local Law No. 1 of 2014 is to provide for the peace order and good government within the municipal district of the Wangaratta Rural City Council by:—

- allowing Council to designate 'smoke free' areas within the municipality;
- requiring a person(s) conducting exercise classes in a public park to obtain a permit;
- introducing provisions for the management of vehicles placed for sale on roadsides owned or managed by Council;
- updating provisions for the management by Council of unsightly land;
- the introduction of an 'exclusion zone' for the issue of itinerate trading permits;
- the introduction of a 'cat at large' infringement;
- introducing a requirement that all dogs must be on lease in public areas within the municipality;
- requiring that a person whilst walking a dog must carry a litter device and must not allow litter to remain on public land;
- the introduction of clear guidelines in relation to the number of domestic and other animals allowed on a property.

Copies of the proposed and further amended Community Amenity (Amendment) Local Law No. 1 of 2014 together with the explanatory Local Law Community Impact Statement can be obtained from the Wangaratta Government Centre, 62–68 Ovens Street, Wangaratta, during normal business hours or can be viewed on Council's website at www.wangaratta.vic.gov.au

In accordance with section 223 of the **Local Government Act 1989**, any person may make a submission on the proposed Local Law. Submissions must be in writing, addressed to the Chief Executive Officer, PO Box 238, Wangaratta, and must be received by the Council on or before Monday 18 August 2014.

A person making a submission may request to be heard in person in support of their submission. Further details on the proposed Local Law No. 1 of 2014 (as further amended) can be obtained by contacting Mr Wayne Stafford, Governance Officer, Wangaratta Government Centre, 62–68

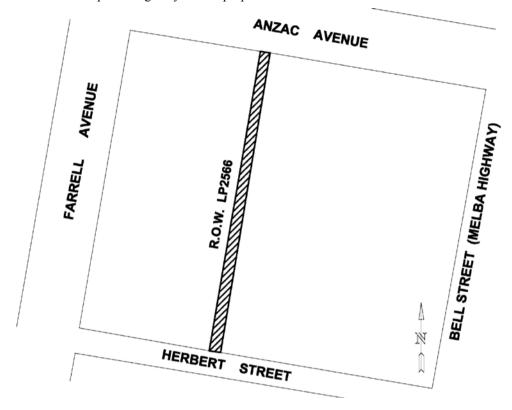
Ovens Street, Wangaratta, (03) 5722 0888.

BRENDAN McGRATH Chief Executive Officer

# YARRA RANGES SHIRE COUNCIL

Public Highway Declaration of Road

Pursuant to section 204(1) of the **Local Government Act 1989** (the Act), Yarra Ranges Shire Council declares the road shown as R.O.W. on LP2566 and indicated as hatched on the plan hereunder to be a public highway for the purposes of the Act.



# BRIMBANK CITY COUNCIL

Governance (Major Policy Consultation) Local Law No. 3

Notice is hereby given that Brimbank City Council resolved, at its Ordinary Council Meeting on 8 July 2014, to make the Governance (Major Policy Consultation) Local Law No. 3 (Local Law) in accordance with sections 111(1) and 119 and 223 of the **Local Government Act 1989** (the Act).

#### Purpose of the Local Law

The Local Law will enable Council to determine a policy is, or is not, a 'major policy' and prescribes a public consultation process to be followed when the Council proposes to make, amend, modify or revoke a 'major policy'.

The purpose of the Local Law is to:

- provide for some policies of Council to be designated as major policies;
- prescribe the procedure to be followed before making, amending, modifying or revoking a major policy;
- promote transparency of decision-making;
- promote best practice in governance processes; and

• provide for the peace, order and good government of the municipal district.

The Local Law is made under section 111(1) of the Act and will operate throughout the municipal district of Brimbank City Council. The Local Law comes into operation on the date following this gazettal.

A copy of the Local Law can be obtained from the Sunshine Council Offices (Alexandra Avenue, Sunshine), the Keilor Council Offices (Old Calder Highway, Keilor), and on Council's website at www.brimbank.vic.gov.au

For more information on the Local Law, please contact Melanie Fleer, Manager Governance, on 9249 4053.

BILL JABOOR Chief Executive Officer

# Planning and Environment Act 1987 BRIMBANK PLANNING SCHEME Notice of Preparation of Amendment Amendment C142

The Brimbank City Council has prepared Amendment C142 to the Brimbank Planning Scheme

The land affected by the Amendment is all commercial, residential and industrial land in the municipality.

The Amendment proposes to replace the schedule to clause 52.01 of the Brimbank Planning Scheme with a new schedule to introduce an open space contribution under the schedule to clause 52.01 comprising of:

- a flat rate of 5% for commercial and residential subdivisions; and
- a flat rate of 2.5% for industrial subdivisions.

The proposed Amendment will also amend Clause 21.11 'Community and Leisure Facilities' and delete the reference to further strategic work to 'prepare and implement a fixed subdivision contribution levy/rate from all non-exempt residential, commercial and industrial subdivision for open space improvements'.

You may inspect the Amendment, any documents that support the Amendment and the explanatory report about the Amendment, free of charge, at the following locations: during office hours, at the office of the planning authority, Keilor: Brimbank City Council

Keilor Service Centre, 704B Old Calder Highway, Keilor; Sunshine: Brimbank City Council Sunshine Harvester Service Centre, 301 Hampshire Road, Sunshine; Taylors Lakes: Brimbank City Council Watergardens Service Centre, Station Street, Watergardens Town Centre (located within the Sydenham Library), Taylors Lakes; Brimbank City Council website, www.brimbank.vic.gov.au; and at the Department of Transport, Planning and Local Infrastructure website, www.dtpli.vic.gov.au/publicinspection

Any person who may be affected by the Amendment may make a submission to the planning authority. Submissions must be made in writing giving the submitter's name and contact address, clearly stating the grounds on which the Amendment is supported or opposed and indicating what changes (if any) the submitter wishes to make

Name and contact details of submitters are required for Council to consider submissions and to notify such persons of the opportunity to attend Council meetings and any public hearing held to consider submissions. In accordance with the **Planning and Environment Act 1987**, Council must make available for inspection a copy of any submissions made.

The closing date for submissions is 18 August 2014. A submission must be sent to the Brimbank City Council, Strategic Planning Department, PO Box 70, Sunshine, Victoria 3020.

BILL JABOOR Chief Executive Officer

# Planning and Environment Act 1987 BOROONDARA PLANNING SCHEME

Notice of Preparation of Amendment Amendment C195

The City of Boroondara has prepared Amendment C195 to the Boroondara Planning Scheme.

The land affected by the Amendment includes 85 to 141 and 60 to 122 Maling Road, 3–5 Theatre Place, 206 to 216 Canterbury Road, 2B Wattle Valley Road and 2 to 6 Bryson Street, Canterbury.

Specifically, the Amendment proposes to:

- apply a Design and Development Overlay Schedule 23 (DDO23) to all commercially zoned land within the Maling Road Shopping Centre, Canterbury, and 85 Maling Road, Canterbury;
- amend Design and Development Overlay Schedule 20 (DDO20) to include 210 to 216 Canterbury Road and 2B Wattle Valley Road in a new Precinct 6;
- rezone 85 Maling Road, Canterbury, from the Neighbourhood Residential Zone 3 (NRZ3) to the General Residential Zone (GRZ); and
- apply the Environmental Audit Overlay (EAO) to 85 Maling Road, Canterbury.

You may inspect the Amendment, any documents that support the Amendment and the explanatory report about the Amendment, free of charge, at the following locations: during office hours, at the office of the planning authority, 8 Inglesby Road, Camberwell; and at the Department of Transport, Planning and Local Infrastructure website, www.dtpli.vic.gov. au/publicinspection

Any person who may be affected by the Amendment may make a submission to the planning authority. Submissions must be made in writing giving the submitter's name and contact address, clearly stating the grounds on which the Amendment is supported or opposed and indicating what changes (if any) the submitter wishes to make.

Name and contact details of submitters are required for Council to consider submissions and to notify such persons of the opportunity to attend Council meetings and any public hearing held to consider submissions. In accordance with the **Planning and Environment Act 1987**, Council must make available for inspection a copy of any submissions made.

The closing date for submissions is Monday 18 August 2014. A submission must be sent to the Strategic Planning Department, Private Bag 1, Camberwell, Victoria 3124, or to Strategic.Planning@boroondara.vic.gov.au

JOHN LUPPINO Director City Planning

#### Planning and Environment Act 1987

# SOUTHERN GRAMPIANS PLANNING SCHEME

Notice of Preparation of Amendment Amendment C33

The Southern Grampians Shire Council has prepared Amendment C33 to the Southern Grampians Planning Scheme.

The land affected by the Amendment is within the township of Tarrington as well as land to the west of the township (north and south of the Hamilton Highway) and land to the east of the township (north of Hamilton Highway).

The Amendment proposes to:

- amend the Municipal Strategic Statement to implement the key directions of the Tarrington Structure Plan and align these with the strategic direction of relevant clauses in the Southern Grampians Planning Scheme;
- amend the Municipal Strategic Statement to include the Tarrington Structure Plan as a reference document;
- insert a new incorporated document titled the Tarrington Wastewater Guidelines into the Southern Grampians Planning Scheme;
- rezone land in and on the fringes of Tarrington in accordance with the Tarrington Structure Plan;
- apply the Design and Development Overlay to identify areas of Tarrington which would benefit from specific requirements relating to the design and built form of new development; and
- apply the Development Plan Overlay to guide the future extension of the school/ church precinct as recommended through the Tarrington Structure Plan.

You may inspect the Amendment, any documents that support the Amendment and the explanatory report about the Amendment, free of charge, at the following locations: during office hours, at the office of the planning authority, Southern Grampians Shire Council at 1 Market Place, Hamilton, Victoria 3300; and at the Department of Transport, Planning and Local Infrastructure website, www.dtpli.vic.gov. au/publicinspection

Any person who may be affected by the Amendment may make a submission to the planning authority. Submissions must be made in writing giving the submitter's name and contact address, clearly stating the grounds on which the Amendment is supported or opposed and indicating what changes (if any) the submitter wishes to make.

Name and contact details of submitters are required for Council to consider submissions and to notify such persons of the opportunity to attend Council meetings and any public hearing held to consider submissions. In accordance with the **Planning and Environment Act 1987**, Council must make available for inspection a copy of any submissions made.

The closing date for submissions is 14 August 2014. A submission must be sent to: Ms Cathy Brady, Manager Planning and Environment, Southern Grampians Shire Council, Locked Bag 685, Hamilton, Victoria 3300.

RICHARD PERRY Chief Executive Officer

### Planning and Environment Act 1987

WANGARATTA PLANNING SCHEME

Notice of Preparation of Amendment

Amendment C43

The Rural City of Wangaratta Council has prepared Amendment C43 to the Wangaratta Planning Scheme.

The land affected by the Amendment comprises twenty-five (25) parcels of land identified as follows:

- House and tree 180 Milawa–Bobinawarrah Road, Milawa
- House 'Ercildoon' 1573 Snow Road (formerly Glenrowan–Myrtleford Road), Milawa
- House Former Parsonage 1545 Snow Road (formerly Glenrowan–Myrtleford Road), Milawa
- House 'Cilvara' 1580 Snow Road (formerly Glenrowan–Myrtleford Road), Milawa
- Stable 2143 Great Alpine Road, Everton
- House 'The Grange' 2014 Great Alpine Road, Everton
- Post Office and Shop 'The Oxley Shop' 1152 Green Street, Oxley
- Oxley Town Hall 1157 Green Street, Oxley
- House 1174 Green Street, Oxley
- House 1188 Green Street, Oxley
- War Memorial Soldiers Memorial Reserve, corner of King Street and Green Street, Oxley
- Church Hall former Protestant Hall 7 Shadforth Street, Oxley
- Tobacco kilns Group of farm sheds and kilns, Moyhu, 234 Robustelles Lane, Moyhu
- Court house, police station, stables 96 Main Street, Eldorado
- Cool Store and elm trees former Porter Homestead, 843 Lake Buffalo–Whitfield Road, Edi Upper
- Farm complex 'Grossman's' 24 Boorhaman Road, North Wangaratta
- Stone Winery Bynong Farmstead, 1291 Carboor–Everton Road, Bobinawarrah
- Farm complex 'Targoora' Station 337 Wangaratta–Whitfield Road, Wangaratta
- Chapel and settlement 194–230 Burders Lane, Whitlands
- House 'Warrillah' 4721 Wangaratta–Whitfield Road, Whitfield
- Farm complex 'Guildford' Farmstead 319 Whorouly South Road, Whorouly
- Church St Bridgid's Catholic Church, 861 Mohyu–Hansonville Road, Hansonville

- Flour Mill 123 Carboor–Everton Road, Markwood
- Farm complex former Henley Farmstead, 2527 Snow Road (formerly Glenrowan–Myrtleford Road), Markwood
- Tobacco factory former Henley Tobacco Factory, 2499 Snow Road (formerly Glenrowan–Myrtleford Road), Markwood.

The Amendment proposes to implement the findings of the 'Rural City of Wangaratta Heritage Study Review (Part 1) and Urban Precincts 2011 – Volume 2: Rural Places' by updating the local planning policy framework and introducing heritage overlay controls on 25 individual places and introducing an incorporated document.

You may inspect the Amendment, any documents that support the Amendment and the explanatory report about the Amendment, free of charge, at the following locations: during office hours, at the office of the planning authority, Rural City of Wangaratta, Wangaratta Government Centre, 62–68 Ovens Street, Wangaratta, Victoria 3677; and at the Department of Transport, Planning and Local Infrastructure website, www.dpcd.vic.gov.au/planning/publicinspection

Any person who may be affected by the Amendment may make a submission to the planning authority. Submissions must be made in writing giving the submitter's name and contact address, clearly stating the grounds on which the Amendment is supported or opposed and indicating what changes (if any) the submitter wishes to make.

Name and contact details of submitters are required for Council to consider submissions and to notify such persons of the opportunity to attend Council meetings and any public hearing held to consider submissions. In accordance with the **Planning and Environment Act 1987**, Council must make available for inspection a copy of any submissions made.

The closing date for submissions is 18 August 2014. A submission must be sent to the Rural City of Wangaratta Council, PO Box 238, Wangaratta, Victoria 3676.

BRENDAN McGRATH Chief Executive Officer Rural City of Wangaratta

Creditors, next-of-kin and others having claims against the estate of any of the undermentioned deceased persons are required to send particulars of their claims to State Trustees Limited, ABN 68 064 593 148, of 168 Exhibition Street, Melbourne, Victoria 3000, the personal representative, on or before 18 September 2014, after which date State Trustees Limited may convey or distribute the assets, having regard only to the claims of which State Trustees Limited then has notice.

- ABBOTT, Laurence John, late of Unit 48, Domaine Village, 37 Victoria Street, Doncaster, Victoria 3108, retired, deceased, who died on 11 April 2014.
- D'AGRUMA, Maria, late of United Aged Care Kingsville, 319 Geelong Road, Kingsville, Victoria 3012, pensioner, deceased, who died on 8 April 2014.
- ESPARON, Elizabeth Mary, late of 3 Cockerell Street, Ferntree Gully, Victoria 3156, deceased, who died on 31 May 2014.
- FOSTER, Janys Margaret, late of Regis Waverley Gardens, 5 Bakers Road, Dandenong North, Victoria 3175, retired, deceased, who died on 13 April 2014.
- GEDDES, Marjorie Joan, late of Embracia In Templestowe, 1 Innisfallen Avenue, Templestowe, Victoria 3106, retired, deceased, who died on 23 April 2014.
- MANEFIELD, Phyllis, late of Twin Parks Hostel, 47 Blake Street, Reservoir, Victoria 3073, deceased, who died on 21 May 2014.

Dated 10 July 2014

STEWART MacLEOD Manager

# **Agricultural Industry Development Act 1990**

#### NOTICE OF POLL FOR THE MAKING OF AN ORDER

I, Peter Walsh, Minister for Agriculture and Food Security, pursuant to section 7 of the **Agricultural Industry Development Act 1990** (Vic.) direct that a poll of commercial strawberry growers in Victoria be held on the question of whether a proposed Victorian Strawberry Industry Development Order 2014 should be made.

Submissions on the proposed Order are invited from persons ineligible to vote in the poll or other persons. Submissions should reach Tony Fay, Agriculture and Food Industries Policy, Department of Environment and Primary Industries, PO Box 500, Melbourne, Victoria 8002, by 31 July 2014. Dated 14 July 2014

PETER WALSH Minister for Agriculture and Food Security

# VICTORIAN STRAWBERRY INDUSTRY DEVELOPMENT ORDER 2014

#### Citation

This Order may be cited as the Victorian Strawberry Industry Development Order 2014.

### Order made under the Agricultural Industry Development Act 1990 (Vic.)

This Order is made under Part 2 of the **Agricultural Industry Development Act 1990** (Vic.).

# **Purpose of Order**

The purpose of this Order is to establish a Committee, to be known as the Victorian Strawberry Industry Development Committee, to collect and administer charges applied to strawberry producers in Victoria in return for the provision of specified research, promotion, biosecurity and extension services.

#### **Definitions**

- 4 In this Order:
  - 'Act' means the Agricultural Industry Development Act 1990 (Vic.);
  - 'Application' has the meaning given in Clause 19;
  - 'Charge' has the meaning given in Clause 14;
  - **'Committee'** means the Victorian Strawberry Industry Development Committee established by this Order;
  - **Exemption** has the meaning given in Clause 18;
  - **'Financial Year'** means the period from 1 July to 30 June of the following calendar year;
  - 'Minister' means the Minister administering the Act;
  - 'Producer' means:
  - a person by whom, or on whose behalf, Strawberries are commercially grown or produced in the Production Area;
  - (b) a person who purchases Strawberry Runners for resale to commercial Producers or to the public in the Production Area; and
  - (c) where Strawberries are commercially grown or produced in the Production Area by a sole proprietor, partnership, trust, corporation, under a share-farming agreement or any other legal structure;

#### but does not include:

- (d) a person engaged by a Producer as an employee on wages, a salary or piece work rates; or
- (e) Strawberry Runner Growers:
- 'Production Area' means the State of Victoria;

- **'Runners'** means Strawberry rootlings or propagules that are produced for sale to Growers; **'Services'** has the meaning given in clause 10;
- **'Strawberry'** and **'Strawberries'** means any variety of strawberry grown or produced for sale for fresh consumption or processing;
- **'Strawberry Runner Growers'** means all Strawberry runner growers producing and supplying (other than by way of re-sale) Strawberry Runners used by Producers for the purpose of producing fresh, frozen, and processed Strawberries; and
- **'Victorian Strawberry Growers Association'** means the Victorian Strawberry Growers Association Incorporated (ABN 37 429 179 625), PO Box 148, Emerald, Victoria, or any other relevant body that, in the opinion of the Minister, has replaced that body.

#### Term of the Order

5 This Order commences on 1 December 2014 and remains in force until 30 June 2018.

#### **Establishment of a Committee**

There shall be a Committee to be known as the Victorian Strawberry Industry Development Committee.

#### **Members**

- 7 The Committee must consist of seven members appointed by the Minister being:
  - four voting Producer members nominated by the Victorian Strawberry Growers Association;
  - (ii) two voting non-Producer members nominated by the Victorian Strawberry Growers Association who possess specialist expertise appropriate to the needs of the Strawberry industry in the fields of promotion, marketing, industry development or business administration; and
  - (iii) one voting member nominated by the Secretary of the Department of Environment and Primary Industries.

# Chairperson

- The members of the Committee must elect a member of the Committee to be Chairperson of the Committee for a period of 12 months.
- 9 The Chairperson must not be an office bearer of the Victorian Strawberry Growers Association.

#### Services

- The Committee's functions include overseeing the collection and judicious management of the Charge and provision of the following services:
  - (a) promotion of Strawberries grown in the Production Area;
  - (b) research and development into the production, pest and disease control, post-harvest handling, plant breeding and variety evaluation of Strawberries, and related extension activities; and
  - pest and disease control measures for the protection of Strawberries in the Production Area,

collectively known as Services.

# **Powers of Committee**

- 11 The Committee may:
  - (a) impose a Charge on all Producers for Services it provides;
  - (b) delegate any of its powers, duties or functions (other than the power of delegation) to an employee of the Committee; and
  - (c) exempt by written notice, either conditionally or unconditionally, a person or class of persons from compliance with some or all of the requirements of this Order.

# **Plan of Operations**

- The Committee must, within 12 months of the Commencement Date, submit to the Minister a plan of its intended operations during the Term of the Order and update that plan with each annual report it submits to the Minister to cover the remainder of the Term of the Order.
- 13 The plan of operations must be developed in consultation with all Producers, and copies made available to all Producers.

# **Charge Imposed by Committee**

- 14 A Charge for Services provided by the Committee is:
  - (a) payable by Producers at the point and time of purchase or supply of Strawberry Runners; and
  - (b) to be collected by Strawberry Runner Growers, or their agents, by arrangement with and on behalf of the Committee.
- The first Charge imposed by the Committee shall be at the uniform rate of \$12.00 per 1,000 Strawberry Runners and will remain in force until 30 April 2015.
- A Charge imposed by the Committee must not at any time during the Term of the Order exceed the rate of \$14.00 per 1,000 Runners.
- Any Charges collected by a Strawberry Runner Grower under clause 14 must be paid by that Strawberry Runner Grower to the Committee prior to:
  - (a) 30 April each year for Charges collected between 1 September of the previous year and 31 March of the current year; and
  - (b) 30 September each year for Charges collected between 1 April and 31 August in that year.

#### Exemption

- The Committee may exempt a Producer from liability to pay the Charge for Services (or part thereof) in a particular Financial Year, if the Committee is satisfied that the Producer will not (or did not) benefit from some or all of the Services provided in that Financial Year (Exemption).
- 19 (1) A Producer may apply for an Exemption by notice in writing to the Committee (Application).
  - (2) Subject to Clause 19 (3), an Application must be made at least four weeks before the start of each Financial Year during the Term of the Order.
  - (3) The Committee may extend the time for the making of an Application if, before the end of the Financial Year, a Producer advises the Committee that the Producer wishes to make an Application in respect of that Financial Year.
- An Application must set out information in support of a Producer's claim that the Producer will not (or did not) benefit from the Services provided in the relevant Financial Year. The Committee may at any time before determining the Application request further information or evidence from the Producer.
- The Committee must notify the Producer in writing of the Committee's decision whether or not to grant the Exemption for that Financial Year.
- Prior to the determination of an Application, the Producer must pay the Charges for the Financial Year to which the Application relates from time to time as they become payable under Clause 14.
- If an Exemption is granted under Clause 18 after any or all of the Charges for the Financial Year have been paid by or on behalf of the Producer, then unless otherwise agreed to by the Producer the Committee must refund such Charges within ten business days of receiving written notice from the Producer enclosing evidence of the amount of the refund claimed.

#### Voting

For the purposes of voting on projects in accordance with section 39A and Division 3 of Part 3 of the Act, Producers shall be allocated votes as follows:

Total number of Runners purchased by Producer in previous Financial Year	Number of votes
Less than 20,000	1
20,000–74,999	2
75,000–149,999	3
150,000–449,999	4
450,000–749,999	5
750,000–999,999	6
1,000,000 and above	7

# Meetings

- The Committee must hold an Annual General Meeting in each financial year.
- At the Annual General Meeting, the Chairperson of the Committee must report to Producers on the operation and finances of the Committee during the previous 12 months.
- The timing of all meetings of the Committee, including the Annual General Meeting, is at the discretion of the Committee.

# **Penalty for Contravening the Order**

A person who fails to comply with any provision of this Order is liable to a penalty not exceeding 20 penalty units.

# Agricultural Industry Development Act 1990 (Vic.)

#### NOTICE OF POLL FOR THE MAKING OF AN ORDER

I, Peter Walsh, Minister for Agriculture and Food Security, pursuant to section 7 of the **Agricultural Industry Development Act 1990** (Vic.) hereby notify and direct that a poll be held of citrus, stone fruit and table grape producers in the defined Sunraysia Production Area of Victoria and New South Wales on the question of whether the proposed Greater Sunraysia Pest Free Area Industry Development Order 2014 (the Order) be made.

Submissions on the proposed Order are invited from persons ineligible to vote in the poll or other persons. Submissions should reach the Horticulture Policy Analyst, Agriculture and Food Industries Policy, Department of Environment and Primary Industries, PO Box 500, Melbourne, Victoria 8002, by 31 July 2014.

Dated 14 July 2014

PETER WALSH Minister for Agriculture and Food Security

# **Agriculture Industry Development Act 1990**

PROPOSED GREATER SUNRAYSIA PEST FREE AREA INDUSTRY DEVELOPMENT ORDER 2014

#### Citation

This Order may be cited as the Greater Sunraysia Pest Free Area Industry Development Order 2014.

# Extra-territorial application of the Order

Once adopted under the NSW Act, this Order applies extra-territorially in New South Wales.

# **Purpose of Order**

The purpose of this Order is to establish a Committee, to be known as the Greater Sunraysia Pest Free Area Industry Development Committee, to collect and administer charges applied to citrus fruit, stone fruit and table grape producers in the Greater Sunraysia production area in return for the provision of specified services relating to the establishment and maintenance of the Greater Sunraysia Pest Free Area.

#### **Definitions**

- 4 In this Order:
  - 'Act' means the Agricultural Industry Development Act 1990 (Vic.);
  - 'Charges' has the meaning given in Clause 14;
  - 'citrus fruit' means any variety of citrus fruit, including (but not limited to) oranges, grapefruit, mandarins, lemons, tangelos and all hybrids of those fruit;
  - 'Code of Practice' means the Code of Practice for the Management of Queensland Fruit Fly as modified, supplemented or replaced from time to time;
  - 'Commencement Date' means the day on which the Order becomes a recognised foundation instrument under the NSW Act;
  - 'Committee' means the Committee established under Clause 5 known as the Greater Sunraysia Pest Free Area Industry Development Committee;
  - 'End Date' means the day that is four years from the Commencement Date:
  - **Exemption** has the meaning given in Clause 18;
  - 'Financial Year' means:
  - (a) for the first year during the Term, the period from the Commencement Date to 30 June 2015.
  - (b) subject to paragraph (c), for each subsequent year during the Term, the period from 1 July to 30 June; and
  - (c) for the final year during the Term, the period from 1 July to the End Date.
  - 'Minister' means the Minister administering the Act;
  - 'NSW Act' means the Agricultural Industry Services Act 1998 (NSW);
  - '**Producer**' means a person who grows, or on whose behalf is grown, in the Sunraysia Production Area in a Financial Year:
  - (a) citrus fruit from at least 150 citrus fruit bearing trees; or
  - (b) at least 1,000 kg of stone fruit; or
  - (c) at least 1,000 kg of table grapes, whether by a sole proprietor, partnership, trust, corporation, under a share-farming agreement or any other legal structure;
  - 'Services' has the meaning given in Clause 12;
  - 'stone fruit' means any variety of stone fruit, including (but not limited to) nectarines, apricots, peaches, plums and all hybrids of those fruit;
  - 'Sunraysia Production Area' means the area defined in Schedule 1 of this Order;
  - 'table grapes' means any variety of grapes unless they are used or intended to be used for processing into wine, must, juice or wine spirit; and
  - 'Term' means the period from the Commencement Date to the End Date.

#### **Establishment of the Committee**

There is hereby established a Committee to be known as the Greater Sunraysia Pest Free Area Industry Development Committee.

#### Members

- The Committee will consist of 7 members appointed by the Minister, comprising:
  - (a) two persons nominated by the Sunraysia Citrus Growers Inc. or any other body that, in the opinion of the Minister, has replaced that body;
  - (b) two persons nominated by the Swan Hill Summer Fruits Development Association or any other body that, in the opinion of the Minister, has replaced that body;
  - (c) two persons nominated by the Sunraysia and District sub-group of the Australian Table Grape Association or any other body that, in the opinion of the Minister, has replaced that body; and
  - (d) a Chairperson appointed in accordance with Clause 9.
- In nominating persons for the purposes of Clauses 6(a), (b) or (c), the nominating organisations must provide written confirmation that each of their nominated persons is an authorised delegate of that organisation.
- The members of the Committee will be appointed for such period and on such terms and conditions, including payment of allowances, as the Minister determines.

# **Chairperson of the Committee**

The Minister will appoint an independent person as Chairperson of the Committee, being a person who is not a member of any of the organisations described in Clauses 6(a), (b) or (c), and who is not a public servant within the meaning of the **Public Sector Management Act 1990** (Vic.).

#### **Observers**

The Minister may seek one nomination from each of the Secretary to the Department of Environment and Primary Industries and the Director General of New South Wales Trade and Investment, as Departmental Officers to attend meetings of the Committee as observers and act as the first point of contact between the Committee and the Victorian and New South Wales Governments, respectively.

#### **Committee's operations**

11 The Committee may conduct its operations in the way it sees fit, including by appointing an executive officer.

# Services

- The functions of the Committee are to oversee the collection and judicious management of the Charges, and to provide services necessary or desirable for obtaining or maintaining certification as to Queensland Fruit Fly in respect of the Sunraysia Production Area under the Code of Practice (Services).
- The Committee may enter into a contract or other arrangement for the delivery of any part of the Services, with any other person or entity which the Committee has determined is fit and proper to deliver the relevant Services in an efficient and effective manner.

# **Imposition of Charges**

The Committee may impose charges as set out in this Order on Producers for the provision of the Services (Charges).

#### **Amount of Charges**

- 15 The amount of the Charges will be:
  - (a) the amount specified in Schedule 2 of this Order for the first Financial Year during the Term; or
  - (b) for each subsequent Financial Year during the Term, an amount that is:
    - i. no more than the maximum amount specified in Schedule 2 of this Order; and
    - contained in the Committee's recommended action plan and agreed to by the Producers at a general meeting in accordance with Division 3 of Part 3 of the Act.

# **Payment of Charges**

- Subject to Clauses 18 to 23, the Charges are payable by Producers:
  - (a) at the points of collection specified in Schedule 2 of this Order; or
  - (b) directly to the Committee on terms agreed to by the Committee.
- 17 A receiver who collects Charges on behalf of a Producer in accordance with Clause 16(a) must:
  - (a) pay such Charges to the Committee within a reasonable period determined by the Committee:
  - (b) keep proper records of all transactions relating to the collection of the Charges; and
  - (c) accompany payment of those Charges to the Committee with a statement setting out the Producer on whose behalf Charges are being paid and the quantity of citrus fruit or number of boxes for packing stone fruit or table grapes (as the case may be) for which the Charges are being paid on behalf of that Producer.

# **Exemption of Charges**

- The Committee may exempt a Producer from liability to pay the Charge in a particular Financial Year, if the Committee is satisfied that the Producer will not (or did not) benefit from the Services provided in that Financial Year (Exemption).
- 19 (1) A producer may apply for an Exemption by notice in writing to the Committee (Application).
  - (2) Subject to Clause 19 (3), an Application must be made at least four weeks before the start of each Financial Year during the Term.
  - (3) The Committee may extend the time for the making of an Application if, before the end of the Financial Year, a Producer advises the Committee that the Producer wishes to make an Application in respect of that Financial Year.
- An Application must set out information in support of the Producer's claim that the Producer will not (or did not) benefit from the Services provided in the relevant Financial Year. The Committee may at any time before determining the Application request further information or evidence from the Producer
- The Committee must notify the Producer in writing of the Committee's decision whether or not to grant the Exemption for that Financial Year.
- Prior to the determination of an Application, the Producer must pay the Charges for the Financial Year to which the Application relates from time to time as they become payable under Clause 16.
- 23 If an exemption is granted under Clause 18 after any or all of the Charges for the Financial Year have been paid by or on behalf of the Producer, then unless otherwise agreed to by the Producer the Committee must refund such Charges within ten business days of receiving written notice from the Producer enclosing evidence of the amount of the refund claimed.

#### Voting

In a future poll on the question of the continuation of the Order, and at general meetings in accordance with section 39A and Division 3 of Part 3 of the Act, Producers will be entitled to the number of votes specified in Schedule 2 of this Order.

#### **Annual General Meeting**

25 The Committee must hold at least one general meeting of Producers each Financial Year.

# **Register of Producers**

The Committee must compile and maintain a register of all Producers and their voting entitlements.

#### **Penalties**

A person who fails to comply with any provision of this Order is liable to a penalty not exceeding 20 penalty units.

#### Plan of operations

- The Committee must, within 12 months of the Commencement Date, submit to the Minister a plan of its intended operations during the Term and update that plan with each annual report it submits to the Minister to cover the remainder of the Term.
- The plan of operations must be developed in consultation with all Producers, and copies made available to all Producers.

# Schedule 1 – Definition of Sunraysia Production Area

#### Victoria:

Means the part of Victoria described in Schedule 2 of the Order declaring Restricted Areas in Northern Victoria for the Control of Queensland Fruit Fly made on 3 September 2007.

#### **New South Wales:**

Means the portion of New South Wales described in Schedule 1 of the Plant Diseases (NSW Greater Sunraysia Pest Free Area and Fruit Fly Outbreak and Suspension Areas) Order 2014.

Schedule 2 –	Charges an	d voting rights

Commodity	Charge for the first Financial Year	Maximum Charge	Point of collection of Charges
Citrus fruit	\$3 per tonne	\$3.50 per tonne	When citrus fruit is:  (a) sold by a Producer to a packing facility; or  (b) packed by a Producer in its own packing facility.
Stone fruit	\$3 per tonne (\$0.03 per 10kg box)	\$3.50 per tonne (\$0.035 per 10kg box)	When a Producer acquires boxes from a box supplier for packing stone fruit.
Table grapes	\$3 per tonne (\$0.03 per 10kg box)	\$3.50 per tonne (\$0.035 per 10kg box)	When a Producer acquires boxes from a box supplier for packing table grapes.

Based on hectares of land in which citrus fruit, stone fruit, table grapes or a combination of these are grown by the producer within the GSPFA:	Number of votes per producer
Less than 10 hectares	1
10 to less than 20 hectares	2
20 to less than 30 hectares	3
30 to less than 40 hectares	4
40 or more hectares	5

# Associations Incorporation Reform Act 2012 SECTION 138

I, Steven Scodella, Operations Manager, under delegation provided by the Registrar, hereby give notice that an application for the voluntary cancellation of incorporation, pursuant to section 136 of the Act, has been received by the Registrar from each of the associations mentioned below:

Whittington War Memorial Kindergarten Association Inc.; Vintage Motorsport Weekend Inc.; Victorian Youth Mentoring Alliance Inc.; Thrillzone Inc.; Rokewood & District Progress Association Inc.; Buln Buln Playgroup Inc.; Victorian Childrens Services Resource and Development Officers Association Inc.; Bluestone Villages Malmsbury Taradale Elphinstone Drummond/Lauriston Business and Tourism Association Inc.; Mt Bute Tennis Club Inc.; Eltham Collegians Cricket Club Inc.; South Eastern Coloured Sheep Owners Society Inc.; Australian Centenary of Powered Flight - Mia Mia 2010 Inc.; St. Arnaud Tourers Inc.; Ballarat North Kindergarten Inc.; Public Land Council of Victoria Inc.; Lake Connewarre Restoration Group Inc.; Australian Forging Group Inc.; Keilor Downs Branch Bluelight Inc.; Glenroy Community Information Centre Inc.; Laurieton Calisthenic College Inc.; Eastern Colts Little League Inc.; Peninsula Women's Information & Support Service Inc.; Am Echad Inc.; Greater Goulburn Lawn Tennis Association Inc.; Koroit Junior Basketball Association Inc.; Greenhills Endurance Ride Inc.; Geelong People with Multiple Sclerosis Inc.; Stanhope Chamber of Commerce And Industry Inc.; The Osteogenesis Imperfecta (Brittle Bones) Association of Victoria Inc.; Eastern Cobras Pool Club Inc.; Castlemaine Squash Club Inc.; The Prahran District Chamber of Commerce Inc.; Horsham Racquetball Club Inc.; Lives In Transition Inc.; The Stratford and District Horse Trail Riders Club Inc.; Low N Slow Cruzers Inc.; Rupert Street Residents Association Inc.; Echuca Gem Club Inc.; Fair Dinkum Foods Inc.; Epsom Social Club Inc.; Masters of Foxhounds Association of Australia Inc.; Warneet Foreshore Friends Inc.: Signal 7 Inc.: Sustainable Energy Future Inc.; Sun Country on the Murray Inc.; Ballarat Croquet Club Incorporated; Allergy and Asthma Research Inc.; Baseball Geelong Inc.; The Ladies Probus Club of Camberwell Inc.; Smile for J Network Inc.; Walk on the Wildside North - North Eastern Wildlife Shelter Inc.; Rutherglen & District Chamber of Commerce & Industry Inc.; Sign a Rama Owners Group Inc.; Wilderness Bike Ride Association Inc.; Halal Board of Asia Pacific Inc.; New Wave Christian Fellowship Church Inc.; Shelter Don Bosco (Lonavla) Inc.; Fix Wyndham's Roads Now Inc.; Electrical Development Association of Victoria Incorporated; Talking Threads Inc.

I further advise that unless a person makes a written objection to cancellation to the Registrar within 28 days of the date of this notice, I intend to cancel the incorporation of the incorporated associations mentioned above.

Dated 17 July 2014

STEVEN SCODELLA Operations Manager PO Box 4567 Melbourne, Victoria 3001

# Co-operatives National Law (Victoria) NICHOLS POINT PRIMARY SCHOOL CO-OPERATIVE LIMITED

On application under section 601AA(2) of the Corporations Act 2001 (the Act), by the co-operative named above, notice is hereby given under section 601AA(4) of the Act, as applied by section 453 of the Co-operatives National Law (Victoria) that, at the expiration of two months from the date of this notice, the name of the co-operative listed above will, unless cause is shown to the contrary, be removed from the register of co-operatives and the registration will be dissolved.

Dated at Melbourne 17 July 2014

CLAIRE NOONE Registrar of Cooperatives

# Co-operatives National Law (Victoria) CRIB POINT PRIMARY SCHOOL GYMNASIUM CO-OPERATIVE LIMITED

On application under section 601AA(2) of the Corporations Act 2001 (the Act), by the co-operative named above, notice is hereby given under section 601AA(4) of the Act, as applied by section 453 of the Co-operatives National Law (Victoria) that, at the expiration of two months from the date of this notice, the name of the co-operative listed above will, unless cause is shown to the contrary, be removed from the register of co-operatives and the registration will be dissolved.

Dated at Melbourne 17 July 2014

CLAIRE NOONE Registrar of Cooperatives

# Conservation, Forests and Lands Act 1987 (Vic.)

I, Ryan Smith, Minister for Environment and Climate Change, make the following Determination to establish the:

# Dhelkunya Dja Land Management Board

This Determination is made under the powers conferred by section 82B of the **Conservation**, **Forests and Lands Act 1987** (Vic.) and is established to give effect to, and in regard to, the Dja Dja Wurrung Clans Aboriginal Corporation Traditional Owner Land Management Agreement dated 28 March 2013, pursuant to section 82P of the Act. This Determination takes effect on the date it is published in the Victoria Government Gazette.

# 1. Definitions and Interpretation

1.1 In this Determination, unless inconsistent with the context or subject matter:

Act means the Conservation, Forests and Lands Act 1987 (Vic.) as amended from time to time, or any other reenactment or consolidation thereof.

**Agreement Area** means the area shown and described in the map and the written description in Schedule 1 of the Recognition and Settlement Agreement. Where there is any inconsistency between the map and the written description, the written description shall prevail.

**Appointed Land** means the area described in Part 3 of this Determination.

**Board** means the Dhelkunya Dja Land Management Board established by this Determination.

**Corporation** means the Dja Dja Wurrung Clans Aboriginal Corporation.

**Minister** means the Minister for the time being with responsibility for the administration of Part 8A and where required includes the relevant land Minister within the meaning of that Part.

Part 8A means Part 8A of the Act.

**Recognition and Settlement Agreement** means the recognition and settlement agreement entered into by the Corporation and the State under section 4 of the **Traditional Owner Settlement Act 2010** (Vic.) dated 28 March 2013.

**Secretary** means the Secretary to the Department of Environment and Primary Industries within the meaning of Part 2 of the Act.

**State** means the Crown in right of the State of Victoria.

Traditional Owner Group Entity means the Dja Dja Wurrung Clans Aboriginal Corporation (Indigenous Corporation Number: 4421) registered under the Corporations (Aboriginal and Torres Strait Islander) Act 2006 (Cth).

Traditional Owner Land Management Board has the same meaning as in section 82P of the Act

#### 2. Establishment of the Board

- 2.1 Effective from the date of this publication there is established a Traditional Owner Land Management Board known as the Dhelkunya Dja Land Management Board.
- 2.2 Under section 82C of the Act, the Board is a body corporate with perpetual succession and has an official seal. The Board may:
  - (a) sue and be sued;
  - (b) acquire, hold and dispose of personal property;
  - (c) acquire, hold and dispose of leases or sub-leases in real property; and
  - (d) do and suffer all acts and things that a body corporate may, by law, do and suffer.
- 2.3 Under section 82D of the Act, the **Public Administration Act 2004** (Vic.) applies to the Board as if the Board were a public entity (but not a small entity) within the meaning of that Act.

# 3. Appointed Land

# 3.1 The Appointed Land of the Board comprises the public land known as:

# (a) Hepburn Regional Park<sup>1</sup>

The pieces or parcels of land containing 3,733 hectares, more or less, and being referred to in the final recommendations A10 and A11 of the Melbourne Area District 1 – Review Final Recommendations, dated June 1987, by the Land Conservation Council.

# (b) Greater Bendigo National Park

All those pieces and parcels of land containing 17,340 hectares, more or less, situate in the Parishes of Bagshot, Egerton, Huntly, Lockwood, Mandurang, Neilborough, Nerring, Sandhurst, Strathfieldsaye and Whirrakee, County of Bendigo, being the land delineated and coloured pink or coloured yellow or coloured blue in plans lodged in the Central Plan Office and numbered N.P. 105A/3 and N.P. 105B/1 and, in the case of the land shown by hatching or cross-hatching on those plans, that is at or above a depth of 100 metres below the land surface and, in the case of that part of Crown Allotments 260K and 260U, Section H, Parish of Sandhurst that is included in the park, that is at or above a depth of 100 metres below the land surface.

# (c) Kooyoora State Park

All those pieces and parcels of land containing 11,350 hectares, more or less, situate in the Township of Kooyoora and the Parishes of Brenanah, Glanalybyn, Kangderaar, Kingower, Tchuterr and Wehla, County of Gladstone, being the land delineated and coloured pink or coloured green or coloured yellow in a plan lodged in the Central Plan Office and numbered N.P. 64/2.

#### (d) Wehla Nature Conservation Reserve

The land containing 400 hectares, more or less, delineated and coloured pink or coloured green or coloured yellow on the plan lodged in the Central Plan Office and numbered LEGL./04-040.

#### (e) Paddys Ranges State Park

All those pieces or parcels of land containing 2,010 hectares, more or less, situate in the Parishes of Amherst, Bung Bong and Maryborough, County of Talbot, being the land delineated and coloured pink or coloured green or coloured yellow in a plan lodged in the Central Plan Office and numbered N.P. 96/3.

# (f) Kara Kara National Park<sup>2</sup>

All those pieces and parcels of land within the Agreement Area comprising Kara Kara National Park containing 13,990 hectares, more or less, situate in the Parishes of Barkly, Boola Boloke, Carapooee West and Redbank, County of Kara Kara, being the land delineated and coloured pink in a plan lodged in the Central Plan Office and numbered N.P. 107/2 excluding those parts of the land in the following parcels and Crown allotments as described below:

P370830 (part)	Crown allotment 2002, Parish of Boola Boloke that falls outside of the Agreement Area
P120780 (part)	Crown allotment 1B, Section E, Parish of Boola Boloke that falls outside of the Agreement Area
P123975 (part)	Crown allotment 54B, Section E, Parish of Barkly that falls outside of the Agreement Area
P123586 (part)	Crown allotment 3B, Section K, Parish of Redbank that falls outside of the Agreement Area $$
P123976 (part)	Crown allotment 54C, Section E, Parish of Barkly that falls outside of the Agreement Area

This plan is subject to final survey by Surveyor General and any necessary variations resulting from survey.

This plan is subject to final survey by Surveyor General and any necessary variations resulting from survey.

P370862 (part) Crown allotment 2001, Parish of Redbank that falls outside of the Agreement Area

P108126 (whole) Crown allotment 4A, Section K, Parish of Redbank.

### 4. Role of the Board in relation to the Appointed Land

4.1 The role of the Board is to enable the knowledge and culture of the Dja Dja Wurrung to be recognised and incorporated into the management of the Appointed Land, through the carrying out by the Board of its functions, powers and duties as set out in this Determination.

# 5. Manner and timing of the making of joint management plans

- 5.1 For the purposes of sections 82B(5)(ba) and 82PA(2)(b) of the Act, preparation of joint management plans subsequent to the first joint management plan of the Board:
  - (a) may commence at any time within 3 years before the relevant date; and
  - (b) must be completed, and agreement to the plan must take place, within 3 months before the relevant date.
- 5.2 In paragraph 5.1, *relevant date* means:
  - (a) the expiry date in the previous joint management plan; or
  - (b) if there is no expiry date in the previous joint management plan, the date that is 10 years after the commencement of the previous joint management plan.
- 5.3 Under section 82PA(2)(a) of the Act, preparation of the first joint management plan of the Board must occur within 3 years of the appointment of the Board, unless a later date is determined by the Minister.
- 5.4 Under Division 5A of Part 8A of the Act:
  - (a) once a joint management plan is complete, it is required to undergo a public consultation process under sections 82PE, 82PF and 82PG;
  - (b) once the public consultation process is complete and any modifications have been made to the joint management plan as a result of that process, the Secretary and the Board must agree on the final plan under section 82PH; and
  - (c) once the plan is agreed under section 82PH, the Minister may approve the plan under section 82PH and the plan then takes effect under section 82PI.

# 6. Functions, Powers and Duties of the Board

- 6.1 Functions of the Board
  - 6.1.1 The functions of the Board are:
    - (a) to prepare joint management plans under Division 5A of Part 8A;
    - (b) to comment or make submissions to any person or body on matters affecting or concerning the use or management of the Appointed Land;
    - (c) to prepare policies about the Board and its operation and engagement with external parties;
    - (d) to provide advice and make recommendations to the Minister and the Secretary in relation to the management of the Appointed Land, including in relation to policies that affect the management of the Appointed Land;
    - (e) any other functions pursuant to section 82H of the Act in relation to the management functions conferred by management agreement or delegation to the Board; and
    - (f) to monitor and encourage compliance with and performance of the Joint Management Plan.

- 6.1.2 In addition to the functions specified above, the Board has the following management functions under section 82H of the Act:
  - (a) those management functions conferred on the Board by agreement under the Act, under which the Appointed Land is managed;
  - (b) those management functions that are delegated to the Board by a person or body who has those management functions in relation to the Appointed Land; and
  - (c) those functions in relation to joint management plans conferred under Division 5A of the Act.

#### 6.2 Powers of the Board

Subject to this Determination and the Act, the Board may exercise such powers as are necessary and convenient to perform its functions and duties, including the power to:

- (a) employ staff, including an executive officer to be responsible to the Board for implementing the decisions of the Board and carrying out its functions and duties;
- (b) enter into arrangements or agreements with any other person or body for the carrying out of its functions and duties;
- (c) carry out works on the Appointed Land if required by one of the functions of the Board;
- (d) delegate any of its functions, powers or duties to a member of the Board or an employee of the Board; and
- (e) act as delegate or agent of a person or body who has management functions, powers or duties in relation to the Appointed Land when so appointed by that person or body.

#### 6.3 Duties of the Board

- 6.3.1 The Duties of the Board are to:
  - (a) diligently carry out its functions in accordance with:
    - (i) the Act and this Determination;
    - (ii) the Board's powers; and
    - (iii) any management agreement in force with the Secretary; and
  - (b) keep full and proper records of its proceedings.
- 6.3.2 Under section 82J of the Act, any function, power or duty conferred or imposed upon the Board is subject to the provisions of the Act under which the Appointed Land is managed.

#### 7. Membership of the Board

7.1 Number of positions

The Board has seven members appointed by the Minister by further Determination published in the Government Gazette.

- 7.2 Method of appointment of Chair and Deputy Chair
  - (a) The Chairperson and Deputy Chairperson of the Board are to be appointed from among the members of the Board by the Minister. The Chairperson of the Board shall be a member of the Board nominated by the Corporation and appointed to it under section 82M(3)(a) of the Act. The Deputy Chairperson shall be a member of the Board of the Minister's choosing.
  - (b) Under section 82M(3)(a) of the Act, the Minister is required to ensure that a majority of the positions on the Board are occupied by persons nominated by the Traditional Owner Group Entity.

- (c) Under section 82M(3)(b) of the Act, the Minister is required to ensure that all members of the Board have the qualifications, attributes, skills and experience that are relevant to the role, functions and operation of the Board.
- (d) Under section 82M(3)(c) of the Act, the Minister is required to ensure that one member of the Board is appointed on the nomination of the Secretary.
- 7.3 Terms and conditions for individual members
  - 7 3 1 A member of the Board:
    - (a) is, subject to the Act, entitled to hold office for such term not exceeding 3 years as is specified in the instrument of appointment and is eligible for reappointment;
    - (b) is entitled to be paid such remuneration and travelling and other expenses, if any, as fixed by order made by the Minister; and
    - (c) is subject to the **Public Administration Act 2004** (Vic.) (other than Part 3 of that Act) in respect of the office of the member.
  - 7.3.2 A member of the Board is not liable for any loss or damage arising from any *bona* fide exercise or non-exercise of a power or duty or authority or discretion conferred or imposed upon him or her under the Act, or any other Act, or this Determination save and except loss and damage resulting from a wilful act, default, negligence or fraud.
  - 7.3.3 Under section 82M(2) of the Act, the Minister may at any time dismiss a member of the Board but in doing so the Minister must have regard under section 82M(4) to any traditional owner land management agreement.
  - 7.3.4 Under section 82N of the Act, a person who is a member of the Board ceases to hold the office of a member of the Board if the person:
    - (a) resigns in writing addressed to the Minister; or
    - (b) dies; or
    - (c) is dismissed by the Minister under section 82M of the Act; or
    - (d) is absent from three consecutive meetings without approval of the Board to be so absent: or
    - (e) becomes an insolvent under administration; or
    - (f) is convicted of an indictable offence.

#### 8. General Proceedings of the Board

- 8.1 Meetings of the Board must be presided over by the Chairperson, or if the Chairperson is absent by the Deputy Chairperson of the Board.
- 8.2 If, at any time fixed for the commencement of any meetings of the Board the Chairperson and Deputy Chairperson is not present, the members present must elect one of their number to preside at the meeting.
- 8.3 The number of members required to constitute a quorum of the Board is four provided always that the majority of members of a quorum shall be members appointed under section 82M(3)(a) of the Act.
- 8.4 Subject to presence of a quorum the Board may act notwithstanding a vacancy in its membership.
- 8.5 The Board members will strive to reach a consensual position in their deliberations.
- 8.6 If matters cannot be resolved by consensus they are to be determined by a majority of votes.
- 8.7 In the event of an equality of votes being cast on any question for decision of the Board, the Chairperson, or presiding member shall have a second or casting vote.

- 8.8 Any member of the Board having a pecuniary interest whether directly or indirectly in any business of the Board shall declare the interest on every occasion where any business in which he or she has a pecuniary interest is being considered at a meeting at which he or she is present and shall not be entitled to vote on any subject in which he or she has such a pecuniary interest.
- 8.9 The official seal of the Board must be kept in the custody that the Board directs and must not be used except as authorised by the Board.
- 8.10 The Board shall meet as often as is required to perform the duties of the Board and in any case at least four times each year.
- 8.11 Subject to the Act and this Determination the Board may regulate its own procedures.

#### **Corrections Act 1986**

#### NOTICE OF AN AWARD OF DAMAGES TO A PRISONER

In accordance with section 104Y of the **Corrections Act 1986**, notice is given that an award of damages has been made to former prisoner Raymond Ades in a claim against the State. The award money, excluding legal costs and medical expenses, has been paid into the Prisoner Compensation Quarantine Fund, where it will be held for a period of 12 months from 17 July 2014.

Creditors and victims in relation to criminal acts of Raymond Ades are invited to seek further information from the Secretary of the Department of Justice. To do so, please contact the Victims Register PCQF Co-ordinator on 1-800-819-817.

Dated 10 July 2014

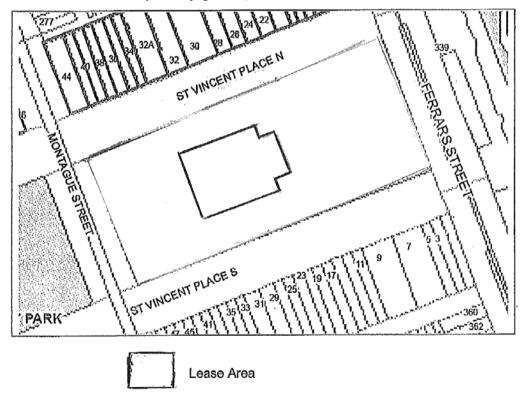
# ORDER GIVING APPROVAL TO THE GRANT OF LEASE UNDER SECTIONS 17D AND 17DA

Under sections 17D and 17DA of the **Crown Land (Reserves) Act 1978**, I, Ryan Smith MP, Minister for Environment and Climate Change, being satisfied that there are special reasons which make the granting of a lease reasonable and appropriate in the particular circumstances and to do this will not be substantially detrimental to the use and enjoyment of any adjacent land reserved under the **Crown Land (Reserves) Act 1978**, approve the granting of a lease by the Port Phillip City Council for the purpose of bowls and associated activities over part of St Vincent Gardens Reserve described in the Schedule below, and, in accordance with section 17D(3)(a) of the **Crown Land (Reserves) Act 1978**, state that –

- (a) there are special reasons which make granting of a lease reasonable and appropriate in the particular circumstances; and
- (b) to do this will not be substantially detrimental to the use and enjoyment of any adjacent land reserved under the **Crown Land (Reserves) Act 1978**.

#### **SCHEDULE**

The land shown outlined black on the attached plan, being part of the land temporarily reserved for public park and public recreation purposes by Order in Council of 22 May 1956 (vide Government Gazette 30 May 1956, page 2861).



1204279 Dated 7 July 2014

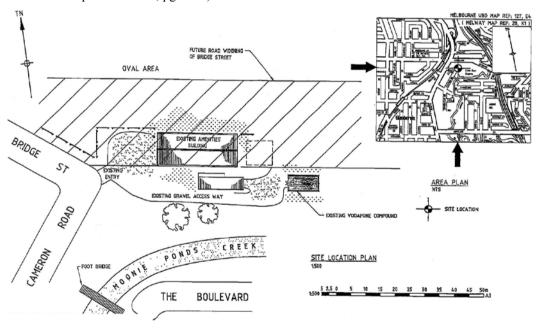
# ORDER GIVING APPROVAL TO GRANT A LEASE UNDER SECTIONS 17D AND 17DA

Under section 17D(1) of the **Crown Land (Reserves) Act 1978**, I, the Hon. Ryan Smith MP, Minister for Environment and Climate Change, being satisfied that there are special reasons which make the granting of a lease reasonable and appropriate in the particular circumstances and to do this will not be substantially detrimental to the use and enjoyment of any adjacent land reserved under the **Crown Land (Reserves) Act 1978**, approve the granting of a lease by Moonee Valley City Council over part of Cross Keys Reserve described in the schedule below for the purposes of construction, maintenance and operation of a telecommunications network and telecommunications services and, in accordance with section 17D(3)(a) of the **Crown Land (Reserves) Act 1978**, state that —

- (a) there are special circumstances which make granting a lease reasonable and appropriate in the particular circumstances; and
- (b) to do this will not be substantially detrimental to the use and enjoyment of any adjacent land reserved under the **Crown Land (Reserves) Act 1978**.

#### SCHEDULE

The land shown hatched black on attached plan, being part of the land permanently reserved for public park and playground purposes by Order in Council of 8 September 1964 (vide Government Gazette 16 September 1964, pg 2914).



1204234 Dated 7 July 2014

THE HON. RYAN SMITH MP Minister for Environment and Climate Change

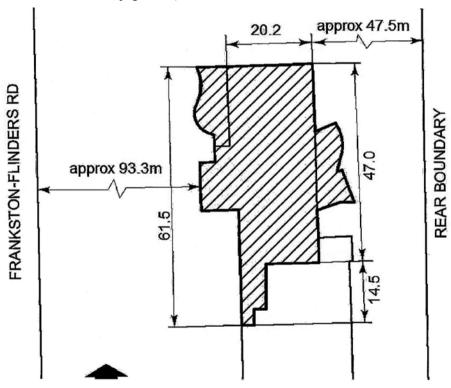
# ORDER GIVING APPROVAL TO GRANT A LEASE UNDER SECTIONS 17D AND 17DA

Under section 17D(1) of the **Crown Land (Reserves) Act 1978**, I, the Hon. Ryan Smith MP, Minister for Environment and Climate Change, being satisfied that there are special reasons which make the granting of a lease reasonable and appropriate in the particular circumstances and to do this will not be substantially detrimental to the use and enjoyment of any adjacent land reserved under the **Crown Land (Reserves) Act 1978**, approve the granting of a lease by Mornington Peninsula Shire Council as the Committee of Management over part of Hastings Public Park described in the schedule below for the purposes of the operation of community learning and development programs, recreation activities and ancillary services and, in accordance with section 17D(3)(a) of the **Crown Land (Reserves) Act 1978**, state that –

- (a) there are special circumstances which make granting a lease reasonable and appropriate in the particular circumstances; and
- (b) to do this will not be substantially detrimental to the use and enjoyment of any adjacent land reserved under the **Crown Land (Reserves) Act 1978**.

#### **SCHEDULE**

The land shown hatched black on attached plan, being part of the land temporary reserved for public park and general recreation by Order in Council of 22 November 1880 (vide Government Gazette 26 November 1880, page 2864).



1201487 Dated 7 July 2014

THE HON. RYAN SMITH MP Minister for Environment and Climate Change

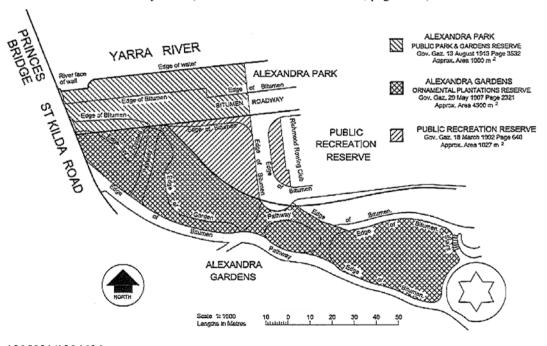
#### ORDER GIVING APPROVAL TO GRANT A LICENCE UNDER SECTIONS 17B AND 17DA

Under sections 17B and 17DA of the **Crown Land (Reserves) Act 1978**, I, Ryan Smith MP, Minister for Environment and Climate Change, being satisfied that there are special reasons which make the granting of a licence reasonable and appropriate in the particular circumstances and to do this will not be substantially detrimental to the use and enjoyment of any adjacent land reserved under the **Crown Land (Reserves) Act 1978**, approve the granting of a licence by the City of Melbourne for the purposes of the establishment of a temporary licensed venue providing performance and musical entertainment over part of Alexandra Park and Alexandra Gardens described in the schedule below and, in accordance with section 17B(3)(a) of the **Crown Land (Reserves) Act 1978**, state that –

- (a) there are special circumstances which make granting a licence reasonable and appropriate in the particular circumstances; and
- (b) to do this will not be substantially detrimental to the use and enjoyment of any adjacent land reserved under the **Crown Land (Reserves) Act 1978**.

#### **SCHEDULE**

The land shown by backward diagonal hatching and cross hatched on attached plan, being part of the land permanently reserved for Public Park for the recreation and amusement of the people and Ornamental Plantations Reserve respectively, by Order in Council of 13 August 1913 (vide Government Gazette 1913, page 3532) and temporarily reserved for Ornamental Plantation by Order in Council of 29 May 1907 (vide Government Gazette 1907, page 2321).



1205021/1204636 Dated 4 July 2014

THE HON. RYAN SMITH MP Minister for Environment and Climate Change

#### Crown Land (Reserves) Act 1978

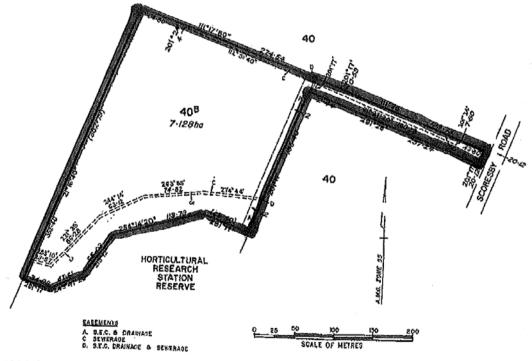
#### ORDER GIVING APPROVAL TO GRANT A LEASE UNDER SECTIONS 17D AND 17DA

Under sections 17D and 17DA of the Crown Land (Reserves) Act 1978, I, Ryan Smith MP, Minister for Environment and Climate Change, being satisfied that there are special reasons which make the granting of a lease reasonable and appropriate in the particular circumstances and to do this will not be substantially detrimental to the use and enjoyment of any adjacent land reserved under the Crown Land (Reserves) Act 1978, approve the granting of a lease by the Knox City Council for the purposes of viniculture over the Knox Community Gardens and Vineyard Reserve described in the schedule below and, in accordance with section 17D(3)(a) of the Crown Land (Reserves) Act 1978, state that –

- there are special circumstances which make granting a lease reasonable and appropriate in the particular circumstances; and
- (b) to do this will not be substantially detrimental to the use and enjoyment of any adjacent land reserved under the **Crown Land (Reserves) Act 1978**.

#### **SCHEDULE**

The land shown by black outline on attached plan, being part of the land permanently reserved for Public Park and Recreation by Order in Council of 23 April 1981 (vide Government Gazette 29 April 1981, page 1383).



1204735 Dated 7 July 2014

THE HON. RYAN SMITH MP Minister for Environment and Climate Change

#### Electoral Act 2002

#### APPLICATION FOR REGISTRATION OF A POLITICAL PARTY

In accordance with section 49 of the **Electoral Act 2002**, I hereby give notice of the following application for registration of a political party.

Name of party: Animal Justice Party.

Initials of name: AJP.

Name of proposed registered officer: Magda Wozny.

Address of proposed registered officer: 24 Melissa Grove, Vermont South.

The application is signed by the secretary of the party.

Any person who believes that the party should not be registered because:

- it is not an eligible political party under the provisions of Part 4 of the Act;
- the application is not properly completed as required under section 45 of the Act; or
- the party's name is not allowable under section 47 of the Act,

may object by writing to the Victorian Electoral Commission, Level 11, 530 Collins Street, Melbourne Vic. 3000 by 18 August 2014.

Details of any objections will be made available to the applicant.

Enquiries to: Paul Thornton-Smith on telephone 8620 1187.

Dated 11 July 2014

WARWICK GATELY AM Victorian Electoral Commission

# **Evidence (Miscellaneous Provisions) Act 1958**

#### **MEDIATORS**

I, Greg Wilson, Secretary to the Department of Justice, under the power found in section 21K of the **Evidence (Miscellaneous Provisions) Act 1958**, declare each of the following persons listed below to be a mediator with the Dispute Settlement Centre of Victoria.

Margaret Anderson

Andrew Bernard

Andrew Ford

Charlotte French

Rodney Norman

Michelle Peters

Timothy Webb

Dated 3 July 2014

GREG WILSON Secretary

#### Fire Services Property Levy Act 2012

## NOTICE UNDER SECTION 10(2), DECLARATION OF PUBLIC BODY

I, Hon. Michael O'Brien MP, Treasurer of the State of Victoria, under section 10(2) of the Fire Services Property Levy Act 2012, by notice declare the following bodies to be public bodies for the purposes of the Fire Services Property Levy Act 2012:

- V/Line Corporation
- Victorian Rail Track

Dated 9 July 2014

HON. MICHAEL O'BRIEN MP Treasurer

#### Fisheries Act 1995

#### FISHERIES NOTICE NO. 6/2014

I, Ross McGowan, Executive Director Regulation and Compliance (Fisheries) and delegate of the Minister for Agriculture and Food Security make the following Fisheries Notice under section 152 of the **Fisheries Act 1995** (the Act) and after conducting consultation in accordance with section 3A of the Act.

Dated 10 June 2014

ROSS McGOWAN
Executive Director Regulation and Compliance (Fisheries)

FISHERIES (NEAR-SHORE REEF EXCLUSION ZONES) NOTICE NO. 6/2014

#### 1. Title

This Notice may be cited as the Fisheries (NEAR-SHORE REEF EXCLUSION ZONES) Notice No. 6/2014.

# 2. Objectives

The objectives of this Notice are to introduce commercial fishing exclusion zones around recreational reef areas to enable accurate monitoring of recreational use of the reefs and to maximise recreational fishing opportunities.

# 3. Authorising provision

This Notice is made under section 67, 114 and 152 of the Fisheries Act 1995.

#### 4. Commencement

This Notice comes into operation the day it is published in the Victoria Government Gazette.

#### 5. Definitions

In this Notice 'near-shore reef exclusion zone' means:

Near-shore Reef Exclusion Zone	Corner of zone	Easting (X axis coordinates)	Northing (Y axis coordinates)	Latitude (decimal degrees)	Longitude (decimal degrees)
Frankston	NW	334597	5776490	-38.1443	145.1124
	NE	334684	5776451	-38.1447	145.1134
	SE	334604	5776266	-38.1463	145.1125
	SW	334515	5776306	-38.1459	145.1115
Altona	NW	309059	5806016	-37.8733	144.8291
	NE	309259	5806017	-37.8733	144.8313
	SE	309260	5805916	-37.8743	144.8313
	SW	309059	5805916	-37.8743	144.8291
Portarlington	NW	294126	5779426	-38.1089	144.6518
	NE	294417	5779383	-38.1100	144.6551
	SE	294403	5779288	-38.1108	144.6549
	SW	294112	5779331	-38.1104	144.6516

#### 6. Prohibition of commercial fishing in a recreational reef zone

- (1) For the purposes of section 67 of the Act, the taking of any fish in a near-shore reef exclusion zone by any person acting under an access licence or general permit (including the holder) is prohibited.
- (2) For the purposes of section 114 of the Act, the use of commercial fishing equipment in a near-shore reef exclusion zone is prohibited.

#### Notes:

- 1. Contravention of any prohibition under section 67 of the Act set out in this Fisheries Notice is an offence under section 67(3) of the Act. A maximum penalty of 100 penalty units or 6 months imprisonment or both applies.
- 2. Contravention of any prohibition under section 114 of the Act set out in this Fisheries Notice is an offence under section 114(3) of the Act. A maximum penalty of 100 penalty units or 6 months imprisonment or both applies.

#### 7. Revocation

Unless sooner revoked, this Fisheries Notice will be automatically revoked 12 months after the day on which it comes into operation.

#### Housing Act 1983

# LAND THE DIRECTOR OF HOUSING IS DEEMED TO HAVE AN INTEREST IN UNDER SECTION 107 OF THE **HOUSING ACT 1983**

Community Housing (Vic.) Ltd

I, Arthur Rogers, Director of Housing (the Director), hereby issue the following declaration pursuant to section 107 of the **Housing Act 1983** (the Act).

The Director and Community Housing (Vic.) Ltd have agreed in writing that the following land of which Community Housing (Vic.) Ltd is registered as proprietor is land to which section 107 of the Act should apply and is therefore land in which the Director is deemed to have an interest under section 107.

Volume	Folio	Address
11486	649	Unit 6/23 Stawell Street, Romsey

Dated 16 June 2014

Signed at Melbourne in the State of Victoria ARTHUR ROGERS Director of Housing

# **Geographic Place Names Act 1998**

# NOTICE OF REGISTRATION OF GEOGRAPHIC NAMES

The Registrar of Geographic Names hereby gives notice of the registration of the undermentioned place names.

# Road Naming:

Change Request Number	Road Name	Locality	Proposer and Location
69930	Wilkinson Lane	Elwood	Port Phillip City Council Lane adjacent to 16 Rainsford Street.
69962	Provisioning Way	West Melbourne	Melbourne City Council (Private Road) The road traverses west from Dock Links Road.
71962	Sheep Dip Lane	Londrigan	Wangaratta Rural City Council The road traverses north from Wangaratta–Eldorado Road.
72105	Wendes Place	Warrenheip	Ballarat City Council The road traverses east from SEC Road.
72095	Farmers Lane	Invermay	Ballarat City Council Formerly known as part Lachlan Road The road traverses south from Pistol Club Road.
72416	Malouf Way	Crib Point	Mornington Peninsula Shire Council Located at the rear of 36 Milne Street.
72453	Colallen Street	Lara	Greater Geelong City Council (Private Road) The road traverses south from Bass Drive.
72453	Lola Way	Lara	Greater Geelong City Council (Private Road) The road traverses north from Latrobe Terrace.
72453	Galvin Avenue	Lara	Greater Geelong City Council (Private Road) The road traverses north from Latrobe Terrace.
72470	Barling Court	Thomson	Greater Geelong City Council Formerly known as Warren Court The road traverses north from Warren Street.

Office of Geographic Names Land Victoria 570 Bourke Street Melbourne 3000

> JOHN E. TULLOCH Registrar of Geographic Names

# **Interpretation of Legislation Act 1984**

OCCUPATIONAL HEALTH AND SAFETY AMENDMENT REGULATIONS 2014 DANGEROUS GOODS (STORAGE AND HANDLING) AMENDMENT REGULATIONS 2014 EQUIPMENT (PUBLIC SAFETY) AMENDMENT REGULATIONS 2014

Notice of Incorporation of Documents

As required by section 32 of the **Interpretation of Legislation Act 1984**, I give notice that the Occupational Health and Safety Amendment Regulations 2014, the Dangerous Goods (Storage and Handling) Amendment Regulations 2014 and Equipment (Public Safety) Amendment Regulations 2014 apply, adopt or incorporate the following documents (as indicated):

Statutory rule provision	Title of applied, adopted or incorporated document	Matter in applied, adopted or incorporated document
Occupational Health a	and Safety Amendment Regulations 2014	
Regulation 5(1) – definition of AS 2030-Gas cylinders, and regulation 10	<ul> <li>AS 2030.1-2009, Gas cylinders, Part 1: General requirements, published by Standards Australia in 2009</li> <li>AS 2030.2-1996, The verification, filling, inspection, testing and maintenance of cylinders for the storage and transport of compressed gases, Part 2: Cylinders for dissolved acetylene, published by Standards Australia in 1996, reissued in 2000 incorporating Amendment Nos 1 and 2</li> <li>AS 2030.4-1985, The verification, filling, inspection, testing and maintenance of cylinders for the storage and transport of compressed gases, Part 4: Welded cylinders—Insulated, published by Standards Australia in 1985, reissued in 1999 incorporating Amendment No. 1</li> <li>AS 2030.5-2009, Gas cylinders, Part 5: Filling, inspection and testing of refillable cylinders, published by Standards Australia in 2009</li> </ul>	The whole
Regulation 5(4) – definition of <b>competency standard</b>	National Standard for Licensing Persons Performing High Risk Work, published by the Australian Safety and Compensation Council in April 2006	The whole
Regulation 5(6) – definition of <b>GHS</b> , regulation 7 and regulation 8	Globally Harmonized System of Classification and Labelling of Chemicals, 3rd, 4th and 5th editions, published by the United Nations in 2009, 2011 and 2013 respectively	The whole
Regulation 10 and regulation 50	AS 4343-2005, Pressure equipment – Hazard levels, 2nd edition published by Standards Australia in 2005  AS 3533.1-2009 – Amusement rides and devices – Part 1: Design and construction, published by Standards Australia in 2009, reissued in 2011 incorporating Amendment No. 1	The whole The whole

Statutory rule provision	Title of applied, adopted or incorporated document	Matter in applied, adopted or incorporated document
Regulation 10	AS/NZS 3509:2009–LP Gas fuel vessels for automotive use, published by Standards Australia and Standards NZ in 2009	The whole
	AS 2971-2007, Serially produced pressure vessels, published by Standards Australia in 2007	The whole
Regulation 50 and regulation 52	<ul> <li>AMBSC Code Part 1, Issue 7–2001, Copper boilers, published by the Australian Miniature Boiler Safety Committee in 2001</li> <li>AMBSC Code Part 2, Issue 4–1995, Steel boilers, published by the Australian Miniature</li> </ul>	The whole
	<ul> <li>Boiler Safety Committee in 1995</li> <li>AMBSC Code Part 3, Issue 1.0–2006, Sub-Miniature boilers, published by the Australian Miniature Boiler Safety Committee in 2006</li> </ul>	
	AMBSC Code Part 4, Issue 1–2010, Duplex steel boilers, published by the Australian Miniature Boiler Safety Committee in 2010	
<b>Dangerous Goods (S</b>	torage and Handling) Amendment Regulations 2014	
Regulation 5(6) – definition of <b>GHS</b>	Globally Harmonized System of Classification and Labelling of Chemicals, 3rd, 4th and 5th editions, published by the United Nations in 2009, 2011 and 2013 respectively	The whole
<b>Equipment (Public S</b>	Safety) Amendment Regulations 2014	
Regulation 5(1) – definition of AS 2030-Gas cylinders	<ul> <li>AS 2030.1-2009, Gas cylinders, Part 1: General requirements, published by Standards Australia in 2009</li> <li>AS 2030.2-1996, The verification, filling, inspection, testing and maintenance of cylinders for the storage and transport of compressed gases, Part 2: Cylinders for dissolved acetylene, published by Standards Australia in 1996, reissued in 2000 incorporating Amendment Nos. 1 and 2</li> <li>AS 2030.4-1985, The verification, filling, inspection, testing and maintenance of cylinders for the storage and transport of compressed gases, Part 4: Welded cylinders—Insulated, published by Standards Australia in 1985, reissued in 1999 incorporating Amendment No. 1</li> <li>AS 2030.5-2009, Gas cylinders, Part 5: Filling, inspection and testing of refillable cylinders, published by Standards Australia in 2009</li> </ul>	The whole

Statutory rule provision	Title of applied, adopted or incorporated document	Matter in applied, adopted or incorporated document
Regulation 6	AMBSC Code Part 1, Issue 7–2001, Copper boilers, published by the Australian Miniature Boiler Safety Committee in 2001	The whole
	AMBSC Code Part 2, Issue 4–1995, Steel boilers, published by the Australian Miniature Boiler Safety Committee in 1995	
	AMBSC Code Part 3, Issue 1.0–2006, Sub-Miniature boilers, published by the Australian Miniature Boiler Safety Committee in 2006	
	AMBSC Code Part 4, Issue 1–2010, Duplex steel boilers, published by the Australian Miniature Boiler Safety Committee in 2010	

The above documents applied, adopted or incorporated by the regulations are available for inspection, without charge, by the public during normal business hours at the offices of the Victorian WorkCover Authority, Ground Level, 222 Exhibition Street, Melbourne.

Copies of the documents were lodged with the Clerk of the Parliaments on 19 June 2014. Dated 6 July 2014

GORDON RICH-PHILLIPS MLC Assistant Treasurer

# **Interpretation of Legislation Act 1984**

# COUNTRY FIRE AUTHORITY AMENDMENT (MEMBER COMPENSATION) REGULATIONS 2014

Notice of Incorporation of Material and Address for Inspection of Documents

As required by section 32 of the **Interpretation of Legislation Act 1984**, I give notice that the Country Fire Authority Amendment (Member Compensation) Regulations 2014 apply, adopt or incorporate the following documents:

# Table of Applied, Adopted or Incorporated Matter

Statutory rule provision	Title of applied, adopted or incorporated document	Matter in applied, adopted or incorporated document
Regulation 5(a), which inserts a definition of <i>serious injury</i>	American Medical Association's Guides to the Evaluation of Permanent Impairment (Fourth Edition)	The whole, other than Chapter 15
	The Guide to the Evaluation of Psychiatric Impairment for Clinicians, published in the Government Gazette dated 27 July 2006	The whole

A copy of the material applied, adopted or incorporated by these Regulations has been lodged with the Clerk of the Parliaments. A copy of all matter so applied, adopted or incorporated into the Country Fire Authority Regulations 2004 is available for inspection by the public, free of charge, during normal business hours at Emergency Management Victoria, 121 Exhibition Street, Melbourne, Victoria 3000, telephone 8684 8157.

### Sustainable Forests (Timber) Act 2004

# NOTIFICATION OF A TIMBER RELEASE PLAN CHANGE

VicForests hereby give notice pursuant to section 43(6) of the **Sustainable Forests (Timber) Act 2004**, a Timber Release Plan has been prepared and has been approved by the Board of VicForests. The Timber Release Plan takes effect in accordance with its terms as at the date of publication of this notice in the Victoria Government Gazette.

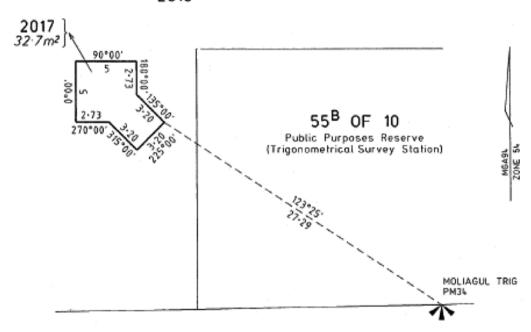
The approved Timber Release Plan may be viewed on VicForests' website at www.vicforests.com.au

ROBERT GREEN
Chief Executive Officer

#### Land Act 1958

Notice is hereby given that Coliban Region Water Corporation has applied for a lease pursuant to section 134 of the **Land Act 1958**, for a term of twenty-one (21) years in respect of Allotment 2017, Parish of Moliagul, containing 32.70 square metres as a site for construction, operation and maintenance of a radio repeater station. Ref No.: 2004443: (Bendigo).





# Land Acquisition and Compensation Act 1986

FORM 7

S. 21(a) Reg. 16

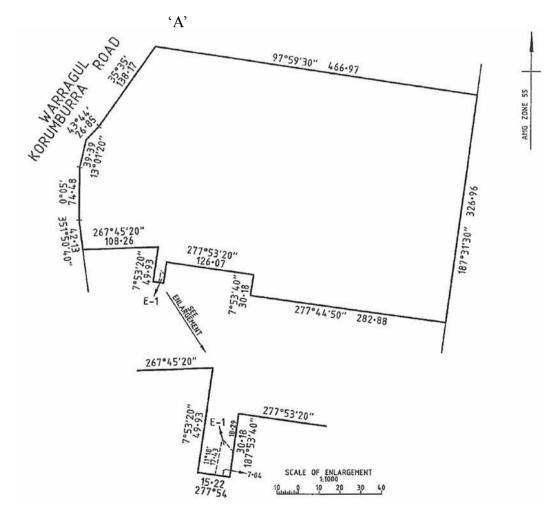
# Notice of Acquisition

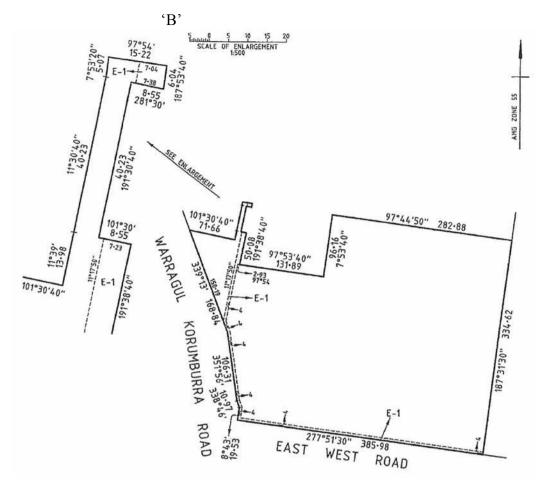
Compulsory Acquisition of Interest in Land

The Central Gippsland Region Water Corporation (ABN 75 830 750 413) ('Gippsland Water') declares that by this notice it acquires the following interests in land described as easements for sewerage and water supply purposes, being the easements:

- 1. marked 'E-1' on the Plan for Creation of Easement (marked 'A') annexed hereto over part of Lot 1 on Plan of Subdivision PS534522Q (the 'Plan') described in Certificate of Title Volume 10889 Folio 265; and
- 2. marked 'E-1' on the Plan for Creation of Easement (marked 'B') annexed hereto over part of Lot 2 on the Plan described in Certificate of Title Volume 10889 Folio 266.

**Interests Acquired:** That of Brooks Hill Developments Pty Ltd (ACN 092 936 788) and all other interests.





Published with the authority of Gippsland Water. Dated 17 July 2014

For and on behalf of Gippsland Water Signed LYNLEY KEENE Manager Commercial Services

#### **Plant Biosecurity Act 2010**

# ORDER DECLARING A RESTRICTED AREA IN NORTHERN VICTORIA FOR THE CONTROL OF QUEENSLAND FRUIT FLY

I, Peter Walsh, Minister for Agriculture and Food Security, make the following Order: Dated 7 July 2014

PETER WALSH MLA Minister for Agriculture and Food Security

# 1 Objective

The objective of this Order is to declare a restricted area for the control of Queensland Fruit Fly in Northern Victoria, and to specify the prohibitions, restrictions and requirements which are to operate in the restricted area.

# 2 Authorising Provision

This Order is made under section 32 of the **Plant Biosecurity Act 2010** (the Act).

#### 3 Commencement

This Order comes into operation on 10 July 2014 and expires 12 months from that date.

#### 4 Revocation

The Order made on 10 July 2013 under section 32 of the Act, and published in Government Gazette 29 on 18 July 2013, is revoked.

#### 5 Definitions

In this Order -

**'accreditation program'** means any program under which a person is permitted to issue an assurance certificate, including any procedures available under the Interstate Certification Assurance (ICA) Scheme;

**'authorised person'** means a person authorised by the Department of Environment and Primary Industries;

**'inspector'** means a person authorised as an inspector under the Act;

'Queensland Fruit Fly' means the exotic pest *Bactrocera tryoni* (Froggatt);

'Queensland Fruit Fly host produce' means any fruit or vegetable, or plant in fruit listed in Schedule 1:

'Queensland Fruit Fly host material' means any Queensland Fruit Fly host produce or used packaging; and

**'used packaging'** means any packaging that has contained Queensland Fruit Fly host produce.

#### 6 Restricted areas for the control of Queensland Fruit Fly

The restricted area for the control of Queensland Fruit Fly, known as the Greater Sunraysia Pest Free Area (PFA), is declared to be the area described in Schedule 2.

#### 7 Prohibitions, restrictions and requirements

- (1) The movement within, from and into the PFA of any Queensland Fruit Fly host material is prohibited.
- (2) Sub-clause (1) does not apply if the Queensland Fruit Fly host material:
  - (a) is accompanied by a plant health certificate issued by an inspector certifying that the material has been treated in a manner approved by the Chief Plant Health Officer; or
  - (b) is packed, labelled and certified in accordance with any conditions prescribed by an accreditation program under which the material is certified; or

- is accompanied by a plant health declaration issued by an authorised person (c) declaring that the material has been treated in a manner approved by the Chief Plant Health Officer: or
- is consigned in any other manner approved by the Chief Plant Health Officer. (d)
- (3) Owners and occupiers of land described in Schedule 2 must, on written instruction from an inspector, take action to control Queensland Fruit Fly, including stripping Oueensland Fruit Fly host produce from plants, and treating or destroying plants.

#### 8 **Verification of Consignments**

- Any Queensland Fruit Fly host material imported into a restricted area in accordance with clause 7(2) and accompanying certificate or declaration must be:
  - presented to an inspector for inspection; or (a)

Mulberry

Nashi Nectarine

verified by a person accredited to do so by the Department of Environment and (b) Primary Industries.

#### Schedule 1

Abiu **Eggplant** Feijoa Acerola Achachairu Fig Goji Berry Apple Granadilla Apricot Avocado Grape Babaco Grapefruit Banana Grumichama Black Sapote Guava Blackberry Hog Plum Blueberry Jaboticaba Bovsenberry Jackfruit Brazil Cherry Jew Plum Breadfruit Ju Jube Caimito (Star Apple) Kiwifruit Cape Gooseberry Lemon Capsicum Lime Carambola (Starfruit) Loganberry Cashew Apple Longan Casimiroa (White Sapote) Loquat Cherimoya Lychee Cherry Mandarin Chilli Mango Citron Mangosteen Cocoa Berry Medlar Miracle Fruit Cumquat Custard Apple

Date

Durian

Passionfruit **Pawpaw** Peach Peacharine Pear Pepino Persimmon Plum Plumcot Pomegranate Prickly Pear Pummelo Ouince Rambutan Raspberry Rollinia Santol Sapodilla Shaddock Soursop

Orange

Sweetsop (Sugar Apple)

**Tamarillo** Tangelo Tomato

Strawberry

Wax Jambu (Rose Apple)

#### Schedule 2

The area of land bounded by a line commencing at the intersection of the Murray River and Grigg Road, then in a southerly direction along Grigg Road, which becomes Kerang-Koondrook Road, to the intersection of Kerang-Koondrook Road and Airport Road, then in a westerly direction along Airport Road to the intersection of Airport Road and the Murray Valley Highway, then in a southerly direction along the Murray Valley Highway to the intersection of the Murray Valley Highway and Collins Road, then in a southerly direction along Collins Road to the intersection of Collins Road and Old Kerang Road, then in a westerly direction along Old Kerang Road to the intersection of Old Kerang Road and Taverner Road, then in a north-westerly direction along Taverner Road to the intersection of Taverner Road and Smith Road, then in a westerly direction along Smith Road to the intersection of Smith Road and Boort-Kerang Road, then in a northerly direction along Boort-Kerang Road to the intersection of Boort-Kerang Road and Shelley Lane, then in a westerly direction along Shelley Lane to the intersection of Shelley Lane and Dip Road, then in a northerly direction along Dip Road to the intersection of Dip Road and Kerang-Quambatook Road, then in a westerly direction along Kerang-Quambatook Road and Lalbert-Kerang Road, then in a westerly direction along Lalbert-Kerang Road to the intersection of Lalbert-Kerang Road and Charleston Road, then in a northerly direction along Charleston Road to the intersection of Charleston Road and McDonald Road, then in a northerly direction along McDonald Road to the intersection of McDonald Road and Lake Charm-Quambatook Road, then in a generally westerly direction along Lake Charm-Quambatook Road to the intersection of Lake Charm-Quambatook Road and Bael Bael-Boga Road, then in a northerly direction along Bael Bael-Boga Road to the intersection of Bael Bael-Boga Road and Baulch Road, then in a westerly direction along Baulch Road to the intersection of Baulch Road and Lookout Road, then in a northerly direction along Lookout Road to the intersection of Lookout Road and Teagues Road, then in a westerly direction along Teagues Road to the intersection of Teagues Road and Steer Road, then in a northerly direction along Steer Road to the intersection of Steer Road and Quarry Road, then in a westerly direction along Ouarry Road to the intersection of Ouarry Road and Jam Pot Road, then in a northerly direction along Jam Pot Road to the intersection of Jam Pot Road and Lake Boga-Ultima Road, then in a westerly direction along Lake Boga-Ultima Road to the intersection of Lake Boga-Ultima Road and Ouambatook Road, then in a northerly direction along Ouambatook Road to the intersection of Quambatook Road and Greenham Road then in a north-westerly direction along Greenham Road, which becomes Williams Road, to the intersection of Williams Road and Hucker Road, then in a westerly direction along Hucker Road to the intersection of Hucker Road and Woorinen-Goschen Road, then in a northerly direction along Woorinen-Goschen Road to the intersection of Woorinen-Goschen Road and Blackwire Road, then in a westerly direction along Blackwire Road to the intersection of Blackwire Road and OConnor Road, then in a northerly direction along OConnor Road to the intersection of OConnor Road and Bulga Road, then in a westerly direction along Bulga Road to the intersection of Bulga Road and French Road, then in a northerly direction along French Road to the intersection of French Road and Chillingollah Road, then in a westerly direction along Chillingollah Road to the intersection of Chillingollah Road and Evans Road, then in a northerly direction along Evans Road to the intersection of Evans Road and Chinkapook-Nyah West Road, then in a westerly direction along Chinkapook-Nyah West Road to the intersection of Chinkapook-Nyah West Road and Templeton Road, then in a northerly direction along Templeton Road to the intersection of Templeton Road and Miralie-Cockamba Road, then in a westerly direction along Miralie-Cockamba Road to the intersection of Miralie-Cockamba Road and Rogers Lane, then in a northerly direction along Rogers Lane, which becomes Salt Pan Road, to the intersection of Salt Pan Road and the Mallee Highway, then in a westerly direction along the Mallee Highway to the intersection of the Mallee Highway and Fire Access Road, then in northerly direction along Fire Access Road, which becomes Wilkins Road, which becomes Lighthouse Road to the intersection of Lighthouse Road and Haysdale-Kooloonong Road. then in a westerly direction along Haysdale-Kooloonong Road, which becomes Boundary Bend-Kooloonong Road, to the intersection of Boundary Bend-Kooloonong Road and O'Bree Road, then in a westerly direction along O'Bree Road, which becomes Ferry Road to the intersection of Ferry

Road and Paul Lane, then in northerly direction along Paul Lane to the intersection of Paul Lane and the Murray Valley Highway, then in a westerly direction along the Murray Valley Highway to the intersection of the Murray Valley Highway and Lake Carpul Road, then in a south-westerly direction along Lake Carpul Road to the intersection of Lake Carpul Road and Lake Powell Road, then in a generally south-westerly direction along Lake Carpul Road to another intersection of Lake Carpul Road and Lake Powell Road, then in a south-westerly direction along Lake Powell Road to the intersection of Lake Powell Road and Sealake-Robinvale Road, then in a northerly direction along Sealake-Robinvale Road to the intersection of Sealake-Robinvale Road and Annuello-Wemen Road, then in a north-westerly direction along Annuello-Wemen Road to the intersection of Annuello-Wemen Road and McLean Road, then in a westerly direction along McLean Road, which becomes Kelly Road to the intersection of Kelly Road and Boothey Road, then in a straight line in a south-westerly direction to the intersection of Benham Track and Angle Track, then in a north-easterly direction along Angle Track to the intersection of Angle Track and Hattah-Robinvale Road, then in a westerly direction along Hattah-Robinvale Road to the intersection of Hattah–Robinvale Road and Shorts Pipeline Track, then in a north-easterly direction along Shorts Pipeline Track to the intersection of Shorts Pipeline Track and Messengers Mailbox Track, then in a straight line in a northerly direction to the intersection of Cantala Track and River Track, then in a northerly direction along River Track to the intersection of River Track and Goosefoot Track, then in a westerly direction along Goosefoot Track to the intersection of Goosefoot Track and Reed Road, then in a northerly direction along Reed Road to the intersection of Reed Road and Dry Lakes Road, then in a westerly direction along Dry Lakes Road to the intersection of Dry Lakes Road and Dumosa Track, then in a southerly, then westerly direction along Dumosa Track to the intersection of Dumosa Track and Nowingi Track, then in a westerly direction along Nowingi Track to the intersection of Nowingi Track and the Calder Highway, then in a northerly direction along the Calder Highway to the intersection of the Calder Highway and North West Angle Road, then in a westerly direction along North West Angle Road to the intersection of North West Angle Road and Doering Road, then in a northerly direction along Doering Road to the intersection of Doering Road and Yatpool West Road, then in a westerly direction along Yatpool West Road to the intersection of Yatpool West Road and Thurla Road, then in a northerly direction along Thurla Road to the intersection of Thurla Road and Red Cliffs-Meringur Road, then in a westerly direction along Red Cliffs-Meringur Road to the intersection of Red Cliffs-Meringur Road and Meridian Road, then in a northerly direction along Meridian Road to the intersection of Meridian Road and the Sturt Highway, then in a south westerly direction along the Sturt Highway to the intersection of the Sturt Highway and Keera Road, then in a westerly direction along Keera Road to the intersection of Keera Road and Amos Lane, then in a northerly direction along Amos Lane to the intersection of Amos Lane and Old Mail Road, then in a north-easterly direction along Old Mail Road to the intersection of Old Mail Road and Deadmans Track, then in a northerly direction along Deadmans Track to the intersection of Deadmans Track and Snaggy Point Track, then in a north-easterly direction along Snaggy Point Track to the intersection of Snaggy Point Track and Glass House Track, then in a north-westerly direction along Glass House Track to the intersection of Glass House Track and the Murray River, then in a generally south-easterly direction along the Murray River to the point of commencement.

Note

Penalties may apply under section 35(4) of the Act where non-compliance in accordance with section 33 of the Act has been detected, subject to Departmental policy and Standard Operating Procedures.

#### **Plant Biosecurity Act 2010**

# ORDER DECLARING A RESTRICTED AREA IN VICTORIA AT LAKE BOGA FOR THE CONTROL OF QUEENSLAND FRUIT FLY

I, Peter Walsh, Minister for Agriculture and Food Security, under section 32 of the **Plant Biosecurity Act 2010** make the following Order declaring a restricted area for the control of Queensland Fruit Fly and specifying the prohibitions, restrictions and requirements which are to operate in the restricted area.

Dated 7 July 2014

PETER WALSH MLA Minister for Agriculture and Food Security

#### 1. Objective

The objective of this Order is to declare a restricted area for the control of Queensland Fruit Fly in Victoria, at Lake Boga, and to specify the prohibitions, restrictions and requirements which are to operate in the restricted area.

# 2. Authorising provisions

This Order is made under section 32 of the Plant Biosecurity Act 2010.

#### 3. Definition

In this Order -

**'accreditation program'** means any program under which a person is permitted to issue an assurance certificate, including any procedures available under the Interstate Certification Assurance (ICA) Scheme;

'Act' means the Plant Biosecurity Act 2010;

**'authorised person'** means a person authorised by the Department of Environment and Primary Industries;

'inspector' means a person authorised as an inspector under the Act;

'Queensland Fruit Fly' means the exotic pest Bactrocera tryoni (Froggatt); and

'Queensland Fruit Fly host material' means any fruit or vegetable listed in Schedule 1.

# 4. Restricted area for the control of Queensland Fruit Fly

The restricted area for the control of Queensland Fruit Fly is declared to be the area described in Schedule 2.

#### 5. Prohibitions, restrictions and requirements

- (1) The removal from the restricted area into any part of Victoria of any Queensland Fruit Fly host material is prohibited.
- (2) Subclause (1) does not apply if the Queensland Fruit Fly host material is
  - (a) packed, labelled and certified in accordance with any conditions prescribed by an accreditation program administered by the Department of Environment and Primary Industries; or
  - (b) accompanied by a plant health declaration issued by an authorised person declaring that the host material has been treated in a manner approved by the Chief Plant Health Officer; or
  - (c) accompanied by a plant health certificate issued by an inspector certifying that the host material has been treated in a manner approved by the Chief Plant Health Officer.
- (3) The owners and occupiers of land described in Schedule 3 must give an inspector access to such land for the purposes of inspection, deployment of any lures or traps, application of any treatment or performance of any other actions which are necessary for the eradication or prevention of spread of the pest.

(4) The owners or occupiers of land described in Schedule 3 must, on instruction from an inspector, strip Queensland Fruit Fly host materials from plants, collect and dispose of waste material, or treat the material in a manner approved by the Chief Plant Health Officer.

# 6. Verification of Consignments

Any Queensland Fruit Fly host material removed from the restricted area in accordance with clause 5(2), and the accompanying certificate or declaration, must be:

- (1) presented to an inspector for inspection; or
- (2) verified by a person accredited to do so by the Department of Environment and Primary Industries.

#### Schedule 1

Abiu **Eggplant** Nectarine Acerola Feijoa Orange Apple Fig Passionfruit Apricot Goji Berry Pawnaw Avocado Granadilla Peach Babaco Grape Peacharine Grapefruit Banana Pear Grumichama Black Sapote Pepino Blackberry Persimmon Guava Hog Plum Plum Blueberry Jaboticaba Boysenberry Plumcot Brazil Cherry Jackfruit Pomegranate Breadfruit **Jew Plum** Prickly Pear Caimito (Star Apple) Ju Jube Pummelo Cape Gooseberry Kiwifruit Ouince Capsicum Lemon Rambutan Carambola (Starfruit) Lime Raspberry Cashew Apple Rollinia Loganberry Casimiroa (White Sapote) Longan Santol Sapodilla Cherimova Loquat Cherry Lychee Shaddock Chilli Mandarin Soursop Citron Mango Strawberry

Cocoa Berry Mangosteen Sweetsop (Sugar Apple)

CumquatMedlarTamarilloCustard AppleMiracle FruitTangeloDateMulberryTomato

Durian Nashi Wax Jambu (Rose Apple)

#### Schedule 2

The area of land in Victoria within a radius of fifteen kilometres of the outbreak epicentre at 143.62502° East, 35.46237° South.

#### Schedule 3

The area of land in Victoria within a radius of one and a half kilometres of the outbreak epicentre at 143.62502° East, 35.46237° South.

Note: Section 33 of the **Plant Biosecurity Act 2010** provides that a person is guilty of an offence and liable for a penalty not exceeding 60 penalty units in the case of a natural person, and 300 penalty units in the case of a body corporate, for moving any host material from a restricted area contrary to any restrictions, unless authorised to do so by a permit issued by an Inspector.

#### **Plant Biosecurity Act 2010**

# ORDER DECLARING A RESTRICTED AREA IN VICTORIA AT MILDURA FOR THE CONTROL OF QUEENSLAND FRUIT FLY

I, Peter Walsh, Minister for Agriculture and Food Security, under section 32 of the **Plant Biosecurity Act 2010** make the following Order declaring a restricted area for the control of Queensland Fruit Fly and specifying the prohibitions, restrictions and requirements which are to operate in the restricted area.

Dated 7 July 2014

PETER WALSH MLA Minister for Agriculture and Food Security

# 1. Objective

The objective of this Order is to declare a restricted area for the control of Queensland Fruit Fly in Victoria at Mildura and to specify the prohibitions, restrictions and requirements which are to operate in the restricted area.

#### 2. Authorising provisions

This Order is made under section 32 of the Plant Biosecurity Act 2010.

#### 3. **Definition**

In this Order -

**'accreditation program'** means any program under which a person is permitted to issue an assurance certificate, including any procedures available under the Interstate Certification Assurance (ICA) Scheme;

'Act' means the Plant Biosecurity Act 2010;

**'authorised person'** means a person authorised by the Department of Environment and Primary Industries;

'inspector' means a person authorised as an inspector under the Act;

'Queensland Fruit Fly' means the exotic pest Bactrocera tryoni (Froggatt); and

'Queensland Fruit Fly host material' means any fruit or vegetable listed in Schedule 1.

# 4. Restricted area for the control of Queensland Fruit Fly

The restricted area for the control of Queensland Fruit Fly is declared to be the area described in Schedule 2.

#### 5. Prohibitions, restrictions and requirements

- (1) The removal from the restricted area into any part of Victoria of any Queensland Fruit Fly host material is prohibited.
- (2) Subclause (1) does not apply if the Queensland Fruit Fly host material is
  - (a) packed, labelled and certified in accordance with any conditions prescribed by an accreditation program administered by the Department of Environment and Primary Industries; or
  - (b) accompanied by a plant health declaration issued by an authorised person declaring that the host material has been treated in a manner approved by the Chief Plant Health Officer; or
  - (c) accompanied by a plant health certificate issued by an inspector certifying that the host material has been treated in a manner approved by the Chief Plant Health Officer.
- (3) The owners and occupiers of land described in Schedule 3 must give an inspector access to such land for the purposes of inspection, deployment of any lures or traps, application of any treatment or performance of any other actions which are necessary for the eradication or prevention of spread of the pest.

(4) The owners or occupiers of land described in Schedule 3 must, on instruction from an inspector, strip Queensland Fruit Fly host materials from plants, collect and dispose of waste material, or treat the material in a manner approved by the Chief Plant Health Officer.

#### 6. **Verification of Consignments**

Any Oueensland Fruit Fly host material removed from the restricted area in accordance with clause 5(2), and the accompanying certificate or declaration, must be:

- presented to an inspector for inspection; or (1)
- (2) verified by a person accredited to do so by the Department of Environment and Primary Industries.

#### Schedule 1

Abiu Eggplant Nectarine Acerola Feijoa Orange Apple Fig Passionfruit Apricot Goji Berry **Pawpaw** Granadilla Peach Avocado Babaco Peacharine Grape Grapefruit Banana Pear Black Sapote Grumichama Pepino Blackberry Guava Persimmon Hog Plum Plum Blueberry Boysenberry Jaboticaba Plumcot Pomegranate Brazil Cherry Jackfruit Breadfruit Jew Plum Prickly Pear Caimito (Star Apple) Ju Jube Pummelo Cape Gooseberry Kiwifruit Ouince Capsicum Lemon Rambutan Carambola (Starfruit) Lime Raspberry Rollinia Cashew Apple Loganberry Casimiroa (White Sapote) Longan Santol Cherimoya Loquat Sapodilla Cherry Lychee Shaddock Chilli Mandarin Soursop Citron Mango Strawberry

Cocoa Berry Mangosteen Sweetsop (Sugar Apple)

Cumquat Medlar Tamarillo Custard Apple Miracle Fruit Tangelo Date Mulberry **Tomato** 

Durian Nashi Wax Jambu (Rose Apple)

### Schedule 2

The area of land in Victoria within a radius of fifteen kilometres of the outbreak epicentre at 142.15495° East, 34.18226° South.

### Schedule 3

The area of land in Victoria within a radius of one and a half kilometres of the outbreak epicentre at 142.15495° East, 34.18226° South.

Note: Section 33 of the Plant Biosecurity Act 2010 provides that a person is guilty of an offence and liable for a penalty not exceeding 60 penalty units in the case of a natural person, and 300 penalty units in the case of a body corporate, for moving any host material from a restricted area contrary to any restrictions, unless authorised to do so by a permit issued by an Inspector.

#### **Plant Biosecurity Act 2010**

ORDER DECLARING A RESTRICTED AREA IN VICTORIA, NEAR MOURQUONG (NSW), FOR THE CONTROL OF QUEENSLAND FRUIT FLY

I, Peter Walsh, Minister for Agriculture and Food Security, under section 32 of the **Plant Biosecurity Act 2010** make the following Order declaring a restricted area for the control of Queensland Fruit Fly and specifying the prohibitions, restrictions and requirements which are to operate in the restricted area.

Dated 7 July 2014

PETER WALSH MLA Minister for Agriculture and Food Security

# 1. Objective

The objective of this Order is to declare a restricted area for the control of Queensland Fruit Fly in Victoria, near Mourquong (NSW), and to specify the prohibitions, restrictions and requirements which are to operate in the restricted area.

#### 2. Authorising provisions

This Order is made under section 32 of the Plant Biosecurity Act 2010.

#### 3. Definition

In this Order -

**'accreditation program'** means any program under which a person is permitted to issue an assurance certificate, including any procedures available under the Interstate Certification Assurance (ICA) Scheme;

'Act' means the Plant Biosecurity Act 2010;

**'authorised person'** means a person authorised by the Department of Environment and Primary Industries;

'inspector' means a person authorised as an inspector under the Act;

'Queensland Fruit Fly' means the exotic pest Bactrocera tryoni (Froggatt); and

'Oueensland Fruit Fly host material' means any fruit or vegetable listed in Schedule 1.

# 4. Restricted area for the control of Queensland Fruit Fly

The restricted area for the control of Queensland Fruit Fly is declared to be the area described in Schedule 2.

#### 5. Prohibitions, restrictions and requirements

- (1) The removal from the restricted area into any part of Victoria of any Queensland Fruit Fly host material is prohibited.
- (2) Subclause (1) does not apply if the Queensland Fruit Fly host material is
  - (a) packed, labelled and certified in accordance with any conditions prescribed by an accreditation program administered by the Department of Environment and Primary Industries; or
  - (b) accompanied by a plant health declaration issued by an authorised person declaring that the host material has been treated in a manner approved by the Chief Plant Health Officer; or
  - (c) accompanied by a plant health certificate issued by an inspector certifying that the host material has been treated in a manner approved by the Chief Plant Health Officer.
- (3) The owners and occupiers of land described in Schedule 3 must give an inspector access to such land for the purposes of inspection, deployment of any lures or traps, application of any treatment or performance of any other actions which are necessary for the eradication or prevention of spread of the pest.

**(4)** The owners or occupiers of land described in Schedule 3 must, on instruction from an inspector, strip Queensland Fruit Fly host materials from plants, collect and dispose of waste material, or treat the material in a manner approved by the Chief Plant Health Officer.

#### 6. **Verification of Consignments**

Any Queensland Fruit Fly host material removed from the restricted area in accordance with clause 5(2), and the accompanying certificate or declaration, must be:

- (1) presented to an inspector for inspection; or
- (2) verified by a person accredited to do so by the Department of Environment and Primary Industries.

#### Schedule 1

Abiu Eggplant Nectarine Feijoa Acerola Orange Apple Passionfruit Fig Goji Berry Apricot Pawpaw Avocado Granadilla Peach Babaco Grane Peacharine Grapefruit Banana Pear Grumichama Black Sapote Penino Blackberry Guava Persimmon Blueberry Hog Plum Plum Jaboticaba Bovsenberry Plumcot Brazil Cherry Jackfruit Pomegranate Breadfruit Jew Plum Prickly Pear Caimito (Star Apple) Ju Jube Pummelo Kiwifruit Ouince Cape Gooseberry Capsicum Lemon Rambutan Carambola (Starfruit) Lime Raspberry Cashew Apple Loganberry Rollinia Casimiroa (White Sapote) Longan Santol Cherimova Sapodilla Loquat Cherry Lvchee Shaddock Chilli Mandarin Soursop Citron Mango Strawberry Cocoa Berry Mangosteen

Sweetsop (Sugar Apple)

Medlar Tamarillo Cumquat Custard Apple Miracle Fruit Tangelo Date Mulberry Tomato

Nashi Wax Jambu (Rose Apple) Durian

# Schedule 2

The area of land in Victoria within a radius of fifteen kilometres of the outbreak epicentre at 142.1562° East, 34.13672° South.

#### Schedule 3

The area of land in Victoria within a radius of one and a half kilometres of the outbreak epicentre at 142.1562° East, 34.13672° South.

Note: Section 33 of the Plant Biosecurity Act 2010 provides that a person is guilty of an offence and liable for a penalty not exceeding 60 penalty units in the case of a natural person, and 300 penalty units in the case of a body corporate, for moving any host material from a restricted area contrary to any restrictions, unless authorised to do so by a permit issued by an Inspector.

#### **Plant Biosecurity Act 2010**

# ORDER DECLARING A RESTRICTED AREA IN VICTORIA AT NICHOLS POINT FOR THE CONTROL OF OUEENSLAND FRUIT FLY

I, Peter Walsh, Minister for Agriculture and Food Security, under section 32 of the **Plant Biosecurity Act 2010** make the following Order declaring a restricted area for the control of Queensland Fruit Fly and specifying the prohibitions, restrictions and requirements which are to operate in the restricted area.

Dated 7 July 2014

PETER WALSH MLA Minister for Agriculture and Food Security

# 1. Objective

The objective of this Order is to declare a restricted area for the control of Queensland Fruit Fly in Victoria, at Nichols Point, and to specify the prohibitions, restrictions and requirements which are to operate in the restricted area.

#### 2. Authorising provisions

This Order is made under section 32 of the Plant Biosecurity Act 2010.

#### 3. Definition

In this Order -

**'accreditation program'** means any program under which a person is permitted to issue an assurance certificate, including any procedures available under the Interstate Certification Assurance (ICA) Scheme;

'Act' means the Plant Biosecurity Act 2010;

**'authorised person'** means a person authorised by the Department of Environment and Primary Industries;

'inspector' means a person authorised as an inspector under the Act;

'Queensland Fruit Fly' means the exotic pest Bactrocera tryoni (Froggatt); and

'Oueensland Fruit Fly host material' means any fruit or vegetable listed in Schedule 1.

# 4. Restricted area for the control of Queensland Fruit Fly

The restricted area for the control of Queensland Fruit Fly is declared to be the area described in Schedule 2.

#### 5. Prohibitions, restrictions and requirements

- (1) The removal from the restricted area into any part of Victoria of any Queensland Fruit Fly host material is prohibited.
- (2) Subclause (1) does not apply if the Queensland Fruit Fly host material is
  - (a) packed, labelled and certified in accordance with any conditions prescribed by an accreditation program administered by the Department of Environment and Primary Industries; or
  - (b) accompanied by a plant health declaration issued by an authorised person declaring that the host material has been treated in a manner approved by the Chief Plant Health Officer; or
  - (c) accompanied by a plant health certificate issued by an inspector certifying that the host material has been treated in a manner approved by the Chief Plant Health Officer.
- (3) The owners and occupiers of land described in Schedule 3 must give an inspector access to such land for the purposes of inspection, deployment of any lures or traps, application of any treatment or performance of any other actions which are necessary for the eradication or prevention of spread of the pest.

**(4)** The owners or occupiers of land described in Schedule 3 must, on instruction from an inspector, strip Queensland Fruit Fly host materials from plants, collect and dispose of waste material, or treat the material in a manner approved by the Chief Plant Health Officer.

#### 6. **Verification of Consignments**

Any Queensland Fruit Fly host material removed from the restricted area in accordance with clause 5(2), and the accompanying certificate or declaration, must be:

- (1) presented to an inspector for inspection; or
- (2) verified by a person accredited to do so by the Department of Environment and Primary Industries.

#### Schedule 1

Abiu **Eggplant** Nectarine Acerola Feiioa Orange Passionfruit Apple Fig Apricot Goji Berry **Pawpaw** Avocado Granadilla Peach Babaco Peacharine Grape Banana Grapefruit Pear Black Sapote Grumichama Pepino Blackberry Guava Persimmon Blueberry Hog Plum Plum Boysenberry Jaboticaba Plumcot Brazil Cherry Jackfruit Pomegranate Breadfruit Jew Plum Prickly Pear Caimito (Star Apple) Ju Jube Pummelo Cape Gooseberry Kiwifruit Ouince Capsicum Lemon Rambutan Carambola (Starfruit) Raspberry Lime Cashew Apple Loganberry Rollinia Casimiroa (White Sapote) Santol Longan Cherimoya Loquat Sapodilla Lychee Shaddock Cherry Chilli Mandarin Soursop Citron Mango Strawberry Cocoa Berry Mangosteen

Sweetsop (Sugar Apple)

Cumquat Medlar Tamarillo Custard Apple Miracle Fruit Tangelo Date Mulberry Tomato

Durian Nashi Wax Jambu (Rose Apple)

### Schedule 2

The area of land in Victoria within a radius of fifteen kilometres of the outbreak epicentre at 142.18494° East, 34.19399° South.

### Schedule 3

The area of land in Victoria within a radius of one and a half kilometres of the outbreak epicentre at 142.18494° East, 34.19399° South.

Note: Section 33 of the Plant Biosecurity Act 2010 provides that a person is guilty of an offence and liable for a penalty not exceeding 60 penalty units in the case of a natural person, and 300 penalty units in the case of a body corporate, for moving any host material from a restricted area contrary to any restrictions, unless authorised to do so by a permit issued by an Inspector.

#### **Plant Biosecurity Act 2010**

# ORDER DECLARING A RESTRICTED AREA IN VICTORIA AT ROBINVALE SOUTH FOR THE CONTROL OF OUEENSLAND FRUIT FLY

I, Peter Walsh, Minister for Agriculture and Food Security, under section 32 of the **Plant Biosecurity Act 2010** make the following Order declaring a restricted area for the control of Queensland Fruit Fly and specifying the prohibitions, restrictions and requirements which are to operate in the restricted area.

Dated 7 July 2014

PETER WALSH MLA Minister for Agriculture and Food Security

# 1. Objective

The objective of this Order is to declare a restricted area for the control of Queensland Fruit Fly in Victoria at Robinvale South and to specify the prohibitions, restrictions and requirements which are to operate in the restricted area.

#### 2. Authorising provisions

This Order is made under section 32 of the Plant Biosecurity Act 2010.

#### 3. Definition

In this Order -

**'accreditation program'** means any program under which a person is permitted to issue an assurance certificate, including any procedures available under the Interstate Certification Assurance (ICA) Scheme;

'Act' means the Plant Biosecurity Act 2010;

**'authorised person'** means a person authorised by the Department of Environment and Primary Industries;

'inspector' means a person authorised as an inspector under the Act;

'Queensland Fruit Fly' means the exotic pest Bactrocera tryoni (Froggatt); and

'Oueensland Fruit Fly host material' means any fruit or vegetable listed in Schedule 1.

# 4. Restricted area for the control of Queensland Fruit Fly

The restricted area for the control of Queensland Fruit Fly is declared to be the area described in Schedule 2.

#### 5. Prohibitions, restrictions and requirements

- (1) The removal from the restricted area into any part of Victoria of any Queensland Fruit Fly host material is prohibited.
- (2) Subclause (1) does not apply if the Queensland Fruit Fly host material is
  - (a) packed, labelled and certified in accordance with any conditions prescribed by an accreditation program administered by the Department of Environment and Primary Industries; or
  - (b) accompanied by a plant health declaration issued by an authorised person declaring that the host material has been treated in a manner approved by the Chief Plant Health Officer; or
  - (c) accompanied by a plant health certificate issued by an inspector certifying that the host material has been treated in a manner approved by the Chief Plant Health Officer.
- (3) The owners and occupiers of land described in Schedule 3 must give an inspector access to such land for the purposes of inspection, deployment of any lures or traps, application of any treatment or performance of any other actions which are necessary for the eradication or prevention of spread of the pest.

**(4)** The owners or occupiers of land described in Schedule 3 must, on instruction from an inspector, strip Queensland Fruit Fly host materials from plants, collect and dispose of waste material, or treat the material in a manner approved by the Chief Plant Health Officer.

#### 6. **Verification of Consignments**

Any Queensland Fruit Fly host material removed from the restricted area in accordance with clause 5(2), and the accompanying certificate or declaration, must be:

- (1) presented to an inspector for inspection; or
- (2) verified by a person accredited to do so by the Department of Environment and Primary Industries.

#### Schedule 1

Abiu Eggplant Nectarine Feijoa Acerola Orange Apple Passionfruit Fig Goji Berry Apricot Pawpaw Avocado Granadilla Peach Babaco Grane Peacharine Grapefruit Banana Pear Grumichama Black Sapote Penino Blackberry Guava Persimmon Blueberry Hog Plum Plum Jaboticaba Bovsenberry Plumcot Brazil Cherry Jackfruit Pomegranate Breadfruit Jew Plum Prickly Pear Caimito (Star Apple) Ju Jube Pummelo Kiwifruit Ouince Cape Gooseberry Capsicum Lemon Rambutan Carambola (Starfruit) Raspberry Lime Cashew Apple Loganberry Rollinia Casimiroa (White Sapote) Longan Santol Cherimova Loquat Sapodilla Cherry Lvchee Shaddock Chilli Mandarin Soursop Citron Mango Strawberry Cocoa Berry Mangosteen

Sweetsop (Sugar Apple)

Medlar Tamarillo Cumquat Custard Apple Miracle Fruit Tangelo Date Mulberry Tomato

Nashi Wax Jambu (Rose Apple) Durian

# Schedule 2

The area of land in Victoria within a radius of fifteen kilometres of the outbreak epicentre at 142.75298° East, 34.6147° South.

### Schedule 3

The area of land in Victoria within a radius of one and a half kilometres of the outbreak epicentre at 142.75298° East, 34.6147° South.

Note: Section 33 of the Plant Biosecurity Act 2010 provides that a person is guilty of an offence and liable for a penalty not exceeding 60 penalty units in the case of a natural person, and 300 penalty units in the case of a body corporate, for moving any host material from a restricted area contrary to any restrictions, unless authorised to do so by a permit issued by an Inspector.

### **Supreme Court Act 1986**

# IN THE SUPREME COURT OF VICTORIA AT MELBOURNE Common Law Division

S CI 2013 04839

#### **BETWEEN:**

ATTORNEY-GENERAL FOR THE STATE OF VICTORIA

Plaintiff

- and -

LE TUAN PHAM (AKA CHARLES PHAM)

Defendant

### **GENERAL FORM OF ORDER**

JUDGE: The Honourable Justice Bongiorno AO

DATE MADE: 3 July 2014

ORIGINATING PROCESS: Originating motion

HOW OBTAINED: At trial

ATTENDANCE: Ms C. Harris of counsel for the plaintiff

The defendant appeared in person

OTHER MATTERS: Nil

#### THE COURT ORDERS THAT:

- 1. It is declared that the defendant is a vexatious litigant within the meaning of section 21(2) of the **Supreme Court Act 1986**.
- 2. The defendant is hereby prohibited without leave of:
  - (a) this Court;
  - (b) an inferior court of this State; or
  - (c) a tribunal of this State constituted or presided over by a person who is an Australian lawyer

from continuing or commencing any legal proceeding (whether civil or criminal) in this Court, any inferior court of the State of Victoria or any tribunal constituted or presided over by a person who is an Australian lawyer.

- 3. The declaration in paragraph 1 and the order in paragraph 2, above, will remain in force indefinitely.
- 4. No order as to costs.

DATE AUTHENTICATED: 3 July 2014

THE HONOURABLE JUSTICE BONGIORNO AO

#### Water Act 1989

# EXTENSION OF THE GOULBURN–MURRAY IRRIGATION DISTRICT AND TUNGAMAH WATER DISTRICT DECLARATION 2014

I, Paul Smith, Acting Secretary, Department of Environment and Primary Industries, as the delegate of the Minister administering the **Water Act 1989**, make the following Declaration:

#### 1. Citation

This Declaration is called the extension of the Goulburn–Murray Irrigation District and Tungamah Water District Declaration 2014.

### 2. Authorising Provision

This Declaration is made under section 122T of the Water Act 1989.

#### 3. Commencement

This Declaration takes effect from the date it is published in the Victoria Government Gazette.

#### 4. Preliminary

The Goulburn–Murray Rural Water Corporation submitted the proposal for the extension of the Goulburn–Murray Irrigation District and the Tungamah Water District to the Minister on 26 February 2014. This proposal was approved under section 122S of the **Water Act 1989** as dated below.

# 5. Area of Extended Irrigation District

The Goulburn–Murray Irrigation District is established to include an area of land bounded by a red border on Drawing No. GMW263, GMW281, GMW282, GMW283, GMW284, GMW285, GMW286, GMW287, GMW288, GMW289, GMW290, GMW291, GMW295 and GMW296. The Tungamah Water District is established to include an area of land bounded by a red border on Drawing No. GMW265. Copies of these may be inspected at the office of Goulburn–Murray Rural Water Corporation, situated at 40 Casey Street, Tatura 3616.

Dated 30 June 2014

PAUL SMITH
Acting Secretary
Department of Environment and Primary Industries
(as delegate of the Minister)

# ALPINE PLANNING SCHEME Notice of Approval of Amendment Amendment C48

The Minister for Planning has approved Amendment C48 to the Alpine Planning Scheme.

The Amendment comes into operation on the date this notice is published in the Government Gazette.

The Amendment amends the Schedule to Clause 61.01 of the Alpine Planning Scheme to transfer the Responsible Authority status for issuing planning certificates from Alpine Shire Council to the Minister for Planning.

A copy of the Amendment can be inspected, free of charge, at the Department of Transport, Planning and Local Infrastructure website at www.dpcd.vic.gov.au/planning/publicinspection and free of charge, during office hours, at the offices of the Alpine Shire Council, Great Alpine Road, Bright.

PETER ALLEN
Acting Director
Planning Systems
Department of Transport, Planning and Local Infrastructure

### Planning and Environment Act 1987

BANYULE PLANNING SCHEME Notice of Approval of Amendment Amendment C94 (Part 1)

The Minister for Planning has approved Amendment C94 (Part 1) to the Banyule Planning Scheme.

The Amendment comes into operation on the date this notice is published in the Government Gazette.

The Amendment makes the existing interim overlays HO194 (Toora Street Precinct) and HO196 (former Darebin Post Office) permanent controls in the Banyule Planning Scheme, implementing the recommendations of the 'Ivanhoe Activity Centre Heritage Review – Additional Precincts and Places 2013'.

A copy of the Amendment can be inspected, free of charge, at the Department of Transport, Planning and Local Infrastructure website at www.dpcd.vic.gov.au/planning/publicinspection and free of charge, during office hours, at the offices of the Banyule City Council, Rosanna: Planning Counter, 44 Turnham Avenue, Rosanna 3084; Ivanhoe: 275 Upper Heidelberg Road, Ivanhoe; and Greensborough: 9–13 Flintoff Street, Greensborough.

#### FRANKSTON PLANNING SCHEME

Notice of Approval of Amendment Amendment C97

The Minister for Planning has approved Amendment C97 to the Frankston Planning Scheme.

The Amendment comes into operation on the date this notice is published in the Government Gazette.

The Amendment rezones 1181R Frankston Dandenong Road, Carrum Downs, from a Public Use Zone 6 – Local Government to a General Residential Zone – Schedule 4 and removes the reference to the site from the Schedule to the Heritage Overlay. The Amendment also removes redundant buildings and works permit triggers from Schedule 4 to the Significant Landscape Overlay.

A copy of the Amendment can be inspected, free of charge, at the Department of Transport, Planning and Local Infrastructure website at www.dtpli.vic.gov.au/planning/publicinspection and free of charge, during office hours, at the offices of the Frankston City Council, Davey Street, Frankston.

PETER ALLEN
Acting Director
Planning Systems
Department of Transport, Planning and Local Infrastructure

### Planning and Environment Act 1987

GLEN EIRA PLANNING SCHEME

Notice of Approval of Amendment

Amendment C106

The Minister for Planning has approved Amendment C106 to the Glen Eira Planning Scheme.

The Amendment comes into operation on the date this notice is published in the Government Gazette.

The Amendment rezones the western portion of the Monash University Caulfield Campus from part Commercial 1 Zone and part Priority Development Zone to Public Use Zone 2 (Education), and applies an Environmental Audit Overlay to the land. The Amendment also makes other consequential changes to the planning scheme.

A copy of the Amendment can be inspected, free of charge, at the Department of Transport, Planning and Local Infrastructure website at www.dtpli.vic.gov.au/planning/publicinspection and free of charge, during office hours, at the offices of the Glen Eira City Council, corner Glen Eira and Hawthorn Roads, Caulfield South.

#### GLEN EIRA PLANNING SCHEME

Notice of Approval of Amendment Amendment C125

The Minister for Planning has approved Amendment C125 to the Glen Eira Planning Scheme.

The Amendment comes into operation on the date this notice is published in the Government Gazette.

The Amendment rezones land at 1051 Glen Huntly Road, Glen Huntly, from a Public Use Zone 1 (Services and Utility) to a Public Use Zone 6 (Local Government).

A copy of the Amendment can be inspected, free of charge, at the Department of Transport, Planning and Local Infrastructure website at www.dtpli.vic.gov.au/planning/publicinspection and free of charge, during office hours, at the offices of the Glen Eira City Council, corner Glen Eira and Hawthorn Roads, Caulfield.

PETER ALLEN
Acting Director
Planning Systems
Department of Transport, Planning and Local Infrastructure

### Planning and Environment Act 1987

#### GREATER DANDENONG PLANNING SCHEME

Notice of Approval of Amendment Amendment C148

The Minister for Planning has approved Amendment C148 to the Greater Dandenong Planning Scheme.

The Amendment comes into operation on the date this notice is published in the Government Gazette.

Amendment C148 rezones the former Keysborough Park Primary School at 21–23 Loxwood Avenue, Keysborough, from Public Use Zone 2 (Education) (PUZ2) to Neighbourhood Residential Zone (NRZ). In addition the Amendment introduces Development Plan Overlay Schedule 11 (DPO11) for the site and modifies Clause 21.08 to include 'Ecological Assessment: Rezoning of 21–23 Loxwood Avenue, Keysborough (SKM, January 2013)' as a Reference Document to the Greater Dandenong Planning Scheme.

A copy of the Amendment can be inspected, free of charge, at the Department of Transport, Planning and Local Infrastructure website at www.dtpli.vic.gov.au/planning/publicinspection and free of charge, during office hours, at the offices of the Greater Dandenong City Council, 39 Clow Street, Dandenong.

#### GREATER GEELONG PLANNING SCHEME

Notice of Approval of Amendment Amendment C285

The Minister for Planning has approved Amendment C285 to the Greater Geelong Planning Scheme.

The Amendment comes into operation on the date this notice is published in the Government Gazette.

The Amendment rezones 62 hectares of land on the western edge of Lara (known as Manzeene Village, Lara) from Rural Living Zone to General Residential Zone Schedule 1, applies a new Schedule 29 to the Development Plan Overlay to the land and updates Schedule 7 to the Development Contributions Plan Overlay and applies it to the land. The Amendment also incorporates the 'Lara West Development Contributions Plan, Final Version – C246/C285 March 2014' into the Schedule to Clause 81.01 (replacing the September 2013 version) and inserts the 'Manzeene Village Lara, Native Vegetation Precinct Plan, June 2014' into the Schedules to Clause 52.16 and Clause 81.01.

A copy of the Amendment can be inspected, free of charge, at the Department of Transport, Planning and Local Infrastructure website at www.dpcd.vic.gov.au/planning/publicinspection and free of charge, during office hours, at the offices of the City of Greater Geelong Council, 100 Brougham Street, Geelong.

PETER ALLEN
Acting Director
Planning Systems
Department of Transport, Planning and Local Infrastructure

#### Planning and Environment Act 1987

#### GREATER SHEPPARTON PLANNING SCHEME

Notice of Approval of Amendment Amendment C155

The Minister for Planning has approved Amendment C155 to the Greater Shepparton Planning Scheme.

The Amendment comes into operation on the date this notice is published in the Government Gazette.

The Amendment rezones part of the land at 72A Riverview Drive, Kialla, from General Residential Zone to Commercial 1 Zone and amends the Shepparton South Growth Corridor Outline Development Plan.

The Minister has granted the following permit(s) under Division Five Part Four of the Act:

Permit No.	Description of land
2013-129	Part of 72A Riverview Drive, Kialla (Lot 2 PS633121) and 8025 Goulburn Valley Highway, Kialla (Lot 1 PS 633121)

A copy of the Amendment can be inspected, free of charge, at the Department of Transport, Planning and Local Infrastructure website at www.dtpli.vic.gov.au/planning/publicinspection and free of charge, during office hours, at the offices of the Greater Shepparton City Council, 90 Welsford Street, Shepparton.

#### HOBSONS BAY PLANNING SCHEME

Notice of Approval of Amendment Amendment C101

The Minister for Planning has approved Amendment C101 to the Hobsons Bay Planning Scheme.

The Amendment comes into operation on the date this notice is published in the Government Gazette.

The Amendment amends the 'Hobsons Bay Heritage Study Amended 2010' (the study) to include 179 Melbourne Road, Williamstown (St Stephen's Uniting Church), as a contributory place within the Heritage Overlay (HO27) and makes consequential changes to the Hobsons Bay Planning Scheme to refer to the amended study.

A copy of the Amendment can be inspected, free of charge, at the Department of Transport, Planning and Local Infrastructure website at www.dpcd.vic.gov.au/planning/publicinspection and free of charge, during office hours, at the offices of the Hobsons Bay City Council, 115 Civic Parade, Altona.

PETER ALLEN
Acting Director
Planning Systems
Department of Transport, Planning and Local Infrastructure

#### Planning and Environment Act 1987

HUME PLANNING SCHEME Notice of Approval of Amendment Amendment C182

The Minister for Planning has approved Amendment C182 to the Hume Planning Scheme.

The Amendment comes into operation on the date this notice is published in the Government Gazette.

The Amendment:

- amends the Hume Planning Scheme Maps to correct the location of sites of heritage significance;
- makes changes to the schedule to the Heritage Overlay, Clause 43.01 to amend property descriptions that are either insufficient or incorrect;
- corrects an error in the Schedule to Clause 52.02 (Easements, Restrictions and Reserves) to insert the correct 'Instrument of Transfer No.s' for properties along Carroll Lane and Providence Road and correct minor anomalies within the Volume & Folio and Plan of Subdivision references; and
- updates the Greenvale Central Development Contributions Plan to fix minor errors in the project descriptions in Table 10 (Items suitable for delivery of works in kind).

A copy of the Amendment can be inspected, free of charge, at the Department of Transport, Planning and Local Infrastructure website at www.dpcd.vic.gov.au/planning/publicinspection and free of charge, during office hours, at the offices of Hume City Council, 1079 Pascoe Vale Road, Broadmeadows.

# HUME PLANNING SCHEME Notice of Approval of Amendment Amendment C189

The Minister for Planning has approved Amendment C189 to the Hume Planning Scheme.

The Amendment comes into operation on the date this notice is published in the Government Gazette.

The Amendment rezones the land at 39 Graham Street, Broadmeadows, from a Public Use Zone 2 to a General Residential Zone Schedule 1.

A copy of the Amendment can be inspected, free of charge, at the Department of Transport, Planning and Local Infrastructure website at www.dpcd.vic.gov.au/planning/publicinspection and free of charge, during office hours, at the offices of the Hume City Council, 1079 Pascoe Vale Road, Broadmeadows

PETER ALLEN
Acting Director
Planning Systems
Department of Transport, Planning and Local Infrastructure

# Planning and Environment Act 1987

MANSFIELD PLANNING SCHEME

Notice of Approval of Amendment

Amendment C29

The Minister for Planning has approved Amendment C29 to the Mansfield Planning Scheme.

The Amendment comes into operation on the date this notice is published in the Government Gazette.

The Amendment rezones land at 4551–4555 Midland Highway, Barjarg, from Farming Zone to Mixed Use Zone, applies Development Plan Overlay Schedule 5 to the land and applies Environmental Audit Overlay to 4551 Midland Highway, Barjarg.

A copy of the Amendment can be inspected, free of charge, at the Department of Transport, Planning and Local Infrastructure website at www.dtpli.vic.gov.au/planning/publicinspection and free of charge, during office hours, at the offices of the Mansfield Shire Council, 33 Highett Street, Mansfield.

PETER ALLEN
Acting Director
Planning Systems
Department of Transport, Planning and Local Infrastructure

# Planning and Environment Act 1987

MELTON PLANNING SCHEME Notice of Approval of Amendment Amendment C155

The Minister for Planning has approved Amendment C155 to the Melton Planning Scheme.

The Amendment comes into operation on the date this notice is published in the Government Gazette.

The Amendment rezones land known as Lot 1 on TP514045, part of 11–15 Palm Springs Road, Ravenhall, from an Industrial 3 Zone (IN3Z) to Public Use Zone 4 – Transport (PUZ4) and exempts the site from the permit requirements to remove, destroy or lop native vegetation under the Schedule to Clause 52.17 (Native Vegetation) of the Melton Planning Scheme.

A copy of the Amendment can be inspected, free of charge, at the Department of Transport, Planning and Local Infrastructure website at www.dtpli.vic.gov.au/planning/publicinspection and free of charge, during office hours, at the offices of the Melton City Council, Civic Centre, 232 High Street, Melton.

PETER ALLEN
Acting Director
Planning Systems
Department of Transport, Planning and Local Infrastructure

## Planning and Environment Act 1987

#### MOONEE VALLEY PLANNING SCHEME

Notice of Approval of Amendment Amendment C121

The Minister for Planning has approved Amendment C121 to the Moonee Valley Planning Scheme.

The Amendment comes into operation on the date this notice is published in the Government Gazette.

The Amendment applies the Design and Development Overlay (Schedules 8 and 9) to land surrounding the Essendon Airport to protect the operation of the airport.

A copy of the amendment can be inspected, free of charge, at the Department of Transport, Planning and Local Infrastructure website at www.dpcd.vic.gov.au/planning/publicinspection and free of charge, during office hours, at the offices of the Moonee Valley City Council, 9 Kellaway Avenue, Moonee Ponds.

PETER ALLEN
Acting Director
Planning Systems
Department of Transport, Planning and Local Infrastructure

# Planning and Environment Act 1987

MORELAND PLANNING SCHEME

Notice of Approval of Amendment

Amendment C154

The Minister for Planning has approved Amendment C154 to the Moreland Planning Scheme.

The Amendment comes into operation on the date this notice is published in the Government Gazette.

The Amendment incorporates the updated 'Pentridge Coburg, Design Guidelines and Masterplan, February 2014' into the Moreland Planning Scheme and makes consequential changes to the planning scheme.

A copy of the Amendment can be inspected, free of charge, at the Department of Transport, Planning and Local Infrastructure website at www.dtpli.vic.gov.au/planning/publicinspection and free of charge, during office hours, at the offices of the Moreland City Council, 90 Bell Street, Coburg.

#### SURF COAST PLANNING SCHEME

Notice of Approval of Amendment

Amendment C83

The Minister for Planning has approved Amendment C83 to the Surf Coast Planning Scheme.

The Amendment comes into operation on the date this notice is published in the Government Gazette.

The Amendment rezones 13.4 hectares of land at 135–235 Austin Street, Winchelsea, to General Residential Zone; applies new Schedule 13 to the Development Plan Overlay to the land; applies the Public Acquisition Overlay (PAO4) to part of 135 Austin Street, Winchelsea, for the extension of Eastern Reserve; lists Surf Coast Shire Council as the public acquisition authority in the Schedule to Clause 45.01; and amends the Map to Clause 21.09 to include the land within the Winchelsea settlement boundary.

A copy of the Amendment can be inspected, free of charge, at the Department of Transport, Planning and Local Infrastructure website at www.dtpli.vic.gov.au/planning/publicinspection and free of charge, during office hours, at the offices of the Surf Coast Shire Council, 1 Merrijig Drive, Torquay.

PETER ALLEN
Acting Director
Planning Systems
Department of Transport, Planning and Local Infrastructure

# Planning and Environment Act 1987

SWAN HILL PLANNING SCHEME

Notice of Approval of Amendment

Amendment C44

The Minister for Planning has approved Amendment C44 to the Swan Hill Planning Scheme.

The Amendment comes into operation on the date this notice is published in the Government Gazette.

The Amendment rezones land known as Crown Allotment 69, Section A, Parish of Castle Donnington (the Jack Chisholm Reserve), from the Farming Zone to the Special Use Zone (Schedule 5), inserts a new Schedule 5 to the Special Use Zone into the planning scheme and amends Clause 21.08 and Clause 21.10 of the Municipal Strategic Statement.

A copy of the Amendment can be inspected, free of charge, at the Department of Transport, Planning and Local Infrastructure website at www.dtpli.vic.gov.au/planning/publicinspection and free of charge, during office hours, at the offices of the Swan Hill Rural City Council, 45 Splatt Street, Swan Hill.

#### WARRNAMBOOL PLANNING SCHEME

Notice of Approval of Amendment Amendment C95

The Minister for Planning has approved Amendment C95 to the Warrnambool Planning Scheme Planning Scheme.

The Amendment comes into operation on the date this notice is published in the Government Gazette.

The Amendment rezones land at 30 and 34 Ryot Street, 12 Worland Grove, 15 Hider Street and 299 Koroit Street, Warrnambool, from Residential 1 Zone to Public Use Zone 3 (Health and Community).

A copy of the Amendment can be inspected, free of charge, at the Department of Transport, Planning and Local Infrastructure website at www.dtpli.vic.gov.au/planning/publicinspection and free of charge, during office hours, at the offices of the Warrnambool City Council, 25 Liebig Street, Warrnambool.

PETER ALLEN
Acting Director
Planning Systems
Department of Transport, Planning and Local Infrastructure

# Planning and Environment Act 1987

WHITTLESEA PLANNING SCHEME

Notice of Approval of Amendment

Amendment C158

The Minister for Planning has approved Amendment C158 to the Whittlesea Planning Scheme.

The Amendment comes into operation on the date this notice is published in the Government Gazette.

The Amendment alters the planning scheme maps and the Schedule to the Heritage Overlay so that the Whittlesea Planning Scheme is consistent with the Victorian Heritage Register.

A copy of the Amendment can be inspected, free of charge, at the Department of Transport, Planning and Local Infrastructure website at www.dpcd.vic.gov.au/planning/publicinspection and free of charge, during office hours, at the City of Whittlesea Council.

PETER ALLEN
Acting Director
Planning Systems
Department of Transport, Planning and Local Infrastructure

# Planning and Environment Act 1987

WYNDHAM PLANNING SCHEME

Notice of Approval of Amendment

Amendment C171

The Minister for Planning has approved Amendment C171 to the Wyndham Planning Scheme.

The Amendment comes into operation on the date this notice is published in the Government Gazette.

The Amendment:

- incorporates the Ballan Road Precinct Structure Plan ('the PSP') into the planning scheme; and
- introduces Schedule 8 to Clause 37.07 Urban Growth Zone (UGZ) to the Wyndham Planning Scheme and applies UGZ Schedule 8 (UGZ8) to part of the land currently zoned UGZ; and
- rezones to UGZ8 part of the land currently zoned Rural Conservation Zone (RCZ); and

- rezones to RCZ part of the land currently zoned UGZ; and
- rezones to Public Park and Recreation Zone and Farming Zone parts of the land currently zoned RCZ; and
- introduces Schedule 3 to the Clause 43.03, the Incorporated Plan Overlay; and
- applies the Incorporated Plan Overlay (IPO3) to land that is both within the precinct boundary and zoned RCZ; and
- applies the Public Acquisition Overlay (PAO4) to specified land adjoining Ballan Road; and
- deletes the Environmental Significance Overlays 1 and 2 from land in the precinct; and
- make consequential changes to the Schedules to Clause 52.01, 52.17, 61.03 and 81.01.

A copy of the Amendment can be inspected, free of charge, at the Department of Transport, Planning and Local Infrastructure website at www.dtpli.vic.gov.au/planning/publicinspection and free of charge, during office hours, at the offices of the Wyndham City Council, 45 Princes Highway, Werribee.

PETER ALLEN
Acting Director
Planning Systems
Department of Transport, Planning and Local Infrastructure

# Planning and Environment Act 1987

WYNDHAM PLANNING SCHEME

Notice of Approval of Amendment

Amendment C172

The Minister for Planning has approved Amendment C172 to the Wyndham Planning Scheme. The Amendment comes into operation on the date this notice is published in the Government Gazette.

The Amendment:

- incorporates the Westbrook Precinct Structure Plan ('the PSP'); and
- introduces Schedule 9 to the Urban Growth Zone (UGZ) to the Wyndham Planning Scheme and applies UGZ Schedule 9 (UGZ9) to part of the land currently zoned UGZ; and
- rezones to UGZ9 part of the land currently zoned Rural Conservation Zone (RCZ); and
- replaces Schedule 3 to the Clause 43.03, the Incorporated Plan Overlay; and
- applies the Incorporated Plan Overlay (IPO3) to land that is both within the precinct boundary and within the RCZ; and
- deletes the Environmental Significance Overlays 1 and 2 from land; and
- make consequential changes to the Schedules to Clause 52.01, 52.17, 61.03 and 81.01.

A copy of the Amendment can be inspected, free of charge, at the Department of Transport, Planning and Local Infrastructure website at www.dtpli.vic.gov.au/planning/publicinspection and free of charge, during office hours, at the offices of the Wyndham City Council, 45 Princes Highway, Werribee.

# SUBORDINATE LEGISLATION ACT 1994 NOTICE THAT STATUTORY RULES ARE OBTAINABLE

Notice is hereby given under section 17(3) of the **Subordinate Legislation Act 1994** that the following Statutory Rules were first obtainable from SAI Global, Unit 3, 18 Salmon Street, Port Melbourne on the date specified:

95. Statutory Rule: Drugs, Poisons

and Controlled Substances

(Poppy Cultivation and Processing) Amendment Regulations 2014

Authorising Act: Drugs, Poisons

and Controlled Substances Act 1981

Date first obtainable: 15 July 2014

Code A

96. Statutory Rule: Fisheries and

Fisheries (Fees, Royalties and Levies) Further Amendment Regulations 2014

Authorising Act: Fisheries Act 1995

Date first obtainable: 15 July 2014

Code C

97. Statutory Rule: Subordinate

Legislation (Court Security Regulations 2004) Extension Regulations 2014

Authorising Act: Subordinate

Legislation Act 1994

Date first obtainable: 15 July 2014

Code A

98. Statutory Rule: Conservation,

Forests and Lands (Infringement Notice) Amendment (Forests and

Wildlife)

Regulations 2014 *Authorising Act:* Conservation,

Forests and Lands

Act 1987

Date first obtainable: 15 July 2014

Code A

99. Statutory Rule: Water (Long

Service Leave) Amendment Regulations 2014

Authorising Act: Water Act 1989

Date first obtainable: 15 July 2014

Code A

100. *Statutory Rule*: County Court

(Chapters I and III Miscellaneous Amendments) Rules 2014

Authorising Acts: County Court

Act 1958 Open Courts Act 2013

Date first obtainable: 16 July 2014

Code A

# PRICING FOR SPECIAL GAZETTE, PERIODICAL GAZETTE AND VICTORIAN LEGISLATION

Retail price varies according to the number of pages in each Victoria Government Special Gazette, Victoria Government Periodical Gazette and Victorian legislation. The table below sets out the prices that apply.

Price Code	No. of Pages (Including cover and blank pages)	Price*
A	1–16	\$4.00
В	17–32	\$6.00
С	33–48	\$8.20
D	49–96	\$12.90
Е	97–144	\$16.60
F	145–192	\$19.70
G	193–240	\$22.70
Н	241–288	\$24.10
I	289–352	\$27.20
J	353–416	\$31.70
K	417–480	\$36.20
L	481–544	\$42.20
M	545–608	\$48.25
N	609–672	\$53.35
О	673–736	\$60.30
P	737–820	\$66.45
#Q	821–886	\$72.25
#R	887–950	\$77.05
#S	951–1016	\$82.30
#T	1017–1080	\$87.40
#U	1081–1146	\$92.65
#V	1147–1210	\$98.10
#W	1211–1276	\$103.20
#X	1277–1340	\$108.80
#Y	1341–1406	\$113.70

Price Code	No. of Pages (Including cover and blank pages)	Price*
#Z	1407–1470	\$119.05
#ZA	1471–1536	\$124.70
#ZB	1537–1610	\$129.45
#ZC	1611–1666	\$134.90
#ZD	1667–1730	\$140.00
#ZE	1731–1796	\$145.65
#ZF	1797–1860	\$150.90
#ZG	1861–1926	\$155.85
#ZH	1927–1990	\$161.50
#ZI	1991–2056	\$166.60

<sup>\*</sup> All prices include GST

<sup>#</sup> Printed as two volumes

# 

The Victoria Government Gazette is published by Blue Star Print with the authority of the Government Printer for the State of Victoria

© State of Victoria 2014

This publication is copyright. No part may be reproduced by any process except in accordance with the provisions of the Copyright Act.

Address all enquiries to the Government Printer for the State of Victoria
Level 2, 1 Macarthur Street
Melbourne 3002
Victoria Australia

How To Order				
	Retail & Mail Sales	Victoria Government Gazette Level 5, 460 Bourke Street Melbourne 3000		
		PO Box 1957 Melbourne 3001		
	Telephone	(03) 8523 4601		
FAX	Fax	(03) 9600 0478		
	email	gazette@bluestargroup.com.au		

Recommended Retail Price \$2.10 (includes GST)