

Victoria Government Gazette

By Authority of Victorian Government Printer

No. G 46 Thursday 19 November 2015

www.gazette.vic.gov.au

TABL	E OF P	ROVISIONS	
Private Advertisements Victoria Police – Homicide of Brenda Goudge \$1,000,000 Reward		Government and Outer Budget Sector Agencies Notices	
		Orders in Council	2465
Dissolution of Partnership		Acts: Crown Land (Reserves)	
Gardiner Road Property Management PATOQ	2428 2428	Obtainables	2466
Estates of Deceased Persons			
A. B. Natoli Pty	2428		
Andrew McMullan & Co.	2428		
Arthur J. Dines & Co.	2428		
Bruce M. Cook & Associates	2429		
Devenish Lawyers	2429		
Dwyer Mahon & Robertson	2429		
Hicks Oakley Chessell Williams	2429		
Hunt & Hunt	2429		
J. A. Middlemis	2429		
Jennifer Bowden	2430		
Ken Davies	2430		
Kliger Partners Lawyers	2430		
Mahons with Yuncken & Yuncken	2430		
Mann Dobson Lawyers	2430		
Perpetual Legal Services Pty Ltd	2430		
Ralph James Smith	2431		
Roberts Beckwith Partners	2431		
Russo Pellicano Carlei	2431		
Sandhurst Trustees Limited	2431		
Slater & Gordon	2432		
T. J. Mulvany & Co.	2432		
Taits Legal	2432		
Verhoeven & Curtain Solicitors	2433		
Williams Winter	2433		

Advertisers Please Note

As from 19 November 2015

The last Special Gazette was No. 350 dated 18 November 2015.

The last Periodical Gazette was No. 1 dated 27 May 2015.

How To Submit Copy

- See our webpage www.gazette.vic.gov.au
- or contact our office on 8523 4601
 between 8.30 am and 5.30 pm Monday to Friday

PUBLICATION OF THE VICTORIA GOVERNMENT GAZETTE (GENERAL) CHRISTMAS PERIOD 2015

GENERAL GAZETTE G51/15 THURSDAY 24 DECEMBER 2015

Please Note:

The Victoria Government Gazette (General) (G51/15) will be published on **Thursday 24 December 2015**.

Copy deadlines:

Private Advertisements 9.30 am on Friday 18 December 2015

Government and Outer

Budget Sector Agencies Notices 9.30 am on Monday 21 December 2015

Office Hours:

The Victoria Government Gazette Office is open during normal office hours over the holiday period, i.e. 8.30 am to 5.30 pm Monday to Friday, excluding public holidays.

Where urgent gazettal is required after hours, arrangements should be made with the Government Gazette Officer on 0419 327 321.

JENNY NOAKES Government Gazette Officer

GENERAL GAZETTE G52/15 THURSDAY 31 DECEMBER 2015

Please Note:

The final Victoria Government Gazette (General) for 2015 (G52/15) will be published on **Thursday 31 December 2015**.

Copy deadlines:

Private Advertisements 9.30 am on Wednesday 23 December 2015

Government and Outer

Budget Sector Agencies Notices 9.30 am on Wednesday 23 December 2015

Office Hours:

The Victoria Government Gazette Office is open during normal office hours over the holiday period, i.e. 8.30 am to 5.30 pm Monday to Friday, excluding public holidays.

Where urgent gazettal is required after hours, arrangements should be made with the Government Gazette Officer on 0419 327 321.

JENNY NOAKES Government Gazette Officer

PRIVATE ADVERTISEMENTS



VICTORIA POLICE

HOMICIDE OF BRENDA GOUDGE \$1,000,000 REWARD

The cooperation of the public is sought to establish the identity of the person or persons responsible for the homicide of Brenda Goudge who was located deceased on 8 July 2011 at her Newstead Way, Wantirna South address.

A reward of up to one million dollars (\$1,000,000) will be paid at the discretion of the Chief Commissioner of Police for information leading to the apprehension and subsequent conviction of the person or persons responsible for the murder of Brenda Goudge.

Any information, which will be treated as confidential, may be given at any time to Crime Stoppers – Toll Free – 1800 333 000.

Any payment will be subject to the applicant signing a deed of confidentiality prior to payment.

GRAHAM ASHTON Chief Commissioner of Police

DISSOLUTION OF GARDINER ROAD PARTNERSHIP

This notice is to advise that the Gardiner Road Property Management partnership has now been dissolved.

Should you require any further information please contact Mark Mastroianni 03 9541 9948.

DISSOLUTION OF PARTNERSHIP

Notice is hereby given that the business partnership heretofore subsisting between Mark Baron and Abdul Hakim Mirzaei carrying on the retail business known as PATOQ at 86–88 Thomas Street, Dandenong, Victoria, has been dissolved as from 1 November 2015.

Re: AGNES CROFTS GARDNER, late of 13 Birch Court, Bangholme, Victoria, gentlelady, deceased.

Creditors, next-of-kin and others having claims in respect of the estate of the deceased, who died on 27 May 2015, are required by the trustees, David Alexander Jack and Neil Leslie Cox, to send particulars to the trustees, care of the undermentioned solicitors, by a date not later than two months from the date of publication hereof, after which date the trustees may convey or distribute the assets, having regard only to the claims of which they have notice.

A. B. NATOLI PTY, solicitors, Suite 3, Level 1, 85–87 Charles Street, Kew 3101.

Re: Estate of MARIE ELLEN WHITBURN.

Creditors, next-of-kin and others having claims in respect of the estate of MARIE ELLEN WHITBURN, late of Waverley Valley Aged Care, 29/33 Chesterville Road, Glen Waverley, in the State of Victoria, who died on 17 April 2015, are required by Christopher Michael Whitburn and Gregory John Whitburn, the executors of the Will of the deceased, to send particulars to their claim to Andrew McMullan & Co., solicitors, 64 Kingsway, Glen Waverley, in the said State, solicitors for the executors of the said estate, by 26 January 2016, after which time the executors may convey or distribute the assets, having regard only to claims of which they then have notice.

ANDREW McMULLAN & CO., solicitors, 64 Kingsway, Glen Waverley, Victoria 3150.

PIETRO RIGHELE, also known as Peter Righele, late of 20 Anderson Road, Thornbury, in the State of Victoria, pensioner, deceased.

Creditors, next-of-kin and others having claims in respect of the estate of the deceased, who died on 20 December 2012, are required by the executors, Oscar Armando Righele and Ivan Tony Righele, care of Arthur J. Dines & Co., solicitors, 2 Enterprise Drive, Bundoora, in the said State, to send particulars to them by 18 January 2016, after which date the executors may convey or distribute the assets, having regard only to claims of which they have notice.

Dated 19 November 2015

ARTHUR J. DINES & CO., solicitors, 2 Enterprise Drive, Bundoora 3083.

Re: ROSALYN JOY LESLIE, deceased.

Creditors, next-of-kin and others having claims in respect of the estate of ROSALYN JOY LESLIE, late of 10 Gordon Street, Toorak, Victoria, who died on 2 August 2015, are to send particulars of their claims to the personal representative/s, care of the undermentioned solicitors, by 20 January 2016, after which date the personal representative/s may convey or distribute the assets, having regard only to the claims of which they then have notice.

BRUCE M. COOK & ASSOCIATES, solicitors, Level 4, 114 William Street, Melbourne 3000.

EDNA MAUD BOTTOMLEY, late of Ferndale Gardens Aged Care, 229 Bayswater Road, Bayswater, Victoria, retired, deceased.

Creditors, next-of-kin and others having claims in respect to the estate of the deceased, who died on 5 May 2015, are required by the executor, Rhonda Lynette O'Day, to send particulars of their claims to the undermentioned solicitors within sixty days from the date of publication of this advertisement, after which date the executor may convey or distribute the assets, having regard only to the claims of which the executor then has notice.

DEVENISH LAWYERS, 23 Ringwood Street, Ringwood, Victoria 3134.

Re: Estate of FRANCIS GEORGE RAY.

Creditors, next-of-kin or others having claims in respect of the estate of FRANCIS GEORGE RAY (also known as George Francis Ray), late of 14 Duncan Street, Birchip, in the State of Victoria, retired, deceased, who died on 12 August 2015, are to send particulars of their claim to the executor, care of the undermentioned legal practitioners, by 25 January 2016, after which date the executor will distribute the assets, having regard only to the claims of which she then has notice.

DWYER MAHON & ROBERTSON, legal practitioners, Beveridge Dome, 194–208 Beveridge Street, Swan Hill 3585.

Re: Estate of DESMOND JOHN RINALDI.

Creditors, next-of-kin or others having claims in respect of the estate of DESMOND JOHN RINALDI, late of 7 Hamilton Street, Sea Lake, in the State of Victoria, farmer, deceased, who died on 25 June 2015, are to send particulars to of their claim to the executor, care

of the undermentioned legal practitioners, by 28 January 2016, after which the executor will distribute the assets, having regard only to the claims of which she then has notice.

DWYER MAHON & ROBERTSON, legal practitioners, Beveridge Dome, 194–208 Beveridge Street, Swan Hill 3585.

Re: Estate of RICHARD KEVIN GORMAN.

Creditors, next-of-kin and others having claims against the estate of RICHARD KEVIN GORMAN, late of 339 Glenferrie Road, Armadale, Victoria, retired engineer, deceased, who died on 29 July 2015, are requested to send particulars of their claims to the executors, care of the undermentioned solicitors, by Friday 22 January 2016, after which date they will distribute the assets, having regard only to the claims of which they then have notice.

HICKS OAKLEY CHESSELL WILLIAMS, PO Box 446, Flinders Lane, Victoria 8009.

TRUSTEE ACT 1958

(SECTION 33 NOTICE)

Notice to Claimants

MARIE LOUISE CLUGSTON (also known as MAISIE CLUGSTON), late of BlueCross Yarralee, 48 Sackville Street, Kew, Victoria, deceased.

Creditors, next-of-kin and others having claims in respect of the estate of the deceased, who died on 17 July 2015, are required by Equity Trustees Limited of Level 2, 575 Bourke Street, Melbourne, Victoria, the executor of the estate of the deceased, to send particulars of their claims to it, care of the undermentioned solicitor, by 19 January 2016, after which date the executor may convey or distribute the assets, having regard only to the claims of which it then has notice.

HUNT & HUNT, Level 26, 385 Bourke Street, Melbourne, Victoria 3000. Ref: 9602217.

GEORGE LAMBERT POLLARD, late of 12 Kookaburra Avenue, Bendigo, Victoria, retired bus driver, deceased.

Creditors, next-of-kin and others having claims in respect of the estate of the deceased, who died on 11 July 2015, are required by Andrew Timothy Bicknell, the executor of the Will of the deceased, to send particulars of

their claims to him, care of the undermentioned address, by 29 January 2016, after which date the executor may convey or distribute the assets, having regard only to the claims of which he then has notice.

J. A. MIDDLEMIS, barrister & solicitor, 30 Myers Street, Bendigo, Victoria 3550.

NOTICE TO CREDITORS UNDER TRUSTEE ACT 1958

(SECTION 33 NOTICE)

Notice to claimants

BARBARA JOAN DAVIDSON, late of 9 Smithfield Drive, Cranbourne East, Victoria, educator, deceased.

Creditors, next-of-kin and others having claims in respect of the estate of the deceased, who died on 17 December 2014, are required by Peter Garner Haberle care of Einsiedels Legal Practitioners, 469 Princes Highway, Narre Warren, Victoria, the executor of the Will of the deceased, to send particulars of their claims to him, care of the undermentioned solicitor, by 30 January 2016, after which date the executor may convey or distribute the assets, having regard only to the claims of which he then has notice.

JENNIFER BOWDEN, solicitor, Einsiedels Legal Practitioners, 469 Princes Highway, Narre Warren, Victoria 3805.

Re: JOSEPH ALEXANDER DUNSTONE, late of 17 Withers Street, East Ivanhoe, Victoria 3079, gentleman, deceased.

Creditors, next-of-kin and others having claims in respect of the estate of the deceased, who died on 18 August 2015, are required by Philip James Hill, the executor of the Will of the said deceased, to send particulars to him, in the care of the undermentioned solicitor, by 25 January 2016, after which date the executor may convey or distribute the assets, having regard only to claims of which he then has notice.

KEN DAVIES, solicitor, 1/888 Doncaster Road, Doncaster East, Victoria 3109.

NEIL JOHN GILHAM, late of 26 Mark Street, Keilor East, Victoria, 3033, newsagent, deceased.

Creditors, next-of-kin and all others having claims in respect of the estate of the deceased,

who died on 23 February 2015, are required by the executor, Denise Gilham, to send particulars of such claims to the executor, care of the undermentioned solicitors, within sixty days from the publication hereof, after which date the executor will distribute the assets, having regard only to the claims of which the executor has notice.

KLIGER PARTNERS LAWYERS, Level 2, 280 Queen Street, Melbourne 3000.

Re: Estate of NORMAN THOMAS ARMSTRONG, late of 95 Dandenong–Hastings Road, Somerville, Victoria, poultry farmer, deceased.

Creditors, next-of-kin and others having claims in respect of the estate of the deceased, who died on 18 May 2015, are required by the trustees, John Steven Olaris and Anthony John Mahon, to send particulars to the trustees, care of the undermentioned solicitors, by 22 January 2016, after which date the trustees may convey or distribute the assets, having regard only to the claims of which the trustees then have notice.

MAHONS with Yuncken & Yuncken, solicitors, 101/177 Surrey Road, Blackburn 3130. CD:HP:2151118

Re: THELMA JEAN ROWE, late of 56 Napier Street, Creswick, Victoria, deceased.

Creditors, next-of-kin and others having claims in respect of the estate of the deceased, who died on 27 August 2015, are required by the trustee, to send particulars to him at the undermentioned address by 21 January 2016, after which date the trustee may convey or distribute the assets, having regard only to the claims of which the trustee then has notice.

MANN DOBSON LAWYERS, 14 Dawson Street South, Ballarat 3350.

DAVID ROLAND GOTHARD, late of 113 Arthur Street, Fairfield, Victoria, retired public servant, deceased.

Creditors, next-of-kin and others having claims in respect of the estate of the deceased, who died on 27 June 2015, are required by Perpetual Trustee Company Limited ACN 000 001 007 of 35/525 Collins Street, Melbourne,

Victoria, the executor, to send particulars to it by 28 January 2016, after which date it may convey or distribute the assets, having regard only to the claims of which it then has notice.

PERPETUAL LEGAL SERVICES PTY LTD, 35/525 Collins Street, Melbourne, Victoria 3000

FRANCES AGNES RETALLICK, late of Noble Manor Aged Care, 33 Frank Street, Noble Park, Victoria, homemaker, deceased.

Creditors, next-of-kin and others having claims in respect of the estate of the abovenamed deceased, who died on 2 April 2015, are required by the trustee, Brian Craig Retallick, to send particulars of their claims to the trustee, in the care of the undermentioned legal practitioner, by 9 March 2016, after which date the trustee may convey or distribute the assets, having regard only to the claims of which he then has notice.

RALPH JAMES SMITH, solicitor, 6 The Centreway, Lara, Victoria 3212.

Re: JOYCE LILIAN ARMOUR, deceased.

Creditors, next-of-kin and others having claims in respect of the estate of the deceased, who died on 6 September 2015, are required by the trustees, Susan Joy Buckeridge and Colin James Armour, to send particulars of such claims to them, in care of the below mentioned lawyers, by 20 January 2016, after which date the trustees may convey or distribute the assets, having regard only to the claims of which they then have notice.

ROBERTS BECKWITH PARTNERS, lawyers, 16 Blamey Place, Mornington, Victoria 3931.

Re: JOHN MORGAN, deceased.

Creditors, next-of-kin and others having claims in respect of the estate of the deceased, who died on 6 July 2015, are required by the trustee, Gregory Bernard Morgan, to send particulars of such claims to him, in care of the below mentioned lawyers, by 20 January 2016, after which date the trustee may convey or distribute the assets, having regard only to the claims of which he then has notice.

ROBERTS BECKWITH PARTNERS, 16 Blamey Place, Mornington, Victoria 3931.

Re: DOROTHY NORMA HARRIS, also known as Dorothy Norma Mitchell, late of 1 Wolai Avenue, Bentleigh East, Victoria, deceased

Creditors, next-of-kin and others having claims in respect of the estate of the deceased, who died on 6 August 2015, are required by Neil Maxwell McLellan, the trustee of the estate of the deceased, to send particulars of their claims to him, care of the undermentioned lawyers, by 20 January 2016, after which date the trustee may convey or distribute the assets, having regard only to the claims of which the trustee has notice.

RUSSO PELLICANO CARLEI, lawyers, 43 Atherton Road, Oakleigh, Victoria 3166.

Re: EFTHIMIA KOUSKOUDIS, late of 10 Brindisi Street, Mentone, Victoria, widowed, deceased.

Creditors, next-of-kin and others having claims in respect of the estate of the deceased, who died on 3 August 2015, are required by Aspasia Moutafis and Dimitrios Kouskoudis, the trustees of the estate of the deceased, to send particulars of their claims to them, care of the undermentioned lawyers, by 20 January 2016, after which date the trustees may convey or distribute the assets, having regard only to the claims of which the trustees have notice.

RUSSO PELLICANO CARLEI, lawyers, 43 Atherton Road, Oakleigh, Victoria 3166.

Re: NELLIE AGNES DALE, late of Bethlehem Aged Care, 36–42 Specimen Hill Road, Golden Square, VIC, 3555, home maker, deceased.

Creditors, next-of-kin, and others having claims in respect of the estate of the deceased, who died on 31 August 2015, are required by the trustee, Sandhurst Trustees Limited ACN 004 030 737 of 18 View Street, Bendigo, Victoria, to send particulars to the trustee by 22 January 2016, after which date the trustee may convey or distribute the assets, having regard only to the claims of which the trustee then has notice.

SANDHURST TRUSTEES LIMITED, 18 View Street, Bendigo 3550.

Re: JOHN PHILLIP WHITE, late of Simpkin House, 8 Gibson Street, Bendigo 3550, labourer, deceased.

Creditors, next-of-kin and others having claims in respect of the estate of the deceased,

who died on 4 September 2015, are required by the trustee, Sandhurst Trustees Limited, ACN 004 030 737, of 18 View Street, Bendigo, Victoria, to send particulars to the trustee by 20 January 2016, after which date the trustee may convey or distribute the assets, having regard only to the claims of which the trustee then has notice.

SANDHURST TRUSTEES LIMITED, 18 View Street, Bendigo 3550.

Creditors, next-of-kin and others having claims in respect of the estate of NADINE MARCIA JAMES, deceased, late of 10 Campbells Road, Carrajung Lower, Victoria, nurse, who died on 26 June 2015, are requested to send particulars of their claims to the executor, Darren Paul James (in the Will called Darren James), care of the undersigned solicitors, by 22 January 2016, after which date he will convey or distribute the assets, having regard only to the claims of which he then has notice.

SLATER & GORDON, solicitors, 100 Paisley Street, Footscray 3011.

INGE MARTHA ALTERMATT, late of Osterstrasse 12–14, 31848 Bad Munder am Deister, Germany, deceased.

Creditors, next-of-kin and others having claims in respect of the estate of the abovenamed deceased, who died on 27 December 2014, are required to send particulars of their claims to the executor, Kevin Altermatt, care of the undermentioned solicitors, within 60 days from the date of publication of this notice, after which date the said executor will distribute the assets, having regard only to the claims of which he then has notice.

T. J. MULVANY & CO., lawyers, Suite 5.01, Level 5, 45 William Street, Melbourne 3000.

THERESE PATRICIA HASSETT, late of Regis Bayside Gardens, 157–161 Male Street, Brighton, Victoria, deceased.

Creditors, next-of-kin and others having claims in respect of the estate of the abovenamed deceased, who died on 30 July 2015, are required to send particulars of their claims to the executrix, Deborah Louise Harms, care of the

undermentioned solicitors, within 60 days from the date of publication of this notice, after which date the said executrix will distribute the assets, having regard only to the claims of which she then has notice.

T. J. MULVANY & CO., lawyers, Suite 5.01, Level 5, 45 William Street, Melbourne 3000.

EILEEN TERESA RICHARDS, late of Unit 2, 37 Orrong Road, Elsternwick, Victoria, deceased.

Creditors, next-of-kin and others having claims in respect of the estate of the abovenamed deceased, who died on 20 July 2015, are required to send particulars of their claims to the executor, Timothy John Mulvany, care of the undermentioned solicitors, within 60 days from the date of publication of this notice, after which date the said executor will distribute the assets, having regard only to the claims of which he then has notice.

T. J. MULVANY & CO., lawyers, Suite 5.01, Level 5, 45 William Street, Melbourne 3000.

Re: GLENN IAN DAVIS, late of 16 Boundary Road, Mortlake, Victoria, deceased.

Creditors, next-of-kin and others having claims in respect of the estate of the deceased, who died on 12 February 2015, are required by the executors and trustees, Chesne Maree Clare Cody and Peter Anthony Hubbard, to send particulars to them, care of the undermentioned solicitors, by 22 January 2016, after which date they may convey or distribute the assets, having regard only to the claims of which they then have notice.

TAITS LEGAL, 118 Dunlop Street, Mortlake 3272.

Re: PATRICIA PASCOE, late of Opal Warrnambool, 170 Raglan Parade, Warrnambool, Victoria, deceased.

Creditors, next-of-kin and others having claims in respect of the estate of the deceased, who died on 28 May 2015, are required by the executors and trustees, Lynda Anne Cotton and Alan James Bowes, to send particulars to them,

care of the undermentioned solicitors, by 22 January 2016, after which date they may convey or distribute the assets, having regard only to the claims of which they then have notice.

TAITS LEGAL, 121 Kepler Street, Warrnambool 3280.

JOZEF ZADNIK (also known as Joze Zadnik and Joseph Zadnik), late of 3610 Grand Ridge Road, Mirboo North, Victoria, farmer, deceased.

Creditors, next-of-kin and others having claims in respect of the estate of the deceased, who died on 26 July 2015, are required by the personal representatives, Philip Pennycuick, Robert Mawditt and Antonio Antonelli of 46 Haigh Street, Moe, to send particulars to them, care of the undermentioned solicitors, by 18 January 2016, after which date the personal representatives may convey or distribute the assets, having regard only to the claims of which they then have notice.

VERHOEVEN & CURTAIN SOLICITORS, Suite 4, 46 Haigh Street, Moe 3825.

KEITH EDWARD GUTHRIE, late of 159 Cobram South Road, Cobram, Victoria, retired transport operator, deceased.

Creditors, next-of-kin and others having claims in respect of the estate of the abovenamed deceased, who died on 28 May 2015, are required by Richard David Ryan, the executor of the Will of the deceased, to send particulars of their claims to the executor, care of the undermentioned solicitors, by 25 January 2016, after which date he will convey or distribute the assets of the estate, having regard only to the claims of which he then has notice.

WILLIAMS WINTER, solicitors, Level 7, 555 Lonsdale Street, Melbourne 3000.

GOVERNMENT AND OUTER BUDGET SECTOR AGENCIES NOTICES

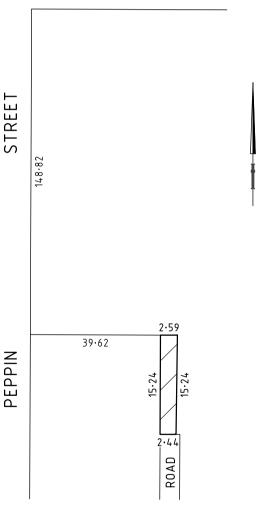
BOROONDARA CITY COUNCIL

Road Discontinuance

Pursuant to section 206 and Schedule 10, Clause 3 of the **Local Government Act 1989**, the Boroondara City Council has formed the opinion that the road at the rear of 13 Peppin Street, Camberwell, shown by hatching on the plan below, is not reasonably required as a road for public use and resolved to discontinue the road and to sell the land from the road by private treaty to the owner of 13 Peppin Street, Camberwell.

The road is to be sold subject to the right, power or interest held by Yarra Valley Water in the road in connection with any sewers, drains or pipes, under the control of that authority in or near the road.

RIVERSDALE ROAD

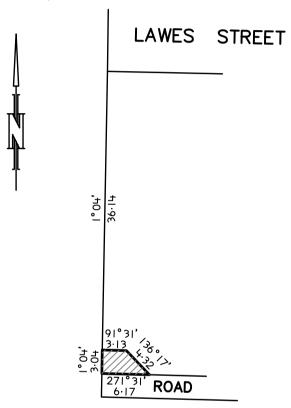


PHILLIP STORER Chief Executive Officer

BOROONDARA CITY COUNCIL

Road Discontinuance

Pursuant to section 206 and Schedule 10, Clause 3 of the **Local Government Act 1989**, the Boroondara City Council has formed the opinion that the section of road at the rear of 2 Lawes Street, Hawthorn, shown by hatching on the plan below, is not reasonably required as a road for public use and resolved to discontinue the road and to sell the land from the road by private treaty to the owner of 2 Lawes Street, Hawthorn.

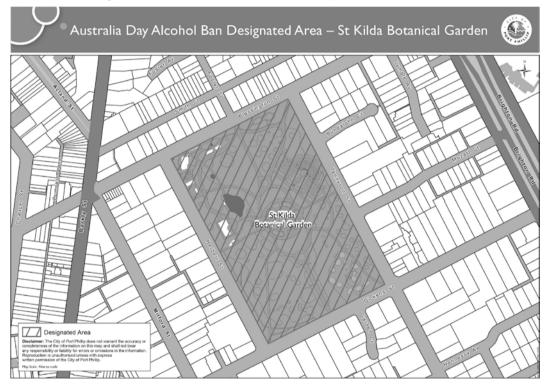


PHILLIP STORER Chief Executive Officer

CITY OF PORT PHILLIP

Notice of Amendment of an Incorporated Document

Notice is given pursuant to section 112(2) of the **Local Government Act 1989** that on 28 October 2015 the City of Port Phillip ('Council') made an amendment to its Procedures and Protocols Manual 1 September 2013 ('Manual') to designate that Clause 54(1) of the City of Port Phillip Local Law (Community Amenity) 1 September 2013 ('Local Law') in respect to prohibiting the consumption and possession of liquor in certain circumstances apply on Tuesday 26 January 2016 from 5 pm–8 pm within the part of the municipality shown hatched and within the bold lines on the attached map and known as the St Kilda Botanical Gardens. (Attachment 1 – Australia Day Alcohol Ban Designated Area – St Kilda Botanical Gardens)



Part 15.3, Alcohol Designated Areas, is amended to include new provision (1)(e)

'Australia Day 26 January 2016 within the whole of the St Kilda Botanical Gardens between the hours of 5 pm-8 pm.'

The 'Manual' is an incorporated document by reference in the 'Local Law'.

A copy of the Local Law and the incorporated documents is available from Council Offices or from Council's website at www.portphillip.vic.gov.au

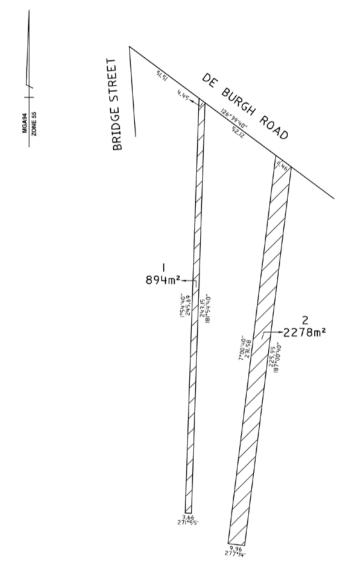
TRACEY SLATTER Chief Executive Officer

GREATER GEELONG CITY COUNCIL

Road Discontinuance

Pursuant to section 206 and Schedule 10, Clause 3 of the **Local Government Act 1989**, the Chief Executive Officer of Greater Geelong City Council, under powers delegated by the Council by resolution dated 12 February 2013, has formed the opinion that Bay Street, Drysdale, and the unnamed laneway located to its west, both of which are shown by hatching on the diagram below, are not reasonably required for public use.

Once discontinued, the roads will be transferred to an adjoining land owner.



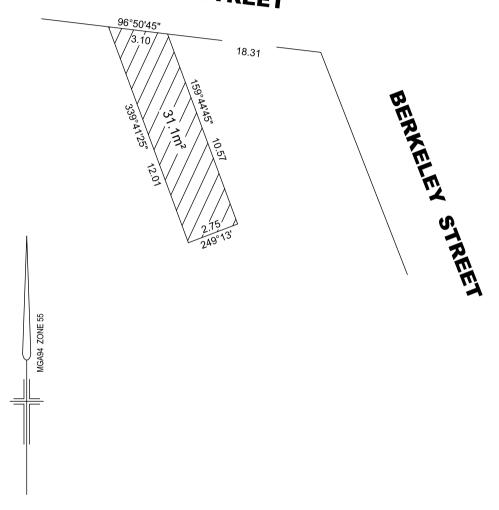
KELVIN SPILLER Chief Executive Officer

MELBOURNE CITY COUNCIL

Public Highway Declaration

Pursuant to section 204(1) of the **Local Government Act 1989** (Act), the Melbourne City Council declares the road shown hatched on the plan hereunder as a public highway for the purposes of the Act.

PELHAM STREET





AMENDMENT OF AN INCORPORATED DOCUMENT (SIGNIFICANT TREE STUDY)

Notice is given pursuant to section 112(2) of the **Local Government Act 1989** that on 12 October 2015 the Services Special Committee of the Boroondara City Council ('Council') resolved to authorise an amendment to the Significant Tree Study incorporated into the City of Boroondara Tree Protection Local Law. The amendment inserts Schedule 1 into the Significant Tree Study, containing 133 additional trees identified as significant trees.

Copies of the Significant Tree Study, including Schedule 1, are available for inspection on Council's website and at the Council Offices, 8 Inglesby Road, Camberwell.

PHILLIP STORER Chief Executive Officer



Alpine Shire

Planning and Environment Act 1987 ALPINE PLANNING SCHEME

Notice of the Preparation of an Amendment Amendment C39

The Alpine Shire Council has prepared Amendment C39 to the Alpine Planning Scheme.

The land affected by the Amendment is the Alpine Shire Council municipal area.

The Amendment proposes to revise the Alpine Planning Scheme Local Planning Policy Framework (LPPF), updating the framework to reflect current strategic directions for land use and implementing the 'Alpine Shire Rural Land Strategy, Alpine Shire Council, 2015'.

The Amendment replaces the current LPPF with a new LPPF by:

 replacing the existing Municipal Strategic Statement (Clauses 21.01 to 21.05, inclusive);

- replacing existing local planning policies (Clauses 22.01 to 22.02, inclusive); and
- inserting:
 - Clause 21.06, Infrastructure;
 - Clause 21.07, Local areas:
 - Clause 21.08, Reference documents;
 - Clause 22.03, Economic activity;
 - Clause 22.04, Infrastructure.

You may inspect the Amendment, any documents that support the Amendment and the explanatory report about the Amendment, free of charge, at the following locations: during office hours, at the office of the planning authority, Alpine Shire Council, Bright Office, 2 Churchill Avenue, Bright, Victoria 3741; Mount Beauty Service Centre, 61 Lakeside Avenue, Mount Beauty, Victoria 3699; Myrtleford Service Centre, 14 O'Donnell Avenue, Myrtleford, Victoria 3737; and at the Department of Environment, Land, Water and Planning website, www.delwp.vic.gov.au/public-inspection

Any person who may be affected by the Amendment may make a submission to the planning authority about the Amendment. Submissions must be made in writing giving the submitter's name and contact address, clearly stating the grounds on which the Amendment is supported or opposed and indicating what changes (if any) the submitter wishes to make.

Name and contact details of submitters are required for council to consider submissions and to notify such persons of the opportunity to attend council meetings and any public hearing held to consider submissions. The closing date for submissions is 15 January 2016. A submission must be sent to the Alpine Shire Council at either: submissions@alpineshire.vic. gov.au, or Submission C39 Amendment, Alpine Shire Council, PO Box 139, Bright, Victoria 3741.

The planning authority must make a copy of every submission available at its office for any person to inspect, free of charge, for two months after the Amendment comes into operation or lapses.

DAVE BARRY Chief Executive Officer Alpine Shire Council

Planning and Environment Act 1987

BASS COAST PLANNING SCHEME

Notice of Preparation of Amendment Amendment C142

The Bass Coast Shire Council has prepared Amendment C142 to the Bass Coast Planning Scheme.

The land affected by the Amendment is all land within Development Plan Overlay Schedule 5 (DPO-5), located in Grantville.



Bass Coast: Development Plan Overlay Schedule 5

The Amendment proposes to update the DPO-5 by removing reference to lot sizes and clarifying the requirements for a Development Plan. The lot sizes recommended within DPO-5 are inconsistent with the General Residential Zone that applies to approximately two thirds of DPO-5 land. The Amendment also proposes updating DPO-5 with policy to allow for consideration of planning permits, provided they do not prejudice the preparation and approval of a Development Plan.

You may inspect the Amendment, any documents that support the Amendment and the explanatory report about the Amendment, free of charge, at the following locations: Bass Coast Shire Council Customer Service Centres: Wonthaggi – 76 McBride Avenue, Wonthaggi; Grantville – 1504–1510 Bass Highway, Grantville; Bass Coast Shire Council website, www.basscoast.vic.gov. au; and at the Department of Environment, Land, Water and Planning website, www.delwp.vic.gov. au/public-inspection

Any person who may be affected by the Amendment may make a submission to the planning authority. Submissions must be made in writing giving the submitter's name and contact address, clearly stating the grounds on which the Amendment is supported or opposed and indicating what changes (if any) the submitter wishes to make.

Name and contact details of submitters are required for Council to consider submissions and to notify such persons of the opportunity to attend Council meetings and any public hearing held to consider submissions. The closing date for submissions is 21 December 2015. A submission must be sent to the Bass Coast Shire Council, PO Box 118, Wonthaggi 3995.

The planning authority must make a copy of every submission available at its office for any person to inspect, free of charge, until the end of the two months after the Amendment comes into operation or lapses.

Planning and Environment Act 1987

MACEDON RANGES PLANNING SCHEME

Notice of the Preparation of an Amendment

Amendment C110

Macedon Ranges Shire Council has prepared Amendment C110 to the Macedon Ranges Planning Scheme.

The Amendment affects land in the Rural Living Zone where Schedules 1, 2, 3 and 5 apply and land in the Farming Zone bound by Kyneton–Springhill Road, Harpers Lane, Lauriston Reservoir Road and Harts Lane.

The Amendment implements key aspects of the 'In the Rural Living Zone Strategy, September 2015' (the Strategy) by amending the Municipal Strategic Statement, rezoning land, applying overlays, deleting overlay controls and amending schedules to the Rural Living Zone. The key objective of the Strategy is to provide for a finite 30 years' supply of rural living zoned land across the Shire.

The Amendment proposes to amend the schedules to the Rural Living Zone in selected locations to provide additional lots and apply the Development Plan Overlay to selected locations where additional controls are required to achieve a master-planned outcome. More specifically the Amendment proposes to:

- amend the existing Municipal Strategic Statement (MSS) at Clauses 21.02, 21.03, 21.04, 21.09, 21.13 and 22.02 to implement the findings and recommendations of the In the Rural Living Zone strategy;
- amend Schedules 1, 2 and 5 to Clause 35.03 Rural Living Zone to include minimum setback requirements;
- amend Schedule 3 to Clause 35.03 Rural Living Zone to reduce the minimum lot size from 8 hectares to 4 hectares and include minimum setback requirements;
- rezone land from Rural Living Zone 1 (RLZ1) to Rural Living Zone 3 (RLZ3) for an area south
 of Couangalt Road, Gisborne South;
- rezone land from Rural Living Zone 5 (RLZ5) to Rural Living Zone 3 (RLZ3) for:
 - an area between Brooking Road and Couangalt Road west of the Calder Freeway, Gisborne and Gisborne South (Map 37, 38, 43 and 44);
 - an area on the east side of the Calder Freeway south of Dalrymple Road in Gisborne (Map 44);
 - an area south of Main Road/Kilmore Road in Gisborne and Riddells Creek (Map 37 and 38);

- rezone land from Rural Living Zone 5 (RLZ5) to Rural Living Zone 2 (RLZ2) for:
 - an area south of McGregor Road, Gisborne (Map 37);
 - an area south of Kilmore Road, Gisborne (Map 37);
- rezone land from Rural Living Zone 1 (RLZ1) to Rural Living Zone 2 (RLZ2) for an area north of Ochiltrees Road, Romsey (Map 18 and 29);
- rezone land from Farming Zone (FZ) to Rural Living Zone 2 (RLZ2) for an area south of Kyneton generally bound by Kyneton–Springhill Road, Harts Lane, Lauriston Reservoir Road and Harpers Lane in Kyneton (Map 12 and 13);
- delete Design and Development Overlay Schedule 13 (DDO13) from land at 284 Kilmore Road (Map 37), 4 Campbell Road (Map 39) and 2 Cabbage Tree Lane (Map 44) in Gisborne;
- apply the Development Plan Overlay 18 (DPO18) to an area south of McGregor Road, Gisborne (Map 37);
- apply the Development Plan Overlay 19 (DPO19) to an area south of Kilmore Road, Gisborne (Map 37);
- apply the Development Plan Overlay 20 (DPO20) to an area south of Campbell Road in Gisborne and Riddells Creek (Map 37 and 38);
- apply the Development Plan Overlay 21 (DPO21) to an area north of Ochiltrees Road, Romsey (Map 18 and 29); and
- apply the Development Plan Overlay 22 (DPO22) to an area south of Kyneton generally bound by Kyneton–Springhill Road, Harts Lane, Lauriston Reservoir Road and Harpers Lane in Kyneton (Map 12 and 13).

You may inspect the Amendment, any documents that support the Amendment and the explanatory report about the Amendment, free of charge, during office hours at the following offices of the planning authority: Kyneton Administration Centre, 129 Mollison Street, Kyneton; Gisborne Administration Centre, 40 Robertson Street, Gisborne; Woodend Library, corner of Forest and High Streets, Woodend; Romsey Service Centre, 96–100 Main Street, Romsey; and online at mrsc.vic. gov.au/amendmentc110 or www.delwp.vic.gov.au/public-inspection

Any person who may be affected by the Amendment may make a submission to the planning authority about the Amendment. Submissions must be made in writing giving the submitter's name and contact address, clearly stating the grounds on which the Amendment is supported or opposed and indicating what changes (if any) the submitter wishes to make.

Name and contact details of submitters are required for council to consider submissions and to notify such persons of the opportunity to attend council meetings and any public hearing held to consider submissions.

The closing date for submissions is Wednesday 23 December 2015. A submission must be sent to Strategic Planning and Environment, Macedon Ranges Shire Council, PO Box 151, Kyneton, Victoria 3444, or emailed to mrsc@mrsc.vic.gov.au

The planning authority must make a copy of every submission available at its office for any person to inspect, free of charge, until the end of the two months after the Amendment comes into operation or lapses.

PETER JOHNSTON Chief Executive Officer Macedon Ranges Shire Council

Planning and Environment Act 1987

MORNINGTON PENINSULA PLANNING SCHEME

Notice of the Preparation of an Amendment Amendment C189

The Mornington Peninsula Shire Council has prepared Amendment C189 to the Mornington Peninsula Planning Scheme.

The land affected by the Amendment is described in the following table.

The Amendment proposes to make changes as described in the following table.

Land Affected	Amendment Proposal
Beleura Hill Neighbourhood Character Study Area, Mornington as generally bound by The Esplanade, John Rowell Lane but also including 1–5 John Rowell Lane, Tallis Drive, Shandon Street, a walkway and Tanti Creek.	Inserts Beleura Hill Design Guidelines, April 2015 as a new reference document in Clause 21.12. Inserts a new Design and Development Overlay, Schedule 24 – (Beleura Hill, Mornington) and applies it to the Beleura Hill area in Mornington and deletes the Design and Development Overlay, Schedule 1 (DDO1). Rectifies an anomaly in the boundary of the Design and Development Overlay Schedule 3 (DDO3) and the DDO1 so that the DDO3 applies to the whole of the land
	at 1–5 John Rowell Lane.
Birdrock/Clarkes Avenues precinct, Mount Martha including: • 7 to 41 Birdrock Avenue • Land on the west side of Osborne Drive inclusive of 113 to 163 Osborne Drive • 8 to 40 Shanns Avenue • All land in Azure Place and Jeannine Court • 2, 4 and 6 Finch Street • 4 to 40 Morrisons Street • Land on the north side of Clarkes Avenue inclusive of 3 to 35 Clarkes Avenue.	Inserts Mornington Peninsula Investigation Areas Study Mount Martha Discussion Paper (Hansen Pty Ltd and Mornington Peninsula Shire Council, May 2015) as a new reference document in Clause 21.12. Replaces the Design and Development Overlay, Schedule 1 (DDO1) Township Design with the Design and Development Overlay, Schedule 2 (DDO2) Bayside and Village Design.

You may inspect the Amendment, any documents that support the Amendment and the explanatory report about the Amendment, free of charge, at the following locations: during office hours, at the offices of the planning authority, Mornington Peninsula Shire Council: 21 Marine Parade, Hastings; 2 Queen Street, Mornington; and 90 Besgrove Street, Rosebud; on the Shire's website: www.mornpen.vic.gov.au; and at the Department of Environment, Land, Water and Planning website, www.delwp.vic.gov.au/public-inspection

Any person who may be affected by the Amendment may make a submission to the planning authority about the Amendment. Submissions must be made in writing giving the submitter's name and contact address, clearly stating the grounds on which the Amendment is supported or opposed and indicating what changes (if any) the submitter wishes to make.

Name and contact details of submitters are required for Council to consider submissions and to notify such persons of the opportunity to attend Council meetings and any public hearing held to consider submissions. The closing date for submissions is 15 January 2016. A submission must be sent to the Manager Strategic Planning, Mornington Peninsula Shire, Private Bag 1000, Rosebud, Victoria 3939

The planning authority must make a copy of every submission available at its office for any person to inspect, free of charge, until the end of two months after the Amendment comes into operation or lapses.

ALLAN COWLEY Manager Strategic Planning Mornington Peninsula Shire

Planning and Environment Act 1987

MITCHELL PLANNING SCHEME WHITTLESEA PLANNING SCHEME

Notice of the Preparation of an Amendment

Amendment GC28

The Growth Areas Authority (now known as the Metropolitan Planning Authority or MPA) has prepared Amendment GC28 to the Mitchell Planning Scheme and the Whittlesea Planning Scheme.

The Amendment applies to approximately 1,785.65 hectares of land in the City of Whittlesea and Shire of Mitchell, including Donnybrook, Woodstock and Beveridge. This relates to:

- land to the east of the North Eastern Railway line;
- land west of Merriang Road:
- land to the south of the proposed outer ring road;
- land immediately to the south of Donnybrook Road (PAO in favour of VicRoads); and
- land at 945 Epping Road, Woodstock (PAO in favour of Melbourne Water).

In the Mitchell Planning Scheme, the Amendment proposes to rezone the land for urban development as described in a new Precinct Structure Plan (PSP) including:

- use of the land for the purposes of residential neighbourhoods and retail facilities; and
- creation of open spaces such as parks and sports reserves, drainage corridors, setting aside a conservation area along Merri Creek, and protecting and offsetting (where appropriate) of native vegetation throughout the precinct.

In the Whittlesea Planning Scheme, the Amendment proposes to rezone the land for urban development as described in a new Precinct Structure Plan (PSP) including:

- use of the land for numerous residential neighbourhoods and local retail centres, land made available for up to six government schools and four non-government schools;
- creation of open spaces for the purposes of parklands, sports reserves, drainage corridors and setting aside conservation areas along Merri and Darebin Creeks and preservation of Hayes Hill as parkland;
- extension of the arterial road network; and
- protection and offsetting (where appropriate) of native vegetation throughout the precinct, conservation of properties with identified heritage value and sensitively integrate urban interfaces to historic and natural assets.

This precinct will ultimately support a residential community of approximately 16,400 dwellings, a projected population of approximately 46,000 and deliver approximately 3,000 local jobs.

The Amendment anticipates the preparation of an Infrastructure Contributions Plan (ICP) by identifying the infrastructure needed to develop the precinct, including arterial roads and transport infrastructure, open space and community facilities.

You may inspect the Amendment, any documents that support the Amendment and the explanatory report regarding the Amendment, free of charge, at the following locations: during office hours (9.00 am–5.30 pm, Monday–Friday), at the office of the planning authority, Metropolitan Planning Authority, Level 25, 35 Collins Street, Melbourne, or at any time on the MPA website, http://www.mpa.vic.gov.au/planning-activities/greenfields-planning/planning-scheme-amendments/; during office hours, at the offices of Mitchell Shire Council, Shire of Mitchell Municipal Offices, at either 113 High Street, Broadford 3658, or 4A and 4B, 61 High Street, Wallan 3756; during office hours, at the office of Whittlesea Shire Council, City of Whittlesea Municipal Offices, 25 Ferres Boulevard, South Morang 3752; at the Community Information Session on Tuesday 24 November 2015, from 4 pm–8 pm at the Wollert Hall, Council Recreation Reserve, 525 Epping Road, Wollert; and at any time at the Department of Environment, Land, Water and Planning website, www.delwp.vic.gov. au/public-inspection

Any person may make a submission to the planning authority about the Amendment in writing to Metropolitan Planning Authority, Level 25, 35 Collins Street, Melbourne, Victoria 3000, or via email to amendments@mpa.vic.gov.au. The closing date for submissions is Monday 21 December 2015.

The MPA must make a copy of every submission available at its office for any person to inspect, during office hours, free of charge, until the end of two months after the Amendment comes into operation or lapses.

PETER SEAMER Chief Executive Officer Metropolitan Planning Authority

Planning and Environment Act 1987

WHITEHORSE PLANNING SCHEME

Notice of Preparation of Amendment

Amendment C182

The Whitehorse City Council has prepared Amendment C182 to the Whitehorse Planning Scheme.

The land affected by the Amendment is 217 and 219–223 Burwood Highway, Burwood East.

The Amendment proposes to rezone the land from the Residential Growth Zone to the Mixed Use Zone and apply an Environmental Audit Overlay.

You may inspect the Amendment, any documents that support the Amendment and the explanatory report about the Amendment, free of charge, at the following locations: during office hours, at the office of the planning authority, Whitehorse City Council, 379 Whitehorse Road, Nunawading; during opening hours at Whitehorse City Council Service Centres at Box Hill and Forest Hill and libraries in the City of Whitehorse at Blackburn, Box Hill, Nunawading and Vermont South; on Whitehorse City Council's website at: www.whitehorse.vic.gov.au/Planning-Scheme-Amendments.html; or on the Department of Environment, Land, Water and Planning website, www.delwp.vic.gov.au/public-inspection

Any person who may be affected by the Amendment may make a submission to the planning authority. Submissions must be made in writing giving the submitter's name and contact address, clearly stating the grounds on which the Amendment is supported or opposed and indicating what changes (if any) the submitter wishes to make.

Name and contact details of submitters are required for Council to consider submissions and to notify such persons of the opportunity to attend Council meetings and any public hearing held to consider submissions. In accordance with the **Planning and Environment Act 1987**, Council must make available for inspection a copy of any submissions made.

The closing date for submissions is Monday 21 December 2015. A submission must be sent to Vanessa Mogg, Strategic Planner, Whitehorse City Council, Locked Bag 2, Nunawading DC, Victoria 3131, or email to strategic.planning@whitehorse.vic.gov.au

The following panel hearing dates have been set for this Amendment:

- directions hearing: week commencing 21 March 2016.
- panel hearing: week commencing 18 April 2016

JEFF GREEN General Manager City Development Whitehorse City Council

Creditors, next-of-kin and others having claims against the estate of any of the undermentioned deceased persons are required to send particulars of their claims to State Trustees Limited, ABN 68 064 593 148, of 1 McNab Avenue, Footscray, Victoria 3011, the personal representative, on or before 20 January 2016, after which date State Trustees Limited may convey or distribute the assets, having regard only to the claims of which State Trustees Limited then has notice.

- BUTLER, Graham Neville, late of Cardinal Knox Village, 69 Langhorne Street, Dandenong, Victoria, deceased, who died on 6 October 2015.
- CURTIS, Frederick Henry, late of Salisbury House, 5–9 Salisbury Road, Beaconsfield Upper, Victoria, deceased, who died on 14 August 2015.
- DANIEL, Baldwin Jeevavasagar, late of Room 97, Noble Manor, 33 Frank Street, Noble Park, Victoria, deceased, who died on 3 May 2015.

- DIXON, Kenneth, late of Ron Conn Nursing Home, 33 Westminster Drive, Avondale Heights, Victoria, deceased, who died on 12 September 2015.
- HENHAM, Geoffrey Garth Lionel, late of Unit 2, 19 Stuart Avenue, Hampton Park, Victoria, deceased, who died on 20 April 2014.
- SKINNER, Brian, late of Ardeer House Nursing Home, 30 North Street, Ardeer, Victoria, deceased, who died on 27 June 2015.
- STEBBING, Gregory, late of Room 11, 94 Langhorne Street, Dandenong, Victoria, deceased, who died on 5 June 2015.
- VINCENT, Malcolm, late of Australian Community Support (ACSO), 327–337 Williamstown Road, Yarraville, Victoria, deceased, who died on 29 September 2015.

Dated 11 November 2015

STEWART MacLEOD Manager

Creditors, next-of-kin and others having claims against the estate of any of the undermentioned deceased persons are required to send particulars of their claims to State Trustees Limited, ABN 68 064 593 148, of 1 McNab Avenue, Footscray, Victoria 3011, the personal representative, on or before 25 January 2016, after which date State Trustees Limited may convey or distribute the assets, having regard only to the claims of which State Trustees Limited then has notice.

- JACKSON, Gwenneth Elaine, late of Aberdeen Aged Care, 1 Aberdeen Street, Reservoir, Victoria 3073, retired, deceased, who died on 7 September 2015.
- PETERS, Dieter, late of Martin Luther Aged Care, 67 Mount View Road, The Basin, Victoria 3154, deceased, who died on 8 July 2015.
- SURKIC, Frank, late of Rosanna Views Nursing Home, 269–271 Lower Plenty Road, Rosanna, Victoria 3084, deceased, who died on 10 April 2015.

Dated 16 November 2015

STEWART MacLEOD Manager

Electoral Act 2002

DE-REGISTRATION OF POLITICAL PARTY

In accordance with section 56(7) of the **Electoral Act 2002**, the Family First Party Victoria Inc. is hereby de-registered.

Dated 16 November 2015

LIZ WILLIAMS Victorian Electoral Commission

Geographic Place Names Act 1998

NOTICE OF REGISTRATION OF GEOGRAPHIC NAMES

The Registrar of Geographic Names hereby gives notice of the registration of the undermentioned place names.

Road Naming:

Change Request Number	Road Name	Locality	Naming Authority and Location
88214	Challis Lane	Carlton	Melbourne City Council The road traverses west from Waterloo Street.
88647	Dangerfield Lane	North Melbourne	Melbourne City Council The road traverses south from Purcell Street.

Feature Naming:

Change Request Number	Place Name	Naming Authority and Location
89341	Julia Gillard Library Tarneit	Wyndham City Council Located at 150 Sunset Views Boulevard, Tarneit. For further details see map at www.delwp.vic.gov.au

Office of Geographic Names Land Victoria 570 Bourke Street Melbourne 3000

> JOHN E. TULLOCH Registrar of Geographic Names

Local Government Act 1989

SCHEDULE 11 CLAUSE 4

Designation of Tow Away Areas

2015 Pramac Australian Motorcycle Grand Prix

2015 V8 Supercars - Phillip Island Super Sprint

Clause 4 Schedule 11 to the **Local Government Act 1989** provide Councils with the power to tow away and impound vehicles which are causing an unlawful obstruction or are unlawfully parked or left standing in an area designated by the Minister, and to charge the owner of the vehicle a fee up to the amount of the fee set for the purposes of clause 3(1)(c).

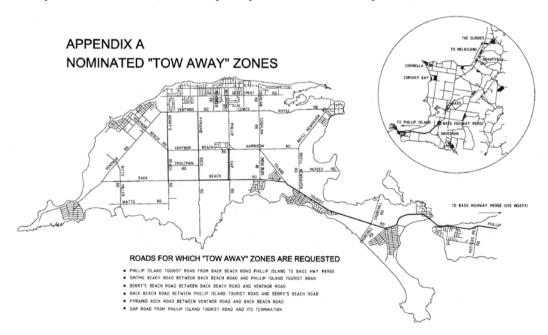
For the purpose of these provisions, I, Hon. Luke Donnellan, Minister for Roads and Road Safety, designate the areas contained in the reservations of the roads listed in the following as tow away areas.

THE SCHEDULE

A list of all the roads, streets and lanes included in this designation of tow away areas within the Shire of Bass Coast is detailed below.

- Phillip Island Tourist Road from Back Beach Road, Phillip Island to Bass Highway, Merge;
- Smiths Beach Road between Back Beach Road and Phillip Island Tourist Road;
- Berry's Beach Road between Back Beach Road and Ventnor Road;
- Back Beach Road between Phillip Island Tourist Road and Berry's Beach Road;
- Pyramid Rock Road between Ventnor Road and Back Beach Road; and
- Gap Road from Phillip Island Road and its termination.

The tow away areas listed above are to operate from 12.01 am on Friday 16 October 2015 to 11.59 pm on Sunday 18 October 2015; and 12.01 am on Friday 20 November 2015 to 11.59 pm on Sunday 22 November 2015, 24 hours per day on both sides of every street, road and lane.



Dated 12 August 2015

HON. LUKE DONNELLAN MP Minister for Roads and Road Safety

Marine Safety Act 2010

Section 208(2)

NOTICE OF BOATING ACTIVITY EXCLUSION ZONE

I, Graeme Davis, District Manager Port Phillip Western Port, Melbourne Region, as delegate of Parks Victoria, the waterway manager for the Local Ports of Port Phillip and Western Port, hereby give notice under section 208(2) of the **Marine Safety Act 2010** that persons and vessels not associated with the respective 2015–16 Life Saving Victoria Carnivals are prohibited from entering and remaining in the waters marked on land by signs and flags and extending approximately 400 metres off shore adjacent to the Life Saving Clubs detailed in Table 1.

The exclusion zones have effect for the dates, times, locations and events specified in Table 1 below.

Start End Date Day **Event Name** Location* Backup* Time Time 21 Nov 2015 Victorian Endurance 10.00 17.00 Sat Half Moon Bay N/A Championships **SLSC** 12 Dec 2015 Junior State Mount Martha Point Leo 06 30 16 00 Sat Carnival #1 LSC 16 Jan 2016 VSRL Surf Boat Sat Sandridge LSC N/A 06.30 16.00 Series #1 Elwood LSC 24 Jan 2016 Sun Junior State N/A 06.30 16.00 Carnival #3 30 Jan 2016 Sat Metro Regional Elwood LSC N/A 06.30 16.00 Qualifier 30 Jan 2016 Point Leo SLSC 06.30 Sat Eastern/Peninsula Mount Martha 16.00 Regional Qualifier 31 Jan 2016 Sun Summer Surf Point Leo SLSC Mount Martha 06.30 16.00 Series #4

Table 1: 2015/16 Life Saving Victoria Carnivals

Mordialloc LSC

N/A

Dated 19 November 2015

Wed

School Surf League

24 Feb 2016

BY ORDER OF PARKS VICTORIA

06.30

16.00

^{*}Exclusion zones will be located immediately adjacent to the Life Saving Clubs and will be clearly marked on shore and in the water by flags and buoys

Marine Safety Act 2010

Section 208(2)

NOTICE OF BOATING ACTIVITY EXCLUSION ZONE

I, David Jackson, Manager Recreation and Land, of Goulburn–Murray Water, as the declared waterway manager for Lake Hume, hereby give notice under section 208(2) of the **Marine Safety Act 2010** that all persons and vessels not participating in the Country ACT Ski Racing Point Score #3 Event on 28–29 November 2015 are prohibited from entering and remaining in the waters at Lake Hume, bounded by buoys, south of Bethanga Bridge and adjacent to the Hume Boat Club at Bellbridge.

The exclusion zone has effect from 8.00 am to 6.00 pm Saturday 28 November 2015 and 8.00 am to 6.00 pm Sunday 29 November 2015.

Dated 16 November 2015

DAVID JACKSON Manager Recreation and Land Goulburn–Murray Water

Marine Safety Act 2010

Section 208(2)

NOTICE OF ACTIVITY EXCLUSION ZONE

In accordance with section 208(2) of the **Marine Safety Act 2010**, Parks Victoria (the waterway manager for the Yarra River upstream of the port waters of the Port of Melbourne) gives notice that the waters of the Yarra River between a diagonal line from the downstream edge of the VRA landing to the upstream edge of Federation Wharf and the upstream edge of Monash Freeway Bridge are prohibited to all persons and vessels not registered to take part in The Melbourne Head Rowing Regatta 2015.

The exclusion zone takes effect between 7.00 am and 2.30 pm on Saturday 21 November 2015. Dated 19 November 2015

BY ORDER OF PARKS VICTORIA

Marine Safety Act 2010

Section 208(2)

NOTICE OF BOATING ACTIVITY EXCLUSION ZONE

I, Graeme Davis, District Manager Port Phillip Western Port, as delegate of Parks Victoria, the waterway manager for the Patterson River upstream of Nepean Highway Bridge to Eumemmering Creek, hereby give notice under section 208(2) of the **Marine Safety Act 2010** that all persons and vessels not participating in the Haileybury Rowing Camps on 5–6 December 2015 and 20–21 January 2016 are prohibited from entering and remaining in the waters of the National Water Sport Centre.

The exclusion zone has effect from from 7.00 am to 5.00 pm on 5–6 December 2015 and from 7.00 am to 4.00 pm on 20–21 January 2016.

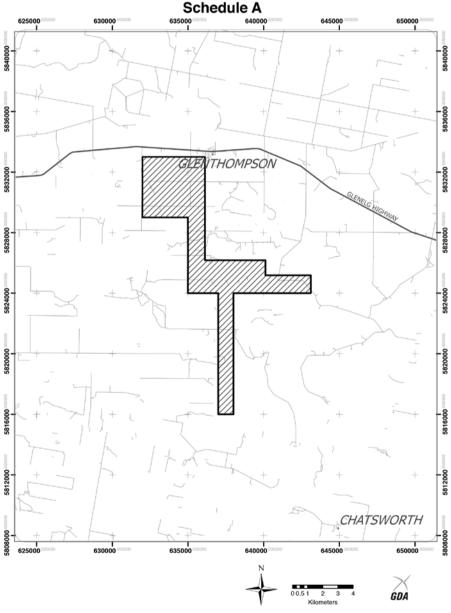
Dated 19 November 2015

BY ORDER OF PARKS VICTORIA

Mineral Resources (Sustainable Development) Act 1990

EXEMPTION OF LAND FROM AN EXPLORATION, MINING, RETENTION OR PROSPECTING LICENCE

I, Ross McGowan, Executive Director, Earth Resources Regulation, pursuant to section 7 of the **Mineral Resources (Sustainable Development) Act 1990** and under delegation of the Minister for Energy and Resources, hereby exempt all that land situated within the boundaries of hatched area on attached Schedule A.



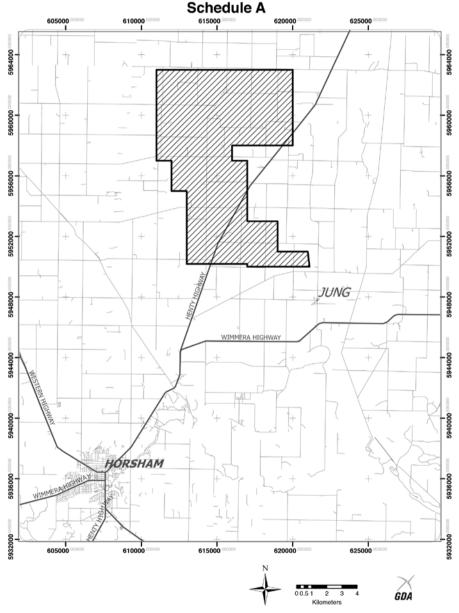
Dated 27 October 2015

ROSS McGOWAN Executive Director, Earth Resources Regulation

Mineral Resources (Sustainable Development) Act 1990

EXEMPTION OF LAND FROM AN EXPLORATION, MINING, RETENTION OR PROSPECTING LICENCE

I, Ross McGowan, Executive Director, Earth Resources Regulation, pursuant to section 7 of the **Mineral Resources (Sustainable Development) Act 1990** and under delegation of the Minister for Energy and Resources, hereby exempt all that land situated within the boundaries of hatched area on attached Schedule A.



Dated 27 October 2015

Mineral Resources (Sustainable Development) Act 1990

EXEMPTION OF LAND FROM AN EXPLORATION, MINING, RETENTION OR PROSPECTING LICENCE

I, David Boothroyd, Manager Earth Resources Tenements, pursuant to section 7 of the **Mineral Resources** (Sustainable Development) Act 1990 and under delegation from the Minister for Energy and Resources hereby exempt all that Crown land situated within the boundaries of exploration application EL006212 from being subject to a licence under the **Mineral Resources** (Sustainable Development) Act 1990.

Dated 13 November 2015

DAVID BOOTHROYD Manager Earth Resources Tenements Delegate of the Minister

Mineral Resources (Sustainable Development) Act 1990

EXEMPTION OF LAND FROM AN EXPLORATION, MINING, RETENTION OR PROSPECTING LICENCE

I, David Boothroyd, Manager Earth Resources Tenements, pursuant to section 7 of the **Mineral Resources** (Sustainable Development) Act 1990 and under delegation from the Minister for Energy and Resources hereby exempt all that Crown land situated within the boundaries of exploration application EL006213 from being subject to a licence under the **Mineral Resources** (Sustainable Development) Act 1990.

Dated 16 November 2015

DAVID BOOTHROYD Manager Earth Resources Tenements Delegate of the Minister

Occupational Health and Safety Act 2004

OCCUPATIONAL HEALTH AND SAFETY REGULATIONS 2007

Exemption

This exemption from compliance with a provision of the Occupational Health and Safety Regulations 2007 (the OHS Regulations) is granted by the Victorian WorkCover Authority under regulation 7.2.2 of the OHS Regulations, in the form required by regulation 7.2.9:

The following employer in relation to all workplaces or undertakings in which the employer engages in the State of Victoria is exempted from compliance with regulation 3.6.2 of the OHS Regulations, which prohibits employers from allowing employees to do any high risk work unless the employee holds an appropriate high risk work licence under Part 6.1 (Licences) of the OHS Regulations.

Exempt employer

Employer	ABN
Heritage Glass Products (Aust.) Pty Ltd	62 115 622 289

High risk work that may be performed by the exempt employer

Operation of a Riebsamen Glasboy 033 (Glasboy 033) that the employer seeks to have operated by a person who does not hold a high risk work licence for the licence class of slewing mobile crane operation licence (up to 20 tonnes) in Part 2 of Schedule 3 of the OHS Regulations.

Conditions

In accordance with regulations 7.2.5 and 7.2.8 of the OHS Regulations the following conditions are imposed in granting the exemption which must be observed and apply to all work:

- The operator of the Glasboy 033 must hold a valid vehicle loading crane high risk work licence:
- 2. The operator must have been provided with specific training in the use, including operation, inspection and maintenance, of the Glasboy 033 in accordance with the manufacturer's operational manual provided by Maschinenbau Riebsamen GmbH;
- 3. The operator must have been provided with specific training in regard to the document titled 'Heritage Glass Products, Riebsamen Glassboy 033, Operational Training, Installing Glass using Glassboy 33' (the employer training):
- 4. Upon successful completion of training, the operator must have been assessed and deemed competent by Heritage Glass Products (Aust.) Pty Ltd in the use of the Glasboy 033 in accordance with the manufacturer's operational manual and employer training;
- 5. On an annual basis, the operator must be reassessed and deemed competent by Heritage Glass Products (Aust.) Pty Ltd in the use of the Glasboy 033 in accordance with the manufacturer's operational manual and employer training;
- 6. The operator must operate the Glasboy 033 in accordance with the manufacturer's operational manual and employer training for the purpose of lifting glass panels with a 600 kg glass handling attachment from a handling stillage/A-frame and placing the glass panels into a window frame of a building or structure, or other designated location; and
- 7. The employer, Heritage Glass Products (Aust.) Pty Ltd, must maintain documented records of all employees trained and deemed competent in the use of the Glasboy 033 that includes the operator names, dates of competency assessment/reassessment and attainment and the name of the Heritage Glass Products Australia (Aust.) Pty Ltd employees who conducted the operator assessments.

In accordance with regulation 7.2.5 of the OHS Regulations, the Victorian WorkCover Authority is satisfied that, provided the above conditions are met, the work that is the subject of this exemption can be performed as safely by an employee who does not hold an appropriate high risk work licence as it could be performed by an employee who holds such a licence.

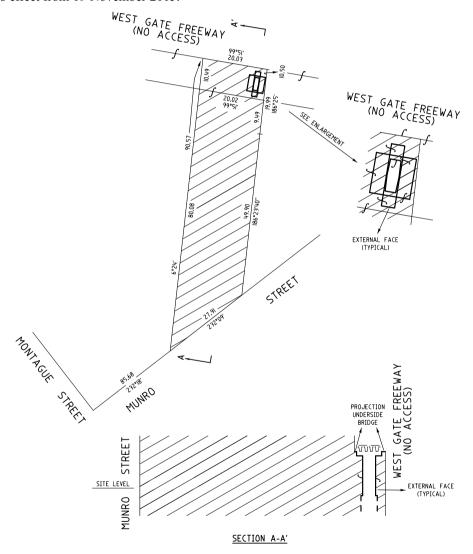
This exemption starts from the date of publication of this notice in the Government Gazette.

ANITA AIEZZA
Director, Specialist Services
for and on behalf of the Victorian WorkCover Authority

Project Development and Construction Management Act 1994

NOTICE OF DECISION TO CLOSE FORD STREET, SOUTHBANK CITY OF PORT PHILLIP

As required by section 24(1) of the **Project Development and Construction Management Act 1994** ('the Act'), notice is hereby given that the Secretary to the Department of Economic Development, Jobs, Transport and Resources, being the facilitating agency for the Melbourne Convention Centre Development Project, a nominated project for the purposes of the Act, has decided, under section 23(1)(a) of the Act, to close the part of Ford Street, Southbank, City of Port Phillip, marked hatched on the plan below. In accordance with section 24(1) of the Act, this decision takes effect from 19 November 2015.



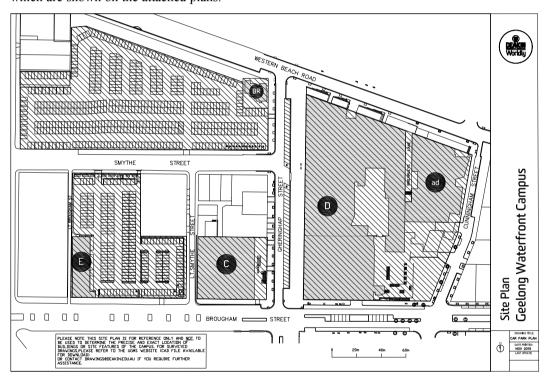
Dated 12 November 2015

Secretary to the Department of Economic Development Jobs, Transport and Resources

Road Safety Act 1986

ORDER UNDER SECTION 98 **ROAD SAFETY ACT 1986**EXTENDING PROVISIONS TO CAR PARK DEAKIN UNIVERSITY GEELONG WATERFRONT CAMPUS

- I, Mark Koliba, Regional Director, VicRoads South Western Region, delegate of the Minister for Transport under section 98 of the **Road Safety Act 1986** by this Order, extend the application of:
- (a) Sections 59, 64, 65, 76, 77, 85–90 and 100 of that Act; and
- (b) The Road Safety Road Rules 2009; and
- (c) Parts 8 and 9 and Schedules 6 and 7 of the Road Safety (General) Regulations 2009 to portions of the Deakin University Geelong Waterfront Campus carpark at Brougham Street, Geelong, within the City of Greater Geelong, comprising of all on-site carparks, the particulars of which are shown on the attached plans.



Dated 6 November 2015

MARK KOLIBA Regional Director VicRoads South Western Region

Road Safety Act 1986

DECLARATION UNDER SECTION 99B(4) IN RELATION TO NON-ROAD ACTIVITIES ON ROADS WITHIN THE CITY OF GREATER GEELONG FOR RUN GEELONG ON SUNDAY 22 NOVEMBER 2015

1 Purpose

The purpose of this Declaration is to exempt participants in the Run Geelong from specified provisions of the **Road Safety Act 1986** and regulations under that Act with respect to the Event, which is a non-road activity to be conducted on roads listed in Table 2 on Sunday 22 November 2015.

2 Authorising provision

This notice is made under section 99B(4) of the **Road Safety Act 1986**. Section 99B(4) provides that the Minister may, on the application of a person proposing to conduct a non-road activity on a highway, by notice published in the Government Gazette, declare that specified provisions of the **Road Safety Act 1986** and of the regulations made under that Act do not apply with respect to the non-road activity specified in the notice during the period specified in the notice.

3 Commencement

This notice takes effect on Sunday 22 November 2015 at 8.00 am, once declared closed by Victoria Police.

4 Expiry

This notice expires on Sunday 22 November 2015 at 12.30 pm, or once the road opened.

5 Definitions

In this notice, unless the context or subject matter otherwise requires –

- a) 'Event' means the Run Geelong, to be held on 22 November 2015; and
- b) 'Participants' means participants in the Event, including officers, members and authorised agents of Rapid Ascent, whose presence is reasonably required to ensure the safe conduct of the Event.

6 Declaration

I, Michael McCarthy as delegate of the Minister for Roads, under section 99B(4) of the **Road Safety Act 1986**, declare that the provisions of the **Road Safety Act 1986** and regulations specified in Table 1 do not apply to Participants engaged in activities forming part of the Event on the highway specified in column 1 of Table 2 on the date and during the period specified in column 2 of Table 2.

Table 1

Provisions of the Road Safety Act 1986 and regulations under that Act that do not apply to participants in the Event

Road Safety Road Rules 2009

Rule 230	Crossing a road – General	
Rule 231	Crossing a road at pedestrian lights	
Rule 232	Crossing a road at traffic lights	
Rule 238	Pedestrians travelling along a road (except in or on a wheeled recreational device or toy)	

Table 2

Column 1 Highway	Column 2 Date and time	
Western Beach Road between Moorabool Street and The Esplanade South	Sunday 22 November 2015 between 8.00 am and	
The Esplanade South between Western Beach Road and Mercer Street	12.30 pm	
Gheringhap Street between Western Beach Road and Brougham Street		
Mercer Street (southbound) between The Esplanade South and Brougham Street		
Brougham Street between Mercer Street and Bellarine Street		
Bellarine Street between Eastern Beach Road and Ryrie Street		
Eastern Beach Road between Moorabool Street and Garden Street		
Geelong–Portarlington Road (Ryrie Street) between Bellarine Street and Garden Street (eastbound)		
Geelong–Portarlington Road (Ryrie Street) between Garden Street and Humble Street (east and westbound)		
Hearne Parade between Eastern Beach Road and Limeburners Boat Ramp Entrance		
Eastern Park Circuit between Limeburners Boat Ramp Entrance and Eastern Beach Road		
Upper Hearne Parade (Car Park) between Eastern Park Circuit and Hearne Parade		
Garden Street between Eastern Beach Road and Geelong–Portarlington Road (Ryrie Street)		

Dated 16 November 2015

MICHAEL McCARTHY
Executive Director
Roads Corporation
Delegate of the Minister for Roads

Road Safety Act 1986

DECLARATION UNDER SECTION 99B(4) IN RELATION TO NON-ROAD ACTIVITIES IN BALLARAT FOR THE IRONMAN 70.3 BALLARAT ON SUNDAY 13 DECEMBER 2015

1 Purpose

The purpose of this Declaration is to exempt participants in the Ironman 70.3 Ballarat from specified provisions of the **Road Safety Act 1986** and regulations under that Act with respect to the Event, which is a non-road activity to be conducted on roads listed in Table 2 on Sunday 13 December 2015.

2 Authorising provision

This notice is made under section 99B(4) of the **Road Safety Act 1986**. Section 99B(4) provides that the Minister may, on the application of a person proposing to conduct a non-road activity on a highway, by notice published in the Government Gazette, declare that specified provisions of the **Road Safety Act 1986** and of the regulations made under that Act do not apply with respect to the non-road activity specified in the notice during the period specified in the notice.

3 Commencement

This notice takes effect on Sunday 13 December 2015 at 7.00 am.

4 Expiry

This notice expires on Sunday 13 December 2015 at 2.00 pm.

5 Definitions

In this notice, unless the context or subject matter otherwise requires –

- a) 'Event' means the Ironman 70.3 Ballarat, to be held on Sunday 13 December 2015;
 and
- b) 'Participants' means participants in the Event, including officers, members and authorised agents of the Event organiser, whose presence is reasonably required to ensure the safe conduct of the Event.

6 Declaration

I, Michael McCarthy, as delegate of the Minister for Roads, under section 99B(4) of the **Road Safety Act 1986** declare that the provisions of the **Road Safety Act 1986** and regulations specified in Table 1 do not apply to Participants engaged in activities forming part of the Event on the highway specified in column 1 of Table 2 on the date and during the period specified in column 2 of Table 2.

Table 1

Provisions of the Road Safety Act 1986 and regulations under that Act that do not apply to participants in the Event

Road Safety Road Rules 2009

ALL ROAD RULES

Table 2

Column 1 Highway	Column 2 Date and time
Wendouree Parade Hamilton Avenue Ballarat—Burrumbeet Road between Pleasant Street and Western Highway Russell Street between Ballarat—Burrumbeet Road and Oak Avenue Oak Avenue Cedar Drive Poplar Avenue Plane Avenue Quercus Avenue Elm Avenue Caretaker Drive Delacombe—Wendouree Road between Ballarat—Burrumbeet Road and Winter Street	Sunday 13 December 2015 between 7.00 am to 2.00 pm

Dated 6 November 2015

MICHAEL McCARTHY
Acting Executive Director Regional Operations
Roads Corporation
Delegate of the Minister for Roads

Planning and Environment Act 1987

BANYULE PLANNING SCHEME

Notice of Approval of Amendment

Amendment C73

The Minister for Planning has approved Amendment C73 to the Banyule Planning Scheme.

The Amendment comes into operation on the date this notice is published in the Government Gazette.

The Amendment:

- introduces a new Local Planning Policy at Clause 22.05 (Environmentally Sustainable Development): and
- amends the following Clauses of the Municipal Strategic Statement to reflect the introduction of Clause 22.05: Clause 21.05 (Natural Environment), Clause 21.06 (Built Environment), Clause 21.07 (Transport and Infrastructure) and Clause 21.09 (Reference Documents).

A copy of the Amendment can be inspected, free of charge, at the Department of Environment, Land, Water and Planning website at www.delwp.vic.gov.au/public-inspection and free of charge, during office hours, at the offices of Banyule City Council, Rosanna Service Centre, 44 Turnham Avenue, Rosanna; Greensborough Service Centre, 9-13 Flintoff Street, Greensborough; and Ivanhoe Service Centre, 275 Upper Heidelberg Road, Ivanhoe.

> JOHN GINIVAN Acting Executive Director Statutory Planning and Heritage Department of Environment, Land, Water and Planning

Planning and Environment Act 1987

CAMPASPE PLANNING SCHEME GANNAWARRA PLANNING SCHEME GREATER BENDIGO PLANNING SCHEME GREATER SHEPPARTON PLANNING SCHEME LODDON PLANNING SCHEME MOIRA PLANNING SCHEME SWAN HILL PLANNING SCHEME Notice of Approval of Amendment

Amendment GC35

The Minister for Planning has approved Amendment GC35 to the Campaspe, Gannawarra, Greater Bendigo, Greater Shepparton, Loddon, Moira and Swan Hill Planning Schemes.

The Amendment comes into operation on the date this notice is published in the Government Gazette.

The Amendment:

- replaces the Schedule to Clause 52.03 in the Campaspe, Gannawarra, Greater Bendigo, Greater Shepparton, Loddon, Moira and Swan Hill Planning Schemes to amend the address of the land (as appropriate) and update the title of the incorporated document to the 'Goulburn-Murray Water Connections Project Incorporated Document, August 2015'; and
- replaces the Schedule to Clause 81.01 in the Campaspe, Gannawarra, Greater Bendigo, Greater Shepparton, Loddon, Moira and Swan Hill Planning Schemes to update the title of two existing incorporated documents relating to the Goulburn-Murray Water Connections Project to 'Goulburn-Murray Water Connections Project Incorporated Document, August 2015'.

The Amendment also replaces the Schedules to Clause 66.04 and Clause 81.01 to the Campaspe, Greater Shepparton and Moira Planning Schemes to update the title of the existing earthworks incorporated document to 'Earthworks Controls in the Shire of Campaspe, City of Greater Shepparton and the Moira Shire, August 2015'. This incorporated document has been amended to exclude works forming part of the Goulburn–Murray Water Connections Project and to update references to the department names.

A copy of the Amendment can be inspected, free of charge, at the Department of Environment, Land, Water and Planning website at www.delwp.vic.gov.au/public-inspection and free of charge, during office hours, at the offices of the Campaspe Shire Council, corner of Hare and Heygarth Streets, Echuca; Gannawarra Shire Council, 47 Victoria Street, Kerang; Greater Bendigo City Council, 195–229 Lyttleton Terrace, Bendigo; Greater Shepparton City Council, 90 Welsford Street, Shepparton; Loddon Shire Council, 41 High Street, Wedderburn; Moira Shire Council, 44 Station Street, Cobram; and Swan Hill Rural City Council, 45 Splatt Street, Swan Hill.

JOHN GINIVAN
Acting Executive Director
Statutory Planning and Heritage
Department of Environment, Land, Water and Planning

Planning and Environment Act 1987

MORELAND PLANNING SCHEME

Notice of Approval of Amendment

Amendment C71

The Minister for Planning has approved Amendment C71 to the Moreland Planning Scheme.

The Amendment comes into operation on the date this notice is published in the Government Gazette.

The Amendment:

- introduces a new Local Planning Policy, Clause 22.08 Environmentally Sustainable Development;
 and
- amends the following Clauses of the Municipal Strategic Statement to reflect the introduction of Clause 22.08: Clause 21.02 (Vision) and Clause 21.03 (Strategic Framework).

A copy of the Amendment can be inspected, free of charge, at the Department of Environment, Land, Water and Planning website at www.delwp.vic.gov.au/public-inspection and free of charge, during office hours, at the offices of Moreland City Council, 90 Bell Street, Coburg.

JOHN GINIVAN
Acting Executive Director
Statutory Planning and Heritage
Department of Environment, Land, Water and Planning

Planning and Environment Act 1987

PORT PHILLIP PLANNING SCHEME

Notice of Approval of Amendment

Amendment C97

The Minister for Planning has approved Amendment C97 to the Port Phillip Planning Scheme. The Amendment comes into operation on the date this notice is published in the Government Gazette.

The Amendment:

• inserts Clause 22.13 – Environmentally Sustainable Development into the Local Planning Policy Framework of the Port Phillip Planning Scheme to introduce a policy requirement that new development achieves best practice in environmentally sustainable development; and

 amends Clause 21.03-1 Environmentally Sustainable Land Use and Development of the Municipal Strategic Statement to include reference to the new policy as a means of implementing local strategy.

A copy of the Amendment can be inspected, free of charge, at the Department of Environment, Land, Water and Planning website at www.delwp.vic.gov.au/public-inspection and free of charge, during office hours, at the offices of City of Port Phillip, St Kilda Town Hall, 99a Carlisle Street, St Kilda

JOHN GINIVAN
Acting Executive Director
Statutory Planning and Heritage
Department of Environment, Land, Water and Planning

Planning and Environment Act 1987

STONNINGTON PLANNING SCHEME

Notice of Approval of Amendment

Amendment C177

The Minister for Planning has approved Amendment C177 to the Stonnington Planning Scheme. The Amendment comes into operation on the date this notice is published in the Government Gazette.

The Amendment:

- introduces a new Local Planning Policy, Clause 22.05 Environmentally Sustainable Development;
- amends the following clauses of the Municipal Strategic Statement to reflect the introduction the new Local Policy: Clause 21.06-8 Environmentally Sustainable Development and Clause 21.07-2 Biodiversity to reflect the introduction of the new local planning policy; and
- amends Clause 22 Local Planning Policies to insert reference to the new local policy.

A copy of the Amendment can be inspected, free of charge, at the Department of Environment, Land, Water and Planning website at www.delwp.vic.gov.au/public-inspection and free of charge, during office hours, at the offices of Stonnington City Council, 180 Greville Street, Prahran.

JOHN GINIVAN
Acting Executive Director
Statutory Planning and Heritage
Department of Environment, Land, Water and Planning

Planning and Environment Act 1987

WHITEHORSE PLANNING SCHEME

Notice of Approval of Amendment

Amendment C130

The Minister for Planning has approved Amendment C130 to the Whitehorse Planning Scheme. The Amendment comes into operation on the date this notice is published in the Government Gazette.

The Amendment:

- introduces a new Local Planning Policy, Clause 22.10 Environmentally Sustainable Development;
 and
- amends the following clauses of the Municipal Strategic Statement to reflect the introduction the new Local Policy: Clause 21.05 – Environment to reflect the introduction of the new local planning policy.

A copy of the Amendment can be inspected, free of charge, at the Department of Environment, Land, Water and Planning website at www.delwp.vic.gov.au/public-inspection and free of charge, during office hours, at the offices of Whitehorse City Council, 379–397 Whitehorse Road, Nunawading.

JOHN GINIVAN
Acting Executive Director
Statutory Planning and Heritage
Department of Environment, Land, Water and Planning

Planning and Environment Act 1987

YARRA PLANNING SCHEME

Notice of Approval of Amendment Amendment C133

The Minister for Planning has approved Amendment C133 to the Yarra Planning Scheme.

The Amendment comes into operation on the date this notice is published in the Government Gazette.

The Amendment:

- introduces a new Local Planning Policy, Clause 22.17 Environmentally Sustainable Development;
 and
- amends the following clauses of the Municipal Strategic Statement to reflect the introduction of the new Local Policy: Clause 21.07 – Environmental Sustainability.

A copy of the Amendment can be inspected, free of charge, at the Department of Environment, Land, Water and Planning website at www.delwp.vic.gov.au/public-inspection and free of charge, during office hours, at the offices of Yarra City Council, 333 Bridge Road, Richmond.

JOHN GINIVAN
Acting Executive Director
Statutory Planning and Heritage
Department of Environment, Land, Water and Planning

ORDERS IN COUNCIL

Crown Land (Reserves) Act 1978

REVOCATION OF RESERVE

Order in Council

The Governor in Council under section 10 of the Crown Land (Reserves) Act 1978 revokes the following temporary reservation:

DOUTTA GALLA and JIKA JIKA – The temporary reservation by Order in Council of 7 October 2014, being numerous Crown land parcels as identified on plan LEGL.14-063 (lodged in the Central Plan Office of the Department of Environment, Land, Water and Planning), in the Parishes Doutta Galla and Jika Jika, as a site for the purposes of the East West Link (Eastern Section) Project. File reference 2019883

This Legislative Instrument is effective from the date on which it is published in the Government Gazette.

Dated 18 November 2015 Responsible Minister HON LISA NEVILLE MP Minister for Environment, Climate Change and Water

ANDREW ROBINSON Clerk of the Executive Council

SUBORDINATE LEGISLATION ACT 1994 NOTICE THAT STATUTORY RULES ARE OBTAINABLE

Notice is hereby given under section 17(3) of the **Subordinate Legislation Act 1994** that the following Statutory Rules were first obtainable from SAI Global Bookshop, 85 Buckhurst Street, South Melbourne, on the date specified:

128. Statutory Rule: Tobacco (Victorian

Health Promotion Foundation) Amendment Regulations 2015

Authorising Act: Tobacco Act 1987

Date first obtainable: 16 November 2015

Code A

PRICING FOR SPECIAL GAZETTE, PERIODICAL GAZETTE AND VICTORIAN LEGISLATION

Retail price varies according to the number of pages in each Victoria Government Special Gazette, Victoria Government Periodical Gazette and Victorian legislation. The table below sets out the prices that apply.

Price Code	No. of Pages (Including cover and blank pages)	Price*
A	1–16	\$4.00
В	17–32	\$6.00
С	33–48	\$8.20
D	49–96	\$12.90
Е	97–144	\$16.60
F	145–192	\$19.70
G	193–240	\$22.70
Н	241–288	\$24.10
I	289–352	\$27.20
J	353–416	\$31.70
K	417–480	\$36.20
L	481–544	\$42.20
M	545–608	\$48.25
N	609–672	\$53.35
О	673–736	\$60.30
P	737–820	\$66.45
#Q	821–886	\$72.25
#R	887–950	\$77.05
#S	951–1016	\$82.30
#T	1017–1080	\$87.40
#U	1081–1146	\$92.65
#V	1147–1210	\$98.10
#W	1211–1276	\$103.20
#X	1277–1340	\$108.80
#Y	1341–1406	\$113.70

Price Code	No. of Pages (Including cover and blank pages)	Price*
#Z	1407–1470	\$119.05
#ZA	1471–1536	\$124.70
#ZB	1537–1610	\$129.45
#ZC	1611–1666	\$134.90
#ZD	1667–1730	\$140.00
#ZE	1731–1796	\$145.65
#ZF	1797–1860	\$150.90
#ZG	1861–1926	\$155.85
#ZH	1927–1990	\$161.50
#ZI	1991–2056	\$166.60

^{*} All prices include GST

[#] Printed as two volumes

The Victoria Government Gazette is published by Blue Star Print with the authority of the Government Printer for the State of Victoria

© State of Victoria 2015

This publication is copyright. No part may be reproduced by any process except in accordance with the provisions of the Copyright Act.

Address all enquiries to the Government Printer for the State of Victoria
Level 2, 1 Macarthur Street
Melbourne 3002
Victoria Australia

How To Order				
Retail & Mail Sales		Victoria Government Gazette Level 5, 460 Bourke Street Melbourne 3000		
		PO Box 1957 Melbourne 3001		
		DX 106 Melbourne		
	Telephone	(03) 8523 4601		
FAX	Fax	(03) 9600 0478		
	email	gazette@bluestargroup.com.au		

Recommended Retail Price \$2.10 (includes GST)