

Victoria Government Gazette

By Authority of Victorian Government Printer

No. G 10 Thursday 12 March 2015

www.gazette.vic.gov.au

GENERAL

TABLE OF PROVISIONS

Private Advertisements The Scout Association of Australia,	
Victorian Branch	510
Dissolution of Partnership Iseemyluggage	510
Estates of Deceased Persons	
Alan Wainwright J. Okno & Co.	510
Beck Legal	510
Bediaga Xavier & Ramon	510
Borchard & Moore	510
Clohesy Legal	510
Dwyer Mahon & Robertson	511
E. P. Johnson and Davies	511
Katz Silver Lawyers	511
Linton R. Lethlean	511
Lobb & Kerr	512
Palmer, Stevens & Rennick	512
Roberts Beckwith Partners	512
SLM Law	512
SMR Legal Pty Ltd	512
Sandhurst Trustees Limited	513
Stidston Warren Lawyers	513
Sales by the Sheriff	
Dragan Milosav Andrejic	-10
and Zorica Andrejic	513
Government and Outer Budget Sector	
Agencies Notices	514
Orders in Council	547
Acts: Plant Biosecurity	
Obtainables	548

Advertisers Please Note

As from 12 March 2015 The last Special Gazette was No. 54 dated 11 March 2015 The last Periodical Gazette was No. 1 dated 18 June 2014.

How To Submit Copy

- See our webpage www.gazette.vic.gov.au
- or contact our office on 8523 4601 between 8.30 am and 5.30 pm Monday to Friday

PUBLICATION OF THE VICTORIA GOVERNMENT GAZETTE (General) EASTER WEEK 2015

Please Note New Deadlines for General Gazette G14/15:

The Victoria Government Gazette (General) for Easter week (G14/15) will be published on **Thursday 9 April 2015**.

Copy deadlines:

Private Advertisements

9.30 am on Thursday 2 April 2015

Government and Outer Budget Sector Agencies Notices

9.30 am on Tuesday 7 April 2015

Office Hours:

The Victoria Government Gazette Office is open during normal office hours over the holiday period, i.e. 8.30 am to 5.30 pm Monday to Friday, excluding public holidays. Where urgent gazettal is required after hours, arrangements should be made with the

Government Gazette Officer on 0419 327 321.

JENNY NOAKES Government Gazette Officer

PRIVATE ADVERTISEMENTS

Land Act 1958

THE SCOUT ASSOCIATION OF AUSTRALIA, VICTORIAN BRANCH

Notice is hereby given that The Scout Association of Australia, Victorian Branch, has applied for a lease pursuant to section 134 of the **Land Act 1958** for a term of twenty one (21) years in respect of Allotment 132A, Section H, Parish of Sandhurst, at Mandurang Road, Spring Gully, for continued use of the site as a campsite.

Ref. No.: 0606306 (Bendigo)

DISSOLUTION OF PARTNERSHIP

Notice is hereby given that the partnership between Christopher John Deakin and Seva Frangos, trading as Iseemyluggage at 17 Oxford Street, Northcote, Victoria 3070, has been dissolved pursuant to a Deed of Dissolution of Partnership with effect from 20 February 2015. Christopher John Deakin will no longer be liable for any debts against the partnership business from this date.

PARKE LAWYERS, Level 7, North Tower, 459 Collins Street, Melbourne, Victoria 3000. Ref. CK:140587

Re: EUGENIA ILLNISHNA MOTYLSKI, also known as Eugenia Motylski, late of 15 Waxman Parade, Brunswick West, Victoria, widow, deceased.

Creditors, next-of-kin and all others having claims in respect of the estate of the deceased, who died on 9 December 2013, are required by the executrix, Zoya Pavloff, also known as Joyce Pavloff, of 16 Verbena Street, Templestowe, Victoria, to send particulars of such claims to the said executrix by 12 June 2015, after which date the executrix will distribute the assets, having regard only to the claims of which she has notice. ALAN WAINWRIGHT J. OKNO & CO.,

lawyers,

3/170 Queen Street, Melbourne 3000.

Re: LORNA CARMEL BOWYER, deceased, late of Fairway Hostel, 195 Bluff Road, Sandringham, Victoria.

Creditors, next-of-kin and others having claims in respect of the estate of the deceased, who died on 29 October 2014, are required

by the trustees, Charles Geoffrey Bowyer and Simon George Tucker, care of Beck Legal, 165–171 Hargreaves Street, Bendigo, Victoria, to send particulars to the trustees by 21 May 2015, after which date the trustees may convey or distribute the assets, having regard only to the claims of which the trustees have notice.

BECK LEGAL, solicitors, 165–171 Hargreaves Street, Bendigo 3550.

Re: ASCENSION CANO, deceased.

Creditors, next-of-kin and others having claims in respect of the estate of the deceased, late of 39 Sycamore Crescent, Campbellfield, Victoria, pensioner, who died on 9 July 2014, are required by the trustee, Manuel Adolfo Cano, to send particulars to the trustee, care of the lawyers named below, by 31 May 2015, after which date the trustee may convey or distribute the assets, having regard only to the claims of which the trustee has notice.

BEDIAGA XAVIER & RAMON, lawyers, Suite 16, 600 Lonsdale Street, Melbourne 3000.

Re: CHRISTOPHER GEORGE BOYD, deceased.

Creditors, next-of-kin and others having claims in respect of the estate of the deceased, who died on 23 June 2002, are required by the trustee, Noknoi Boyd, care of 44 Douglas Street, Noble Park, Victoria, to send particulars to the trustee by 27 May 2015, after which date the trustee may convey or distribute the assets, having regard only to the claims of which the trustee has notice.

BORCHARD & MOORE, solicitors, 44 Douglas Street, Noble Park 3174.

BOYD ROBERT STAFFORD, late of 57 Guinane Avenue, Hoppers Crossing, deceased.

Creditors, next-of-kin and others having claims in respect of the estate of the abovenamed deceased, who died on 14 December 2014, are required by the administrators, Carol McDonald, Kaye Mckee and Julie Purves, care of Clohesy Legal, GPO Box 3002, Melbourne, Victoria 3000, to send particulars of their claims to Clohesy Legal by 12 May 2015, after which date the executors may convey or distribute the assets, having regard only to the claims of which they then have notice. Letters of Administration was granted in Victoria on 2 March 2015.

Dated 5 March 2015

CLOHESY LEGAL,

Level 2, 455 Bourke Street, Melbourne, Victoria 3000. Phone: 0417 342 972. Email: Michael@clohesylegal.com.au

Re: Estate of RHONDA JOY COUGHLAN.

Creditors, next-of-kin or others having claims in respect of the estate of RHONDA JOY COUGHLAN, late of 3/9 Guthrie Street, Quambatook in the State of Victoria, widow, deceased, who died on 10 January 2015, are to send particulars of their claim to the executors, care of the undermentioned legal practitioners, by 11 May 2015, after which the executors will distribute the assets, having regard only to the claims of which they then have notice.

DWYER MAHON & ROBERTSON,

legal practitioners,

Beveridge Dome, 194–208 Beveridge Street, Swan Hill 3585.

Re: Estate of HENRIETTA JUDITH DENHAM, deceased.

Creditors, next-of-kin or others having claims in respect of the estate of HENRIETTA JUDITH DENHAM, late of 320 Long Lake Road, Lake Boga, Victoria, widow, deceased, who died on 23 April 2014, are to send particulars of their claim to the executors, care of the undermentioned legal practitioners, by 18 May 2015, after which the executors will distribute the assets, having regard only to the claims of which they then have notice.

DWYER MAHON & ROBERTSON, legal practitioners, Beveridge Dome, 194–208 Beveridge Street, Swan Hill 3585.

Re: Estate of CEDRIC KYME HOBSON, deceased.

Creditors, next-of-kin or others having claims in respect of the estate of CEDRIC KYME HOBSON, late of 1/373 Beveridge Street, Swan Hill, Victoria, retired mechanical engineer, deceased, who died on 29 November 2014, are to send particulars of their claim to the executrix, care of the undermentioned legal practitioners, by 18 May 2015, after which the executrix will distribute the assets, having regard only to the claims of which she then has notice.

DWYER MAHON & ROBERTSON, legal practitioners,

Beveridge Dome, 194–208 Beveridge Street, Swan Hill 3585.

Re: FRANK HENRY PLATFORD, deceased.

Creditors, next-of-kin or others having claims in respect of the estate of FRANK HENRY PLATFORD, late of Unit 4, 24 Seville Street, Camberwell, Victoria, retired, deceased, who died on 28 June 2014, are to send particulars of their claims to the executors, care of the undermentioned solicitors, by 18 May 2015, after which date the executors will distribute the assets, having regard only to the claims of which they then have notice.

E. P. JOHNSON AND DAVIES,52 Collins Street, Melbourne 3000.

LIESELOTTE EKAUS, late of 349–351B North Road, South Caulfield, Victoria 3162, deceased.

Creditors, next-of-kin and others having claims in respect of the estate of the abovenamed deceased, who died on 29 December 2014, are required by the executor, Annette Kras, care of Katz Silver Lawyers, Suite 1, 71 Kooyong Road, North Caulfield, Victoria 3161, to send particulars of their claims to her by 8 May 2015, after which date the executor may distribute the estate, having regard only to the claims of which she then has notice. Probate was granted in Victoria on 26 February 2015.

TATJANA PEJIC, late of Apartment 23, 3 Rockley Road, South Yarra, Victoria 3141, retired prima ballerina, deceased.

Creditors, next-of-kin and others having claims in respect of the estate of the abovenamed deceased, who died on 27 August 2014, are required by the legal personal representative, Perpetual Trustee Company Limited of Level 35, Rialto South Tower, 525 Collins Street, Melbourne, Victoria 3000, to send particulars to it by Friday 15 May 2015, after which date the legal personal representative may convey or distribute the assets of the estate, having regard only to the claims of which it then has notice.

LINTON R. LETHLEAN, solicitor, 7 Timmins Street, Westgarth 3070.

Re: Estate of JAMES RAIFE GULLETT COWAN, late of Unit 6, 904 Point Nepean Road, Rosebud, Victoria, landscape gardener, deceased.

Creditors, next-of-kin and others having claims in respect of the Will of the abovenamed deceased, who died on 25 December 2014, are required by the executor, Darren James Kerr, to send particulars of their claim to the executor, care of the undermentioned legal practitioners, by 13 May 2015, after which date the executor may convey or distribute the assets, having regard only to the claims of which he has notice.

LOBB & KERR, lawyers,

Level 1, 262 Stephensons Road, Mount Waverley, Victoria 3149.

Re: NOLA ELIZABETH MULVENNA, late of The Oaks Nursing Home, 8 Neal Street, Gisborne, Victoria, deceased.

Creditors, next-of-kin and others having claims in respect of the estate of the deceased, who died on 12 September 2014, are required by the executor, Vanora Elizabeth Mulvenna, to send particulars of such claims to the executor, care of the undermentioned solicitors, by 11 May 2015, after which date the executor will make a distribution of the assets, having regard only to the claims of which the executor has notice.

PALMER, STEVENS & RENNICK, solicitors, 8 Jennings Street, Kyneton, Victoria 3444.

Re: LAURETTA DORIS STOKES, deceased.

Creditors, next-of-kin and others having claims in respect of the estate of the deceased, who died on 2 August 2014, are required by the trustees, Hamish Stewart McDougall and Charles Edward Beckwith, to send particulars of such claims to them, in care of the below mentioned lawyers, by 13 May 2015, after which date the trustees may convey or distribute the assets, having regard only to the claims of which they then have notice.

ROBERTS BECKWITH PARTNERS, lawyers, 16 Blamey Place, Mornington, Victoria 3931.

Re: PETER ROSS YOUNG, deceased.

Creditors, next-of-kin and others having claims in respect of the estate of the deceased, who died on 19 November 2014, are required by the trustee, Charles Edward Beckwith, to send particulars of such claims to him, in care of the below mentioned lawyers, by 13 May 2015, after which date the trustee may convey or distribute the assets, having regard only to the claims of which he then has notice.

ROBERTS BECKWITH PARTNERS, lawyers, 16 Blamey Place, Mornington, Victoria 3931.

Re: GEOFFREY JOHN DENNEY, late of 120 Worlands Road, Cobden, Victoria, farmer, deceased.

Creditors, next-of-kin and others having claims in respect of the estate of the deceased, who died on 3 June 2014, are required by the deceased's personal representatives, Peter Robert Jordan and Edwin Duncan Morris, to send particulars to them, care of the undermentioned lawyers, by 18 May 2015, after which date the personal representatives may convey or distribute the assets, having regard only to the claims of which they then have notice.

SLM LAW, lawyers, 119 Murray Street, Colac 3250.

Re: Estate of PAUL ALAN LIVERSIDGE, deceased.

Creditors, next-of-kin and others having claims in respect of the estate of the deceased, late of 6 McKean Street, Mooroopna 3629, who died on 17 October 2014, are required by the trustees to send particulars to the trustees, care of the undermentioned solicitors, by 12 May 2015, after which date the trustees may convey or distribute the assets, having regard only to the claims of which they have notice.

SMR LEGAL PTY LTD, 65 Nixon Street, Shepparton 3630. Re: LILLIAN JOYCE GREEN, late of 322 Allies Road, Myers Flat, Victoria, retired tourist attraction manager, deceased.

Creditors, next-of-kin and others having claims in respect of the estate of the deceased, who died on 18 December 2014, are required by the trustee, Sandhurst Trustees Limited, ACN 004 030 737, of 18 View Street, Bendigo, Victoria, to send particulars to the trustee by 12 May 2015, after which date the trustee may convey or distribute the assets, having regard only to the claims of which the trustee then has notice.

SANDHURST TRUSTEES LIMITED, 18 View Street, Bendigo 3550.

Re: PATRICK DESMOND O'SHEA, late of 9 Creshaven Place, Bendigo, Victoria, electrician, deceased.

Creditors, next-of-kin and others having claims in respect of the estate of the deceased, who died on 22 December 2014, are required by the trustee, Sandhurst Trustees Limited, ACN 004 030 737, of 18 View Street, Bendigo, Victoria, to send particulars to the trustee by 12 May 2015, after which date the trustee may convey or distribute the assets, having regard only to the claims of which the trustee then has notice.

SANDHURST TRUSTEES LIMITED, 18 View Street, Bendigo 3550.

KENNETH RICHARD JAMES, late of Opal By the Bay, 185 Racecourse Road, Mount Martha, Victoria, deceased.

Creditors, next-of-kin and others having claims in respect of the estate of the deceased, who died on 4 November 2014, are required by the executor, Priscilla Jane James of Unit 52, Martha's Point Retirement Village, 165 Osborne Drive, Mount Martha, Victoria, to send particulars to her, care of Stidston Warren Lawyers by 16 May 2015, after which date the executor may convey or distribute the assets, having regard only to the claims of which she then has notice.

STIDSTON WARREN LAWYERS, Suite 1, 10 Blamey Place, Mornington 3931.

ADVERTISEMENT OF AUCTION BY THE SHERIFF

On Thursday 16 April 2015 at 1.30 pm in the afternoon at the Sheriff's Office, 444 Swanston Street, Carlton (unless process be stayed or satisfied).

All the estate and interest (if any) of Dragan Milosav Andrejic and Zorica Andrejic of 10 Fitzjohns Drive, Bundoora, joint proprietors of an estate in fee simple in the land described on Certificate of Title Volume 11097 Folio 707, upon which is erected a residence and known as 10 Fitzjohns Drive, Bundoora, will be auctioned by the Sheriff.

Registered Mortgage (Dealing Number AG246130Q), Registered Mortgage (Dealing Number AK484593G), Covenant AF187677A, Covenant PS611248F and Covenant AG246129Y affect the said estate and interest. The Sheriff is unable to provide access to this property.

Terms: 10% deposit on the fall of the hammer. Balance within 14 days unless as stated in particulars of sale in contract of sale. Payment is by cheque only.

Please contact Sheriff's Asset Administration Services by email at realestatesection@justice. vic.gov.au for an information sheet on Sheriff's auctions, a contract of sale and any other enquiries.

SHERIFF

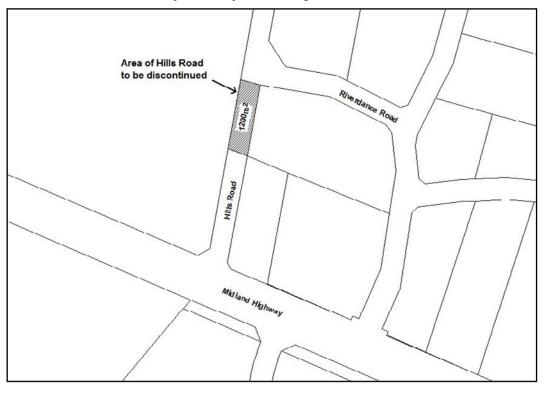
GOVERNMENT AND OUTER BUDGET SECTOR AGENCIES NOTICES

GOLDEN PLAINS SHIRE COUNCIL

Erratum

Road Discontinuance – Golden Plains Shire Council – Victoria Government Gazette G 3 dated 16 January 2014 – page 69

Notice is hereby given that the plan published on page 69 of Victoria Government Gazette G 3 dated 16 January 2014 was incorrect. The plan shown below replaces the plan previously published (replacement plan). It is confirmed that the discontinuance of the road does not, in any way, prohibit, restrict or limit the access rights of 4 Hills Road, Batesford, to or over that portion of Hills Road which is shown on the replacement plan as having not been discontinued.



Planning and Environment Act 1987 BRIMBANK PLANNING SCHEME Notice of Preparation of Amendment Amendment C174

The Brimbank City Council has prepared Amendment C174 to the Brimbank Planning Scheme.

The land affected by the Amendment is land known as the former Sunshine Golf Course (on the east side of Fitzgerald Road, Sunshine West), now known as Callaway Park residential development.

The Amendment proposes to reduce the extent of the Special Building Overlay as it applies to part of the land within the Callaway Park residential development. The overlay is proposed to apply generally to land within existing roadways within the development.

You may inspect the Amendment, any documents that support the Amendment and the explanatory report about the Amendment, free of charge, at the following locations: during office hours, at the office of the planning authority, Keilor Office, 704B Old Calder Highway, Keilor; Sunshine Office, Alexandra Avenue, Sunshine; at the City of Brimbank website: www.brimbank.vic.gov.au; and at the Department of Environment, Land, Water & Planning website, www.dtpli.vic.gov.au/publicinspection

Any person who may be affected by the Amendment may make a submission to the planning authority. Submissions must be made in writing giving the submitter's name and contact address, clearly stating the grounds on which the Amendment is supported or opposed and indicating what changes (if any) the submitter wishes to make.

Name and contact details of submitters are required for Council to consider submissions and to notify such persons of the opportunity to attend Council meetings and any public hearing held to consider submissions. In accordance with the **Planning and Environment Act 1987**, Council must make available for inspection a copy of any submissions made.

The closing date for submissions is 27 March 2015. A submission must be sent to the Strategic Planning Office, PO Box 70, Sunshine 3020.

BILL JABOOR Chief Executive Officer

•

Planning and Environment Act 1987

GOLDEN PLAINS PLANNING SCHEME

Notice of Preparation of Amendment Amendment C70

The Golden Plains Shire Council has prepared Amendment C70 to the Golden Plains Planning Scheme.

The land affected by the Amendment is land in the Golden Plains Shire.

The Amendment proposes to correct a number of zoning and ordinance anomalies, applies the Design and Development Overlay Schedule 5 to areas in Shelford and Corindhap and applies the Design and Development Overlay Schedule 7 to land in Dereel, inserts a new Special Use Zone Schedule 4 to accurately recognise the use of land in Bannockburn as a golf course and amends Heritage Overlay HO86 by refining the area that the overlay covers. You may inspect the Amendment, any documents that support the Amendment and the explanatory report about the Amendment, free of charge, at the following locations: during office hours, at the office of the planning authority, Golden Plains Shire Customer Service Centres, 2 Pope Street, Bannockburn, and 68 Sussex Street, Linton; and at the Department of Environment, Land, Water & Planning website, www.delwp.vic.gov.au/publicinspection

Any person who may be affected by the Amendment may make a submission to the planning authority. Submissions must be made in writing giving the submitter's name and contact address, clearly stating the grounds on which the Amendment is supported or opposed and indicating what changes (if any) the submitter wishes to make.

Name and contact details of submitters are required for Council to consider submissions and to notify such persons of the opportunity to attend Council meetings and any public hearing held to consider submissions. In accordance with the **Planning and Environment Act 1987**, Council must make available for inspection a copy of any submissions made.

The closing date for submissions is 13 April 2015. A submission must be sent to the Golden Plains Shire, PO Box 111, Bannockburn 3331.

The following panel hearing dates have been set for this Amendment:

• directions hearing: 8 June 2015

panel hearing: 6 July 2015.

ROD NICHOLLS Chief Executive Officer

Planning and Environment Act 1987

MONASH PLANNING SCHEME

Notice of Preparation of Amendment Amendment C124

Monash Council has prepared Amendment C124 to the Monash Planning Scheme.

The land affected by the Amendment is VicTrack-owned land to the rear of 35–43 Woonah Street, Chadstone, and the rear part of 2/31 Woonah Street, Chadstone.

The Amendment proposes to rezone part of the former railway reserve to the rear of 35–43 Woonah Street, Chadstone, and the rear part of 2/31 Woonah Street, Chadstone, from Public Use Zone 4 (PUZ4) to General Residential Zone 2 (GRZ2). VicTrack have determined that the land is no longer required. People may inspect the Amendment, any documents that support the Amendment and the explanatory report about the Amendment, free of charge, at the following locations: during office hours, at the office of the planning authority: Monash City Council (293 Springvale Road, Glen Waverley); on Monash Council's website: www.monash.vic.gov.au/planning/amendments; and on the Department of Environment, Land, Water & Planning website: www.dtpli.vic.gov. au/publicinspection

Any person who may be affected by the Amendment may make a submission to Monash City Council. Submissions must be made in writing, giving the submitter's name and contact address, clearly stating the grounds on which the Amendment is supported or opposed, and indicating what changes (if any) the submitter wishes to make.

Every submitter must provide their name and contact details so Council can consider their submission and notify them of the opportunity to attend Council meetings and any public hearing held to consider submissions. In accordance with the **Planning and Environment Act 1987**, Council must make available for public inspection a copy of any submissions made.

The closing date for submissions is Monday 27 April 2015. Please send your submission to: Chief Executive Officer, Monash City Council, 293 Springvale Road, Glen Waverley 3150, or email mail@monash.vic.gov.au

The following dates have been set for the panel hearing regarding this Amendment:

- directions hearing: week of Monday 22 June 2015
- panel hearing: week of Monday 13 July 2015.

For more information, contact Meghann Mackay, Strategic Planner, on 9518 3250.

DR ANDI DIAMOND Chief Executive Officer

Planning and Environment Act 1987

MOONEE VALLEY PLANNING SCHEME

Notice of Preparation of Amendment

Amendment C149

The Moonee Valley City Council has prepared Amendment C149 to the Moonee Valley Planning Scheme.

The Amendment affects land as identified in the Moonee Valley Significant Tree Register Review 2014. The Amendment proposes to:

- amend Clause 21.03 Sustainable Environment of the Moonee Valley Planning Scheme to refer to the Moonee Valley Significant Tree Register Review 2014;
- amend the Schedule 2 to Clause 42.01 Environment Significance Overlay of the Moonee Valley Planning Scheme to include the additional trees as specified in the Moonee Valley Significant Tree Register Review 2014;
- amend Tree Reference No. 113 and Planning Scheme Map 15ESO to refer to six instead of 13 trees at 25 Wingate Avenue, Ascot Vale (Ascot Vale Housing Estate);
- delete the Environmental Significance Overlay from:
 - 33 Brewster Street, Essendon (Tree Reference No. 13);
 - 49 Churchill Avenue, Ascot Vale (Tree Reference No. 84);
 - 5 Newhall Avenue, Moonee Ponds (Tree Reference No. 138); and
- insert new planning maps 5ESO, 6ESO, 8ESO, 11ESO, 12ESO, 14ESO, 15ESO, 16ESO.

You may inspect the Amendment, any documents that support the Amendment and the explanatory report about the Amendment, free of charge, at the following locations: during office hours, at the office of the planning authority, 9 Kellaway Avenue, Moonee Ponds; and at the Department of Environment, Land, Water & Planning website, www.dtpli.vic.gov. au/publicinspection

Any person who may be affected by the Amendment may make a submission to the planning authority. Submissions must be made in writing giving the submitter's name and contact address, clearly stating the grounds on which the Amendment is supported or opposed and indicating what changes (if any) the submitter wishes to make.

Name and contact details of submitters are required for Council to consider submissions and to notify such persons of the opportunity to attend Council meetings and any public hearing held to consider submissions. In accordance with the **Planning and Environment Act 1987**, Council must make available for inspection a copy of any submissions made.

The closing date for submissions is Friday 17 April 2015.

A submission must be sent to Strategic Planning Department, Moonee Valley City Council, PO Box 126, Moonee Ponds, Victoria 3039.

NEVILLE SMITH Chief Executive

Creditors, next-of-kin and others having claims against the estate of any of the undermentioned deceased persons are required to send particulars of their claims to State Trustees Limited, ABN 68 064 593 148, of 1 McNab Avenue, Footscray, Victoria 3011, the personal representative, on or before 12 May 2015, after which date State Trustees Limited may convey or distribute the assets, having regard only to the claims of which State Trustees Limited then has notice.

GIBBON, Edward George, late of Stella Anderson, 26 Gibson Street, Bendigo, Victoria, plumber, deceased, who died on 28 December 2014.

MARMO, Harold Patrick, late of Unit 4, 12 Barry Street, Reservoir, Victoria, retired, deceased, who died on 24 December 2014.

MORAITIS, Stylianos, late of 99 Loongana Avenue, Glenroy, Victoria, retired, deceased, who died on 29 November 2013.

ROBINSON, Irene Napier, late of Regis Amaroo, 294 Maroondah Highway, Ringwood, Victoria, retired, deceased, who died on 21 December 2014.

WILSON, Patricia Dolly, late of Colton Close Aged Care, 1–19 York Street, Glenroy, Victoria, deceased, who died on 20 September 2014.

Dated 3 March 2015

STEWART MacLEOD Manager

EXEMPTION

Application No. H214/2014

The Victorian Civil and Administrative Tribunal has considered an application pursuant to section 89 of the **Equal Opportunity Act 2010** (the EO Act) by BAE Systems Australia Defence Pty Ltd (the Applicant).

The application for exemption is to enable the Applicant to discriminate on the grounds of nationality against any member of its Victorian workforce or person wishing to join its Victorian workforce in relation to controlling access to specified technology or technical data for defence-related projects undertaken or to be undertaken by it, to the extent required to enable it to comply with its other statutory obligations and its contractual obligations.

In this exemption -

'Commission' means the Victorian Equal Opportunity and Human Rights Commission.

'Controlled information' means information (including classified or sensitive information and technical data) to which the security requirements apply.

'Controlled material' means material (including equipment, technology, articles and services) to which the security requirements apply.

'Discriminate', 'employee' and 'contract worker' each have the meaning given in the EO Act. 'Security requirements' means any of the following –

- (a) requirements made by the Australian government, that government's Department of Defence or any other department of that government under the Customs (Prohibited Exports) Regulations 1958 (Cth), the Defence Services Manual, or a term or condition of a licence or approval granted under those Regulations or under the Customs Act 1901 (Cth), including requirements for personal security clearances;
- (b) requirements of laws of the United States of America, including but not limited to, the International Trafficking in Arms Regulations and the Export Administration Regulations including requirements of any permit, licence or approval granted, or agreement made, under those laws;
- (c) contractual requirements applying to the Applicant and relating to any of the requirements mentioned in paragraph (a) or (b).

'Specified conduct' means to discriminate on the ground of the nationality against any member of the Applicant's Victorian workforce or anyone who wishes to join that workforce, in relation to defence-related projects undertaken or to be undertaken by the Applicant, and only to the extent required to enable the Applicant to comply with the security requirements, and includes but is not limited to the following conduct to the extent that it is required to enable the Applicant to comply with the security requirements –

- (a) requiring members or potential members of the Applicant's Victorian workforce to provide details of their nationality and country of origin to enable the Applicant to determine whether they are permitted under the security requirements to work on certain defence-related projects or to have access to controlled material or controlled information;
- (b) identifying (by means of a badge, maintenance of a list or otherwise) those in its Victorian workforce permitted by virtue of their nationality to work on certain defence-related projects or have access to related controlled material or controlled information so as to distinguish them from those not so permitted;
- (c) preventing the release of controlled material or controlled information to members of that workforce on the basis of their nationality;
- (d) requiring members of that workforce to execute formal security agreements based on nationality;
- (e) restricting access to controlled material and controlled information connected with certain defence-related projects to particular members of that workforce based on their nationality;
- (f) restricting access to areas of its facilities connected with certain defence-related projects to particular members of its Victorian workforce based on their nationality;
- (g) rejecting applications to join its Victorian workforce in positions relating to certain defence-related projects based on the job applicant's nationality, and taking into account a person's nationality in determining who should be offered employment or contract work requiring access to controlled material or controlled information;
- (h) transferring members of its Victorian workforce from certain defence-related projects on the basis that, due to their nationality, the Applicant may not permit them to work on those projects, whether that transfer takes into account existing or changed nationality;
- (i) disclosing information about the nationality of members of its Victorian workforce to
 - (i) the US Department of State;
 - (ii) the US Department of Commerce;
 - (ii) the US Federal Aviation Authority;
 - (iii) the Australian Department of Defence;
 - (iv) any other organisation for which or on whose behalf or at whose request the Applicant undertakes work in respect of which the Applicant has (directly or indirectly) an obligation not to transfer defence-related information to non-Australian citizens.

'US' means United States of America.

'workforce' of the Applicant means the Applicant's employees and contract workers.

Upon reading the material filed in support of this application and for the Reasons for Decision published today, the Tribunal is satisfied that it is appropriate to grant an exemption from sections 16, 18, 21, 107 and 182 of the EO Act to enable the Applicant to engage in the exempt conduct.

The Tribunal hereby grants an exemption to the Applicant from the operation of sections 16, 18, 21, 107 and 182 of the EO Act to enable the Applicant to engage in the specified conduct.

This exemption is subject to the conditions in the Schedule. The exemption is to remain in force from 20 March 2015 to 2 May 2017.

Dated 2 March 2015

A. DEA Member

SCHEDULE OF CONDITIONS TO EXEMPTION NO. H214/2014

- 1. This exemption applies only to conduct by the Applicant where it has taken all steps reasonably available (including steps that might be taken in negotiating or performing any contract) to avoid the necessity to engage in the specified conduct.
- 2. Where the specified conduct involves moving a member of the Applicant's Victorian workforce from one project, area or facility to another, the Applicant must, through a duly authorised officer, explain to the person why he or she is being transferred and must otherwise take all reasonable steps to avoid or limit harm or loss to that person which might arise from the transfer.
- 3. Where the Applicant has a system of badges or security passes to identify those in its Victorian workforce permitted by virtue of their nationality to work on certain defence-related projects or to access related controlled material or controlled information, or levels of access to that material or information, the pass or badge may show a code that indicates the holder's nationality, but not in such a way that a person unfamiliar with the code would be able to identify that nationality.
- 4. All information relating to security passes or badges, security clearance levels, or access to controlled material or controlled information, must be restricted to the Applicant's Manager of Security and Human Resources Manager and their properly appointed nominees on a 'need to know' basis.
- 5. The Applicant's employment policies must continue to refer to the terms and conditions of this exemption, and to make it clear that the purpose of requiring information regarding nationality is solely to enable compliance with the security requirements.
- 6. The Applicant must provide a copy of this exemption to
 - (a) existing contractors who supply it with contract workers, as soon as is reasonably possible after this exemption commences; and
 - (b) any new contractors who supply it with contract workers, as soon as is reasonably possible after the relevant contract is entered into.
- 7. The Applicant must report in writing to the Commission and the Tribunal six months after the commencement of this exemption, and every six months thereafter while the exemption is in force detailing in respect of the period to which the report relates, and in respect of the matters covered by this exemption –
 - (a) the steps taken by the Applicant to comply with the EO Act and the terms and conditions of this exemption, including training and education given to its Victorian workforce, compliance audits, and any complaints made under the EO Act;
 - (b) the number of applications to join its Victorian workforce rejected under the exemption and whether any (and if so, how many) were subsequently appointed to other roles;

- (c) the number of members of its Victorian workforce moved to other projects, areas or facilities under the exemption, and any steps taken to minimise harm or loss to those people arising from the transfers;
- (d) the number of Victorian workforce vacancies advertised or offered under the exemption.
- 8. The Tribunal, in determining whether to grant a further exemption, may (as well as other factors) take into account any breach of these conditions and anything in any report under condition 7.

Conservation, Forests and Lands Act 1987

NOTICE OF MAKING OF A

LAND MANAGEMENT CO-OPERATIVE AGREEMENT

Notice is given under section 80 of the **Conservation**, **Forests and Lands Act 1987** that a Land Management Co-operative Agreement has been entered into by the Secretary to the Department of Environment, Land, Water & Planning with the following landowners.

A copy of the Agreement is available for public inspection between the hours of 9.00 am and 5.00 pm by contacting the Environment and Community Programs Branch, 8 Nicholson Street, East Melbourne, and at the relevant regional Department of Environment, Land, Water & Planning office.

Registered Proprietor	Site Location	Title Details – Volume/Folio	Dealing No. of Agreement			
Bendigo Office, Corner	Bendigo Office, Corner Midland Highway and Taylor Street, Bendigo					
Rivergum Superannuation Pty Ltd	Lot 2 Title Plan 487731B, Parish of Bunguluke	06251/064	AL461184V AL461185T AL461186R			
	Lot 25 Title Plan 279608L, Parish of Wycheproof	08180/339	AL461118K			
VicSuper Ecosystem Services Pty Ltd	Title Plan 10488W, Parish of Benjeroop	10370/557	AL464863H AL464862K AL464861M AL464860P AL464859X			
	Lot 2 Plan of Subdivision 140831, Parish of Benjeroop	09504/334	AL464907P			
	Lot 1 Plan of Subdivision 527731V, Parish of Dartagook	10948/942	AL464947B			
	Lot 1 Title Plan 862467B, Parish of Boga	08115/497	AL464914S			

Dated 12 March 2015

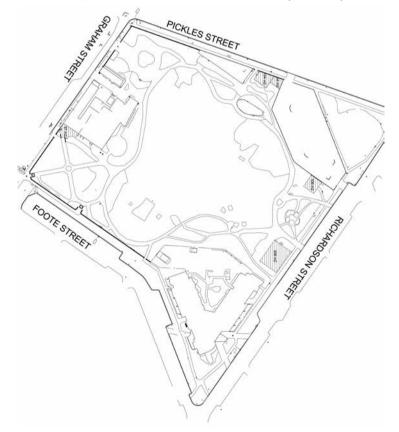
ORDER GIVING APPROVAL TO GRANT A LEASE UNDER SECTIONS 17D AND 17DA

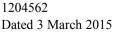
Under section 17D and 17DA of the **Crown Land (Reserves) Act 1978**, I, Lisa Neville MP, Minister for Environment, Climate Change and Water, being satisfied that there are special reasons which make the granting of a lease reasonable and appropriate in the particular circumstances and to do this will not be substantially detrimental to the use and enjoyment of any adjacent land reserved under the **Crown Land (Reserves) Act 1978**, approve the granting of a lease by the Port Phillip City Council as committee of management over the Gasworks Park Reserve described in the schedule below for the purpose of arts related purposes and, in accordance with section 17D(3)(a) of the **Crown Land (Reserves) Act 1978**, state that:

- (a) there are special reasons which make granting of a lease reasonable and appropriate in the particular circumstances; and
- (b) to do this will not be substantially detrimental to the use and enjoyment of any adjacent land reserved under the **Crown Land (Reserves) Act 1978**.

SCHEDULE

The land, being the building shown hatched on the attached plan, which is part of the Crown land deemed temporarily reserved for the purposes of recreation and public park at South Melbourne, Parish of South Melbourne, under section 5 of the **Crown Land (Reserves) Act 1978**.





LISA NEVILLE MP Minister for Environment, Climate Change and Water

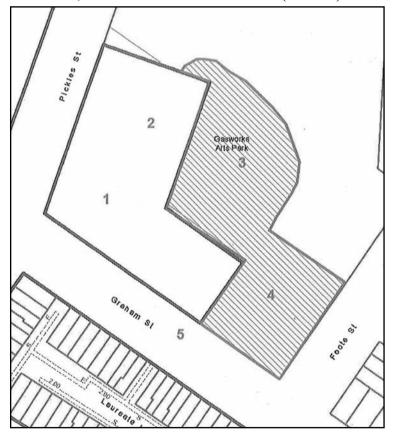
ORDER GIVING APPROVAL TO GRANT A LICENCE UNDER SECTIONS 17B AND 17BA

Under section 17B and 17BA of the **Crown Land (Reserves)** Act 1978, I, Lisa Neville MP, Minister for Environment, Climate Change and Water, being satisfied that there are special reasons which make the granting of a licence reasonable and appropriate in the particular circumstances and to do this will not be substantially detrimental to the use and enjoyment of any adjacent land reserved under the **Crown Land (Reserves)** Act 1978, approve the granting of a licence by the Port Phillip City Council as committee of management over the Gasworks Park Reserve described in the schedule below for the purpose of a farmers market and, in accordance with section 17B(3)(a) of the **Crown Land (Reserves)** Act 1978, state that:

- (a) there are special reasons which make granting of a licence reasonable and appropriate in the particular circumstances; and
- (b) to do this will not be substantially detrimental to the use and enjoyment of any adjacent land reserved under the **Crown Land (Reserves) Act 1978**.

SCHEDULE

The land, being the land shown hatched on the attached plan, which is part of the Crown land deemed temporarily reserved for the purposes of recreation and public park at South Melbourne, Parish of South Melbourne, under section 5 of the **Crown Land (Reserves) Act 1978**.



1204562 Dated 27 February 2015

LISA NEVILLE MP Minister for Environment, Climate Change and Water

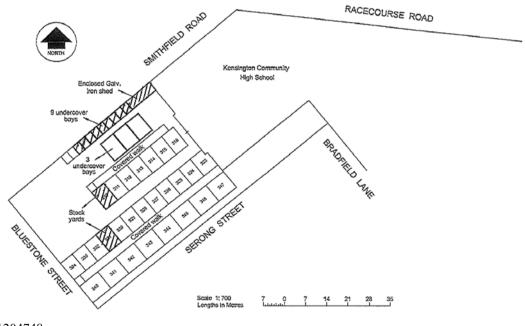
ORDER GIVING APPROVAL TO GRANT A LICENCE UNDER SECTIONS 17B AND 17BA

Under section 17B and 17BA of the Crown Land (Reserves) Act 1978, I, the Hon. Lisa Neville MP, Minister for Environment, Climate Change and Water, being satisfied that there are special reasons which make the granting of a licence reasonable and appropriate in the particular circumstances and to do this will not be substantially detrimental to the use and enjoyment of any adjacent land reserved under the Crown Land (Reserves) Act 1978, approve the granting of a licence by the Melbourne City Council as committee of management over the Lynch's Bridge Historical Precinct Reserve described in the schedule below for the purpose of preparation and distribution of growing kits and associated activities and, in accordance with section 17B(3)(a) of the Crown Land (Reserves) Act 1978, state that:

- (a) there are special reasons which make granting of a licence reasonable and appropriate in the particular circumstances; and
- (b) to do this will not be substantially detrimental to the use and enjoyment of any adjacent land reserved under the **Crown Land (Reserves) Act 1978**.

SCHEDULE

The land shown hatched on the attached plan, which is part of the Crown land temporarily reserved for the purposes of conservation of an area of historic interest by Order in Council of 5 July 1988 (vide government gazette 13 July 1988, page 2097).



1204748 Dated 27 February 2015

LISA NEVILLE MP Minister for Environment, Climate Change and Water

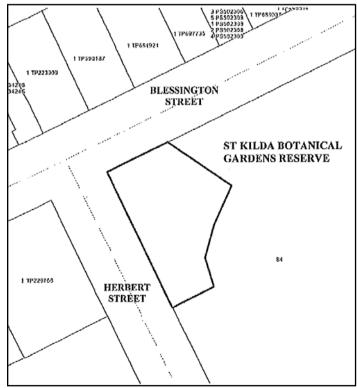
ORDER GIVING APPROVAL TO GRANT A LICENCE UNDER SECTIONS 17B AND 17DA

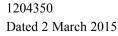
Under section 17B and 17DA of the Crown Land (Reserves) Act 1978, I, the Hon. Lisa Neville MP, Minister for Environment, Climate Change and Water, being satisfied that there are special reasons which make the granting of a licence reasonable and appropriate in the particular circumstances and to do this will not be substantially detrimental to the use and enjoyment of any adjacent land reserved under the Crown Land (Reserves) Act 1978, approve the granting of a licence by the Port Phillip City Council as committee of management over the St Kilda Botanical Gardens Reserve described in the schedule below for the purpose of an educational facility to promote sustainable living and, in accordance with section 17B(3)(a) of the Crown Land (Reserves) Act 1978, state that:

- (a) there are special reasons which make granting of a licence reasonable and appropriate in the particular circumstances; and
- (b) to do this will not be substantially detrimental to the use and enjoyment of any adjacent land reserved under the **Crown Land (Reserves) Act 1978**.

SCHEDULE

The land shown outlined black on the attached plan, which is part of the Crown land permanently reserved for the purposes of public gardens by Order in Council of 8 August 1864 (vide government gazette 23 August 1864, page 1837).





LISA NEVILLE MP Minister for Environment, Climate Change and Water

PUBLIC NOTICE CONCERNING NEIGHBOURHOOD SAFER PLACES

Four public land reserves established under the **Crown Land (Reserves) Act 1978** have been identified as meeting the Country Fire Authority Assessment Guidelines for Neighbourhood Safer Places. As the representative for the Minister responsible for the **Crown Land (Reserves) Act 1978**, I consent to the use of the following reserves as Neighbourhood Safer Places.

Reserve No.	Municipality	Township Name	General Location	Description
P375827 and P188275	Mansfield Shire Council	Woods Point	Woods Point The Adit	Kenny's Track near Scott Street (rear of Police Station), Woods Point 3723
0102677	Mildura Rural City Council	Underbool	Underbool–Linga Memorial Hall	Corner Monash Avenue and Malkin Avenue, Underbool
0902557	Mitchell Shire Council	Glenburnie (Parish of)	Kilmore Trackside, Trackside building Complex, East Street, Kilmore	Kilmore Racecourse and Recreation Reserve
0902551	Strathbogie Shire Council	Avenel	Anderson Street, Avenel	Avenel Recreation Reserve

Dated 19 February 2015

PETER BEAUMONT Executive Director, Land Management Policy Division

Land Acquisition and Compensation Act 1986 FORM 7

S. 21(a) Reg. 16

Notice of Acquisition

Compulsory Acquisition of Interest in Land

The Roads Corporation (VicRoads) declares that by this notice it acquires the following interest in the land described as part of Lot 1 on Plan of Subdivision 217456L, Parish of Karngun, comprising 1.245 hectares and being land described in Certificate of Title Volume 9924 Folio 326, shown as Parcel 163 on Survey Plan 23012.

Interest Acquired: That of Nelson and Marie Muoi Huynh Chiu and all other interests.

Published with the authority of VicRoads.

For and on behalf of VicRoads

Signed ROD ROETMAN

Name Rod Roetman

Dated 12 March 2015

Land Acquisition and Compensation Act 1986

FORM 7

S. 21(a) Reg. 16

Notice of Acquisition

Compulsory Acquisition of Interest in Land

The Roads Corporation (VicRoads) declares that by this notice it acquires the following interest in the land described as part of Lot 1 on Plan of Subdivision 138782; part of Lot 2 on Plan of Subdivision 125626, Parish of Karngun, comprising 1.897 hectares and being land described in Certificate of Title Volume 9441 Folio 775; Certificate of Title Volume 10550 Folio 014, shown as Parcels 191 and 192 on Survey Plan 23013.

Interest Acquired: That of Vicag Holdings Pty Ltd and all other interests.

Published with the authority of VicRoads.

For and on behalf of VicRoads

Signed ROD ROETMAN

Name Rod Roetman

Dated 12 March 2015

Land Acquisition and Compensation Act 1986 FORM 7

S. 21(a) Reg. 16

Notice of Acquisition

Compulsory Acquisition of Interest in Land

The Roads Corporation (VicRoads) declares that by this notice it acquires the following interest in the land described as part of Portion M; Portion N; Portion P Parish of Mirnee, comprising 3.845 hectares and being land described in Certificate of Title Volume 9350 Folio 335; Certificate of Title Volume 9350 Folio 336; Crown Grant Volume 9350 Folio 338, shown as Parcel 1 on Survey Plan 22919 and Parcels 20 and 21 on Survey Plan 22920.

Interest Acquired: That of Maxwell Gordon Bubb (as to 1 of a total of 2 equal undivided shares) and Leanne Dorothea Bubb (as to 1 of a total of 2 equal undivided shares) and all other interests.

Published with the authority of VicRoads.

For and on behalf of VicRoads

Signed ROD ROETMAN Name Rod Roetman

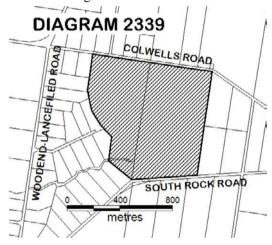
Dated 12 March 2015



Heritage Act 1995 NOTICE OF REGISTRATION

As Executive Director for the purpose of the **Heritage Act 1995**, I give notice under section 46 that the Victorian Heritage Register is amended by including Heritage Register Number H2339 in the category described as Heritage Place.

Hanging Rock Reserve South Rock Road Newham Macedon Ranges Shire



All of the place shown hatched on Diagram 2339 encompassing all of Crown Allotments 6A, 7A and 12C1 Section 2 Parish of Newham. Dated 12 March 2015

TIM SMITH Executive Director

Marine Safety Act 2010 Section 208(2) NOTICE OF BOATING ACTIVITY EXCLUSION ZONE

I, David Jackson, Manager Recreation & Land, of Goulburn–Murray Water, as the declared waterway manager for Lake Hume, hereby give notice under section 208(2) of the

Marine Safety Act 2010 that all persons and vessels not participating in the Hume Boat Club Race Day on 21 March 2015 are prohibited from entering and remaining in the waters at Lake Hume, bounded by buoys, south of Bethanga Bridge and adjacent to the Hume Boat Club at Bellbridge.

The exclusion zone has effect from 8.00 am to 6.00 pm Saturday 21 March 2015.

Dated 12 March 2015

DAVID JACKSON
Manager Recreation & Land
Goulburn–Murray Water

Geographic Place Names Act 1998

NOTICE OF REGISTRATION OF GEOGRAPHIC NAMES

The Registrar of Geographic Names hereby gives notice of the registration of the undermentioned place names.

School Naming:

Place Name	Naming Authority and Location	
Jennings Street School	Department of Education and Training A new school entity located at 4 Jennings Street, Laverton.	

Feature Naming:

Place Name	Naming Authority and Location
Natte Yallock (Recreation Reserve Oval area in front of club house) Neighbourhood Safer Place	Country Fire Authority Formerly known as Natte Yallock (Recreation Reserve) Neighbourhood Safer Place. Located at Natte Yallock Recreation Reserve Oval area in front of club house.
Redbank (Recreation Reserve grassed area between playground and Burge Street) Neighbourhood Safer Place	Country Fire Authority Formerly known as Redbank (Recreation Reserve) Neighbourhood Safer Place. Located at Redbank, Recreation Reserve grassed area between playground and Burge Street.

Office of Geographic Names

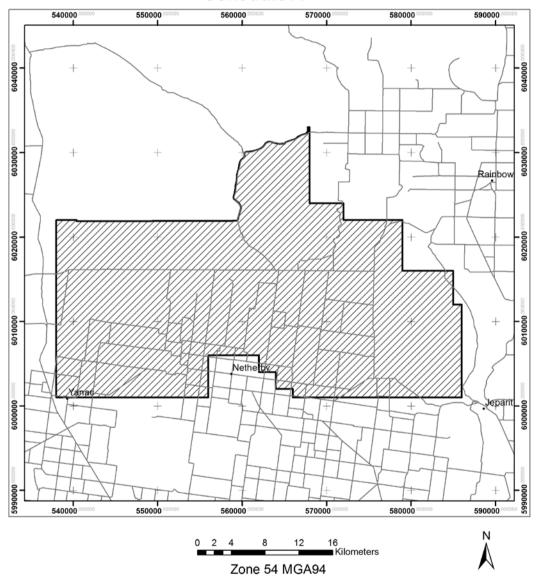
Land Victoria 570 Bourke Street Melbourne 3000

> JOHN E. TULLOCH Registrar of Geographic Names

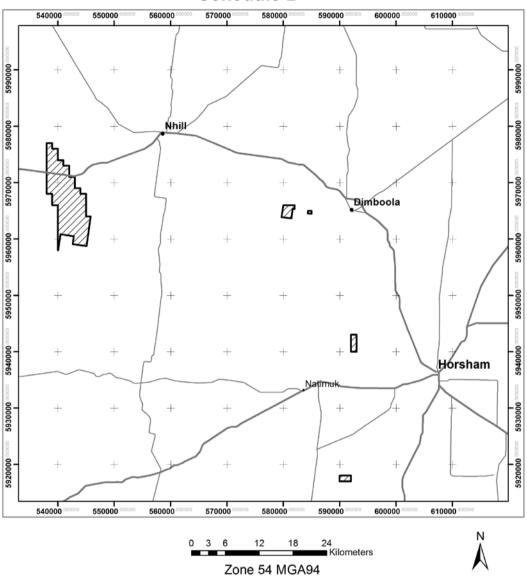
Mineral Resources (Sustainable Development) Act 1990

EXEMPTION OF LAND FROM AN EXPLORATION, MINING, RETENTION OR PROSPECTING LICENCE

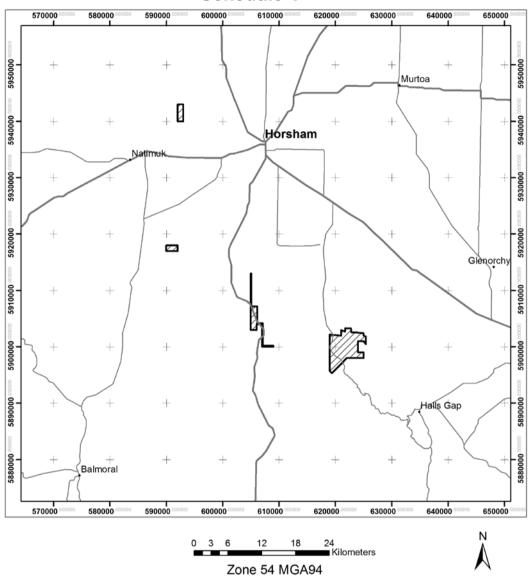
I, Ross McGowan, Executive Director, Earth Resources Regulation, pursuant to section 7 of the **Mineral Resources (Sustainable Development)** Act 1990 and under delegation of the Minister for Energy and Resources, hereby exempt all that land situated within the boundaries of hatched area on attached Schedule A, Schedule B, Schedule C and Schedule D.



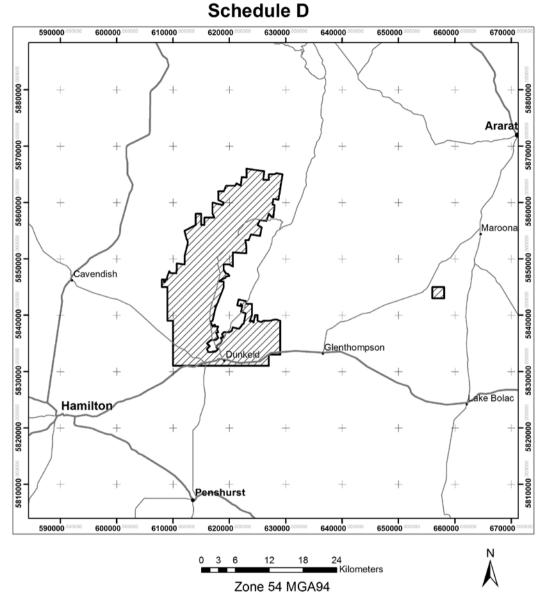
Schedule A



Schedule B



Schedule C



Dated 25 February 2015

ROSS McGOWAN Executive Director, Earth Resources Regulation

Road Safety Act 1986

DECLARATION UNDER SECTION 99B(4) IN RELATION TO NON-ROAD ACTIVITIES IN BALLARAT FOR THE ANZAC DAY PARADE ON SATURDAY 25 APRIL 2015

1 Purpose

The purpose of this Declaration is to exempt participants in the Ballarat ANZAC Day Parade from specified provisions of the **Road Safety Act 1986** and regulations under that Act with respect to the Event, which is a non-road activity to be conducted on roads listed in Table 2 on Saturday 25 April 2015

2 Authorising provision

This notice is made under section 99B(4) of the **Road Safety Act 1986**. Section 99B(4) provides that the Minister may, on the application of a person proposing to conduct a non-road activity on a highway, by notice published in the Government Gazette, declare that specified provisions of the **Road Safety Act 1986** and of the regulations made under that Act do not apply with respect to the non-road activity specified in the notice during the period specified in the notice.

3 Commencement

This notice takes effect on Saturday 25 April 2015 at 9.00 am.

4 Expiry

This notice expires on Saturday 25 April 2015 at 11.00 am.

5 Definitions

In this notice, unless the context or subject matter otherwise requires -

- a) 'Event' means the Ballarat ANZAC Day Parade to be held on Saturday 25 April 2015; and
- b) 'Participants' means participants in the Event, including officers, members and authorised agents of the Event organiser, whose presence is reasonably required to ensure the safe conduct of the Event.

6 Declaration

I, Michael McCarthy, as delegate of the Minister for Roads, under section 99B(4) of the **Road** Safety Act 1986 declare that the provisions of the **Road Safety Act 1986** and regulations specified in Table 1 do not apply to Participants engaged in activities forming part of the Event on the highway specified in column 1 of Table 2 on the date and during the period specified in column 2 of Table 2.

Table 1

Provisions of the Road Safety Act 1986 and regulations under that Act that do not apply to participants in the Event

Road Safety Road Rules 2009

ALL

Road Safety (Vehicles) Regulations 2009

ALL

Table 2

Column 1	<i>Column 2</i>
Highway	Date and time
Lydiard Street (between Sturt Street and Mair Street)	Saturday 25 April 2015
Sturt Street, Ballarat (between Lydiard Street and Doveton Street)	(9.00 am to 11.00 am)
Ballarat–Burrumbeet Road (between Doveton Street and Raglan Street)	

Dated 4 March 2015

MICHAEL McCARTHY Acting Executive Director – Regional Operations Roads Corporation Delegate of the Minister for Roads

Wildlife Act 1975

WILDLIFE (CONTROL OF GAME HUNTING) NOTICE NO. 1/2015

I, Jaala Pulford, Minister for Agriculture, and I, Lisa Neville, Minister for Environment, Climate Change and Water, make the following Notice:

Dated 1 March 2015	Dated 2 March 2015
JAALA PULFORD MP	LISA NEVILLE MP
Minister for Agriculture	Minister for Environment, Climate Change and Water

1. Objective

The objective of this Notice is to:

- (a) prohibit absolutely the taking, destroying or hunting in Victoria of indigenous game birds (waterfowl), during specified periods; and
- (b) set the bag limits for part of the 2015 open season for indigenous game birds (waterfowl) hunting.

2. Authorising provision

This Notice is made under section 86(1) of the Wildlife Act 1975.

3. Commencement

This Notice takes effect on 21 March 2015.

4. Reference to a taxon of game duck

For the purposes of this Notice, a reference to a taxon of indigenous game birds (waterfowl), is a reference to species specified in the table below:

Common Name	Scientific Name
Australasian (Blue-winged) Shoveler	Anas rhynchotis
Pink-eared Duck	Malacorhynchus membranaceus
Hardhead (White-eyed) Duck	Aythya australis
Pacific Black Duck	Anas superciliosa
Chestnut Teal	Anas castanea
Grey Teal	Anas gracilis
Australian Shelduck (Mountain Duck)	Tadorna tadornoides
Australian Wood Duck (Maned Duck)	Chenonetta jubata

5. Hunting of duck prohibited

The taking, destroying or hunting of any taxon of indigenous game birds (waterfowl) is prohibited from the beginning of Saturday 21 March 2015 until:

- (a) 7.10 am on that day, east of the line of longitude at $146^{\circ}30'$ east; and
- (b) 7.20 am on that day between the line of longitude at 146°30' east and the line of longitude at 142°30' east; and
- (c) 7.30 am on that day west of the line of longitude at $142^{\circ}30'$ east.

6. Bag limit for duck hunting

The bag limit for the taxa of indigenous game birds (waterfowl) listed in Section 4 is five (5) ducks, including a maximum of one (1) Australasian (Blue-winged) Shoveler, on any day from Sunday 22 March 2015 to Monday 8 June 2015 inclusive.

7. Contravention of Notice

A person must not contravene any part of this Notice. Penalty: 25 penalty units.

AGREEMENT FOR THE MELBOURNE CITY LINK AND AGREEMENT FOR THE EXHIBITION STREET EXTENSION PROJECT

Notice under Schedule 4 of the Agreement for Integrating and Facilitating the Project and the Exhibition Street Extension Project between the Crown in right of the State of Victoria, CityLink Melbourne Limited, Transurban Infrastructure Management Limited and City Link Extension Pty Limited (the 'IFA') (as substituted for (and as if incorporated in lieu of) Schedule 3 of the Agreement for the Melbourne City Link between the Crown in right of the State of Victoria, CityLink Melbourne Limited and Transurban Infrastructure Management Limited (the 'Concession Deed') and Schedule 1 of the Agreement for the Exhibition Street Extension Project between the Crown in right of the State of Victoria and City Link Extension Pty Limited ('the ESEP Deed')).

CityLink Melbourne Limited (ABN 65 070 810 678) (for itself and as agent of City Link Extension Pty Limited (ABN 40 082 058 615)) ('CityLink Melbourne') gives notice of the following Charge Tolls, Maximum Charge Tolls, Day Tolls, Taxi Tolls and Taxi Day Tolls for the Melbourne City Link and the Exhibition Street Extension:

Schedule of Charge Tolls and Maximum Charge Tolls

Charge Tolls (\$/vehicle)

Category of Vehicle	Car	Light Commercial	Heavy Commercial	Motor Cycle
Tollable Section		Vehicle	Vehicle	
Tullamarine Freeway Upgrade, between Moreland Road and Brunswick Road	2.21	3.54	4.21	1.10
Western Link Section 1, between Racecourse Road and Dynon Road	2.21	3.54	4.21	1.10
Western Link Section 2, between Footscray Road and West Gate Freeway	2.77	4.43	5.26	1.39
Domain Tunnel and that part of the Southern Link leading into that Tunnel between the eastern portal of that Tunnel and Punt Road, other than that part of Southern Link Section 1:	2.77	4.43	5.26	1.39
 (a) between Punt Road and the exit to Boulton Parade; and (b) comprising Boulton Parade 				
Burnley Tunnel and that part of the Southern Link leading out of that Tunnel between the eastern portal of that Tunnel and Burnley Street	4.98	7.97	9.46	2.49
 Southern Link Section 1, between Burnley Street and Punt Road and including that part of Southern Link Section 1: (a) between Punt Road and the exit to Boulton Parade; and (b) comprising Boulton Parade 	2.21	3.54	4.21	1.10
Southern Link Section 5, between Punt Road and Burnley Street other than that part of the Southern Link leading out of the Burnley Tunnel between the eastern portal of that Tunnel and Burnley Street	2.21	3.54	4.21	1.10
Southern Link Section 1, between Glenferrie Road and Burnley Street	2.21	3.54	4.21	1.10
Southern Link Section 5, between Burnley Street and Glenferrie Road	2.21	3.54	4.21	1.10
Exhibition Street Extension	1.39	2.22	2.63	0.69

	hern Link Section 1, between Punt Road Swan Street Intersection, other than: that part of Southern Link Section 1:	1.39	2.22	2.63	0.69
	(i) between Punt Road and the exit to Boulton Parade; and				
	(ii) comprising Boulton Parade; and				
(b)	that part of the Southern Link leading into the Domain Tunnel between the eastern portal of that Tunnel and Punt Road				
	nern Link Section 5, between Swan Street section and Punt Road	1.39	2.22	2.63	0.69

Notes:

- 1. When travelling on Southern Link Section 1 between Burnley Street and Punt Road and then onto Batman Avenue, the Tollable Sections may be combined for the purposes of levying Tolls.
- 2. When travelling on Southern Link Section 1 and into the Domain Tunnel, the Tollable Sections may be combined for the purposes of levying Tolls.
- 3. A reference in the description of a Tollable Section to a part of the Southern Link between a particular street or road and Burnley Street includes that part of the Southern Link between that particular street or road and where Burnley Street would cross the Southern Link if Burnley Street continued in a straight southerly direction from its southernmost extremity.
- 4. In this table:

'Boulton Parade' includes the off-ramp connecting the rest of the Southern Link to Boulton Parade;

'Burnley Tunnel' means the eastbound tunnel between Sturt Street and Burnley Street;

'Domain Tunnel' means the westbound tunnel between Punt Road and Sturt Street; and

'Swan Street Intersection' means the intersection between Swan Street and Batman Avenue.

Maximum Charge Tolls (\$/vehicle)

Category of Vehicle	Car	Light Commercial Vehicle	Heavy Commercial Vehicle	Motor Cycle
Trips where the passage of the Vehicle on the last Tollable Section comprising the Trip before exiting the Total Link occurs between 6.00 am and 8.00 pm	8.31	11.08	11.08	4.16
Trips where the passage of the Vehicle on the last Tollable Section comprising the Trip before exiting the Total Link occurs between 8.00 pm and 6.00 am	8.31	8.31	8.31	4.16

Day Tolls (\$/vehicle)

Category of Vehicle	Car	Light Commercial Vehicle	Heavy Commercial Vehicle	Motor Cycle
Day Toll	15.95	25.55	30.35	7.95

Taxi Tolls (\$/Taxi)

Тгір	Taxi Toll
Trips involving use of any or all of the Tollable Sections which comprise the Western Link* and no other Tollable Sections	5.30
Trips involving use of any or all of the Tollable Sections which comprise the Southern Link** and/or Exhibition Street Extension*** and no other Tollable Sections	5.30
Trips involving use of Tollable Sections which comprise both the Western Link* and either or both of the Southern Link** and the Exhibition Street Extension***	7.80

* The Western Link comprises the following three Tollable Sections:

- 1. Tullamarine Freeway Upgrade, between Moreland Road and Brunswick Road.
- 2. Western Link Section 1, between Racecourse Road and Dynon Road.
- 3. Western Link Section 2, between Footscray Road and West Gate Freeway.
- ** The Southern Link comprises the following eight Tollable Sections:
 - 1. Domain Tunnel and that part of the Southern Link leading into that Tunnel between the eastern portal of that Tunnel and Punt Road, other than that part of Southern Link Section 1:
 - (a) between Punt Road and the exit to Boulton Parade; and
 - (b) comprising Boulton Parade.
 - 2. Southern Link Section 1, between Burnley Street and Punt Road and including that part of Southern Link Section 1:
 - (a) between Punt Road and the exit to Boulton Parade; and
 - (b) comprising Boulton Parade.
 - 3. Southern Link Section 5, between Punt Road and Burnley Street other than that part of the Southern Link leading out of the Burnley Tunnel between the eastern portal of that Tunnel and Burnley Street.
 - 4. Burnley Tunnel and that part of the Southern Link leading out of that Tunnel between the eastern portal of that Tunnel and Burnley Street.
 - 5. Southern Link Section 1, between Glenferrie Road and Burnley Street.
 - 6. Southern Link Section 5, between Burnley Street and Glenferrie Road.

- 7. Southern Link Section 1, between Punt Road and Swan Street Intersection, other than:(a) that part of Southern Link Section 1:
 - (i) between Punt Road and the exit to Boulton Parade; and
 - (ii) comprising Boulton Parade; and
 - (b) that part of the Southern Link leading into the Domain Tunnel between the eastern portal of that Tunnel and Punt Road.
- 8. Southern Link Section 5, between Swan Street Intersection and Punt Road.
- *** The Exhibition Street Extension comprises the following Tollable Section:
 - 1. Exhibition Street Extension.

Taxi Day Tolls (\$/Taxi)

Taxi	Taxi Day toll
Metropolitan Taxi	15.95
A Taxi not being a Metropolitan Taxi	7.00

CityLink Melbourne intends that each Charge Toll, Maximum Charge Toll, Day Toll, Taxi Toll and Taxi Day Toll specified above will first apply in the quarter ending 30 June 2015.

Capitalised terms in this notice that are defined in:

- (a) the Concession Deed have, subject to paragraph (b), that meaning in this notice;
- (b) the ESEP Deed have that meaning in this notice, but only to the extent that the provision applies to the ESEP Deed,

subject to the provisions of the IFA.

A. L. STREET	V. E. VASSALLO
Company Secretary	Director
CityLink Melbourne Limited	CityLink Melbourne Limited
(ABN 65 070 810 678)	(ABN 65 070 810 678)

AGREEMENT FOR THE EXHIBITION STREET EXTENSION PROJECT

Notice under Schedule 1 of the Agreement for the Exhibition Street Extension Project between the Crown in right of the State of Victoria and City Link Extension Pty Limited (the 'ESEP Deed').

City Link Extension Pty Limited (ABN 40 082 058 615) ('Clepco') gives notice of the following Charge Tolls for the Exhibition Street Extension:

Charge Tolls (\$/vehicle)

Category of Vehicle Tollable Section	Car	Light Commercial Vehicle	Heavy Commercial Vehicle	Motor Cycle
Exhibition Street Extension	1.39	2.22	2.63	0.69

Clepco intends that these Charge Tolls will first apply in the quarter ending 30 June 2015.

Capitalised terms in this notice that are defined in the ESEP Deed have the same meaning as given by the ESEP Deed.

A. L. STREET Company Secretary City Link Extension Pty Limited ABN 40 082 058 615 V. E. VASSALLO Director City Link Extension Pty Limited ABN 40 082 058 615

AGREEMENT FOR THE MELBOURNE CITY LINK

Notice under Schedule 3 of the Agreement for the Melbourne City Link between the Crown in right of the State of Victoria, CityLink Melbourne Limited and Transurban Infrastructure Management Limited (the 'Concession Deed').

CityLink Melbourne Limited (ABN 65 070 810 678) ('CityLink Melbourne') gives notice of the following Charge Tolls, Maximum Charge Tolls, Day Tolls, Taxi Tolls and Taxi Day Tolls for the Melbourne City Link:

Charge Tolls (\$/vehicle)

Category of Vehicle Tollable Section	Car	Light Commercial Vehicle	Heavy Commercial Vehicle	Motor Cycle
Tullamarine Freeway Upgrade, between Moreland Road and Brunswick Road	2.21	3.54	4.21	1.10
Western Link Section 1, between Racecourse Road and Dynon Road	2.21	3.54	4.21	1.10
Western Link Section 2, between Footscray Road and West Gate Freeway	2.77	4.43	5.26	1.39
Domain Tunnel and that part of the SouthernLink leading into that Tunnel between theeastern portal of that Tunnel and Punt Road,other than that part of Southern Link Section 1:(a)between Punt Road and the exit toBoulton Parade; and(b)comprising Boulton Parade	2.77	4.43	5.26	1.39
Burnley Tunnel and that part of the Southern Link leading out of that Tunnel between the eastern portal of that Tunnel and Burnley Street	4.98	7.97	9.46	2.49
Southern Link Section 1, between BurnleyStreet and Punt Road and including that partof Southern Link Section 1:(a)between Punt Road and the exit to Boulton Parade; and(b)comprising Boulton Parade	2.21	3.54	4.21	1.10

542 G 10 12 March 2015

and B South Tunne	ern Link Section 5, between Punt Road urnley Street other than that part of the ern Link leading out of the Burnley el between the eastern portal of that el and Burnley Street	2.21	3.54	4.21	1.10
	ern Link Section 1, between Glenferrie and Burnley Street	2.21	3.54	4.21	1.10
	ern Link Section 5, between Burnley and Glenferrie Road	2.21	3.54	4.21	1.10
	ern Link Section 1, between Punt Road wan Street Intersection, other than:	1.39	2.22	2.63	0.69
(a) (b)	 that part of Southern Link Section 1: (i) between Punt Road and the exit to Boulton Parade; and (ii) comprising Boulton Parade; and that part of the Southern Link leading 				
	into the Domain Tunnel between the eastern portal of that Tunnel and Punt Road				
	ern Link Section 5, between Swan Street ection and Punt Road	1.39	2.22	2.63	0.69

Notes:

- 1. When travelling on Southern Link Section 1 between Burnley Street and Punt Road and then onto Batman Avenue, the Tollable Sections may be combined for the purposes of levying Tolls.
- 2. When travelling on Southern Link Section 1 and into the Domain Tunnel, the Tollable Sections may be combined for the purposes of levying Tolls.
- 3. A reference in the description of a Tollable Section to a part of the Southern Link between a particular street or road and Burnley Street includes that part of the Southern Link between that particular street or road and where Burnley Street would cross the Southern Link if Burnley Street continued in a straight southerly direction from its southernmost extremity.

4. In this table:

'Boulton Parade' includes the off-ramp connecting the rest of the Southern Link to Boulton Parade;

'Burnley Tunnel' means the eastbound tunnel between Sturt Street and Burnley Street;

'Domain Tunnel' means the westbound tunnel between Punt Road and Sturt Street; and 'Swan Street Intersection' means the intersection between Swan Street and Batman Avenue.

Maximum Charge Tolls (\$/vehicle)

Category of Vehicle	Car	Light Commercial Vehicle	Heavy Commercial Vehicle	Motor Cycle
Trips where the passage of the Vehicle on the last Tollable Section comprising the Trip before exiting the Link occurs between 6.00 am and 8.00 pm	8.31	11.08	11.08	4.16
Trips where the passage of the Vehicle on the last Tollable Section comprising the Trip before exiting the Link occurs between 8.00 pm and 6.00 am	8.31	8.31	8.31	4.16

Day Tolls (\$/vehicle)

Category of Vehicle	Car	Light Commercial Vehicle	Heavy Commercial Vehicle	Motor Cycle
Day Toll	15.95	25.55	30.35	7.95

Taxi Tolls (\$/Taxi)

1.

Trip	Taxi Toll
Trips involving use of any or all of the Tollable Sections which comprise the Western Link* and no other Tollable Sections	5.30
Trips involving use of any or all of the Tollable Sections which comprise the Southern Link** and no other Tollable Sections	5.30
Trips involving use of Tollable Sections which comprise both the Western Link* and the Southern Link**	7.80

- * The Western Link comprises the following three Tollable Sections:
 - 1. Tullamarine Freeway Upgrade, between Moreland Road and Brunswick Road.
 - 2. Western Link Section 1, between Racecourse Road and Dynon Road.
 - 3. Western Link Section 2, between Footscray Road and West Gate Freeway.
- ** The Southern Link comprises the following eight Tollable Sections:
 - Domain Tunnel and that part of the Southern Link leading into that Tunnel between the eastern portal of that Tunnel and Punt Road, other than that part of Southern Link Section 1:
 - (a) between Punt Road and the exit to Boulton Parade; and
 - (b) comprising Boulton Parade.

- 2. Southern Link Section 1, between Burnley Street and Punt Road and including that part of Southern Link Section 1:
 - (a) between Punt Road and the exit to Boulton Parade; and
 - (b) comprising Boulton Parade.
- 3. Southern Link Section 5, between Punt Road and Burnley Street other than that part of the Southern Link leading out of the Burnley Tunnel between the eastern portal of that Tunnel and Burnley Street.
- 4. Burnley Tunnel and that part of the Southern Link leading out of that Tunnel between the eastern portal of that Tunnel and Burnley Street.
- 5. Southern Link Section 1, between Glenferrie Road and Burnley Street.
- 6. Southern Link Section 5, between Burnley Street and Glenferrie Road.
- 7. Southern Link Section 1, between Punt Road and Swan Street Intersection, other than:
 - (a) that part of Southern Link Section 1:
 - (i) between Punt Road and the exit to Boulton Parade; and
 - (ii) comprising Boulton Parade; and
 - (b) that part of the Southern Link leading into the Domain Tunnel between the eastern portal of that Tunnel and Punt Road.
 - Southern Link Section 5, between Swan Street Intersection and Punt Road.

Taxi Day Tolls (\$/Taxi)

8.

Taxi	Taxi Day toll
Metropolitan Taxi	15.95
A Taxi not being a Metropolitan Taxi	7.00

CityLink Melbourne intends that each Charge Toll, Maximum Charge Toll, Day Toll, Taxi Toll and Taxi Day Toll specified above will first apply in the quarter ending 30 June 2015.

Capitalised terms in this notice that are defined in the Concession Deed have the same meaning as given by the Concession Deed.

A. L. STREET	V. E. VASSALLO
Company Secretary	Director
CityLink Melbourne Limited	CityLink Melbourne Limited
(ABN 65 070 810 678)	(ABN 65 070 810 678)

Planning and Environment Act 1987

FRANKSTON PLANNING SCHEME

Notice of Approval of Amendment

Amendment C106

The Minister for Planning has approved Amendment C106 to the Frankston Planning Scheme.

The Amendment comes into operation on the date this notice is published in the Government Gazette.

The Amendment rezones part of 70 Overport Road, Frankston South, from Road Zone Category 2 to General Residential Zone – Schedule 1.

A copy of the Amendment can be inspected, free of charge, at the Department of Environment, Land, Water & Planning website at www.dtpli.vic.gov.au/publicinspection and free of charge, during office hours, at the offices of the Frankston City Council, 30 Davey Street, Frankston.

> JIM GARD'NER Executive Director Statutory Planning and Heritage Department of Environment, Land, Water & Planning

Planning and Environment Act 1987

GLEN EIRA PLANNING SCHEME

Notice of Approval of Amendment

Amendment C120

The Minister for Planning has approved Amendment C120 to the Glen Eira Planning Scheme.

The Amendment comes into operation on the date this notice is published in the Government Gazette.

The Amendment introduces the Public Open Space Contribution Policy at Clause 22.12, applies a revised Public Open Space Contribution for Subdivision in the Schedule to Clause 52.01 and amends Clause 21.13 Open Space.

A copy of the Amendment can be inspected, free of charge, at the Department of Environment, Land, Water & Planning website at www.dtpli.vic.gov.au/publicinspection and free of charge, during office hours, at the offices of the Glen Eira City Council, corner of Glen Eira and Hawthorn Roads, Caulfield.

> JIM GARD'NER Executive Director Statutory Planning and Heritage Department of Environment, Land, Water & Planning

Planning and Environment Act 1987

KINGSTON PLANNING SCHEME

Notice of Approval of Amendment

Amendment C121

The Minister for Planning has approved Amendment C121 to the Kingston Planning Scheme. The Amendment comes into operation on the date this notice is published in the Government Gazette.

The Amendment:

- introduces Schedule 3 to the Activity Centre Zone into the Kingston Planning Scheme and applies it to the Moorabbin Activity Centre;
- deletes Schedule 19 to the Design and Development Overlay; and
- modifies the Municipal Strategic Statement at Clause 21.05 Residential Land and Clause 21.06 Retail and Commercial Land Use introducing the 'Moorabbin Activity Centre Structure Plan' as a Reference Document.

A copy of the Amendment can be inspected, free of charge, at the Department of Environment, Land, Water & Planning website at www.dtpli.vic.gov.au/publicinspection and free of charge, during office hours, at the offices of the City of Kingston, Level 1, 1230 Nepean Highway, Cheltenham.

JIM GARD'NER Executive Director Statutory Planning and Heritage Department of Environment, Land, Water & Planning

Planning and Environment Act 1987

CORANGAMITE, FRANKSTON, HORSHAM, INDIGO, MANSFIELD, MAROONDAH, MOIRA, NILLUMBIK, NORTHERN GRAMPIANS, STONNINGTON, STRATHBOGIE, TOWONG, WANGARATTA AND WODONGA PLANNING SCHEMES

Notice of Approval of Amendment

Amendment GC20

The Minister for Planning has approved Amendment GC20 to the Corangamite, Frankston, Horsham, Indigo, Mansfield, Maroondah, Moira, Nillumbik, Northern Grampians, Stonnington, Strathbogie, Towong, Wangaratta and Wodonga Planning Schemes.

The Amendment comes into operation on the date this notice is published in the Government Gazette.

The Amendment updates clauses and schedules by replacing references to the former Residential 1 Zone and the Residential 2 Zone with the reformed residential zones in the Corangamite, Frankston, Horsham, Indigo, Mansfield, Maroondah, Moira, Nillumbik, Northern Grampians, Stonnington, Strathbogie, Towong, Wangaratta and Wodonga Planning Schemes.

A copy of the Amendment can be inspected, free of charge, at the Department of Environment, Land, Water & Planning website at www.dtpli.vic.gov.au/publicinspection and free of charge, during office hours, at the offices of the Corangamite Shire Council, 181 Manifold Street, Camperdown; Frankston City Council, 30 Davey Street, Frankston; Horsham Rural City Council, 18 Roberts Avenue, Horsham; Indigo Shire Council, 101 Ford Street, Beechworth; Mansfield Shire Council, 33 Highett Street, Mansfield; Maroondah City Council, 1 Civic Place, Ringwood; Moira Shire Council, 44 Station Street, Cobram; Nillumbik Shire Council, Civic Drive, Greensborough; Northern Grampians Shire Council, 63–65 Main Street, Stawell; City of Stonnington, 1251 High Street, Malvern; Strathbogie Shire Council, 109a Binney Street, Euroa; Towong Shire Council, 32 Towong Street, Tallangatta; Wangaratta Shire Council, 64–68 Ovens Street, Wangaratta; and Wodonga Shire Council, 104 Hovell Street, Wodonga.

> JIM GARD'NER Executive Director Statutory Planning and Heritage Department of Environment, Land, Water & Planning

ORDERS IN COUNCIL

Plant Biosecurity Act 2010

DECLARATION OF EXOTIC DISEASES AND AN EXOTIC PEST

Order in Council

The Governor in Council under section 5 of the **Plant Biosecurity Act 2010** declares the following to be exotic diseases.

Name	common name
Colletotrichum lupini (Bondar) Nirenberg et al.	lupin anthracnose
cucumber green mottle mosaic virus	CGMMV

The Governor in Council under section 5 of the **Plant Biosecurity Act 2010** declares the following to be an exotic pest.

Name	common name
Marchalina hellenica (Gennadius)	giant pine scale

This order takes effect from the day it is published in the Government Gazette.

Dated 10 March 2015 Responsible Minister: HON. JAALA PULFORD MP Minister for Agriculture

> YVETTE CARISBROOKE Clerk of the Executive Council

SUBORDINATE LEGISLATION ACT 1994 NOTICE THAT STATUTORY RULES ARE OBTAINABLE

Notice is hereby given under section 17(3) of the **Subordinate Legislation Act 1994** that the following Statutory Rules were first obtainable from SAI Global Bookshop, 85 Buckhurst Street, South Melbourne, on the date specified:

10.	Statutory Rule:	Supreme Court (Judicial Registrars Amendment) Rules 2015
	Authorising Act:	Supreme Court Act 1986 Constitution Act 1975 Corporations (Ancillary Provisions) Act 2001
	Date first obtainable: Code B	6 March 2015
11.	Statutory Rule:	Supreme Court (Chapter I Miscellaneous Amendments) Rules 2015
	Authorising Act:	Supreme Court Act 1986
	Date first obtainable: Code A	6 March 2015

PRICING FOR SPECIAL GAZETTE, PERIODICAL GAZETTE AND VICTORIAN LEGISLATION

Retail price varies according to the number of pages in each Victoria Government Special Gazette, Victoria Government Periodical Gazette and Victorian legislation. The table below sets out the prices that apply.

Price Code	No. of Pages (Including cover and blank pages)	Price*
А	1–16	\$4.00
В	17–32	\$6.00
С	33–48	\$8.20
D	49–96	\$12.90
Е	97–144	\$16.60
F	145–192	\$19.70
G	193–240	\$22.70
Н	241–288	\$24.10
Ι	289–352	\$27.20
J	353-416	\$31.70
К	417–480	\$36.20
L	481–544	\$42.20
М	545-608	\$48.25
N	609–672	\$53.35
0	673–736	\$60.30
Р	737–820	\$66.45
#Q	821-886	\$72.25
#R	887–950	\$77.05
#S	951–1016	\$82.30
#T	1017–1080	\$87.40
#U	1081–1146	\$92.65
#V	1147–1210	\$98.10
#W	1211–1276	\$103.20
#X	1277–1340	\$108.80
#Y	1341–1406	\$113.70

Price Code	No. of Pages (Including cover and blank pages)	Price*
#Z	1407–1470	\$119.05
#ZA	1471–1536	\$124.70
#ZB	1537–1610	\$129.45
#ZC	1611–1666	\$134.90
#ZD	1667–1730	\$140.00
#ZE	1731–1796	\$145.65
#ZF	1797–1860	\$150.90
#ZG	1861–1926	\$155.85
#ZH	1927–1990	\$161.50
#ZI	1991–2056	\$166.60

* All prices include GST

Printed as two volumes

bluestar # PRINT

The *Victoria Government Gazette* is published by Blue Star Print with the authority of the Government Printer for the State of Victoria

© State of Victoria 2015

This publication is copyright. No part may be reproduced by any process except in accordance with the provisions of the Copyright Act.

Address all enquiries to the Government Printer for the State of Victoria Level 2, 1 Macarthur Street Melbourne 3002 Victoria Australia

How To Order

	Retail & Mail Sales	Victoria Government Gazette Level 5, 460 Bourke Street Melbourne 3000
		PO Box 1957 Melbourne 3001
		DX 106 Melbourne
C	Telephone	(03) 8523 4601
FAX	Fax	(03) 9600 0478
	email	gazette@bluestargroup.com.au

Recommended Retail Price \$2.10 (includes GST)