

Victoria Government Gazette

By Authority of Victorian Government Printer

No. G 22 Thursday 4 June 2015

www.gazette.vic.gov.au

TABL	LE OF P	PROVISIONS	
Private Advertisements		Sales by the Sheriff	
Estates of Deceased Persons		Mario J. Corimbelly	1228
A. B. Natoli Pty Arthur J. Dines & Co.	1224 1224	Nathan Theo Kerkvliet and Rhiannon Jasmine Galley	1228
Bayside Solicitors	1224	Ronald Anthony McKenzie	1228
Bowlen Dunstan & Associates Pty Carew Counsel Solicitors	1224 1225	Wesley James Marshall and Phoebe Suzanne Hodson	1229
De Marco Lawyers Garden & Green	1225 1225	Government and Outer Budget Sector Agencies Notices	1230
Hicks Oakley Chessell Williams Hutchinson Legal I. Glenister & Associates	1225 1225 1225	Orders in Council Acts: Crown Land (Reserves);	127
James Higgins & Co. McCracken & McCracken	1225 1226	Land Acquisition and Compensation;	
Mulcahy Churkovich Lawyers Nevett Ford Lawyers	1226 1226	Land	
Russo Pellicano Carlei Sandhurst Trustees Limited	1226 1226		
SBA Law Slater & Gordon	1227 1227		
SLM Law White Cleland Pty Ltd	1227 1227		
Wilkens Roche Lawyers Willis Simmonds Lawyers	1227 1228		

Advertisers Please Note

As from 4 June 2015

The last Special Gazette was No. 140 dated 3 June 2015. The last Periodical Gazette was No. 1 dated 27 May 2015.

How To Submit Copy

- See our webpage www.gazette.vic.gov.au
- or contact our office on 8523 4601 between 8.30 am and 5.30 pm Monday to Friday

PUBLICATION OF THE VICTORIA GOVERNMENT GAZETTE (General) OUEEN'S BIRTHDAY WEEK 2015

Please Note New Deadlines for General Gazette G23/15:

The Victoria Government Gazette (General) for Queen's Birthday week (G23/15) will be published on **Thursday 11 June 2015**.

Copy deadlines:

Private Advertisements
Government and Outer
Budget Sector Agencies Notices

9.30 am on Friday 5 June 2015

9.30 am on Tuesday 9 June 2015

Office Hours:

The Victoria Government Gazette Office is open during normal office hours over the holiday period, i.e. 8.30 am to 5.30 pm Monday to Friday, excluding public holidays. Where urgent gazettal is required after hours, arrangements should be made with the Government Gazette Officer on 0419 327 321.

JENNY NOAKES Government Gazette Officer

PRIVATE ADVERTISEMENTS

Re: DOMENICO MAURO, late of Unit 2, 19 Westbrook Avenue, Kew East, Victoria, butcher, deceased.

Creditors, next-of-kin and others having claims in respect of the estate of the deceased, who died on 6 February 2015, are required by the trustee, Julien Domenico Mauro, to send particulars to the trustee, care of the undermentioned solicitors, by a date not later than two months from the date of publication hereof, after which date the trustee may convey or distribute the assets, having regard only to the claims of which he has notice.

A. B. NATOLI PTY, solicitors, 24 Cotham Road, Kew 3101.

BOSILKA JOSEVSKI, late of 10 Empire Street, Preston, Victoria 3072, in the State of Victoria, pensioner, deceased.

Creditors, next-of-kin and others having claims in respect of the estate of the deceased, who died on 20 July 2013, are required by the executor, Tome Josevski, care of Arthur J. Dines & Co., solicitors, 2 Enterprise Drive, Bundoora, in the said State, to send particulars to him by 3 August 2015, after which date the executor may convey or distribute the assets, having regard only to claims to which he has notice.

Dated 27 May 2015

ARTHUR J. DINES & CO., solicitors, 2 Enterprise Drive, Bundoora 3083.

JEAN DOROTHY PETERS, late of 53 Paddington Avenue, Carrum Downs, Victoria, process worker.

Creditors, next-of-kin and all others having claims in respect of the deceased, who died on 26 June 2014, are required by the executors, Nicola Peters and Jason Peters, to send particulars of such claims to them, in care of the undermentioned solicitors, within two months from the date of publication of this notice, after which date they will distribute the assets, having regard only to the claims of which they have notice.

BAYSIDE SOLICITORS, 36 Dandenong Road West, Frankston 3199. Ph: (03) 9781 4822. CHRISTOPHER WILLIAM SLOANE, late of 10 Fortescue Avenue, Seaford, Victoria, sales representative.

Creditors, next-of-kin and all others having claims in respect of the deceased, who died on 10 July 2014, are required by the administrator, Alan Geoffrey Sloane, to send particulars of such claims to him, in care of the undermentioned solicitors, within two months from the date of publication of this notice, after which date he will distribute the assets, having regard only to the claims of which he has notice.

BAYSIDE SOLICITORS, 36 Dandenong Road West, Frankston 3199. Ph: (03) 9781 4822.

DEBBIE LEE O'SHEA, late of 30 Shelley Harris Court, Kinglake, Victoria, office worker, deceased.

Creditors, next-of-kin and others having claims in respect of the estate of the abovenamed deceased, who died on 7 February 2009, are required by the trustees, Brian Andrew O'Shea and Ines Anna O'Shea, to send particulars of their claims to the trustees, care of the undermentioned solicitors, by a date not later than 60 days from the date of publication hereof, after which date the trustees may convey or distribute the assets, having regard only to the claims of which they then have notice.

BOWLEN DUNSTAN & ASSOCIATES PTY, ACN 068 823 192, solicitors for the applicant, 38 Beetham Parade, Rosanna 3084.

GRAHAM PATRICK O'SHEA, late of 30 Shelley Harris Court, Kinglake, Victoria, cabinet maker, deceased.

Creditors, next-of-kin and others having claims in respect of the estate of the abovenamed deceased, who died on 7 February 2009, are required by the trustees, Brian Andrew O'Shea and Ines Anna O'Shea, to send particulars of their claims to the trustees, care of the undermentioned solicitors, by a date not later than 60 days from the date of publication hereof, after which date the trustees may convey or distribute the assets, having regard only to the claims of which they then have notice.

BOWLEN DUNSTAN & ASSOCIATES PTY, ACN 068 823 192, solicitors for the applicant, 38 Beetham Parade, Rosanna 3084.

Re: Estate of JOHN OCKLEY THOMPSON, deceased, late of 4 Spring Road, Caulfield South, Victoria.

Creditors, next-of-kin and others having claims in respect of the estate of the deceased, who died on 15 January 2015, are required by the executor, Bronwen Elizabeth Thompson, to send particulars to Carew Counsel Solicitors of Level 7, 555 Lonsdale Street, Melbourne, Victoria, by 23 July 2015, after which the executor will distribute the assets, having regard only to the claims of which she has notice.

Re: DEAN CHRISTOPHER COURTS, late of 1 Yelta Court, Coolaroo, Victoria, transport, deceased.

Creditors, next-of-kin and others having claims in respect of the estate of the deceased, who died on 5 July 2014, are required by the trustees, Christopher Dean Courts, Debra Lee Courts and Sarah Jane Purcell, to send particulars to the trustees, care of the undermentioned solicitors, within 60 days from the publication hereof, after which date the trustees may convey or distribute the assets, having regard only to the claims of which the trustees have notice.

DE MARCO LAWYERS, 794A Pascoe Vale Road, Glenroy 3046.

Re: Estate FRANCESCO FAZZALORI, deceased.

Creditors, next-of-kin and others having claims in respect of the estate of the deceased, who died on 10 March 2015, are required by the trustee, Janine Frances Fazzalori, to send particulars to her, care of the undersigned, within 60 days from the date of publication of this notice, after which date the trustee may convey or distribute the assets, having regard only to the claims of which she then has notice.

GARDEN & GREEN, lawyers, 4 McCallum Street, Swan Hill, Victoria 3585.

Re: Estate of JOSEPH CALLINAN.

Creditors, next-of-kin and others having claims against the estate of JOSEPH CALLINAN, late of 10 Simon Street, Blackburn, Victoria, sales representative, deceased, who died on 11 August 2013, are requested to send

particulars of their claims to the executor, care of the undermentioned lawyers, by 5 August 2015, after which date he will distribute the assets, having regard only to the claims of which he then has notice.

HICKS OAKLEY CHESSELL WILLIAMS, lawyers,

The Central 1, Level 2, Suite 17, 1 Ricketts Road, Mount Waverley, Victoria 3149.

Re: IRENE HELEN WEBSTER, late of 58 Mount Dandenong Road, Croydon, Victoria 3136, deceased.

Creditors, next-of-kin and others having claims in respect of the estate of the deceased, who died on 13 September 2014, are required by the trustees, Alan John Albert Webster, Mark Robert Ian Webster and Matthew William Desmond Webster, to send particulars to them, care of the undersigned, by 13 August 2015, after which date the trustees may convey or distribute the assets, having regard only to the claims of which they then have notice.

HUTCHINSON LEGAL, 12 Warrandyte Road, Ringwood, Victoria 3134.

Estate of SUSAN ELIZABETH JENKINS, deceased.

Creditors, next-of-kin and others having claims in respect of the estate of SUSAN ELIZABETH JENKINS, late of 42 Range Avenue, Heathcote Junction, Victoria, deceased, who died on 5 November 2014, are required to send particulars of their claims to the executor, Scott Cameron Misson, care of the undermentioned legal practitioners, by 30 July 2015, after which the executor will distribute the assets, having regard only to the claims of which he then has notice.

I. GLENISTER & ASSOCIATES,legal practitioners,421 Bell Street, Pascoe Vale, Victoria 3044.

Re: MARGARET SYLVIA LODGE, late of 9–15 Kent Street, Glen Iris, Victoria, widow, deceased.

Creditors, next-of-kin and others having claims in respect of the estate of the deceased, who died on 5 February 2015, are required by

the executors, Jennifer Margaret McCormick and Vanessa Elizabeth Landale, care of James Higgins & Co., 443 Little Collins Street, Melbourne, to send particulars of their claims to the executors, care of the undermentioned solicitors, by 3 August 2015, after which date the executors will convey or distribute the assets, having regard only to the claims of which the executors then have notice.

JAMES HIGGINS & CO., solicitors, 443 Little Collins Street, Melbourne 3000.

LLOYD KEITH MORRIS, late of 1 St Johns Lane, Mt Eliza, Victoria, retired, deceased.

Creditors, next-of-kin and others having claims in respect of the estate of the deceased, who died on 17 November 2013, are required by the executors, Jillian Margaret Branigan and Heather Meredith Edwards, to send particulars to them, care of the undermentioned solicitors, by 5 August 2015, after which date the executors may convey or distribute the assets, having regard only to the claims of which they then have notice.

McCRACKEN & McCRACKEN, lawyers, 60 Railway Road, Blackburn, Victoria, Australia

Re: DENNIS SAMOLIN, late of Apartment 6, 355 Beaconsfield Parade, St Kilda, Victoria 3182, tram driver, deceased.

Creditors, next-of-kin and others having claims in respect of the estate of the deceased, who died on 19 October 2013, are required by the administrator, Gary Samolin, to send particulars to the administrator, care of the undermentioned solicitors, by 10 August 2015, after which date the administrator may convey or distribute the assets, having regard only to the claims of which the administrator then has notice.

MULCAHY CHURKOVICH LAWYERS, HO4, Level 4, 521 Toorak Road, Toorak 3142.

LORNA IDA DEANS, late of 53 Broadway, Bonbeach, Victoria 3196, clerk, deceased.

Creditors, next-of-kin and others having claims in respect of the estate of the deceased, who died on 28 August 2014, are required by David Francis Stratton, the executor of the

Will of the deceased, to send particulars of their claims to him, care of the undermentioned solicitors, by 5 August 2015, after which date the executor may convey or distribute the assets, having regard only to the claims of which he then has notice.

NEVETT FORD LAWYERS, Level 16, 525 Collins Street, Melbourne 3000. Contact: Jianwen Hu

JOHN BENNETT RICHARDSON, late of 99 Simpson Street, East Melbourne, Victoria 3002, retired surgeon, deceased.

Creditors, next-of-kin and others having claims in respect of the estate of the deceased, who died on 8 December 2014, are required by Megan Joy McSwain, the executrix of the Will of the deceased, to send particulars of their claims to her, care of the undermentioned solicitors, by 5 August 2015, after which date the executrix may convey or distribute the assets, having regard only to the claims of which she then has notice.

NEVETT FORD LAWYERS, Level 16, 525 Collins Street, Melbourne 3000. Contact: Jianwen Hu.

Re: ANGELA FABIAN, late of Central Park Nursing Home, 101 Punt Road, Windsor, in the State of Victoria, widowed, deceased.

Creditors, next-of-kin and others having claims in respect of the estate of the deceased, who died on 20 November 2014, are required by Roberto Novotny (in the Will called Robert Novotny), the trustee of the estate of the deceased, to send particulars of their claims to him, care of the undermentioned lawyers, by 12 August 2015, by which date the trustee may convey or distribute the assets, having regard only to the claims of which the trustee has notice. RUSSO PELLICANO CARLEI, lawyers,

43 Atherton Road, Oakleigh, Victoria 3166.

Re: WALTER EDWARD FINCH, late of 8 Dray Lane, Marong, Victoria, textile supervisor, deceased.

Creditors, next-of-kin and others having claims in respect of the estate of the deceased, who died on 21 April 2015, are required by the trustee, Sandhurst Trustees Limited, ACN 004 030 737, of 18 View Street, Bendigo, Victoria,

to send particulars to the trustee by 5 August 2015, after which date the trustee may convey or distribute the assets, having regard only to the claims of which the trustee then has notice.

SANDHURST TRUSTEES LIMITED, 18 View Street, Bendigo 3550.

Re: VINCENT DANIEL LAFFAN, late of 35 Wilkur Street, Cobram, Victoria, retired, deceased.

Creditors, next-of-kin and others having claims in respect of the estate of the deceased, who died on 2 April 2015, are required by the trustee, Sandhurst Trustees Limited, ACN 004 030 737, of 18 View Street, Bendigo, Victoria, to send particulars to the trustee by 5 August 2015, after which date the trustee may convey or distribute the assets, having regard only to the claims of which the trustee then has notice.

SANDHURST TRUSTEES LIMITED, 18 View Street, Bendigo 3550.

Re: RODNEY LAWRANCE PEGG, late of Victoria Heights Nursing Home, 41–47 Victoria Street, Ironbark, Victoria, flight administrative officer, deceased.

Creditors, next-of-kin and others having claims in respect of the estate of the deceased, who died on 8 March 2015, are required by the trustee, Margaret Jean Pegg, care of Sandhurst Trustees Limited, ACN 004 030 737, of 18 View Street, Bendigo, Victoria, to send particulars to the trustee by 4 August 2015, after which date the trustee may convey or distribute the assets, having regard only to the claims of which the trustee then has notice.

SANDHURST TRUSTEES LIMITED, 18 View Street, Bendigo 3550.

Re: PIK CHEE TANG, deceased.

Creditors, next-of-kin and others having claims in respect of the estate of PIK CHEE TANG (in the Will called Tang Pik Chee), deceased, late of Unit 8/4 Terry Street, Balwyn, Victoria 3103, widow, who died on 4 February 2015, are required by the trustee, Dominic Tak Kai Lai, care of SBA Law, Level 13, 607 Bourke Street, Melbourne, Victoria, by 3 August 2015, after which date the trustee may convey or distribute the assets, having regard only to the claims of which the trustee then has notice.

SBA LAW.

Level 13, 607 Bourke Street, Melbourne, Victoria 3000.

Creditors, next-of-kin and others having claims in respect of the estate of PRADEEP VRAJLALL SONI, deceased intestate, late of 113/233 Dandenong Road, Windsor, financial advisor, who died on 3 March 2014, are requested to send particulars of their claims to the administrator, Yajna Soni, care of the undersigned solicitors, by 7 August 2015, after which date she will convey or distribute the assets, having regard only to the claims of which she then has notice.

SLATER & GORDON, solicitors, 100 Paisley Street, Footscray 3011.

Re: LILLIAN DORIS MORGAN, late of Lovely Banks Nursing Home, 5 Victoria Street, Cobden, Victoria, widow, deceased.

Creditors, next-of-kin and others having claims in respect of the estate of the deceased, who died on 10 September 2014, are required by the deceased's personal representatives, Bernard James Sinnott, Lawrence Maxwell Telford and Elaine Betty Telford, to send particulars to them, care of the undermentioned lawyers, by 3 August 2015, after which date the personal representatives may convey or distribute the assets, having regard only to the claims of which they then have notice.

SLM LAW, lawyers and advisors, 17 Pike Street, Camperdown, Victoria 3260.

Re: GLADYS ADA CARISS, late of Unit 1, 36 York Street, Bonbeach, Victoria, retired, deceased.

Creditors, next-of-kin and others having claims in respect of the estate of the deceased, who died on 27 December 2014, are required by the trustees, Julie Anne Baker and Anthony Stuart Cariss, to send particulars to the trustees, care of the undermentioned solicitors, by a date not later than two months from the date of publication of this notice, after which date the trustees may convey or distribute the assets, having regard only to the claims of which the trustees have notice.

WHITE CLELAND PTY LTD, solicitors, 3/454 Nepean Highway, Frankston 3199.

LEANNE JOAN BROOKS, late of 27 Laburnum Street, Blackburn 3130.

Creditors, next-of-kin and others having claims in respect of the estate of the deceased, who died on 19 November 2014, are required by

the executor, Jeanette Caroline Coulter, to send particulars to the undermentioned solicitors in 60 days, after which date the executor may convey or distribute the assets, having regard only to the claims of which the executor has notice.

WILKENS ROCHE LAWYERS, PO Box 18, Williamstown 3016.

Re: The estate of BETTY LORRAINE JACOBS, late of Mayflower Brighton, 7 Centre Road, Brighton East, Victoria.

Creditors, next-of-kin and others having claims in respect of the estate of the deceased, who died on 6 February 2015, are required by the executors, Heather Jacqueline Bransgrove and Fay Elaine Philippe, to send particulars to them, care of the undersigned solicitors, by 7 August 2015, after which date the executors may convey or distribute the assets, having regard only to the claims of which the executors have notice.

WILLIS SIMMONDS LAWYERS, legal practitioners, 6/1 North Concourse, Beaumaris 3193.

ADVERTISEMENT OF AUCTION BY THE SHERIFF

On Thursday 9 July 2015 at 1.30 pm in the afternoon at the Sheriff's Office, 444 Swanston Street, Carlton (unless process be stayed or satisfied).

All the estate and interest (if any) of Mario J. Corimbelly of 7 Hazeldean Court, Hampton Park, as shown on Certificate of Title as Mario Jaques Mervyn Corimbelly, sole proprietor of an estate in fee simple in the land described on Certificate of Title Volume 09749 Folio 448, upon which is erected a house and known as 7 Hazeldean Court, Hampton Park, will be auctioned by the Sheriff.

Registered Mortgage (Dealing Number AG832998B) and Covenant D688158 affect the said estate and interest.

The Sheriff is unable to provide access to this property.

Terms: 10% deposit on the fall of the hammer. Balance within 14 days unless as stated in particulars of sale in contract of sale. Payment is by cheque only.

Please contact Sheriff's Asset Administration Services by email at realestatesection@justice. vic.gov.au for an information sheet on Sheriff's auctions, a contract of sale and any other enquiries.

SHERIFF

ADVERTISEMENT OF AUCTION BY THE SHERIFF

On Thursday 9 July 2015 at 1.30 pm in the afternoon at the Sheriff's Office, 444 Swanston Street, Carlton (unless process be stayed or satisfied).

All the estate and interest (if any) of Nathan Theo Kerkvliet of 76 Melissa Way, Pakenham, joint proprietor with Rhiannon Jasmine Galley of an estate in fee simple in the land described on Certificate of Title Volume 11194 Folio 909, upon which is erected a house and known as 76 Melissa Way, Pakenham, will be auctioned by the Sheriff.

Registered Mortgage (Dealing Number AH185763B) and Registered Caveat (Dealing Number AL788557H) affect the said estate and interest. The Sheriff is unable to provide access to this property.

Terms: 10% deposit on the fall of the hammer. Balance within 14 days unless as stated in particulars of sale in contract of sale. Payment is by cheque only.

Please contact Sheriff's Asset Administration Services by email at realestatesection@justice. vic.gov.au for an information sheet on Sheriff's auctions, a contract of sale and any other enquiries.

SHERIFF

ADVERTISEMENT OF AUCTION BY THE SHERIFF

On Thursday 9 July 2015 at 1.30 pm in the afternoon at the Sheriff's Office, 444 Swanston Street, Carlton (unless process be stayed or satisfied).

All the estate and interest (if any) of Ronald Anthony McKenzie of Unit 8, 2 Goathlands Street, St Kilda East, sole proprietor of an estate in fee simple in the land described on Certificate of Title Volume 10685 Folio 502, upon which is erected a unit and known as Unit 8, 2 Goathlands Street, St Kilda East, will be auctioned by the Sheriff.

Registered Mortgage (Dealing Number AF693511P) and Owners Corporation 1 Plan No. PS504464W affect the said estate and interest.

The Sheriff is unable to provide access to this property.

Terms: 10% deposit on the fall of the hammer. Balance within 14 days unless as stated in particulars of sale in contract of sale. Payment is by cheque only.

Please contact Sheriff's Asset Administration Services by email at realestatesection@justice. vic.gov.au for an information sheet on Sheriff's auctions, a contract of sale and any other enquiries.

SHERIFF

ADVERTISEMENT OF AUCTION BY THE SHERIFF

On Thursday 9 July 2015 at 1.30 pm in the afternoon at the Sheriff's Office, 444 Swanston Street, Carlton (unless process be stayed or satisfied).

All the estate and interest (if any) of Wesley James Marshall and Phoebe Suzanne Hodson of Unit 2 Megan Place, 6 Bastow Road, Lilydale, joint proprietors of an estate in fee simple in the land described on Certificate of Title Volume 11303 Folio 223, upon which is erected a unit and known as Unit 2 Megan Place, 6 Bastow Road, Lilydale, will be auctioned by the Sheriff.

Registered Mortgage (Dealing Number AJ316785X) and Owners Corporation 1 Plan No. PS633108Y affect the said estate and interest.

The Sheriff is unable to provide access to this property.

Terms: 10% deposit on the fall of the hammer. Balance within 14 days unless as stated in particulars of sale in contract of sale. Payment is by cheque only.

Please contact Sheriff's Asset Administration Services by email at realestatesection@justice. vic.gov.au for an information sheet on Sheriff's auctions, a contract of sale and any other enquiries.

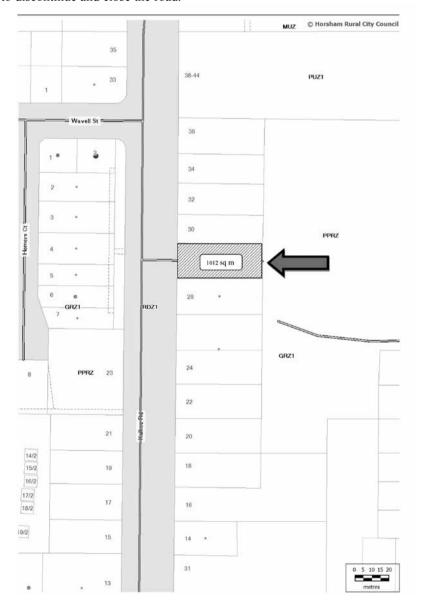
SHERIFF

GOVERNMENT AND OUTER BUDGET SECTOR AGENCIES NOTICES

HORSHAM RURAL CITY COUNCIL

Road Discontinuance

Pursuant to section 206 and Schedule 10, Clause 3 of the **Local Government Act 1989**, the Horsham Rural City Council, at its Ordinary Meeting on Monday 7 April 2015, resolved that the road between Kalkee Road and Dudley Cornell Park, Horsham, as indicated on the map below and shown by the hatching on the plan below, is not reasonably required as a road for public use and resolved to discontinue and close the road.

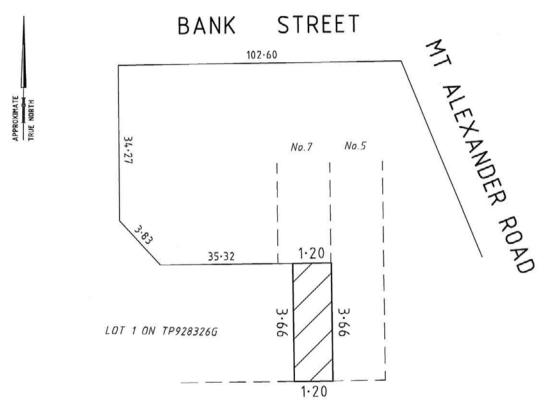


PETER F BROWN Chief Executive



ROAD DISCONTINUANCE

Pursuant to section 206 and Schedule 10, Clause 3 of the **Local Government Act 1989**, the Moonee Valley City Council, at its meeting on 26 May 2015 formed the opinion that the section of road abutting 5 Bank Street, Ascot Vale, shown hatched on the plan below, is not reasonably required as a road for public use and resolved to discontinue the road and sell the land to the abutting owners.

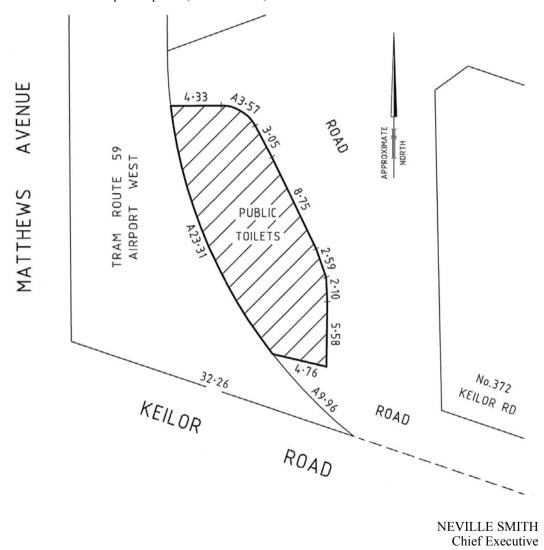


NEVILLE SMITH Chief Executive



ROAD DISCONTINUANCE

Pursuant to section 206 and Schedule 10, Clause 3 of the **Local Government Act 1989**, the Moonee Valley City Council, at its meeting on 26 May 2015 formed the opinion that the section of road abutting Keilor Road/Matthews Avenue Junction, Niddrie, shown hatched on the plan below, is not reasonably required as a road for public use and resolved to discontinue the road and retain the land for Municipal Purposes (Public Toilets).



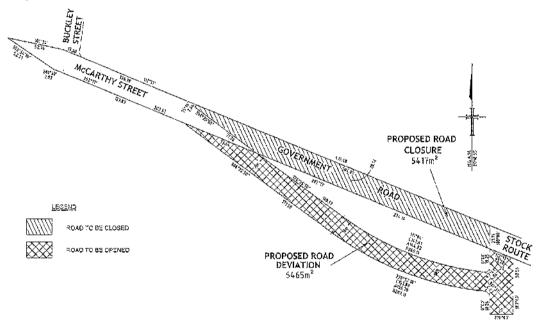
Victoria Government Gazette G 22 4 June 2015 1233



ROAD DEVIATION/LAND EXCHANGE/ROAD DECLARATION

Pursuant to section 207E and Clause 2 of Schedule 10 of the **Local Government Act 1989** (the Act), the Wodonga City Council, at its ordinary meeting of 17 November 2014, resolved to deviate the part of the existing government road and exchange that part of existing road shown hatched on the attached plan with part of the land contained in Lot H3 on Plan of Subdivision 632876F and create the road cross-hatched on the plan, to facilitate extension of McCarthy Street to the west.

Under Clause 2(2) of Schedule 10 of the Act, consent was obtained on 14 July 2014 from the Minister for Environment and Climate Change, as the Responsible Minister administering the **Land Act 1958** (under delegated authority), to the proposed deviation and land exchange as shown on the plan below.



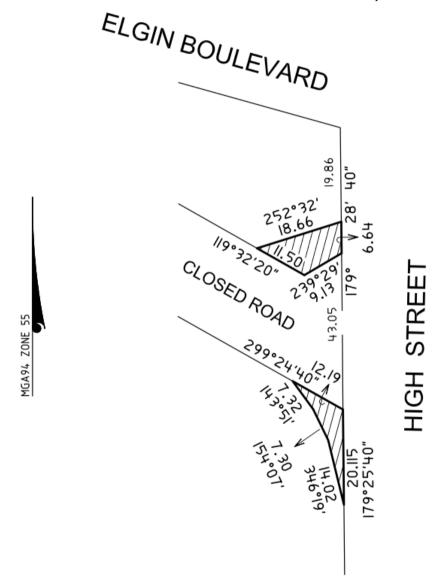
Pursuant to section 204(1) of the Act, Council declares the area cross-hatched as Public Highway.

PATIENCE HARRINGTON
Chief Executive Officer
City of Wodonga



ROAD DISCONTINUANCE

At its meeting on 20 April 2015 and acting under Clause 3 of Schedule 10 to the **Local Government Act 1989** (Vic.), Wodonga City Council resolved to discontinue and transfer the roads known as part former Elgin Boulevard, Wodonga, being the land contained in Certificates of Title Volume 9856 Folio 929 and Volume 8965 Folio 270 and shown hatched on the plan below.



PATIENCE HARRINGTON Chief Executive Officer Wodonga City Council



— City of — STONNINGTON

Road Management Act 2004

NOTICE OF CHANGE TO STONNINGTON'S REGISTER OF PUBLIC ROADS 2015

In accordance with sections 11 and 12(4) of the **Road Management Act 2004** (Act), the City of Stonnington (Council) gives notice of the following proposed updates to the Register of Public Roads:

- Remove the road known as Crews Street, Windsor, and reclassify as a private road.
- Remove the road listed as Devenish Court, Windsor, and reclassify as a private road.
- Remove the road listed as Z2 Malvern Road 661–663 Laneway and reclassify as a private road.
- Remove only the adversely possessed section of road from Z2 – 8 Soudan Street to 37 Evandale Road – Laneway.

Any enquiries about the updates to Stonnington's Register of Public Roads may be directed to Tze-Sian Hor, Asset Management Coordinator on telephone 0467 720 551 or by email at thor@stonnington.vic.gov.au

WARREN ROBERTS Chief Executive Officer

Planning and Environment Act 1987

CORANGAMITE PLANNING SCHEME

Notice of Preparation of Amendment Amendment C42

The Corangamite Shire Council has prepared Amendment C42 to the Corangamite Planning Scheme.

The land affected by the Amendment is six volcanic features within the Corangamite Shire. These features are Mount Koang, Wiridgil Hills, Mount Myrtoon, Lake Purrumbete, Staughton Hill and Cobrico Swamp.

The Amendment proposes to make mapping corrections to six volcanic features that are incorrectly mapped under the Significant Landscape Overlay Schedule 1.

You may inspect the Amendment, any documents that support the Amendment and the explanatory report about the Amendment, free of charge, at the following locations: during office hours, at the office of the planning authority, Corangamite Shire Council, 181 Manifold Street, Camperdown, Victoria 3260; and at the Department of Environment, Land, Water and Planning website, www.dtpli.vic.gov.au/publicinspection

Any person who may be affected by the Amendment may make a submission to the planning authority. Submissions must be made in writing giving the submitter's name and contact address, clearly stating the grounds on which the Amendment is supported or opposed and indicating what changes (if any) the submitter wishes to make.

Name and contact details of submitters are required for Council to consider submissions and to notify such persons of the opportunity to attend Council meetings and any public hearing held to consider submissions. In accordance with the **Planning and Environment Act 1987**, Council must make available for inspection a copy of any submissions made.

The closing date for submissions is 6 July 2015. A submission must be sent to the Corangamite Shire Council.

ANDREW MASON Chief Executive Officer

Planning and Environment Act 1987

EAST GIPPSLAND PLANNING SCHEME

Notice of Preparation of Amendment Amendment C127

The East Gippsland Shire Council has prepared Amendment C127 to the East Gippsland Planning Scheme.

The land affected by the Amendment is all urban land located within Bairnsdale.

The Amendment proposes to update the Municipal Strategic Statement to guide the growth and development of Bairnsdale over the next 20 years. The Amendment proposes to implement key recommendations of three completed strategic studies undertaken and adopted by Council during 2009–2014.

The Amendment proposes to introduce three Council Strategies as reference documents within the East Gippsland Planning Scheme. These documents include:

- Bairnsdale Growth Strategy, November 2009
- Re-Imagining Bairnsdale Master Plan, Volumes 1 and 2, May 2013
- Improving Walking and Wayfinding in the Bairnsdale CBD – Report, May 2011.

You may inspect the Amendment, any documents that support the Amendment and the explanatory report about the Amendment, free of charge, during office hours, at the following offices of East Gippsland Shire Council: Corporate Centre, 273 Main Street, Bairnsdale, Victoria 3875; Paynesville Service Centre, 55 The Esplanade, Paynesville, Victoria 3880; Lakes Entrance Service Centre, 18 Mechanics Street, Lakes Entrance, Victoria 3909; Omeo Service Centre, 179 Day Avenue, Omeo. Victoria 3898: Orbost Service Centre. 1 Ruskin Street, Orbost, Victoria 3888; Mallacoota Service Centre, 70 Maurice Avenue, Mallacoota, Victoria 3892; Bendoc Resource Centre, 18 Dowling Street, Bendoc; Buchan Neighbourhood House, 6 Centre Road, Buchan; and Cann River Community Centre, Princes Highway, Cann River.

You may also inspect the Amendment online at the Department of Environment, Land, Water and Planning website, www.dtpli.vic.gov.au/publicinspection

Any person who may be affected by the Amendment may make a submission to the planning authority. Submissions must be made in writing giving the submitter's name and contact address, clearly stating the grounds on which the Amendment is supported or opposed and indicating what changes (if any) the submitter wishes to make.

Name and contact details of submitters are required for Council to consider submissions and to notify such persons of the opportunity to attend Council meetings and any public hearing held to consider submissions. In accordance with the **Planning and Environment Act 1987**, Council must make available for inspection a copy of any submissions made.

The closing date for submissions is 4 July 2015. A submission must be sent to Fiona Weigall, Manager of Strategic Planning at East Gippsland Shire Council, PO Box 1618, Bairnsdale, Victoria 3875. Alternatively submissions may be lodged by email to feedback@egipps.vic.gov.au; please include the words 'Attention Strategic Planning Manager – Submission for Amendment C127' in the title.

The following panel hearing dates have been set for this Amendment:

- directions hearing: to commence in the week of 28 September 2015.
- panel hearing: to commence in the week of 21 October 2015.

If you have any queries regarding this matter please contact Bianca Wilkin, Strategic Planner for East Gippsland Shire by email at biancaw@egipps.vic.gov.au or by telephone on 03 5153 9500.

FIONA WEIGALL Manager Strategic Planning

Planning and Environment Act 1987

MELTON PLANNING SCHEME Notice of Preparation of Amendment Amendment C138

The Melton City Council has prepared Amendment C138 to the Melton Planning Scheme.

The land affected by the Amendment is 1665–1715 Mount Cottrell Road, Mount Cottrell (Lot 3 on Plan of Subdivision LP141929).

The Amendment proposes to insert a new Incorporated Document titled 'Mount Cottrell Class A Recycled Water Storage Facility, March 2015' into the Melton Planning Scheme. This document will outline the use and development requirements of a 5.1 hectare 'reserve' for a Utility Installation (comprising three 9.67 ML water tanks, earthen bunds, vehicle access track, fencing and landscaping of this site).

The Amendment also proposes to apply the Public Acquisition Overlay to secure the land for the proposed 'reserve' and associated use and development.

You may inspect the Amendment, any documents that support the Amendment and the explanatory report about the Amendment, free of

charge, at the following locations: during office hours, at the office of the planning authority, Melton City Council, Civic Centre, 232 High Street, Melton, Victoria 3337; Melton City Council, Caroline Springs Civic Centre/Library, 193–201 Caroline Springs Boulevard, Caroline Springs, Victoria 3023; and at the Department of Environment, Land, Water and Planning website, www.dtpli.vic.gov.au/publicinspection

Any person who may be affected by the Amendment may make a submission to the planning authority. Submissions must be made in writing giving the submitter's name and contact address, clearly stating the grounds on which the Amendment is supported or opposed and indicating what changes (if any) the submitter wishes to make.

Name and contact details of submitters are required for Council to consider submissions and to notify such persons of the opportunity to attend Council meetings and any public hearing held to consider submissions. In accordance with the **Planning and Environment Act 1987**, Council must make available for inspection a copy of any submissions made.

The closing date for submissions is Thursday 2 July 2015. A submission must be sent to the Manager Planning and Environment, Melton City Council, 232 High Street (PO Box 21) Melton, Victoria 3337.

The following panel hearing dates have been set for this Amendment:

- directions hearing: to commence in the week of 22 September 2015.
- panel hearing: to commence in the week of 20 October 2015.

KEL TORI Chief Executive

Planning and Environment Act 1987

MOUNT ALEXANDER PLANNING SCHEME

Notice of Preparation of Amendment Amendment C74

The Mount Alexander Shire Council has prepared Amendment C74 to the Mount Alexander Planning Scheme.

The land affected by the Amendment is located at 92 Kennedy Street, Castlemaine, formally described as CA 1–5 and CA 20 Section 6, Parish of Castlemaine.

The Amendment proposes to rezone land as described above from Industrial 1 Zone (IN1Z) to General Residential Zone (GRZ), and applies the Development Plan Overlay Schedule 8 (DPO8) and Design and Development Overlay Schedule 13 (DDO13).

You may inspect the Amendment, any documents that support the Amendment and the explanatory report about the Amendment, free of charge, at the following locations: during office hours, at the office of the planning authority, Mount Alexander Shire Council, corner of Lyttleton and Lloyd Streets, Castlemaine; or at the Department of Environment, Land, Water and Planning website, www.dtpli.vic.gov.au/publicinspection

Any person who may be affected by the Amendment may make a submission to the planning authority. Submissions must be made in writing giving the submitter's name and contact address, clearly stating the grounds on which the Amendment is supported or opposed and indicating what changes (if any) the submitter wishes to make.

Name and contact details of submitters are required for Council to consider submissions and to notify such persons of the opportunity to attend Council meetings and any public hearing held to consider submissions. In accordance with the **Planning and Environment Act 1987**, Council must make available for inspection a copy of any submissions made.

The closing date for submissions is 6 July 2015. A submission must be sent to the Mount Alexander Shire Council: by post: PO Box 185, Castlemaine, Victoria 3450; hand delivered: corner of Lyttleton and Lloyd Streets, Castlemaine, Victoria 3450; by email: info@mountalexander.vic.gov.au

The following panel hearing dates have been set for this Amendment:

- directions hearing: week commencing 14 September 2015.
- panel hearing: week commencing 12 October 2015.

PHIL ROWLAND Chief Executive Officer

Creditors, next-of-kin and others having claims against the estate of any of the undermentioned deceased persons are required to send particulars of their claims to State Trustees Limited, ABN 68 064 593 148, of 1 McNab Avenue, Footscray, Victoria 3011, the personal representative, on or before 6 August 2015, after

which date State Trustees Limited may convey or distribute the assets, having regard only to the claims of which State Trustees Limited then has notice.

EDEN, Marjorie Inez, late of Eden Park Aged Care, 31 Thompson Street, Whittington, Victoria, gentlewoman, deceased, who died on 13 March 2015.

KENNER, June Kathleen, late of TLC Noble Park, 55 Thomas Street, Noble Park, Victoria, deceased, who died on 10 April 2014. Date of Grant 18 May 2015.

Dated 28 May 2015

STEWART MacLEOD Manager

Associations Incorporation Reform Act 2012SECTION 135

I, David Joyner, Deputy Registrar under the **Associations Incorporation Reform Act 2012** (the Act), under delegation provided by the Registrar, hereby give notice that, pursuant to section 135(3) of the Act, I intend to cancel the incorporation of the incorporated associations mentioned below:

'Oz-Mak' Theatre Company Inc.; Agape Pet Bereavement Services Inc.; Ahlul Bait Islamic Association Inc.; Alparaclete Group for Humanitarian Services Inc.; Aluminium and Glass Fabricators Association Inc.: Bishop James Memorial Camp and Conference Centre - Stuart Mill Inc.; Darebin Women's Housing & Support Service Inc.; East St Kilda Community Church Inc.; Eastern Touch Football Inc.; New Horizons Community Restoration Inc.; Triton Woodworker's Club Geelong Inc.; United Somali Roots (USR) Australia Inc.; Vic-Lanka Literature & Arts Foundation Inc.; Victorian Association of Trackers and Stablehands Inc.; Victorian Country and Regional Party Inc.; Victorian Drag Industry Variety Awards Committee Inc.; Victorian Ethnic Small Business Association Inc.; Victorian Ocean Access Fishermans Association Inc.; Victorian Samity of Bangladesh Inc.; Volunteers Inc.; W.A.B.B.A. Australia Inc.; Warragul In-Line Hockey Club Inc.; Warrnambool Roller Hockey Club Inc.; West Victorian Land Management Alliance Inc.; Western Suburbs Turkish Association Inc.; Whitehorse City Charges Inc.;

Wyndham Ethnic Communities Council Inc.; Wyndham-Multicultural Committee Inc.; Yarra Ranges Soccer Club Inc.

I further advise that unless a person makes a written objection to cancellation to the Registrar within 28 days of the date of this notice, I intend to cancel the incorporation of the incorporated associations mentioned above.

Dated 4 June 2015

DAVID JOYNER
Deputy Registrar of
Incorporated Associations
PO Box 4567
Melbourne, Victoria 3001

Associations Incorporation Reform Act 2012SUB-SECTION 138

I, David Joyner, Deputy Registrar of Incorporated Associations, under delegation provided by the Registrar, hereby give notice that an application for the voluntary cancellation of incorporation, pursuant to section 136 of the Act, has been received by the Registrar from each of the associations mentioned below:

'The Auxiliary Mayday Hills Hospital Beechworth & District' Inc.; 65's Golf Club Inc.; Aids & Equipment Action Alliance Inc.; Beaufort Blue Light Youth Club Inc.; Bellarine Peninsula Tourism Inc.; Brianna Calisthenics Inc.; Build Foundation Inc.; Carnegie Playgroup Inc.; Comeback Sheep Breeder's Association of Australia Inc.; Diamond Way Buddhist Association of Victoria Inc.; Disability in Service Training Support Service Inc.; Doutta Galla Ladies Probus Club Inc.; Frankston North Community Group Inc.: Free Public Transport Inc.; Geriaction (Victoria) Inc.; Hughes Creek Group Inc.; Iit Foundation Australia Inc.; Ladies Probus Club of Central Park Malvern Inc.; Mill Park Social Club Inc.; NEC Social Club Inc.; Open Door (Seaford) Inc.; Platinum Taxi's Association Inc.; Rowanview Playgroup Inc.; Southern Peninsula Organ Society Inc.; Southern Peninsula Spiritual Church Inc.; The Tithing Tree Inc.; Traralgon & District Horse Trail Riding Club Inc.; Victorian Croatian Cultural Charities Centre Inc.; Vietnamese Cultural Group of Brimbank Inc.; VSL Squash League Inc.; Window Coverings Association of Australia (Vic. & Tas.) Inc.; Woomelang Cricket Club Inc.

I further advise that unless a person makes a written objection to cancellation to the Registrar within 28 days of the date of this notice, I intend to cancel the incorporation of the incorporated associations mentioned above.

Dated 4 June 2015

DAVID JOYNER
Deputy Registrar of
Incorporated Associations
PO Box 4567
Melbourne, Victoria 3001

Cemeteries and Crematoria Act 2003

SECTION 41(1)

Notice of Approval of Cemetery Trust Fees and Charges

I, Clare Betts, as Delegate of the Secretary to the Department of Health and Human Services for the purposes of section 40(2) of the Cemeteries and Crematoria Act 2003, give notice that I have approved the scales of fees and charges fixed by the following cemetery trust/s.

Cathkin (Molesworth) Cemetery Trust Numurkah-Wunghnu Cemetery Trust

The approved scales of fees and charges will take effect from the date of publication of this notice in the Victoria Government Gazette and will be published on the internet.

The fees will be published on the internet at http://www.health.vic.gov.au/cemeteries
Dated 29 May 2015

CLARE BETTS
Acting Manager
Cemeteries and Crematoria Regulation Unit

Children's Services Act 1996

NOTICE OF EXEMPTION

Under section 29A(2) of the **Children's Services Act 1996**, the Secretary, Department of Education and Training, hereby declares that Swifts Creek Community Centre Childcare, licence ID 2832, is exempt from the qualified staff member requirements as set out in regulations 55(2)(a)(ii), 55(2)(b)(ii) and 55(3) of the Children's Services Regulations 2009.

Under section 25P(1) of the **Children's Services Act 1996**, the Secretary, Department of Education and Training, also imposes the following additional conditions on Swifts Creek Community Centre Childcare, licence ID 2832:

- No more than one nominated staff member can be counted in the child/qualified staff ratios.
- 2. The nominated staff member must be enrolled in and studying for an approved post-secondary early childhood qualification.
- 3. The nominated staff member must be mentored by a qualified early childhood person.
- Details of the nominated staff member's enrolment and progress towards attaining an approved post-secondary early childhood qualification must be held on the nominated staff member's staff record.
- 5. The licensee must advise the Department of Education and Training within 48 hours of any changes that may prevent the service from complying with the exemption and its conditions.

This exemption and these additional conditions remain in force until 31 December 2016 unless revoked earlier.

Dated 22 May 2015

KYM PEAKE Acting Secretary Department of Education and Training

Children's Services Act 1996

NOTICE OF EXEMPTION

Under section 29A(2) of the **Children's Services Act 1996**, the Secretary, Department of Education and Training, hereby declares that Kaniva Children's Service, licence ID 10242, is exempt from the qualified staff member requirements as set out in regulations 53(1)(a)(ii), 53(1)(b)(ii) and 53(2), and the minimum training requirements as set out in regulation 60 of the Children's Services Regulations 2009.

Under section 25P(1) of the **Children's Services Act 1996**, the Secretary, Department of Education and Training, also imposes the following additional conditions on Kaniva Children's Service, licence ID 10242:

- 1. A nominated staff member who holds a Bachelor of Education and is enrolled in and studying for an approved post-secondary early childhood qualification can be counted in the child/qualified staff ratios prescribed in regulations 53(1)(a)(ii), 53(1)(b)(ii) and 53(2).
- 2. A nominated staff member who is enrolled in and studying for an approved post-secondary early childhood qualification is taken to meet the minimum training requirements prescribed in regulation 60.
- 3. Each nominated staff member must be mentored by a qualified early childhood person.
- 4. Details of each nominated staff member's enrolment and progress towards attaining an approved post-secondary early childhood qualification must be held on their staff record.
- 5. The licensee must advise the Department of Education and Training within 48 hours of any changes that will prevent compliance with the exemption and its conditions.

This exemption and these additional conditions remain in force until 31 December 2016 unless revoked earlier.

Dated 22 May 2015

KYM PEAKE Acting Secretary Department of Education and Training

Education and Training Reform Act 2006

NOTIFICATION CANCELLING REGISTRATION OF A TEACHER

Pursuant to section 2.6.29 of the **Education and Training Reform Act 2006**, the Victorian Institute of Teaching must disqualify a registered teacher from teaching and cancel his/her registration where that person has been convicted or found guilty at any time in Victoria, or elsewhere, of a sexual offence.

On 28 May 2015, Stephen Graham Scott was found guilty and convicted of three counts of indecent act with or in the presence of a 16 or 17 year old child to whom he is not married and who is under his or her care, supervision or authority.

On 28 May 2015, Stephen Graham Scott was disqualified from teaching and his registration as a teacher in Victoria was cancelled.

Electricity Industry Act 2000

NOTIFICATION OF GRANT OF LICENCE TO SELL ELECTRICITY

The Essential Services Commission (Commission) gives notice under section 30 of the **Electricity Industry Act 2000** (Vic.) (EIA) that, pursuant to section 19(1) of the EIA, the Commission has approved the grant of a licence to sell electricity to Globird Energy Pty Ltd (ABN 68 600 285 827).

The licence is granted on an ongoing basis. A copy of the licence is available on the Commission's website, www.esc.vic.gov.au, or can be obtained by calling the Commission on (03) 9032 1300.

DR RON BEN-DAVID Chairperson

Crown Land (Reserves) Act 1978

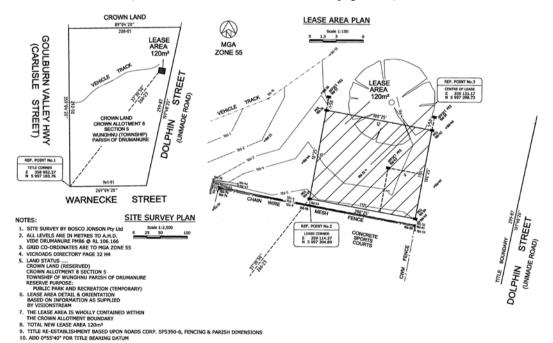
ORDER GIVING APPROVAL TO GRANT A LEASE UNDER SECTIONS 17D AND 17DA

Under section 17D(1) of the **Crown Land (Reserves) Act 1978**, I, The Hon. Lisa Neville MP, Minister for Environment, Land, Water and Planning, being satisfied that there are special reasons which make the granting of a lease reasonable and appropriate in the particular circumstances and to do this will not be substantially detrimental to the use and enjoyment of any adjacent land reserved under the **Crown Land (Reserves) Act 1978**, approve the granting of a lease by Moira Shire Council, as Committee of Management, to NBN Co. Ltd for the purpose of construction, maintenance and operations of a telecommunications network and telecommunications service over part of Wunghnu Public Park and Recreation Reserve as described in the Schedule below and, in accordance with section 17D(3)(a) of the **Crown Land (Reserves) Act 1978**, state that –

- (a) There are special reasons which make granting a lease reasonable and appropriate in the particular circumstances; and
- (b) To do this will not be substantially detrimental to the use and enjoyment of any adjacent land reserved under the **Crown Land (Reserves) Act 1978**.

SCHEDULE

The area of land shown hatched on the attached plan, being part of the land permanently reserved in the Parish of Drumanure for a Public Park and Recreation purposes by Order in Council of 5 December 1887, (vide Government Gazette of 1887 on page 3519).



File Reference: 0802628 Dated 21 May 2015 ConnectEast Pty Limited, ABN 99 101 213 263, gives notice of the following EastLink tolls, fees and amounts (inclusive of GST) to apply from 1 July 2015 until 30 June 2016.

Cha	STLINK TOLLS rge toll rates	Cars	Discounted tolls for Car trips on weekends or public holidays	Discounted tolls for Car trips in a single toll zone only	Light Com- mercial Vehicles	Heavy Com- mercial Vehicles	Motor-cycles	Taxis
	LL CAP	\$5.94	\$4.75	N/A	\$9.50	\$15.74	\$2.97	N/A
_	zones:							
1	Springvale Rd to Ringwood Bypass	\$2.73	\$2.18	\$2.73	\$4.37	\$7.24	\$1.36	\$2.73
2	Maroondah Hwy to Canterbury Rd	\$0.40	\$0.32	\$0.32	\$0.64	\$1.05	\$0.20	
3	Canterbury Rd to Boronia Rd	\$0.40	\$0.32	\$0.32	\$0.64	\$1.05	\$0.20	
4	Boronia Rd to Burwood Hwy	\$0.40	\$0.32	\$0.32	\$0.64	\$1.05	\$0.20	
5	Burwood Hwy to High Street Rd	\$0.40	\$0.32	\$0.32	\$0.64	\$1.05	\$0.20	
6	High Street Rd to Ferntree Gully Rd	\$0.59	\$0.47	\$0.47	\$0.95	\$1.57	\$0.30	\$2.56
7	Ferntree Gully Rd to Wellington Rd	\$0.59	\$0.47	\$0.47	\$0.95	\$1.57	\$0.30	(for a trip on any part
8	Wellington Rd to Police Rd	\$0.59	\$0.47	\$0.47	\$0.95	\$1.57	\$0.30	of EastLink south of
9	Monash Fwy to Princes Hwy	\$0.59	\$0.47	\$0.47	\$0.95	\$1.57	\$0.30	Maroondah Hwy)
10	Princes Hwy to Cheltenham Rd	\$0.59	\$0.47	\$0.47	\$0.95	\$1.57	\$0.30	
11	Dandenong Bypass to Greens Rd	\$0.59	\$0.47	\$0.47	\$0.95	\$1.57	\$0.30	
12	Greens Rd to Thompson Rd	\$1.39	\$1.11	\$1.11	\$2.22	\$3.67	\$0.69	
13	Thompson Rd to Peninsula Link & Frankston Fwy	\$1.39	\$1.11	\$1.11	\$2.22	\$3.67	\$0.69	
	pass – per trip in direction	\$5.94	\$5.94	\$5.94	\$9.50	\$15.74	\$2.97	\$5.94
Trip fee*	p pass purchase	\$2.83	\$2.83	\$2.83	\$2.83	\$2.83	\$2.83	\$2.83

GST is applied to a complete trip, not to each toll zone, and minor differences may occur due to rounding for trips involving more than one toll zone.

FEES, CHARGES AND AMOUNTS

The following fees, charges and amounts apply to Breeze accounts, EastLink trip passes and EastLink late toll invoices (valid from 1 July 2015 to 30 June 2016, including GST where applicable).

TOLL ADMINISTRATION FEES (TOLL INVOICES)

Toll Invoice Fee (\$5.36) is payable when we send you a Late Toll Invoice for travel on EastLink by a vehicle without a valid tag, account or EastLink trip pass. This is payable in addition to the applicable toll and either the VicRoads Lookup Fee or Interstate Lookup Fee (as applicable).

Toll Invoice Fee (\$10.73) is payable if you do not pay a Late Toll Invoice within 14 days and we send you an Overdue Notice for travel on EastLink by a vehicle without a valid tag, account or EastLink trip pass. This is payable in addition to the applicable toll and either the VicRoads Lookup Fee or Interstate Lookup Fee (as applicable).

VicRoads Lookup Fee is payable for vehicles registered in Victoria when we send you a Late Toll Invoice or Overdue Notice for travel on EastLink by a vehicle without a valid tag, account or EastLink trip pass. This is payable in addition to the applicable toll and Toll Invoice Fee. A separate VicRoads Lookup Fee is charged for each day's travel on EastLink. Refer to EastLink.com.au for the current amount.

Interstate Lookup Fee (for ACT, NSW, QLD, SA, TAS, WA and Other) is payable for vehicles registered outside Victoria when we send you a Late Toll Invoice or Overdue Notice for travel on EastLink by a vehicle without a valid tag, account or EastLink trip pass. This is payable in addition to the applicable toll and Toll Invoice Fee. A separate Interstate Lookup Fee is charged for each day's travel on EastLink. Refer to EastLink.com.au for the current amount.

ALL BREEZE ACCOUNTS

Dishonour Fee (as incurred by Breeze) is charged as a result of a payment failure. It will be a pass-through (without any margin) of amounts incurred by Breeze in this circumstance.

Image Processing Fee (28 cents per trip on EastLink) is charged for each trip made on EastLink by a vehicle linked to the account but travelling without a valid tag. This fee is waived for motorcycles.

BREEZE PRE-PAID ACCOUNT - TAG OPTION

Account Set Up Amount (minimum \$40) is the amount payable to establish a Breeze prepaid tag account. This payment is credited to the new account.

Additional Statement Fee (\$1 per additional statement) is charged for each additional statement you request in addition to the free quarterly statement.

Minimum Balance (minimum \$13.40) is the account balance below which you are required to make a top up payment of at least the Top Up Amount to restore the account balance to at least the Minimum Balance.

Minimum Annual Tag Usage Amount (\$24.37) is the minimum amount of EastLink tolls charged for each commercial vehicle tag in each of the first three years after the tag is issued to your account. If the actual amount of EastLink tolls incurred by a tag during any such year is less than this amount, an additional amount equal to the difference will be charged to your account.

Tag Missing Fee (\$40 per tag) is charged where an undamaged tag is not returned to us upon closure of the account. This fee is waived if the Tag Missing Fee Waiver Amount (\$665.50) in EastLink tolls has been charged to the account and paid prior to the closure of the account.

Tag Replacement Fee (\$40 per tag) is a deposit which may be required on issue of a replacement tag and is applied as a toll credit on the third anniversary of payment of the deposit, or (if the account is closed before this date) refunded to you if the undamaged tag is returned.

Top Up Amount (minimum \$30) is the minimum amount payable by you to top up your pre-paid account.

BREEZE PRE-PAID ACCOUNT – NON-TAG OPTION (INCLUDES FLEXIBLE PAYMENT OPTION)

Account Set Up Amount (minimum \$40, flexible payment option minimum \$5.00) is the amount payable to establish a Breeze pre-paid non-tag account. This payment is credited to the new account.

Additional Statement Fee (\$1 per additional statement) is charged for each additional statement you request in addition to the free quarterly statement.

Minimum Balance (minimum \$13.40, flexible payment option minimum \$3.35) is the account balance below which you are required to make a top up payment of at least the Top Up Amount to restore the account balance to at least the Minimum Balance.

Top Up Amount (minimum \$30, flexible payment option minimum \$5) is the minimum amount payable by you to top up your pre-paid account.

Top Up Fee (flexible payment option 70 cents per top up) is charged only if you have chosen the flexible payment option and your Top Up Amount is less than the Top Up Threshold Amount (\$30). BREEZE BUSINESS ACCOUNT (INCLUDES TAG AND NON-TAG OPTIONS)

Account Management Fee (\$17.68 per quarter) is the amount charged per quarter per Breeze business account. This fee is not refundable.

Additional Statement Fee (\$1 per additional statement) is charged for each additional statement you request in addition to the free monthly statement.

THE FOLLOWING APPLY IF YOU HAVE CHOSEN THE BREEZE BUSINESS ACCOUNT (TAG OPTION):

Minimum Annual Tag Usage Amount (\$24.37) is the minimum amount of EastLink tolls charged for each tag in each of the first three years after the tag is issued to your account. If the actual amount of EastLink tolls incurred by a tag during any such year is less than this amount, an additional amount equal to the difference will be charged to your account.

Tag Missing Fee (\$40 per tag) is charged where an undamaged tag is not returned to us upon closure of the account. This fee is waived if the Tag Missing Fee Waiver Amount (\$665.50) in EastLink tolls has been charged to the account and paid prior to the closure of the account.

Tag Replacement Fee (\$40 per tag) is a deposit which may be required on issue of a replacement tag and is applied as a toll credit on the third anniversary of payment of the deposit, or (if the account is closed before this date) refunded to you if the undamaged tag is returned.

EASTLINK TRIP PASS

*Trip Pass Purchase Fee (\$2.83) is payable once for every purchase transaction (where you buy one or more EastLink trip passes) at an over-the-counter location including at the EastLink customer centre or other participating outlet (e.g. Australia Post office). This fee is in addition to the price of the EastLink trip passes.

MORE INFORMATION

For more information about EastLink, Breeze accounts or the EastLink trip pass please refer to the relevant brochures, customer service agreements and our privacy policy, which are available: during business hours, at the EastLink customer centre (Hillcrest Avenue, Ringwood, Victoria 3134) or by calling (03) 9955 1400; and online at EastLink.com.au

EastLink.com.au

Geographic Place Names Act 1998

NOTICE OF REGISTRATION OF GEOGRAPHIC NAMES

The Registrar of Geographic Names hereby gives notice of the registration of the undermentioned place names.

Feature Naming:

Change Request Number	Place Name	Naming Authority and Location
75499	John McMahon Reserve	Hume City Council Formerly known as Goonawarra Recreation Reserve. Located at 155 Lancefield Road, Sunbury. For further details see map at www.dtpli.vic.gov.au/namingplaces
84599	Jack Greville Park	Ballarat City Council (Long-standing name) Located at 534 Main Road to Magpie Street, Ballarat. For further details see map at www.dtpli.vic.gov.au/namingplaces
86258	Harmony Square	Greater Dandenong City Council Located on the south-east corner of Walker and Thomas Streets, Dandenong. For further details see map at www.dtpli.vic.gov.au/namingplaces

Office of Geographic Names Land Victoria 570 Bourke Street Melbourne 3000

> JOHN E. TULLOCH Registrar of Geographic Names

Land Acquisition and Compensation Act 1986FORM 7

S. 21(a) Reg. 16

Notice of Acquisition

Compulsory Acquisition of Interest in Land

The Roads Corporation (VicRoads) declares that by this notice it acquires the following interest in the land described as part of Lot 1 on Plan of Subdivision 649045H, Parish of Shepparton, comprising 135 square metres and being part of the land described in Certificate of Title Volume 11388 Folio 022, shown as Parcel 8 on Survey Plan 22387A.

Interest Acquired: That of Adencourt Pty Ltd and all other interests.

Published with the authority of VicRoads.

For and on behalf of VicRoads

Signed NATALIE LAWLOR

Name Natalie Lawlor Dated 4 June 2015

Land Acquisition and Compensation Act 1986 FORM 7

S. 21(a) Reg. 16

Notice of Acquisition

Compulsory Acquisition of Interest in Land

The Roads Corporation (VicRoads) declares that by this notice it acquires the following leasehold interest in the land described as part of Lot 1 on Plan of Subdivision 610871Q, Parish of Shepparton, comprising 66 square metres and being part of the land described in Certificate of Title Volume 11139 Folio 954, shown as Parcel 6 on Survey Plan 22387A.

Interest Acquired: That of Pillow Talk Pty Ltd (leasehold interest).

Published with the authority of VicRoads.

For and on behalf of VicRoads

Signed NATALIE LAWLOR

Name Natalie Lawlor
Dated 4 June 2015

Land Acquisition and Compensation Act 1986FORM 7

S. 21(a) Reg. 16

Notice of Acquisition

Compulsory Acquisition of Interest in Land

The Roads Corporation (VicRoads) declares that by this notice it acquires the following leasehold interest in the land described as part of Lot 1 on Plan of Subdivision 649045H, Parish of Shepparton, comprising 135 square metres and being part of the land described in Certificate of Title Volume 11388 Folio 022, shown as Parcel 8 on Survey Plan 22387A.

Interest Acquired: That of Peter Stoitse Transport Pty Ltd (leasehold interest).

Published with the authority of VicRoads.

For and on behalf of VicRoads

Signed NATALIE LAWLOR

Name Natalie Lawlor Dated 4 June 2015

Land Acquisition and Compensation Act 1986 FORM 7

S. 21(a) Reg. 16

Notice of Acquisition

Compulsory Acquisition of Interest in Land

The Roads Corporation (VicRoads) declares that by this notice it acquires the following interest in the land described as part of Lot 1 on Plan of Subdivision 337807W, Parish of Shepparton, comprising 963 square metres and being part of the land described in Certificate of Title Volume 10475 Folio 372, shown as Parcel 27 on Survey Plan 22388B.

Interest Acquired: That of Rocky Paul D'Agostino and Richard Charles D'Agostino and all other interests.

Published with the authority of VicRoads.

For and on behalf of VicRoads

Signed NATALIE LAWLOR

Name Natalie Lawlor Dated 4 June 2015

Land Acquisition and Compensation Act 1986FORM 7

S. 21(a) Reg. 16

Notice of Acquisition

Compulsory Acquisition of Interest in Land

The Roads Corporation (VicRoads) declares that by this notice it acquires the following interest in the land described as part of Lot 1 on Plan of Subdivision 610871Q, Parish of Shepparton, comprising 66 square metres and being part of the land described in Certificate of Title Volume 11139 Folio 954, shown as Parcel 6 on Survey Plan 22387A.

Interest Acquired: That of 1st Corp Pty Ltd and all other interests.

Published with the authority of VicRoads.

For and on behalf of VicRoads

Signed NATALIE LAWLOR

Name Natalie Lawlor

Dated 4 June 2015

Plant Biosecurity Act 2010

ORDER DECLARING A RESTRICTED AREA IN VICTORIA FOR CONTROL OF CHESTNUT BLIGHT

Pursuant to section 32 of the **Plant Biosecurity Act 2010** (the Act), I, Jaala Pulford, Minister for Agriculture, make the following Order declaring a restricted area for the control of the exotic disease chestnut blight (*Cryphonectria parasitica* (Murrill) M.E.Barr) and specifying the prohibitions, restrictions and requirements which are to operate in the restricted area.

1. Restricted Area for the Control of Chestnut Blight

I declare the area of land described in Schedule 1 to be a restricted area.

2. Prohibitions, Restrictions and Requirements

I specify the following prohibitions, restrictions and requirements that are to operate in the restricted areas.

- 2.1 The removal of any chestnut blight host plant from the restricted area described in Schedule 1 is prohibited.
- 2.2 The removal of any chestnut blight host material from that part of the restricted area described in Schedule 2 is prohibited.
- 2.3 Subclauses 2.1 and 2.2 do not apply if the person removing any chestnut blight host material is authorised to do so under a permit issued by an inspector under the Act and complies with any conditions set out in the permit.

3. Affected Plants, Plant Products and Equipment

This Order affects:

- 3.1 any plant or plant products, except nuts, of the genus *Castanea* (chestnuts) or *Quercus* (oaks),
 - collectively described in the Order as chestnut blight host plants; and
- 3.2 any chestnut blight host plant, and any used package or used equipment associated with any chestnut blight host plant, collectively described in the Order as chestnut blight host material.

4. Issuing of Directions

An Inspector is authorised to issue a direction to any owner or occupier of land in the restricted area:

- 4.1 requiring the owner or occupier to:
 - (a) destroy any tree, or part of a tree, known, or suspected, to be infected with chestnut blight; or
 - (b) destroy any chestnut blight host plant where this is considered necessary to control, or prevent the spread of, chestnut blight; or
 - (c) apply to any chestnut blight host material, any treatment for the purpose of controlling chestnut blight, including chemicals registered, approved or permitted for the purpose of controlling chestnut blight; or
- 4.2 prohibiting the planting or propagation of any chestnut blight host plant.

Inspector means a person authorised as an inspector under the Act.

5. Commencement

This Order comes into operation on the day that it is published in the Government Gazette.

6. Expiry

This Order remains in force for a period of 12 months after the date that it is published in the Government Gazette

Dated 29 May 2015

HON. JAALA PULFORD MI
Minister for Agriculture

Schedule 1

The area of land in Victoria bounded by a line commencing at the intersection of the Murray River and the Hume Freeway, then in a generally south-easterly direction along the Hume Freeway to the intersection of the Hume Freeway and the Midland Highway, then in a southerly direction along the Midland Highway to the intersection of the Midland Highway and the Maroondah Highway, then in a straight line in an easterly direction to the intersection of the Great Alpine Road and the Omeo Highway, then in a northerly direction along the Omeo Highway to the intersection of the Omeo Highway and Benambra Road, then in a north-easterly direction along Benambra Road, which becomes the Benambra—Corryong Road, to the intersection of Benambra—Corryong Road and the Murray Valley Highway, which becomes Corryong Road, to the intersection of Corryong Road and the Murray River, then in a generally westerly direction along the Murray River to the point of commencement.

Schedule 2

The area of land in Victoria bounded by a line commencing at the intersection of Great Alpine Way and Happy Valley Road, then in an easterly direction along Happy Valley Road to the intersection of Happy Valley Road and Havilah Road, then in a south-easterly direction along Havilah Road to the intersection of Havilah Road and Westons Road, then in a straight line in a southerly direction to the intersection of One Mile Creek Road and Centre Road, then in a straight line in a south-easterly direction to the intersection of Quins Gap Road and Mt Porepunkah Road, then in a straight line in a south-easterly direction to the intersection of Dunstans Track and Tawonga Gap Road, then in a straight line in a south-easterly direction to the intersection of Dungey Track and Stony Top Track, then in a straight line in a south-westerly direction to the intersection of Homewood Bound Track and Wet Gully Track, then in a straight line in a north-westerly direction to the intersection of Buckland Valley Road and Montgomery Lane, then in a straight line in a north-westerly direction to the intersection of Longos Lane and Clemens Lane, then in a straight line in an easterly direction to the point of commencement.

Notes

Section 33 of the Act provides that a person is guilty of an offence and liable for penalty not exceeding 60 penalty units in the case of a natural person and 300 penalty units in the case of a body corporate, for knowingly causing or permitting any movement from a restricted area contrary to any prohibition, restriction or requirement unless authorised to do so by a permit issued by an inspector and in conformity with that permit. Section 35(4) of the Act provides that a person is guilty of an offence and liable for a penalty not exceeding 60 penalty units for contravening any direction of an inspector.

Objective

The objective of this Order is to declare a restricted area for the control of chestnut blight in Victoria, and to specify the prohibitions, restrictions and requirements which are to operate in the restricted area.

Plant Biosecurity Act 2010

ORDER DECLARING A RESTRICTED AREA IN VICTORIA NEAR GOL GOL NORTH (NSW) FOR THE CONTROL OF QUEENSLAND FRUIT FLY

Under section 32 of the **Plant Biosecurity Act 2010** (the Act), I, Jaala Pulford, Minister for Agriculture, make the following Order declaring a restricted area for the control of the exotic pest Queensland fruit fly (*Bactrocera tryoni* (Froggatt)) and specifying the prohibitions, restrictions and requirements which are to operate in the restricted area.

1. Restricted area for the control of Queensland fruit fly

The restricted area for the control of Queensland fruit fly is declared to be the area described in Schedule 1.

2. Prohibitions, restrictions and requirements

I specify the following prohibitions, restrictions and requirements that are to operate in the restricted area:

- 2.1 The removal from the restricted area into any part of Victoria of any Queensland fruit fly host material is prohibited.
- 2.2 Subclause 2.1 does not apply if the person removing any Queensland fruit fly host material is authorised to do so under a permit issued by an inspector under the Act and complies with any conditions set out in the permit.
- 2.3 The owners and occupiers of land described in Schedule 2 must give an inspector access to such land for the purposes of inspection, deployment of any lures or traps, application of any treatment or performance of any other actions which are necessary for the eradication or prevention of spread of the pest.

3. Affected plants, fruits and vegetables

This Order affects the following plants, including the fruits and vegetables:

Abiu Citron Acerola Cocoa Berry Cumquat Apple Custard Apple Apricot Avocado Date Babaco Durian Banana Eggplant Black Sapote Feijoa Blackberry Fig Blueberry Goji Berry Boysenberry Granadilla Brazil Cherry Grape Breadfruit Grapefruit Caimito (Star Apple) Grumichama Cape Gooseberry Guava Capsicum Hog Plum Carambola (Starfruit) Jaboticaba Cashew Apple Jackfruit Casimiroa (White Sapote) Jew Plum Cherimoya Ju Jube Cherry Kiwifruit Chilli Lemon

Loganberry Longan Loquat Lychee Mandarin Mango Mangosteen Medlar Miracle Fruit Mulberry Nashi Nectarine Orange Passionfruit Pawpaw Peach Peacharine

Pear

Pepino

Plum

Persimmon

Plumcot Raspberry Strawberry

Pomegranate Rollinia Sweetsop (Sugar Apple)

Prickly PearSantolTamarilloPummeloSapodillaTangeloQuinceShaddockTomato

Rambutan Soursop Wax Jambu (Rose Apple)

collectively described in the Order as Queensland fruit fly host material.

4. Issuing of Directions

An inspector is authorised to issue a direction to any owner or occupier of land described in Schedule 2 requiring the owner or occupier to:

- 4.1 strip Queensland fruit fly host materials from plants, and collect and dispose of that waste material: or
- 4.2 treat or destroy that material.

Inspector means a person authorised as an inspector under the Act.

5. Revocation

The Order made on under section 32 of the **Plant Biosecurity Act 2010**, and published in Victoria Government Gazette G21 on 22 May 2014 at page 971, is **revoked**.

6. Commencement

This Order comes into operation on the day that it is published in the Government Gazette.

7. Expiry

This Order expires 12 months after the date that it is published in the Government Gazette.

HON. JAALA PULFORD MP Minister for Agriculture

Schedule 1

The area of land in Victoria within a radius of fifteen kilometres of the outbreak epicentre at 142.2184° East, 34.16792° South.

Schedule 2

The area of land in Victoria within a radius of one and a half kilometres of the outbreak epicentre at 142.2184° East, 34.16792° South.

Notes

Section 33 of the Act provides that a person is guilty of an offence and liable for a penalty not exceeding 60 penalty units in the case of a natural person, and 300 penalty units in the case of a body corporate, for moving any host material from a restricted area contrary to any restrictions, unless authorised to do so by a permit issued by an inspector and in conformity with that permit. Section 35(4) of the Act provides that a person is guilty of an offence and liable for a penalty not exceeding 60 penalty units for contravening any direction of an inspector.

Objective

The objective of this Order is to declare a restricted area for the control of Queensland fruit fly in Victoria, near Gol Gol North (NSW), and to specify the prohibitions, restrictions and requirements which are to operate in the restricted area.

Plant Biosecurity Act 2010

ORDER DECLARING A RESTRICTED AREA IN VICTORIA NEAR GOODNIGHT (NSW) FOR THE CONTROL OF QUEENSLAND FRUIT FLY

Under section 32 of the **Plant Biosecurity Act 2010** (the Act), I, Jaala Pulford, Minister for Agriculture, make the following Order declaring a restricted area for the control of the exotic pest Queensland fruit fly (*Bactrocera tryoni* (Froggatt)) and specifying the prohibitions, restrictions and requirements which are to operate in the restricted area.

1. Restricted area for the control of Queensland fruit fly

The restricted area for the control of Queensland fruit fly is declared to be the area described in Schedule 1.

2. Prohibitions, restrictions and requirements

I specify the following prohibitions, restrictions and requirements that are to operate in the restricted area:

- 2.1 The removal from the restricted area into any part of Victoria of any Queensland fruit fly host material is prohibited.
- 2.2 Subclause 2.1 does not apply if the person removing any Queensland fruit fly host material is authorised to do so under a permit issued by an inspector under the Act and complies with any conditions set out in the permit.
- 2.3 The owners and occupiers of land described in Schedule 2 must give an inspector access to such land for the purposes of inspection, deployment of any lures or traps, application of any treatment or performance of any other actions which are necessary for the eradication or prevention of spread of the pest.

3. Affected plants, fruits and vegetables

This Order affects the following plants, including the fruits and vegetables:

Abiu Citron Acerola Cocoa Berry Cumquat Apple Custard Apple Apricot Avocado Date Babaco Durian Banana Eggplant Black Sapote Feijoa Blackberry Fig Blueberry Goji Berry Boysenberry Granadilla Brazil Cherry Grape Breadfruit Grapefruit Caimito (Star Apple) Grumichama Cape Gooseberry Guava Capsicum Hog Plum Carambola (Starfruit) Jaboticaba Cashew Apple Jackfruit Casimiroa (White Sapote) Jew Plum Cherimoya Ju Jube Cherry Kiwifruit Chilli Lemon

Loganberry Longan Loquat Lychee Mandarin Mango Mangosteen Medlar Miracle Fruit Mulberry Nashi Nectarine Orange Passionfruit Pawpaw Peach Peacharine Pear Pepino

Persimmon

Plum

Plumcot Raspberry Strawberry

Pomegranate Rollinia Sweetsop (Sugar Apple)

Prickly PearSantolTamarilloPummeloSapodillaTangeloQuinceShaddockTomato

Rambutan Soursop Wax Jambu (Rose Apple)

collectively described in the Order as Queensland fruit fly host material.

4. Issuing of Directions

An inspector is authorised to issue a direction to any owner or occupier of land described in Schedule 2 requiring the owner or occupier to:

- 4.1 strip Queensland fruit fly host materials from plants, and collect and dispose of that waste material: or
- 4.2 treat or destroy that material.

Inspector means a person authorised as an inspector under the Act.

5. Revocation

The Order made on under section 32 of the **Plant Biosecurity Act 2010**, and published in Victoria Government Gazette G24 on 13 June 2013 at page 1271, and extended by notice published in Victoria Government Gazette G22 on 29 May 2014 at page 1047, is **revoked**.

6. Commencement

This Order comes into operation on the day that it is published in the Government Gazette.

7. Expiry

This Order remains in force for a period of 12 months after the date that it is published in the Government Gazette.

HON. JAALA PULFORD MP
Minister for Agriculture

Schedule 1

The area of land in Victoria within a radius of fifteen kilometres of the outbreak epicentre at 143.3366° East, 34.9661° South.

Schedule 2

The area of land in Victoria within a radius of one and a half kilometres of the outbreak epicentre at 143.3366° East, 34.9661° South.

Notes

Section 33 of the Act provides that a person is guilty of an offence and liable for a penalty not exceeding 60 penalty units in the case of a natural person, and 300 penalty units in the case of a body corporate, for moving any host material from a restricted area contrary to any restrictions, unless authorised to do so by a permit issued by an inspector and in conformity with that permit. Section 35(4) of the Act provides that a person is guilty of an offence and liable for a penalty not exceeding 60 penalty units for contravening any direction of an inspector.

Objective

The objective of this Order is to declare a restricted area for the control of Queensland fruit fly in Victoria, near Goodnight (NSW), and to specify the prohibitions, restrictions and requirements which are to operate in the restricted area.

Plant Biosecurity Act 2010

ORDER DECLARING A RESTRICTED AREA IN VICTORIA AT KENLEY FOR THE CONTROL OF QUEENSLAND FRUIT FLY

Under section 32 of the **Plant Biosecurity Act 2010** (the Act), I, Jaala Pulford, Minister for Agriculture, make the following Order declaring a restricted area for the control of the exotic pest Queensland fruit fly (*Bactrocera tryoni* (Froggatt)) and specifying the prohibitions, restrictions and requirements which are to operate in the restricted area.

1. Restricted area for the control of Queensland fruit fly

The restricted area for the control of Queensland fruit fly is declared to be the area described in Schedule 1.

2. Prohibitions, restrictions and requirements

I specify the following prohibitions, restrictions and requirements that are to operate in the restricted area:

- 2.1 The removal from the restricted area into any part of Victoria of any Queensland fruit fly host material is prohibited.
- 2.2 Subclause 2.1 does not apply if the person removing any Queensland fruit fly host material is authorised to do so under a permit issued by an inspector under the Act and complies with any conditions set out in the permit.
- 2.3 The owners and occupiers of land described in Schedule 2 must give an inspector access to such land for the purposes of inspection, deployment of any lures or traps, application of any treatment or performance of any other actions which are necessary for the eradication or prevention of spread of the pest.

3. Affected plants, fruits and vegetables

This Order affects the following plants, including the fruits and vegetables:

Abiu Citron Acerola Cocoa Berry Cumquat Apple Custard Apple Apricot Avocado Date Babaco Durian Banana Eggplant Black Sapote Feijoa Blackberry Fig Blueberry Goji Berry Boysenberry Granadilla **Brazil Cherry** Grape Breadfruit Grapefruit Caimito (Star Apple) Grumichama Cape Gooseberry Guava Capsicum Hog Plum Carambola (Starfruit) Jaboticaba Cashew Apple Jackfruit Casimiroa (White Sapote) Jew Plum Cherimoya Ju Jube Cherry Kiwifruit Chilli Lemon

Loganberry Longan Loquat Lychee Mandarin Mango Mangosteen Medlar Miracle Fruit Mulberry Nashi Nectarine Orange Passionfruit Pawpaw Peach Peacharine Pear

Pepino

Plum

Persimmon

Plumcot Raspberry Strawberry

Pomegranate Rollinia Sweetsop (Sugar Apple)

Prickly Pear Santol Tamarillo
Pummelo Sapodilla Tangelo
Quince Shaddock Tomato

Rambutan Soursop Wax Jambu (Rose Apple)

collectively described in the Order as Queensland fruit fly host material.

4. Issuing of Directions

An inspector is authorised to issue a direction to any owner or occupier of land described in Schedule 2 requiring the owner or occupier to:

- 4.1 strip Queensland fruit fly host materials from plants, and collect and dispose of that waste material: or
- 4.2 treat or destroy that material.

Inspector means a person authorised as an inspector under the Act.

5. Revocation

The Order made on under section 32 of the **Plant Biosecurity Act 2010**, and published in Victoria Government Gazette G21 on 22 May 2014 at page 974, is **revoked**.

6. Commencement

This Order comes into operation on the day that it is published in the Government Gazette.

7. Expiry

This Order remains in force for a period of 12 months after the date that it is published in the Government Gazette.

HON. JAALA PULFORD MP Minister for Agriculture

Schedule 1

The area of land in Victoria within a radius of fifteen kilometres of the outbreak epicentre at 143.33887° East, 34.84717° South.

Schedule 2

The area of land in Victoria within a radius of one and a half kilometres of the outbreak epicentre at 143.33887° East, 34.84717° South.

Notes

Section 33 of the Act provides that a person is guilty of an offence and liable for a penalty not exceeding 60 penalty units in the case of a natural person, and 300 penalty units in the case of a body corporate, for moving any host material from a restricted area contrary to any restrictions, unless authorised to do so by a permit issued by an inspector and in conformity with that permit. Section 35(4) of the Act provides that a person is guilty of an offence and liable for a penalty not exceeding 60 penalty units for contravening any direction of an inspector.

Objective

The objective of this Order is to declare a restricted area for the control of Queensland fruit fly in Victoria, at Kenley, and to specify the prohibitions, restrictions and requirements which are to operate in the restricted area.

Plant Biosecurity Act 2010

ORDER DECLARING A RESTRICTED AREA IN VICTORIA NEAR MOURQUONG (NSW) FOR THE CONTROL OF QUEENSLAND FRUIT FLY

Under section 32 of the **Plant Biosecurity Act 2010** (the Act), I, Jaala Pulford, Minister for Agriculture, make the following Order declaring a restricted area for the control of the exotic pest Queensland fruit fly (*Bactrocera tryoni* (Froggatt)) and specifying the prohibitions, restrictions and requirements which are to operate in the restricted area.

1. Restricted area for the control of Queensland fruit fly

The restricted area for the control of Queensland fruit fly is declared to be the area described in Schedule 1.

2. Prohibitions, restrictions and requirements

I specify the following prohibitions, restrictions and requirements that are to operate in the restricted area:

- 2.1 The removal from the restricted area into any part of Victoria of any Queensland fruit fly host material is prohibited.
- 2.2 Subclause 2.1 does not apply if the person removing any Queensland fruit fly host material is authorised to do so under a permit issued by an inspector under the Act and complies with any conditions set out in the permit.
- 2.3 The owners and occupiers of land described in Schedule 2 must give an inspector access to such land for the purposes of inspection, deployment of any lures or traps, application of any treatment or performance of any other actions which are necessary for the eradication or prevention of spread of the pest.

3. Affected plants, fruits and vegetables

This Order affects the following plants, including the fruits and vegetables:

Abiu Citron Acerola Cocoa Berry Cumquat Apple Custard Apple Apricot Avocado Date Babaco Durian Banana Eggplant Black Sapote Feijoa Blackberry Fig Blueberry Goji Berry Boysenberry Granadilla Brazil Cherry Grape Breadfruit Grapefruit Caimito (Star Apple) Grumichama Cape Gooseberry Guava Capsicum Hog Plum Carambola (Starfruit) Jaboticaba Cashew Apple Jackfruit Casimiroa (White Sapote) Jew Plum Cherimoya Ju Jube Cherry Kiwifruit Chilli Lemon

Loganberry Longan Loquat Lychee Mandarin Mango Mangosteen Medlar Miracle Fruit Mulberry Nashi Nectarine Orange Passionfruit Pawpaw Peach Peacharine Pear Pepino

Persimmon

Plum

Plumcot Raspberry Strawberry

Pomegranate Rollinia Sweetsop (Sugar Apple)

Prickly PearSantolTamarilloPummeloSapodillaTangeloQuinceShaddockTomato

Rambutan Soursop Wax Jambu (Rose Apple)

collectively described in the Order as Queensland fruit fly host material.

4. Issuing of Directions

An inspector is authorised to issue a direction to any owner or occupier of land described in Schedule 2 requiring the owner or occupier to:

- 4.1 strip Queensland fruit fly host materials from plants, and collect and dispose of that waste material: or
- 4.2 treat or destroy that material.

Inspector means a person authorised as an inspector under the Act.

5. Revocation

The Order made on under section 32 of the **Plant Biosecurity Act 2010**, and published in Victoria Government Gazette G21 on 22 May 2014 at page 976, is **revoked**.

6. Commencement

This Order comes into operation on the day that it is published in the Government Gazette.

7. Expiry

This Order remains in force for a period of 12 months after the date that it is published in the Government Gazette.

HON. JAALA PULFORD MP Minister for Agriculture

Schedule 1

The area of land in Victoria within a radius of fifteen kilometres of the outbreak epicentre at 142.18804° East, 34.13565° South.

Schedule 2

The area of land in Victoria within a radius of one and a half kilometres of the outbreak epicentre at 142.18804° East, 34.13565° South.

Notes

Section 33 of the Act provides that a person is guilty of an offence and liable for a penalty not exceeding 60 penalty units in the case of a natural person, and 300 penalty units in the case of a body corporate, for moving any host material from a restricted area contrary to any restrictions, unless authorised to do so by a permit issued by an inspector and in conformity with that permit. Section 35(4) of the Act provides that a person is guilty of an offence and liable for a penalty not exceeding 60 penalty units for contravening any direction of an inspector.

Objective

The objective of this Order is to declare a restricted area for the control of Queensland fruit fly in Victoria, near Mourquong (NSW), and to specify the prohibitions, restrictions and requirements which are to operate in the restricted area.

ORDER DECLARING A RESTRICTED AREA IN VICTORIA NEAR SPEEWA (NSW) FOR THE CONTROL OF QUEENSLAND FRUIT FLY

Under section 32 of the **Plant Biosecurity Act 2010** (the Act), I, Jaala Pulford, Minister for Agriculture, make the following Order declaring a restricted area for the control of the exotic pest Queensland fruit fly (*Bactrocera tryoni* (Froggatt)) and specifying the prohibitions, restrictions and requirements which are to operate in the restricted area.

1. Restricted area for the control of Queensland fruit fly

The restricted area for the control of Queensland fruit fly is declared to be the area described in Schedule 1.

2. Prohibitions, restrictions and requirements

I specify the following prohibitions, restrictions and requirements that are to operate in the restricted area:

- 2.1 The removal from the restricted area into any part of Victoria of any Queensland fruit fly host material is prohibited.
- 2.2 Subclause 2.1 does not apply if the person removing any Queensland fruit fly host material is authorised to do so under a permit issued by an inspector under the Act and complies with any conditions set out in the permit.
- 2.3 The owners and occupiers of land described in Schedule 2 must give an inspector access to such land for the purposes of inspection, deployment of any lures or traps, application of any treatment or performance of any other actions which are necessary for the eradication or prevention of spread of the pest.

3. Affected plants, fruits and vegetables

This Order affects the following plants, including the fruits and vegetables:

Abiu Citron Acerola Cocoa Berry Apple Cumquat Custard Apple Apricot Avocado Date Babaco Durian Banana Eggplant Black Sapote Feijoa Blackberry Fig Blueberry Goji Berry Boysenberry Granadilla Brazil Cherry Grape Breadfruit Grapefruit Caimito (Star Apple) Grumichama Cape Gooseberry Guava Capsicum Hog Plum Carambola (Starfruit) Jaboticaba Cashew Apple Jackfruit Casimiroa (White Sapote) Jew Plum Cherimoya Ju Jube Cherry Kiwifruit Chilli Lemon

Loganberry Longan Loquat Lychee Mandarin Mango Mangosteen Medlar Miracle Fruit Mulberry Nashi Nectarine Orange Passionfruit Pawpaw Peach Peacharine Pear

Pepino

Plum

Persimmon

Pomegranate Rollinia Sweetsop (Sugar Apple)

Prickly PearSantolTamarilloPummeloSapodillaTangeloQuinceShaddockTomato

Rambutan Soursop Wax Jambu (Rose Apple)

collectively described in the Order as Queensland fruit fly host material.

4. Issuing of Directions

An inspector is authorised to issue a direction to any owner or occupier of land described in Schedule 2 requiring the owner or occupier to:

- 4.1 strip Queensland fruit fly host materials from plants, and collect and dispose of that waste material: or
- 4.2 treat or destroy that material.

Inspector means a person authorised as an inspector under the Act.

5. Revocation

The Order made on under section 32 of the **Plant Biosecurity Act 2010**, and published in Victoria Government Gazette G24 on 13 June 2013 at page 1273, and extended by notice published in Victoria Government Gazette G22 on 29 May 2014 at page 1047, is **revoked**.

6. Commencement

This Order comes into operation on the day that it is published in the Government Gazette.

7. Expiry

This Order remains in force for a period of 12 months after the date that it is published in the Government Gazette.

HON. JAALA PULFORD MP Minister for Agriculture

Schedule 1

The area of land in Victoria within a radius of fifteen kilometres of the outbreak epicentre at 143.58526° East, 35.21423° South.

Schedule 2

The area of land in Victoria within a radius of one and a half kilometres of the outbreak epicentre at 143.58526° East, 35.21423° South.

Notes

Section 33 of the Act provides that a person is guilty of an offence and liable for a penalty not exceeding 60 penalty units in the case of a natural person, and 300 penalty units in the case of a body corporate, for moving any host material from a restricted area contrary to any restrictions, unless authorised to do so by a permit issued by an inspector and in conformity with that permit. Section 35(4) of the Act provides that a person is guilty of an offence and liable for a penalty not exceeding 60 penalty units for contravening any direction of an inspector.

Objective

The objective of this Order is to declare a restricted area for the control of Queensland fruit fly in Victoria, near Speewa (NSW), and to specify the prohibitions, restrictions and requirements which are to operate in the restricted area.

ORDER DECLARING A RESTRICTED AREA IN VICTORIA NEAR BARHAM NORTH WEST (NSW) FOR THE CONTROL OF QUEENSLAND FRUIT FLY

Under section 32 of the **Plant Biosecurity Act 2010** (the Act), I, Jaala Pulford, Minister for Agriculture, make the following Order declaring a restricted area for the control of the exotic pest Queensland fruit fly (*Bactrocera tryoni* (Froggatt)) and specifying the prohibitions, restrictions and requirements which are to operate in the restricted area.

1. Restricted area for the control of Queensland fruit fly

The restricted area for the control of Queensland fruit fly is declared to be the area described in Schedule 1.

2. Prohibitions, restrictions and requirements

I specify the following prohibitions, restrictions and requirements that are to operate in the restricted area:

- 2.1 The removal from the restricted area into any part of Victoria of any Queensland fruit fly host material is prohibited.
- 2.2 Subclause 2.1 does not apply if the person removing any Queensland fruit fly host material is authorised to do so under a permit issued by an inspector under the Act and complies with any conditions set out in the permit.
- 2.3 The owners and occupiers of land described in Schedule 2 must give an inspector access to such land for the purposes of inspection, deployment of any lures or traps, application of any treatment or performance of any other actions which are necessary for the eradication or prevention of spread of the pest.

3. Affected plants, fruits and vegetables

This Order affects the following plants, including the fruits and vegetables:

Abiu Citron Acerola Cocoa Berry Cumquat Apple Custard Apple Apricot Avocado Date Babaco Durian Banana Eggplant Black Sapote Feijoa Blackberry Fig Blueberry Goji Berry Boysenberry Granadilla Brazil Cherry Grape Breadfruit Grapefruit Caimito (Star Apple) Grumichama Cape Gooseberry Guava Capsicum Hog Plum Carambola (Starfruit) Jaboticaba Cashew Apple Jackfruit Casimiroa (White Sapote) Jew Plum Cherimoya Ju Jube Cherry Kiwifruit Chilli Lemon

Loganberry Longan Loquat Lychee Mandarin Mango Mangosteen Medlar Miracle Fruit Mulberry Nashi Nectarine Orange Passionfruit Pawpaw Peach Peacharine

Pear

Pepino

Plum

Persimmon

Pomegranate Rollinia Sweetsop (Sugar Apple)

Prickly Pear Santol Tamarillo
Pummelo Sapodilla Tangelo
Quince Shaddock Tomato

Rambutan Soursop Wax Jambu (Rose Apple)

collectively described in the Order as Queensland fruit fly host material.

4. Issuing of Directions

An inspector is authorised to issue a direction to any owner or occupier of land described in Schedule 2 requiring the owner or occupier to:

- 4.1 strip Queensland fruit fly host materials from plants, and collect and dispose of that waste material: or
- 4.2 treat or destroy that material.

Inspector means a person authorised as an inspector under the Act.

5. Commencement

This Order comes into operation on the day that it is published in the Government Gazette.

6. Expiry

This Order remains in force for a period of 12 months after the date that it is published in the Government Gazette.

HON. JAALA PULFORD MP Minister for Agriculture

Schedule 1

The area of land in Victoria within a radius of fifteen kilometres of the outbreak epicentre at 144.1291° East, 35.5577° South.

Schedule 2

The area of land in Victoria within a radius of one and a half kilometres of the outbreak epicentre at 144.1291° East, 35.5577° South.

Notes

Section 33 of the Act provides that a person is guilty of an offence and liable for a penalty not exceeding 60 penalty units in the case of a natural person, and 300 penalty units in the case of a body corporate, for moving any host material from a restricted area contrary to any restrictions, unless authorised to do so by a permit issued by an inspector and in conformity with that permit. Section 35(4) of the Act provides that a person is guilty of an offence and liable for a penalty not exceeding 60 penalty units for contravening any direction of an inspector.

Objective

The objective of this Order is to declare a restricted area for the control of Queensland fruit fly in Victoria, near Barham North West (NSW), and to specify the prohibitions, restrictions and requirements which are to operate in the restricted area.

ORDER DECLARING A RESTRICTED AREA IN VICTORIA AT IRYMPLE SOUTH EAST FOR THE CONTROL OF QUEENSLAND FRUIT FLY

Under section 32 of the **Plant Biosecurity Act 2010** (the Act), I, Jaala Pulford, Minister for Agriculture, make the following Order declaring a restricted area for the control of the exotic pest Queensland fruit fly (*Bactrocera tryoni* (Froggatt)) and specifying the prohibitions, restrictions and requirements which are to operate in the restricted area.

1. Restricted area for the control of Queensland fruit fly

The restricted area for the control of Queensland fruit fly is declared to be the area described in Schedule 1.

2. Prohibitions, restrictions and requirements

I specify the following prohibitions, restrictions and requirements that are to operate in the restricted area:

- 2.1 The removal from the restricted area into any part of Victoria of any Queensland fruit fly host material is prohibited.
- 2.2 Subclause 2.1 does not apply if the person removing any Queensland fruit fly host material is authorised to do so under a permit issued by an inspector under the Act and complies with any conditions set out in the permit.
- 2.3 The owners and occupiers of land described in Schedule 2 must give an inspector access to such land for the purposes of inspection, deployment of any lures or traps, application of any treatment or performance of any other actions which are necessary for the eradication or prevention of spread of the pest.

3. Affected plants, fruits and vegetables

This Order affects the following plants, including the fruits and vegetables:

Abiu Citron Acerola Cocoa Berry Apple Cumquat Apricot Custard Apple Avocado Date Babaco Durian Banana Eggplant Feijoa Black Sapote Blackberry Fig Blueberry Goji Berry Boysenberry Granadilla Brazil Cherry Grape Breadfruit Grapefruit Caimito (Star Apple) Grumichama Cape Gooseberry Guava Capsicum Hog Plum Carambola (Starfruit) Jaboticaba Cashew Apple Jackfruit Casimiroa (White Sapote) Jew Plum Cherimoya Ju Jube Cherry Kiwifruit Chilli Lemon

Lime Loganberry Longan Loquat Lychee Mandarin Mango Mangosteen Medlar Miracle Fruit Mulberry Nashi Nectarine Orange Passionfruit Pawpaw Peach Peacharine Pear Pepino Persimmon

Plum

Pomegranate Rollinia Sweetsop (Sugar Apple)

Prickly PearSantolTamarilloPummeloSapodillaTangeloQuinceShaddockTomato

Rambutan Soursop Wax Jambu (Rose Apple)

collectively described in the Order as Queensland fruit fly host material.

4. Issuing of Directions

An inspector is authorised to issue a direction to any owner or occupier of land described in Schedule 2 requiring the owner or occupier to:

- 4.1 strip Queensland fruit fly host materials from plants, and collect and dispose of that waste material: or
- 4.2 treat or destroy that material.

Inspector means a person authorised as an inspector under the Act.

5. Commencement

This Order comes into operation on the day that it is published in the Government Gazette.

6. Expiry

This Order remains in force for a period of 12 months after the date that it is published in the Government Gazette.

HON. JAALA PULFORD MP Minister for Agriculture

Schedule 1

The area of land in Victoria within a radius of fifteen kilometres of the outbreak epicentre at 142.21395° East, 34.2538° South.

Schedule 2

The area of land in Victoria within a radius of one and a half kilometres of the outbreak epicentre at 142.21395° East, 34.2538° South.

Notes

Section 33 of the Act provides that a person is guilty of an offence and liable for a penalty not exceeding 60 penalty units in the case of a natural person, and 300 penalty units in the case of a body corporate, for moving any host material from a restricted area contrary to any restrictions, unless authorised to do so by a permit issued by an inspector and in conformity with that permit. Section 35(4) of the Act provides that a person is guilty of an offence and liable for a penalty not exceeding 60 penalty units for contravening any direction of an inspector.

Objective

The objective of this Order is to declare a restricted area for the control of Queensland fruit fly in Victoria, at Irymple South East, and to specify the prohibitions, restrictions and requirements which are to operate in the restricted area.

ORDER DECLARING A RESTRICTED AREA IN VICTORIA AT MILDURA SOUTH WEST FOR THE CONTROL OF QUEENSLAND FRUIT FLY

Under section 32 of the **Plant Biosecurity Act 2010** (the Act), I, Jaala Pulford, Minister for Agriculture, make the following Order declaring a restricted area for the control of the exotic pest Queensland fruit fly (*Bactrocera tryoni* (Froggatt)) and specifying the prohibitions, restrictions and requirements which are to operate in the restricted area.

1. Restricted area for the control of Queensland fruit fly

The restricted area for the control of Queensland fruit fly is declared to be the area described in Schedule 1.

2. Prohibitions, restrictions and requirements

I specify the following prohibitions, restrictions and requirements that are to operate in the restricted area:

- 2.1 The removal from the restricted area into any part of Victoria of any Queensland fruit fly host material is prohibited.
- 2.2 Subclause 2.1 does not apply if the person removing any Queensland fruit fly host material is authorised to do so under a permit issued by an inspector under the Act and complies with any conditions set out in the permit.
- 2.3 The owners and occupiers of land described in Schedule 2 must give an inspector access to such land for the purposes of inspection, deployment of any lures or traps, application of any treatment or performance of any other actions which are necessary for the eradication or prevention of spread of the pest.

3. Affected plants, fruits and vegetables

This Order affects the following plants, including the fruits and vegetables:

Abiu Citron Acerola Cocoa Berry Cumquat Apple Custard Apple Apricot Avocado Date Babaco Durian Banana Eggplant Black Sapote Feijoa Blackberry Fig Blueberry Goji Berry Boysenberry Granadilla Brazil Cherry Grape Breadfruit Grapefruit Caimito (Star Apple) Grumichama Cape Gooseberry Guava Capsicum Hog Plum Carambola (Starfruit) Jaboticaba Cashew Apple Jackfruit Casimiroa (White Sapote) Jew Plum Cherimoya Ju Jube Cherry Kiwifruit Chilli Lemon

Loganberry Longan Loquat Lychee Mandarin Mango Mangosteen Medlar Miracle Fruit Mulberry Nashi Nectarine Orange Passionfruit Pawpaw Peach Peacharine Pear Pepino Persimmon

Plum

Pomegranate Rollinia Sweetsop (Sugar Apple)

Prickly PearSantolTamarilloPummeloSapodillaTangeloQuinceShaddockTomato

Rambutan Soursop Wax Jambu (Rose Apple)

collectively described in the Order as Queensland fruit fly host material.

4. Issuing of Directions

An inspector is authorised to issue a direction to any owner or occupier of land described in Schedule 2 requiring the owner or occupier to:

- 4.1 strip Queensland fruit fly host materials from plants, and collect and dispose of that waste material: or
- 4.2 treat or destroy that material.

Inspector means a person authorised as an inspector under the Act.

5. Commencement

This Order comes into operation on the day that it is published in the Government Gazette.

6. Expiry

This Order remains in force for a period of 12 months after the date that it is published in the Government Gazette.

HON. JAALA PULFORD MP Minister for Agriculture

Schedule 1

The area of land in Victoria within a radius of fifteen kilometres of the outbreak epicentre at 142.105° East, 34.21565° South.

Schedule 2

The area of land in Victoria within a radius of one and a half kilometres of the outbreak epicentre at 142.105° East, 34.21565° South.

Notes

Section 33 of the Act provides that a person is guilty of an offence and liable for a penalty not exceeding 60 penalty units in the case of a natural person, and 300 penalty units in the case of a body corporate, for moving any host material from a restricted area contrary to any restrictions, unless authorised to do so by a permit issued by an inspector and in conformity with that permit. Section 35(4) of the Act provides that a person is guilty of an offence and liable for a penalty not exceeding 60 penalty units for contravening any direction of an inspector.

Objective

The objective of this Order is to declare a restricted area for the control of Queensland fruit fly in Victoria, at Mildura South West, and to specify the prohibitions, restrictions and requirements which are to operate in the restricted area.

ORDER DECLARING A RESTRICTED AREA IN VICTORIA AT RED CLIFFS FOR THE CONTROL OF QUEENSLAND FRUIT FLY

Under section 32 of the **Plant Biosecurity Act 2010** (the Act), I, Jaala Pulford, Minister for Agriculture, make the following Order declaring a restricted area for the control of the exotic pest Queensland fruit fly (*Bactrocera tryoni* (Froggatt)) and specifying the prohibitions, restrictions and requirements which are to operate in the restricted area.

1. Restricted area for the control of Queensland fruit fly

The restricted area for the control of Queensland fruit fly is declared to be the area described in Schedule 1.

2. Prohibitions, restrictions and requirements

I specify the following prohibitions, restrictions and requirements that are to operate in the restricted area:

- 2.1 The removal from the restricted area into any part of Victoria of any Queensland fruit fly host material is prohibited.
- 2.2 Subclause 2.1 does not apply if the person removing any Queensland fruit fly host material is authorised to do so under a permit issued by an inspector under the Act and complies with any conditions set out in the permit.
- 2.3 The owners and occupiers of land described in Schedule 2 must give an inspector access to such land for the purposes of inspection, deployment of any lures or traps, application of any treatment or performance of any other actions which are necessary for the eradication or prevention of spread of the pest.

3. Affected plants, fruits and vegetables

This Order affects the following plants, including the fruits and vegetables:

Abiu Citron Acerola Cocoa Berry Cumquat Apple Custard Apple Apricot Avocado Date Babaco Durian Banana Eggplant Black Sapote Feijoa Blackberry Fig Blueberry Goji Berry Boysenberry Granadilla Brazil Cherry Grape Breadfruit Grapefruit Caimito (Star Apple) Grumichama Cape Gooseberry Guava Capsicum Hog Plum Carambola (Starfruit) Jaboticaba Cashew Apple Jackfruit Casimiroa (White Sapote) Jew Plum Cherimoya Ju Jube Cherry Kiwifruit Chilli Lemon

Loganberry Longan Loquat Lychee Mandarin Mango Mangosteen Medlar Miracle Fruit Mulberry Nashi Nectarine Orange Passionfruit Pawpaw Peach Peacharine Pear Pepino

Persimmon

Plum

Pomegranate Rollinia Sweetsop (Sugar Apple)

Prickly PearSantolTamarilloPummeloSapodillaTangeloQuinceShaddockTomato

Rambutan Soursop Wax Jambu (Rose Apple)

collectively described in the Order as Queensland fruit fly host material.

4. Issuing of Directions

An inspector is authorised to issue a direction to any owner or occupier of land described in Schedule 2 requiring the owner or occupier to:

- 4.1 strip Queensland fruit fly host materials from plants, and collect and dispose of that waste material: or
- 4.2 treat or destroy that material.

Inspector means a person authorised as an inspector under the Act.

5. Commencement

This Order comes into operation on the day that it is published in the Government Gazette.

6. Expiry

This Order remains in force for a period of 12 months after the date that it is published in the Government Gazette.

HON. JAALA PULFORD MP Minister for Agriculture

Schedule 1

The area of land in Victoria within a radius of fifteen kilometres of the outbreak epicentre at 142.1922° East, 34.30458° South.

Schedule 2

The area of land in Victoria within a radius of one and a half kilometres of the outbreak epicentre at 142.1922° East, 34.30458° South.

Notes

Section 33 of the Act provides that a person is guilty of an offence and liable for a penalty not exceeding 60 penalty units in the case of a natural person, and 300 penalty units in the case of a body corporate, for moving any host material from a restricted area contrary to any restrictions, unless authorised to do so by a permit issued by an inspector and in conformity with that permit. Section 35(4) of the Act provides that a person is guilty of an offence and liable for a penalty not exceeding 60 penalty units for contravening any direction of an inspector.

Objective

The objective of this Order is to declare a restricted area for the control of Queensland fruit fly in Victoria, at Red Cliffs, and to specify the prohibitions, restrictions and requirements which are to operate in the restricted area.

ORDER DECLARING A RESTRICTED AREA IN VICTORIA AT IRYMPLE NORTH WEST FOR THE CONTROL OF QUEENSLAND FRUIT FLY

Under section 32 of the **Plant Biosecurity Act 2010** (the Act), I, Jaala Pulford, Minister for Agriculture, make the following Order declaring a restricted area for the control of the exotic pest Queensland fruit fly (*Bactrocera tryoni* (Froggatt)) and specifying the prohibitions, restrictions and requirements which are to operate in the restricted area.

1. Restricted area for the control of Queensland fruit fly

The restricted area for the control of Queensland fruit fly is declared to be the area described in Schedule 1.

2. Prohibitions, restrictions and requirements

I specify the following prohibitions, restrictions and requirements that are to operate in the restricted area:

- 2.1 The removal from the restricted area into any part of Victoria of any Queensland fruit fly host material is prohibited.
- 2.2 Subclause 2.1 does not apply if the person removing any Queensland fruit fly host material is authorised to do so under a permit issued by an inspector under the Act and complies with any conditions set out in the permit.
- 2.3 The owners and occupiers of land described in Schedule 2 must give an inspector access to such land for the purposes of inspection, deployment of any lures or traps, application of any treatment or performance of any other actions which are necessary for the eradication or prevention of spread of the pest.

3. Affected plants, fruits and vegetables

This Order affects the following plants, including the fruits and vegetables:

Abiu Citron Acerola Cocoa Berry Cumquat Apple Custard Apple Apricot Avocado Date Babaco Durian Banana Eggplant Black Sapote Feijoa Blackberry Fig Blueberry Goji Berry Boysenberry Granadilla Brazil Cherry Grape Breadfruit Grapefruit Caimito (Star Apple) Grumichama Cape Gooseberry Guava Capsicum Hog Plum Carambola (Starfruit) Jaboticaba Cashew Apple Jackfruit Casimiroa (White Sapote) Jew Plum Cherimoya Ju Jube Cherry Kiwifruit Chilli Lemon

Loganberry Longan Loquat Lychee Mandarin Mango Mangosteen Medlar Miracle Fruit Mulberry Nashi Nectarine Orange Passionfruit Pawpaw Peach Peacharine Pear Pepino

Persimmon

Plum

Pomegranate Rollinia Sweetsop (Sugar Apple)

Prickly PearSantolTamarilloPummeloSapodillaTangeloQuinceShaddockTomato

Rambutan Soursop Wax Jambu (Rose Apple)

collectively described in the Order as Queensland fruit fly host material.

4. Issuing of Directions

An inspector is authorised to issue a direction to any owner or occupier of land described in Schedule 2 requiring the owner or occupier to:

- 4.1 strip Queensland fruit fly host materials from plants, and collect and dispose of that waste material: or
- 4.2 treat or destroy that material.

Inspector means a person authorised as an inspector under the Act.

5. Commencement

This Order comes into operation on the day that it is published in the Government Gazette.

6. Expiry

This Order remains in force for a period of 12 months after the date that it is published in the Government Gazette.

HON. JAALA PULFORD MP Minister for Agriculture

Schedule 1

The area of land in Victoria within a radius of fifteen kilometres of the outbreak epicentre at 142.15951° East, 34.22063° South.

Schedule 2

The area of land in Victoria within a radius of one and a half kilometres of the outbreak epicentre at 142.15951° East, 34.22063° South.

Notes

Section 33 of the Act provides that a person is guilty of an offence and liable for a penalty not exceeding 60 penalty units in the case of a natural person, and 300 penalty units in the case of a body corporate, for moving any host material from a restricted area contrary to any restrictions, unless authorised to do so by a permit issued by an inspector and in conformity with that permit. Section 35(4) of the Act provides that a person is guilty of an offence and liable for a penalty not exceeding 60 penalty units for contravening any direction of an inspector.

Objective

The objective of this Order is to declare a restricted area for the control of Queensland fruit fly in Victoria, at Irymple North West, and to specify the prohibitions, restrictions and requirements which are to operate in the restricted area.

ORDER DECLARING A RESTRICTED AREA IN VICTORIA AT MERBEIN WEST FOR THE CONTROL OF OUEENSLAND FRUIT FLY

Under section 32 of the **Plant Biosecurity Act 2010** (the Act), I, Jaala Pulford, Minister for Agriculture, make the following Order declaring a restricted area for the control of the exotic pest Queensland fruit fly (*Bactrocera tryoni* (Froggatt)) and specifying the prohibitions, restrictions and requirements which are to operate in the restricted area.

1. Restricted area for the control of Queensland fruit fly

The restricted area for the control of Queensland fruit fly is declared to be the area described in Schedule 1.

2. Prohibitions, restrictions and requirements

I specify the following prohibitions, restrictions and requirements that are to operate in the restricted area:

- 2.1 The removal from the restricted area into any part of Victoria of any Queensland fruit fly host material is prohibited.
- 2.2 Subclause 2.1 does not apply if the person removing any Queensland fruit fly host material is authorised to do so under a permit issued by an inspector under the Act and complies with any conditions set out in the permit.
- 2.3 The owners and occupiers of land described in Schedule 2 must give an inspector access to such land for the purposes of inspection, deployment of any lures or traps, application of any treatment or performance of any other actions which are necessary for the eradication or prevention of spread of the pest.

3. Affected plants, fruits and vegetables

This Order affects the following plants, including the fruits and vegetables:

Abiu Citron Acerola Cocoa Berry Cumquat Apple Custard Apple Apricot Avocado Date Babaco Durian Banana Eggplant Black Sapote Feijoa Blackberry Fig Blueberry Goji Berry Boysenberry Granadilla Brazil Cherry Grape Breadfruit Grapefruit Caimito (Star Apple) Grumichama Cape Gooseberry Guava Capsicum Hog Plum Carambola (Starfruit) Jaboticaba Cashew Apple Jackfruit Casimiroa (White Sapote) Jew Plum Cherimoya Ju Jube Cherry Kiwifruit Chilli Lemon

Loganberry Longan Loquat Lychee Mandarin Mango Mangosteen Medlar Miracle Fruit Mulberry Nashi Nectarine Orange Passionfruit Pawpaw Peach Peacharine Pear

Pepino

Plum

Persimmon

Pomegranate Rollinia Sweetsop (Sugar Apple)

Prickly Pear Santol Tamarillo
Pummelo Sapodilla Tangelo
Quince Shaddock Tomato

Rambutan Soursop Wax Jambu (Rose Apple)

collectively described in the Order as Queensland fruit fly host material.

4. Issuing of Directions

An inspector is authorised to issue a direction to any owner or occupier of land described in Schedule 2 requiring the owner or occupier to:

- 4.1 strip Queensland fruit fly host materials from plants, and collect and dispose of that waste material: or
- 4.2 treat or destroy that material.

Inspector means a person authorised as an inspector under the Act.

5. Commencement

This Order comes into operation on the day that it is published in the Government Gazette.

6. Expiry

This Order remains in force for a period of 12 months after the date that it is published in the Government Gazette.

HON. JAALA PULFORD MP Minister for Agriculture

Schedule 1

The area of land in Victoria within a radius of fifteen kilometres of the outbreak epicentre at 142.0377° East, 34.16262° South.

Schedule 2

The area of land in Victoria within a radius of one and a half kilometres of the outbreak epicentre at 142.0377° East, 34.16262° South.

Notes

Section 33 of the Act provides that a person is guilty of an offence and liable for a penalty not exceeding 60 penalty units in the case of a natural person, and 300 penalty units in the case of a body corporate, for moving any host material from a restricted area contrary to any restrictions, unless authorised to do so by a permit issued by an inspector and in conformity with that permit. Section 35(4) of the Act provides that a person is guilty of an offence and liable for a penalty not exceeding 60 penalty units for contravening any direction of an inspector.

Objective

The objective of this Order is to declare a restricted area for the control of Queensland fruit fly in Victoria, at Merbein West, and to specify the prohibitions, restrictions and requirements which are to operate in the restricted area.

ORDER DECLARING A RESTRICTED AREA IN VICTORIA AT SWAN HILL NORTH WEST FOR THE CONTROL OF QUEENSLAND FRUIT FLY

Under section 32 of the **Plant Biosecurity Act 2010** (the Act), I, Jaala Pulford, Minister for Agriculture, make the following Order declaring a restricted area for the control of the exotic pest Queensland fruit fly (*Bactrocera tryoni* (Froggatt)) and specifying the prohibitions, restrictions and requirements which are to operate in the restricted area.

1. Restricted area for the control of Queensland fruit fly

The restricted area for the control of Queensland fruit fly is declared to be the area described in Schedule 1.

2. Prohibitions, restrictions and requirements

I specify the following prohibitions, restrictions and requirements that are to operate in the restricted area:

- 2.1 The removal from the restricted area into any part of Victoria of any Queensland fruit fly host material is prohibited.
- 2.2 Subclause 2.1 does not apply if the person removing any Queensland fruit fly host material is authorised to do so under a permit issued by an inspector under the Act and complies with any conditions set out in the permit.
- 2.3 The owners and occupiers of land described in Schedule 2 must give an inspector access to such land for the purposes of inspection, deployment of any lures or traps, application of any treatment or performance of any other actions which are necessary for the eradication or prevention of spread of the pest.

3. Affected plants, fruits and vegetables

This Order affects the following plants, including the fruits and vegetables:

Abiu Citron Acerola Cocoa Berry Apple Cumquat Custard Apple Apricot Avocado Date Babaco Durian Banana Eggplant Black Sapote Feijoa Blackberry Fig Blueberry Goji Berry Boysenberry Granadilla Brazil Cherry Grape Breadfruit Grapefruit Caimito (Star Apple) Grumichama Cape Gooseberry Guava Capsicum Hog Plum Carambola (Starfruit) Jaboticaba Cashew Apple Jackfruit Casimiroa (White Sapote) Jew Plum Cherimoya Ju Jube Cherry Kiwifruit Chilli Lemon

Loganberry Longan Loquat Lychee Mandarin Mango Mangosteen Medlar Miracle Fruit Mulberry Nashi Nectarine Orange Passionfruit Pawpaw Peach Peacharine Pear Pepino

Persimmon

Plum

Pomegranate Rollinia Sweetsop (Sugar Apple)

Prickly PearSantolTamarilloPummeloSapodillaTangeloQuinceShaddockTomato

Rambutan Soursop Wax Jambu (Rose Apple)

collectively described in the Order as Queensland fruit fly host material.

4. Issuing of Directions

An inspector is authorised to issue a direction to any owner or occupier of land described in Schedule 2 requiring the owner or occupier to:

- 4.1 strip Queensland fruit fly host materials from plants, and collect and dispose of that waste material: or
- 4.2 treat or destroy that material.

Inspector means a person authorised as an inspector under the Act.

5. Commencement

This Order comes into operation on the day that it is published in the Government Gazette.

6. Expiry

This Order remains in force for a period of 12 months after the date that it is published in the Government Gazette.

HON. JAALA PULFORD MP Minister for Agriculture

Schedule 1

The area of land in Victoria within a radius of fifteen kilometres of the outbreak epicentre at 143.5319° East, 35.33398° South.

Schedule 2

The area of land in Victoria within a radius of one and a half kilometres of the outbreak epicentre at 143.5319° East, 35.33398° South.

Notes

Section 33 of the Act provides that a person is guilty of an offence and liable for a penalty not exceeding 60 penalty units in the case of a natural person, and 300 penalty units in the case of a body corporate, for moving any host material from a restricted area contrary to any restrictions, unless authorised to do so by a permit issued by an inspector and in conformity with that permit. Section 35(4) of the Act provides that a person is guilty of an offence and liable for a penalty not exceeding 60 penalty units for contravening any direction of an inspector.

Objective

The objective of this Order is to declare a restricted area for the control of Queensland fruit fly in Victoria, at Swan Hill North West, and to specify the prohibitions, restrictions and requirements which are to operate in the restricted area.

Subordinate Legislation Act 1994

NOTICE OF PREPARATION OF REGULATORY IMPACT STATEMENT

Notice is given under section 11 of the **Subordinate Legislation Act 1994** that a Regulatory Impact Statement (RIS) has been prepared in relation to the proposed regulatory instrument, the scale of fees and charges for the Southern Metropolitan Cemeteries Trust (SMCT).

The proposed scale of fees and charges relating to pricing for cemetery services will be made under section 39 of the **Cemeteries and Crematoria Act 2003**. The proposed fees and charges include the introduction of new fees.

Objectives

The objective of the regulatory instrument is to inform the public about new SMCT burial and cremation memorial fees.

The RIS explains the benefits provided to the community by the SMCT and examines a range of options for the introduction of the proposed fees. The preferred option is full cost recovery which includes providing for costs associated with the ongoing maintenance of the cemetery sites managed by the SMCT in perpetuity.

Submissions

Submissions on the RIS are invited and must be received no later than 5.00 pm on 2 July 2015. The submissions will be considered before the proposed regulations are made. Please note that submissions are subject to the **Freedom of Information Act 1982** and copies will be provided to the Scrutiny of Acts and Regulations Committee.

Email submissions are preferred and can be sent to: Enquiries@smct.org.au with the subject 'SMCT Fee Regulations'.

Alternatively, submissions can be made by post marked 'SMCT Fee Regulations' and addressed to: Director of Finance and Business Services, Southern Metropolitan Cemeteries Trust, PO Box 1159, Clayton, Victoria 3169.

Copies of the RIS can be obtained from the SMCT website at www.smct.org.au

VINCE SALVATORE Director of Finance and Business Services

Planning and Environment Act 1987

GLEN EIRA PLANNING SCHEME

Notice of Approval of Amendment

Amendment C131

The Minister for Planning has approved Amendment C131 to the Glen Eira Planning Scheme.

The Amendment comes into operation on the date this notice is published in the Government Gazette.

The Amendment deletes the Environmental Audit Overlay (EAO) from various sites within the municipality where a Certificate of Environmental Audit has been issued.

A copy of the Amendment can be inspected, free of charge, at the Department of Environment, Land, Water and Planning website at www.delwp.vic.gov.au/public-inspection and free of charge, during office hours, at the offices of the Glen Eira City Council, corner Glen Eira and Hawthorn Roads, Caulfield South.

JIM GARD'NER
Executive Director
Statutory Planning and Heritage
Department of Environment, Land, Water and Planning

Planning and Environment Act 1987

INDIGO PLANNING SCHEME Notice of Approval of Amendment Amendment C70

The Minister for Planning has approved Amendment C70 to the Indigo Planning Scheme.

The Amendment comes into operation on the date this notice is published in the Government Gazette.

The Amendment alters the planning scheme maps and the Schedule to the Heritage Overlay so that the Indigo Planning Scheme is consistent with the Victorian Heritage Register.

A copy of the Amendment can be inspected, free of charge, at the Department of Environment, Land, Water and Planning at www.delwp.vic.gov.au/public-inspection and free of charge, during office hours, at the Indigo Shire Council, 101 Ford Street, Beechworth.

JIM GARD'NER Executive Director Statutory Planning and Heritage Department of Environment, Land, Water and Planning

Planning and Environment Act 1987

KINGSTON PLANNING SCHEME Notice of Approval of Amendment

Amendment C146

The Minister for Planning has approved Amendment C146 to the Kingston Planning Scheme.

The Amendment comes into operation on the date this notice is published in the Government Gazette.

The Amendment extends the expiry date for Clause 22.18 – Materials Recycling in the Green Wedge.

A copy of the Amendment can be inspected, free of charge, at the Department of Environment, Land, Water and Planning website at www.delwp.vic.gov.au/public-inspection and free of charge, during office hours, at the offices of the City of Kingston, Level 1, 1230 Nepean Highway, Cheltenham.

JIM GARD'NER
Executive Director
Statutory Planning and Heritage
Department of Environment, Land, Water and Planning

Planning and Environment Act 1987

WYNDHAM PLANNING SCHEME

Notice of Approval of Amendment

Amendment C214

The Minister for Planning has approved Amendment C214 to the Wyndham Planning Scheme.

The Amendment comes into operation on the date this notice is published in the Government Gazette.

The Amendment amends Schedule 9 to the Design and Development Overlay at Clause 43.02 to extend interim controls for development in the Tarneit and Sayers Road Precinct until 30 June 2016 while exhibited permanent controls progress through the planning scheme amendment process.

A copy of the Amendment can be inspected, free of charge, at the Department of Environment, Land, Water and Planning website at www.delwp.vic.gov.au/public-inspection and free of charge, during office hours, at the offices of the Wyndham City Council, 45 Princes Highway, Werribee.

JIM GARD'NER
Executive Director
Statutory Planning and Heritage
Department of Environment, Land, Water and Planning

Planning and Environment Act 1987

WHITEHORSE PLANNING SCHEME

Notice of Lapsing of Amendment

Amendment C164

The Whitehorse City Council has resolved to abandon Amendment C164 to the Whitehorse Planning Scheme.

The Amendment C164 proposed to permanently apply the Heritage Overlay (HO268, HO273 and HO274) to 15 Hopetoun Parade, Box Hill, 127 Whitehorse Road, Blackburn, and the precinct comprising 2–9 and 11 Shalimar Court, 1–9 Parkleigh Court and 3 and 5 Fortescue Grove, Vermont South.

The Amendment C164 lapsed on 16 March 2015.

JIM GARD'NER
Executive Director
Statutory Planning and Heritage
Department of Environment, Land, Water and Planning

ORDERS IN COUNCIL

Crown Land (Reserves) Act 1978

NOTICE OF INTENTION TO REVOKE TEMPORARY RESERVATION

Order in Council

The Governor in Council under section 10 of the **Crown Land (Reserves) Act 1978** gives notice of intention to revoke the following temporary reservation:

CASTLEMAINE – The temporary reservation by Order in Council of 11 January, 1977 of an area of 1012 square metres of land being Crown Allotment 8A, Section 15, Township of Castlemaine, Parish of Castlemaine as a site for Public Purposes (Police purposes). – (Rs 10244)

This Legislative Instrument is effective from the date on which it is published in the Government Gazette.

Dated 2 June 2015 Responsible Minister HON LISA NEVILLE MP Minister for Environment, Climate Change and Water

> YVETTE CARISBROOKE Clerk of the Executive Council

Crown Land (Reserves) Act 1978

REVOCATION OF TEMPORARY RESERVATIONS

Order in Council

The Governor in Council under section 10 of the **Crown Land (Reserves) Act 1978** revokes the following temporary reservations:

ARARAT – The temporary reservation by Order in Council of 9 December, 1878 of an area of 423.30 hectares, more or less, of land in the Parish of Ararat [formerly municipal district of Ararat] as a site for Public Recreation, revoked as to part by various Orders in Council **so far only as** the portion containing 1.333 hectares, being Crown Allotment 2050, Parish of Ararat as indicated by hatching on plan GP3469 published in the Government Gazette on 26 March, 2015 – page 689. – (0505282)

ESKDALE – The temporary reservation by Order in Council of 15 August, 1898 of an area of 22.26 hectares, more or less, of land in the Township of Eskdale, Parish of Tallandoon as a site for Racecourse and Public Recreation, so far only as the portion containing 1.320 hectares,

being Crown Allotment 2004, Township of Eskdale, Parish of Tallandoon as indicated by hatching on plan GP3451 published in the Government Gazette on 26 March, 2015 – page 689. – (1104226)

CANN RIVER – The temporary reservation by Order in Council of 16 May, 1978 of an area of 2148 square metres of land being Crown Allotment 2A, Section 7, Township of Cann River, Parish of Noorinbee as a site for Public Purposes (National Parks Service purposes). – (Rs 10489)

JAMIESON – The temporary reservation by Order in Council of 8 August, 1864 of an area of 4856 square metres, more or less, of land in the Township of Jamieson, Parish of Jamieson as a site for Gaol and Police purposes, revoked as to part by Orders in Council of 19 September, 1938 and 28 May, 1991 so far only as the portion containing 1742 square metres, being Crown Allotment 2009, Township of Jamieson, Parish of Jamieson as shown on Plan OP123499 lodged in the Central Plan Office of the Department of Environment, Land, Water and Planning. – (Rs 7806)

TYNTYNDER WEST – The temporary reservation by Order in Council of 11 June, 1952 of an area of 1315 square metres, of land in the Parish of Tyntynder West (now described as Crown Allotment 11B) as a site for Police purposes. – (Rs 6923)

GLENTHOMPSON – The temporary reservation by Order in Council of 8 April, 1867 of an area of 8094 square metres of land in the Township of Glenthompson, (formerly Parish of Yuppeckiar), now described as Crown Allotment 11, Section 1, as a site for Common School purposes, revoked as to part by Order in Council of 7 March, 1995 so far as the balance remaining containing 7225 square metres, more or less. – (Rs 6797)

GLENTHOMPSON – The temporary reservation by Order in Council of 10 October, 1905 of an area of 3075 square metres, more or less, of land in the Township of Glenthompson, Parish of Yuppeckiar, now described as Crown Allotment 12, Section 1, as a site for a State School, in addition to and adjoining the site temporarily reserved as a site for Common School purposes by Order in Council of 8 April, 1867. – (Rs 6797)

This Legislative Instrument is effective from the date on which it is published in the Government Gazette.

Dated 2 June 2015
Responsible Minister
HON LISA NEVILLE MP
Minister for Environment, Climate Change
and Water

YVETTE CARISBROOKE Clerk of the Executive Council

Crown Land (Reserves) Act 1978 TEMPORARY RESERVATION OF CROWN LANDS

Order in Council

The Governor in Council under section 4(1) of the **Crown Land (Reserves) Act 1978** temporarily reserves the following Crown lands which in his opinion are required for the purposes mentioned:—

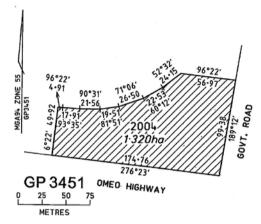
MUNICIPAL DISTRICT OF THE ARARAT RURAL CITY COUNCIL

ARARAT – Public purposes (Prison purposes); area 1.333 hectares, being Crown Allotment 2050, Parish of Ararat as indicated by hatching on plan GP3469 hereunder. – (GP3469) – (2018794)



MUNICIPAL DISTRICT OF THE TOWONG SHIRE COUNCIL

ESKDALE – Public purposes (Departmental depot); area 1.320 hectares, being Crown Allotment 2004, Township of Eskdale, Parish of Tallandoon as indicated by hatching on plan GP3451 hereunder. – (GP3451) – (1104226)



MUNICIPAL DISTRICT OF THE PYRENEES SHIRE COUNCIL

LEXTON – Public purposes (Police purposes); area 2023 square metres, being Crown Allotment 11, Section 13, Township of Lexton, Parish of Lexton as shown on Original Plan No. OP123679 lodged in the Central Plan Office of the Department of Environment, Land, Water and Planning.

MUNICIPAL DISTRICT OF THE MARIBYRNONG CITY COUNCIL

CUT-PAW-PAW – Public purposes, being Crown Allotment 2112 [area 6.022 hectares], Crown Allotment 2113 [area 4.102 hectares] and Crown Allotment 2114 [area 2.048 hectares], Parish of Cut-paw-paw as shown on Original Plan No. 123399 lodged in the Central Plan Office of the Department of Environment, Land, Water and Planning. – (2019832)

MUNICIPAL DISTRICT OF THE NORTHERN GRAMPIANS SHIRE COUNCIL

DARKBONEE - Public purposes (Regional Park) in particular (a) to provide opportunities for informal recreation associated with the enjoyment of natural or semi-natural surroundings; (b) to protect and conserve biodiversity, natural and cultural features and water supply catchments; and (c) for minor resource use which is not inconsistent with paragraphs (a) and (b); total area 24.7 hectares, more or less, being Crown Allotments 112, 2007, 2009 and Crown Allotments 18A and 22, Section A, Parish of Darkbonee as shown hatched on Plan No. LEGL./13-375 lodged in the Central Plan Office of the Department of Environment, Land, Water and Planning. -(0610850)

MUNICIPAL DISTRICT OF THE GANNAWARRA SHIRE COUNCIL

KOORANGIE and MEERING WEST – Propagation or management of wildlife or the preservation of wildlife habitat; being Crown Allotment 8C, Parish of Koorangie [area 36.62 hectares] as shown hatched on Plan No. LEGL./13-014 lodged in the Central Plan Office of the Department of Environment, Land, Water and Planning and Crown Allotments 3C, 6A, 6B and 2017 [total area 55.47 hectares], Parish of Meering West as shown hatched on Plan No. LEGL./14-037 lodged in the Central Plan Office of the Department of Environment, Land, Water and Planning. – (0607092)

MUNICIPAL DISTRICT OF THE GANNAWARRA SHIRE COUNCIL

MACORNA – Preservation of an area of ecological significance; area 2309 square metres, more or less, being Crown Allotment 2187, Parish of Macorna as shown hatched on Plan No. LEGL./13-224 lodged in the Central Plan Office of the Department of Environment, Land, Water and Planning. – (0617737)

MUNICIPAL DISTRICT OF THE MILDURA RURAL CITY COUNCIL

KIA and OUYEN – Conservation of an area of natural interest; being Crown Allotment 12C, Parish of Kia (area 16.13 hectares) and Crown Allotment 43C, Parish of Ouyen (area 20.52 hectares) as shown on Original Plan No. OP119345A lodged in the Central Plan Office of the Department of Environment, Land, Water and Planning. – (012020728)

MUNICIPAL DISTRICT OF THE NORTHERN GRAMPIANS SHIRE COUNCIL

ST ARNAUD – Growth preservation and supply of timber; being Crown Allotment 2020 [area 13.2 hectares, more or less], Crown Allotment 2026 [area 7.9 hectares, more or less] and Crown Allotment 2029 [area 7.3 hectares more or less], Township of St Arnaud, Parish of St Arnaud as shown hatched on Plan No. LEGL./14-076 lodged in the Central Plan Office of the Department of Environment, Land, Water and Planning. – (06P130909)

This Legislative Instrument is effective from the date on which it is published in the Government Gazette.

Dated 2 June 2015

Responsible Minister HON LISA NEVILLE MP Minister for Environment, Climate Change and Water

> YVETTE CARISBROOKE Clerk of the Executive Council

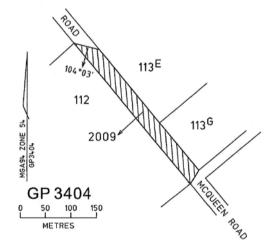
Land Act 1958

CLOSURE OF UNUSED ROAD

Order in Council

The Governor in Council under section 349 of the **Land Act 1958** and with the concurrence in writing of the municipality in which the road is situated closes the following unused road:

MUNICIPAL DISTRICT OF THE NORTHERN GRAMPIANS SHIRE COUNCIL DARKBONEE – The road in the Parish of Darkbonee being Crown Allotment 2009 as indicated by hatching on plan GP3404 hereunder. – (GP3404) – (0610850)



This Legislative Instrument is effective from the date on which it is published in the Government Gazette.

Dated 2 June 2015

Responsible Minister HON LISA NEVILLE MP Minister for Environment, Climate Change and Water

> YVETTE CARISBROOKE Clerk of the Executive Council

Land Act 1958

CLOSURE OF UNUSED ROADS

Order in Council

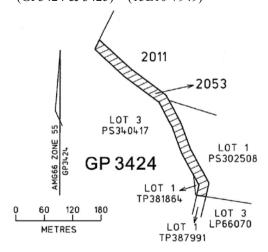
The Governor in Council under section 349 of the Land Act 1958 and with the concurrence in writing of the municipalities in which the roads are situated and the owners of land adjoining those roads closes the following unused roads:

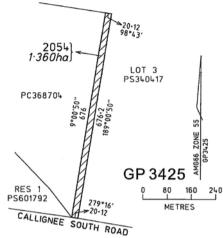
MUNICIPAL DISTRICT OF THE BULOKE SHIRE COUNCIL

YEUNGROON – The road in the Parish of Yeungroon being Crown Allotment 2005, as shown on Original Plan No. OP123662 lodged in the Central Plan Office of the Department of Environment, Land, Water and Planning. – (0610437)

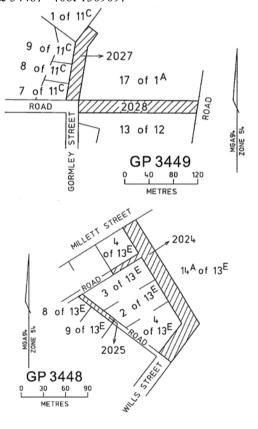
MUNICIPAL DISTRICT OF THE LATROBE CITY COUNCIL

LOY YANG – The roads in the Parish of Loy Yang being Crown Allotment 2053 as indicated by hatching on plan GP3424 hereunder, Crown Allotment 2054 as indicated by hatching on plan GP3425 hereunder, Crown Allotment 2051 as shown hatched on Plan No. LEGL./14-020 lodged in the Central Plan Office of the Department of Environment, Land, Water and Planning and Crown Allotment 2052 as shown hatched on Plan No. LEGL./14-021 lodged in the Central Plan Office of the Department of Environment, Land, Water and Planning. – (GP3424 & 3425) – (15L10-7949)





MUNICIPAL DISTRICT OF THE NORTHERN GRAMPIANS SHIRE COUNCIL ST ARNAUD – The roads in the Township of St Arnaud, Parish of St Arnaud being Crown Allotments 2027 and 2028 as indicated by hatching on plan GP3449 hereunder and Crown Allotments 2024 and 2025 as indicated by hatching on plan GP3448 hereunder. – (GP3449 & 3448) – (06P130909)



This Legislative Instrument is effective from the date on which it is published in the Government Gazette.

Dated 2 June 2015 Responsible Minister HON LISA NEVILLE MP Minister for Environment, Climate Change and Water

> YVETTE CARISBROOKE Clerk of the Executive Council

Crown Land (Reserves) Act 1978

INCORPORATION OF COMMITTEES OF MANAGEMENT

Order in Council

The Governor in Council, under section 14A(1) of the **Crown Land (Reserves) Act 1978**, being satisfied that it is in the public interest to declare to be corporations the committees of management appointed under section 14(2) of the Act of the lands described in Column 2 hereunder:—

- (a) declares that the committees of management shall be corporations;
- (b) assigns the names shown in Column 1 to the corporations.

Schedule G5/2015

Column 1 Corporate name	Column 2 Crown Reserves currently managed by Committee
Dixie Hall and Tennis Courts Reserve Committee of Management Incorporated	Crown Allotment 8C, Section 1, Parish of Ecklin temporarily reserved for Public Hall and Recreation by Order in Council of 13 July, 1993 (vide Government Gazette of 15 July, 1993 – page 1896). File Ref: Rs 29002, 0512170.
Greta Hansonville Public Hall Committee Incorporated	Part of the Crown land in the Parish of Greta temporarily reserved as a site for Public Recreation by Order in Council of 19 June, 1950 (vide Government Gazette of 28 June, 1950 – page 3633) as shown coloured red on plan GHH/11.3.88 attached to Department of Environment, Land, Water and Planning file 1107476. Additional File Ref: RS14319, Rs 4157.
Pomborneit Recreation Reserve Committee of Management Incorporated	The Crown land in the Parish of Purrumbete North temporarily reserved as a site for Recreation purposes by Order in Council of 17 October, 1923 (vide Government Gazette of 24 October, 1923 – page 2946). File Ref: Rs 2831, 0511745.
Deep Lake Recreation Reserve Committee of Management Incorporated	The Crown land in the Parishes of Dunnawalla and Geelengla temporarily reserved as a site for Public Recreation by Order in Council of 9 June, 1964 (vide Government Gazette of 17 June, 1964 – page 1967). File Ref: Rs 8336, 0511775.
Warrion Recreation Reserve Committee of Management Incorporated	The Crown lands in the Parish of Warrion temporarily reserved as sites for Public Recreation by Orders in Council of 11 February, 1913 and 7 June, 1960 (vide Government Gazettes of 19 February, 1913 – page 971 and 15 June, 1960 – page 1960 respectively). File Ref: Rs 1978, 0511736.

Column 1 Corporate name	Column 2 Crown Reserves currently managed by Committee
Curdies Inlet and Recreation Reserve Committee of Management Incorporated	Crown Allotment 96L, Parish of Nirranda temporarily reserved for Public Recreation by Order in Council of 3 November, 1982 and Crown Allotments 96G and 96H, Parish of Nirranda temporarily reserved for Public purposes by Order in Council of 6 February, 2002 and the Crown lands in the Township of Nirranda, Parish of Narrawaturk temporarily reserved as sites for Public purposes by Orders in Council of 24 February, 1970 and part of the Crown land in the Township of Nirranda, Parish of Narrawaturk and the Parish of Nirranda permanently reserved for Public purposes by Order in Council of 23 May, 1881 shown coloured Yellow on Plan N/20.7.01 in Department of Environment, Land, Water and Planning File 0511779. File Ref: [Rs 12142, 0303953] and [Rs 8600, 0511779 respectively].
Gerangamete Public Recreation Reserve Committee of Management Incorporated	Crown Allotment 47C, Parish of Gerangamete temporarily reserved for Public Recreation by Order in Council of 7 November, 1984 (vide Government Gazette of 14 November, 1984 – page 4069). File Ref: Rs 12746, 0511801.
Darlington Mechanics Institute and Recreation Reserve Committee of Management Incorporated	The Crown lands in the Township of Darlington, Parish of Darlington temporarily reserved as site for Mechanics' Institute and Public Library by Order in Council of 16 December, 1895 (vide Government Gazette of 20 December, 1895 – page 4395) along with the Crown land temporarily reserved for Recreative purposes by Order in Council of 7 April, 1870 (vide Government Gazette of 20 April, 1870 – page 610) and the Crown land temporarily reserved for Public Recreation by Order in Council of 6 March, 1962 (vide Government Gazette of 14 March, 1962 – page 751). File Ref: Rs 487, 0511761.

This Legislative Instrument is effective from the date on which it is published in the Government Gazette.

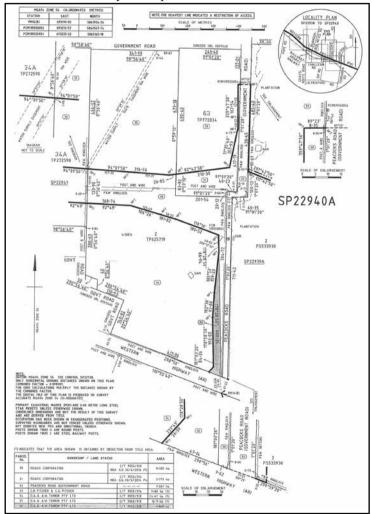
Dated 2 June 2015 Responsible Minister HON LISA NEVILLE Minister for Environment, Climate Change and Water

YVETTE CARISBROOKE Clerk of the Executive Council

Land Acquisition and Compensation Act 1986 CERTIFICATION PURSUANT TO SECTION 5(3) OF THE LAND ACQUISITION AND COMPENSATION ACT 1986

Order in Council

Under section 5(3) of the Land Acquisition and Compensation Act 1986, the Governor in Council certifies that the land shown as Parcel 36 on Survey Plan 22940A, being part of the land comprised in Certificate of Title Volume 9552 Folio 313 is land for which reservation is unnecessary, undesirable and contrary to the public interest.



This legislative instrument comes into effect on the date it is published in the Government Gazette.

Dated 2 June 2015 Responsible Minister THE HON MARTIN PAKULA MP Attorney-General

> YVETTE CARISBROOKE Clerk of the Executive Council

PRICING FOR SPECIAL GAZETTE, PERIODICAL GAZETTE AND VICTORIAN LEGISLATION

Retail price varies according to the number of pages in each Victoria Government Special Gazette, Victoria Government Periodical Gazette and Victorian legislation. The table below sets out the prices that apply.

Price Code	No. of Pages (Including cover and blank pages)	Price*
A	1–16	\$4.00
В	17–32	\$6.00
С	33–48	\$8.20
D	49–96	\$12.90
Е	97–144	\$16.60
F	145–192	\$19.70
G	193–240	\$22.70
Н	241–288	\$24.10
I	289–352	\$27.20
J	353–416	\$31.70
K	417–480	\$36.20
L	481–544	\$42.20
M	545–608	\$48.25
N	609–672	\$53.35
О	673–736	\$60.30
P	737–820	\$66.45
#Q	821–886	\$72.25
#R	887–950	\$77.05
#S	951–1016	\$82.30
#T	1017–1080	\$87.40
#U	1081–1146	\$92.65
#V	1147–1210	\$98.10
#W	1211–1276	\$103.20
#X	1277–1340	\$108.80
#Y	1341–1406	\$113.70

Price Code	No. of Pages (Including cover and blank pages)	Price*
#Z	1407–1470	\$119.05
#ZA	1471–1536	\$124.70
#ZB	1537–1610	\$129.45
#ZC	1611–1666	\$134.90
#ZD	1667–1730	\$140.00
#ZE	1731–1796	\$145.65
#ZF	1797–1860	\$150.90
#ZG	1861–1926	\$155.85
#ZH	1927–1990	\$161.50
#ZI	1991–2056	\$166.60

^{*} All prices include GST

[#] Printed as two volumes

The Victoria Government Gazette is published by Blue Star Print with the authority of the Government Printer for the State of Victoria

© State of Victoria 2015

This publication is copyright. No part may be reproduced by any process except in accordance with the provisions of the Copyright Act.

Address all enquiries to the Government Printer for the State of Victoria
Level 2, 1 Macarthur Street
Melbourne 3002
Victoria Australia

How To Order				
	Retail & Mail Sales	Victoria Government Gazette Level 5, 460 Bourke Street Melbourne 3000		
		PO Box 1957 Melbourne 3001		
		DX 106 Melbourne		
	Telephone	(03) 8523 4601		
FAX	Fax	(03) 9600 0478		
	email	gazette@bluestargroup.com.au		

Recommended Retail Price \$2.10 (includes GST)