

Victoria Government Gazette

By Authority of Victorian Government Printer

No. G 30 Thursday 30 July 2015

www.gazette.vic.gov.au

TABLE OF PROVISIONS				
Private Advertisements		Sales by the Sheriff		
Aerodrome Landing Fees Act 2003 –		Mai El Salloum	1638	
Essendon Airport Robinvale Murray River CDEP	1633	Juan Manuel Mateluna Farias	1638	
Co-operative Ltd (in liquidation)	1634	Joga Singh	1639	
Estates of Deceased Persons		Marlyn Thwaites	1639	
Arthur J. Dines & Co.	1635	Manjeet Singh Turna	1639	
Basile & Co. Pty Ltd	1635			
Bruce M. Cook & Associates	1635	Government and Outer Budget Sector Agencies Notices	1641	
David Davis & Associates	1635	-		
De Marco Lawyers	1635	Orders in Council	1672	
Equity Trustees	1636	Acts: Constitution;		
Garden & Green	1636	Education and Training Refo	orm;	
Graeme Stuart Campbell	1636	Land		
Harwood Andrews	1636			
J. A. Middlemis	1636			
John Curtain & Associates Pty	1636			
Kingston Lawyers Pty Ltd	1637			
Mahons with Yuncken & Yuncken	1637			
Palmer Stevens & Rennick	1637			
Pietrzak Solicitors	1637			
Ralph James Smith	1637			
Rigby Cooke	1637			
Roberts Beckwith Partners	1638			
Sandhurst Trustees Limited	1638			
Tragear & Harris Lawyers	1638			

Advertisers Please Note

As from 30 July 2015

The last Special Gazette was No. 213 dated 28 July 2015. The last Periodical Gazette was No. 1 dated 27 May 2015.

How To Submit Copy

- See our webpage www.gazette.vic.gov.au
- or contact our office on 8523 4601 between 8.30 am and 5.30 pm Monday to Friday

PRIVATE ADVERTISEMENTS

Aerodrome Landing Fees Act 2003

Essendon Airport Pty Ltd gives notice that the following fees have, under the **Aerodrome Landing Fees Act 2003** ('Act'), been fixed and operate at Essendon Airport on and from 1 September 2015.

1. A fee per arrival for a fixed wing or rotary wing aircraft:

Fixed Wing Aircraft

	Per 1,000 kg (pro rata) of aircraft max take-off weight	Minimum charge
Up to 4 ton	\$21.60	\$52.40
Above 4 ton \$21.20		\$51.50

Rotary Wing Aircraft

	Per 1,000 kg (pro rata) of aircraft max take-off weight	Minimum charge
Up to 7 ton	\$14.10	\$25.75
Above 7 ton	\$16.50	\$115.30

 A fee per training flight approach including an ILS approach (as defined under the Act) for a:

Fixed Wing or Rotary Aircraft that Touches the Runway

	Per 1,000 kg (pro rata) of aircraft max take-off weight	Minimum charge
All Aircraft	\$21.20	\$51.50
All Helicopters	\$14.10	\$25.75

Fixed Wing or Rotary Wing Aircraft that Does Not Touch the Runway

All Aircraft	\$14.10
--------------	---------

3. Parking Fee:

- (a) Casual Hardstand Parking charge per day of \$0.0047 per kg/MTOW. A minimum parking charge of \$13.90 per day applies to aircraft less than 3,000 kilograms MTOW.
- (b) A minimum parking charge of \$68.00 per day applies to aircraft of greater than or equal to MTOW 3,000 kilograms.
- (c) A minimum parking fee for rotary wing aircraft of \$68.00 per day.
- (d) Parking in areas outside aircraft parking clearance lines (without EAPL approval) will attract a fee of \$515 per day.
- (e) Rotary wing aircraft with MTOW 18 tons and over are subject to a separate parking charge. Please contact the General Manager Aviation for details.
- (f) No parking fee is payable where an aircraft arrives at and then departs from Essendon Airport between 6 am and 5 pm on the same day, provided that the aircraft does not return to the airport until after 6 am the following day.

4. Non-Australian Registered Aircraft

Aircraft not registered on the Australian Civil Aviation Safety Authorities Civil Aviation Register must, in addition to paying the above fees, pay a fee of \$43.30 per monthly invoice.

5. Maintenance Discount

The following parking discount will apply to aircraft under maintenance:

- (a) First 5 days (including weekends and public holidays) no charges will apply.
- (b) For 6 days and beyond, a parking fee of 50% of the normal charge will apply.
- (c) To receive this discount, a Maintenance Claim Form signed by a Licenced Aircraft Maintenance Engineer (LAME) must be submitted to the General Manager Aviation at gware@essport.com.au

6. Passenger Terminal

The following Passenger Terminal fee will apply to arriving and departing passengers:

- (a) Passenger numbers of 6 or less will not be charged a fee.
- (b) Aircraft numbers of 7 or more passengers will attract a fee of \$10.30 plus GST per passenger.

7. Overdue Fees

All fees are payable within 30 days of invoice. Interest at the rate of 15% per annum will be charged on overdue amounts.

The above fees do not include GST.

Please refer to www.essendonairport.com.au for further information.

Co-operatives National Law Application Act 2013

FORM 11 (Rule 5.11)

NOTICE OF WINDING-UP ORDER AND OF APPOINTMENT OF LIQUIDATOR

Deputy Registrar of Co-operatives

IN THE MATTER OF

Robinvale Murray River CDEP Co-operative Ltd (In Liquidation) ABN 51 459 303 351

On 15 July 2015, the Deputy Registrar of Co-operatives ordered the winding up of Robinvale Murray River CDEP Co-operative Ltd and I was appointed as liquidator of the Company.

Dated 22 July 2015

GARY FETTES

Rodgers Reidy, Chartered Accountants,

Level 3, 326 William Street, Melbourne, Victoria 3000.

Phone: 03 9670 8700, Fax: 03 9642 0525.

MICA TALEVSKI, in the Will called Mica Talevska, late of 353 Edgars Road, Lalor 3075, in the State of Victoria, widow, deceased.

Creditors, next-of-kin and others having claims in respect of the estate of the deceased, who died on 7 December 2014, are required by the executrix, Aneta Talevski-Sayed, care of Arthur J. Dines & Co., solicitors, 2 Enterprise Drive, Bundoora, in the said State, to send particulars to her by 28 September 2015, after which date the executrix may convey or distribute the assets, having regard only to claims of which she has notice.

Dated 30 July 2015

ARTHUR J. DINES & CO., solicitors, 2 Enterprise Drive, Bundoora 3083.

Re: Estate of MARY GWENDOLINE GIBSON, deceased.

In the estate of MARY GWENDOLINE GIBSON, late of 24 Queen Mary Avenue, Leitchville, Victoria, widow, deceased.

Creditors, next-of-kin and all others having claims against the estate of the said deceased are required by Pauline Joy Bell and Geoffrey Kenneth Gibson, the executors of the Will of the said deceased, to send particulars of such claims to them, in care of the undermentioned solicitors, within two months from the date of publication of this notice, after which date they will distribute the assets, having regard only to the claims of which they then have notice.

BASILE & CO. PTY LTD, legal practitioners, 46 Wellington Street, Kerang, Victoria 3579.

Re: FRANK JAMES HAM, deceased.

Creditors, next-of-kin and others having claims in respect of the estate of FRANK JAMES HAM, late of 7 Owen Street, Kew, Victoria, who died on 16 March 2015, are to send particulars of their claims to the personal representative/s, care of the undermentioned solicitors, by 1 October 2015, after which date the personal representative/s may convey or distribute the assets, having regard only to the claims of which they then have notice.

BRUCE M. COOK & ASSOCIATES, solicitors.

Level 4, 114 William Street, Melbourne 3000.

Re: DIANA THELMA HOPKINS, late of 1/16 Adam Street, Burnley, Victoria 3121, retired, deceased.

Creditors, next-of-kin and others having claims in respect of the estate of the deceased, who died on 9 November 2014, are required by the executor, David Ronald Davis, care of Suite 4, 368 George Street, Fitzroy, Victoria 3065, to send particulars to it, care of the undermentioned solicitors, by 30 September 2015, after which date it may convey or distribute the assets, having regard only to the claims of which it then has notice.

DAVID DAVIS & ASSOCIATES, Suite 4, 368 George Street, Fitzroy, Victoria 3065.

Re: THI HUONG VU, also known as Rose Vu, late of 28 Sharrow Road, Mitcham, Victoria 3132, domestic violence advocate, deceased.

Creditors, next-of-kin and others having claims in respect of the estate of the deceased, who died on 24 September 2014, are required by the executor, Mary Lilian Hansen, care of Suite 4, 368 George Street, Fitzroy, Victoria 3065, to send particulars to it, care of the undermentioned solicitors, by 30 September 2015, after which date it may convey or distribute the assets, having regard only to the claims of which it then has notice.

DAVID DAVIS & ASSOCIATES, Suite 4, 368 George Street, Fitzroy, Victoria 3065.

Re: MARJA KURKOWSKI, late of Colton Close, 1–19 York Street, Glenroy, Victoria, nursing aide, deceased.

Creditors, next-of-kin and others having claims in respect of the estate of the deceased, who died on 19 April 2015, are required by the trustee, Charles Michael Kurkowski, to send particulars to the trustee, care of the undermentioned solicitors, within 60 days from the publication hereof, after which date the trustee may convey or distribute the assets, having regard only to the claims of which the trustee has notice.

DE MARCO LAWYERS, 794A Pascoe Vale Road, Glenroy 3046.

Estate: JANICE MARY SMITH.

Creditors, next-of-kin and others having claims against the estate of JANICE MARY SMITH, late of 14 Ventnor Street, Balwyn North, Victoria, data processing operator, deceased, who died on 30 October 2014, are requested to send particulars of their claims to the executor, care of Equity Trustees Limited of Level 2, 575 Bourke Street, Melbourne, Victoria 3000, by Wednesday 30 September 2015, after which date it will distribute the assets, having regard only to the claims of which it then has notice.

Estate of the late MARTIN EINAR MENKERUD.

Creditors, next-of-kin and others having claims in respect of the estate of the deceased, who died on 5 July 2015, are required by the trustee, Verna Lesley Menkerud, to send particulars to her, care of the undersigned, within 60 days from the date of publication of this notice, after which date the trustee may convey or distribute the assets, having regard only to the claims of which she then has notice.

GARDEN & GREEN, lawyers, 4 McCallum Street, Swan Hill, Victoria 3585.

PHYLLIS JOAN CAMPBELL, late of 2 Clarke Street, Abbotsford, Victoria, home duties, deceased.

Creditors, next-of-kin and others having claims in respect of the estate of the deceased, who died on 31 May 2015, are required by the trustee, Graeme Stuart Campbell, PO Box 504, Elsternwick 3185, to send particulars to him by 30 September 2015, after which date the trustee may convey or distribute the assets, having regard only to the claims of which he then has notice.

LORIS CHARLES CANTWELL, in the Will called Laurence Charles Cantwell, late of 18 Parkgate Lane, Grovedale, Victoria, retired, deceased.

Creditors, next-of-kin and others having claims in respect of the estate of the deceased, who died on 23 June 2015, are required by Victoria Lee Mapleson (in the Will called Victoria Lee Angus), Sally-Ann Angus (in the

Will called Sally-Ann Scholtes), Virginia Kate Angus and Amanda Jane Francis (in the Will called Amanda Jane Angus), the executors of the deceased's estate, to send particulars to them, care of the undermentioned lawyers, by 28 September 2015, after which date the executors may convey or distribute the assets, having regard only to the claims of which they then have notice.

HARWOOD ANDREWS, lawyers, 70 Gheringhap Street, Geelong 3220.

JAKE GRAHAM SHAW, late of 17 Cootamundra Court, Werribee, deceased.

Creditors, next-of-kin and others having claims in respect of the estate of the deceased, who died on 7 July 2013, are required by the administrator of the deceased's estate to send particulars to her, care of the undermentioned lawyers, by 28 September 2015, after which date the administrator may convey or distribute the assets, having regard only to the claims of which she then has notice.

HARWOOD ANDREWS, lawyers, 70 Gheringhap Street, Geelong 3220.

DAISY FLORENCE CORNISH, late of Mirridong, 92–100 McIvor Road, Bendigo, Victoria, home duties, deceased.

Creditors, next-of-kin and others having claims in respect of the estate of the deceased, who died on 1 November 2014, are required by John Ricky Thomas Cornish, the executor of the Will of the deceased, to send particulars of their claims to him, care of the undermentioned address, by 5 October 2015, after which date the executor may convey or distribute the assets, having regard only to the claims of which he then has notice.

J. A. MIDDLEMIS, barrister & solicitor, 30 Myers Street, Bendigo, Victoria 3550.

Re: ROBERT WILLIAM JOHN YOUNG, late of 3/5 Kooyong Road, Caulfield North, Victoria, retired, deceased.

Creditors, next-of-kin and others having claims in respect of the deceased, who died on 5 April 2015, are required by Roger John Young and Annette Terese Murray, two of the executors

of the Will of the deceased, to send particulars of their claims to them, care of the undermentioned solicitors, by 30 October 2015, after which date they will convey or distribute the assets, having regard only to the claims of which they then have notice.

JOHN CURTAIN & ASSOCIATES PTY, solicitors.

Level 10, 575 Bourke Street, Melbourne 3000.

Re: THOMAS ALFRED JAMES, late of 25 Allnutt Parade, Cheltenham, Victoria 3192, retired solicitor, deceased.

Creditors, next-of-kin and others having claims in respect of the estate of THOMAS ALFRED JAMES, deceased, who died on 18 April 2015, are required by the trustee to send particulars of their claim to the undermentioned firm by 28 September 2015, after which date the trustee will convey or distribute assets, having regard only to the claims of which she then has notice.

KINGSTON LAWYERS PTY LTD, barristers & solicitors, 8 Station Road, Cheltenham, Victoria 3192.

Re: Estate of STAVROS KORESIS, late of 6 Aldinga Street, Blackburn South, Victoria, retired, deceased.

Creditors, next-of-kin and others having claims in respect of the estate of the deceased, who died on 1 March 2015, are required by the trustee, Tina Koresis, to send particulars to the trustee, care of the undermentioned solicitors, by 30 September 2015, after which date the trustee may convey or distribute the assets, having regard only to the claims of which the trustee then has notice.

MAHONS with Yuncken & Yuncken, solicitors, 101/177 Surrey Road, Blackburn 3130. CD:HP:2151103

Re: ELLEN DOREEN LINEHAN, late of 81 High Street, Lancefield, Victoria, deceased.

Creditors, next-of-kin and others having claims in respect of the estate of the deceased, who died on 9 April 2015, are required by the executors, Denis Peter Linehan and Peter Joseph Linehan, to send particulars of such claims to the executors, care of the undermentioned solicitors,

by 28 September 2015, after which date the executors will make a distribution of the assets, having regard only to the claims of which the executors have notice.

PALMER STEVENS & RENNICK, solicitors, 8 Jennings Street, Kyneton, Victoria 3444.

Creditors, next-of-kin and others having claims in respect of the estate of MARIA GOTNER, late of Woornack Aged Care Facility, 6–8 Killara Road, Sunshine West, Victoria, pensioner, deceased, who died on 5 June 2015, are required to send particulars of such claims to the executor, care of the undermentioned solicitors, by 28 September 2015, after which date the executor will convey or distribute the assets, having regard only to the claims of which the executor then has notice.

PIETRZAK SOLICITORS, 222 La Trobe Street, Melbourne 3000.

FRANCESCO GERARDI, in the Will called Frank Gerardi, late of 8 Paterson Street, East Geelong, Victoria, deceased.

Creditors, next-of-kin and others having claims in respect of the estate of the abovenamed deceased, who died on 14 November 2014, are required by the trustee, Mirella Antoinetta Gerardi, to send particulars of their claims to the trustee, in the care of the undermentioned legal practitioner, by 30 October 2015, after which date the trustee may convey or distribute the assets, having regard only to the claims of which she then has notice.

RALPH JAMES SMITH, solicitor, 6 The Centreway, Lara, Victoria 3212.

Creditors, next-of-kin or others having claims in respect of the estate of TREASURE IRENE DODS, deceased, of Long Island Retirement Village, Unit 64, 1 Overton Road, Seaford, who died on 24 June 2015, are to send particulars of their claims to the executor, care of the undermentioned solicitors by 28 September 2015, after which date the executor will distribute the assets, having regard only to the claims of which the executor then has notice.

RIGBY COOKE.

Level 11, 360 Elizabeth Street, Melbourne, Victoria 3000.

Re: HELEN ELIZABETH RENOWDEN, deceased.

Creditors, next-of-kin and others having claims in respect of the estate of the deceased, who died on 29 April 2015, are required by the trustee, Noelle Elizabeth McDonald, to send particulars of such claims to her, in care of the below mentioned lawyers, by 1 October 2015, after which date the trustee may convey or distribute the assets, having regard only to the claims of which she then has notice.

ROBERTS BECKWITH PARTNERS, lawyers, 16 Blamey Place, Mornington, Victoria 3931.

Re: THELMA EILEEN COOMBES, late of Bethlehem Aged Care, 36–42 Specimen Hill Road, Golden Square, Victoria, home duties, deceased.

Creditors, next-of-kin and others having claims in respect of the estate of the deceased, who died on 9 May 2015, are required by the trustees, Roslyn June Derrick and Sharyn Joy Coombes, care of 18 View Street, Bendigo, Victoria, to send particulars to the trustees by 23 September 2015, after which date the trustees may convey or distribute the assets, having regard only to the claims of which the trustees then have notice.

SANDHURST TRUSTEES LIMITED, 18 View Street, Bendigo 3550.

Re: CHRISTOPHER SIMON BOAL, late of 2/13 Elman Road, Cheltenham, Victoria 3192, air traffic controller, deceased.

Creditors, next-of-kin and others having claims in respect of the estate of the deceased, who died on 28 March 2015, are required by the executor, Susan Margaret Boal, to send particulars to her, care of the undermentioned solicitors, by 2 October 2015, after which date the executor may convey and distribute the assets, having regard only to the claims of which she then has notice.

TRAGEAR & HARRIS LAWYERS, 1/23 Melrose Street, Sandringham 3191.

Re: JOYCE REEVES, late of Waverley Valley Aged Care, 29–33 Chesterville Road, Glen Waverley, Victoria 3150, widow, deceased.

Creditors, next-of-kin and others having claims in respect of the estate of the deceased, who died on 24 May 2015, are required by the executors, Glenys Joyce Ferguson and Trevor David Reeves, to send particulars to them, care

of the undermentioned solicitors, by 2 October 2015, after which date the executors may convey and distribute the assets, having regard only to the claims of which they then have notice.

TRAGEAR & HARRIS LAWYERS, 1/23 Melrose Street, Sandringham 3191.

ADVERTISEMENT OF AUCTION BY THE SHERIFF

On Thursday 3 September 2015 at 1.30 pm in the afternoon at the Sheriff's Office, 444 Swanston Street, Carlton (unless process be stayed or satisfied).

All the estate and interest (if any) of Mai El Salloum of 20 Pallant Avenue, Reservoir, sole proprietor of an estate in fee simple in the land described on Certificate of Title Volume 09013 Folio 925, upon which is erected a house and known as 20 Pallant Avenue, Reservoir, will be auctioned by the Sheriff.

Registered Mortgage (Dealing Number AG009951W), Registered Caveat (Dealing Number AK765199V), Registered Caveat (Dealing Number AK986864C) and Covenant 1652188 affect the said estate and interest.

The Sheriff is unable to provide access to this property.

Terms: 10% deposit on the fall of the hammer. Balance within 14 days unless as stated in particulars of sale in contract of sale. Payment is by cheque only.

Please contact Sheriff's Asset Administration Services by email at realestatesection@justice.vic.gov.au for an information sheet on Sheriff's auctions, a contract of sale and any other enquiries.

SHERIFF

ADVERTISEMENT OF AUCTION BY THE SHERIFF

On Thursday 3 September 2015 at 1.30 pm in the afternoon at the Sheriff's Office, 444 Swanston Street, Carlton (unless process be stayed or satisfied).

All the estate and interest (if any) of Juan Manuel Mateluna Farias of 39 Michelle Drive, Hampton Park, sole proprietor of an estate in fee simple in the land described on Certificate of Title Volume 09879 Folio 741, upon which is erected a house and known as 39 Michelle Drive, Hampton Park, will be auctioned by the Sheriff.

Registered Mortgage (Dealing Number AJ221383X), Registered Caveat (Dealing Number AJ528950C) and Covenant P500559V, affect the said estate and interest.

The Sheriff is unable to provide access to this property.

Terms: 10% deposit on the fall of the hammer. Balance within 14 days unless as stated in particulars of sale in contract of sale. Payment is by cheque only.

Please contact Sheriff's Asset Administration Services by email at realestatesection@justice. vic.gov.au for an information sheet on Sheriff's auctions, a contract of sale and any other enquiries.

SHERIFF

ADVERTISEMENT OF AUCTION BY THE SHERIFF

On Thursday 3 September 2015 at 1.30 pm in the afternoon at the Sheriff's Office, 444 Swanston Street, Carlton (unless process be stayed or satisfied).

All the estate and interest (if any) of Joga Singh of 33 Von Nida Drive, Cranbourne North, joint proprietor with Priyankaben Jayesh Kumar Merchant, of an estate in fee simple in the land described on Certificate of Title Volume 10846 Folio 978, upon which is erected a house and known as 33 Von Nida Drive, Cranbourne North, will be auctioned by the Sheriff.

Registered Mortgage (Dealing Number AH396678P), Registered Caveat (Dealing Number AJ176780K), Registered Caveat (Dealing Number AJ601743B), Registered Caveat (Dealing Number AJ713328P) and Covenant PS514746E affect the said estate and interest. The Sheriff is unable to provide access to this property.

Terms: 10% deposit on the fall of the hammer. Balance within 14 days unless as stated in particulars of sale in contract of sale. Payment is by cheque only.

Please contact Sheriff's Asset Administration Services by email at realestatesection@justice. vic.gov.au for an information sheet on Sheriff's auctions, a contract of sale and any other enquiries.

SHERIFF

ADVERTISEMENT OF AUCTION BY THE SHERIFF

On Thursday 3 September 2015 at 1.30 pm in the afternoon at the Sheriff's Office, 444 Swanston Street, Carlton (unless process be stayed or satisfied).

All the estate and interest (if any) of Marlyn Thwaites of 38 Victoria Street, Eaglehawk, sole proprietor of an estate in fee simple in the land described on Certificate of Title Volume 10114 Folio 730, upon which is erected a house and known as 38 Victoria Street, Eaglehawk, will be auctioned by the Sheriff.

Registered Mortgage (Dealing Number AH034226A) affects the said estate and interest.

The Sheriff is unable to provide access to this property.

Terms: 10% deposit on the fall of the hammer. Balance within 14 days unless as stated in particulars of sale in contract of sale. Payment is by cheque only.

Please contact Sheriff's Asset Administration Services by email at realestatesection@justice. vic.gov.au for an information sheet on Sheriff's auctions, a contract of sale and any other enquiries.

SHERIFF

ADVERTISEMENT OF AUCTION BY THE SHERIFF

On Thursday 3 September 2015 at 1.30 pm in the afternoon at the Sheriff's Office, 444 Swanston Street, Carlton (unless process be stayed or satisfied).

All the estate and interest (if any) of Manjeet Singh Turna of 27 Lady Penrhyn Drive, Wyndham Vale, sole proprietor of an estate in fee simple in the land described on Certificate of Title Volume 10949 Folio 852, upon which is erected a dwelling and known as 27 Lady Penrhyn Drive, Wyndham Vale, will be auctioned by the Sheriff.

Registered Mortgage (Dealing Number AJ287852R) and Covenant P500559V affect the said estate and interest.

The Sheriff is unable to provide access to this property.

Terms: 10% deposit on the fall of the hammer. Balance within 14 days unless as stated in particulars of sale in contract of sale. Payment is by cheque only.

Please contact Sheriff's Asset Administration Services by email at realestatesection@justice. vic.gov.au for an information sheet on Sheriff's auctions, a contract of sale and any other enquiries.

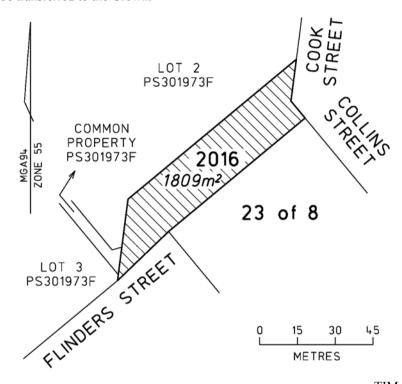
SHERIFF

GOVERNMENT AND OUTER BUDGET SECTOR AGENCIES NOTICES

SOUTH GIPPSLAND SHIRE COUNCIL

Road Discontinuance

Pursuant to Schedule 10 Clause 3 of the **Local Government Act 1989** the South Gippsland Shire Council, at its ordinary meeting held on 22 July 2015, approved the discontinuance of the 1,809 m² section of Flinders Street, Korumburra, shown hatched on the plan below, and that the land from the road be transferred to the Crown.



TIM TAMLIN Chief Executive Officer

Planning and Environment Act 1987

BULOKE PLANNING SCHEME
Notice of Preparation of Amendment
Amendment C29
Authorisation A03129

The Buloke Shire Council has prepared Amendment C29 to the Buloke Planning Scheme.

In accordance with section 8A(3) of the **Planning and Environment Act 1987**, the Minister for Planning authorised the Buloke Shire Council as planning authority to prepare the Amendment.

The Amendment seeks to rezone 4-8 Menzies Street, Charlton, from Public Use Zone to Township Zone.

You may inspect the Amendment, any documents that support the Amendment and the explanatory report about the Amendment, free of charge, at the following Buloke Shire Council location: during office hours, 367 Broadway, Wycheproof 3527; and at the Department of Environment, Land, Water and Planning website, www.delwp.vic.gov.au/planning

Any person who may be affected by the Amendment may make a submission to the planning authority. The closing date for submissions is Wednesday 26 August 2015. A submission must be sent to the Buloke Shire Council, PO Box 1, Wycheproof 3527.

JOHN HICKS Chief Executive Officer

Planning and Environment Act 1987

GREATER BENDIGO PLANNING SCHEME

Notice of Preparation of Amendment Amendment C216 Authorisation A03099

The Greater Bendigo City Council has prepared Amendment C216 to the Greater Bendigo Planning Scheme.

The land affected by the Amendment is 165 hectares immediately surrounding the new Bendigo Hospital, generally bounded by Norfolk Street, Smith Street, Nolan Street, Napier Street, Joseph Street, Chapel Street, Pall Mall, View Street, Valentine Street, Hustlers Road, Hunt Street and Orlwin Street, Bendigo.

The Amendment proposes to implement the Hospital Precinct Structure Plan (2014) by updating the existing Clauses 21.04 Strategic Directions and 21.07 Economic Development of the Municipal Strategic Statement, introducing a local planning policy on Hospital Precinct Medical Centres, amending the existing Parking Overlay, inserting a new Parking Overlay, inserting two new Design and Development Overlays, removing a section of Heritage Overlay 4 on Drought Street, removing the Neighbourhood Character Overlay 1 on Barnard, Lucan, Bayne and Arnold Streets, establishing the Hospital Precinct Structure Plan as a reference document and the following rezonings:

- rezone land along Barnard Street between Water Street and Arnold Street, part of the road reserves of Water Street and Uley Street, Bendigo, from General Residential Zone to Residential Growth Zone;
- rezone land along Joseph Street, part of the road reserves of Water Street, Joseph Street and Arnold Street near the Bendigo Creek, Bendigo, from Commercial 2 Zone to Residential Growth Zone;

- rezone land along the west side of Bridge Street between Park Road and Arnold Street, 79 Arnold Street, part of the road reserves of Water Street, Uley Street, Cemetery Street and Bridge Lane, land along the east side of Bridge Street between Chapel Street and Arnold Street, and part of the road reserves of Water Street, Joseph Street and Arnold Street, Bendigo, from Commercial 2 Zone to Commercial 1 Zone:
- rezone the unnamed road reserve off Water Street, the road reserve of Park Road, land forming part of the Chinese Precinct between Bridge Street/Chapel Street, Farmers Lane and Bridge Street, 12–14 Bridge Street and part of the road reserve of Joseph Street, Bendigo, from Commercial 2 Zone to Public Park and Recreation Zone:
- rezone land at 138, 140, 187–189 and 192
 Arnold Street, 1 Stewart Street, and part of the road reserve of Stewart Street, North Bendigo, 84–86, 88 and 90 Barnard Street, 109–111 Lucan Street, 78, 80 and 82 Arnold Street, 62 and 64 Bridge Street, Bendigo, and part of the road reserves of Uley Street, Bridge Street and Bailes Street from General Residential Zone to Commercial 1 Zone; and
- rezone land known as part of 61–77 Nolan Street, Bendigo, from Public Use Zone, Education to General Residential Zone.

You may inspect the Amendment, any documents that support the Amendment and the explanatory report about the Amendment, free of charge, at the following locations: during office hours, at the office of the planning authority, City of Greater Bendigo, 15 Hopetoun Street, Bendigo; and at the Department of Environment, Land, Water and Planning website, www.dtpli. vic.gov.au/publicinspection

Any person who may be affected by the Amendment may make a submission to the planning authority. Submissions must be made in writing giving the submitter's name and contact address, clearly stating the grounds on which the Amendment is supported or opposed and indicating what changes (if any) the submitter wishes to make.

Name and contact details of submitters are required for Council to consider submissions and to notify such persons of the opportunity to attend Council meetings and any public hearing held to consider submissions. In accordance with the **Planning and Environment Act 1987**, Council must make available for inspection a copy of any submissions made.

The closing date for submissions is 10 September 2015. A submission must be sent to the City of Greater Bendigo at PO Box 733, Bendigo 3555, or by email to strategyunit@bendigo.vic.gov.au

The following panel hearing dates have been set for this Amendment:

- directions hearing: week of 23 November 2015
- panel hearing: week of 14 December 2015.

 CRAIG NIEMANN
 Chief Executive Officer

Planning and Environment Act 1987

HUME PLANNING SCHEME

Notice of Preparation of Amendment Amendment C194

The Hume City Council has prepared Amendment C194 to the Hume Planning Scheme.

The land affected by the Amendment is 225–285 Donnybrook Road, Mickleham.

The Amendment proposes to rezone the land from part Commercial 2 Zone, part Commercial 1 Zone and part Public Conservation and Resource Zone to part Industrial 1 Zone, part General Residential Zone, part Commercial 1 Zone and part Public Conservation and Resource Zone. The Amendment proposes to replace the existing Development Plan Overlay with a new control that will facilitate residential development on part of the site. Furthermore the Amendment will reduce the extent of Heritage Overlay 260 and remove the Environmental Significance Overlay.

You may inspect the Amendment, any documents that support the Amendment and the explanatory report about the Amendment, free of charge, at the following locations: during office hours, at the office of the planning authority, Hume City Council, 1079 Pascoe Vale Road, Broadmeadows; 75–95 Central Park Avenue, Craigieburn; and at the Department of Environment, Land, Water and Planning website, www.dtpli.vic.gov.au/publicinspection

Any person who may be affected by the Amendment may make a submission to the planning authority. Submissions must be made in writing giving the submitter's name and contact address, clearly stating the grounds on which the Amendment is supported or opposed and indicating what changes (if any) the submitter wishes to make.

Name and contact details of submitters are required for Council to consider submissions and to notify such persons of the opportunity to attend Council meetings and any public hearing held to consider submissions. In accordance with the **Planning and Environment Act 1987**, Council must make available for inspection a copy of any submissions made.

The closing date for submissions is Monday 31 August 2015. A submission must be sent to the Hume City Council, PO Box 119, Dallas 3047.

The following panel hearing dates have been set for this Amendment:

- directions hearing: to commence in the week of 2 November 2015.
- panel hearing: to commence in the week of 23 November 2015.

DOMENIC ISOLA Chief Executive Officer

Planning and Environment Act 1987

MOIRA PLANNING SCHEME

Notice of Preparation of Amendment Amendment C38

The Moira Shire Council has prepared Amendment C38 to the Moira Planning Scheme.

The land affected by the Amendment is:

- land identified in the Moira Shire Heritage Study Stage One (2004), the Moira Shire Heritage Study Stage Two (2007) Volumes 1–5 (Inc.) and the Moira Shire Heritage Study (2007) Addendum 24 March 2015; and
- land which is currently affected by the Heritage Overlay.

The Amendment proposes to:

 apply the Heritage Overlay to 110 additional individual places, 15 precincts and 2 thematic groups of places (21 individual places);

- amend Clauses 21.03 and 21.07 to reflect the recommendations of the Heritage Study;
- introduce Clauses 22.06 (Heritage Policy) and Clauses 22.07–22.22 (Grouped Places Heritage Policies);
- amend the Schedule to Clause 43.01 Heritage Overlay;
- amend Clause 61.03 to reflect map changes;
- introduce the Planning Permit Exemptions and Application Requirements in the Moira Planning Scheme Heritage Overlay Exemptions as an incorporated document in the Schedule to Clause 81.01;
- amend Planning Scheme Maps: 3HO, 4HO, 7HO, 9HO, 10HO, 13HO, 14HO, 18HO, 21HO, 23HO, 30HO, 34HO; and
- insert Planning Scheme Maps: 2HO, 5HO, 11HO, 12HO, 15HO, 16HO, 17HO, 19HO, 20HO, 22HO, 26HO, 28HO, 29HO, 33HO, 35HO, 36HO, 37HO.

You may inspect the Amendment, any documents that support the Amendment and the explanatory report about the Amendment, free of charge, at the following locations: during office hours, at the offices of the planning authority: Moira Shire Council Main Administration Centre, 44 Station Street, Cobram; Moira Shire Council Service Centre, 100 Belmore Street, Yarrawonga; Visitor Information Centre, 99 Melville Street, Numurkah; Barmah Forest Heritage & Education Centre, 77 Blake Street, Nathalia; and at the Department of Environment, Land, Water and Planning website, www.dtpli. vic.gov.au/publicinspection

Any person who may be affected by the Amendment may make a submission to the planning authority. Submissions must be made in writing giving the submitter's name and contact address, clearly stating the grounds on which the Amendment is supported or opposed and indicating what changes (if any) the submitter wishes to make.

Name and contact details of submitters are required for Council to consider submissions and to notify such persons of the opportunity to attend Council meetings and any public hearing held to consider submissions. In accordance with the **Planning and Environment Act 1987**, Council must make available for inspection a copy of any submissions made.

The closing date for submissions is 28 October 2015.

A submission must be sent by email to webmaster@moira.vic.gov.au or by post to Moira Shire Council, PO Box 578, Cobram, Victoria 3643.

The following panel hearing dates have been set for this Amendment:

- directions hearing: to commence the week beginning 25 January 2016.
- panel hearing: to commence the week beginning 22 February 2016.

JORINE BOTHMA Manager of Town Planning And Building

Planning and Environment Act 1987 MOORABOOL PLANNING SCHEME

Notice of Preparation of Amendment Amendment C70

The Moorabool Shire Council has prepared Amendment C70 to the Moorabool Planning Scheme

The Amendment affects a number of parcels of land throughout the municipality.

The Amendment proposes to correct a number of mapping anomalies by rezoning privately owned land consistent with surrounding land, rezoning publicly owned land consistent with its use and correcting the location of a heritage overlay. The Amendment also proposes to correct a number of ordinance anomalies and remove a redundant referral control.

You may inspect the Amendment, any documents that support the Amendment and the explanatory report about the Amendment, free of charge, at the following locations: during office hours, at the office of the planning authority, Moorabool Shire Council: 15 Stead Street, Ballan; Lerderderg Library – Customer Service, 215 Main Street, Bacchus Marsh; Darley Civic and Community Hub, 182 Halletts Way, Darley; and at the Department of Environment, Land, Water and Planning website: www.dtpli.vic.gov. au/publicinspection

Any person who may be affected by the Amendment may make a submission to the planning authority. Submissions must be made in writing giving the submitter's name and contact address, clearly stating the grounds on which the Amendment is supported or opposed and indicating what changes (if any) the submitter wishes to make.

Name and contact details of submitters are

required for Council to consider submissions and to notify such persons of the opportunity to attend Council meetings and any public hearing held to consider submissions. In accordance with the **Planning and Environment Act 1987**, Council must make available for inspection a copy of any submissions made.

The closing date for submissions is 31 August 2015. A submission must be sent to the Moorabool Shire Council, PO Box 18, Ballan, Victoria 3342, Attention: SSD; or via email to info@moorabool.vic.gov.au

The following panel hearing dates have been set for this Amendment:

- directions hearing: week commencing
 9 November 2015.
- panel hearing: week commencing 30 November 2015.

ANDREW GOODSELL Acting Manager, Strategic and Sustainable Development

Planning and Environment Act 1987

SOUTH GIPPSLAND PLANNING SCHEME

Notice of Preparation of Amendment

Amendment C65

The South Gippsland Shire Council has prepared Amendment C65 to the South Gippsland Planning Scheme.

The land affected by the Amendment is 77 Gibson Street (Lot 1 PS404151C, Part Lot 2 PS330446R, Lot 1 PS330446R and Lot 2 PS404151C), approximately 60 hectares.

The Amendment proposes to:

- rezone part of 77 Gibson Street (Lot 1 PS404151C, 12 ha), from Farming Zone to General Residential Zone:
- apply a Development Plan Overlay to 77 Gibson Street, specifically lots:
 - Lot 1 PS404151C (12 ha);
 - Lot 2 PS404151C (28.3 ha);
 - Lot 1 PS330446R (0.8 ha);
 - Part Lot 2 PS330446R (17.2 ha);
- remove Environmental Significance Overlay 5 (Erosion) from the proposed DPO area; and
- remove Environmental Significance Overlay 6 (Flooding) from the proposed DPO area.

You may inspect the Amendment, any documents that support the Amendment and the explanatory report about the Amendment, free of charge, at the following locations: during office hours, at the office of the planning authority, South Gippsland Shire Council, 9 Smith Street, Leongatha; Council's web page, www.southgippsland.vic.gov.au; and at the Department of Environment, Land, Water and Planning website, www.dtpli.vic.gov.au/publicinspection

Any person who may be affected by the Amendment may make a submission to the planning authority. Submissions must be made in writing giving the submitter's name and contact address, clearly stating the grounds on which the Amendment is supported or opposed and indicating what changes (if any) the submitter wishes to make.

Name and contact details of submitters are required for Council to consider submissions and to notify such persons of the opportunity to attend Council meetings and any public hearing held to consider submissions. In accordance with the **Planning and Environment Act 1987**, Council must make available for inspection a copy of any submissions made.

The closing date for submissions is Monday 31 August 2015. A submission must be sent to South Gippsland Shire Council, Attention: Nick Edwards, Private Bag 4, Leongatha, Victoria 3953.

The following panel hearing dates have been set for this Amendment:

- directions hearing: week starting 5 October 2015
- panel hearing: week starting 9 November 2015.

PAUL STAMPTON
Planning Manager
South Gippsland Shire Council

Planning and Environment Act 1987

WHITTLESEA PLANNING SCHEME

Notice of Preparation of Amendment Amendment C194

The City of Whittlesea Council has prepared Amendment C194 to the Whittlesea Planning Scheme.

The land affected by the Amendment is 920, 940, 950 Bridge Inn Road, Doreen, and 15A, 17A, 21A, 25A Yellow Brick Road, Doreen.

The Amendment proposes to rezone land on the corner of Yan Yean Road and Bridge Inn Road, Doreen, referred to as the Doreen Neighbourhood Activity Centre, from General Residential Zone to the Mixed Use Zone, and introduce a new Schedule 2 to the Mixed Use Zone specific to this site. This Amendment also requires that the existing Mixed Use Zone schedule be replaced with 'Schedule 1 to the Mixed Use Zone'.

You may inspect the Amendment, any documents that support the Amendment and the explanatory report about the Amendment, free of charge, at the following locations: during office hours, at the office of the planning authority, City of Whittlesea Civic Centre, 25 Ferres Boulevard, South Morang; and at the Department of Environment, Land, Water and Planning website, www.dtpli.vic.gov.au/publicinspection

Any person who may be affected by the Amendment may make a submission to the planning authority. Submissions must be made in writing giving the submitter's name and contact address, clearly stating the grounds on which the Amendment is supported or opposed and indicating what changes (if any) the submitter wishes to make.

Name and contact details of submitters are required for Council to consider submissions and to notify such persons of the opportunity to attend Council meetings and any public hearing held to consider submissions. In accordance with the **Planning and Environment Act 1987**, Council must make available for inspection a copy of any submissions made.

The closing date for submissions is 31 August 2015. A submission must be sent to the Chief Executive Officer, City of Whittlesea, Locked Bag 1, Bundoora MDC 3083.

The following panel hearing dates have been set for this Amendment:

- directions hearing: to commence week of 2 November 2015.
- panel hearing: to commence week of 30 November 2015.

DAVID TURNBULL Chief Executive Officer

Planning and Environment Act 1987

YARRA PLANNING SCHEME Notice of Preparation of Amendment Amendment C183

(RE-ADVERTISED)

The Yarra City Council has prepared Amendment C183 to the Yarra Planning Scheme.

The land affected by the Amendment is located within Richmond.

The Amendment proposes the introduction of Heritage Overlays to a number of precincts and individual places in Richmond. The properties affected by this Amendment are outlined within the Amendment documentation.

You may inspect the Amendment, any documents that support the Amendment and the explanatory report about the Amendment, free of charge, at the following locations: City of Yarra, Richmond Town Hall, 333 Bridge Road, Richmond 3121; Richmond Library, 415 Church Street, Richmond 3121; at the Yarra City Council website, www.yarracity.vic.gov.au/consultation; and at the Department of Environment, Land, Water and Planning website, www.dtpli.vic.gov.au/publicinspection

Any person who may be affected by the Amendment may make a submission to the planning authority. Submissions must be made in writing giving the submitter's name and contact address, clearly stating the grounds on which the Amendment is supported or opposed and indicating what changes (if any) the submitter wishes to make.

Name and contact details of submitters are required for Council to consider submissions and to notify such persons of the opportunity to attend Council meetings and any public hearing held to consider submissions. In accordance with the **Planning and Environment Act 1987**, Council must make available for inspection a copy of any submissions made.

The closing date for submissions is 31 August 2015. A submission must be sent to the Yarra City Council: Strategic Planning Unit, PO Box 168, Richmond, Victoria 3181; or by email at strategicplanning@yarracity.vic.gov.au

The following panel hearing dates have been set for this Amendment:

- directions hearing: week of 26 October 2015.
- panel hearing: week of 16 November 2015.

DAVID WALMSLEY Manager City Strategy

Planning and Environment Act 1987 Environment Effects Act 1978

PUBLIC COMMENT INVITED

Proposed Palmers Road Corridor – Western Freeway to Calder Freeway Environment Effects Statement (EES)

> Amendment C157 to the Brimbank Planning Scheme Amendment C143 to the Melton Planning Scheme

Written submissions on the exhibited documents are now invited. Submissions close at 5.00 pm on 31 August 2015.

The Project

VicRoads proposes to upgrade the Palmers Road Corridor to a six-lane divided road, with offroad shared bicycle and pedestrian facilities on both sides of the road, removal of two existing railway crossings and construction of two bridges over Kororoit Creek and a raised interchange at the Calder Freeway.

The EES

The Victorian Minister for Planning determined on 13 November 2009, that an EES is required for the Project under the **Environment Effects Act 1978**. The EES process will inform decision-making on the Project under Victorian law.

Planning Scheme Amendments

The Amendments will enable VicRoads to acquire private land and exempt the Project from needing a planning permit.

How to Access the EES and Planning Scheme Amendments

The EES Main Report, Technical Reports and Summary Brochure together with the Planning Scheme Amendments C157 and C143 have been placed on public exhibition from Thursday 30 July 2015 until Monday 31 August 2015 and can be inspected during normal business hours at the following locations: Brimbank City Council, Keilor Office, 704B Old Calder Highway, Keilor; Brimbank City Council, Sunshine Customer Service Centre, 6–18 Alexandra Avenue, Sunshine; Brimbank City Council, Watergardens Service Centre, Watergardens Town Centre (located within the Sydenham Library), 1 Station Street, Taylors Lakes; Melton City Council, Melton Civic Centre, 232 High Street, Melton; Melton City Council, Caroline Springs Civic Centre/Library, 193–201 Caroline Springs Boulevard, Caroline Springs; VicRoads Metro North West Region, 499 Ballarat Road, Sunshine; and State Library of Victoria, 328 Swanston Street, Melbourne.

The documents can be accessed on the following websites: www.dtpli.vic.gov.au/publicinspection; and www.vicroads.vic.gov.au/planning-and-projects/melbourne-road-projects/palmers-road-corridor

Free copies of both the EES Summary Brochure and a DVD of the complete EES Main Report and Technical Reports are available at all display locations.

To purchase hard copies of the EES and supporting documents contact VicRoads on (03) 8391 7126 or email palmerscorridor@roads.vic.gov.au

- Hard copies of the EES Main Report \$75
- Hard copies of the Technical Reports \$75

How to Lodge a Submission

Interested persons and organisations wishing to comment on the EES and the Amendments are invited to make written submissions by 5.00 pm on 31 August 2015.

Submissions can be made online at: www.delwp.vic.gov.au/palmers-road-corridor-ees

The online submission coversheet must be completed.

Parties wishing to post in a written submission will need to contact Planning Panels Victoria on (03) 8392 6393 to obtain a hard copy of the submission coversheet.

All submissions must state the name and address of the person making the submission. Anonymous submissions will not be considered. Submissions will be treated as public documents.

Inquiry Hearing Process

The Minister for Planning will appoint an Inquiry under the **Environment Effects Act 1978** to consider the exhibited documents and public submissions in response to it and then prepare a report for the Minister. The same persons may also be appointed as a Panel under the **Planning and Environment Act 1987**.

The Inquiry will hold a Directions Hearing in the week commencing 21 September 2015 to establish necessary arrangements and timetable for the public hearing. Public hearings are expected to begin in the week commencing 19 October 2015. Requests to be heard by the Inquiry must be received by the end of the Directions Hearing. All submitters who wish to present to the Inquiry are asked to note these arrangements and commence preparations in advance.

Information on the Inquiry process and timetable for the hearings will be published on the Internet as it becomes available – www.dtpli.vic.gov.au/planning/panels-and-committees/current-panels-and-committees

Further Information

VicRoads community information display will be held on

- Wednesday 5 August 2015 between 3 pm–8 pm, meeting rooms 1 and 2 and
- Saturday 15 August between 10 am-1 pm, meeting rooms 3 and 4

at Caroline Springs Library and Civic Centre, 193–201 Caroline Springs Boulevard, Caroline Springs.

Questions relating to the Palmers Road Corridor – Western Freeway to Calder Freeway Project should be directed to VicRoads on (03) 8391 7126 or palmerscorridor@roads.vic.gov.au

Questions relating to the EES process and Planning Scheme Amendments should be directed to the Department of Environment, Land, Water and Planning on (03) 9223 5319 or environment. assessment@delwp.vic.gov.au or you can visit www.delwp.vic.gov.au/environmental-assessment

Questions relating to the public Inquiry process and how to make a submission should be directed to Greta Grivas at Planning Panels Victoria on (03) 8392 6393 or planning.panels@delwp.vic.gov.au

DIRECTOR PLANNING, LAND ACQUISITION AND SURVEY VicRoads

Creditors, next-of-kin and others having claims against the estate of any of the undermentioned deceased persons are required to send particulars of their claims to State Trustees Limited, ABN 68 064 593 148, of 1 McNab Avenue, Footscray, Victoria 3011, the personal representative, on or before 1 October 2015, after which date State Trustees Limited may convey or distribute the assets, having regard only to the claims of which State Trustees Limited then has notice.

ABATE, Palmerina, late of Regis Inala Lodge, 220 Middleborough Road, Blackburn South, Victoria, deceased, who died on 8 March 2015. Date of Grant 20 July 2015.

LUMSDEN, Jack McHutchison, late of Central Park Nursing Home, 101 Punt Road, Windsor, Victoria, retired, deceased, who died on 5 April 2015. Date of Grant 14 July 2015.

McINNES, Laurine Florence, late of Bupa Donvale, 300 Springvale Road, Donvale, Victoria, pensioner, deceased, who died on 28 April 2015.

MORGAN, Dorothy Myrtle, late of Bayview Aged Care, 1295 Frankston–Dandenong Road, Carrum Downs, Victoria, retired, deceased, who died on 2 April 2015.

PIGOT, Eric Robert, late of Flat 2, 278 Stony Point Road, Crib Point, Victoria, deceased, who died on 5 January 2015.

THOMAS, Elizabeth, late of The Birches, Tyers Street, Hamilton, Victoria, deceased, who died on 13 June 2015.

Dated 23 July 2015

STEWART MacLEOD Manager

Creditors, next-of-kin and others having claims against the estate of any of the undermentioned deceased persons are required to send particulars of their claims to State Trustees Limited, ABN 68 064 593 148, of 1 McNab Avenue, Footscray, Victoria 3011, the personal representative, on or before 5 October 2015, after which date State Trustees Limited may convey or distribute the assets, having regard only to the claims of which State Trustees Limited then has notice.

- BOND, Harry William, late of Unit 4, 19 Empire Street, Footscray, Victoria, deceased, who died on 2 January 2015.
- BOUNDS, June Loretta, late of Flat 2, 8 St James Street, Armadale, Victoria, home duties, deceased, who died on 16 January 2015.
- CAHILL, Ruth Alice, late of Allambee Nursing Home, Kingston Centre, Warrigal Road, Cheltenham, Victoria, deceased, who died on 20 September 2014.
- DAVISON, Peter, late of Corpus Christi Community, 855 Mickleham Road, Greenvale, Victoria, deceased, who died on 30 January 2015.
- GIFFORD, Margaret Alma Vera, late of 332 O'Hea Street, Pascoe Vale South, Victoria, home duties, deceased, who died on 9 May 2015.
- GRIFFITHS, Jeannette Adrian, late of Ferndale Gardens, 229 Bayswater Road, Bayswater North, Victoria, home duties, deceased, who died on 19 January 2015. Date of Grant 20 July 2015.
- HADLEY, Mark, late of Hazelwood House, 59–91 Philip Parade, Churchill, Victoria, deceased, who died on 20 March 2015.
- JORDAN, Desmond, late of Unit 3, 3 Tucker Court, Lara, Victoria, deceased, who died on 22 February 2015.
- KENNEDY, Elizabeth, late of Unit 8, 61 Bridge Street, Hampton, Victoria, deceased, who died on 14 January 2015.

- KEYS, Kevin John, late of Kallara Care SRS, 126 Cuthberts Road, Alfredton, Victoria, deceased, who died on 26 April 2015.
- McINTOSH, Desmond, late of Mercy Place, corner Greaves and Deutgam Streets, Werribee South, Victoria, deceased, who died on 7 February 2015.
- McMEEKIN, Samuel, late of Unit 2, 2 Fraser Drive, Aireys Inlet, Victoria, deceased, who died on 7 May 2015.
- STEWART, Muriel Winifred, late of Room 43, Ruckers Hill Aged Care, 14–24 Pearl Street, Northcote, Victoria, home duties, deceased, who died on 20 April 2015.
- TALBOT, Gerald, late of 10 Marina Close, Gladstone Park, Vic, retired, deceased, who died on 8 March 2015.
- WALSH, Ruby Isobel, late of Regis Ontario-Mildura, 382–404 Ontario Avenue, Mildura, Victoria, deceased, who died on 13 April 2015.
- ZAMMIT, Domenic, late of Room 51, 858 Pascoe Vale Road, Glenroy, Victoria, deceased, who died on 8 December 2014.

Dated 27 July 2015

STEWART MacLEOD Manager

Adoption Act 1984

Under the functions and powers assigned to me by the Secretary to the Department of Health and Human Services, under section 17(5) of the **Children, Youth and Families Act 2005**, in relation to section 5 of the **Adoption Act 1984**, I, Chris Faulkner, approve the following person under section 5(1) and section 5(2)(b) of the **Adoption Act 1984** as approved counsellor for the purposes of section 35 of the **Adoption Act 1984**.

Name of person: Dawn McKinnon Name of agency: Child Protection

> CHRIS FAULKNER Acting Deputy Secretary West Division

Anglican Trusts Corporations Act 1884

It is hereby notified for general information that the Registrar-General has, under the provisions of section 4A(2) of the abovementioned Act, registered a resolution of the Bendigo Diocesan Synod changing the name of the corporate body of trustees from

'The Bendigo Diocesan Trusts Corporation' to 'The Anglican Church of Australia Diocese of Bendigo'.

Dated at Melbourne 24 July 2015

CHRIS McRAE Registrar-General

Associations Incorporation Reform Act 2012 SECTION 135

I, David Joyner, Deputy Registrar under the **Associations Incorporation Reform Act 2012** (the Act), under delegation provided by the Registrar, hereby give notice that, pursuant to section 135(3) of the Act, I intend to cancel the incorporation of the incorporated associations mentioned below:

A.F.F.I. C.O.O.P. Inc.: Acts Alive International Ministries Inc.; Alrissalah Islamic Association of Victoria Inc.; Australian Customer Service Association Inc.; Bundoora Community Youth Organisation Inc.; Ford Recreation Club Inc.; Handknitters Guild Inc.; Loyola Musical Society Inc.; National Assessors & Workplace Trainers Body Inc.; Nelson Progress Association Inc.; Rosewall Kindergarten Inc.; South East Australia Silo Manufacturers Association Inc.: Spanish Christian Center (Centro Cristiano De Habla Hispana) Inc.; Stony Creek Owners & Trainers Association Inc.; Tech Badminton Inc.; Technication Inc.; The Australian Society of General Dentistry Inc.; The Kinglake Kindergarten Inc.; The Manchester Arms Hotel Sporting and Social Club Inc.; Waranga Promotions Speedway Club Inc.; Warrion Tennis Club Inc.; West Newport Sporting Club Inc.; Western Metropolitan College of TAFE Student Association Inc.

I further advise that unless a person makes a written objection to cancellation to the Registrar within 28 days of the date of this notice, I intend to cancel the incorporation of the incorporated associations mentioned above.

Dated 30 July 2015

DAVID JOYNER
Deputy Registrar of
Incorporated Associations
PO Box 4567
Melbourne, Victoria 3001

Cemeteries and Crematoria Act 2003

SECTION 41(1)

Notice of Approval of Cemetery Trust Fees and Charges

I, Susan Ziemann, as Delegate of the Secretary to the Department of Health and Human Services for the purposes of section 40(2) of the Cemeteries and Crematoria Act 2003, give notice that I have approved the scales of fees and charges fixed by the following cemetery trust/s.

The approved scales of fees and charges will take effect from the date of publication of this notice in the Victoria Government Gazette and will be published on the internet.

The fees will be published on the internet at http://www.health.vic.gov.au/cemeteries

Avenel Cemetery Trust

Carlyle Cemetery Trust

Mornington Peninsula Cemetery Trust

Sale Cemetery Trust

Dated 27 July 2015

SUSAN ZIEMANN Acting Manager Cemeteries and Crematoria Regulation Unit

Local Government Act 1989

GREATER GEELONG CITY COUNCIL BY-ELECTION

Kildare Ward

I, Natalie Hutchins MP, Minister for Local Government, hereby fix 17 October 2015 under section 38(1A) of the **Local Government Act 1989** as the date of an election to be held in accordance with section 38(1) of that Act to fill an extraordinary vacancy in the Kildare Ward of Greater Geelong City Council.

Dated 24 July 2015

NATALIE HUTCHINS MP Minister for Local Government

ā rbv

Architects Registration Board of Victoria

Architects Act 1991

ARCHITECTS REGULATIONS 2015

Notice of Result of 2015 Election of Architects for Nomination to the Board In accordance with regulation 43 of the Architects Regulations 2015, the result of the election of architects for nomination to the Board conducted on 24 July 2015 is as follows:

Name of Candidate	Votes Polled
Rowan OPAT	128
Helen MATHEW	148
David HALLETT	141
Rebecca DAFF	99
David SAINSBERY	214
Total Informal Votes Cast	0
Total Votes Cast	730

In accordance with regulation 42 of the Architect Regulations 2015, I declare that David Sainsbery and Helen Mathew have been elected by a majority of votes.

RICHARD KIDD Returning Officer Architects Registration Board of Victoria

Casino Control Act 1991

Sections 62AB(4), 62AC(2) and 81AAB(2)

Gambling Regulation Act 2003

Sections 3.2.3(1)(g) and 3.2.3(1)(h)

VICTORIAN COMMISSION FOR GAMBLING AND LIQUOR REGULATION

Notice of Specified Areas in the Melbourne Casino

By this notice, the Victorian Commission for Gambling and Liquor Regulation –

- 1. revokes all areas previously specified by notices published in the Government Gazette as specified areas; and
- 2. subject to the following conditions, specifies the areas shown in the attached Schedule for the purposes of sections 62AB(4), 62AC(2) and 81AAB(2) of the Casino Control Act 1991, and sections 3.2.3(1)(g) and 3.2.3(1)(h) of the Gambling Regulation Act 2003.

Conditions:

The conditions of this notice are that:


- (i) the total of -
 - (A) the total number of gaming machines which are operating at any time in a mode where spin rate, bet limit, autoplay and note acceptors are unrestricted in all areas specified by notice under section 62AB(4) or 62AC(2) of the Casino Control Act 1991; plus
 - (B) the total number of gaming machines from which winnings or accumulated credits in excess of \$2,000 may be paid out in cash in all areas specified by notice under section 81AAB(2) of the Casino Control Act 1991; minus
 - (C) the total number of gaming machines which are both operating in the mode referred to in sub paragraph (A) and from which winnings or accumulated credits in excess of \$2,000 may be paid out in cash as referred to in sub paragraph (B),

must not exceed 1,000.

- (ii) a gaming machine located in an area specified by a notice under sections 62AB(4), 62AC(2) and 81AAB(2) of the **Casino Control Act 1991** referred to in section 3.2.3(1)(g) of the **Gambling Regulation Act 2003** may only operate in a mode where spin rate, bet limit, autoplay and note acceptors are unrestricted if that gaming machine may only be played in that mode by means of a card, Personal Identification Number (PIN) or similar technology which requires the player to nominate limits on time and net loss before play can commence; and
- (iii) the payment of winnings or accumulated credits in excess of \$2,000 may only be paid by cash if the winnings or credits are from one of the up to 1,000 machines specified in condition (i)(B). This provision regarding the payment of winnings by cash applies to the up to 1,000 machines specified in condition (i)(B) regardless of whether or not the machine:
 - (A) was also a machine capable of operating in a mode described in condition (i)(A); and
 - (B) was actually being played in exempt mode by means of card, PIN or similar technology at the time of the accumulation or payment of winnings as described in condition (ii).

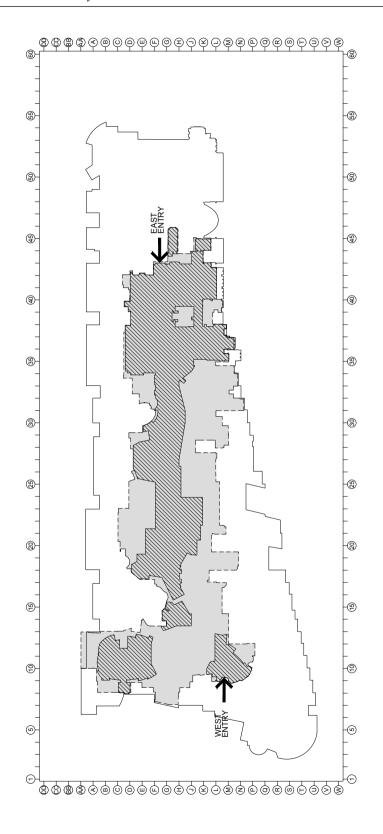
This notice operates with effect from 6.00 am on 30 July 2015.

SCHEDULE MAIN CASINO - BASEMENT 2



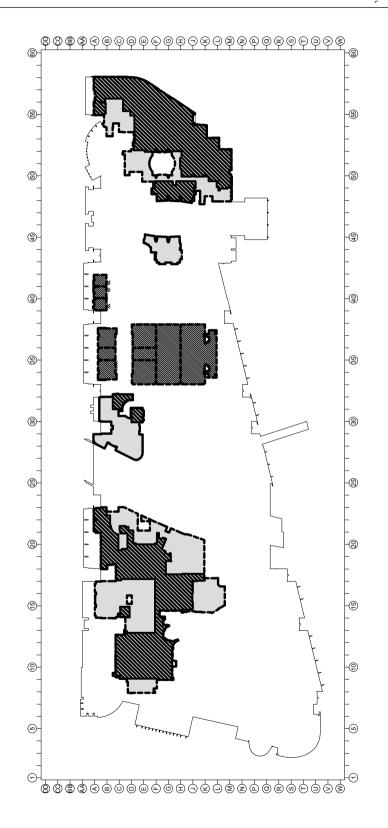


MAIN CASINO LEVEL - GROUND FLOOR

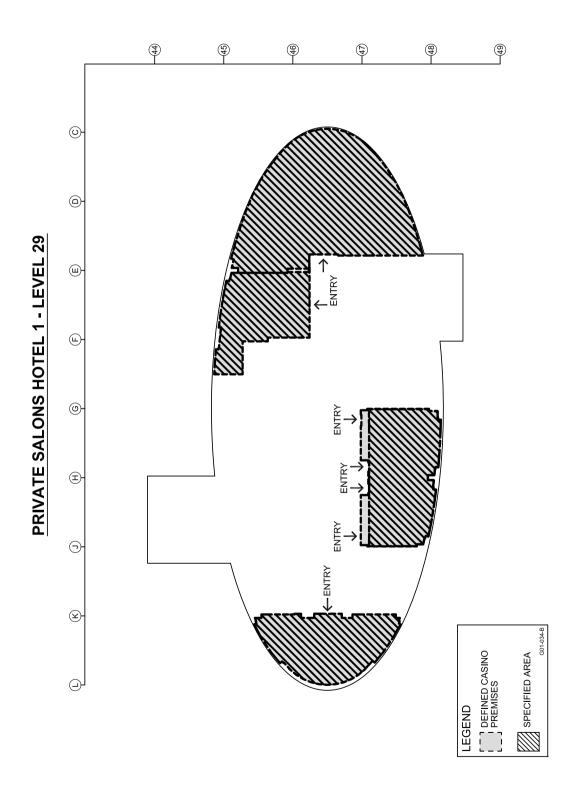


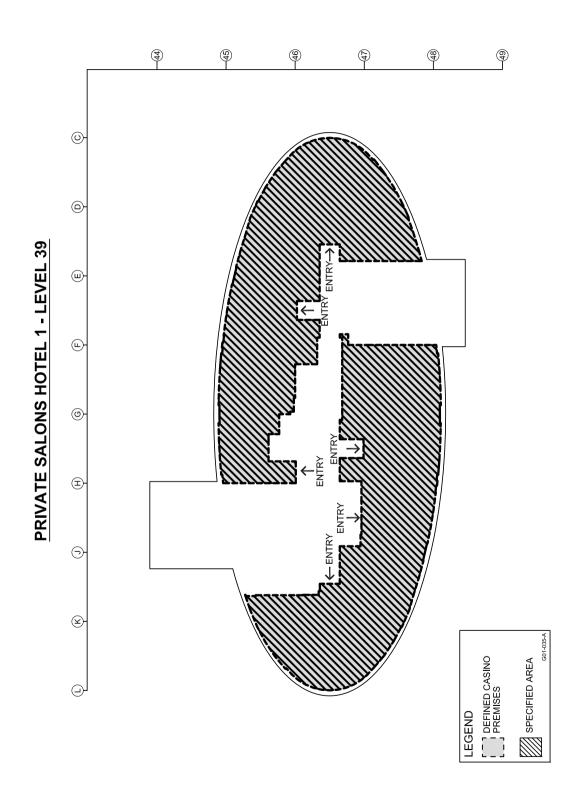


LEVEL 1 GAMING

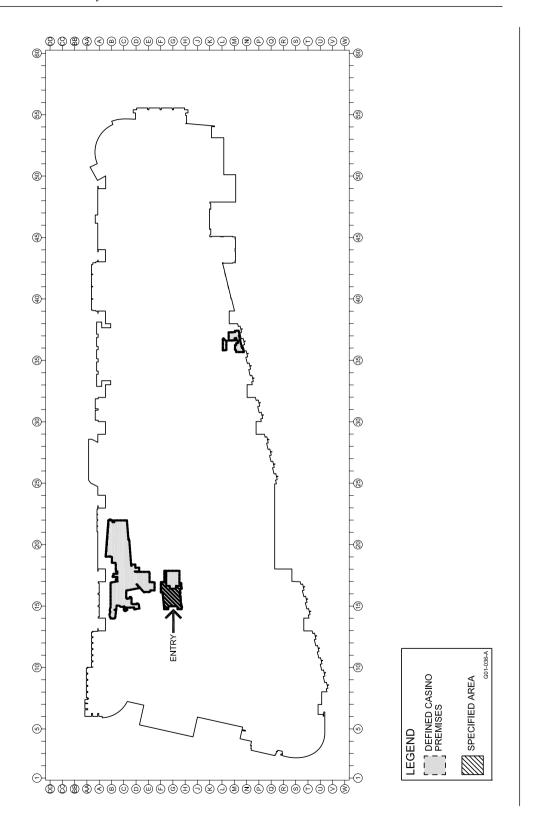












Geographic Place Names Act 1998

NOTICE OF REGISTRATION OF GEOGRAPHIC NAMES

The Registrar of Geographic Names hereby gives notice of the registration of the undermentioned place names.

Feature Naming:

Change Request Number	Place Name	Naming Authority and Location	
85328	Fiddlers Green	Moyne Shire Council Located at 13 Bank Street, Port Fairy. For further details see map at www.dtpli.vic.gov.au/namingplaces	
85658	John Vandeloo Reserve	Moreland City Council Located at 3 Strachan Street, Oak Park. For further details see map at www.dtpli.vic.gov.au/namingplaces	
86910	Bob Pettitt Reserve	Surf Coast Shire Council Located at 91 Sunset Strip, Jan Juc. For further details see map at www.dtpli.vic.gov.au/namingplaces	
87270	Burt-kur-min Reserve	Hume City Council Located at 41–55 Champion Parade, Craigieburn. For further details see map at www.dtpli.vic.gov.au/namingplaces	
87347	Werribee Outdoor Pool	Wyndham City Council (Long-standing name) Located at 220 Watton Street, Werribee.	
N/A	Wangaratta Public Cemetery	Rural City of Wangaratta Formerly known as South Wangaratta Cemetery Reserve. Located at Tone Road, Wangaratta. For further details see map at www.dtpli.vic.gov.au/namingplaces	
N/A	Gembrook (Community Centre Carpark) Neighbourhood Safer Place	Country Fire Authority Formerly known as Gembrook (Community Centre Grounds) Neighbourhood Safer Place. Located at Gembrook, Community Centre Carpark.	

Road Naming:

Change Request Number	Road Name	Locality	Naming Authority and Location
85588	Jacks Track	Lucknow	East Gippsland Shire Council The road traverses north from Great Alpine Road.

Change Request Number	Road Name	Locality	Naming Authority and Location
86048	Commissioners Lane	Docklands	Melbourne City Council The road traverses west from Spencer Street.
87025	Pimbial Court	Hadfield	Moreland City Council The road traverses east from Win–Malee Street.
87497	Yarrbat Beek Lane	Mitcham	Whitehorse City Council The road traverses east from Doncaster East Road.
87546	Jobbins Lane	Warrnambool	Warrnambool City Council The road traverses west from Kepler Street.
87817	Cheater Lane	Prahran	Stonnington City Council Situated at the rear of 484–520 High Street.
87761	Princess Street	Woodford	Warrnambool City Council The road traverses north from River Road.
87791	Tussock Lane	Cashmore	Glenelg Shire Council The road traverses east from Tonkins Road.
87879	Weybury Lane	Buninyong	Ballarat City Council The road traverses east from Lumeah Road.
87900	Haskings Lane	Mentone	Kingston City Council The road traverses east from Station Street to Rogers Street.
87904	Estate Lane	Buninyong	Ballarat City Council The road traverses south from Webbs Hill Road.
87979	Cullity Walk	Coburg	Moreland City Council Formerly known as Wardens Walk. The road traverses north from Sentry Road.

Office of Geographic Names Land Victoria 570 Bourke Street Melbourne 3000

> JOHN E. TULLOCH Registrar of Geographic Names

FORM 7

S. 21(a) Reg. 16

Notice of Acquisition

Compulsory Acquisition of Interest in Land

The Roads Corporation (VicRoads) declares that by this notice it acquires the following interest in the land described as part of Crown Allotments 11 and 12, Section 4, Parish of Gorrinn, comprising 6.578 hectares and being land described in Certificate of Title Volume 8708 Folio 905, shown as Parcels 130 and 131 on Survey Plan 23135.

Interest Acquired: That of Bryan John Kennedy and Jennifer Julie Kennedy and all other interests.

The Roads Corporation (VicRoads) further declares that by this notice it acquires the following interest in the land described as:

Part of Unused Government Road, shown as Parcel 114 on Survey Plan 23134 licenced under Crown Licence 0506090.

Interest Acquired: The leasehold interest of Bryan John Kennedy and Jennifer Julie Kennedy. Published with the authority of VicRoads.

For and on behalf of VicRoads

Signed MICHELE BURNS Name Michele Burns Dated 30 July 2015

Land Acquisition and Compensation Act 1986

FORM 7

S. 21(a) Reg. 16

Notice of Acquisition

Compulsory Acquisition of Interest in Land

The Roads Corporation (VicRoads) declares that by this notice it acquires the following interest in the land described as part of Crown Allotment 1, Section 3, Parish of Gorrinn, comprising 6284.0 square metres and being land described in Certificate of Title Volume 8087 Folio 185, shown as Parcel 1 on Survey Plan 23141.

Interest Acquired: That of Robert James Richardson and all other interests.

Published with the authority of VicRoads.

For and on behalf of VicRoads

Signed MICHELE BURNS

FORM 7

S. 21(a) Reg. 16

Notice of Acquisition

Compulsory Acquisition of Interest in Land

The Roads Corporation (VicRoads) declares that by this notice it acquires the following interest in the land described as part of Lots 1, 4, 5 and 6 on Title Plan 848154E, Parish of Colvinsby, comprising 17.139 hectares and being land described in Certificate of Title Volume 11048 Folio 396, shown as Parcels 42, 43 and 44 on Survey Plan 23131 and Parcel 70 on Survey Plan 23132.

Interest Acquired: That of Timothy William Bevan Webb and all other interests.

The Roads Corporation (VicRoads) further declares that by this notice it acquires the following interest in the land described as the leasehold interest of part of the Unused Government Road comprising 2282 square metres and being land described as Crown Licence 0508197, shown as Parcel 73 Survey Plan 23132.

Interest Acquired: That of Timothy William Bevan Webb and all other interests.

Published with the authority of VicRoads.

For and on behalf of VicRoads Signed MICHELE BURNS Name Michele Burns

Dated 30 July 2015

Land Acquisition and Compensation Act 1986 FORM 7

S. 21(a) Reg. 16

Notice of Acquisition Compulsory Acquisition of Interest in Land

The Roads Corporation (VicRoads) declares that by this notice it acquires the following interest in the land described as part of Lot 1 on Title Plan 859335N (formerly known as part of Crown Allotment 1, Parish of Colvinsby), comprising 3.957 hectares and being land described in Certificate of Title Volume 9132 Folio 274, shown as Parcels 111 and 112 on Survey Plan 23134.

Interest Acquired: That of John James De Zoete and Rosalind May De Zoete and all other interests.

Published with the authority of VicRoads.

For and on behalf of VicRoads

Signed MICHELE BURNS

FORM 7

S. 21(a) Reg. 16

Notice of Acquisition

Compulsory Acquisition of Interest in Land

The Roads Corporation (VicRoads) declares that by this notice it acquires the following interest in the land described as part of Crown Allotment 8 and 9, Section 32, Parish of Gorrinn, and being land described in Certificate of Title Volume 7270 Folio 962, shown as Parcels 2 and 3 on Survey Plan 23141 and part of Crown Allotments 2 and 3, Section 32, Parish of Langi Ghiran, and being land described Certificate of Title Volume 8086 Folio 855 and Book 768 Memorial 688, shown as Parcels 30 and 31 on Survey Plan 23142A with a total area comprising 9.502 hectares.

Interest Acquired: That of Alexander John Laidlaw and all other interests.

Published with the authority of VicRoads.

For and on behalf of VicRoads Signed MICHELE BURNS Name Michele Burns

30 July 2015

Dated

Dated

Land Acquisition and Compensation Act 1986

FORM 7

S. 21(a) Reg. 16

Notice of Acquisition

Compulsory Acquisition of Interest in Land

The Roads Corporation (VicRoads) declares that by this notice is acquires the following interest in the land described as part of the leasehold interest being part of Unused Government Road comprising 1470 square metres and being land described as Crown Licence 0502806, shown as Parcel 4 Survey Plan 23141.

Interest Acquired: That of T. C. Laidlaw and all other interests.

Published with the authority of VicRoads.

For and on behalf of VicRoads Signed MICHELE BURNS Name Michele Burns

30 July 2015

FORM 7

S. 21(a) Reg. 16

Notice of Acquisition

Compulsory Acquisition of Interest in Land

The Roads Corporation (VicRoads) declares that by this notice it acquires the following interest in the land described as part of Crown Portion 6, 7, 8, 9 and 10, Section 4, Parish of Gorrinn, comprising 10.471 hectares and being land described in Certificate of Title Volume 9746 Folio 573, shown as Parcel 200 on Survey Plan 23153 and Parcels 180 and 181 on Survey Plan 23138.

Interest Acquired: That of Andrew John Carland and all other interests.

Published with the authority of VicRoads.

For and on behalf of VicRoads Signed MICHELE BURNS Name Michele Burns Dated 30 July 2015

Land Acquisition and Compensation Act 1986

FORM 7

S. 21(a) Reg. 16

Notice of Acquisition

Compulsory Acquisition of Interest in Land

The Roads Corporation (VicRoads) declares that by this notice it acquires the following interest in the land described as part of Lot 1 on Title Plan 443531H, Parish of Langi-Ghiran, comprising 2.524 hectares and being land described in Certificate of Title Volume 8959 Folio 818, shown as Parcel 70 on Survey Plan 23144.

Interest Acquired: That of Allan Maxwell Wohlers and all other interests.

Published with the authority of VicRoads.

For and on behalf of VicRoads

Signed MICHELE BURNS

FORM 7

S. 21(a) Reg. 16

Notice of Acquisition

Compulsory Acquisition of Interest in Land

The Roads Corporation (VicRoads) declares that by this notice it acquires the following interest in the land described as part of Crown Allotment 16 on Title Plan 286214T, Parish of Colvinsby, comprising 8.502 hectares and being land described in Certificate of Title Volume 8059 Folio 400, shown as Parcel 20 on Survey Plan 23130.

Interest Acquired: That of Iona Margaret Mackenzie and all other interests.

Published with the authority of VicRoads.

For and on behalf of VicRoads Signed MICHELE BURNS Name Michele Burns Dated 30 July 2015

Land Acquisition and Compensation Act 1986

FORM 7

S. 21(a) Reg. 16

Notice of Acquisition

Compulsory Acquisition of Interest in Land

The Roads Corporation (VicRoads) declares that by this notice it acquires the following interest in the land described as part of Crown Allotment 7, Parish of Colvinsby, comprising 3.127 hectares and being land described in Certificate of Title Volume 7381 Folio 055, shown as Parcel 91 on Survey Plan 23133.

Interest Acquired: That of David Francis Bates and all other interests.

Published with the authority of VicRoads.

For and on behalf of VicRoads

Signed MICHELE BURNS

FORM 7

S. 21(a) Reg. 16

Notice of Acquisition

Compulsory Acquisition of Interest in Land

The Roads Corporation (VicRoads) declares that by this notice it acquires the following interest in the land described as part of Crown Allotment 7, Parish of Colvinsby, comprising 3.127 hectares and being land described in Certificate of Title Volume 7381 Folio 055, shown as Parcel 91 on Survey Plan 23133.

Interest Acquired: That of Mairi Anne Mackenzie and all other interests.

Published with the authority of VicRoads.

For and on behalf of VicRoads Signed MICHELE BURNS Name Michele Burns Dated 30 July 2015

Land Acquisition and Compensation Act 1986

FORM 7

S. 21(a) Reg. 16

Notice of Acquisition

Compulsory Acquisition of Interest in Land

The Roads Corporation (VicRoads) declares that by this notice it acquires the following interest in the land described as part of Crown Allotment 17, Parish of Colvinsby, comprising 16.36 hectares and being land described in Certificate of Title Volume 02959 Folio 644, shown as Parcel 1 on Survey Plan 23129.

Interest Acquired: That of Alan James Kilpatrick Legal Personal Representative of James Alexander Kilpatrick (deceased) and all other interests.

Published with the authority of VicRoads.

For and on behalf of VicRoads

Signed MICHELE BURNS

Land Acquisition and Compensation Act 1986

FORM 7

S. 21(a) Reg. 16

Notice of Acquisition

Compulsory Acquisition of Interest in Land

The Roads Corporation (VicRoads) declares that by this notice it acquires the following interest in the land described as part of Crown Allotment 17, Parish of Colvinsby, comprising 16.36 hectares and being land described in Certificate of Title Volume 02959 Folio 644, shown as Parcel 1 on Survey Plan 23129.

Interest Acquired: That of Marianne Elizabeth Wallis Legal Personal Representative of James Alexander Kilpatrick (deceased) and all other interests.

Published with the authority of VicRoads.

For and on behalf of VicRoads Signed MICHELE BURNS Name Michele Burns Dated 30 July 2015

Land Acquisition and Compensation Act 1986

FORM 7

S. 21(a) Reg. 16

Notice of Acquisition

Compulsory Acquisition of Interest in Land

The Roads Corporation (VicRoads) declares that by this notice it acquires the following interest in the land described as part of Crown Allotment 22, Parish of Colvinsby, being land described in Certificate of Title Volume 3994 Folio 615, shown as Parcel 21 on Survey Plan 23130, part of Crown Allotments 22A and 23, Parish of Colvinsby, being land described in Certificate of Title 8912 Folio 773, shown as Parcels 40 and 41 on Survey Plan 23131, part of Lots 6 and 7 on Title Plan 666078G, Parish of Colvinsby, being land described in Certificate of Title 8817 Folio 313, shown as Parcels 71 and 72 on Survey Plan 23132, part of Lots 2 and 5 on Title Plan 666078G, Parish of Colvinsby, being land described in Certificate of Title 8817 Folio 313, shown as Parcels 90 and 92 on Survey Plan 23133 and part of Lot 1 on Title Plan 666078G, Parish of Colvinsby, being land described in Certificate of Title 8817 Folio 313, shown as Parcel 110 on Survey Plan 23134A comprising a total of 29.845 hectares.

Interest Acquired: That of Mairi-Anne Mackenzie and all other interests.

Published with the authority of VicRoads.

For and on behalf of VicRoads

Signed MICHELE BURNS

Name Michele Burns Dated 30 July 2015

Occupational Health and Safety Act 2004

OCCUPATIONAL HEALTH AND SAFETY REGULATIONS 2007

Notice of Amendment of Major Hazard Facility Licence

On 16 June 2015, the Major Hazard Facility Licence MHL 003/05 of Chemicals Australia Operations Pty Ltd for the facility located at 215 Dohertys Road, Laverton North, Victoria 3026, for the period expiring on 23 May 2017, was amended to MHL 003/06 in accordance with regulation 6.1.34 of the Occupational Health and Safety Regulations 2007.

CLARE AMIES
Chief Executive
Delegate of the
Victorian WorkCover Authority

Occupational Health and Safety Act 2004

OCCUPATIONAL HEALTH AND SAFETY REGULATIONS 2007

Notice of Amendment of Major Hazard Facility Licence

On 16 June 2015, the Major Hazard Facility Licence MHL 027/04 of Chemicals Australia Operations Pty Ltd for the facility located at 166–180 Dohertys Road, Laverton North, Victoria 3026, for the period expiring on 10 March 2018, was amended to MHL 027/05 in accordance with regulation 6.1.34 of the Occupational Health and Safety Regulations 2007.

CLARE AMIES
Chief Executive
Delegate of the
Victorian WorkCover Authority

Plant Biosecurity Act 2010

DECLARATION OF AN EXOTIC PLANT PEST

I, Richard Bolt, delegate of the Minister for Agriculture, acting under section 6 of the **Plant Biosecurity Act 2010** and being of the opinion that the suspected exotic pest specified below is harmful to the growth or quality of plants or plant products, declare that pest to be an exotic pest.

Name	Common name
Protopulvinaria pyriformis (Cockerell)	pyriform scale

This order takes effect from the day it is published in the Victoria Government Gazette and remains in force for 28 days.

Dated 21 July 2015

RICHARD BOLT Secretary Department of Economic Development, Jobs, Transport and Resources

Water Act 1989

EXTENSION OF THE GOULBURN–MURRAY IRRIGATION DISTRICT DECLARATION 2015

I, Andrew Fennessy, Executive Director, Rural Water Programs and Economic Reform, Department of Environment, Land, Water and Planning, as the delegate of the Minister administering the **Water Act 1989**, make the following Declaration:

1. Citation

This Declaration is called the extension of the Goulburn–Murray Irrigation District Declaration 2015.

2. Authorising Provision

This Declaration is made under section 122T of the Water Act 1989.

3. Commencement

This Declaration takes effect from the date it is published in the Victoria Government Gazette.

4. Preliminary

The Goulburn–Murray Rural Water Corporation submitted the proposal for the extension of the Goulburn–Murray Irrigation District to the Minister which was received on 19 June 2015. This proposal was approved under section 122S of the **Water Act 1989** as dated below.

5. Area of Extended Irrigation District

The Goulburn–Murray Irrigation District is established to include an area of land bounded by a red border on Drawing No. GMW-321, GMW-322 and GMW-323. Copies of these maps may be inspected at the office of Goulburn–Murray Rural Water Corporation, situated at 40 Casey Street, Tatura 3616.

Dated 21 July 2015

ANDREW FENNESSY

Executive Director, Rural Water Programs and Economic Reform Department of Environment, Land, Water and Planning (as delegate of the Minister)

Planning and Environment Act 1987

MACEDON RANGES PLANNING SCHEME

Notice of Approval of Amendment Amendment C89

The Minister for Planning has approved Amendment C89 to the Macedon Ranges Planning Scheme.

The Amendment comes into operation on the date this notice is published in the Government Gazette.

The Amendment inserts a new incorporated document titled 'Significant Trees: 141 Three Chain Road, Cobaw, August 2014' in the Schedule to Clause 81.01 to identify trees affected and permit conditions for HO124 (former Cobaw Primary School), and amends planning scheme zone and heritage overlay maps, and the Schedule to Clause 43.01 (Heritage Overlay) to correct a number of errors and anomalies in the planning scheme.

A copy of the Amendment can be inspected, free of charge, at the Department of Environment, Land, Water and Planning website at www.delwp.vic.gov.au/public-inspection and free of charge, during office hours, at the offices of the Macedon Ranges Shire Council and Service Centres at 129 Mollison Street, Kyneton 3444; 40 Robertson Street, Gisborne 3437; Woodend, corner Forest and High Streets, Woodend 3442; and Romsey, 96–100 Main Street, Romsey 3434.

JIM GARD'NER
Executive Director
Statutory Planning and Heritage
Department of Environment, Land, Water and Planning

Planning and Environment Act 1987

MELBOURNE PLANNING SCHEME

Notice of Approval of Amendment

Amendment C215

The Minister for Planning has approved Amendment C215 to the Melbourne Planning Scheme.

The Amendment comes into operation on the date this notice is published in the Government Gazette.

The Amendment implements the findings of the 'Review of Heritage Buildings in Kensington, Graeme Butler 2013' and the 'Review of Heritage Buildings: Percy Street, Graeme Butler 2013' by applying the Heritage Overlay to new heritage places (precincts and individual sites), amending the references of some existing heritage places, deleting one heritage place from the Heritage Overlay and making associated schedule and map changes.

A copy of the Amendment can be inspected, free of charge, at the Department of Environment, Land, Water and Planning website at www.delwp.vic.gov.au/public-inspection and free of charge, during office hours, at the offices of the Melbourne City Council, Council House 2, 240 Little Collins Street, Melbourne.

JIM GARD'NER Executive Director Statutory Planning and Heritage Department of Environment, Land, Water and Planning

Planning and Environment Act 1987

MELBOURNE PLANNING SCHEME

Notice of Approval of Amendment

Amendment C240

The Minister for Planning has approved Amendment C240 to the Melbourne Planning Scheme.

The Amendment comes into operation on the date this notice is published in the Government Gazette.

The Amendment introduces permanent mandatory and discretionary height controls to the Bourke Hill area via Design and Development Overlay Schedule 62, alters the boundaries of the Heritage Overlay precinct for Bourke Hill (HO500) and makes other related changes to the Melbourne Planning Scheme.

A copy of the Amendment can be inspected, free of charge, at the Department of Environment, Land, Water and Planning website at www.delwp.vic.gov.au/public-inspection and free of charge, during office hours, at the offices of the Melbourne City Council, Level 3, 240 Little Collins Street, Melbourne.

JIM GARD'NER
Executive Director
Statutory Planning and Heritage
Department of Environment, Land, Water and Planning

Planning and Environment Act 1987

NILLUMBIK PLANNING SCHEME

Notice of Approval of Amendment

Amendment C88

The Minister for Planning has approved Amendment C88 to the Nillumbik Planning Scheme.

The Amendment comes into operation on the date this notice is published in the Government Gazette.

The Amendment rezones land at 14–44 and 44A Civic Drive, Greensborough, from Public Use Zone – Local Government (PUZ6) to part General Residential Zone and part Public Park and Recreation Zone.

The Minister has granted the following permit(s) under Division Five Part Four of the Act:

Permit No.	Description of land
183/2014/03P	Lot 4 on PS506991L and Lot 1 on LP120613, 14–44 and 44A Civic Drive, Greensborough

A copy of the Amendment can be inspected, free of charge, at the Department of Environment, Land, Water and Planning website at www.delwp.vic.gov.au/public-inspection and free of charge, during office hours, at the offices of the Nillumbik Shire Council, Civic Drive, Greensborough.

JIM GARD'NER
Executive Director
Statutory Planning and Heritage
Department of Environment, Land, Water and Planning

ORDERS IN COUNCIL

RESIGNATION OF A MINISTER OF THE CROWN

Her Excellency the Governor of the State of Victoria in the Commonwealth of Australia has on 28 July 2015 accepted the resignation of the Honourable Adem Somyurek MLC as Minister for Small Business, Innovation and Trade.

By Her Excellency's Command

YVETTE CARISBROOKE Clerk of the Executive Council

APPOINTMENT OF A MINISTER OF THE CROWN

Her Excellency the Governor of the State of Victoria in the Commonwealth of Australia has on 28 July 2015 been pleased to appoint:

The Honourable Jacinta Allan MP, Minister for Small Business, Innovation and Trade (without salary).

By Her Excellency's Command

YVETTE CARISBROOKE Clerk of the Executive Council

Education and Training Reform Act 2006

APPOINTMENTS OF PERSONS TO DISCIPLINARY APPEALS BOARDS POOLS

Order in Council

The Governor in Council under section 2.4.73 of the **Education and Training Reform Act 2006** appoints the following persons to a Disciplinary Appeals Boards pool from 1 August 2015 to 31 July 2020 (both dates inclusive):

under section 2.4.73(2)(a):

Peter Condliffe, Russell Daily, Phillip Davies, Annette Eastman, Leneen Forde, Peter Harris, Catherine Healy, Robert Howard, Peter Kempson, Jo-Anne Mazzeo, William (Bill) O'Shea, Paula Robinson and Ian Scott.

under section 2.4.73(2)(b):

Christopher (Chris) Chant, Janet Evison, David Finnerty, Leonie Fitzgerald, Sandra Greenhill, Stephen (Steve) McGarrigle, Maureen O'Flaherty, Dennis Pratt, Wayne Smith, Karen Terry and Rhonda Warburton.

under section 2.4.73(2)(c):

David (Jim) Alsop, Ian Bentley, Ross Bevege, Claire Bolster, Richard Gould, Russell Isaac, Robert Loader, Marilyn McMahon, Peter Norden, Brian O'Dea and Karen O'Dowd.

The terms and conditions of the appointments are contained in the attached Schedule.

Dated 28 July 2015

Responsible Minister

THE HON. JAMES MERLINO, MP

Minister for Education

YVETTE CARISBROOKE Clerk of the Executive Council

Education and Training Reform Act 2006

APPOINTMENTS OF PERSONS TO DISCIPLINARY APPEALS BOARDS POOLS SCHEDULE TO THE ORDER IN COUNCIL

1. Appointment Arrangements

All appointments are on a part-time basis.

2. Period of Appointment

The appointment period is from 1 August 2015 until 31 July 2020 (both dates inclusive).

3. Duties and responsibilities of the position

The Disciplinary Appeals Boards hear and determine appeals against decisions of the Secretary of the Department of Education and Training made in relation to misconduct and unsatisfactory performance under Divisions 10 and 9A of the **Education and Training Reform Act 2006** for members of the Teaching Service.

4. Termination Arrangements

Section 2.4.75 of the **Education and Training Reform Act 2006** states that a Board member may resign from Office by sending a signed letter of resignation to the Governor or at any time the Governor in Council may remove a Board member from Office.

5. Payment Provisions

Chairpersons will be remunerated at the rate of \$590.00 per session and eligible Board members will be remunerated at the rate of \$510.00 per session. Members of the Teaching Service and Public Sector employees are ineligible for payment.

6. Superannuation Obligations

Board members are eligible for superannuation in accordance with the **Superannuation Guarantee** (Administration) Act 1992 (Cth).

7. Travel and Personal Expenses arrangements

Board members are entitled to reimbursement of reasonable travelling and personal expenses.

8. Leave Arrangements

Not applicable.

9. Prior Service

Peter Harris, Russell Isaac, Brian O'Dea, David Finnerty and Leonie Fitzgerald have served two or more terms on the Disciplinary Appeals Boards.

Peter Condliffe, Leneen Forde, Robert Howard, Peter Kempson, Jo-Anne Mazzeo, Paula Robinson, Ian Scott, Janet Evison, Sandra Greenhill, Stephen (Steve) McGarrigle, Maureen O'Flaherty, Claire Bolster, Richard Gould, Robert Loader, Peter Norden and Karen O'Dowd have served two terms on the Disciplinary Appeals Board, however one of which was a three month term short-term Governor in Council appointment from 1 May 2015 to 31 July 2015 to ensure the continuity of the Boards whilst the selection process was undertaken for these five year terms.

Land Act 1958

APPROVAL BY THE GOVERNOR IN COUNCIL TO THE SALE OF CROWN LAND BY PRIVATE TREATY

Order in Council

The Governor in Council under sections 99A(1)(a) and 99A(2) of the **Land Act 1958** approves the sale by private treaty of Crown Allotment 2004, Parish of Myrtleford and located at 77–85 Standish Street, Myrtleford, at a price not less than the Valuer-General Victoria's current market valuation.

This Order comes into effect on the date it is published in the Government Gazette.

Dated 28 July 2015

Responsible Minister:

ROBIN SCOTT MP

Minister for Finance

YVETTE CARISBROOKE Clerk of the Executive Council

Plant Biosecurity Act 2010

ORDER DECLARING A CONTROL AREA IN VICTORIA FOR THE PURPOSE OF PREVENTING THE SPREAD OF THE PEST POTATO CYST NEMATODE

Order in Council

The Governor in Council, under section 19 of the **Plant Biosecurity Act 2010**, makes the following Order.

1 Purpose

The purpose of this Order is to declare control areas in Victoria for the purposes of preventing the spread of the potato cyst nematode to other parts of Victoria.

2 Authorising provision

This Order is made under section 19 of the **Plant Biosecurity Act 2010** (the Act).

3 Commencement

This Order comes into operation on the date of publication in the Victoria Government Gazette.

4 Revocation

The Order made on 29 July 2014 under section 19 of the Act, declaring an area in Victoria to be a control area for the purpose of preventing the spread of potato cyst nematode, and published in Victoria Government Gazette G31 at page 1672 on 31 July 2014, **is revoked**.

5 Definitions

In this Order -

'host material' means host plants, and any earth material, package or used equipment associated with the cultivation, harvesting, handling, transport or processing of host plants;

'host plants' means any plant or plant product of the *Solanaceae* family and any root vegetable, bulb, seedling, nursery plant or tree;

'Solanaceae' means the family of plants which includes potatoes, tomatoes, eggplants, and weeds including nightshade.

6 Control area for preventing the spread of potato cyst nematode

The areas of land described in Schedules 1 and 2 are declared to be control areas for the purpose of preventing the spread of potato cyst nematode.

7 Prohibitions, restrictions and requirements to apply in a control area

- (1) For the purpose of preventing the spread of potato cyst nematode from a control area to another part of Victoria, the removal of any host material from a declared potato cyst nematode control area described in Clause 6 is prohibited.
- (2) Sub-clause (1) does not apply if the host material is
 - (a) grown on, or sourced from, land within the control area described in Schedule 2 of this Order; and
 - (b) accompanied by an assurance certificate, plant health declaration or plant health certificate.

8 Expiry

This order expires 12 months after the date it is published in the Victoria Government Gazette.

SCHEDULE 1

The parcels of land described by Property Title References: CP155572; CP155924; CP158255; LP37574 (Lot 2); LP81504 (Lot 1); LP85720 (Lot 2); LP91933 (Lot 1); LP114477 (Lot 2);

LP134410 (Lot 4); LP219882 (Lot 1, 2); LP221133 (Lot 1, 2); PS310682 (Lot 2); PS343549 (Lot 1); PS346644 (Lot 2); PS406485 (Lot 2); PS431278 (Lot 2); PS432333 (Lot 1); PS436252 (Lot 2); PS437075 (Lot 2); PS442623 (Lot 1); PS542747 (Lot 3); PS620061 (Lot 1, 2); PS627017 (Lot 2, 3, 4, 5); PS627026 (Lot 3, 4); PS638595 (Lot 2); PS715748 (Lot 3); TP222643 (Lot 1); TP396960 (Lot 1, 2, 3); TP439642 (Lot 1); TP444656 (Lot 1); TP529879 (Lot 3); TP529879 (Lot 4); TP591451 (Lot 1); TP665809 (Lot 2); TP803112 (Lot 1); TP852584 (Lot 2); TP858833 (Lot 1); Parish of Gembrook (Allotment 70, 122E); Parish of Gembrook (Section G, Allotment 9); Parish of Kooweerup East (Section D, Allotment 2, 31, 32); Parish of Kooweerup (Section T, Allotment 6A); Parish of Kooweerup East (Section M, Allotment 5, 6, 7, 8, 9, 12, 13, 16); Parish Kooweerup East (Section O, Allotment 59, 60, 63, 76); Parish of Kooweerup East (Section V, Allotment 38A); Parish of Moe (Section B, Allotment 2).

SCHEDULE 2

The parcels of land described by Property Title References: CP151228; CP151457; CP171895; CP174878; LP4229 (Lot 2, 29); LP9292 (Lot 2); LP37574 (Lot 2); LP53641 (Lot 5); LP53796 (Lot 2, 3); LP64556 (Lot 1); LP91933 (Lot 2); LP121456 (Lot 2); LP121344 (Lot7); LP132115 (Lot 2); LP124456 (Lot 3); LP141061 (Lot 2); LP127968 (Lot 2); LP134410 (Lot 3); LP135393 (Lot 1); LP137963 (Lot 2); LP202810 (Lot 2); LP204562 (Lot 1, 2); LP210666 (Lot 2); LP214107 (Lot 4); LP216942 (Lot 2); LP217645 (Lot 2); LP222475 (Lot 4); PS310682 (Lot 1); PS310934 (Lot 2); PS343549 (Lot 2); PS346643 (Lot 3); PS346644 (Lot 1); PS400712 (Lot 3); PS401903 (Lot 3); PS404753 (Lot 1, 2); PS406485 (Lot 1); PS408685 (Lot 4); PS430475 (Lot 1); PS431278 (Lot 1, 2. 3): PS436252 (Lot 1): PS437075 (Lot 1): PS441955 (Lot 2): PS442623 (Lot 2): PS444083 (Lot 2); PS504903 (Lot 3); PS507889 (Lot 3); PS521280 (Lot 3); PS524526 (Lot 2); PS528102 (Lot 1); PS528109 (Lot 2); PS529447 (Lot 1); PS537446 (Lot 11, 12); PS537735 (Lot 3); PS537736 (Lot 3); PS542747 (Lot 2, 4); PS542775 (Lot 2); PS545105 (Lot 6, 7); PS609541 (Lot 4); PS620058 (Lot 1, 2, 3, 4); PS620061 (Lot 1, 2); PS627017 (Lot 1); PS627026 (Lot 1, 2); PS634279 (Lot 2); PS638559 (Lot 2); PS638595 (Lot 1, 2); PS641873 (Lot 2); PS645444 (Lot 2); PS649357 (Lot 1); PS649566 (Lot 2); PS649357 (Lot 2); PS715748 (Lot 1, 2); TP16308 (Lot 1); TP22414 (Lot 1); TP83292 (Lot 1); TP83866 (Lot 1); TP104088 (Lot 1); TP131498 (Lot 1); TP137281 (Lot 1); TP163253 (Lot 1, 2); TP205618 (Lot 1); TP234836 (Lot 1), TP243315 (Lot 1); TP252867 (Lot 1); TP258133 (Lot 1); TP324407 (Lot 2); TP372897 (Lot 1); TP383300 (Lot 1); TP390766 (Lot 1); TP392147 (Lot 1); TP403012 (Lot 1); TP403752 (Lot 1); TP408664 (Lot 3); TP421853 (Lot 1); TP443469 (Lot 1); TP511963 (Lot 1); TP513655 (Lot 1); TP529879 (Lot 1, 2); TP535414 (Lot 1); TP554986 (Lot1); TP563470 (Lot 1); TP574128 (Lot 1); TP591451 (Lot 1); TP622549 (Lot 1); TP624561 (Lot 1); TP643308 (Lot 1); TP665809 (Lot 2, 3); TP674375 (Lot 1, 2, 3, 4); TP674872 (Lot 1, 2); TP675421 (Lot 1, 2); TP676532 (Lot 1, 2, 3); TP710709 (Lot 1); TP834721 (Lot 1, 2, 3); TP847634 (Lot 1); TP854849 (Lot 1); TP888464 (Lot 3); Parish of Gembrook (Allotment 67, 76, 88, 93A, 122D); Parish of Gembrook (Section G, Allotment 1, 6, 7, 8); Parish of Kooweerup (Section G, Allotment 26A, 29B); Parish of Kooweerup East (Allotment 15, 16, 18); Parish of Kooweerup East (Section B, Allotment 1, 1A, 10, 11A, 12, 13, 14); Parish of Kooweerup East (Section D, Allotment 1, 3, 4, 5, 6, 7, 8, 10, 11, 12, 13, 33, 34); Parish of Kooweerup East (Section M, Allotment 5A, 6A, 7A); Parish of Kooweerup East (Section N, Allotment 4, 9, 20, 21, 25); Parish of Kooweerup East (Section O, Allotment 2, 3, 4, 14, 15, 16, 43, 44, 45, 47, 50, 58, 61, 67, 75, 77, 187); Parish of Moe (Section B, Allotment 1A, 6, 7); Parish of Wandin–Wallock (Section B, Allotment 3).

Notes:

Section 20(1) of the Act provides an offence for a person who causes or permits the movement of any plant, plant product, used package, used equipment or earth material into or from a control area or within a control area or within a specified part of a control area contrary to any prohibition or restriction in an order declaring an area to be a control area if the person knows or may reasonably be expected to know that the place has been declared to be a control area, unless the person is authorised to do so under a permit issued by the Secretary. The maximum penalty for this offence is 60 penalty units in the case of an individual and 300 penalty units in the case of a body corporate.

Section 20(3) of the Act provides that a person who contravenes any prohibition or restriction in an order declaring a place to be a control area, where that person is not liable for the offence in section 20(1) of the Act, is guilty of an offence and is liable to a penalty not exceeding 10 penalty units in the case of an individual and 60 penalty units in the case of a body corporate, unless the person is authorised to do so under a permit issued by the Secretary.

An offence in section 20 does not apply to a person who is acting under a permit issued by the Secretary under section 21 of the Act if the person complies with the conditions of the permit.

Dated 28 July 2015 Responsible Minister HON JAALA PULFORD MP Minister for Agriculture

> YVETTE CARISBROOKE Clerk of the Executive Council

PRICING FOR SPECIAL GAZETTE, PERIODICAL GAZETTE AND VICTORIAN LEGISLATION

Retail price varies according to the number of pages in each Victoria Government Special Gazette, Victoria Government Periodical Gazette and Victorian legislation. The table below sets out the prices that apply.

Price Code	No. of Pages (Including cover and blank pages)	Price*
A	1–16	\$4.00
В	17–32	\$6.00
С	33–48	\$8.20
D	49–96	\$12.90
Е	97–144	\$16.60
F	145–192	\$19.70
G	193–240	\$22.70
Н	241–288	\$24.10
I	289–352	\$27.20
J	353–416	\$31.70
K	417–480	\$36.20
L	481–544	\$42.20
M	545–608	\$48.25
N	609–672	\$53.35
О	673–736	\$60.30
P	737–820	\$66.45
#Q	821–886	\$72.25
#R	887–950	\$77.05
#S	951–1016	\$82.30
#T	1017–1080	\$87.40
#U	1081–1146	\$92.65
#V	1147–1210	\$98.10
#W	1211–1276	\$103.20
#X	1277–1340	\$108.80
#Y	1341–1406	\$113.70

Price Code	No. of Pages (Including cover and blank pages)	Price*
#Z	1407–1470	\$119.05
#ZA	1471–1536	\$124.70
#ZB	1537–1610	\$129.45
#ZC	1611–1666	\$134.90
#ZD	1667–1730	\$140.00
#ZE	1731–1796	\$145.65
#ZF	1797–1860	\$150.90
#ZG	1861–1926	\$155.85
#ZH	1927–1990	\$161.50
#ZI	1991–2056	\$166.60

^{*} All prices include GST

[#] Printed as two volumes

The Victoria Government Gazette is published by Blue Star Print with the authority of the Government Printer for the State of Victoria

© State of Victoria 2015

This publication is copyright. No part may be reproduced by any process except in accordance with the provisions of the Copyright Act.

Address all enquiries to the Government Printer for the State of Victoria
Level 2, 1 Macarthur Street
Melbourne 3002
Victoria Australia

How To Order				
	Retail & Mail Sales	Victoria Government Gazette Level 5, 460 Bourke Street Melbourne 3000		
		PO Box 1957 Melbourne 3001		
		DX 106 Melbourne		
	Telephone	(03) 8523 4601		
FAX	Fax	(03) 9600 0478		
	email	gazette@bluestargroup.com.au		

Recommended Retail Price \$2.10 (includes GST)