

Victoria Government Gazette

No. S 214 Thursday 30 July 2015 By Authority of Victorian Government Printer

Road Management Act 2004

ROAD DECLARATIONS

VicRoads, pursuant to sections 11 and 14 of the **Road Management Act 2004**, upon publication of this notice declares the roads described in the Schedule and on the plans attached.

The effects of these Road Declarations on road names are described in Table 1.

SCHEDULE

ARTERIAL ROAD

- a) Those parts of Bass Highway identified by hatching on the plans numbered GP21309, GP21310, GP21311, GP21312, GP21313, GP21314, and GP21315 are declared as described in the legend in the said plans.
- b) Those parts of Berwick-Cranbourne Road identified by hatching on the plans numbered GP22371, GP22372, GP23004, GP22373 and GP22374 are declared as described in the legend in the said plans.
- c) That part of Epping–Kilmore Road identified by hatching on the plan numbered GP23112 is declared as described in the legend in the said plan.
- d) That part of Western Highway identified by hatching on the plan numbered GP22013 is declared as described in the legend in the said plan.

MUNICIPAL ROAD

- e) Those parts of McKenzie Road, Dwyer Road, Finlay Road and Acton Road identified by hatching on the plans numbered GP21309A, GP21310A, GP21311A and GP21314A are declared as described in the legend in the said plans.
- f) Those parts of Mansfield Street, Reserve Street and Enterprise Avenue identified by hatching on the plans numbered GP22371A, GP22372A and GP22373A are declared as described in the legend in the said plans.
- g) That part of Harvest Home Road identified by hatching on the plan numbered GP23112A is declared as described in the legend in the said plan.

TABLE 1

EFFECTS ON ROAD NAMES

- 1. Names in Column 2 are existing Vicmap Address names, which are unaffected by this notice.
- 2. Names in Column 1 are for VicRoads administrative purposes only and are independent of names in Column 2.
- 3. Names in Column 2 may not apply to the whole length of the road and are for general information only.

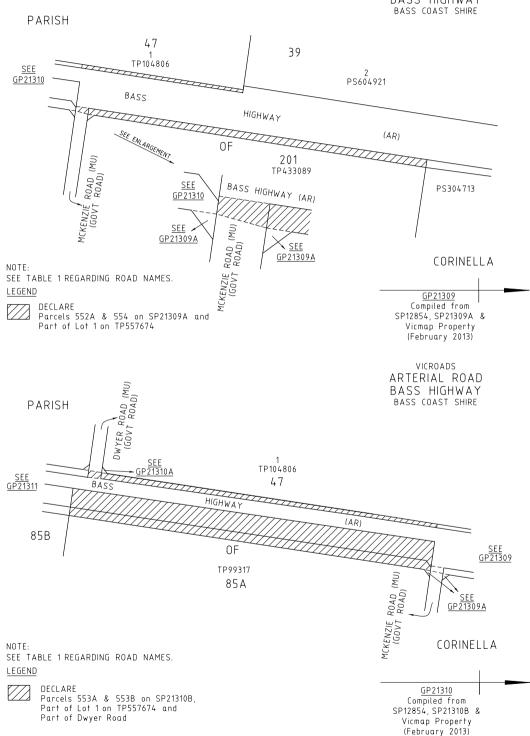
ARTERIAL ROADS

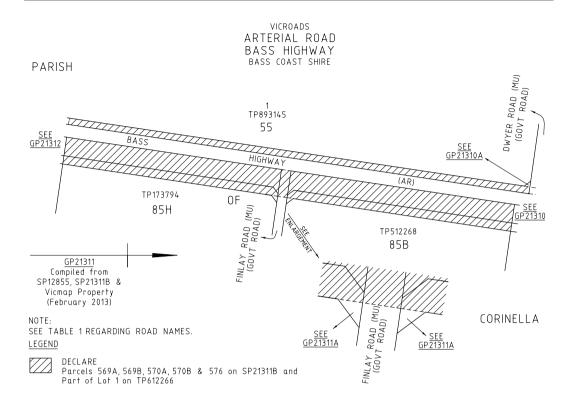
GP Number	VicRoads Administrative Road Name Column 1	Vicmap Address Road Name (for property addressing purposes) Column 2
GP21309 GP21310 GP21311 GP21312 GP21313 GP21314 GP21315	Bass Highway	Bass Highway
GP22371 GP22372 GP23004 GP22373 GP22374	Berwick-Cranbourne Road	Not detailed – Road boundary adjustments only
GP23112	Epping–Kilmore Road	Not detailed – Road boundary adjustments only
GP22013	Western Highway	Western Highway

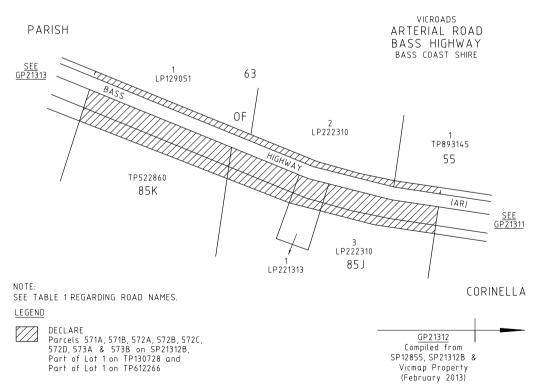
MUNICIPAL ROADS

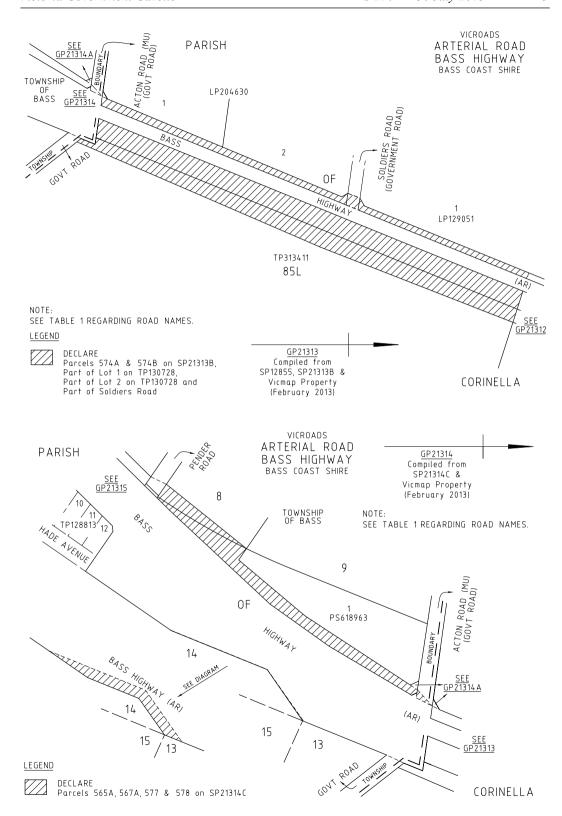
GP Number	VicRoads Administrative Road Name Column 1	Vicmap Address Road Name (for property addressing purposes) Column 2
GP21309A GP21310A GP21311A GP21314A	Not applicable	Not detailed – Road boundary adjustments only
GP22371A GP22372A GP22373A	Not applicable	Not detailed – Road boundary adjustments only
GP23112A	Not applicable	Not detailed – Road boundary adjustments only

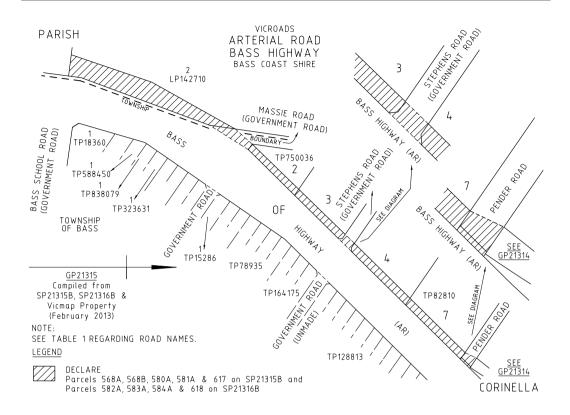
VICROADS ARTERIAL ROAD BASS HIGHWAY



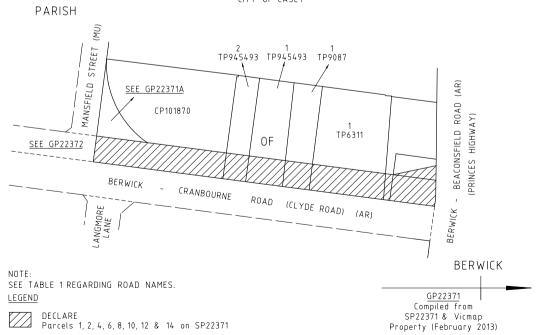




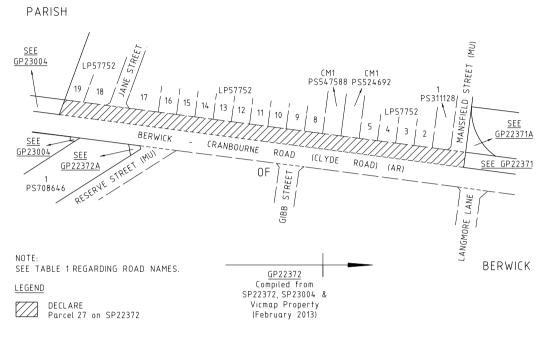


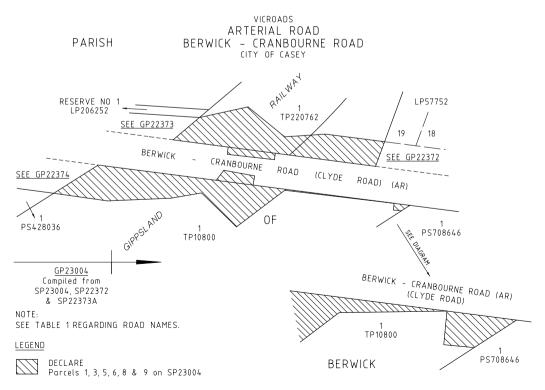


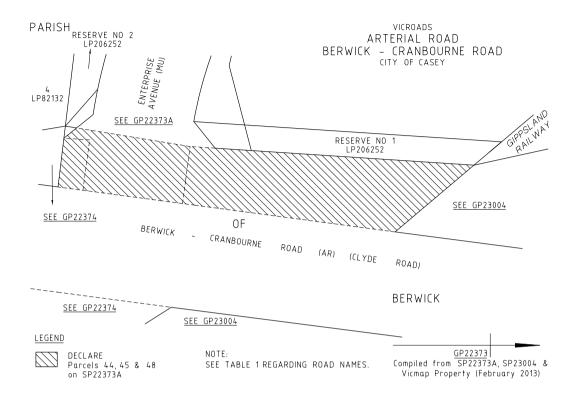
VICROADS ARTERIAL ROAD BERWICK - CRANBOURNE ROAD CITY OF CASEY



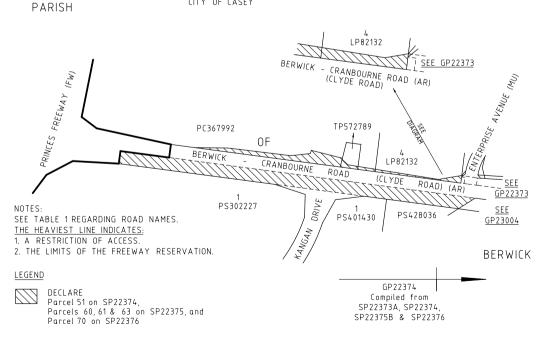
VICROADS ARTERIAL ROAD BERWICK – CRANBOURNE ROAD CITY OF CASEY

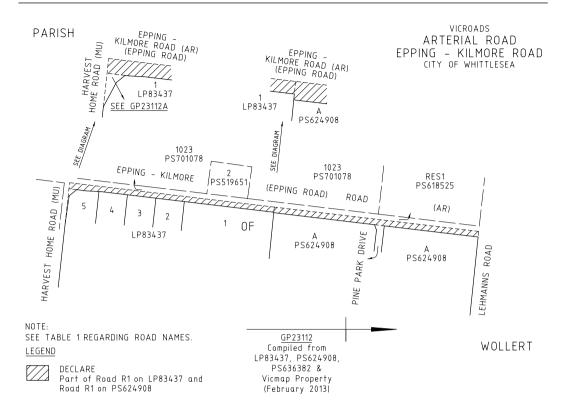


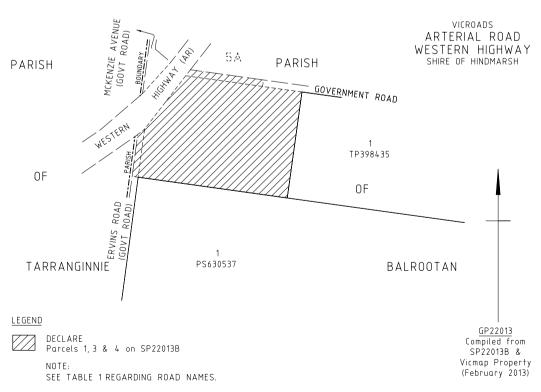


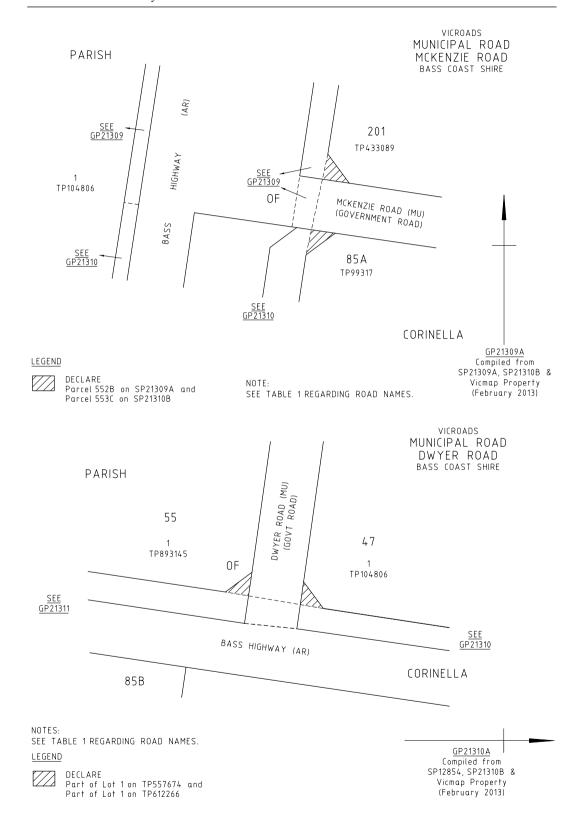


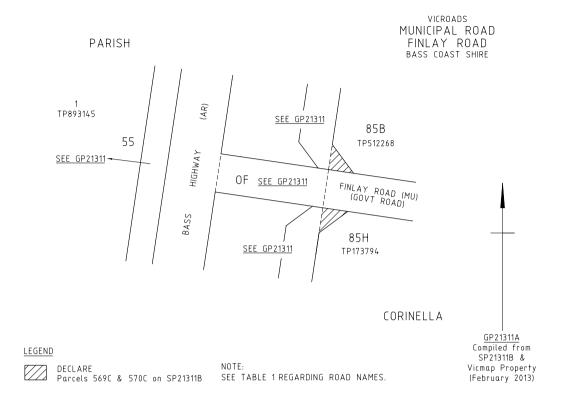
vicroads ARTERIAL ROAD BERWICK – CRANBOURNE ROAD CITY OF CASEY

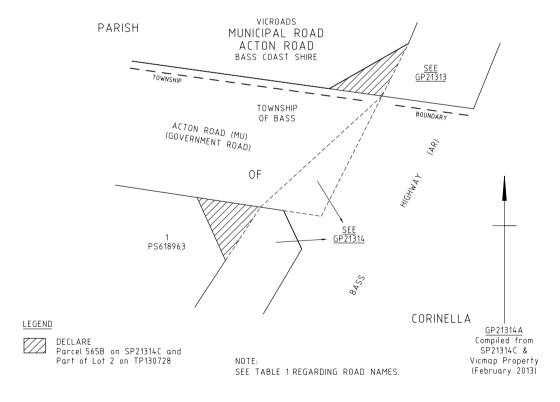




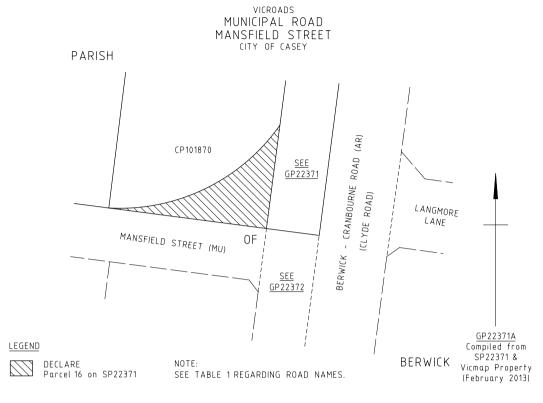


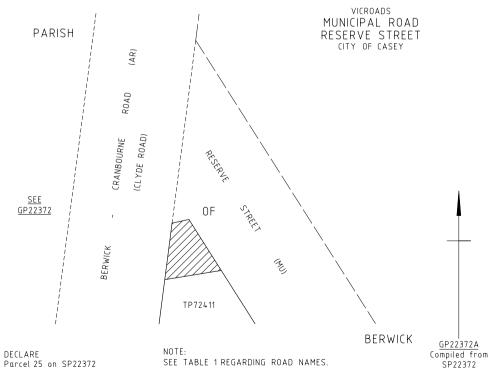


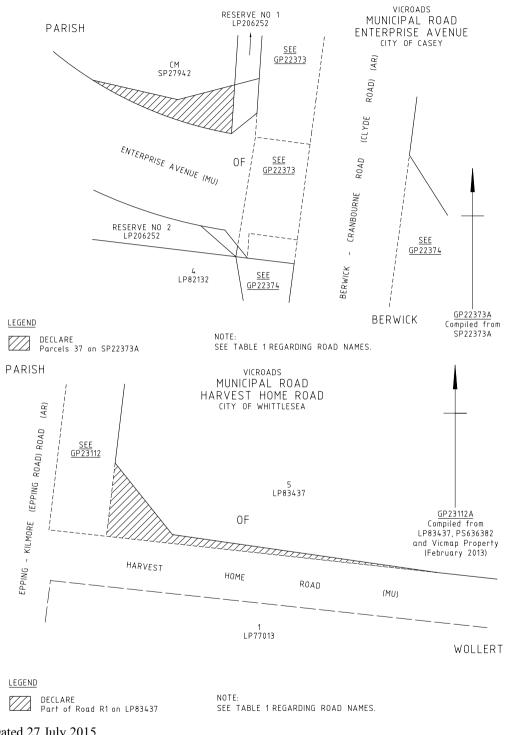




<u>LEGEND</u>







Dated 27 July 2015

PETER TODD Chief Operating Officer VicRoads 14 S

This page was left blank intentionally

This page was left blank intentionally

bluestar * PRINT

The Victoria Government Gazette is published by Blue Star Print with the authority of the Government Printer for the State of Victoria

© State of Victoria 2015

This publication is copyright. No part may be reproduced by any process except in accordance with the provisions of the Copyright Act.

Address all enquiries to the Government Printer for the State of Victoria
Level 2, 1 Macarthur Street
Melbourne 3002
Victoria Australia

How To Order				
	Retail & Mail Sales	Victoria Government Gazette Level 5, 460 Bourke Street Melbourne 3000		
		PO Box 1957 Melbourne 3001		
		DX 106 Melbourne		
	Telephone	(03) 8523 4601		
FAX	Fax	(03) 9600 0478		
	email	gazette@bluestargroup.com.au		