

Victoria Government Gazette

No. S 259 Thursday 10 September 2015 By Authority of Victorian Government Printer

Road Management Act 2004

ROAD DECLARATIONS AND DISCONTINUANCE

ROAD DECLARATIONS

VicRoads, pursuant to sections 11 and 14 of the **Road Management Act 2004**, upon publication of this notice declares or revokes the roads described in Schedule A and on the plans attached.

ROAD DISCONTINUANCE

VicRoads, pursuant to section 12 of the **Road Management Act 2004**, upon publication of this notice discontinues part of the road described in Schedule B and on the plan attached.

The effects of these Road Declarations and Road Discontinuance on road names are described in Table 1

SCHEDULE A

FREEWAY

- a) Those parts of Princes Freeway identified by hatching on the plan numbered GP22808 are revoked as described in the legend in the said plan.
- b) Those parts of West Gate Freeway identified to be within the hatching on the plans numbered GP22569C and GP22569D are declared as described in the legend in the said plans.

ARTERIAL ROAD

- c) Those parts of Normanby Road identified by hatching on the plan numbered GP22569E are declared as described in the legend in the said plan.
- d) That part of Sayers Road identified by hatching on the plan numbered GP23148 is declared as described in the legend in the said plan.
- e) Those parts of Truganina–Seabrook Road identified by hatching on the plans numbered GP23149, GP23150 and GP22808A are declared as described in the legend in the said plans.
- f) That part of Yarra Boulevard identified by hatching on the plan numbered GP23257 is revoked as described in the legend in the said plan.

MUNICIPAL ROAD

- g) Those parts of Altair Street and Woodbury Street identified by hatching on the plan numbered GP21718 are declared as described in the legend in the said plan.
- h) Those parts of Ashcroft Avenue, Road and Williams Landing Boulevard identified by hatching on the plan numbered GP23151 are declared as described in the legend in the said plan.

SCHEDULE B

ARTERIAL ROAD

a) That part of Yarra Boulevard identified by hatching on the plan numbered GP23257 is discontinued as described in the legend in the said plan.

TABLE 1

EFFECTS ON ROAD NAMES

- 1. Names in Column 2 are existing Vicmap Address names, which are unaffected by this notice.
- 2. Names in Column 1 are for VicRoads administrative purposes only and are independent of names in Column 2.
- 3. Names in Column 2 may not apply to the whole length of the road and are for general information only.

FREEWAYS

GP Number	VicRoads Administrative Road Name Column 1	Vicmap Address Road Name (for property addressing purposes) Column 2
GP22808	Princes Freeway Note: Former administrative name ceases	Not Applicable
	where revoked.	
GP22569C GP22569D	West Gate Freeway	Not Applicable

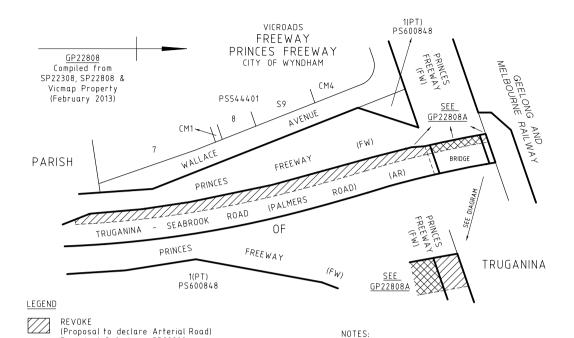
ARTERIAL ROADS

GP Number	VicRoads Administrative Road Name Column 1	Vicmap Address Road Name (for property addressing purposes) Column 2
GP23149 GP23150 GP22808A	Truganina-Seabrook Road	Palmers Road
GP22569E	Normanby Road	Not detailed – Road boundary adjustment only.
GP23148	Sayers Road	Not detailed – Road boundary adjustment only.
GP23257	Yarra Boulevard Note: Former administrative name ceases where revoked.	Yarra Boulevard

MUNICIPAL ROADS

GP Number	VicRoads Administrative Road Name Column 1	Vicmap Address Road Name (for property addressing purposes) Column 2
GP21718	Not Applicable	Altair Street Woodbury Street
GP23151	Not Applicable	Ashcroft Avenue Williams Landing Boulevard

S 259



REVOKE STRATUM OVER FREEWAY (Proposal to declare Arterial Road stratum over Freeway)
Parcel 2 on SP22808

Parcels 1, 3 & 4 on SP22808

VICROADS

FREEWAY

WEST GATE FREEWAY

CITY OF MELBOURNE AND

CITY OF PORT PHILLIP

SEE TABLE 1 REGARDING ROAD NAMES. INDIVIDUAL PARCELS HAVE NOT BEEN SHOWN ON THIS PLAN. PARCELS ARE WITHIN HATCHED AREA. THE HEAVIEST LINE INDICATES: 1. A RESTRICTION OF ACCESS. CITY OF MELBOURNE 2212

SEE TABLE 1 REGARDING ROAD NAMES. THE HEAVIEST LINE INDICATES:

A RESTRICTION OF ACCESS.
 THE LIMITS OF THE FREEWAY RESERVATION.

2. THE LIMITS OF THE FREEWAY RESERVATION. S. Karana PARISH WEST GATE FREEWAY (FW) MONT MUNICIPAL BOUNDARY SEE GP22569D 1(PT) PS618949 93A(PT) CITY OF PORT PHILLIP STREET ROAD) 1030 0F 4(PT) LEGEND SP29139 1(PT) (000 / PS302334 Parcels 301G, 301H, 301L, 3010, 301P & 305 on SP22569 DECLARE VARIOUS STRATA Parcels 301A, 301B, 301F, 301J, 301M, 301R, 301V, 301W, 301X, 301Y, 301Z, 304A, 304B, 304C & 304D on SP22569 GP22569C Compiled from SP17360A & MELBOURNE SOUTH SP22569

NOTES:

INDIVIDUAL PARCELS HAVE NOT BEEN SHOWN ON THIS PLAN.

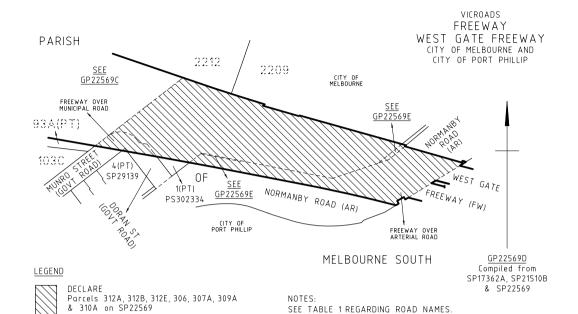
SP21510B

PARCELS ARE WITHIN HATCHED AREA. THE HEAVIEST LINE INDICATES: 1. A RESTRICTION OF ACCESS.

2. THE LIMITS OF THE FREEWAY RESERVATION.

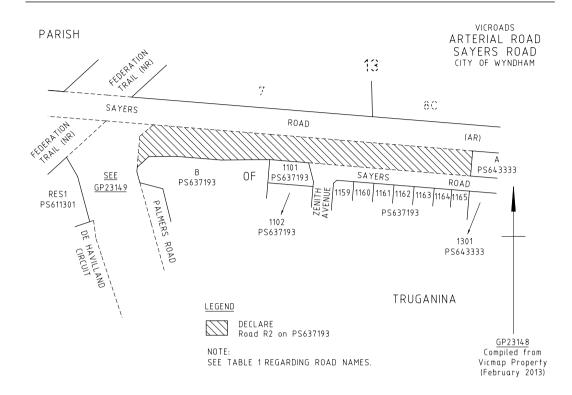
DECLARE VARIOUS STRATA Parcels 306A, 308A, 308C, 308F, 308G, 308I, 308K, 308L, 308M, 311B, 311D, 312F, 312G, 312J, 312L, 312M, 312O, 312P, 312Q & 312R on SP22569 and

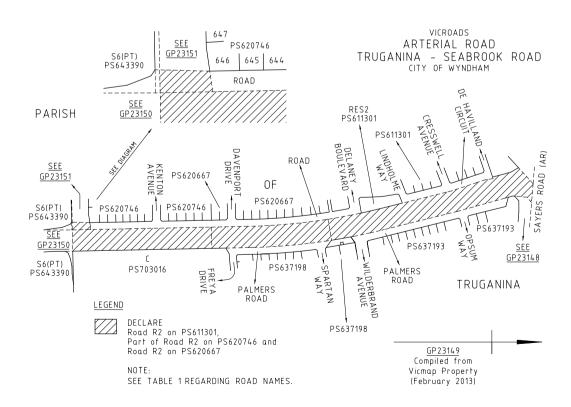
Parcels 260A & 260E on SP21510B



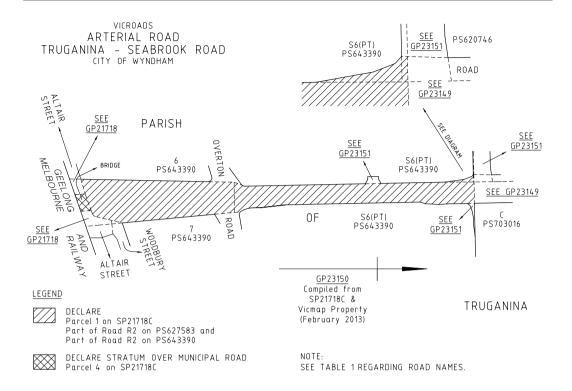
VICROADS SEE ARTERIAL ROAD NORMANBY ROAD MUNICIPAL GP22569D CITY OF MELBOURNE AND -- BOUNDARY CITY OF PORT PHILLIP NORMANBY ROAD (AR) HORMANBY 2209 PARISH ROAD MUNICIPAL SEE CITY OF MELBOURNE GP22569D ARTERIAL ROAD < 1(PT) UNDER FREEWAY WEST GATEPS302334 BOUNDARY OORN NORMANBY FREEWAY (FW) ROAD (AR) 0F CITY OF PORT PHILLIP LEGEND DECLARE VARIOUS STRATA MELBOURNE SOUTH Parcel 260D on SP21510B and Parcel 312D on SP22569 NOTES: SEE TABLE 1 REGARDING ROAD NAMES. GP22569E THE HEAVIEST LINE INDICATES: Compiled from 1. A RESTRICTION OF ACCESS. SP22569 & 2. THE LIMITS OF THE FREEWAY RESERVATION.

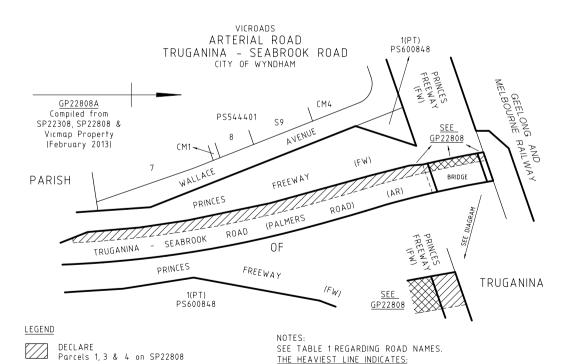
S 259





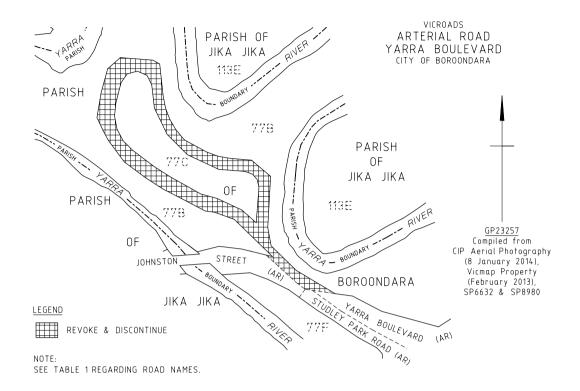
DECLARE STRATUM OVER FREEWAY Parcel 2 on SP22808

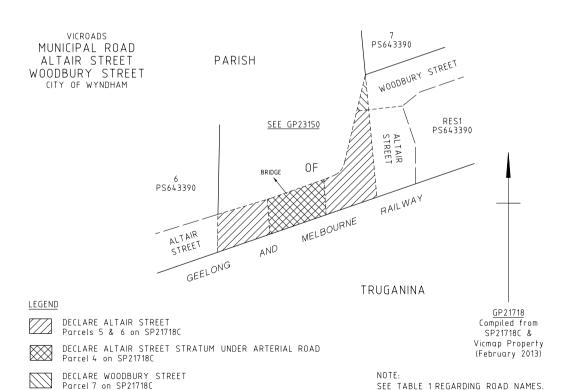


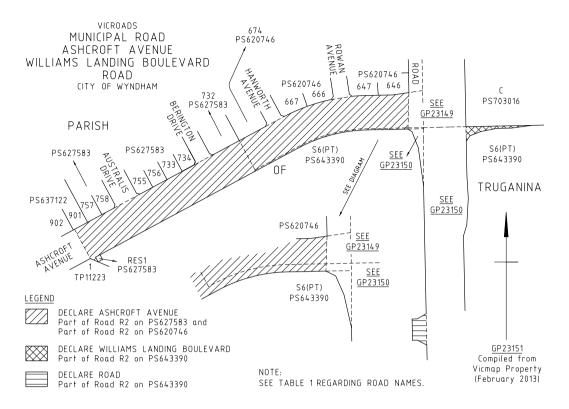


1. A RESTRICTION OF ACCESS.

2. THE LIMITS OF THE FREEWAY RESERVATION.







Dated 20 August 2015

PETER TODD Chief Operating Officer VicRoads

This page was left blank intentionally

This page was left blank intentionally

This page was left blank intentionally

bluestar***PRINT

The Victoria Government Gazette is published by Blue Star Print with the authority of the Government Printer for the State of Victoria

© State of Victoria 2015

This publication is copyright. No part may be reproduced by any process except in accordance with the provisions of the Copyright Act.

Address all enquiries to the Government Printer for the State of Victoria
Level 2, 1 Macarthur Street
Melbourne 3002
Victoria Australia

How To Order				
	Retail & Mail Sales	Victoria Government Gazette Level 5, 460 Bourke Street Melbourne 3000		
		PO Box 1957 Melbourne 3001		
		DX 106 Melbourne		
	Telephone	(03) 8523 4601		
FAX	Fax	(03) 9600 0478		
	email	gazette@bluestargroup.com.au		