

Victoria Government Gazette

No. S 260 Thursday 10 September 2015 By Authority of Victorian Government Printer

Road Management Act 2004

ROAD DECLARATIONS AND DISCONTINUANCE

ROAD DECLARATIONS

VicRoads, pursuant to sections 11 and 14 of the **Road Management Act 2004**, upon publication of this notice revokes and declares the roads described in Schedule A and on the plans attached. VicRoads also authorises the access points described in Schedule C and on the plans attached.

ROAD DISCONTINUANCE

VicRoads, pursuant to section 12 of the **Road Management Act 2004**, upon publication of this notice discontinues the part of the road described in Schedule B and on the plan attached.

The effects of these Road Declarations and Road Discontinuances on road names are described in Table 1.

SCHEDULE A

FREEWAY

a) Those parts of Princes Freeway identified by hatching on the plans numbered GP22819, GP22821, GP22822, GP22823, GP22824 and GP22826 are declared or revoked as described in the legend in the said plans.

ARTERIAL ROAD

- b) Those parts of Corio-Waurn Ponds Road identified by hatching on the plans numbered GP22819A, GP22821A, and GP22822A are declared or renamed as described in the legend in the said plans.
- c) Those parts of Princes Highway identified by hatching on the plan numbered GP22822A are revoked as described in the legend in the said plan.
- d) Those parts of Anglesea Road identified by hatching on the plans numbered GP22824A and GP22827 are revoked as described in the legend in the said plans.

MUNICIPAL ROAD

- e) That part of Pigdon Road identified by hatching on the plan numbered GP22820 is declared as described in the legend in the said plan.
- f) Those parts of Ghazeepore Road identified by hatching on the plan numbered GP22822B are declared as described in the legend in the said plan.
- g) That part of Eden Court identified by hatching on the plan numbered GP22822B is declared as described in the legend in the said plan.
- h) Those parts of Paget Road identified by hatching on the plans numbered GP22824B and GP22827A are declared as described in the legend in the said plans.

SCHEDULE B

FREEWAY

a) That part of Princes Freeway identified by hatching on the plan numbered GP22819 is discontinued as described in the legend in the said plan.

SCHEDULE C

Plan No. (Identifier)	Purpose of Access Point	Authorised Users
GP22823 (AA1)	School Pedestrian Access Point	School Pedestrians
GP21280 (AA23)	Water Utility Access Point	Water Utility Only

The access points are authorised for the time being only and VicRoads may withdraw the authorisation at any time it so desires.

TABLE 1

EFFECTS ON ROAD NAMES

- 1. Names in Column 2 are existing Vicmap Address names, which are unaffected by this notice.
- 2. Names in Column 1 are for VicRoads administrative purposes only and are independent of names in Column 2.
- 3. Names in Column 2 may not apply to the whole length of the road and are for general information only.

FREEWAYS

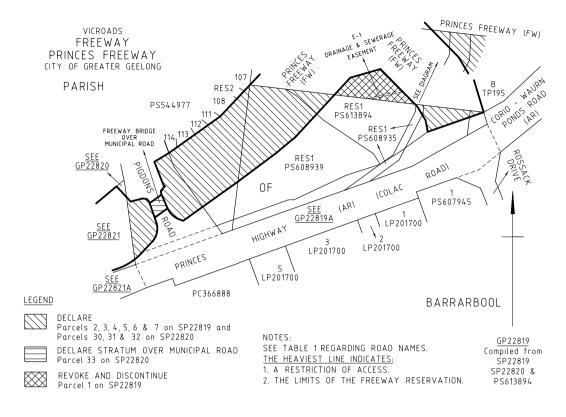
GP Number	VicRoads Administrative Road Name Column 1	Vicmap Address Road Name (for property addressing purposes) Column 2
GP22819 GP22821 GP22822 GP22823 GP22824 GP22826 GP21280	Princes Freeway Note: VicRoads admin road name (Princes Freeway) ceases where revoked	Not Applicable

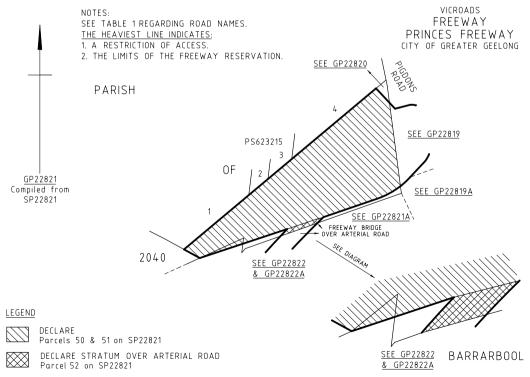
ARTERIAL ROADS

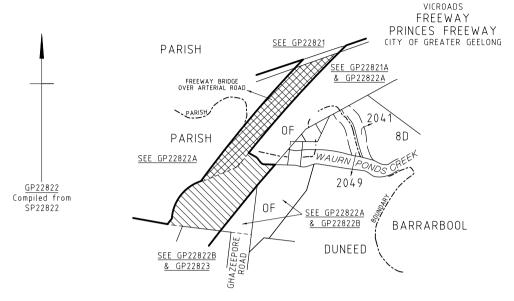
GP Number	VicRoads Administrative Road Name Column 1	Vicmap Address Road Name (for property addressing purposes) Column 2
GP22819A GP22821A GP22822A	Corio-Waurn Ponds Road	Not detailed – Road boundary adjustments only
GP22822A	Princes Highway Note: VicRoads admin road name (Princes Freeway) ceases where revoked	Not Applicable
GP22824A GP22827	Angelsea Road Note: VicRoads admin road name (Princes Freeway) ceases where revoked	Not Applicable

MUNICIPAL ROADS

GP Number	VicRoads Administrative Road Name Column 1	Vicmap Address Road Name (for property addressing purposes) Column 2
GP22820	Not applicable	Not detailed – Road boundary adjustments only
GP22822B	Not applicable	Ghazeepore Road
GP22822B	Not applicable	Not detailed – Road boundary adjustments only
GP22824B GP22827A	Not applicable	Paget Road







LEGEND

DECLARE
Parcel 71 on SP22822

DECLARE STRATUM OVER ARTERIAL ROAD
Parcel 70 on SP22822

NOTES:
SEE TABLE 1 REGARDING ROAD NAMES.

THE HEAVIEST LINE INDICATES:
1. A RESTRICTION OF ACCESS.
2. THE LIMITS OF THE FREEWAY RESERVATION.

VICROADS

DUNEED

FREEWAY PRINCES FREEWAY PARISH CITY OF GREATER GEELONG PRINCES HIGHWAY (AR) WAURN PONDS DRIVE) SEE GP22822 & GP22822A ROAD OF PS449177 EDEN (AA1 COUPT GP22823 Compiled from 1 (PT) PS629336 SP22823

SEE GP22824

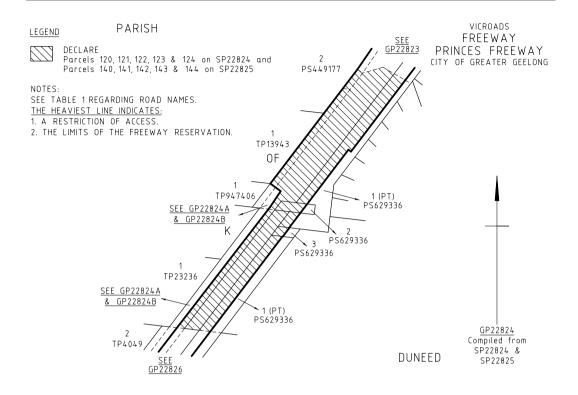
LEGEND

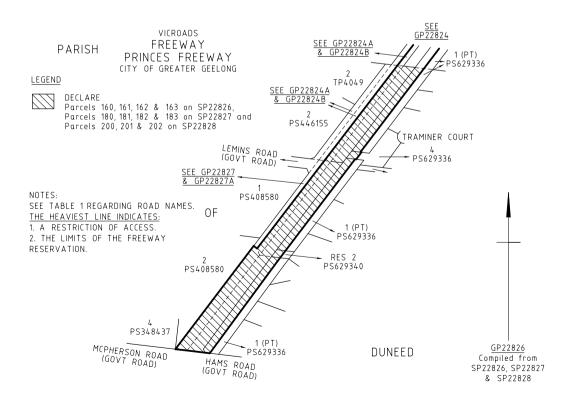
DECLARE Parcels 100, 101, 102, 103 & 104 on SP22823

(AA1) INDICATES AUTHORISED SCHOOL PEDESTRIAN ACCESS POINT

NOTES:
SEE TABLE 1 REGARDING ROAD NAMES.

THE HEAVIEST LINE INDICATES:
1. A RESTRICTION OF ACCESS.
2. THE LIMITS OF THE FREEWAY RESERVATION.

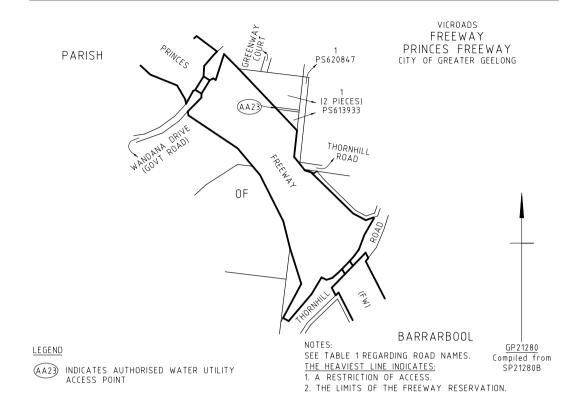




GP22819A

Compiled from SP22819 &

SP22820



CORIO - WAURN PONDS ROAD PARISH CITY OF GREATER GEELONG PRINCES FREEWAY LEGEND (FW) WAURH DECLARE KARI ORO ROLA ROAD Parcels 9, 10, 11 & 12 on SP22819 and Parcels 35 & 36 on SP22820 SEE TP195 GP22819 RENAME RES1 (Formerly Princes Highway) (Renamed for VicRoads administrative purposes only) Parcel 8 on SP22819 and Parcel 34 on SP22820 PS608935 RES1 PS613894 0F ROSSACK RES1 PS608939 PS544977 SEE PS607945 ROAD GP22819 \ LP201700 SEE GP22821 LP201700 3 LP201700 LP201700 SEE GP22821A PC366888 BARRARBOOL NOTES:

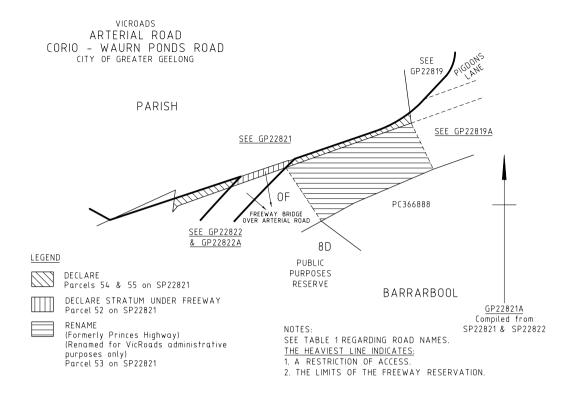
SEE TABLE 1 REGARDING ROAD NAMES.

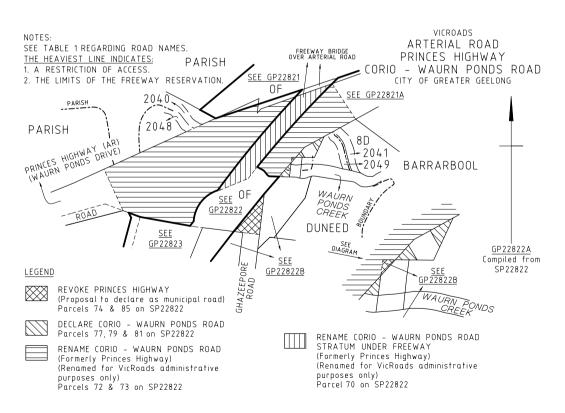
2. THE LIMITS OF THE FREEWAY RESERVATION.

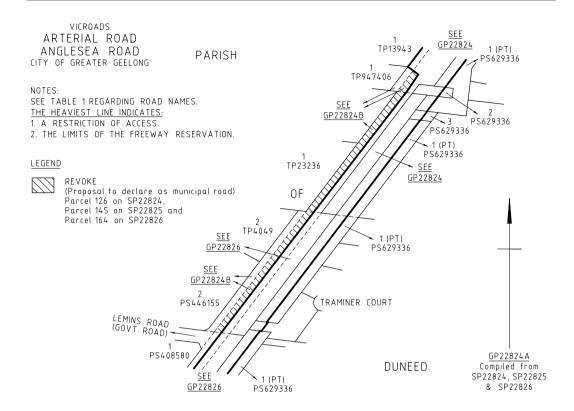
THE HEAVIEST LINE INDICATES:

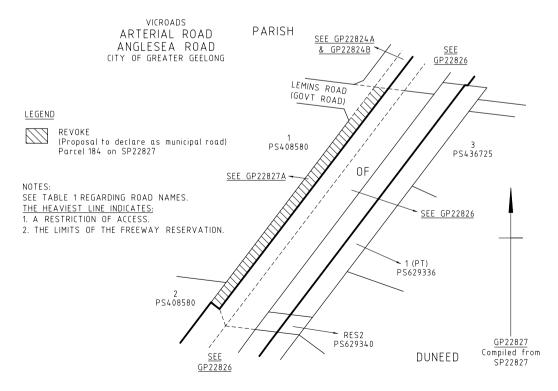
1. A RESTRICTION OF ACCESS.

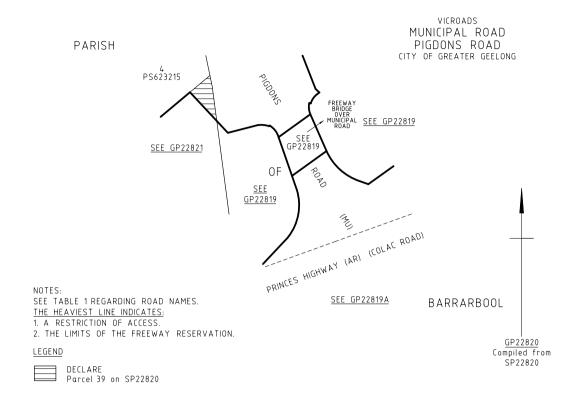
VICROADS ARTERIAL ROAD

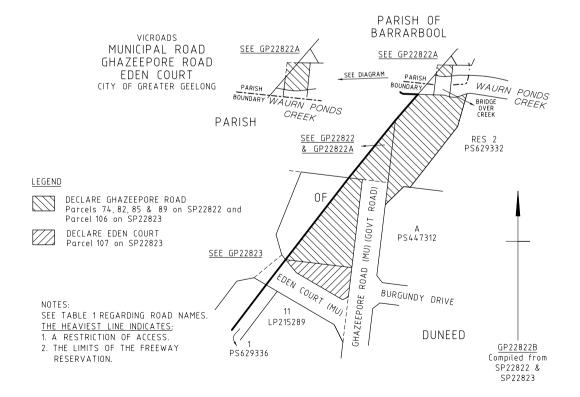


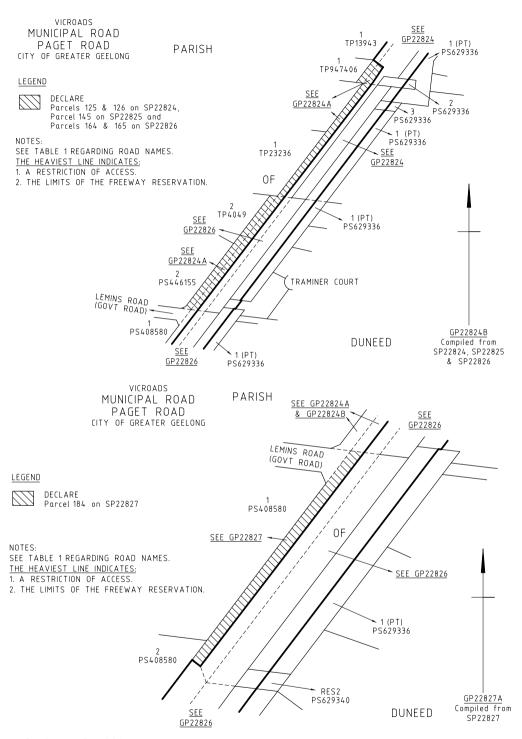












Dated 7 September 2015

PETER TODD Chief Operating Officer VicRoads

bluestar***PRINT

The Victoria Government Gazette is published by Blue Star Print with the authority of the Government Printer for the State of Victoria

© State of Victoria 2015

This publication is copyright. No part may be reproduced by any process except in accordance with the provisions of the Copyright Act.

Address all enquiries to the Government Printer for the State of Victoria Level 2, 1 Macarthur Street Melbourne 3002 Victoria Australia

How To Order				
Retail & Mail Sales		Victoria Government Gazette Level 5, 460 Bourke Street Melbourne 3000		
		PO Box 1957 Melbourne 3001		
		DX 106 Melbourne		
	Telephone	(03) 8523 4601		
FAX	Fax	(03) 9600 0478		
	email	gazette@bluestargroup.com.au		