

Victoria Government Gazette

By Authority of Victorian Government Printer

No. G 46 Thursday 17 November 2016

www.gazette.vic.gov.au

Tragear & Harris Lawyers

TABLE OF PROVISIONS				
Private Advertisements Land Act 1958 – Royal Melbourne	2007	Government and Outer Budget Sector Agencies Notices	2909	
Institute of Technology	2906	Orders in Council	2940	
Dissolution of Partnership Michael Sam Rozen, PISAG Investments Pty Ltd, Inquest Pty Ltd, Stirling Willows Pty Ltd, Stephen Hall, Victor Kalff, and Susan Frances Kalff 2906 Urban Wines Australia 2906		Crown Land (Reserves);		
Estates of Deceased Persons				
A. B. Natoli Pty	2906			
Arthur J. Dines & Co.	2906			
Behan Legal	2906			
De Marco Lawyers	2906			
Donald & Ryan Lawyers	2907			
Dwyer Mahon & Robertson	2907			
Equity Trustees Wealth Services Ltd	2907			
Featherby's Lawyers	2907			
Garden & Green Lawyers	2907			
Marsh & Maher	2907			
Pearce Webster Dugdales	2908			
Russell Kennedy	2908			
Sandhurst Trustees Limited	2908			
Taylor & Whitty	2908			
Tolhurst Druce & Emmerson	2908			

Advertisers Please Note

2908

As from 17 November 2016

The last Special Gazette was No. 352 dated 15 November 2016.

The last Periodical Gazette was No. 1 dated 18 May 2016.

How To Submit Copy

- See our webpage www.gazette.vic.gov.au
- or contact our office on 8523 4601 between 8.30 am and 5.30 pm Monday to Friday

GENERAL GAZETTE G52/16 THURSDAY 29 DECEMBER 2016

Please Note:

The final Victoria Government Gazette (General) for 2016 (G52/16) will be published on **Thursday 29 December 2016**.

Copy deadlines:

Private Advertisements 9.30 am on Wednesday 21 December 2016

Government and Outer

Budget Sector Agencies Notices 9.30 am on Wednesday 21 December 2016

Office Hours:

The Victoria Government Gazette Office is open during normal office hours over the holiday period, i.e. 8.30 am to 5.30 pm Monday to Friday, excluding public holidays.

Where urgent gazettal is required after hours, arrangements should be made with the Government Gazette Officer on 0419 327 321.

JENNY NOAKES Government Gazette Officer

FIRST GENERAL GAZETTE FOR 2017 THURSDAY 5 JANUARY 2017

Please Note:

The first Victoria Government Gazette (General) for 2017 (G1/17) will be published on **Thursday 5 January 2017**.

Copy deadlines:

Private Advertisements 9.30 am on Friday 30 December 2016

Government and Outer

Budget Sector Agencies Notices 9.30 am on Tuesday 3 January 2017

Office Hours:

The Victoria Government Gazette Office is open during normal office hours over the holiday period, i.e. 8.30 am to 5.30 pm Monday to Friday, excluding public holidays.

Where urgent gazettal is required after hours, arrangements should be made with the Government Gazette Officer on 0419 327 321.

JENNY NOAKES Government Gazette Officer

PRIVATE ADVERTISEMENTS

Land Act 1958

Notice is hereby given that Royal Melbourne Institute of Technology has applied to lease, pursuant to section 134A of the **Land Act** 1958 for a term of fifty (50) years, Crown land abutting Allotments 2201, 2202 and 2203, Parish of Melbourne North, Township of Melbourne, containing 373 square metres (more or less) as sites for 'strata air rights over Government Road associated with an adjoining education facility'.

NOTICE OF DISSOLUTION OF PARTNERSHIP

Take notice that in accordance with section 41 of the **Partnership Act 1958** that partnership existing between Michael Sam Rozen and PISAG Investments Pty Ltd and Inquest Pty Ltd and Stirling Willows Pty Ltd and Stephen Hall and Victor Kalff and Susan Frances Kalff ('the partnership'), which commenced by deed of agreement dated 12 March 2002 (known informally as the Sunday Morning Syndicate), was dissolved on 12 May 2016. Accountants for the partnership are Elias, Rosenberg Pty Ltd of Suite 5A, 307–313 Wattletree Road, Malvern East 3145.

DISSOLUTION OF PARTNERSHIP

Pursuant to section 41 of the **Partnership Act 1958** notice is hereby given that the partnership between M. Froude and S. Thornton, trading as Urban Wines Australia, ABN 29 781 765 645, has been dissolved with effect on 30 June 2016.

Re: ELIZABETH MAUD WHITEHEAD, late of 11 McGregor Road, Pakenham, Victoria 3810, gentlewoman, deceased.

Creditors, next-of-kin and others having claims in respect of the estate of the deceased, who died on 16 July 2016, are required by the trustee, Christine Burgess, to send particulars to the trustee, care of the undermentioned solicitors, by a date not later than two months from the date of publication hereof, after which date the trustee may convey or distribute the assets, having regard only to the claims of which she has notice.

A. B. NATOLI PTY, solicitors, 24 Cotham Road, Kew 3101.

MERVYN JAMES KENNARD, deceased, late of 34 Aminya Crescent, Yallambie, in the State of Victoria, pensioner, deceased.

Creditors, next-of-kin and others having claims in respect of the estate of the deceased, who died on 25 June 2016, are required by the executors, Paul Ross Kennard and Mark Lee Kennard, care of Arthur J. Dines & Co., solicitors, 2 Enterprise Drive, Bundoora, in the said State, to send particulars to them by 17 January 2017, after which date the executors may convey or distribute the assets, having regards only to claims to which they have notice.

Dated 8 November 2016

ARTHUR J. DINES & CO., solicitors, 2 Enterprise Drive, Bundoora 3083.

IOLANDA LORENZI, late of 970 Plenty Road, South Morang, in the State of Victoria, pensioner, deceased.

Creditors, next-of-kin and others having claims in respect of the estate of the deceased, who died on 16 July 2016, are required by the executors, Roberta Josevski and Eligio Lorenzi, care of Arthur J. Dines & Co., solicitors, 2 Enterprise Drive, Bundoora, in the said State, to send particulars to them by 16 January 2017, after which date the executors may convey or distribute the assets, having regards only to claims to which they have notice.

Dated 17 November 2016
ARTHUR J. DINES & CO., solicitors
2 Enterprise Drive. Bundoora 3083.

Creditors, next-of-kin and others having claims on the estate of Susan Yardney, who died on 27 April 2016, must send particulars of their claims to Michael Yardney and Lorraine White, the executors, at Behan Legal by 17 January 2017, after which date the executors may convey or distribute assets, having regard only to claims of which they have notice.

BEHAN LEGAL, lawyers, PO Box 745, Port Melbourne, Victoria 3207.

Re: JOHN EDWARD O'SHANNESSY, late of 24 Salisbury Street, Glenroy, Victoria, retired, deceased.

Creditors, next-of-kin and others having claims in respect of the estate of the deceased, who died on 7 May 2016, are required by the trustee, Jason O'Shannessy, to send particulars to the trustee, care of the undermentioned solicitors, within 60 days from the publication hereof, after which date the trustee may convey or distribute the assets, having regard only to the claims of which the trustee has notice.

DE MARCO LAWYERS, 794A Pascoe Vale Road, Glenroy 3046.

Re: DIMITRIOS TSALOUMAS, deceased.

Creditors, next-of-kin and others having claims in respect of the estate of DIMITRIOS TSALOUMAS, late of Leros, Prefecture of Dodacenese, Greece, and formerly of 72 Glenhuntly Road, Elwood, Victoria, public service pensioner, deceased, who died on 3 February 2016, are required by the executor to send particulars of their claim to him, care of the undermentioned solicitors, by 7 May 2017, after which date the said executor will distribute the assets of the deceased, having regard only to the claims of which he then shall have notice.

DONALD & RYAN LAWYERS, solicitors, 304 High Street, Kew 3101.

Re: Estate of ILMA MAVIS TWENTYMAN, deceased.

Creditors, next-of-kin or others having claims in respect of the estate of ILMA MAVIS TWENTYMAN, late of Ballan Nursing Home, 33 Cowie Street, Ballan, in the State of Victoria, retired, deceased, who died on 4 July 2016, are to send particulars of their claim to the executor, care of the undermentioned legal practitioners, by 9 January 2017, after which the executor will distribute the assets, having regard only to the claims of which they then have notice.

DWYER MAHON & ROBERTSON, legal practitioners, Beveridge Dome, 194–208 Beveridge Street, Swan Hill 3585.

NOTICE OF CLAIMANTS UNDER TRUSTEE ACT 1958

(SECTION 33 NOTICE)

Notice to Claimants

ELIZABETH MAY RUSSELL, late of 49 Berkeley Street, Hawthorn, Victoria, school teacher, deceased.

Creditors, next-of-kin and others having claims in respect of the estate of the deceased, who died on 8 July 2016, are required by the trustee, Equity Trustees Wealth Services Limited of 2/575 Bourke Street, Melbourne, Victoria, to send particulars to the trustee by 17 January 2017, after which date the trustee may convey or distribute the assets, having regard only to the claims of which the trustee has notice.

EQUITY TRUSTEES WEALTH SERVICES LTD,

2/575 Bourke Street, Melbourne, Victoria 3000.

Re: JAMES NEILSON BRUNTON, deceased

Creditors, next-of-kin and others having claims in respect of the estate of the deceased, who died on 9 September 2016, are required by the trustees, Ruth Faig-Hardie and Stuart Neilson Brunton, care of Featherby's Lawyers of 14 Ninth Avenue, Rosebud, Victoria, to send particulars to the trustee by 18 January 2017, after which date the trustee may convey or distribute the assets, having regard only to the claims of which the trustee has notice.

FEATHERBY'S LAWYERS, solicitors, 14 Ninth Avenue, Rosebud 3939.

ERIC HENRY McCARROLL, late of Swan Hill, Victoria, deceased.

Creditors, next-of-kin and others having claims in respect of the estate of the deceased, who died on 16 June 2016, are required by Kay Ellen McCarroll, Lawrence James Hocking and Jennifer Margaret McKenzie, the executors of the Will of the deceased, to send particulars of their claims to them, care of the undermentioned solicitor, within 60 days from the date of publication of this notice, after which date the executors may convey or distribute the assets, having regard only to the claims of which they then have notice.

GARDEN & GREEN LAWYERS, 4 McCallum Street, Swan Hill, Victoria 3585.

HAZEL PHELAN, formerly of Condominium 203, The Village Paas Place, Williamstown, Victoria, but late of 44 High Street, Maryborough, Victoria, home duties, deceased.

Creditors, next-of-kin and others having claims in respect of the estate of the abovenamed deceased, who died on 13 July 2016, are required by the executors, Murray Alexander Anson and Pamela Ann Dingle, to send particulars to them, care of Marsh & Maher of 2/100 Wellington Parade, East Melbourne, by 19 January 2017, after which date the executors intend to convey or distribute the assets of the estate, having regard only to the claims of which the executors may have notice.

MARSH & MAHER, solicitors, 2/100 Wellington Parade, East Melbourne 3002.

Re: LYNNETTE ROCHELLE SCHIFTAN, deceased.

Creditors, next-of-kin and others having claims in respect of the estate of the deceased, who died on 28 August 2016, are required by the executor, David Henry Sonenberg, care of Pearce Webster Dugdales of Level 4, 379 Collins Street, Melbourne, Victoria, to send particulars to the executor by 19 January 2017, after which date the executor may convey or distribute the assets, having regard only to the claims of which he then has notice.

PEARCE WEBSTER DUGDALES, lawyers, Level 4, 379 Collins Street, Melbourne 3000.

Re: JOHN MICHAEL STEPHEN THIRSK, deceased, late of 3 Hogans Lane, Musk Vale, journalist.

Creditors, next-of-kin and others having claims in respect of the estate of the deceased, who died on 9 March 2016, are required by the trustee, Paul John Gregory, to send particulars to the trustee, care of the solicitors named below, by 16 January 2017, after which date the trustee may convey or distribute the assets, having regard only to the claims of which the trustee has notice.

RUSSELL KENNEDY, solicitors, Level 12, 469 La Trobe Street, Melbourne 3000.

Re: DOROTHY MARGARET BURKE, late of Heathcote Health, 39 Hospital Street, Heathcote, farmer, deceased.

Creditors, next-of-kin and others having claims in respect of the estate of the deceased, who died on 21 September 2016, are required by the trustee, Sandhurst Trustees Limited ACN 004 030 737 of 18 View Street, Bendigo, Victoria,

to send particulars to the trustee by 31 January 2017, after which date the trustee may convey or distribute the assets, having regard only to the claims of which the trustee then has notice.

SANDHURST TRUSTEES LIMITED, 18 View Street, Bendigo 3550.

Re: DEIDRE ANNE FELTHAM, deceased.

Creditors, next-of-kin and others having claims in respect of the estate of the deceased, who died on 5 June 2016, are required by the trustee, Steven Lyndsay Feltham, care of 108 Belmore Street, Yarrawonga, Victoria, to send particulars of their claims to the trustee by 16 January 2017, after which date the trustee may convey or distribute the assets, having regard only to the claims of which the trustee has notice.

TAYLOR & WHITTY, solicitors, 108 Belmore Street, Yarrawonga, Victoria 3730.

GEORGE SPITZER late of 7 Stella Close, East Killara, New South Wales, retired accountant, deceased.

Creditors, next-of-kin and others having claims against the estate of the deceased, who died on 14 July 2016, are required to send particulars of their claims to the executors, John Charles Spitzer, Karen Jacqueline Falk and Gregory Thomas Ganz, care of Tolhurst Druce & Emmerson Lawyers, by 20 January 2017, after which date they will distribute the assets having regard only to the claims of which they then have notice.

TOLHURST DRUCE & EMMERSON, lawyers, Level 3, 520 Bourke Street Melbourne, 3000.

Re: GERALD DEVINE, late of Clarinda Manor, 21–25 Inverness Street, Clarinda, Victoria 3169, retired, deceased.

Creditors, next-of-kin and others having claims in respect of the estate of the deceased, who died on 18 October 2016, are required by the executors, Jacqueline Kaye Devine and Anthony Fitzgerald Devine, to send particulars to them, care of the undermentioned solicitors, by 20 January 2017, after which date the executors may convey or distribute the assets, having regard only to the claims of which they then have notice.

TRAGEAR & HARRIS LAWYERS, 1/23 Melrose Street, Sandringham 3191.

GOVERNMENT AND OUTER BUDGET SECTOR AGENCIES NOTICES



ROAD DISCONTINUANCE

Pursuant to section 206 and Schedule 10, Clause 3 of the **Local Government Act 1989**, the Chief Executive Officer of Northern Grampians Shire Council, pursuant to delegated authority dated 1 August 2016, has formed the opinion that the section of road reserve west of Crown Allotment 136M Parish of Illawarra, shown hatched on the diagram below, is not reasonably required for public use. The road, once discontinued, will be sold to the owner of Crown Allotment 136K, Parish of Illawarra.

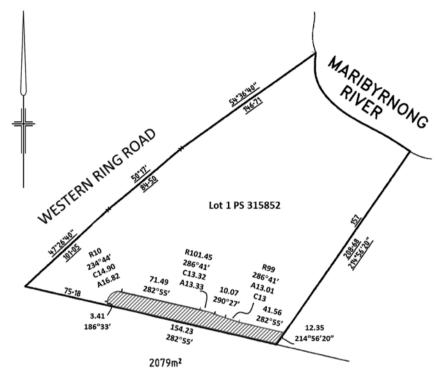


MICHAEL BAILEY Chief Executive Officer

BRIMBANK CITY COUNCIL

Declaration of Road Over Council Land

Pursuant to section 11(1)(a) of the **Road Management Act 2004** Brimbank City Council hereby declares the land acquired by Council, being part of Lot 1 on PS 315852 as shown hatched on the plan below, to be a road.



ADRIAN ASHFORD Manager Engineering Services Brimbank City Council



TREE PROTECTION LOCAL LAW 2016

Notice is hereby given that the Boroondara City Council, at its meeting held on 22 August 2016 made the 'Tree Protection Local Law 2016' (the Local Law) pursuant to the Local Government Act 1989 (the Act).

The purpose of the Local Law is to:

- ensure that the established treed character of the Boroondara municipal district is maintained; and
- prohibit, regulate and control any activities which may endanger significant trees and canopy trees within the municipal district.

The general purport of the Local Law is to:

- make it an offence to remove, prune, damage, kill or destroy a significant tree without a permit;
- make it an offence to remove, damage, kill or destroy a canopy tree, or a tree required to be planted as a condition of a permit, without a permit;
- make it an offence to carry out works within the tree protection zone of a significant tree, or the structural root zone of a canopy tree, without a permit;
- allow a person to do any of the above with a permit;
- provide for the administration and enforcement of the Local Law and empower Council and authorised officers to issue permits and Notices to Comply;
- empower authorised officers to enter private land for the purpose of inspecting a significant tree or canopy tree; and
- provide for infringement notices to be served on those whom an authorised officer has reason to believe is guilty of an offence.

A copy of the Local Law may be inspected at the Camberwell Municipal Offices, 8 Inglesby Road, Camberwell and online at Council's website, www.boroondara.vic.gov.au The Local Law commences operation on 26 November 2016.

PHILLIP STORER Chief Executive Officer

Planning and Environment Act 1987

BANYULE PLANNING SCHEME

Notice of the Preparation of an Amendment to a Planning Scheme and Notice of an Application for Planning Permit Given Under Section 96C of the

Planning and Environment Act 1987

Amendment C98

Planning Permit Application P564/16

The Banyule City Council has prepared Amendment C98 to the Banyule Planning Scheme

The land affected by the Amendment is 117–123 Bonds Road, Lower Plenty.

The land affected by the application is 117–123 Bonds Road, Lower Plenty.

The Amendment proposes to rezone the land from Public Use Zone (PUZ) to Low Density Residential Zone (LDRZ).

The planning permit application is for a nine vacant lot subdivision.

The person who requested the Amendment is Mecone Urban Planning and Development.

The applicant for the planning permit is Reeds Consulting Pty Ltd.

You may inspect the Amendment, the explanatory report about the Amendment, the application, and any documents that support the Amendment and the application, including the draft planning permit, free of charge, at the following locations: during office hours, at the office of the planning authority, Banyule City Council, at the following places: Rosanna Service Centre, 44 Turnham Avenue, Rosanna; Greensborough Service Centre, Level 1, 1 Flintoff Street (inside WaterMarc), Greensborough; Ivanhoe Service Centre, 275 Upper Heidelberg Road, Ivanhoe; and at the Department of Environment, Land, Water and Planning website, www.delwp.vic.gov.au/ public-inspection

Any person who may be affected by the Amendment or by the granting of the permit may make a submission to the planning authority about the Amendment. Submissions must be made in writing giving the submitter's name and contact address, clearly stating the grounds on which the Amendment is supported or opposed and indicating what changes (if any) the submitter wishes to make.

Name and contact details of submitters are required for Council to consider submissions and to notify such persons of the opportunity to attend Council meetings and any public hearing held to consider submissions. The closing date for submissions is Wednesday 21 December 2016. A submission must be sent to the Banyule City Council, Strategic Planning Unit, PO Box 51, Ivanhoe, Victoria 3079.

The planning authority must make a copy of every submission available at its office for any person to inspect free of charge for two months after the Amendment comes into operation or lapses.

ANNE NORTH Senior Strategic Planner

Planning and Environment Act 1987

CASEY PLANNING SCHEME

Notice of Preparation of Amendment Amendment C225

The Casey City Council has prepared Amendment C225 to the Casey Planning Scheme.

The land affected by the Amendment is the land known as Botanic Ridge Stage 4, being 860 Ballarto Road, 2/860 Ballarto Road, 950 Ballarto Road and 980 Ballarto Road, Botanic Ridge.

The Amendment proposes to rezone part of the land from Farming Zone Schedule 2 to General Residential Zone Schedule 1, apply a Bushfire Management Overlay and Public Open Space Contribution to part of the land and apply a Development Plan Overlay to all of the land.

You may inspect the Amendment, any documents that support the Amendment and the explanatory report about the Amendment, free of charge, at the following locations: during office hours, at the office of the planning authority: City of Casey, Customer Service Centre, Municipal Offices, Magid Drive, Narre

Warren; and City of Casey, Customer Service Centre, Cranbourne Park Shopping Centre (opposite Post Office), Cranbourne.

The Amendment can also be inspected free of charge at the Department of Environment, Land, Water and Planning website at www.delwp.vic.gov.au/public-inspection and on the City of Casey website at www.casey.vic.gov.au/planningexhibition

Any person who may be affected by the Amendment may make a submission to the planning authority. Submissions must be made in writing giving the submitter's name and contact address, clearly stating the grounds on which the Amendment is supported or opposed and indicating what changes (if any) the submitter wishes to make.

Name and contact details of submitters are required for Council to consider submissions and to notify such persons of the opportunity to attend Council meetings and any public hearing held to consider submissions. In accordance with the **Planning and Environment Act 1987**, Council must make available for inspection a copy of any submissions made for two months after the Amendment comes into operation or lapses.

The closing date for submissions is 19 December 2016.

A submission must be sent to: Team Leader Integrated Planning, City of Casey, PO Box 1000, Narre Warren, Victoria 3805.

The following panel hearing dates have been set for this Amendment:

- directions hearing: week beginning 6 March 2017.
- panel hearing: week beginning 3 April 2017.

Should you have any queries about this Amendment, please contact Council's City Planning Department on (03) 9705 5200.

NICOLA WARD Manager City Planning

Planning and Environment Act 1987

GLEN EIRA PLANNING SCHEME

Notice of the Preparation of an Amendment

Amendment C143

The Glen Eira City Council has prepared Amendment C143 to the Glen Eira Planning Scheme The land affected by the Amendment is 88–100 McKinnon Road, McKinnon.

The Amendment proposes to:

- rezone the land at 88–100 McKinnon Road, McKinnon from Industrial 3 Zone to a Mixed Use Zone;
- apply Schedule 1 to the Mixed Use Zone to the land;
- apply a Design and Development Overlay to the land and insert a new Schedule to the DDO (Schedule 6); and
- apply an Environmental Audit Overlay to the land.

You may inspect the Amendment, any documents that support the Amendment and the explanatory report about the Amendment, free of charge, at the following locations: during office hours, at the office of the planning authority, Glen Eira City Council, corner of Glen Eira and Hawthorn Roads, Caulfield 3162; at Council's website www.gleneira.vic.gov.au; and at the Department of Environment, Land, Water and Planning website www.delwp.vic.gov.au/public-inspection

Any person who may be affected by the Amendment may make a submission to the planning authority about the Amendment. Submissions must be made in writing giving the submitter's name and contact address, clearly stating the grounds on which the Amendment is supported or opposed and indicating what changes (if any) the submitter wishes to make.

Name and contact details of submitters are required for Council to consider submissions and to notify such persons of the opportunity to attend Council meetings and any public hearing held to consider submissions. The closing date for submissions is 23 December 2016.

A submission must be sent to Glen Eira City Council, Strategic Planning, PO Box 42, Caulfield South 3162.

The planning authority must make a copy of every submission available at its office for any person to inspect free of charge for two months after the Amendment comes into operation or lapses.

AIDAN MULLEN Manager City Futures

Planning and Environment Act 1987

GLEN EIRA PLANNING SCHEME

Notice of the Preparation of an Amendment Amendment C146

The Glen Eira City Council has prepared Amendment C146 to the Glen Eira Planning Scheme.

The land affected by the Amendment is:

- 333–345 Hawthorn Road, Caulfield;
- 355 Hawthorn Road, Caulfield;
- 2 Briggs Street, Caulfield;
- 4 Briggs Street, Caulfield; and
- Right of Way ROW Lot R1 on LP8244. The Amendment proposes to:
- rezone the land from part General Residential Zone (Schedule 1) and part General Residential Zone (Schedule 2) to the Commercial 1 Zone;
- apply a Design and Development Overlay to the land and insert a new Schedule to the Design and Development Overlay (DDO7);
 and
- apply an Environmental Audit Overlay.

You may inspect the Amendment, any documents that support the Amendment and the explanatory report about the Amendment, free of charge, at the following locations: during office hours, at the office of the planning authority, Glen Eira City Council, corner of Glen Eira and Hawthorn Roads, Caulfield 3162; at Council's website, www.gleneira.vic.gov.au; and at the Department of Environment, Land, Water and Planning website, www.delwp.vic.gov.au/public-inspection

Any person who may be affected by the Amendment may make a submission to the planning authority about the Amendment. Submissions must be made in writing giving the submitter's name and contact address, clearly stating the grounds on which the Amendment is supported or opposed and indicating what changes (if any) the submitter wishes to make.

Name and contact details of submitters are required for Council to consider submissions and to notify such persons of the opportunity to attend Council meetings and any public hearing held to consider submissions. The closing date for submissions is 23 December 2016.

A submission must be sent to Glen Eira City Council, Strategic Planning, PO Box 42, Caulfield South, Victoria 3162.

The planning authority must make a copy of every submission available at its office for any person to inspect free of charge for two months after the Amendment comes into operation or lapses.

AIDAN MULLEN Manager City Futures

Planning and Environment Act 1987

GREATER BENDIGO PLANNING SCHEME

Notice of the preparation of an Amendment Amendment C220

The Greater Bendigo City Council has prepared Amendment C220 to the Greater Bendigo Planning Scheme.

The land affected by the Amendment is known as 39–51 Lansell Street, East Bendigo.

The Amendment proposes to amend Schedule 16 to Clause 43.04 Development Plan Overlay to delete the cap on dwelling numbers, acknowledging the work undertaken to record the heritage of the site and environmental audit and making administrative changes.

You may inspect the Amendment, any documents that support the Amendment and the explanatory report about the Amendment, free of charge, at the following locations: during office hours, at the office of the planning authority, City of Greater Bendigo, 15 Hopetoun Street, Bendigo, or website www.bendigo.vic.gov.au; and at the Department of Environment, Land, Water and Planning website www.delwp.vic.gov.au/public-inspection

Any person who may be affected by the Amendment may make a submission to the planning authority about the Amendment. Submissions must be made in writing giving the submitter's name and contact address, clearly stating the grounds on which the Amendment is supported or opposed and indicating what changes (if any) the submitter wishes to make.

Name and contact details of submitters are required for Council to consider submissions and to notify such persons of the opportunity to attend Council meetings and any public hearing held to consider submissions. The closing date for submissions is 19 December 2016. A submission must be sent to the City of Greater Bendigo, PO Box 733, Bendigo, Victoria 3552 or email psamendments@bendigo.vic.gov.au

The planning authority must make a copy of every submission available at its office for any person to inspect free of charge for two months after the Amendment comes into operation or lapses.

CRAIG NIEMANN Chief Executive Officer

Planning and Environment Act 1987

GREATER BENDIGO PLANNING SCHEME

Notice of the Preparation of an Amendment Amendment C223

The Greater Bendigo City Council has prepared Amendment C223 to the Greater Bendigo Planning Scheme.

The Amendment affects approximately 460 properties in the suburbs of White Hills, Bendigo, Ascot and Epsom, as identified in the 'White Hills and East Bendigo Heritage Study – Stage 2, 2016'. The Amendment also affects 16 places from Stage 1 of the 'White Hills and East Bendigo Heritage Study', 2014, to provide more accurate and improved planning permit exemptions for these places under the Heritage Overlay.

The Amendment proposes to implement the 'White Hills and East Bendigo Heritage Study – Stage 2, 2016' by:

- applying the Heritage Overlay to:
 - five new heritage precincts (Bridge Street North, Buller Street, Gleeson Street, Norfolk Street, White Hills and Hamlet precincts);
 - extending two existing heritage precincts (Baxter Street and Tomlins Street precincts);
 - sixteen places of individual heritage significance;
 - three miners cottages that will be added to the existing miners cottages serial heritage listing in the planning scheme;

- including the Study as a reference document at Clause 21.10; and
- applying the amended 'Greater Bendigo Heritage Incorporated Plan – Planning permit exemptions' to the affected properties to remove permit requirements for minor works

You may inspect the Amendment, any documents that support the Amendment and the explanatory report about the Amendment, free of charge, at the following locations: City of Greater Bendigo, 15 Hopetoun Street, Bendigo (8.30 am to 5.00 pm); City of Greater Bendigo website www.bendigo.vic.gov.au; Department of Environment, Land, Water and Planning website, www.delwp.vic.gov.au/public-inspection

Any person who may be affected by the Amendment may make a submission to the planning authority. Submissions must be made in writing and include the submitter's name and contact address, clearly state the grounds on which the Amendment is supported or opposed, and indicate what changes (if any) the submitter wishes to make.

Name and contact details of submitters are required for the Council to consider submissions and to notify submitters of the opportunity to attend Council meetings or any public hearing to consider submissions. The closing date for submissions is Monday December 19 2016. Submissions must be sent to City of Greater Bendigo Statutory Planning Department, PO Box 733, Bendigo, Victoria, 3552 or emailed to psamendments@bendigo.vic.gov.au

The planning authority must make a copy of every submission available at its office for any person to inspect free of charge for two months after the Amendment comes into operation or lapses.

> CRAIG NIEMANN Chief Executive Officer

Planning and Environment Act 1987

GREATER GEELONG PLANNING SCHEME

Notice of Preparation of Amendment

Amendment C327

The City of Greater Geelong Council has prepared Amendment C327 to the Greater Geelong Planning Scheme.

The land affected by the Amendment is land bounded by Geelong-Portarlington, Batman, Allens and Tower Roads, including the Batman Road and Allens Road road reserves.

The Amendment proposes to:

- rezone 151–179, 181–183 and 185–235
 Geelong-Portarlington Road, 62–80 Pigdon
 Street and 2–20 Allens Road, Portarlington
 from Farming Zone to General Residential
 Zone Schedule 1;
- apply Design and Development Overlay Schedule 14 to the abovementioned land;
 and
- apply a new Development Plan Overlay Schedule 35 to the abovementioned land.

You may inspect the Amendment, any documents that support the Amendment and the explanatory report about the Amendment, free of charge, at the following locations: City of Greater Geelong: Customer Service Centre, Ground Floor, 100 Brougham Street, Geelong – 8.00 am to 5.00 pm weekdays; City of Greater Geelong: Drysdale Library, 18–20 Hancock Street, Drysdale – 9.00 am to 5.00 pm weekdays; 'Amendments' section of the City's website, www.geelongaustralia.com.au/amendments; and at the Department of Environment, Land, Water and Planning website, www.delwp.vic.gov.au/public-inspection

Any person who may be affected by the Amendment may make a submission to the planning authority. Submissions must be made in writing giving the submitter's name and contact address, clearly stating the grounds on which the Amendment is supported or opposed and indicating what changes (if any) the submitter wishes to make.

Name and contact details of submitters are required for Council to consider submissions and to notify such persons of the opportunity to attend Council meetings and any public hearing held to consider submissions. In accordance with the **Planning and Environment Act 1987**, Council must make available for inspection a copy of any submissions made.

The Planning Authority must make a copy of every submission available at its office for any person to inspect free of charge for two months after the Amendment comes into operation or lapses.

The closing date for submissions is Monday 19 December 2016.

Submissions must be in writing and sent to: The Coordinator, Strategic Implementation Unit, City of Greater Geelong, PO Box 104, Geelong, Victoria 3220; or by e-mail to strategicplanning@geelongcity.vic.gov.au or lodged online at www.geelongaustralia.com.au/amendments

For further information call the Strategic Implementation Unit on 5272 4820.

PETER SMITH Coordinator Strategic Implementation

Planning and Environment Act 1987

GREATER GEELONG PLANNING SCHEME

Notice of the Preparation of an Amendment to a Planning Scheme and Notice of an Application for Planning Permit Given Under Section 96C of the

Planning and Environment Act 1987

Amendment C342 and Planning Permit Application 1342/2015

The land affected by the Amendment is 40–42 Newcombe Street, Drysdale.

The land affected by the application is 40–42 Newcombe Street, Drysdale and 41–47 Elgin Street, Drysdale.

The Amendment proposes to rezone most of the land from Public Use Zone Schedule 1 to General Residential Zone Schedule 1.

The application is for a permit to subdivide land on both sides of Elgin Street to create 10 residential lots.

The person who requested the Amendment/ permit is St Quentin Consultants on behalf of Barwon Water.

You may inspect the Amendment, any documents that support the Amendment and the explanatory report about the Amendment, free of charge, at the following locations: during office hours, at Greater Geelong City Council, Brougham Street Customer Service Centre, Ground Floor, 100 Brougham Street. Geelong – 8.00 am to 5.00 pm weekdays; during office hours, at Greater Geelong City Council, Drysdale Customer Service Centre,

18–20 Hancock Street, Drysdale – 9.00 am to 5.00 pm weekdays; 'Amendments' section of the City's website, www.geelongaustralia. com.au/amendments; and at the Department of Environment, Land, Water and Planning website, www.delwp.vic.gov.au/public-inspection

Any person who may be affected by the Amendment may make a submission to the planning authority. Submissions must be made in writing giving the submitter's name and contact address, clearly stating the grounds on which the Amendment is supported or opposed and indicating what changes (if any) the submitter wishes to make.

Name and contact details of submitters are required for Council to consider submissions and to notify such persons of the opportunity to attend Council meetings and any public hearing held to consider submissions. In accordance with the **Planning and Environment Act 1987**, Council must make available for inspection a copy of any submissions made.

The planning authority must make a copy of every submission available at its office for any person to inspect free of charge until the end of two months after the Amendment comes into operation or lapses.

The closing date for submissions is Monday 19 December 2016.

Submissions must be in writing and sent to: The Coordinator, Strategic Implementation Unit, City of Greater Geelong, PO Box 104, Geelong, Victoria 3220; or by e-mail to strategicplanning@geelongcity.vic.gov.au or lodged online at www.geelongaustralia.com.au/amendments

For further information call the Strategic Implementation Unit on 5272 4820.

PETER SMITH Coordinator Strategic Implementation

Planning and Environment Act 1987

GREATER GEELONG PLANNING SCHEME

Notice of Preparation of Amendment

Amendment C352

The City of Greater Geelong Council has prepared Amendment C352 to the Greater Geelong Planning Scheme.

The land affected by the Amendment is the townships of Portarlington and Indented Head.

The Amendment proposes to incorporate a revised Local Planning Policy for the Bellarine Peninsula, to reflect the recently adopted Portarlington and Indented Head Structure Plans.

You may inspect the Amendment, any documents that support the Amendment and the explanatory report about the Amendment, free of charge, at the following locations: during office hours, at Greater Geelong City Council, Brougham Street Customer Service Centre, Ground Floor, 100 Brougham Street. Geelong – 8.00 am to 5.00 pm weekdays; 'Amendments' section of the City's website, www.geelongaustralia.com.au/amendments; and at the Department of Environment, Land, Water and Planning website, www.delwp.vic.gov.au/public-inspection

Any person who may be affected by the Amendment may make a submission to the planning authority. Submissions must be made in writing giving the submitter's name and contact address, clearly stating the grounds on which the Amendment is supported or opposed and indicating what changes (if any) the submitter wishes to make.

Name and contact details of submitters are required for Council to consider submissions and to notify such persons of the opportunity to attend Council meetings and any public hearing held to consider submissions. In accordance with the **Planning and Environment Act 1987**, Council must make available for inspection a copy of any submissions made.

The planning authority must make a copy of every submission available at its office for any person to inspect free of charge for two months after the Amendment comes into operation or lapses.

The closing date for submissions is Monday 19 December 2016.

Submissions must be in writing and sent to: The Coordinator, Strategic Implementation Unit, City of Greater Geelong, PO Box 104, Geelong, Victoria 3220; or by e-mail to strategicplanning@geelongcity.vic.gov.au or lodged online at www.geelongaustralia.com.au/amendments

For further information call the Strategic Implementation Unit on 5272 4820.

PETER SMITH Coordinator Strategic Implementation

Planning and Environment Act 1987

MARIBYRNONG PLANNING SCHEME

Notice of the Preparation of an Amendment

Amendment C141

The Maribyrnong City Council has prepared Amendment C141 to the Maribyrnong Planning Scheme.

The Amendment affects all land in the City of Maribyrnong.

The Amendment proposes to introduce Clause 22.08 – Licenced Premises into the Local Planning Policy Framework of the Maribyrnong Planning Scheme. The policy provides guidance on assessing amenity impacts of licensed premises that require a planning permit. The Amendment also proposes associated changes to the Municipal Strategic Statement and the addition of 'Managing the Impacts of Licensed Premises' as a reference document.

You may inspect the Amendment, any documents that support the Amendment and the explanatory report about the Amendment, free of charge, at the following locations: during office hours, at the office of the planning authority, Maribyrnong City Council, Town Hall – corner of Napier and Hyde Streets, Footscray; and at the Department of Environment, Land, Water and Planning website, www.delwp.vic.gov.au/public-inspection

Any person who may be affected by the Amendment may make a submission to the planning authority about the Amendment. Submissions must be made in writing giving the submitter's name and contact address, clearly stating the grounds on which the Amendment is supported or opposed and indicating what changes (if any) the submitter wishes to make.

Name and contact details of submitters are required for Council to consider submissions and to notify such persons of the opportunity to attend Council meetings and any public hearing held to consider submissions. The closing date for submissions is 19 December 2016. A submission must be sent to: Maribyrnong City Council, City Strategy Amendment C141, PO Box 58, Footscray, Victoria 3011.

The planning authority must make a copy of every submission available at its office for any person to inspect free of charge for two months after the Amendment comes into operation or lapses.

Chief Executive Officer

STEPHEN WALL

stating the grounds on which the Amendment is supported or opposed and indicating what changes (if any) the submitter wishes to make.

Name and contact details of submitters are required for Council to consider submissions and to notify such persons of the opportunity to attend Council meetings and any public hearing held to consider submissions. The closing date for submissions is Friday 19 December 2016. A submission must be sent to the Mitchell Shire Council, Submission to Amendment C116, at 113 High Street, Broadford, Victoria 3658.

> TRAVIS CONWAY Manager Strategic Planning





Planning and Environment Act 1987

MITCHELL PLANNING SCHEME

Notice of the Preparation of an Amendment Amendment C116

Mitchell Shire Council has prepared Amendment C116 to the Mitchell Planning

The land affected by the Amendment is 59 High Street, Wallan (Lot 1 on LP082906).

The Amendment proposes to place permanent heritage controls on the abovementioned site.

You may inspect the Amendment, any documents that support the Amendment and the explanatory report about the Amendment, free of charge, at the following locations: during office hours, at the office of the planning authority, at the following places: Mitchell Shire Council Offices, 4A and 4B (Level 1), 61 High Street, Wallan; and Wallan Customer and Library Service Centre, Wellington Square, 12/81 High Street, Wallan; and at the Department of Environment, Land, Water and Planning website, www.delwp.vic.gov.au/ public-inspection

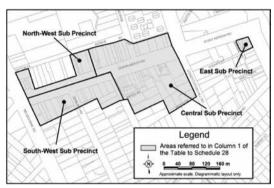
Any person who may be affected by the Amendment may make a submission to the planning authority about the Amendment. Submissions must be made in writing giving the submitter's name and contact address, clearly

MORNINGTON PENINSULA PLANNING SCHEME

Notice of the Preparation of an Amendment

Amendment C204

The Mornington Peninsula Shire Council has prepared Amendment C204 to the Mornington Peninsula Planning Scheme. The Amendment applies to the Ocean Beach Road precinct in Sorrento as shown in the map below.



The Amendment proposes to introduce permanent design and development provisions by:

- inserting a new Schedule 28 to Clause 43.02 Design and Development Overlay (DDO28 Ocean Beach Road Commercial Precinct); and
- amending Planning Scheme Map 22DDO.

Amongst other matters, the DDO28 generally provides for the following (refer to DDO28 for full details):

- a mandatory maximum building height for all development within the Ocean Beach Road precinct;
- mandatory side and rear setbacks for development within the Ocean Beach Road precinct; and
- requires all development to be assessed against the requirements under the relevant sub-precinct
 of Ocean Beach Road as detailed in the 'Ocean Beach Road Commercial Precinct Sorrento
 Heritage Policy For Planning Applications for Places in the Heritage Overlay September
 2015 HLCD Pty Ltd'.

You may inspect the Amendment, any documents that support the Amendment and the explanatory report about the Amendment, free of charge, at the following locations: during office hours, at the office of the planning authority, Mornington Peninsula Shire Council: 21 Marine Parade, Hastings; 2 Queen Street, Mornington; and 90 Besgrove Street, Rosebud; and on the Shire's website, www.mornpen.vic.gov.au; and at the Department of Environment, Land, Water and Planning website, www.delwp.vic.gov.au/public-inspection

Any person who may be affected by the Amendment may make a submission to the planning authority about the Amendment. Submissions must be made in writing giving the submitter's name and contact address, clearly stating the grounds on which the Amendment is supported or opposed and indicating what changes (if any) the submitter wishes to make.

Name and contact details of submitters are required for Council to consider submissions and to notify such persons of the opportunity to attend Council meetings and any public hearing held to consider submissions. The closing date for submissions is 13 January 2017. A submission must be sent to the Executive Manager, Planning Services, Mornington Peninsula Shire Council, Private Bag 1000, Rosebud 3939 or email to Strategic.Admin@mornpen.vic.gov.au. The planning authority must make a copy of every submission available at its office for any person to inspect free of charge for two months after the Amendment comes into operation or lapses.

DAVID BERGIN er. Planning Services

Interim Executive Manager, Planning Services Mornington Peninsula Shire

STONNINGTON PLANNING SCHEME Notice of the Preparation of an Amendment

Amendment C248

The Stonnington Council has prepared Amendment C248 to the Stonnington Planning Scheme.

The land affected by the Amendment is 558 Waverley Road, Malvern East.

The Amendment proposes to apply an individual heritage control to one place of heritage significance not currently in the Heritage Overlay in the City of Stonnington.

You may inspect the Amendment, any documents that support the Amendment and the explanatory report about the Amendment, free of charge, at the following locations: during office hours, at the office of the planning authority, City of Stonnington, Stonnington City Centre, 311 Glenferrie Road, Malvern, Victoria 3144; and at the Department of Environment, Land, Water and Planning website, www.delwp.vic.gov.au/public-inspection

Any person who may be affected by the Amendment may make a submission to the planning authority about the Amendment. Submissions must be made in writing giving the submitter's name and contact address, clearly stating the grounds on which the Amendment is supported or opposed and indicating what changes (if any) the submitter wishes to make.

Name and contact details of submitters are required for Council to consider submissions and to notify such persons of the opportunity to attend Council meetings and any public hearing held to consider submissions. The closing date for submissions is 16 January 2017. A submission must be sent to the City of Stonnington, PO Box 21, Prahran 3181.

The planning authority must make a copy of every submission available at its office for any person to inspect free of charge for two months after the Amendment comes into operation or lapses.

CASEY LORD Acting Manager, City Strategy

Planning and Environment Act 1987

WELLINGTON PLANNING SCHEME

Notice of Preparation of Amendment Amendment C84

The Wellington Shire Council has prepared Amendment C84 to the Wellington Planning Scheme. The land affected by the Amendment is the Wurruk Growth Area as identified in the Sale, Wurruk Longford Structure Plan (2010).

The Amendment proposes to rezone the Wurruk Growth Area, as identified in the Sale, Wurruk and Longford Structure Plan (2010) to the General Residential Zone 1 and Low Density Residential Zone and remove Development Plan Overlay – Schedule 1 from that land; rezone part of the Kilmany Park Estate to the Rural Activity Zone and amend the Heritage, Flood and Land Subject to Inundation Overlays applicable to that land; and apply the Development Plan Overlay – Schedule 9 to all developable rezoned land.

You may inspect the Amendment, any documents that support the Amendment and the explanatory report about the Amendment, free of charge, at the following locations: during office hours, at the offices of the planning authority, Wellington Shire Council, 18 Desailly Street, Sale, and 156 Grant Street, Yarram; and at the Department of Environment, Land, Water and Planning website, www.delwp.vic.gov.au/public-inspection

Any person who may be affected by the Amendment may make a submission to the planning authority about the Amendment. Submissions must be made in writing giving the submitter's name and contact address, clearly stating the grounds on which the Amendment is supported or opposed and indicating what changes (if any) the submitter wishes to make.

Name and contact details of submitters are required for Council to consider submissions and to notify such persons of the opportunity to attend Council meetings and any public hearing held to consider submissions. The closing date for submissions is Monday 9 January 2017. A submission must be sent to Wellington Shire Council, Strategic Planning, PO Box 506, Sale, Victoria 3850.

The planning authority must make a copy of every submission available at its office for any person to inspect free of charge for two months after the amendment comes into operation or lapses.

DAVID MORCOM Chief Executive Officer

Planning and Environment Act 1987

YARRA PLANNING SCHEME

Notice of the Preparation of an Amendment Amendment C214

The Yarra City Council has prepared Amendment C214 to the Yarra Planning Scheme.

The land affected by the Amendment is at 77–79 Burnley Street, 1–9 Doonside Street and 81–85 Burnley Street, Richmond.

The Amendment proposes to apply the Heritage Overlay over the three properties (forming one new precinct).

You may inspect the Amendment, any documents that support the Amendment and the explanatory report about the Amendment, free of charge, at the following locations: on Council's website at www.yarracity.vic.gov.au/consultation; during office hours, at the office of the planning authority, Richmond Town Hall, 333 Bridge Road, Richmond; and at the Department of Environment, Land, Water and Planning website, www.delwp.vic.gov.au/public-inspection

Any person who may be affected by the Amendment may make a submission to the planning authority about the Amendment. Submissions must be made in writing giving the submitter's name and contact address, clearly stating the grounds on which the Amendment is supported or opposed and indicating what changes (if any) the submitter wishes to make.

Name and contact details of submitters are required for Council to consider submissions and to notify such persons of the opportunity to attend Council meetings and any public hearing held to consider submissions. The closing date for submissions is 19 December 2016. A submission must be sent to Amanda Haycox, Strategic Planner, Yarra City Council, PO Box 168, Richmond, Victoria 3121.

The planning authority must make a copy of every submission available at its office for any person to inspect free of charge for two months after the Amendment comes into operation or lapses.

DAVID WALMSLEY Manager, City Strategy

Planning and Environment Act 1987

YARRA RANGES PLANNING SCHEME

Notice of the Preparation of an Amendment to a Planning Scheme and Notice of an Application for a Planning Permit Given Under Section 96C of the

Planning and Environment Act 1987

Amendment C161

Planning Permit Application YR2016/633

The land affected by the Amendment is 29 and 31 Victoria Road, Chirnside Park.

The land affected by the application is 29 and 31 Victoria Road, Chirnside Park.

The Amendment removes the restrictive covenant currently applying to the land which prevents more than one dwelling being constructed on each lot. The Amendment replaces the existing Schedule to Clause 52.02 (Easements, Restrictions and Reserves) with a new Schedule containing a provision applying to 29 and 31 Victoria Road, Chirnside Park which states that the existing covenant is removed.

The application is for a permit to develop a second dwelling on 29 Victoria Road, in addition to the existing dwelling on the site, and develop two dwellings on the currently vacant site at 31 Victoria Road. The application includes associated earthworks and vegetation removal.

The applicant for the permit is Victoriawide on behalf of the owners James Keithley (29 Victoria Road) and Gulliman Pty Ltd (31 Victoria Road).

The Amendment is available for public inspection from 17 November 2016, free of charge, during office hours at the following Yarra Ranges Community Link Centres: Lilydale – Anderson Street, Lilydale; Monbulk – 21 Main Road, Monbulk; Healesville – 110 River Street, Healesville; Upwey – 40 Main Street, Upwey; Yarra Junction – Warburton Highway/Hoddle Street, Yarra Junction.

The Community Links are open Monday to Friday 9.00 am to 5.00 pm (Lilydale open at 8.30 am) and Saturday 9.00 am to 12.00 pm.

The Amendment can also be inspected from 17 November 2016 free of charge on Council's website, www.yarraranges.vic.gov.au, search C161; and the Department of Environment, Land, Water and Planning website at www.delwp.vic.gov.au/public-inspection

Any person who may be affected by the Amendment or by the granting of the permit may make a submission to the planning authority about the Amendment and the application. Submissions must be made in writing giving the submitter's name and contact address, clearly stating the grounds on which the Amendment is supported or opposed and indicating what changes (if any) the submitter wishes to make.

Name and contact details of submitters are required for Council to consider submissions and to notify such persons of the opportunity to attend Council meetings and any public hearing held to consider submissions.

The closing date for submissions is 19 December 2016. A submission must be sent to Strategic Planning, PO Box 105, Lilydale, Victoria 3140 or email mail@yarraranges.vic.gov.au

The planning authority must make a copy of every submission available at its office for any person to inspect free of charge until the end of the two months after the Amendment comes into operation or lapses.

DAMIAN CLOSS Manager Development Services

Creditors, next-of-kin and others having claims against the estate of any of the undermentioned deceased persons are required to send particulars of their claims to State Trustees Limited, ABN 68 064 593 148, of 1 McNab Avenue, Footscray, Victoria 3011, the personal representative, on or before 17 January 2017, after which date State Trustees Limited may convey or distribute the assets, having regard only to the claims of which State Trustees Limited then has notice.

DUNN, Lorna, late of DHHS, 38 Balgonie Place, Northcote, Victoria 3070, deceased, who died on 2 October 2016.

GILBERT, Elsie Maud, late of Coppin Centre, 45 Moubray Street, Melbourne, Victoria 3004, deceased, who died on 13 June 2016.

JACOBSON, Robert William, late of Sacred Heart Homes, 101 Grey Street, St Kilda, Victoria 3182, deceased, who died on 22 September 2016.

KACHAB, Janet Annouk, late of Northcliffe Lodge, 10 Northcliffe Road, Edithvale, Victoria 3196, deceased, who died on 22 September 2016.

SHEPHERD, Joy Mary, late of 68A Hawthorn Road, Caulfield North, Victoria 3161, deceased, who died on 30 June 2016.

Dated 8 November 2016

Creditors, next-of-kin and others having claims against the estate of any of the undermentioned deceased persons are required to send particulars of their claims to State Trustees Limited, ABN 68 064 593 148, of 1 McNab Avenue, Footscray, Victoria 3011, the personal representative, on or before 19 January 2017, after which date State Trustees Limited may convey or distribute the assets, having regard only to the claims of which State Trustees Limited then has notice.

AHR, Klara, late of Kalyna Care, 344 Taylors Road, Delahey, Victoria 3037, deceased, who died on 2 June 2016.

EMMETT, Ian, late of Abervale Retirement Village, 11 Sepia Court, Grovedale, Victoria 3216, deceased, who died on 27 July 2016.

GRAHAM, John McMillan, late of Allanvale Nursing Home, 38–40 Ascot Street, Altona Meadows, Victoria 3028, deceased, who died on 11 September 2016.

LORDING, Warren, late of Corpus Christi Community, 855 Mickleham Road, Greenvale, Victoria 3059, deceased, who died on 30 May 2016.

10 November 2016

Creditors, next-of-kin and others having claims against the estate of any of the undermentioned deceased persons are required to send particulars of their claims to State Trustees Limited, ABN 68 064 593 148, of 1 McNab Avenue, Footscray, Victoria 3011, the

personal representative, on or before 20 January 2017, after which date State Trustees Limited may convey or distribute the assets, having regard only to the claims of which State Trustees Limited then has notice.

BASS, Caesar, late of San Carlo Homes for the Aged, 970 Plenty Road, Morang South, Victoria 3752, deceased, who died on 27 September 2016.

HARMER, Robert Bruce, late of Moran Aged Care, 3 Wedgewood Road, Roxburgh Park, Victoria 3064, deceased, who died on 6 July 2016.

Dated 11 November 2016

Creditors, next-of-kin and others having claims against the estate of any of the undermentioned deceased persons are required to send particulars of their claims to State Trustees Limited, ABN 68 064 593 148, of 1 McNab Avenue, Footscray, Victoria 3011, the personal representative, on or before 23 January 2017, after which date State Trustees Limited may convey or distribute the assets, having regard only to the claims of which State Trustees Limited then has notice.

KEAUGHRAN, Leslie James Bennett, late of 6 Glenthorn Avenue, Balwyn North, Victoria 3104, retired, deceased, who died on 25 June 2016.

KNEAL, Victor Leslie, late of Room 502, RSL Care Chelsea, 110 Tooley Street, Maryborough, Queensland 4650, retired, deceased, who died on 6 July 2016.

MACDONALD, Robert Henry, late of Room 5, Bed A, Plumpton Villa–Craigcare Plumpton, 7 Lewis Avenue, Glenroy, Victoria 3046, retired, deceased, who died on 23 September 2016.

VAN DER VEEN, Meryl Eileen, also known as Merryl Eileen Van Der Veen, late of Narracan Gardens Aged Care, 17 Amaroo Way, Newborough, Victoria 3825, deceased, who died on 4 June 2016.

Dated 14 November 2016

Children's Services Act 1996

I, Madeleine Smith, as delegate of the Secretary, Department of Education and Training, under sub-regulation 66(1) of the Children's Services Regulations 2009, hereby approve each of the courses in first aid and anaphylaxis management contained in the attached schedule for the purposes of regulation 63 of the Children's Services Regulations 2009.

This notice revokes the notices published in Victoria Government Gazette G9 on 5 March 2015. Dated 11 November 2016

MADELEINE SMITH
Delegate of the Secretary
Department of Education and Training

SCHEDULE

Approved First Aid Qualifications - Children's Services Regulations 2009

Name of course/unit name	National unit of competency/provider
Apply First Aid	HLTFA301B
Apply First Aid	HLTFA301C
Apply First Aid	HLTFA311A
Provide First Aid	HLTAID003
Apply Advanced First Aid	HLTFA402B
Apply Advanced First Aid	HLTFA402C
Apply Advanced First Aid	HLTFA412A
Provide Advanced First Aid	HLTAID006
Provide First Aid in Remote Situation	HLTFA302B
Provide First Aid in Remote Situation	HLTFA302C
Provide First Aid in Remote Situations	HLTAID005
Provide an Emergency First Aid Response in an Education and Care Setting	HLTAID004

Approved Anaphylaxis Management Training - Children's Services Regulations 2009

Name of course/unit name	National unit of competency/provider
Anaphylaxis E-Training for Australasian Childcare	Australasian Society of Clinical Immunology and Allergy (ACSIA)
Anaphylaxis Training for NSW Childcare	Australasian Society of Clinical Immunology and Allergy (ACSIA)
Anaphylaxis Training for WA Childcare	Australasian Society of Clinical Immunology and Allergy (ACSIA)
Course in Anaphylaxis Management in WA Education and Care Services	Department of Education WA
Management and Prevention of Allergy and Anaphylaxis	Royal Children's Hospital Melbourne

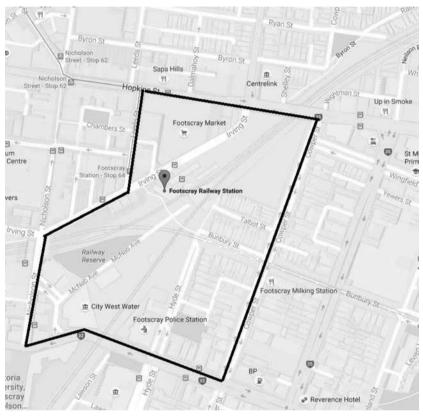
Name of course/unit name	National unit of competency/provider
Anaphylaxis e-learning program	NSW Department of Education and Communities
Course in Emergency Asthma and Anaphylaxis Management	80969ACT
Course in Anaphylaxis Awareness	10313NAT
Course in First Aid Management of Anaphylaxis	22099VIC
Course in First Aid Management of Anaphylaxis	22300VIC
Course in Anaphylaxis Management	30728QLD*
Ensure the Health and Safety of Children	CHCCN301B
Apply Advanced First Aid	HLTFA412A
Ensure the Health and Safety of Children	CHCCN301C
Ensure the Health and Safety of Children	CHCECE002
Provide an Emergency First Aid Response in an Education and Care Setting	HLTAID004

^{*}This course is no longer current and will be removed from the list of approved anaphylaxis management training three years after the completion of the last training.

Control of Weapons Act 1990

DECLARATION OF DESIGNATED AREA UNDER SECTION 10D(1)

The Assistant Commissioner, Transit and Public Safety Command, acting as a delegate of the Chief Commissioner of Police under section 10D(1) of the Control of Weapons Act 1990, declares as a designated area in Footscray bounded by Napier Street, Cowper Street, Hopkins Street, Leeds Street, Irving Street and Nicholson Street as shown on the map below, but not including those roads. (Road has the same meaning as in section 3 of the Road Safety Act 1986.)



This declaration will operate on 17 November 2016 between 1400 hours and 2200 hours during which time members of the police force are authorised to exercise the following powers:

- (a) in a public place in the designated area, without warrant, stop and search for weapons:
 - (i) any person;
 - (ii) anything in the possession or control of the person;
 - (iii) any vehicle with a person in or on the vehicle; and
 - (iv) anything in or on such vehicle;
- (b) detain a person or vehicle for so long as is reasonably necessary to conduct a search;
- (c) seize and detain any item the member reasonably suspects is a weapon; and
- (d) request a person who is the subject of a full search to disclose his or her identity.

VICTORIA POLICE

Co-operatives National Law (Victoria)

BARWON UNITY COMMON EQUITY RENTAL HOUSING CO-OPERATIVE LTD

On application under section 601AB of the Corporations Act 2001 (the Act), notice is hereby given under section 601AB(3) of the Act, as applied by section 453(a) of the Co-operatives National Law (Victoria), that, at the expiration of two months from the date of this notice, the name of the co-operative listed above will, unless cause is shown to the contrary, be removed from the register of co-operatives and its registration will be dissolved.

Dated at Melbourne this 17 November 2016

DAVID JOYNER

Deputy Registrar of Cooperatives

Co-operatives National Law (Victoria)

KEILOR DOWNS CHILDCARE CENTRE CO-OPERATIVE LTD

MOUNTAIN DISTRICT STADIUM CO-OPERATIVE LIMITED

On application under section 601AA (2) of the **Corporations Act 2001** (the Act), by the co-operative named above, notice is hereby given under section 601AA (4) of the Act, as applied by section 453 of the **Co-operatives National Law (Victoria)** that, at the expiration of two months from the date of this notice, the names of the co-operatives listed above will, unless cause is shown to the contrary, be removed from the register of co-operatives and their registration will be dissolved.

Dated at Melbourne this 17 November 2016

DAVID JOYNER

Deputy Registrar of Cooperatives

Associations Incorporation Reform Act 2012 SECTION 134

I, David Joyner, under delegation provided by the Registrar, hereby give notice that, pursuant to section 134(1) of the Act, the registration of the incorporated associations mentioned below have been cancelled on this day: Colac Adult and Community Education Inc.; Moonya Community Services Inc.; Waverley Emergency Adolescent Care Inc.

Dated 17 November 2016

DAVID JOYNER Deputy Registrar of Incorporated Associations PO Box 4567 Melbourne, Victoria 3001

Co-operatives National Law (Victoria)

SUN RAY COMMUNITY DEVELOPMENT EMPLOYMENT PROGRAM

CO-OPERATIVE LTD

On application under section 601AB of the Corporations Act 2001 (the Act), notice is hereby given under section 601AB(3) of the Act, as applied by section 453(a) of the Co-operatives National Law (Victoria), that, at the expiration of two months from the date of this notice, the name of the co-operative listed above will, unless cause is shown to the contrary, be removed from the register of co-operatives and its registration will be dissolved.

Dated at Melbourne this 17 November 2016

DAVID JOYNER

Deputy Registrar of Cooperatives

Country Fire Authority Act 1958

DECLARATION OF FIRE DANGER PERIOD

In pursuance of the powers conferred by section 4 of the Country Fire Authority Act 1958, I, Steven Warrington, Chief Officer of the Country Fire Authority, after consultation with the Secretary to the Department of Environment, Land, Water and Planning, hereby declare the following periods to be the Fire Danger Period in the municipal districts of the municipalities or parts of municipalities specified, commencing on the dates shown and, unless varied by subsequent declaration, ending at 0100 hours on 1 May 2017.

To commence from 0100 hours on 21 November 2016:

- Yarriambiack Shire Council: That part north of the line described by the following: Dimboola–Minyip Road, Stawell–Warracknabeal Road, C Loats Road and Donald–Murtoa Road
- Hindmarsh Shire Council: Remainder.

STEVEN WARRINGTON Chief Officer

Crown Land (Reserves) Act 1978

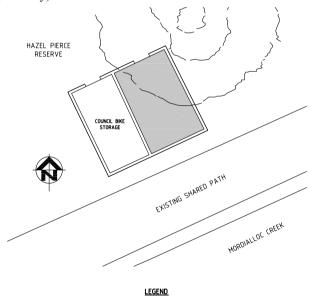
ORDER GIVING APPROVAL TO GRANT A LEASE UNDER SECTIONS 17D AND 17DA

Under sections 17D and 17DA of the **Crown Land (Reserves) Act 1978**, I, The Hon. Lily D'Ambrosio MP, Minister for Energy, Environment and Climate Change, being satisfied that there are special reasons which make the granting of a lease reasonable and appropriate in the particular circumstances and to do this will not be substantially detrimental to the use and enjoyment of any adjacent land reserved under the **Crown Land (Reserves) Act 1978**, approve the granting of a lease by Kingston City Council to Detson Pty Ltd (trading as Bluey's Boat Hire) for the purpose of storage of boat charter equipment over part of the Mordialloc–Mentone Beach Park, as described in the Schedule below and, in accordance with section 17D(3)(a) of the **Crown Land (Reserves) Act 1978**, state that –

- (a) there are special reasons which make granting leases reasonable and appropriate in the particular circumstances; and
- (b) to do this will not be substantially detrimental to the use and enjoyment of any adjacent land reserved under the **Crown Land (Reserves) Act 1978**.

SCHEDULE

The areas of land shown shaded grey, and marked lease area, on the following plan, being part of the land permanently reserved for public park purposes by Order in Council of 24 March 1891 (vide Government Gazette 26 March 1891 page 1388) and for public purposes by Orders in Council 23 May 1881 and 26 May 1873 (vide Government Gazette 27 May 1881 page 1389 and 30 May 1873 page 1059 respectively).



MURAL BUILDING - LEASE PLAN 222 BAY TRAIL, MORDIALLOC.

MURAL BUILDING LEASED AREA = 14.5m²

File Reference: 1204211 Dated 6 November 2016

Crown Land (Reserves) Act 1978

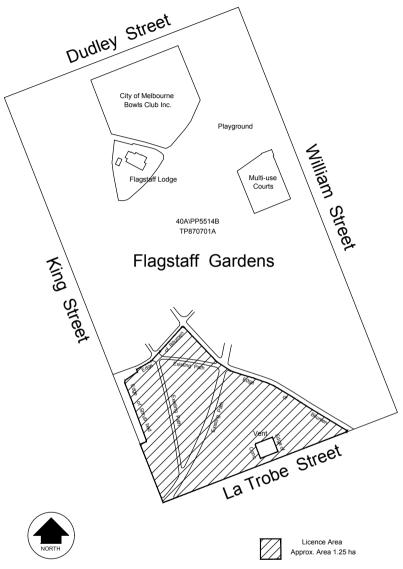
ORDER GIVING APPROVAL TO GRANT A LICENCE UNDER SECTIONS 17B AND 17DA

Under sections 17B and 17DA of the **Crown Land (Reserves) Act 1978**, I, the Hon. Lily D'Ambrosio MP, Minister for Energy, Environment and Climate Change, being satisfied that there are special reasons which make the granting of a licence reasonable and appropriate in the particular circumstances and to do this will not be substantially detrimental to the use and enjoyment of any adjacent land reserved under the **Crown Land (Reserves) Act 1978**, approve the granting of a licence by Melbourne City Council for the purpose of a temporary ticketed summer festival celebrating Greek culture, arts, history and associated activities, over part of Flagstaff Gardens as described in the Schedule below and, in accordance with section 17B(3)(a) of the **Crown Land (Reserves) Act 1978**, state that –

- (a) there are special reasons which make granting a licence reasonable and appropriate in the particular circumstances; and
- (b) to do this will not be substantially detrimental to the use and enjoyment of any adjacent land reserved under the **Crown Land (Reserves) Act 1978.**

SCHEDULE

The area of land shown hatched on the following plan, being part of the land permanently reserved for Flagstaff Gardens by Order in Council of 9 June 1873 (vide Government Gazette 13 June 1873, page 1058).



File Reference: 1205224 Dated 6 November 2016

LILY D'AMBROSIO MP Minister for Energy, Environment and Climate Change

Food Act 1984

REVOCATION OF REGISTRATION OF A FOOD SAFETY PROGRAM TEMPLATE

- I, Dr Heather Haines, as delegate of the Secretary to the Department of Health and Human Services –
- (a) noting that the **Wendy's Food Safety Program Template** was registered under section 19DB of the **Food Act 1984** (the Act) in a notice published in the Government Gazette on 24 December 2003:
- (b) revoke the registration of that food safety program template under section 19DB of the Act. This revocation takes effect on the date this notice is published in the Government Gazette.

DR HEATHER HAINES Acting Senior Manager Food Safety Unit

Geographic Place Names Act 1998

CORRIGENDUM

In the Victoria Government Gazette No. G45, 10 November 2016, page 2880 under **Geographic Place Names Act 1998**, Notice of Registration of Geographic Names, Feature Naming, feature names should read McLean Park and Jim Costelloe Park.

Office of Geographic Names Land Victoria 570 Bourke Street Melbourne 3000

> JOHN E. TULLOCH Registrar of Geographic Names

Geographic Place Names Act 1998

NOTICE OF REGISTRATION OF GEOGRAPHIC NAMES

The Registrar of Geographic Names hereby gives notice of the registration of the undermentioned place names.

Road Naming:

Change Request Number	Road Name	Locality	Naming Authority and Location
96313	Saxbee Way	Leopold	Greater Geelong City Council Formerly known as part Benita Place. The section to be renamed traverses north from Stringers Lane to the end of 58 Benita Place.
95478	Naming of 80 camping tracks and trails.	Rosebud, Rye, Sorrento	Mornington Peninsula Shire Council Located along the foreshores. For further details contact the naming authority, or see map at www.delwp.vic.gov.au/namingplaces

Office of Geographic Names Land Victoria 570 Bourke Street Melbourne 3000

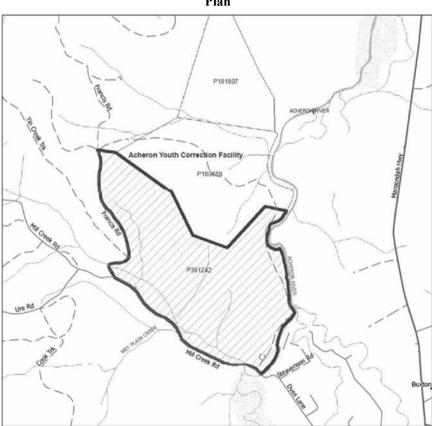
> JOHN E. TULLOCH Registrar of Geographic Names

LAND CONSERVATION (VEHICLE CONTROL) REGULATIONS 2013

Declaration of a Prohibited Access Area

I, Adam Fennessy, Secretary to the Department of Environment, Land, Water and Planning, having management and control of the Black Range State Forest, with the consent of the Minister administering the Land Conservation (Vehicle Control) Act 1972 required by regulation 11 of the Land Conservation (Vehicle Control) Regulation 2013, declare under regulation 9 of those Regulations, that the area bounded by the north side of Mill Creek Road from Acheron River to Francis Road, the east side of Francis Road from Mill Creek Road to un-named 4WD Track, the south side of Acheron Youth Correction Facility Crown Parcel and the west side of Acheron River from Mill Creek Road to Acheron Youth Correction Facility Crown Parcel and shown hatched in the Plan, and known as the Buxton Mountain Bike Park, is a prohibited access area for the use of all vehicles¹ from the first Tuesday after each Queen's Birthday Public Holiday to the last Friday before each Victorian third term School holidays.

This declaration expires on 18 September 2021.



Plan

Dated 10 November 2016

ADAM FENNESSY
Secretary to the
Department of Environment, Land, Water and Planning
(the body corporate established under section 6 of the
Conservation, Forests and Lands Act 1987)

¹ vehicles includes bicycles or other pedal-powered conveyances

Major Transport Projects Facilitation Act 2009

(Section 15)

APPOINTMENT OF PROJECT PROPONENT

I, Jacinta Allan MP, Minister for Public Transport, as Project Minister for the Caulfield Dandenong Rail Upgrade Project, being a project to which the **Major Transport Projects** Facilitation Act 2009 (other than Parts 3 and 8) applies, give notice pursuant to section 15 of that Act that I have appointed the Secretary to the Department of Economic Development, Jobs, Transport and Resources to be the project proponent for the Caulfield Dandenong Rail Upgrade Project.

Dated 3 November 2016

Responsible Minister HON. JACINTA ALLAN MP Minister for Public Transport

Marine Safety Act 2010

Section 208(2)

NOTICE OF BOATING ACTIVITY EXCLUSION ZONE

In accordance with section 208(2) of the **Marine Safety Act 2010** (Act) Gippsland Ports Committee of Management Inc., hereby gives notice that persons and vessels not registered and approved to take part in the Victorian Outboard Club Marlo Cup Race, are prohibited from entering or remaining in the waters of the Snowy River within the waters bounded by the following points detailed below in Table 1 between the hours of 8.00 am and 6.00 pm Saturday 10 December 2016.

Table 1		
POINT	LAT	LONG
1	37° 48′ 02″ S	148° 32′ 05″ E
2	37° 47′ 53″ S	148° 32′ 04″ E
3	37° 47′ 48″ S	148° 31′ 24″ E
4	37° 47′ 40″ S	148° 31′ 33″ E

Gippsland Ports Committee of Management has determined that this activity exclusion zone is a necessary measure to ensure the proposed activity can occur in the safest possible manner.

Dated 9 November 2016

DAVID TALKO-NICHOLAS
Team Leader
Maritime Services
As delegate of the Gippsland Ports Committee of Management

Marine Safety Act 2010

Section 208 (2)

NOTICE OF ACTIVITY EXCLUSION ZONE

In accordance with section 208(2) of the **Marine Safety Act 2010**, Parks Victoria (the waterway manager for the Yarra River upstream of the port waters of the Port of Melbourne) gives notice that the waters of the Yarra River between a diagonal line from the downstream edge of the VRA landing to the upstream edge of Federation Wharf and the upstream edge of Victoria Street Bridge are prohibited to all persons and vessels not registered to take part in the Head of the Yarra Rowing Regatta 2016. The exclusion zone takes effect between 9.30 am to 4.30 pm on Saturday 26 November 2016.

Dated 10 November 2016

BY ORDER OF PARKS VICTORIA

Project Development and Construction Management Act 1994

DIRECTIONS UNDER SECTION 30 RELATING TO PUBLIC CONSTRUCTION

- I, Robin Scott, Minister for Finance of the State of Victoria and Minister responsible for Part IV of the **Project Development and Construction Management Act 1994** (the 'Act'), under section 30 of the Act, by notice issue the following directions for public construction:
- Ministerial Direction 1 Tendering provisions for public construction; and
- Ministerial Direction 2 Contractual provisions for public construction.

These directions will take effect from 1 December 2016 and supersede the Ministerial Direction 1, version 3, effective from 1 June 2008, and Ministerial Direction 2, version 1, effective from 1 December 1996, which are repealed and replaced from the effective date.

Dated 8 November 2016

ROBIN SCOTT MP Minister for Finance

Urban Renewal Authority Victoria Act 2003

URBAN RENEWAL AUTHORITY VICTORIA

Division 5A – Charges

Notice of Amendment to the Interest Rate Applied on Unpaid Charges

In accordance with section 51ZC of the **Urban Renewal Authority Victoria Act 2003**, the Urban Renewal Authority Victoria (Places Victoria) has set the following interest rate of 10.5% which is to apply to the Infrastructure Recovery Charge in central Dandenong, for the financial year 2016/17.

Dated 24 October 2016

For and on behalf of Places Victoria SIMON WILSON General Manager Precincts Urban Renewal

BAYSIDE PLANNING SCHEME Notice of Approval of Amendment Amendment C124

The Minister for Planning has approved Amendment C124 to the Bayside Planning Scheme.

The Amendment comes into operation on the date this notice is published in the Government Gazette.

The Amendment amends the Municipal Strategic Statement of the Bayside Planning Scheme to implement the planning elements of the 'Bayside Integrated Transport Strategy' (2013), the 'Bayside Walking Strategy' (2015) and the 'Bayside Bicycle Strategy' (2013).

A copy of the Amendment can be inspected, free of charge, at the Department of Environment, Land, Water and Planning website at www.delwp.vic.gov.au/public-inspection and free of charge, during office hours, at the offices of the Bayside City Council, 76 Royal Avenue, Sandringham.

JASON CLOSE
Acting Director
State Planning Services
Department of Environment, Land, Water and Planning

Planning and Environment Act 1987

GREATER GEELONG PLANNING SCHEME

Notice of Approval of Amendment

Amendment C316

The Minister for Planning has approved Amendment C316 to the Greater Geelong Planning Scheme.

The Amendment comes into operation on the date this notice is published in the Government Gazette.

The Amendment implements the 'Lara Heritage Review, Phase 2 (revised 2016)' through the application of the Heritage Overlay to 23 new heritage places in Anakie, Lara, Little River and Lovely Banks; includes the review as a reference document in Clause 22.09; and includes 'Anakie, Lara & Lovely Banks Heritage Places Incorporated Plan May 2016' as an incorporated document in the schedule to Clause 81.01 to introduce permit exemptions to selected properties.

A copy of the Amendment can be inspected, free of charge, at the Department of Environment, Land, Water and Planning website at www.delwp.vic.gov.au/public-inspection and free of charge, during office hours, at the offices of the Greater Geelong City Council, 100 Brougham Street, Geelong.

KNOX PLANNING SCHEME

Notice of Approval of Amendment Amendment C137

The Minister for Planning has approved Amendment C137 to the Knox Planning Scheme.

The Amendment comes into operation on the date this notice is published in the Government Gazette.

The Amendment implements 'The Basin Built Form Guidelines, Knox City Council, May 2016' and 'Alchester Village Built Form Guidelines, Knox City Council, May 2016' by amending the Municipal Strategic Statement, Local Planning Policies, and the Design and Development Overlay Schedule 10, deleting the Design and Development Overlay Schedule 1, deleting the Design and Development Overlay Schedule 2 from some land, introducing a new Design and Development Plan Overlay Schedule 11, an Environmental Audit Overlay and rezoning relevant land in these activity centres.

A copy of the Amendment can be inspected, free of charge, at the Department of Environment, Land, Water and Planning website at www.delwp.vic.gov.au/public-inspection and free of charge, during office hours, at the offices of the Knox City Council, 511 Burwood Highway, Wantirna South, Victoria 3152.

JASON CLOSE
Acting Director
State Planning Services
Department of Environment, Land, Water and Planning

Planning and Environment Act 1987

MELBOURNE PLANNING SCHEME

Notice of Approval of Amendment

Amendment C259

The Minister for Planning has approved Amendment C259 to the Melbourne Planning Scheme.

The Amendment comes into operation on the date this notice is published in the Government Gazette.

The Amendment applies existing Design and Development Overlay – Schedule 32 (DDO32) to the properties at 120–162 Capel Street and 135–159 Peel Street, North Melbourne.

A copy of the Amendment can be inspected, free of charge, at the Department of Environment, Land, Water and Planning website at www.delwp.vic.gov.au/public-inspection and free of charge, during office hours, at the offices of the Melbourne City Council, Level 3, 240 Little Collins Street, Melbourne.

MELTON PLANNING SCHEME

Notice of Approval of Amendment Amendment C145

The Minister for Planning has approved Amendment C145 to the Melton Planning Scheme.

The Amendment comes into operation on the date this notice is published in the Government Gazette.

The amendment implements the 'Rockbank Precinct Structure Plan, August 2016' and 'Rockbank Development Contributions Plan, August 2016' by incorporating the documents into the Melton Planning Scheme, applying zones and overlays to the land and making a number of associated changes to other schedules and overlays.

A copy of the Amendment can be inspected, free of charge, at the Department of Environment, Land, Water and Planning website at www.delwp.vic.gov.au/public-inspection and free of charge, during office hours, at the offices of the Victorian Planning Authority and Melton City Council at 232 High Street, Melton, Victoria 3337.

JASON CLOSE
Acting Director
State Planning Services
Department of Environment, Land, Water and Planning

Planning and Environment Act 1987

MILDURA PLANNING SCHEME Notice of Approval of Amendment Amendment C89

The Minister for Planning has approved Amendment C89 to the Mildura Planning Scheme.

The Amendment comes into operation on the date this notice is published in the Government Gazette.

The Amendment implements the findings of the 'Mildura Housing and Settlement Strategy 2013', some of the findings of the 'Review of Planning Controls for the Mildura Older Irrigated Areas 2014' and some aspects of the 'Mildura Planning Scheme Review Report 2014' by substantially amending the Municipal Strategic Statement, introducing a new local planning policy on healthy and sustainable neighbourhood design at Clause 22, amending existing zone schedules, introducing three new zones and schedules into the planning scheme, rezoning land in Mildura and surrounding townships and rural settlements, applying and amending overlay controls (including the introduction of three new Schedules to the Development Plan Overlay) and introducing a modified 'Mildura Older Irrigation Areas Incorporated Document, August 2016'.

A copy of the Amendment can be inspected, free of charge, at the Department of Environment, Land, Water and Planning website at www.delwp.vic.gov.au/public-inspection and free of charge, during office hours, at the offices of the Mildura Rural City Council, 76–84 Deakin Avenue, Mildura (corner of Ninth Street).

MONASH PLANNING SCHEME

Notice of Approval of Amendment

Amendment C128

The Minister for Planning has approved Amendment C128 to the Monash Planning Scheme.

The Amendment comes into operation on the date this notice is published in the Government Gazette.

The Amendment provides for the variation of the restrictive covenant contained in Instrument K741491 to allow for the construction of a movable, dependent person's unit on land at 65 Garnett Road, Wheelers Hill, by including the land in the Schedule to Clause 52.02.

A copy of the Amendment can be inspected, free of charge, at the Department of Environment, Land, Water and Planning website at www.delwp.vic.gov.au/public-inspection and free of charge, during office hours, at the offices of the Monash City Council, at 293 Springvale Road, Glen Waverley.

JASON CLOSE
Acting Director
State Planning Services
Department of Environment, Land, Water and Planning

Planning and Environment Act 1987

SOUTH GIPPSLAND PLANNING SCHEME

Notice of Approval of Amendment Amendment C81

The Minister for Planning has approved Amendment C81 to the South Gippsland Planning Scheme.

The Amendment comes into operation on the date this notice is published in the Government Gazette.

The Amendment introduces the Corner Inlet Dynamic Storm Tide Modelling Assessment as a reference document and amends the Municipal Strategic Statement at Clauses 21.07 and 21.15, applies the modelling by amending the mapped areas of the Land Subject to Inundation Overlay and amends the associated Schedule to Clause 44.04. The Amendment also removes Schedule 6 to Clause 42.01 and associated planning scheme maps.

A copy of the Amendment can be inspected, free of charge, at the Department of Environment, Land, Water and Planning website at www.delwp.vic.gov.au/public-inspection and free of charge, during office hours, at the offices of the South Gippsland Shire Council, 9 Smith Street, Leongatha.

BRIMBANK PLANNING SCHEME

Notice of Lapsing of Amendment

Amendment C130

The Brimbank City Council has resolved to abandon Amendment C130 to the Brimbank Planning Scheme.

The Amendment C130 proposed to remove 129–131 Durham Road, Sunshine, from the heritage precinct and introduce an individual heritage overlay to the site.

The Amendment C130 lapsed on 16 August 2016.

ORDERS IN COUNCIL

Crown Land (Reserves) Act 1978

DISSOLUTION OF INCORPORATED COMMITTEES OF MANAGEMENT

Order in Council

The Governor in Council under section 14A(7) of the Crown Land (Reserves) Act 1978 dissolves the incorporated committees of management described hereunder:

- 1. the Trentham Mechanics Institute Reserve Committee of Management Incorporated constituted by Order in Council of 18 June 1991 and published in the Government Gazette on 19 June 1991 page 1624; File ref: Rs 02874 [0615947];
- 2. the Underbool School Bushland Reserve Committee Incorporated constituted by Order in Council of 23 July 2013 and published in the Government Gazette on 25 July 2013 page 1694; File ref: 2008504;
- 3. the Malone Park Committee of Management Incorporated constituted by Order in Council of 16 December 2003 and published in the Government Gazette on 18 December 2003 page 3258; File ref: Rs 05359 [0606688].

This Legislative Instrument is effective from the date on which it is published in the Government Gazette.

Dated 15 November 2016 Responsible Minister HON LILY D'AMBROSIO MP Minister for Energy, Environment and Climate Change

ANDREW ROBINSON Clerk of the Executive Council

Crown Land (Reserves) Act 1978

INCORPORATION OF COMMITTEES OF MANAGEMENT Order in Council

The Governor in Council, under section 14A(1) of the **Crown Land (Reserves) Act 1978**, being satisfied that it is in the public interest to declare to be corporations the committees of management appointed under section 14(2) of the Act of the lands described in Column 2 hereunder:

- (a) declares that the committees of management shall be corporations;
- (b) assigns the names shown in Column 1 to the corporations.

Schedule G11/2016

Column 1 Corporate name	Column 2 Crown Reserves currently managed by Committee
Tintaldra Recreation Reserve Committee Incorporated	The Crown land in the Parish of Tintaldra temporarily reserved as a site for Public Recreation by Order in Council of 16 March 1960 and published in the Government Gazette on 23 March 1960 – page 1015. File Ref: Rs 7915, 1104558.
Rheola Pioneers Memorial Park Reserve Committee Incorporated	The remaining Crown land in the Parish of Kingower temporarily reserved for a Racecourse and other purposes of Public Recreation by Order in Council of 29 April 1908 (vide Government Gazette on 13 May 1908 – page 2636) and Crown Allotment 2D, Section 2, Parish of Kingower temporarily reserved for Racecourse and Recreation by Order in Council of 14 November 1989 (vide Government Gazette on 22 November 1989 – page 2981). File Ref: Rs 689, 06COM6627.

This Legislative Instrument is effective from the date on which it is published in the Government Gazette.

Dated 15 November 2016 Responsible Minister HON LILY D'AMBROSIO MP Minister for Energy, Environment and Climate Change

ANDREW ROBINSON Clerk of the Executive Council

This page was left blank intentionally

This page was left blank intentionally

This page was left blank intentionally

PRICING FOR SPECIAL GAZETTE, PERIODICAL GAZETTE AND VICTORIAN LEGISLATION

Retail price varies according to the number of pages in each Victoria Government Special Gazette, Victoria Government Periodical Gazette and Victorian legislation. The table below sets out the prices that apply.

Price Code	No. of Pages (Including cover and blank pages)	Price*
A	1–16	\$4.00
В	17–32	\$6.00
С	33–48	\$8.20
D	49–96	\$12.90
Е	97–144	\$16.60
F	145–192	\$19.70
G	193–240	\$22.70
Н	241–288	\$24.10
I	289–352	\$27.20
J	353–416	\$31.70
K	417–480	\$36.20
L	481–544	\$42.20
M	545–608	\$48.25
N	609–672	\$53.35
О	673–736	\$60.30
P	737–820	\$66.45
#Q	821–886	\$72.25
#R	887–950	\$77.05
#S	951–1016	\$82.30
#T	1017–1080	\$87.40
#U	1081–1146	\$92.65
#V	1147–1210	\$98.10
#W	1211–1276	\$103.20
#X	1277–1340	\$108.80
#Y	1341–1406	\$113.70

Price Code	No. of Pages (Including cover and blank pages)	Price*
#Z	1407–1470	\$119.05
#ZA	1471–1536	\$124.70
#ZB	1537–1610	\$129.45
#ZC	1611–1666	\$134.90
#ZD	1667–1730	\$140.00
#ZE	1731–1796	\$145.65
#ZF	1797–1860	\$150.90
#ZG	1861–1926	\$155.85
#ZH	1927–1990	\$161.50
#ZI	1991–2056	\$166.60

^{*} All prices include GST

[#] Printed as two volumes

The Victoria Government Gazette is published by Blue Star Print with the authority of the Government Printer for the State of Victoria

© State of Victoria 2016

This publication is copyright. No part may be reproduced by any process except in accordance with the provisions of the Copyright Act.

Address all enquiries to the Government Printer for the State of Victoria
Level 2, 1 Macarthur Street
Melbourne 3002
Victoria Australia

How To Order				
	Retail & Victoria Government Gazette Mail Sales Level 5, 460 Bourke Street Melbourne 3000			
		PO Box 1957 Melbourne 3001		
		DX 106 Melbourne		
	Telephone	(03) 8523 4601		
FAX	Fax	(03) 9600 0478		
	email	gazette@bluestargroup.com.au		

Recommended Retail Price \$2.10 (includes GST)