

# Victoria Government Gazette

By Authority of Victorian Government Printer

## No. G 6 Thursday 11 February 2016

www.gazette.vic.gov.au

# GENERAL

TABLE	TABLE OF PROVISIONS						
Private Advertisements Victoria Police – Homicide of Richard Mladenich \$1,000,000 Reward Land Act 1958 – Melbourne Gun Club Inc.	175 175	Sales by the Sheriff Harry Thomas Cowper-Smith Frontlink Pty Ltd Tian Shan Li and Lin Na Li	179 179 179				
Dissolution of Partnership		Government and Outer Budget Sector					
J, KJ and VE Micheel	175	Agencies Notices	181				
Estates of Deceased Persons		Orders in Council	216				
Arthur J. Dines & Co.	175	Crown Land (Reserves);					
Birch Ross & Barlow	175	Land					
Brendan Holland & Michael Cahir	176						
Cornwall Stodart Lawyers	176						
Denis Wright and Roslyn Wright	176						
Hutchinson Legal	176						
Khor & Burr	176						
Kirby & Co.	176						
MCL Legal	177						
M&K Lawyers Group Pty Ltd	177						
McCluskys Lawyers	177						
Mahons with Yuncken & Yuncken	177						
Mark Caldwell	177						
Mills Oakley Lawyers	177						
Pearce Webster Dugdales	177						
Ralph James Smith	178						
Samuel Kilkenny	178						
Sandhurst Trustees Limited	178						
Slater & Gordon	178						
Tragear & Harris Lawyers	178						
Tucker Partners	178						
Wollerman Shacklock Lawyers	179						

## **Advertisers Please Note** As from 11 February 2016

The last Special Gazette was No. 12 dated 9 February 2016. The last Periodical Gazette was No. 1 dated 27 May 2015.

## How To Submit Copy

- See our webpage www.gazette.vic.gov.au
- or contact our office on 8523 4601 between 8.30 am and 5.30 pm Monday to Friday

## PRIVATE ADVERTISEMENTS



VICTORIA POLICE HOMICIDE OF RICHARD MLADENICH \$1,000,000 REWARD

The co-operation of the public is sought to establish the identity of the person or persons responsible for the death of Richard Mladenich at St Kilda on 16 May 2000.

A reward of up to one million dollars (\$1,000,000) will be paid at the discretion of the Chief Commissioner of Police for information leading to the apprehension and subsequent conviction of the person or persons responsible for the murder of Richard Mladenich.

In appropriate cases, the Director of Public Prosecutions may consider, according to established guidelines, the granting of indemnification from prosecution to any person who provides information as to the identity of the principal offender or offenders in this matter.

Any information given will be treated as confidential and may be given at any time to Crime Stoppers on 1800 333 000.

Any payment will be subject to the applicant signing a deed of confidentiality prior to payment.

GRAHAM ASHTON Chief Commissioner of Police

#### Land Act 1958

Notice is hereby given that Melbourne Gun Club Inc. has applied for a lease pursuant to section 134 of the Land Act 1958 for a term of twenty-one (21) years in respect of Allotment B3, Section 4, Parish of Yering, containing 14.88 hectares as a site for 'a gun club and associate activities'.

## NOTICE OF DISSOLUTION OF PARTNERSHIP

Notice is hereby given that the partnership between John Micheel, Valda Micheel and Kenneth Micheel, trading under the name of J, KJ and VE Micheel (ABN 70 188 701 223), was dissolved on 18 December 2015. Any enquiries can be directed to O'Farrell Robertson McMahon, PO Box 1111, Bendigo, Victoria 3552.

INES GOBBO, late of 970 Plenty Road, South Morang, in the State of Victoria, pensioner, deceased.

Creditors, next-of-kin and others having claims in respect of the estate of the deceased, who died on 14 September 2015, are required by the executrices, Angelina Zampichelli and Eda Conte, care of Arthur J. Dines & Co., solicitors, 2 Enterprise Drive, Bundoora, in the said State, to send particulars to them by 11 April 2016, after which date the executrices may convey or distribute the assets, having regard only to claims to which they have notice.

Dated 11 February 2016

ARTHUR J. DINES & CO., solicitors, 2 Enterprise Drive, Bundoora 3083.

CVETKO KOTEVSKI, late of 14 Alchester Court, Thomastown, in the State of Victoria, pensioner, deceased.

Creditors, next-of-kin and others having claims in respect of the estate of the deceased, who died on 18 August 2015, are required by the executor, Chris Kotevski, care of Arthur J. Dines & Co., solicitors, 2 Enterprise Drive, Bundoora, in the said State, to send particulars to him by 11 April 2016, after which date the executor may convey or distribute the assets, having regard only to claims to which he has notice.

Dated 11 February 2016

ARTHUR J. DINES & CO., solicitors, 2 Enterprise Drive, Bundoora 3083.

JENNIFER WATERMAN, late of 10 Fraser Street, Birchip, Victoria, travel consultant, deceased.

Creditors, next-of-kin and others having claims in respect of the estate of the deceased, who died on 27 June 2014, are required by the personal representative, Dennis John Smith, in the Will called Denis Smith, to send particulars of their claims to him, care of the undermentioned lawyers, by 22 April 2016, after which date the personal representative may convey or distribute the assets, having regard only to the claims of which he then has notice. Probate was granted in Victoria on 24 November 2015.

BIRCH ROSS & BARLOW, lawyers, 50 Bair Street, Leongatha, Victoria 3953.

Re: Estate of RONALD SHURLY CUSACK, late of Unit 2, 6 Kingswood Road, Cheltenham, Victoria, deceased.

Creditors, next-of-kin or others having claims in respect of the estate of the deceased, who died on 15 October 2015, are required by the trustee, Ross Cusack, to send particulars of their claims to the trustee, care of the undermentioned legal practitioners, by a date not later than two months from the date of publication of this notice, after which date the trustee may convey or distribute the assets, having regard only to the claims of which he then has notice.

BRENDAN HOLLAND & MICHAEL CAHIR, legal practitioners,

130 Balcombe Road, Mentone 3194.

Re: ADRIAN GIBSON, late of 19 Adelaide Street, Armadale, Victoria, grazier, deceased.

Creditors, next-of-kin and others having claims in respect of the estate of the deceased, who died on 30 April 2015, are required by the trustees, Judy Margaret Gibson and John Francis Chamberlin, to send particulars to the trustees, care of the undermentioned lawyers, by a date not later than two months from the date of publication hereof, after which date the trustees may convey or distribute the assets, having regard only to the claims of which they have notice.

CORNWALL STODART LAWYERS, Level 10/114 William Street, Melbourne 3000.

PATRICK JOHN WRIGHT, 46 Percy Street, Newport, retired.

Creditors, next-of-kin and all others having claims in respect of the deceased, who died on 29 August 2015, are required by the executors, Roslyn Wright, 46 Percy Street, Newport, and Denis Wright, 185 Windermere Road, Lara, to send particulars of such claims to the said executors by 2 June 2016, after which date the executors will distribute the assets, having regard only to the claims of which they have notice.

Re: JUNE ALLISON NEUENDORF, deceased, late of 7 Boyd Street, Doncaster, Victoria.

Creditors, next-of-kin and others having claims in respect of the estate of the deceased, who died on 29 July 2015, are required by the executors, Bruce Leonard Edwards and Susan Margaret Edwards, to send particulars to the executors, care of the undersigned solicitors, by 12 April 2016, after which date the executors may convey or distribute the assets, having regard only to the claims of which they then have notice.

HUTCHINSON LEGAL, PO Box 450, Ringwood, Victoria 3134.

Re: JESSIE LYNDON McBEAN, late of Room 23, 15 Emerald–Monbulk Road, Emerald, Victoria 3782, retired nursing tutor, deceased.

Creditors, next-of-kin and others having claims in respect of the estate of the above deceased, who died at Upper Ferntree Gully on 2 July 2015, are required by the substituted executors of the said deceased, Donald Lyston Chisholm and John Lyston Chisholm, to send particulars to them, care of the undermentioned solicitors, by 13 April 2016, after which date the substituted executors may convey or distribute the assets, having regard only to the claims of which they then have notice.

KHOR & BURR, solicitors,

Suite 1, 594 St Kilda Road, Melbourne 3004.

CHRISTOPHER JAMES ULBRICK, late of 7/67 Collins Street, Thornbury, Victoria, deceased.

Creditors, next-of-kin and others having claims in respect of the estate of the deceased, who died on 25 June 2014, are required by Catherine Mary Ulbrick, the administrator of the estate of the deceased, to send particulars of their claims to her, care of the undermentioned solicitor, by 1 May 2016, after which date she will convey or distribute the assets, having regard only to the claims of which she then has notice.

KIRBY & CO., solicitors,

Level 4, 488 Bourke Street, Melbourne 3000.

FAYE BERNICE ADAMS, late of Goodwin Village, 20 Camp Street, Donald, Victoria 3480, retired bank clerk, deceased.

Creditors, next-of-kin and others having claims in respect of the estate of the abovenamed deceased, who died on 21 May 2015, are required by the executors, Colin Geoffrey Adams and Barry Stuart Adams, care of the undermentioned solicitors, to send particulars of their claims to them by 18 July 2016, after which date the executors may convey or distribute the assets, having regard only to the claims of which they then have notice.

MCL LEGAL,

78 Napier Street, St Arnaud, Victoria 3478.

Re: JACOB DE VISSER, in the Will called John De Visser, also known as John Jacob De Visser, late of 24 Old Telegraph Road West, Drouin, Victoria, business owner, deceased.

Creditors, next-of-kin and others having claims in respect of the estate of the deceased, who died on 3 May 2015, are required by the trustee, Tristesse Joy De Visser, care of 40–42 Scott Street, Dandenong, Victoria 3175, to send particulars to the trustee by 11 April 2016, after which date the trustee may convey or distribute the assets, having regard only to the claims of which the trustee has notice.

M&K LAWYERS GROUP PTY LTD, 40–42 Scott Street, Dandenong 3175.

GUISEPPE DI TULLIO, also known as Joseph Di Tullio, late of 47 Rosanna Street, Carnegie, Victoria, retired, deceased.

Creditors, next-of-kin and others having claims in respect of the estate of the deceased, who died on 18 November 2015, are required by the executors to send particulars of their claims to the undermentioned lawyers by 11 April 2016, after which date the executors may convey or distribute the estate, having regard only to the claims of which they have notice.

McCLUSKYS LAWYERS, 111 Bay Street, Port Melbourne, Victoria 3207.

Re: GWENYTH MARGARET RUFFIN, late of 45 Raleigh Street, Forest Hill, Victoria, deceased.

Creditors, next-of-kin and others having claims in respect of the estate of the deceased, who died on 10 August 2015, are required by the trustees, Andrew John Ruffin and Anthony Stewart Ruffin, to send particulars to the trustees, care of the undermentioned solicitors, by 15 April 2016, after which date the trustees may convey or distribute the assets, having regard only to the claims of which the trustees then have notice.

MAHONS with Yuncken & Yuncken, solicitors, 101/177 Surrey Road, Blackburn 3130. CD:HP:2152023

Re: NORBERT SERGE BIELESCHOW, late of 22 Hawthorn Glen, Hawthorn, Victoria, antique dealer, deceased.

Creditors, next-of-kin and others having claims in respect of the estate of the deceased, who died on 13 April 2012, are required by the trustees, Gregory Valles and Daniele Agnoletto, to send particulars to the trustees, care of the undermentioned solicitors, by a date not later than two months from the date of publication of this notice, after which date the trustees may convey or distribute the assets, having regard only to the claims of which the trustees have notice.

MARK CALDWELL, lawyer, 133 Winmalee Road, Balwyn 3103.

KIM LOON PAUL GARY TAN, also known as Tan Kim Loon Paul Gary, late of 51, Ewe Boon Road, #04–04, Singapore 259345, deceased.

Creditors, next-of-kin and others having claims in respect of the estate of the deceased, who died on 17 September 2014, are required by the executors, Michelle Georgie Tan, Simone Tracy Tan and Chee Kin Ho, care of Mills Oakley Lawyers, Level 6, 530 Collins Street, Melbourne, Victoria, to send particulars to them by the date 11 April 2016, after which date the executors may convey or distribute the assets, having regard only to the claims of which the executors then have notice.

Re: PATRICIA MARY KEARNEY, deceased.

Creditors, next-of-kin and others having claims in respect of the estate of the deceased, who died on 15 November 2015, are required by the trustee, Anthony Hine Walstab, to send particulars to him, care of the undermentioned solicitors, by 29 April 2016, after which date he may convey or distribute the assets, having regard only to the claims of which he then has notice.

PEARCE WEBSTER DUGDALES, lawyers, 4th Floor, 379 Collins Street, Melbourne 3000.

BRIAN JOHN BREWSTER, late of St Laurence Park, 81 Mitchell Drive, Lara, Victoria, pensioner, deceased.

Creditors, next-of-kin and others having claims in respect of the estate of the abovenamed deceased, who died on 18 August 2015, are required by the trustee, Clifford Ryan, to send particulars of their claims to the trustee, in the care of the undermentioned legal practitioner, by 6 May 2016, after which date the trustee may convey or distribute the assets, having regard only to the claims of which they then have notice.

RALPH JAMES SMITH, solicitor, 6 The Centreway, Lara, Victoria 3212.

FRANCES MARGARET KILKENNY, late of 65 Napier Street, Essendon, Victoria, widow, deceased.

Creditors, next-of-kin and others having claims in respect of the estate of the abovenamed deceased, who died on 14 August 2015, are required by Benjamin James Kilkenny and Samuel Thomas Kilkenny, the executors of the Will, to send particulars of such claims to them, care of Samuel Kilkenny, PO Box 275, Collins Street West, Melbourne, Victoria 8007, by 15 April 2016, after which date the executors will distribute the assets, having regard only to the claims of which they then have notice.

Re: NELLIE AGNES DALE, late of Bethlehem Aged Care, 36–42 Specimen Hill Road, Golden Square, Bendigo, Victoria, home duties, deceased.

Creditors, next-of-kin and others having claims in respect of the estate of the deceased, who died on 31 August 2015, are required by the trustees, Geoffrey Allan Dale and Diane Joy Tresize, care of Sandhurst Trustees, 18 View Street, Bendigo, Victoria, to send particulars to the trustee by 13 April 2016, after which date the trustees may convey or distribute the assets, having regard only to the claims of which the trustee then has notice.

SANDHURST TRUSTEES LIMITED, 18 View Street, Bendigo 3550.

Creditors, next-of-kin and others having claims in respect of the estate of JENNIFER ANN BAKER, deceased, late of 7 Latrobe Street, Footscray, teacher, who died on 5 September 2015, are requested to send particulars of their claims to the executor, Rabia Zainab Javed, care of the undersigned solicitors, by 15 April 2016, after which date she will convey or distribute the assets, having regard only to the claims of which she then has notice.

SLATER & GORDON, solicitors, 100 Paisley Street, Footscray 3011.

Creditors, next-of-kin and others having claims in respect of the estate of JOAN OLIVE WHITE, deceased, late of Grandridge Lodge, 4–6 Brennan Street, Mirboo North, retired, who died on 25 July 2015, are requested to send particulars of their claims to the executors, Stephen John White and Ruth Maree Ryan, care of the undersigned solicitors, by 15 April 2016, after which date they will convey or distribute the assets, having regard only to the claims of which they then have notice.

SLATER & GORDON, solicitors, 100 Paisley Street, Footscray 3011.

Re: LENCIA BURTON PATTINSON, late of Sheridan Hall Aged Care, Suite 7, 10 Marion Street, Brighton, Victoria 3186, widow, deceased.

Creditors, next-of-kin and others having claims in respect of the estate of the deceased, who died on 29 October 2015, are required by the executors, Warwick Hilton Pattinson and Kimpton John Harris, to send particulars to them, care of the undermentioned solicitors, by 15 April 2016, after which date the executors may convey and distribute the assets, having regard only to the claims of which they then have notice.

TRAGEAR & HARRIS LAWYERS, 1/23 Melrose Street, Sandringham 3191.

Re: HENDRICUS FRANCISCUS MARIA VAN DE PAVERD, late of 3 Endeavour Court, Shepparton 3630.

Creditors, next-of-kin and others having claims in respect of the estate of the deceased, who died on 3 October 2015, are required by the executors, Luke Matthew Paverd and Peter Andrew van de Paverd, to send particulars of their claim to them, care of the undermentioned solicitors, by 11 April 2016, after which date the said executors may convey or distribute the assets, having regard only to the claims of which they then have notice.

TUCKER PARTNERS,

Level 34, 360 Collins Street, Melbourne 3000.

WILLIAM ALFRED RAYMOND, late of 1 Gillard Street, Burwood, Victoria, deceased.

Creditors, next-of-kin and others having claims in respect of the estate of the abovenamed deceased, who died on 31 October 2015, are required by the executors, Scott William Raymond and John Christopher Gruppetta, care of Wollerman Shacklock Lawyers, 2/8 Gloucester Avenue, Berwick, Victoria, to send particulars of their claims to them by 12 April 2016, after which date the executors may convey or distribute the assets and distribute the estate, having regard only to the claims of which they then have notice. Probate was granted in Victoria on 1 February 2016.

WOLLERMAN SHACKLOCK LAWYERS, 8 Gloucester Avenue, Berwick 3806.

#### ADVERTISEMENT OF AUCTION BY THE SHERIFF

On Thursday 17 March 2016 at 1.30 pm in the afternoon at the Sheriff's Office, 444 Swanston Street, Carlton (unless process be stayed or satisfied).

All the estate and interest (if any) of Harry Thomas Cowper-Smith of Flat 11, 12 Rosedale Avenue, Glen Huntly, sole proprietor of an estate in fee simple in the land described on Certificate of Title Volume 08698 Folio 728, upon which is erected a residential unit and known as Flat 11, 12 Rosedale Avenue, Glen Huntly, will be auctioned by the Sheriff.

Covenant C919767 affects the said estate and interest. The Sheriff is unable to provide access to this property.

Terms: 10% deposit on the fall of the hammer. Balance within 14 days unless as stated in particulars of sale in contract of sale. Payment is by cheque only.

Please contact Sheriff's Asset Administration Services by email at realestatesection@justice. vic.gov.au for an information sheet on Sheriff's auctions, a contract of sale and any other enquiries.

#### SHERIFF

#### ADVERTISEMENT OF AUCTION BY THE SHERIFF

On Thursday 17 March 2016 at 1.30 pm in the afternoon at the Sheriff's Office, 444 Swanston Street, Carlton (unless process be stayed or satisfied).

All the estate and interest (if any) of Frontlink Pty Ltd of Suite 1, Level 1, 38 Margaret Street, Moonee Ponds, sole proprietor of an estate in fee simple in the land described on Certificate of Title Volume 11435 Folio 239, which consists of approximately 1.755 hectares of vacant land and known as 181 Grices Road, Clyde North, will be auctioned by the Sheriff.

Notice Section 201UB **Planning and Environment Act 1987** AH336996N, Agreement Section 173 **Planning and Environment Act 1987** AK433608J and Agreement Section 173 **Planning and Environment Act 1987** AK433623N affect the said estate and interest. The Sheriff is unable to provide access to this property.

This property is subject to GST.

Terms: 10% deposit on the fall of the hammer. Balance within 14 days unless as stated in particulars of sale in contract of sale. Payment is by cheque only.

Please contact Sheriff's Asset Administration Services by email at realestatesection@justice. vic.gov.au for an information sheet on Sheriff's auctions, a contract of sale and any other enquiries.

SHERIFF

## ADVERTISEMENT OF AUCTION BY THE SHERIFF

On Thursday 17 March 2016 at 1.30 pm in the afternoon at the Sheriff's Office, 444 Swanston Street, Carlton (unless process be stayed or satisfied).

All the estate and interest (if any) of Tian Shan Li and Lin Na Li of 6 Sapphire Close, Point Cook, as shown on Certificate of Title as Tianshan Li and Linna Li, joint proprietors of an estate in fee simple in the land described on Certificate of Title Volume 10356 Folio 749, upon which is erected a residential home and known as 6 Sapphire Close, Point Cook, will be auctioned by the Sheriff.

Registered Mortgage (Dealing Number AK139598Y), Registered Caveat (Dealing Number AK886474Y), Registered Caveat (Dealing Number AL876835Q) and Owners Corporation 1 Plan No. PS403708H affect the said estate and interest. The Sheriff is unable to provide access to this property. Terms: 10% deposit on the fall of the hammer. Balance within 14 days unless as stated in particulars of sale in contract of sale. Payment is by cheque only.

Please contact Sheriff's Asset Administration Services by email at realestatesection@justice. vic.gov.au for an information sheet on Sheriff's auctions, a contract of sale and any other enquiries.

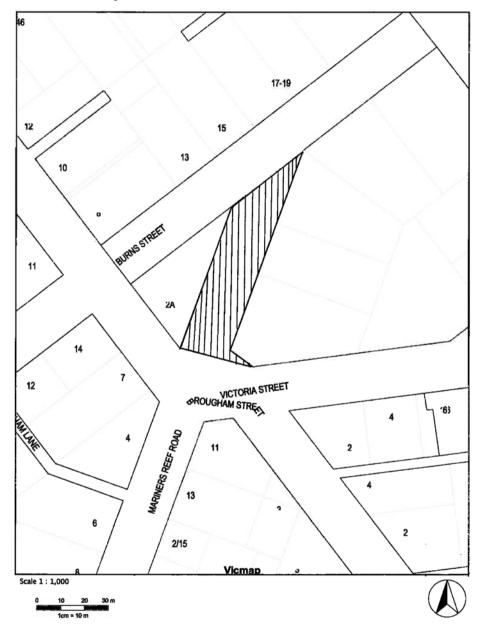
SHERIFF

## GOVERNMENT AND OUTER BUDGET SECTOR AGENCIES NOTICES

## CENTRAL GOLDFIELDS SHIRE COUNCIL

### Road Discontinuance

At its Ordinary Meeting of 24 November 2015, and in accordance with section 206, Schedule 10 Clause 3 of the Local Government Act 1989, Council resolved to discontinue that section of Mariners Reef Road, Maryborough, Victoria, between Kars and Brougham/Victoria Streets as indicated on the attached plan, and transfer that land to the Crown.

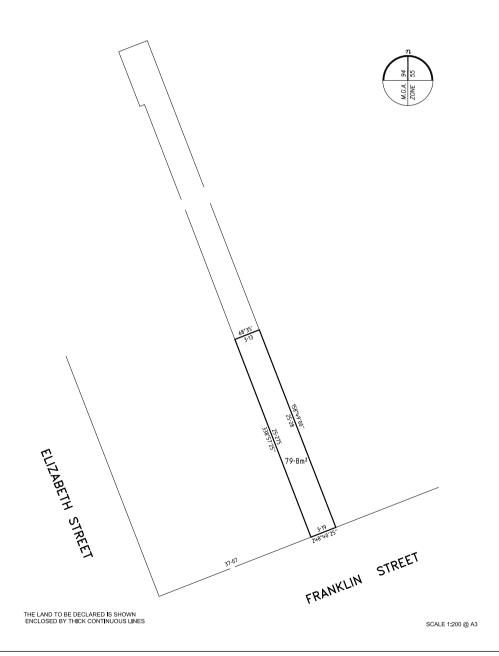


## MELBOURNE CITY COUNCIL

Public Highway Declaration

Pursuant to section 204(1) of the Local Government Act 1989 (Act), the Melbourne City Council declares the road shown enclosed by thick continuous lines on the plan hereunder as a public highway for the purposes of the Act.

## PLAN FOR PUBLIC HIGHWAY DECLARATION PURPOSES

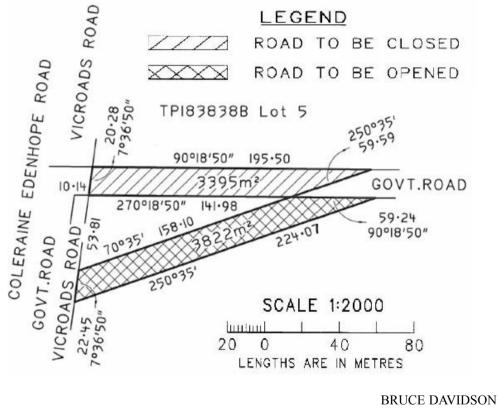




# Southern Grampians

## NOTICE OF ROAD DEVIATION

Under section 206, Schedule 10, Clause 2 of the **Local Government Act 1989**, the Southern Grampians Shire Council, at its Ordinary Meeting held on Wednesday 14 October 2015, having complied with section 223 of the Act and having determined the road shown hatched on the plan below was closed in 1959 due to safety issues and the road cross-hatched on the map below was substituted as the deviated road to be transferred to Crown land, hereby gives notice of its intention to commence work to give effect to the road deviation described in this gazettal notice.



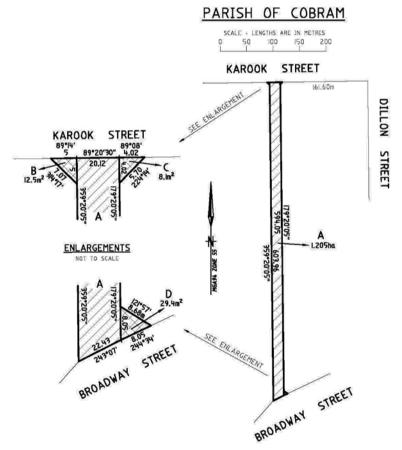
Interim Chief Executive Officer



#### ROAD DISCONTINUANCE

#### Hamilton Lane, Cobram

Under section 206 and Schedule 10, Clause 3 of the **Local Government Act 1989**, Moira Shire Council has resolved that Hamilton Lane, Cobram, as shown hatched, cross-hatched and marked 'A', 'B', 'C' and 'D' on the plan, is not reasonably required as a road for public use and resolved to discontinue the road and transfer the land to the Crown.



The road shown hatched and marked 'A' is a GOVERNMENT ROAD.

As to the road shown cross-hatched and marked 'B':

- This is Road R1 on LP122257, being the land in Certificate of Title Volume 8035 Folio 287.
- The Registered Proprietor of Certificate of Title Volume 8035 Folio 287 is 'Murray Goulburn Co-operative Co. Ltd'.
- This road contains water, electrical, and telecommunication assets.
- This road is to be discontinued and sold to an adjoining owner, subject to any right, power or interest held by Goulburn Valley Water Corporation in the road in connection with any sewers, drains or pipes under the control of the authority in or near the road.

- This road is to be discontinued and sold to an adjoining owner, subject to any right, power or interest held by Powercor Australia Ltd in the road in connection with any electricity assets under the control of the authority in or near the road.
- This road is to be discontinued and sold to an adjoining owner, subject to any right, power or interest held by Telstra Corporation Limited in the road in connection with any telecommunication assets under the control of the authority in or near the road.

As to the road shown cross-hatched and marked 'C':

- This is part of Road R1 on LP22274, being part of the land in Certificate of Title Volume 7774 Folio 100.
- The Registered Proprietor of Certificate of Title Volume 7774 Folio 100 is 'Camber Park Pty Ltd'.
- This road contains water, electrical, and telecommunication assets.
- This road is to be discontinued and sold to an adjoining owner, subject to any right, power or interest held by Goulburn Valley Water Corporation in the road in connection with any sewers, drains or pipes under the control of the authority in or near the road.
- This road is to be discontinued and sold to an adjoining owner, subject to any right, power or interest held by Powercor Australia Ltd in the road in connection with any electricity assets under the control of the authority in or near the road.
- This road is to be discontinued and sold to an adjoining owner, subject to any right, power or interest held by Telstra Corporation Limited in the road in connection with any telecommunication assets under the control of the authority in or near the road.

As to the road shown cross-hatched and marked 'D':

- This is part of Road R1 on LP22274, being part of the land in Certificate of Title Volume 7774 Folio 100.
- The Registered Proprietor of Certificate of Title Volume 7774 Folio 100 is 'Camber Park Pty Ltd'.
- This road contains sewerage assets.
- This road is to be discontinued and sold to an adjoining owner, subject to any right, power or interest held by Goulburn Valley Water Corporation in the road in connection with any sewers, drains or pipes under the control of the authority in or near the road.

MARK HENDERSON Chief Executive Officer

#### SHIRE COUNCIL PROPOSED LOCAL LAW NO. 3 – OPERATION AND MAINTENANCE OF ONSITE WASTEWATER TREATMENT SYSTEMS

Pursuant to section 119 of the Local Government Act 1989, notice is hereby given that the Hepburn Shire Council has adopted Local Law No. 3 – Operation and Maintenance of Onsite Wastewater Treatment Systems.

The title of the Local Law is Local Law No. 3 – Operation and Maintenance of Onsite Wastewater Treatment Systems.

The purpose and general purport of the Local Law is to:

- a) provide a mechanism for Council to ensure the ongoing operation and maintenance of onsite wastewater treatment systems so that they do not:
  - (1) cause a nuisance to others because of odour;
  - (2) cause a nuisance to others because of discharge;
  - (3) cause or could cause a risk to public health; and
  - (4) cause or potentially cause environmental or property damage.
- b) provide a mechanism for Council to require the owner or occupier of the land on which an onsite wastewater treatment system is installed to:
  - make the onsite wastewater treatment system available for inspection by an authorised officer when requested to do so;
  - ii. ensure that the owners or occupiers of high-risk properties as identified in the Domestic Wastewater Management Plan must provide a status report by a suitably qualified professional or servicing agent. The owner/occupier of the land must submit the report to Council within 90 days of the issue date of the initial request by Council; and
  - iii. have the septic tank inspected by a suitably qualified professional or servicing agent including submission of a regular maintenance report as required by EPA Certificates of Approval or as

required by any conditions contained on any approved Onsite Wastewater Treatment System (Septic Tank) permit issued by Council. The owner/ occupier of the land must submit the report to Council within 30 days of the maintenance inspection.

Note: This requirement cannot be retrospectively applied to any system that has been lawfully installed and is operating where the system is not causing a public health nuisance, or where no permit conditions were required when the Onsite Wastewater Treatment System permit was granted.

c) provide a mechanism for Council should an authorised officer determine that an onsite wastewater treatment system is operating or maintained contrary to subclause (2.1). The owner or occupier of the land on which the septic system is located may be required to modify the system to the standards prescribed in the EPA Code of Practice for Onsite Wastewater Management and the Australian Standard AS/NZA 1547.

A copy of the local law may be inspected at:

#### Documents available for inspection

The proposed Local Law is available at Council's offices 8.30 am–5.00 pm in: Daylesford – 76 Vincent Street, or corner Duke and Albert Streets; Creswick – 68 Albert Street; Clunes – The Warehouse, 36 Fraser Street; and on Council's website, www.hepburn.vic.gov.au

AARON VAN EGMOND Chief Executive Officer

#### MONASH CITY COUNCIL

Proposed Administrative Procedures (Use of Common Seal) Local Law No. 2

Monash City Council hereby gives notice pursuant to the provisions of the **Local Government Act 1989** that at its meeting held on 27 January 2016, it resolved to make Administrative Procedures (Use of Common Seal) Local Law No. 2.

The purpose of this Local Law is to regulate and control the use of the Council's Common Seal and to revoke the existing Local Law of the same name. The general purport of this Local Law is as follows:

#### When the Common Seal may be used

The Common Seal may be used only on the authority of Council and in accordance with this Local Law.

## Provides who may authorise the use of the Common Seal

Where Council authorises the use of the Common Seal, the affixing of the Common Seal to any document must be witnessed by not less than 2 people comprised of:

- 1. Councillors; or
- 2. The Chief Executive Officer;
- 3. A senior officer occupying the position of Chief Financial Officer, Director Corporate Services or Executive Manager Corporate Administration and Customer Service;
- 4. Or any combination of persons referred to in Clauses 1, 2, or 3 except that not more than 1 of the persons described in Clause 3 may witness the affixing of the Common Seal to a document.

#### **Delegation to the Chief Executive Officer**

Delegates the power to the Chief Executive Officer to authorise the use of the Common Seal in certain circumstances.

#### Offences

Provides for the establishment of offences against the Local Law and the application of penalties.

#### **Repeal and Revocation of existing Local Law**

Provides for the repeal and revocation of the existing Local Law of the same name, adopted in 2006.

This proposed Local Law is to apply to the whole of the municipal district of the Council.

A copy of the proposed Local Law No. 2 and the accompanying Local Law Community Impact Statement may be inspected at the Civic Centre, 293 Springvale Road, Glen Waverley, during business hours, or on Council's website, www.monash.vic.gov.au

Pursuant to the provisions of section 223 of the Local Government Act 1989, any person may make a written submission to Council within 28 days of publication of this notice, regarding this proposed Local Law. Submissions should be addressed to the Chief Executive Officer, City of Monash, PO Box 1, Glen Waverley 3150. A person making a written submission may request, in writing, to be heard in support of their submission in person, or have a person appear on their behalf, by a Committee appointed by the Council, at 7.30 pm, Tuesday 22 March 2016 in the Council Chamber, Civic Centre, 293 Springvale Road, Glen Waverley.

For further information contact Nick Andrianis – Coordinator Civic and Governance on 9518 3696.

ANDI DIAMOND Chief Executive Officer

#### Planning and Environment Act 1987 BALLARAT PLANNING SCHEME

Notice of the Preparation of an Amendment

#### Amendment C200

The Ballarat City Council has prepared Amendment C200 to the Ballarat Planning Scheme.

The land affected by the Amendment includes 22 individual places, 4 precincts and 3 serial listings, as well as 5 places already within the Heritage Overlay, within the former Borough of Sebastopol.

Update existing listings for:

- former St Joseph's Orphanage, 208–240 Grant Street (Crown Allotments 2, 3 and 4, Section 35, Township of Sebastopol), Sebastopol
- Yuille Cairn, Yuille Station Park, 37 Vickers Street, Sebastopol
- MUIOOF (Manchester Unity Independent Order of Oddfellows) Lodge (former Southern Star Mine Office), 113 Albert Street, Sebastopol
- Sebastopol State School No. 1167 (former), 185–187 Yarrowee Street, Sebastopol
- former Prince of Wales & Bonshaw Company gold mining site and residence, 362 Albert Street, Sebastopol.

Individual listings:

- Redan Prince of Wales Store (former), 2 Albert Street, Sebastopol
- House 'Edale', 99 Albert Street, Sebastopol
- Clontarn (former Southern Star Mine Managers Residence), 122 Albert Street, Sebastopol
- Sebastopol Post Office (former), 176 Albert Street, Sebastopol
- Melbourne House store, 186A Albert Street, Sebastopol

- Bank of Victoria (former), 197 Albert Street, Sebastopol
- Holy Trinity Church Complex (Church, Hall, Sunday School and trees), 227 Albert Street, Sebastopol
- Ballarat South Uniting Church Mission Centre, 104–6 Albert Street, Sebastopol
- Masonic Lodge, 173–175 Albert Street, Sebastopol
- Sebastopol Town Hall Complex, 183–185 Albert Street, Sebastopol
- Row of 1920s Shops, 206, 206a–c Albert Street, Sebastopol
- Carmel Welsh Presbyterian Church Complex, including former manse and trees, 261–265 Albert Street, Sebastopol
- Royal Mail Hotel, 288–290 Albert Street, Sebastopol
- 1940s Garage, 129 Beverin Street, Sebastopol
- RSL Memorial Hall, 10 Birdwood Avenue, Sebastopol
- Roxburgh Dairy Farm (former), 624 Glenelg Highway, Smythes Creek
- Smythes Creek State School No. 1504 (former), 606 Glenelg Highway, Smythes Creek
- Toll Gate, 316 Glenelg Highway, Delacombe
- House, 4 Hertford Street, Sebastopol
- Redan State School No. 1289, 32–48 Hertford Street, Sebastopol
- Copernicus Hall, 26–28 Orion Street, Sebastopol
- Ploughman's Arms Hotel (former), 300 Tait Street, Bonshaw.

Precincts:

- Jenkins Row Heritage Precinct: 12, 12a, 14, 14a, 16, 18, 20 Albert Street, Sebastopol
- Interwar Bungalow Heritage Precinct 2: 90, 92, 94, 96, 98, 100 Albert Street, Sebastopol
- Interwar Bungalow Heritage Precinct 3: 140, 142, 144, 146, 148 Albert Street, Sebastopol
- Cornish Row Heritage Precinct: 363–377 Albert Street, Sebastopol.

Serial listings:

 Timber Mining Cottage Series: 133 Albert Street, Sebastopol, 9, 37 and 49–51 Birdwood Avenue, Sebastopol, 32 and 38 Charlotte Street, Sebastopol, 21 and 23 Victoria Street, Sebastopol, 10 Walker Street, Sebastopol, 49 Wilsons Lane, Sebastopol, 197 and 209 Yarrowee Street, Sebastopol

- Late Victorian Timber Residence Series: 77, 102, 155, 160, 168, 193, 208, 230, 240, 280 Albert Street, Sebastopol, 140 Beverin Street, Sebastopol, 3 Bridge Street,
- Sebastopol, 100 and 114 Grant Street, Sebastopol, 1 and 7 Kent Street, Sebastopol, 101 and 103 Vickers Street, Sebastopol, 62 and 73 Yarrowee Street, Sebastopol
- Late Federation Residence Series: 166 and 226 Albert Street, Sebastopol.

The Amendment proposes to implement the recommendations of the 'Sebastopol Heritage Study Stage 2 (revised 2015)' and the 'City of Ballarat Heritage Assessments: Sebastopol 2013' reports by amending Clause 21.10 Reference Documents, amending the Schedule to Clause 43.01, the Schedule to Clause 61.03 and amending associated Heritage Overlay maps.

You may inspect the Amendment, any documents that support the Amendment and the explanatory report about the Amendment, free of charge, at the following locations: during office hours, at the office of the planning authority, City of Ballarat, The Phoenix, 25 Armstrong Street South, Ballarat; on the City of Ballarat website, www.ballarat.vic.gov.au; and at the Department of Environment, Land, Water and Planning website, www.delwp.vic.gov.au/ public-inspection

Any person who may be affected by the Amendment may make a submission to the planning authority about the Amendment. Submissions must be made in writing giving the submitter's name and contact address, clearly stating the grounds on which the Amendment is supported or opposed and indicating what changes (if any) the submitter wishes to make.

Name and contact details of submitters are required for Council to consider submissions and to notify such persons of the opportunity to attend Council meetings and any public hearing held to consider submissions. The closing date for submissions is 11 March 2016. A submission must be sent to the City of Ballarat, Planning Strategy, PO Box 655, Ballarat, Victoria 3353, or strategy@ballarat.vic.gov.au

The planning authority must make a copy of every submission available at its office for any person to inspect, free of charge, for two months after the Amendment comes into operation or lapses.

> JESSIE KEATING Coordinator Strategic Land Use Planning





Planning and Environment Act 1987 DAREBIN PLANNING SCHEME MANNINGHAM PLANNING SCHEME Notice of the Preparation of an Amendment

#### Amendment GC42

Darebin City Council and Manningham City Council have prepared Amendment GC42 to the Darebin Planning Scheme and Manningham Planning Scheme respectively.

Any person who may be affected by the Amendment may make a submission to either planning authority about the Amendment. Submissions must be made in writing giving the submitter's name and contact address, clearly stating the grounds on which the Amendment is supported or opposed and indicating what changes (if any) the submitter wishes to make.

Name and contact details of submitters are required for Council to consider submissions and to notify such persons of the opportunity to attend Council meetings and any public hearing held to consider submissions. The closing date for submissions is 15 March 2016.

#### **Darebin City Council**

The land affected by the Amendment is all land within the City of Darebin and proposes to introduce a new Local Planning Policy for Environmentally Sustainable Development (ESD) into the Darebin Planning Scheme.

### Manningham Planning Scheme

The Amendment affects all land within the City of Manningham (except for land affected by the Activity Centre Zone (Schedule 1) that applies to Doncaster Hill) and proposes to introduce a new Local Planning Policy for Environmentally Sustainable Development (ESD) into the Manningham Planning Scheme.

You may inspect the Amendment, any documents that support the Amendment and the explanatory report about the Amendment, free of charge, at the following locations: at the offices of the planning authorities: Darebin City Council, 274 Gower Street, Preston; Manningham City Council, 699 Doncaster Road, Doncaster; during library opening hours at the Preston, Northcote and Reservoir libraries; at the Darebin consultation website, www.yoursaydarebin.com.au; at the Manningham consultation website at www.yoursaymanningham.com.au; at the Doncaster, The Pines, Bulleen and Warrandyte branch libraries and the Box Hill branch library; and at the Department of Environment, Land, Water and Planning website, www.delwp.vic.gov.au/public-inspection

A submission must be sent to either the Coordinator Strategic Planning, Darebin City Council, PO Box 91, Preston, Victoria 3072, or by email to planningservices@darebin.vic.gov.au or the City of Manningham, Manager Economic and Environmental Planning, PO Box 1, Doncaster, Victoria 3108, or submitted online at www.yoursaymanningham.com.au

The planning authorities must make a copy of every submission available at its office for any person to inspect, free of charge, for two months after the Amendment comes into operation or lapses.

RASIAH DEV	CHRIS POTTER
Chief Executive	Acting Chief Executive Officer
Darebin City Council	Manningham City Council

## Planning and Environment Act 1987 KNOX PLANNING SCHEME

## Notice of the Preparation of an Amendment Amendment C137 and Amendment C141

The Knox City Council has prepared Amendments C137 and C141 to the Knox Planning Scheme.

The land affected by Amendment C137 is The Basin and Alchester Village Neighbourhood Activity Centres.

The Amendment proposes to apply Design and Development Overlay – Schedule 11 and to make minor subsequent changes to the Knox Planning Scheme.

The land affected by Amendment C141 is the Upper Ferntree Gully Activity Centres. The Amendment proposes to apply Design and Development Overlay – Schedule 12 and a new Local Planning Policy to the Upper Ferntree Gully Activity Centre, and to make minor subsequent changes to the Knox Planning Scheme.

You may inspect the Amendments, any documents that support the Amendments and the explanatory reports about the Amendments, free of charge, at the following locations: Knox City Council Civic Centre, Customer Service Building and Planning counter, 511 Burwood Highway, Wantirna South, weekdays 8.30 am to 5.00 pm (except Tuesdays: 8.30 am to 8.00 pm); Ferntree Gully Library, 1010 Burwood Highway, Ferntree Gully, Monday to Saturday, during operating hours; and at the Department of Environment, Land, Water and Planning's website, www.delwp.vic.gov.au/publicinspection

Any person who may be affected by the Amendments may make a submission to the planning authority about the Amendment. Submissions must be made in writing giving the submitter's name and contact address, clearly stating the grounds on which the Amendment is supported or opposed and indicating what changes (if any) the submitter wishes to make.

Submitters are required for Council to consider submissions and to notify such persons of the opportunity to attend Council meetings and any public hearing held to consider submissions. The closing date for submissions is 5.00 pm Tuesday 29 March 2016. A submission must be sent to Knox City Council (no stamp required): Attention: Submission to Amendment C137 or Amendment C141, City Futures, Knox City Council, Reply Paid 70243, Wantirna South, Victoria 3152; or email to psamendments@ knox.vic.gov.au

The planning authority must make a copy of every submission available at its office for any person to inspect, free of charge, for two months after the Amendment comes into operation or lapses.

> ANGELO KOURAMBAS Director City Development

#### **Planning and Environment Act 1987**

SURF COAST PLANNING SCHEME

Notice of the Preparation of an Amendment to a Planning Scheme and Notice of an Application for a Planning Permit

## Given Under Section 96C of the Planning and Environment Act 1987 Amendment C106

Planning Permit Application 15/0485

The land affected by the Amendment is 85 Grossmans Road, Torquay.

The land affected by the application is 85 Grossmans Road, Torquay, and 14 Sea Breeze Drive, Torquay.

The Amendment proposes to rezone part of 85 Grossmans Road (land contained within Lots 1 and 2 on Title Plan TP867669 together with Lot 1 on Title Plan TP119717) from Public Use Zone 1 (PUZ1) to General Residential Zone (GRZ1).

The application is for a permit to allow a staged multi-lot subdivision, vegetation removal and associated works.

The applicant for the permit is Barwon Region Water Corporation.

You may inspect the Amendment, the explanatory report about the Amendment, the application, and any documents that support the Amendment and the application, including the proposed permit, free of charge, at the following locations: during office hours, at the office of the planning authority, Surf Coast Shire, 1 Merrijig Drive, Torquay, Victoria 3228; at the Surf Coast Shire website, www.surfcoast.vic. gov.au; and at the Department of Environment, Land, Water and Planning website, www.delwp. vic.gov.au/public-inspection

Any person who may be affected by the Amendment or by the granting of the permit may make a submission to the planning authority about the Amendment and the application. Submissions must be made in writing giving the submitter's name and contact address, clearly stating the grounds on which the Amendment is supported or opposed and indicating what changes (if any) the submitter wishes to make.

Name and contact details of submitters are required for Council to consider submissions and to notify such persons of the opportunity to attend Council meetings and any public hearing held to consider submissions.

The closing date for submissions is 15 March 2016. A submission must be sent to the Co-ordinator, Strategic Land Use Planning, Surf Coast Shire, 1 Merrijig Drive, Torquay, Victoria 3228, or emailed to info@surfcoast. vic.gov.au

The planning authority must make a copy of every submission available at its office for any person to inspect, free of charge, until the end of two months after the Amendment comes into operation or lapses.

> BILL CATHCART Manager Planning and Development

#### **Planning and Environment Act 1987**

TOWONG PLANNING SCHEME

Notice of the Preparation of an Amendment

#### Amendment C34

Towong Shire Council has prepared Amendment C34 to the Towong Planning Scheme.

The land affected by the Amendment is in the following parts of Towong Shire: Bellbridge, Berringama, Bethanga and environs, Corryong, Cudgewa, Dartmouth, Eskdale, Granya, Lucyvale, Tintaldra, Towong and Walwa.

The Amendment proposes to:

- remove the Development Plan Overlay from the developed parts of Bellbridge;
- remove the Development Plan Overlay from the subdivided area of Industrial land fronting Boundary Street, Corryong;
- remove the Restructure Overlay from Walwa and Berringama;

- change the Schedule to the Restructure Overlay and the Local Planning Policy Framework to ensure all references to Australian Standard AS/NZS1547:2012 and EPA Publication Environmental Management Code of Practice – Onsite Waste Water Management Publication 891.3 reflect any changes or updates to these documents;
- rezone the land at the Corryong Secondary College from the General Residential Zone to Public Use Zone 2;
- rezone a parcel of land used for timber plantation at Perkins Road, Lucyvale, from Public Conservation and Resource Zone to Rural Activity Zone;
- rezone land attached to the odd numbered properties on the western side of Cross Avenue, Dartmouth, from Rural Activity Zone to Township Zone;
- rezone the land at the Corryong water treatment plant from Farming and Rural Activity Zone to Public Use Zone 1;
- rezone land at the Corryong Recreation Reserve from Farming Zone to Public Park and Recreation Zone;
- rezone land adjacent to the Eskdale Primary School from Public Use Zone 2 to Township Zone;
- change the Schedule to the Low Density Residential Zone to not specify a minimum subdivision size; and
- change the Schedule to Clause 52.17 to specify the maximum extent of native vegetation entitled to be removed, destroyed or lopped when removing blackberries.

You may inspect the Amendment, any documents that support the Amendment and the explanatory report about the Amendment, free of charge, at the following locations: during office hours, at the office of the planning authority, Towong Shire Council; or at the Department of Environment, Land, Water and Planning website, www.delwp.vic.gov.au/ public-inspection

Any person who may be affected by the Amendment may make a submission to the planning authority about the Amendment. Submissions must be made in writing giving the submitter's name and contact address, clearly stating the grounds on which the Amendment is supported or opposed and indicating what changes (if any) the submitter wishes to make.

Name and contact details of submitters are required for Council to consider submissions and to notify such persons of the opportunity to attend Council meetings and any public hearing held to consider submissions. The closing date for submissions is Tuesday 15 March 2016. Submissions must be sent to: Towong Shire Council, PO Box 55, Tallangatta, Victoria 3700.

The planning authority must make a copy of every submission available at its office for any person to inspect, free of charge, for two months after the Amendment comes into operation or lapses.

> JULIANA PHELPS Chief Executive Officer

Creditors, next-of-kin and others having claims against the estate of any of the undermentioned deceased persons are required to send particulars of their claims to State Trustees Limited, ABN 68 064 593 148, of 1 McNab Avenue, Footscray, Victoria 3011, the personal representative, on or before 12 April 2016, after which date State Trustees Limited may convey or distribute the assets, having regard only to the claims of which State Trustees Limited then has notice.

- BORG, Joseph, late of 11 Castley Crescent, Braybrook, Victoria 3019, deceased, who died on 11 November 2015.
- EDWARDS, Elizabeth Mary, late of The Bays Aged Care Facility, 15 Cool Store Road, Hastings, Victoria 3915, retired, deceased, who died on 13 October 2015.
- HEDGER, Barbara Edwina, late of Opal Aged Care, 3–5 Fort King Road, Paynesville, Victoria 3880, pensioner, deceased, who died on 9 September 2015.
- LOEHR, Sven Gerhard, late of Unit 10, 20 Eldridge Street, Footscray, Victoria 3011, retired, deceased, who died on 6 December 2015.
- RETALLICK, Arthur Andrew, late of Unit 3, 52 Jennings Street, Kyneton, Victoria 3444, pensioner, deceased, who died on 7 December 2015.

- Victoria Government Gazette
- ROSSIELLO, Aaron, late of Flat 2, 16 Bromley Street, Thomson, Victoria 3219, deceased, who died on 21 November 2015.
- ROTHEIGNER, Helga, late of Flat 2, 39 Drevermann Street, Bairnsdale, Victoria 3875, deceased, who died on 7 August 2015.
- THOMAS, Desmond Paul, late of 120 Lone Hand Road, Allendale, Victoria 3364, deceased, who died on 17 November 2015.

Dated 2 February 2016

STEWART MacLEOD Manager

Creditors, next-of-kin and others having claims against the estate of any of the undermentioned deceased persons are required to send particulars of their claims to State Trustees Limited, ABN 68 064 593 148, of 1 McNab Avenue, Footscray, Victoria 3011, the personal representative, on or before 15 April 2016, after which date State Trustees Limited may convey or distribute the assets, having regard only to the claims of which State Trustees Limited then has notice.

- BOFILL, Bruce, late of 4 Carole-Joy Avenue, Reservoir, Victoria 3073, deceased, who died on 6 November 2015.
- ENGLISH, David, late of Strathdon Aged Care, 17 Jolimont Road, Forest Hill, Victoria 3131, deceased, who died on 17 October 2015.
- FAN, Lorna Pearl, late of Bupa Kyneton,2 Edgecombe Street, Kyneton, Victoria 3444, deceased, who died on 17 July 2015.
- FOTI, Antonio, late of 147 Victoria Parade, Fitzroy, Victoria 3065, deceased, who died on 26 August 2015.
- MEIGHEN, Irene, late of Boyne Russell House Nursing Home, 184 Victoria Street, Brunswick, Victoria 3056, deceased, who died on 30 September 2015.
- PHILLIPS, Royce, late of Unit 3, 41 Riversdale Road, Hawthorn, Victoria 3122, deceased, who died on 23 December 2015.
- ROACH, Albert Edwin, late of Unit 14, Baptcare Templestowe Orchards Community, 107 Anderson Creek Road, Doncaster East, Victoria 3109, retired, deceased, who died on 24 August 2015.

- SCARLETT, Leon, late of Regis Ontario Mildura, 382–404 Ontario Avenue, Mildura, Victoria 3500, deceased, who died on 5 November 2015.
- SUTHERLAND, Peter, late of Room 38, Eastwood Hostel, 376 Warrigal Road, Cheltenham, Victoria 3192, retired, deceased, who died on 18 December 2015.
- VANDENDOOL, William Cornelis, late of Dutch Care Limited Aged Care, 1105 Frankston–Dandenong Road, Carrum Downs, Victoria 3201, retired, deceased, who died on 25 October 2015.

Dated 5 February 2016

## STEWART MacLEOD Manager

Creditors, next-of-kin and others having claims against the estate of any of the undermentioned deceased persons are required to send particulars of their claims to State Trustees Limited, ABN 68 064 593 148, of 1 McNab Avenue, Footscray, Victoria 3011, the personal representative, on or before 18 April 2016, after which date State Trustees Limited may convey or distribute the assets, having regard only to the claims of which State Trustees Limited then has notice.

- HARDY, Bruce Donald, late of Unit 26, 26 Aitkins Road, Warrnambool, Victoria, deceased, who died on 9 December 2015.
- ROBERTS, John Ellis, late of Unit 2, 30 Keith Street, Warrnambool, Victoria, deceased, who died on 20 December 2015.
- SHEEHAN, Letetia, late of Mordialloc Community Nursing Home, 10 Brindisi Street, Mentone, Victoria, deceased, who died on 8 September 2015. Grant of Probate dated 3 February 2016.

Dated 8 February 2016

#### STEWART MacLEOD Manager

## Associations Incorporation Reform Act 2012 SECTION 138

I, David Joyner, Deputy Registrar of Incorporated Associations, under delegation provided by the Registrar, hereby give notice that an application for the voluntary cancellation of incorporation, pursuant to section 136 of the Act, has been received by the Registrar from each of the associations mentioned below: Alberton District Ratepayers and Residents Association Inc.; Aqua Skills Inc.; Ararat Ladies Charity Club Inc.; Asparagus Growers of Sunraysia Inc.; Association for Sports Education and Training Inc.; Association of Internet Communications Professionals Inc.: Audacious Dreaming Inc.; Australian Heavy Vehicle Auditors Association Inc.; Australian Jeune Syndrome Association Inc.; Australian Macedonian Advisory Council Inc.; Australian Mountain of Fire and Miracles Church Inc.; Bacchanae Inc.; Bairnsdale T.O.W.N. (Take Off Weight Naturally) Inc.; Bayside Organic Food Collective Inc.; Bayside Organic Group Inc.; Bright Adult Education Inc.; Cao Dai Overseas Seminary Inc.; Carrum Senior Citizens Centre Inc.; Children's Arts Creative Centre Rainbow Inc.; Christ the King Anglican College Inc.; Colac Smallbore and Air Rifle Club Inc.; Collaborate Australia Inc.; Crafter's Community Cottage Inc.: Dereel PC Recycling Inc.: Erasmus Foundation Netherlands Australian Cultural Society Inc.; Essendon Science Club Inc.; Eumemmerring Federation Food Gardens Inc.; Festa Carmine Committee (Swan Hill) Inc.; Friends of the Bellarine Hills and Foreshore Inc.; Global Warming Group Queenscliff Inc.; Got Milk Inc.; Hello Music Foundation Inc.; Humpty Dumpty Toy Library Inc.; Impact Support Services Inc.; Indonesian Cultural & Education Institute Inc.; Keilor East Badminton Association Inc.: Lac Viet Vietnamese Language School Inc.; Local Voices for Peace Inc.; Loddon Mallee Planned Activities Support Network Inc.; Melbourne Volleyball Group Inc.; Melton On-Water Activity Club Inc.; Men for Dinner Inc.; Moonee Valley Masters Inc.; Northern Victoria & Riverina Agricultural Contractors Association Inc.; Ocular Lab Inc.; Opekn Inc.; Opportunity Twelve Inc.; Patchewollock Tennis Club Inc.; Peninsula Social Club Inc.; Phillip Island Parks Community Forum Inc.; Pink Magpies Inc.; Post-Opera Company Inc.; Pursued By Bear Inc.; Reach Out Asia Inc.; River of Life World Evangelization Inc.; Rotary Club of St Kilda Inc.; Royal Australian Armoured Corps Association (Federal) Inc.; Somali Australian Soccer Association of Victoria Inc.; South Gippsland Tourist Railway Inc.; Smiths Gully Equine Link Project Inc.;

Stockfeed Manufacturers Association of Victoria Inc.: Stratford-Maffra Rifle Club Inc.: Spread The Word In Every Nation By Evangelism And Discipleship (Seed) Inc.; T.L.C. Association Inc.: Tatura & District Fishing Club Inc.: Textile Rental and Laundry Association (Victoria) Inc.; The Barbara Gillam-Hunt Custodian Inc . The Dandenong Retail Traders Association Inc.; The Gift of Adoption Inc.; The Pinnacle French Island Community Magazine Inc.; The Region of Romanija-Sarajevo Serbian Association of Melbourne Inc.; Thomson Valley Bush Riders Inc.; Upper Yarra Combine Artists Inc.; Vic. Mud Wars Incorporated; Victorian All Terrain 4WD Club Inc.; Victorian Burma's Muslims Ulama Organisation Incorporated; Vista - Association of Vet Professionals Inc.; Wangaratta Equestrian Centre Inc.; Warringal Medical Centre Association Inc.; Western District Barbell Inc.; Western Spirit Association of Cricket Coaches (Wespace) Inc.; Wonthaggi Garden Club Inc.; Woori Yallock Tennis Club Inc.; Yarrambat Sports Club Inc.

I further advise that unless a person makes a written objection to cancellation to the Registrar within 28 days of the date of this notice, I intend to cancel the incorporation of the incorporated associations mentioned above.

Dated 11 February 2016

DAVID JOYNER Deputy Registrar of Incorporated Associations GPO Box 4567 Melbourne, Victoria 3001

## Associations Incorporation Reform Act 2012 SECTION 135

I, David Joyner, Deputy Registrar under the **Associations Incorporation Reform Act 2012** (the Act), under delegation provided by the Registrar, hereby give notice that, pursuant to section 135(3) of the Act, I intend to cancel the incorporation of the incorporated associations mentioned below:

Airport (Strathdale) Pre-School Association Inc.; Apex Club of Colac Inc.; Australian Complementary Therapy Association Inc.; Australian Footbag Association Inc.; Bacchus Marsh Montessori Centre Inc.; Bacchus Marsh Pre-Schools Association Inc.; Barbary Crescent Preschool Association Inc.; Brookside Preschool Association Inc.; Covenant Harvest International Inc.; Eagles Nest Foundation Inc.; Grace Community Support Inc.; Liquor Stores Association (Vic) Inc.; Maldon Cubs Netball Club Inc.; Murrayville Golf Club Inc.; Myrtleford & District Residents & Ratepayers Association Inc.; The Marketing Council of Australia & New Zealand Inc.; Woodend Childrens Park Inc.; Workbridge Association Inc.

I further advise that unless a person makes a written objection to cancellation to the Registrar within 28 days of the date of this notice, I intend to cancel the incorporation of the incorporated associations mentioned above.

Dated 11 February 2016

DAVID JOYNER Deputy Registrar of Incorporated Associations GPO Box 4567 Melbourne, Victoria 3001

## Cemeteries and Crematoria Act 2003 SECTION 41(1)

## Notice of Approval of Cemetery Trust Fees and Charges

I, Bryan Crampton, as Delegate of the Secretary to the Department of Health and Human Services for the purposes of section 40(2) of the Cemeteries and Crematoria Act 2003, give notice that I have approved the scales of fees and charges fixed by the following cemetery trust.

The approved scales of fees and charges will take effect from the date of publication of this notice in the Victoria Government Gazette and will be published on the internet.

The fees will be published on the internet at http://www.health.vic.gov.au/cemeteries

Traralgon Cemetery Trust

Dated 5 February 2016

BRYAN CRAMPTON Manager Cemeteries and Crematoria Regulation Unit

## **Conservation, Forests and Lands Act 1987**

#### NOTICE OF MAKING OF A LAND MANAGEMENT CO-OPERATIVE AGREEMENT

Notice is given under section 80 of the **Conservation**, **Forests and Lands Act 1987** that a Land Management Co-operative Agreement has been entered into by the Secretary to the Department of Environment, Land, Water and Planning with the following landowners.

A copy of the Agreement is available for public inspection between the hours of 9.00 am and 5.00 pm at Regulatory Strategy and Design Branch, Department of Environment, Land, Water and Planning, Level 2, 8 Nicholson Street, East Melbourne 3002, and at the relevant regional Department of Environment, Land, Water and Planning office.

Registered Proprietor	Site Location	Title Details – Volume/Folio	Dealing No. of Agreement
Ballarat Office 40	2–406 Mair Street, Ballarat 3350		
Dunkeld Pastoral Co. Pty Ltd	Lot 1 on Title Plan 334213G, Parish of Moutajup	08067/341	AM226049H
Dunkeld Pastoral Co. Pty Ltd	Lot 2 on PS083928, Parish of Moutajup	08773/570	AM226049H
Kinrara Pty Ltd	Crown Allotment 9 Section A on Plan of Subdivision 544007N, Parish of Annya	08895/823	AL757094X
Kinrara Pty Ltd	Lots A4A and A4B on TP669893K, Parish of Glenhope	03561/197	AL923461X
Kinrara Pty Ltd	Allotment A4A on TP669893K, Parish of Glenhope	03561/197	AL455639P
Benalla Office 89	Sydney Road, Benalla 3672		
Alexander Anthony Arena	Lot 26 Section F on Plan of Subdivsion TP295875U, Parish of Undera	09381/440	AL757034S
Alexander Anthony Arena	Lot 1 on Plan of Subdivision LP140980 (Part of Crown Allotment 16C Section E), Parish of Undera	09492/135	AL757034S
Goulburn–Murray Rural Water Corporation	Lot 3 on Plan of Subdivsion 649098K, Parish of Coomboona	11390/204	AL658313Q
Paul Rankin Buckley and Louise Marie Buckley	Lot 6 on Plan of Subdivision 530927J, Parish of Everton	10866/336	AL923421L
Bendigo Office Co	orner Midland Highway and Taylor St	reet, Bendigo 335	51
Jennifer Robyn Alden and Peter Jefferis Morison	Crown Allotment 102, TP440776R, Parish of Wanurp	05990/873	AK830014B

Registered Proprietor	Site Location	Title Details – Volume/Folio	Dealing No. of Agreement
John Mansfield Brumby and Rosemary Anne McKenzie	Crown Allotments 4, 4A and 11 on TP315253B, Parish of Cobaw	08040/808	AL949063Q
Lower Murray Region Water Authority	Lot 2 on Plan of Subdivision 428264D, Parish of Mildura	10456/691	AL839726F
Traralgon Office 71	Hotham Street, Traralgon 3844		<u>.</u>
Bass Coast Shire Council	Reserve 1 on Plan of Subdivision 540485J, Parish of Kirrak	10908/825	AL757128H
Cartagen Properties Pty Ltd	Lot S19 on Plan of Subdivision 641855N, Parish of Drouin West	11309/725	AL455601R
Central Gippsland Region Water Corporation	Allotment J on LP144548, Parish of Moondarra	09542/116	AM400715B
Gary Leonard Wallis and Joan Margaret Wallis	Crown Allotment 10, Section A, Parish of Alberton West	11003/916	AK906347B
Independence Stockman Project Pty Ltd	Lot 1 on Plan of Subdivision 623020V, Parish of Hinno-Munjie	11502/724	AL658290A, AL658291X
Kinrara Pty Ltd	Lot 2 on Plan of Subdivision PS095649, Parish of Woodside	08952/272	AM400607E
Lindsay Kennedy and Dorothy Jean Kennedy	Crown Allotment 18 Section B on Title Plan 760904Y, Parish of Boola Boola	08180/219	AM182062G
Richard Michael Sealock and Jill Dianne Wright	Allotment 6A1 on Title Plan 363130W, Parish of Tarra Tarra	04083/524	AM226135Q
Melbourne Office 60	9 Burwood Highway, Knoxfield 3180	)	
Bass Coast Shire Council			AL259542Y
David John Baker-Gabb and Julie Catherine Fitzherbert	Lot 1 on Plan of Subdivision 085753, Parish of Queenstown	09031/571	AL478396K
Mt Rothwell Biodiversity Pty Ltd	Lot 2 on Plan of Subdivision 641045B, Parish of Wurdi-Youang	11364/398	AL958966T

Dated 11 February 2016

ADAM FENNESSY Secretary Department of Environment, Land, Water and Planning

#### **Education and Training Reform Act 2006**

EDUCATION AND TRAINING REFORM REGULATIONS 2007

Notice of Closing Dates for Application for Registration of a School Intending to Commence Operation in 2017

Regulation 55(1)(b) of the Education and Training Reform Regulations 2007 requires the Victorian Registration and Qualifications Authority to publish a notice in the Government Gazette of any closing date later than 31 March for applications to register a school in the year preceding the year in which the school intends to commence operation.

The Authority has determined that an application, under section 4.3.1(4) of the **Education and Training Reform Act 2006**, for registration of a school intending to commence operations in 2017, must be made no later than 30 June 2016.

The Authority has provided for one closing date for lodgement of applications during the year. The date is 30 June 2016.

Dated 5 February 2016

FRANCO GRECO Acting Director Victorian Registration and Qualifications Authority

## **Education and Training Reform Act 2006**

EDUCATION AND TRAINING REFORM REGULATIONS 2007

Notice of Closing Dates for Application for a Registered School Intending to Amend Their Registration in 2017

Regulation 59 of the Education and Training Reform Regulations 2007 requires the Victorian Registration and Qualifications Authority to publish a notice in the Government Gazette of any closing date later than 31 March for applications to amend registration of a registered school in the year preceding the year in which the school intends to commence the change to the school that is the subject of the application to amend its registration.

The Authority has determined that an application, under section 4.3.1(4) of the Education and Training Reform Act 2006, for a registered school intending to amend its registration in 2017, must be made no later than 30 June 2016.

The Authority has provided for one closing date for lodgement of applications during the year. The date is 30 June 2016.

Dated 5 February 2016

FRANCO GRECO Acting Director Victorian Registration and Qualifications Authority

## Forests Act 1958

#### DETERMINATION OF FIREWOOD COLLECTION AREAS

I, Andrew Morrow, Fire and Land Regional Manager, Barwon South West, Department of Environment, Land, Water and Planning, make the following determination under section 57U of the **Forests Act 1958**.

#### Definitions

In this determination and with reference to a numbered item in the table in the determination:

- (a) *closing date*, being the date of revocation of the determination of a firewood collection area, means the date specified in column 6 of the item;
- (b) *opening date*, being the date on which the determination of a firewood collection area comes into operation, means the date specified in column 5 of the item or, if no date is specified, the date on which this determination is published in the Government Gazette.

### Determination

Each area of State forest shown hatched on a plan lodged in the Central Plan Office of the Department of Environment, Land, Water and Planning, the number of which is shown in column 1 of an item in the table in this determination, is a firewood collection area for the purposes of section 57U of the **Forests Act 1958**, effective from the opening date for that area until the closing date for that area (inclusive).

Item	Column 1	Column 2	Column 3	Column 4	Column 5	Column 6
no.	LEGL no.	DELWP region	DELWP district			Closing date
1	LEGL./15-165	Barwon South West	Far South West	Annya – Loftus Rd	1/03/2016	30/06/2016
2	LEGL./15-469	Barwon South West	Far South West	Annya – Myamyn Rd 2	1/03/2016	30/06/2016
3	LEGL./15-470	Barwon South West	Far South West	Annya – Noskees Road	1/03/2016	30/06/2016
4	LEGL./16-033	Barwon South West	Far South West	Cobboboonee – Coffes Lane South	1/03/2016	30/06/2016
5	LEGL./15-171	Barwon South West	Far South West	Coffees Lane	1/03/2016	30/06/2016
6	LEGL./15-174	Barwon South West	Far South West	Dartmoor – Spencers Track	1/03/2016	30/06/2016
7	LEGL./15-177	Barwon South West	Far South West	Gee Road	1/03/2016	30/06/2016
8	LEGL./15-473	Barwon South West	Far South West	Gorae – Holmes Rd	1/03/2016	30/06/2016
9	LEGL./15-179	Barwon South West	Far South West	Gorae – Portland Nelson Rd	1/03/2016	30/06/2016
10	LEGL./15-180	Barwon South West	Far South West	Hamilton – Dartmoor Road	1/03/2016	30/06/2016
11	LEGL./15-474	Barwon South West	Far South West	Lyons–Bourkes Rd	1/03/2016	30/06/2016

Table - Firewood collection areas

Item	Column 1	Column 2	Column 3	Column 4	Column 5	Column 6
no.	LEGL no.	DELWP region	DELWP district	Name of firewood collection area	Opening date	Closing date
12	LEGL./15-182	Barwon South West	Far South West	Myamyn Rd	1/03/2016	30/06/2016
13	LEGL./15-185	Barwon South West	Far South West	New Road South	1/03/2016	30/06/2016
14	LEGL./15-186	Barwon South West	Far South West	Oakbank	1/03/2016	30/06/2016
15	LEGL./16-038	Barwon South West	Otway	7B Ground Firewood	1/03/2016	30/06/2016
16	LEGL./15-188	Barwon South West	Otway	Boorook Ground Firewood	1/03/2016	30/06/2016
17	LEGL./16-039	Barwon South West	Otway	Bray Ground Firewood	1/03/2016	30/06/2016
18	LEGL./15-189	Barwon South West	Otway	Centre Road East Ground Firewood	1/03/2016	30/06/2016
19	LEGL./16-040	Barwon South West	Otway	Coalmine Ground Firewood	1/03/2016	30/06/2016
20	LEGL./16-034	Barwon South West	Otway	Delaneys Rd South Ground Firewood	1/03/2016	30/06/2016
21	LEGL./15-190	Barwon South West	Otway	Delaneys Rd West Ground Firewood	1/03/2016	30/06/2016
22	LEGL./16-035	Barwon South West	Otway	Donaldsons Access	1/03/2016	30/06/2016
23	LEGL./15-191	Barwon South West	Otway	Irrewillipe Ground Firewood	1/03/2016	30/06/2016
24	LEGL./16-041	Barwon South West	Otway	Paddys Ground Firewood	1/03/2016	30/06/2016
25	LEGL./15-193	Barwon South West	Otway	Paddys Swamp Rd Ground Firewood	1/03/2016	30/06/2016
26	LEGL./16-042	Barwon South West	Otway	Pennyroyal Station Ground Firewood	1/03/2016	30/06/2016
27	LEGL./16-036	Barwon South West	Otway	Seaview Rd Ground Firewood	1/03/2016	30/06/2016
28	LEGL./15-194	Barwon South West	Otway	Taylors Road	1/03/2016	30/06/2016
29	LEGL./16-043	Barwon South West	Otway	Thomas Ground Firewood	1/03/2016	30/06/2016
30	LEGL./15-195	Barwon South West	Otway	Thompipe Ground Firewood	1/03/2016	30/06/2016

Item	Column 1	Column 2	Column 3 Column 4		Column 5	Column 6
no.	LEGL no.	DELWP region	DELWP district	Name of firewood collection area	Opening date	Closing date
31	LEGL./16-044	Barwon South West	Otway	Wensley Ground Firewood	1/03/2016	30/06/2016
32	LEGL./16-037	Barwon South West	Otway	Wickhams Track Ground Firewood	1/03/2016	30/06/2016

#### Notes

- 1. The information in columns 2, 3 and 4 of the table is for information only.
- 2. **DELWP** means Department of Environment, Land, Water and Planning.
- 3. The legal plan of any firewood collection area may be obtained from the Central Plan Office of the Department of Environment, Land, Water and Planning see <a href="https://www.landata">https://www.landata</a>. vic.gov.au>, select Central Plan Office, and LEGL Plan. Maps of firewood collection areas that are open from time to time may be obtained from <www.delwp.vic.gov.au/firewood>.
- 4. There are no firewood collection areas open outside the firewood collection seasons as defined in the **Forests Act 1958**.

Dated 4 February 2016

ANDREW MORROW Fire and Land Regional Manager, Barwon South West Department of Environment, Land, Water and Planning as delegate of the Secretary to the Department of Environment, Land, Water and Planning

## Forests Act 1958

## DETERMINATION OF FIREWOOD COLLECTION AREAS

I, Nicholas Ryan, Fire and Land Regional Manager, Port Phillip Region, Department of Environment, Land, Water and Planning, make the following determination under section 57U of the Forests Act 1958.

#### Definitions

In this determination and with reference to a numbered item in the table in the determination:

- (a) *closing date*, being the date of revocation of the determination of a firewood collection area, means the date specified in column 6 of the item;
- (b) *opening date*, being the date on which the determination of a firewood collection area comes into operation, means the date specified in column 5 of the item or, if no date is specified, the date on which this determination is published in the Government Gazette.

#### Determination

Each area of State forest shown hatched on a plan lodged in the Central Plan Office of the Department of Environment, Land, Water and Planning, the number of which is shown in column 1 of an item in the table in this determination, is a firewood collection area for the purposes of section 57U of the **Forests Act 1958**, effective from the opening date for that area until the closing date for that area (inclusive).

Time	Column 1	Column 2	Column 3	Column 4	Column 5	Column 6
Item no.	LEGL no.	DELWP region	DELWP district			Closing date
1	LEGL./16-068	Port Phillip	Yarra	Big Pats	01/03/2016	30/06/2016
2	LEGL./15-458	Port Phillip	Yarra	Britannia	01/03/2016	30/06/2016
3	LEGL./16-069	Port Phillip	Yarra	Dowey Spur	01/03/2016	30/06/2016
4	LEGL./15-460	Port Phillip	Yarra	Goodwood	01/03/2016	30/06/2016
5	LEGL./16-070	Port Phillip	Yarra	Herrod	01/03/2016	30/06/2016
6	LEGL./16-071	Port Phillip	Yarra	Learmonth	01/03/2016	30/06/2016
7	LEGL./16-072	Port Phillip	Yarra	Mackley	01/03/2016	30/06/2016
8	LEGL./15-464	Port Phillip	Yarra	McMahons	01/03/2016	30/06/2016
9	LEGL./15-465	Port Phillip	Yarra	Mississippi	01/03/2016	30/06/2016
10	LEGL./15-466	Port Phillip	Yarra	Mt Bride	01/03/2016	30/06/2016
11	LEGL./15-467	Port Phillip	Yarra	Torbets	01/03/2016	30/06/2016
12	LEGL./16-099	Port Phillip	Yarra	Woods Track	01/03/2016	30/06/2016

**Table – Firewood collection areas** 

Notes

1. The information in columns 2, 3 and 4 of the table is for information only.

- 2. **DELWP** means Department of Environment, Land, Water and Planning.
- 3. The legal plan of any firewood collection area may be obtained from the Central Plan Office of the Department of Environment, Land, Water and Planning see <a href="https://www.landata.vic.gov.au">https://www.landata.vic.gov.au</a>, select Central Plan Office, and LEGL Plan. Maps of firewood collection areas that are open from time to time may be obtained from <www.delwp.vic.gov.au/firewood>.
- 4. There are no firewood collection areas open outside the firewood collection seasons as defined in the **Forests Act 1958**.

Dated 8 February 2016

NICHOLAS RYAN Fire and Land Regional Manager, Port Phillip Region Department of Environment, Land, Water and Planning as delegate of the Secretary to the Department of Environment, Land, Water and Planning

## Geographic Place Names Act 1998

## NOTICE OF REGISTRATION OF GEOGRAPHIC NAMES

The Registrar of Geographic Names hereby gives notice of the registration of the undermentioned place names.

Road Naming:

Change Request Number	Road Name	Locality	Naming Authority and Location
90096	Vegemite Way	Port Melbourne	Melbourne City Council Formerly known as part Cook Street. The road traverses east from Salmon Street to Douglas Street.

Localities:

Change Request Number	Naming Authority	Affected Localities	Location
89923	Ballarat City Council	Winter Valley (new locality)	The new locality will be bounded to the east by Wiltshire Lane, to the west by the proposed alignment of the proposed future Ballarat Link Road presently showing as land parcel boundaries, to the south by the Glenelg Highway and to the north by the Ballarat–Carngham Road. The north-east corner of the locality will align with the land parcels to the rear of Paddys Drive. For further details see map at www.delwp.vic.gov.au

Feature Naming:

Change Request Number	Place Name	Naming Authority and Location
90442	Craigieburn ANZAC Park	Hume City Council Located at 1–71 Marathon Boulevard, Craigieburn. For further details see map at www.delwp.vic.gov.au

Office of Geographic Names

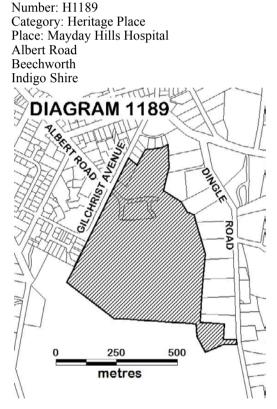
Land Victoria 570 Bourke Street Melbourne 3000

## JOHN E. TULLOCH Registrar of Geographic Names



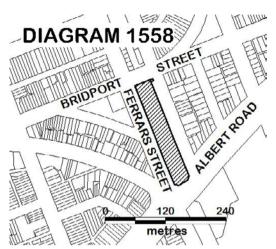
## Heritage Act 1995 NOTICE OF REGISTRATION

As Executive Director for the purpose of the **Heritage Act 1995**, I give notice under section 46 that the Victorian Heritage Register is amended by modifying the following places in the Heritage Register:

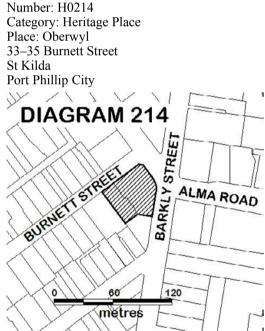


All of the place shown hatched on Diagram 1189 encompassing all of Lots 1, R1 and Res 1 and part of Lot 2 on Plan of Subdivision 722238.

Number: H1558 Category: Heritage Place Place: Albert Park Railway Station Complex 365 Ferrars Street South Melbourne Port Phillip City

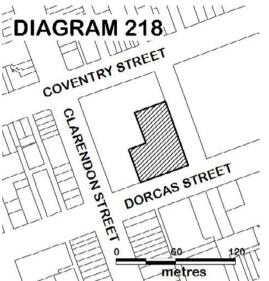


All of the place shown hatched on Diagram 1558 encompassing all of Lot 1 on Title Plan 840741.



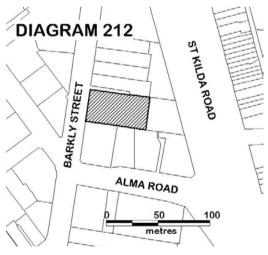
All of the place shown hatched on Diagram 214 encompassing all of Lots 1 and 2 on Plan of Subdivision 342791.

Number: H0218 Category: Heritage Place Place: St Lukes Church 210 Dorcas Street South Melbourne Port Phillip City



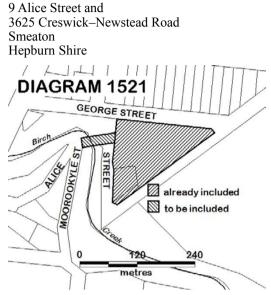
All of the place shown hatched on Diagram 218 encompassing all of Lot 2 on Lodged Plan 84989.

Number: H0212 Category: Heritage Place Place: The Manse 42 Barkly Street St Kilda Port Phillip City



All of the place shown hatched on Diagram 212 encompassing all of Lot 1 on Plan of Subdivision 707532.

Number: H1521 Category: Heritage Place Place: Andersons Mill Complex



All of the place shown hatched on Diagram 1521 encompassing all of Lots 1–4 on Title Plan 741386, all of Crown Allotments 7A and 7B, Section 3, Township and Parish of Smeaton and part of the Road Reserve for Alice Street and the timber patterns for cast components of waterwheel.

Dated 11 February 2016

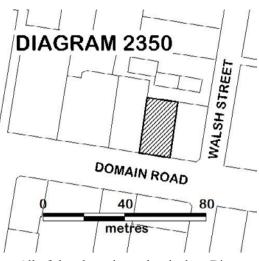
TIM SMITH Executive Director



## Heritage Act 1995 NOTICE OF REGISTRATION

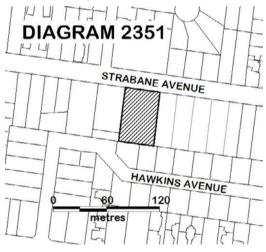
As Executive Director for the purpose of the **Heritage Act 1995**, I give notice under section 46 that the Victorian Heritage Register is amended by including the following places in the Heritage Register:

Number: H2350 Category: Heritage Place Place: Fenner House 228 Domain Road South Yarra Melbourne City



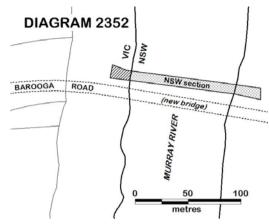
All of the place shown hatched on Diagram 2350 encompassing all of Lot 1 on Lodged Plan 67757.

Number: H2351 Category: Heritage Place Place: Former Chapel of St Joseph 27–29 Strabane Avenue Mont Albert North Whitehorse City



All of the place shown hatched on Diagram 2351 encompassing part of Plan of Consolidation 367209.

Number: H2352 Category: Heritage Place Place: Old Cobram–Barooga Bridge Vermont Street Cobram Moira Shire



All of the place shown hatched in Diagram 2352 encompassing part of Crown Allotment 7D Parish of Cobram.

Dated 11 February 2016

TIM SMITH Executive Director

## Marine Safety Act 2010 NOTICE OF BOATING ACTIVITY EXCLUSION ZONE

Parks Victoria, the waterway manager for Lake Moodemere, hereby give notice under section 208(2) of the **Marine Safety Act 2010** that all persons and vessels not registered to take part in the 2016 Moodemere Slalom Classic waterskiing event are prohibited from entering and remaining in the waters of the Lake Moodemere south of the 5 knot signs 180 metres north of the boat ramp and north of the 5 knot signs at Picnic Point that define the exclusive use and special purpose area.

The exclusion zone takes effect between 7.00 am and 8.00 pm on 19, 20 and 21 February 2016.

Dated 2 February 2016

BY ORDER OF PARKS VICTORIA

#### Marine Safety Act 2010

NOTICE OF BOATING ACTIVITY EXCLUSION ZONE

In accordance with section 208(2) of the **Marine Safety Act 2010**, Gannawarra Shire Council hereby gives notice that all persons and vessels not registered to take part in the Archer Eade Memorial event are prohibited from entering or remaining in the waters of Lake Charm between 6.00 am to 6.00 pm on Sunday 6 March 2016.

Gannawarra Shire Council has determined that this activity exclusion zone is a necessary measure to ensure the proposed activity can occur in the safest possible manner. Dated Monday 8 February 2016

## BY ORDER OF GANNAWARRA SHIRE COUNCIL

#### Plant Biosecurity Act 2010

## ORDER PROHIBITING OR RESTRICTING THE ENTRY OR IMPORTATION OF EUROPEAN HOUSE BORER HOST MATERIAL INTO VICTORIA

I, Gabrielle Vivian-Smith, as delegate of the Minister for Agriculture, make the following Order:

#### 1 Objective

The objective of this Order is to prevent the entry or importation of the exotic pest, European house borer, into Victoria.

## 2 Authorising Provision

This Order is made under section 36 of the Plant Biosecurity Act 2010 ('the Act').

## 3 Commencement

This Order comes into operation on the date of making.

## 4 Definitions

In this Order –

'European house borer' means the exotic pest Hylotrupes bajulus (Linnaeus);

**'European house borer host material'** means any timber of pinewood, including seasoned pinewood, or any item made from timber of pinewood, including pallets, packing materials and structural pinewood, but excluding household furniture, and items made from processed pine;

**'pinewood'** means any wood from trees of the genera *Abies* Mill, *Picea* A. Dietr, *Pinus* L. or *Pseudotsuga* Carriere;

**'seasoned pinewood'** means pinewood that has a moisture content of 20% or less when tested in accordance with Australian Standard AS1080.1 – 1997 'Timber: methods of test – moisture content';

**'structural pinewood'** means any pinewood which is part of an existing building or is to be used in the construction of a building.

#### 5 **Prohibitions, restrictions and conditions**

- (1) The entry or importation into Victoria of any European house borer host material is prohibited.
- (2) Sub-clause (1) does not apply if the European house borer host material:
  - (a) was grown or packed on a property located in a State or Territory, or part of a State or Territory, for which an area freedom certificate, issued by an officer responsible for agriculture for the State or Territory where the host material was grown or sourced, is currently in force certifying that the State or Territory, or part of the State or Territory, is known to be free from European house borer; or
  - (b) is accompanied by a plant health certificate, assurance certificate or plant health declaration, certifying or declaring that the host material has been treated in a manner described in the Schedule.

#### 6 Verification

Where requested by an authorised inspector, European house borer host material imported into Victoria, which is required by clause 5(2) to be accompanied by a certificate or declaration, must be presented to an authorised inspector for inspection.

## 7 Expiry

This Order remains in force for a period of 12 months after the date of making.

## Schedule

European house borer host material must be -

- (1) treated
  - (a) with methyl bromide in accordance with the following table; or

Temperature	Dosage (g/m <sup>3</sup> )	Minimum concentration (g/m³) at:				
		2 hrs	4 hrs	12 hrs	24 hrs	
21°C or above	48	36	31	28	24	
16°C or above	56	42	36	32	28	
10°C or above	64	48	42	36	32	

(b) with a preservative in accordance with Australian Standard AS 1604.1 – 2005 Specifications for preservative treatment – Sawn and round timber; or

(c) by heating so that the core temperature is more than 56°C for not less than 30 minutes.

- (2) in the case of structural pinewood, stored so as to prevent infestation:
  - (a) in a secure building, which has been inspected and approved by an authorised officer as being suitable for the purpose of excluding European house borer; or
  - (b) by fully wrapping in plastic film which is not ripped, torn or otherwise damaged; or
- (3) have one dimension less than 4 mm thick; or
- (4) in the case of pallets be sourced from a supplier approved under a scheme administered by Quarantine WA.

Notes:

- 1. Section 38(1) of the Act provides that a person is guilty of an offence and liable for a penalty not exceeding 60 penalty units in the case of a natural person, and 300 penalty units in the case of a body corporate, for knowingly causing, permitting or assisting any host material to enter or be imported into Victoria in contravention of an importation order.
- 2. Section 38(2) of the Act provides that a person is guilty of an offence and liable for a penalty not exceeding 10 penalty units in the case of a natural person, and 60 penalty units in the case of a body corporate, for causing, permitting or assisting any host material to enter or be imported into Victoria in contravention of an importation order.
- 3. Terms used in this Order that are defined in the Act have that meaning.

Dated 5 February 2016

## GABRIELLE VIVIAN-SMITH Chief Plant Health Officer

## Subordinate Legislation Act 1994

PROPOSED WORKING WITH CHILDREN REGULATIONS 2016

Notice of Decision

I, Martin Pakula MP, Attorney-General, give notice under section 12 of the **Subordinate** Legislation Act 1994 that the proposed Working with Children Regulations 2016 have been the subject of a Regulatory Impact Statement. Public comments and submissions were invited. Eight submissions were received and have been considered in accordance with section 11 of that Act.

After consideration of the submissions, I give notice of my intention to proceed with the making of the proposed regulations.

Other than comments which were outside the scope of the proposed regulations, the comments received supported the proposed regulations.

HON. MARTIN PAKULA MP Attorney-General



Water Act 1989

EXTENSION OF GOULBURN–MURRAY IRRIGATION DISTRICT

Notice is hereby given that Goulburn–Murray Rural Water Corporation intends to extend the Goulburn–Murray Irrigation District by including the lands described as:

Description of Lands to be Included in the Goulburn-Murray Irrigation District

Volume	Folio	Lot No./Crown Allotment	Plan No./Section	Parish	Area (Ha)
11455	050	1	PS708078Q	Wharparilla	8.61
11455	052	Res 1	PS708078Q	Wharparilla	5.70
10324	982	2	PS406204W	Wharparilla	5.88
2472	360	CA 46A		Moora	41.35
2814	629	CA 47A		Moora	23.08
2256	131	CA 19		Katandra	107.69
8442	462	CA 86A		Katandra	64.74
10892	230	2	TP174299G	Katandra	161.80
10109	825	2	PS310899P	Katandra	62.88
9608	571	1	LP148172J	Baulkmaugh	0.78
3500	999	CA 9A	Sect. 1	Tandarra	47.93

and shown on Plan Numbers GMW444, GMW445, GMW446, GMW447 and GMW448.

The Corporation invites submissions in respect to the proposal. Any submissions should set out the grounds on which the submission is made and may be received by the Corporation within one month of publication of this notice in the Victoria Government Gazette. A copy of the proposal may be inspected, free of charge, at the office of Goulburn–Murray Rural Water Corporation, 40 Casey Street, Tatura, during business hours.

DANIEL IRWIN Acting General Manager, Customer Operations

#### Water Act 1989

#### ABOLITION OF DIAMOND CREEK WATER SUPPLY PROTECTION AREA ORDER 2016

I, Lisa Neville MP, Minister for Environment, Climate Change and Water, being the Minister administering the **Water Act 1989**, make the following Order:

#### 1. Citation

This Order is called the Abolition of Diamond Creek Water Supply Protection Order 2016.

#### 2. Authorising provision

This Order is made under section 28(1) of the Water Act 1989.

#### **3.** Commencement

This Order commences on the day it is published in the Government Gazette.

#### 4. Abolition of the Diamond Creek Water Supply Protection Area

I declare that the Diamond Creek Water Supply Protection Area deemed to be a water supply protection area on approval of the Diamond Creek Water Supply Protection Area Stream Flow Management Plan on 30 October 2003 under section 32E(5)(a) of the **Water Act 1989** is abolished.

Dated 29 January 2016

LISA NEVILLE MP Minister for Environment, Climate Change and Water

BULOKE PLANNING SCHEME

Notice of Approval of Amendment

#### Amendment C25

The Minister for Planning has approved Amendment C25 to the Buloke Planning Scheme.

The Amendment comes into operation on the date this notice is published in the Government Gazette.

The Amendment applies the Heritage Overlay throughout the Shire of Buloke; deletes Clause 22.04 (Heritage Investigation Policy); inserts a new Clause 22.04 (Heritage Conservation Policy); amends the Schedule to Clause 43.01 (Heritage Overlay); amends the Schedule to Clause 52.03 (Specific Sites and Exclusions) to implement the provisions of a new incorporated document entitled the 'Buloke Shire Heritage Precincts Incorporated Plan 2012'; amends the Schedule to Clause 61.03 to update the list of maps forming part of the Buloke Planning Scheme; and amends the Schedule to Clause 81.01 (Incorporated Documents) to insert the new incorporated document into the planning scheme.

A copy of the Amendment can be inspected, free of charge, at the Department of Environment, Land, Water and Planning website at www.delwp.vic.gov.au/public-inspection and free of charge, during office hours, at the offices of the Buloke Shire Council, 367 Broadway, Wycheproof.

JOHN GINIVAN Acting Executive Director Statutory Planning and Heritage Department of Environment, Land, Water and Planning

#### Planning and Environment Act 1987

CASEY PLANNING SCHEME

Notice of Approval of Amendment

#### Amendment C182

The Minister for Planning has approved Amendment C182 to the Casey Planning Scheme.

The Amendment comes into operation on the date this notice is published in the Government Gazette.

The Amendment introduces the Small Lot Housing Code, August 2014 into the Casey Planning Scheme and makes associated amendments in the relevant schedules to Clause 37.07 to implement the Small Lot Housing Code.

A copy of the Amendment can be inspected, free of charge, at the Department of Environment, Land, Water and Planning website at www.delwp.vic.gov.au/public-inspection and free of charge, during office hours, at the offices of the City of Casey, Magid Drive, Narre Warren, Victoria 3805.

CASEY PLANNING SCHEME

Notice of Approval of Amendment

Amendment C210

The Minister for Planning has approved Amendment C210 to the Casey Planning Scheme.

The Amendment comes into operation on the date this notice is published in the Government Gazette.

The Amendment amends Schedules to Clause 42.01 (Environmental Significance Overlay), Clause 42.02 (Vegetation Protection Overlay) and Clause 52.17 (Native Vegetation) to exempt planning permission for the removal, destruction or lopping of three environmental weed species and Schedule 4 to Clause 42.03 (Significant Landscape Overlay) to include a 16 cm diameter measurement of tree trunks as a planning permit trigger.

A copy of the Amendment can be inspected, free of charge, at the Department of Environment, Land, Water and Planning website at www.delwp.vic.gov.au/public-inspection and free of charge, during office hours, at the offices of the Casey Council, Civic Centre, Magid Drive, Narre Warren, Victoria 3805.

> JOHN GINIVAN Acting Executive Director Statutory Planning and Heritage Department of Environment, Land, Water and Planning

#### Planning and Environment Act 1987

#### GREATER BENDIGO PLANNING SCHEME

Notice of Approval of Amendment

#### Amendment C200

The Minister for Planning has approved Amendment C200 to the Greater Bendigo Planning Scheme.

The Amendment comes into operation on the date this notice is published in the Government Gazette.

The Amendment rezones land at 5574, part of 5590, 5610 and part of 5620 Calder Highway, Big Hill, to the Industrial 3 Zone and Public Use Zone 1 – Service and Utility; amends the Environmental Significance Overlay – Schedule 1 (Watercourse Protection) over part of the land; inserts a new Schedule 19 to the Design and Development Overlay (Big Hill Enterprise Park) into the planning scheme and applies it to the land; amends the Municipal Strategic Statement at Clauses 21.04, Clause 21.05 and Clause 21.10; and updates the Schedules to Clauses 61.03 and 81.01.

The Minister has granted the following permit under Division Five Part Four of the Act:

Permit No.	Description of Land	
DS/327/2013	Calder Highway Road Reserve; Government Road Reserve; Lot 1 TP 838032B; and 5574, 5590, 5610 and 5620 Calder Highway, Big Hill	

A copy of the Amendment can be inspected, free of charge, at the Department of Environment, Land, Water and Planning website at www.delwp.vic.gov.au/public-inspection and free of charge, during office hours, at the offices of the Greater Bendigo City Council, Hopetoun Mill Offices, 15 Hopetoun Street, Bendigo.

GREATER GEELONG PLANNING SCHEME

Notice of Approval of Amendment

#### Amendment C340

The Minister for Planning has approved Amendment C340 to the Greater Geelong Planning Scheme.

The Amendment comes into operation on the date this notice is published in the Government Gazette.

The Amendment:

- corrects an obvious error in Clause 43.01 by removing duplicated text at HO1963; and
- updates Map 43 to remove the Environmental Audit Overlay over the land at 44–46 Geelong Road, Portarlington.

A copy of the Amendment can be inspected, free of charge, at the Department of Environment, Land, Water and Planning website at www.delwp.vic.gov.au/public-inspection and free of charge, during office hours, at the offices of the Greater Geelong City Council, 100 Brougham Street, Geelong.

> JOHN GINIVAN Acting Executive Director Statutory Planning and Heritage Department of Environment, Land, Water and Planning

#### Planning and Environment Act 1987

GREATER SHEPPARTON PLANNING SCHEME

Notice of Approval of Amendment

#### Amendment C179

The Minister for Planning has approved Amendment C179 to the Greater Shepparton Planning Scheme.

The Amendment comes into operation on the date this notice is published in the Government Gazette.

The Amendment amends various provisions of the Greater Shepparton Planning Scheme including to correct errors and anomalies including rezoning land to reflect private ownership and public uses, deleting redundant planning controls and correcting zoning and overlay mapping anomalies.

A copy of the Amendment can be inspected, free of charge, at the Department of Environment, Land, Water and Planning website at www.delwp.vic.gov.au/public-inspection and free of charge, during office hours, at the offices of the Greater Shepparton City Council, 90 Welsford Street, Shepparton.

MANSFIELD PLANNING SCHEME

Notice of Approval of Amendment

#### Amendment C15

The Minister for Planning has approved Amendment C15 to the Mansfield Planning Scheme.

The Amendment comes into operation on the date this notice is published in the Government Gazette.

The Amendment implements the recommendations of the 'Mansfield 1% AEP Flood Mapping Project 2014' by amending the application of the Urban Floodway Zone and applying the Floodway Overlay and the Land Subject to Inundation Overlay to various areas throughout the municipality that are subject to flooding. The Amendment also introduces the 'Mansfield Shire Local Floodplain Development Plan June 2015' as an Incorporated Document and makes other supporting changes to the Planning Scheme.

A copy of the Amendment can be inspected, free of charge, at the Department of Environment, Land, Water and Planning website at www.delwp.vic.gov.au/public-inspection and free of charge, during office hours, at the offices of the Mansfield Shire Council, 33 Highett Street, Mansfield.

> JOHN GINIVAN Acting Executive Director Statutory Planning and Heritage Department of Environment, Land, Water and Planning

#### Planning and Environment Act 1987

MURRINDINDI PLANNING SCHEME

Notice of Approval of Amendment

#### Amendment C53

The Minister for Planning has approved Amendment C53 to the Murrindindi Planning Scheme.

The Amendment comes into operation on the date this notice is published in the Government Gazette.

The Amendment implements the key recommendations of the 'Kinglake Ranges, Flowerdale and Toolangi Plan and Design Framework, February 2014' and 'Kinglake Ranges, Flowerdale and Toolangi Plan and Design Framework Implementation Strategy, February 2014' in the Murrindindi Planning Scheme through changes to the Local Planning Policy Framework, the Schedule to the Low Density Residential Zone, Schedule 1 to the Design and Development Overlay and Schedule 6 to the Development Plan Overlay.

A copy of the Amendment can be inspected, free of charge, at the Department of Environment, Land, Water and Planning website at www.delwp.vic.gov.au/public-inspection and free of charge, during office hours, at the offices of the Murrindindi Shire Council, Perkins Street, Alexandra.

SOUTH GIPPSLAND PLANNING SCHEME

Notice of Approval of Amendment

#### Amendment C99

The Minister for Planning has approved Amendment C99 to the South Gippsland Planning Scheme.

The Amendment comes into operation on the date this notice is published in the Government Gazette.

The Amendment introduces and applies Schedule 8 to the Environmental Significance Overlay on the Burra Foods site and land in the immediate surrounds in Korumburra. The Amendment amends Clauses 21.15 and 21.16. The Amendment changes the Schedule to Clause 66.04 to include the Environment Protection Authority as a recommending referral authority.

A copy of the Amendment can be inspected, free of charge, at the Department of Environment, Land, Water and Planning website at www.delwp.vic.gov.au/public-inspection and free of charge, during office hours, at the offices of the South Gippsland Shire Council, 9 Smith Street, Leongatha.

JOHN GINIVAN Acting Executive Director Statutory Planning and Heritage Department of Environment, Land, Water and Planning

#### **Planning and Environment Act 1987**

WELLINGTON PLANNING SCHEME

Notice of Approval of Amendment

#### Amendment C93

The Minister for Planning has approved Amendment C93 to the Wellington Planning Scheme.

The Amendment comes into operation on the date this notice is published in the Government Gazette.

The Amendment makes changes to Clauses 21.05, 21.14, 21.20, 22.03 and 22.05 of the Local Planning Policy Framework; amends Schedule 1 to Clause 37.01; amends Schedules 1 and 8 to Clause 42.01, the Schedule to Clause 43.01, Schedules 1 and 5 to Clause 43.04, the Schedule to Clause 45.01, the Schedule to Clause 61.03 and the Schedule to Clause 81.01; deletes the Development Plan Overlay (DPO1) from 52 parcels of land at Longford; deletes Heritage Overlays HO16 and HO217; deletes the Design and Development Overlay (DDO1) from Lot 1 TP123438 and deletes the Development Plan Overlay (DPO1) from Lots 1 and 2 TP752498 and Lots 1 and 2 TP612816; deletes the Public Acquisition Overlay (PAO7) from Lot 2 PS406453; amends the boundary of the Design and Development Overlay at Foster and Macalister Street, Sale, to correlate with the Commercial 2 Zone; removes Lot 1 PS713660 from the Land Subject to Inundation Overlay; rezones Crown Allotment 3B, Section 11, Parish of Sale, to Public Conservation and Resource Zone and rezones Lots 1 TP123438, Lot 1 TP429060 and Lot 1 847499 to Farming Zone; rezones PC625055P and Lot 1 TP812776 to Township Zone; rezones PC374959 to Commercial 2 Zone; rezones Lot S2 PS708809 to Rural Living Zone (RLZ2) and applies the Development Plan Overlay (DPO1); rezones Crown Allotment 2028, Parish of Sale, to Public Use Zone (PUZ7); and amends the Incorporated Document 'Sale Residential Heritage Precinct Permit Exemptions' to correct an error in the Lake Guthridge Heritage Precinct map.

A copy of the Amendment can be inspected, free of charge, at the Department of Environment, Land, Water and Planning website at www.delwp.vic.gov.au/public-inspection and free of charge, during office hours, at the offices of the Wellington Shire Council, 18 Desailly Street, Sale 3850.

WYNDHAM PLANNING SCHEME

Notice of Approval of Amendment

Amendment C170

The Minister for Planning has approved Amendment C170 to the Wyndham Planning Scheme.

The Amendment comes into operation on the date this notice is published in the Government Gazette.

The Amendment:

Facilitates the Black Forest Road North Precinct Structure Plan by rezoning land to Urban Growth Zone – Schedule 7 (UGZ7); applies the Land Subject to Inundation Overlay (LSIO) to part of the land; amends the Schedule to Clause 52.01 to require a 3% public open space contribution for land zoned UGZ7; amends the Schedule to Clause 52.17 to remove the need for a planning permit for native vegetation removed in accordance with Commonwealth environmental approvals; amends the Schedule to Clause 61.03 to reflect mapping changes; amends the Schedule to Clause 66.06 to specify the Licensee of the Brooklyn to Lara Transmission Gas Pipeline as the body to which notice is given in accordance with Schedule 7 to the Urban Growth Zone; and incorporates the PSP by inserting a new entry 'Black Forest Road North Precinct Structure Plan, December 2015' in the Schedule to Clause 81.01.

The Minister has granted the following permit(s) under Division Five Part Four of the Act:

Permit No.	Description of Land	
WYP7849/14	Black Forest Road, Mambourin (V 11202 F 514 L T PS TP846432N) (V 11202 F 515 L T PS TP846432N)	

A copy of the Amendment can be inspected, free of charge, at the Department of Environment, Land, Water and Planning website at www.delwp.vic.gov.au/public-inspection and free of charge, during office hours, at the offices of the Wyndham City Council, 45 Princes Highway, Werribee, Victoria 3030.

#### **ORDERS IN COUNCIL**

#### Crown Land (Reserves) Act 1978

### NOTICE OF INTENTION TO REVOKE TEMPORARY RESERVATIONS

#### Order in Council

The Governor in Council under section 10 of the **Crown Land (Reserves) Act 1978** gives notice of intention to revoke the following temporary reservations:

CULGOA – The temporary reservation by Order in Council of 27 May, 1909 of an area of 9713 square metres of land in the Township of Culgoa, Parish of Kaneira [formerly Township of Kaneira], now described as Crown Allotment 11, Section A, as a site for a State School. – (Rs 06481)

MODEWARRE – The temporary reservation by Order in Council of 28 April, 1970 of an area of 531 square metres of land now described as Crown Allotment U, Township of Modewarre, Parish of Gherang Gherang of as a site for Water Supply purposes. – (Rs 9306)

SHEPPARTON – The temporary reservation by Order in Council of 17 October, 2007 of a total area of 1353 square metres of land being Crown Allotments 2048 and 2049, Parish of Shepparton as a site for Public purposes (Health and Community Services). – (Rs 17093)

MORANGHURK – The temporary reservation by Order in Council of 24 January, 1989 of an area of 2.8 hectares, more or less, of land being Crown Allotment 79F, Parish of Moranghurk as a site for Racecourse and Recreation. – (Rs 10186)

MORANGHURK – The temporary reservation by Order in Council of 10 February, 2009 of an area of 1.453 hectares of land being Crown Allotment 2007, Parish of Moranghurk as a site for Racecourse and Recreation. – (0702167)

MORANGHURK – Crown Allotment 2004, Parish of Moranghurk, area 4.844 hectares, deemed to be temporarily reserved as a site for a Race-Course as at 23 May, 1990 pursuant to section 5(7) of the **Crown Land (Reserves) Act 1978**. – (0702167) This Legislative Instrument is effective from the date on which it is published in the Government Gazette.

Dated 9 February 2016

Responsible Minister HON LISA NEVILLE MP Minister for Environment, Climate Change and Water

> ANDREW ROBINSON Clerk of the Executive Council

#### Crown Land (Reserves) Act 1978

REVOCATION OF TEMPORARY RESERVATIONS

#### Order in Council

The Governor in Council under section 10 of the **Crown Land (Reserves) Act 1978** revokes the following temporary reservations:

NINYEUNOOK – The temporary reservation by Order in Council of 22 December, 1882 of an area of 6070 square metres of land in the Township of Ninyeunook, Parish of Ninyeunook (now described as Crown Allotment 10A, Section 1) as a site for Conservation of Water. – (0617404)

MOOLERR – The temporary reservation by Order in Council of 30 August, 2005 of a total area of 20.8 hectares, more or less, of land being Crown Allotments 2002 – 2005 inclusive, Parish of Moolerr as a site for Conservation of an area of natural interest, **so far only as** the portion containing 7 hectares, more or less, being Crown Allotment 2003, Parish of Moolerr as shown on Plan No. LEGL./04-500 lodged in the Central Plan Office of the Department of Environment, Land, Water and Planning. – (2015318)

BEAZLEYS BRIDGE – The temporary reservation by Order in Council of 29 July, 1895 of an area of 2.99 hectares of land being Crown Allotment 4, Township of Beazleys Bridge, Parish of Tottington [formerly Township of Tottington] as a site for Public Recreation. – (Rs 01625)

YALLOCK – The temporary reservation by Order in Council of 5 February, 1946 of an area of 2337 square metres, more or less, of land in the Parish of Yallock as a site for Police purposes, (now described as Crown Allotment 3E, Section 3), **so far only as** the portion containing 252 square metres being Crown Allotment 2026, Parish of Yallock as described on Original Plan No. OP123770 lodged in the Central Plan Office of the Department of Environment, Land, Water and Planning. – (Rs 5723)

SWAN HILL – The temporary reservation by Order in Council of 6 October, 1890 of an area of 8.46 hectares, more or less, of land in the Township of Swan Hill, Parish of Castle Donnington (now described as Crown Allotment 2F, Section 12A) as a site for a Cemetery, **so far only as** the portion containing 9895 square metres, more or less, being Crown Allotment 2034, Township of Swan Hill, Parish of Castle Donnington as shown hatched on Plan No. LEGL./14-580 lodged in the Central Plan Office of the Department of Environment, Land, Water and Planning. – (0103095)

SWAN HILL - The temporary reservation by Order in Council of 19 May, 1896 of an area of 44.9 hectares, more or less, of land in the Township of Swan Hill, Parish of Castle Donnington, formerly Township of Castle Donnington (now described as Crown Allotment 2G, Section 12A) as a site for a Race-course, and temporarily reserved for the additional purpose of Public Recreation by Order in Council of 16 January, 1968 revoked as to part by various Orders in Council so far only as the portion containing 3.4 hectares, more or less, being Crown Allotment 2036, Township of Swan Hill, Parish of Castle Donnington as shown cross-hatched on Plan No. LEGL./14-580 lodged in the Central Plan Office of the Department of Environment, Land, Water and Planning. -(0102360)

This Legislative Instrument is effective from the date on which it is published in the Government Gazette.

Dated 9 February 2016

Responsible Minister HON LISA NEVILLE MP

Minister for Environment, Climate Change and Water

ANDREW ROBINSON Clerk of the Executive Council

## Crown Land (Reserves) Act 1978

#### TEMPORARY RESERVATION OF CROWN LANDS

#### Order in Council

The Governor in Council under section 4(1) of the **Crown Land (Reserves) Act 1978** temporarily reserves the following Crown lands which are required for the purposes mentioned:–

## MUNICIPAL DISTRICT OF THE SWAN HILL RURAL CITY COUNCIL

SWAN HILL – Cemetery purposes; area 3.4 hectares, more or less, being Crown Allotment 2036, Township of Swan Hill, Parish of Castle Donnington as shown **cross**-hatched on Plan No. LEGL./14-580 lodged in the Central Plan Office of the Department of Environment, Land, Water and Planning. – (0103095)

SWAN HILL – Racecourse and Public Recreation; area 9895 square metres, more or less, being Crown Allotment 2034, Township of Swan Hill, Parish of Castle Donnington as shown hatched on Plan No. LEGL./14-580 lodged in the Central Plan Office of the Department of Environment, Land, Water and Planning. – (0102360)

# MUNICIPAL DISTRICT OF THE SWAN HILL RURAL CITY COUNCIL

TUROAR – Conservation of an area of natural interest; being Crown Allotment 24A, Parish of Turoar [area 164.4 hectares] as shown on Original Plan No. OP123577 lodged in the Central Plan Office of the Department of Environment, Land, Water and Planning. – (2021103)

This Legislative Instrument is effective from the date on which it is published in the Government Gazette.

Dated 9 February 2016

Responsible Minister

HON LISA NEVILLE MP Minister for Environment, Climate Change and Water

> ANDREW ROBINSON Clerk of the Executive Council

#### Land Act 1958

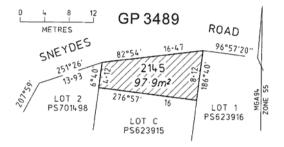
#### CLOSURE OF UNUSED ROAD

#### Order in Council

The Governor in Council under section 349 of the **Land Act 1958** and with the concurrence in writing of the municipality in which the road is situated and the owners of land adjoining the road closes the following unused road:

#### MUNICIPAL DISTRICT OF THE WYNDHAM CITY COUNCIL

DEUTGAM – The section of road in the Parish of Deutgam being Crown Allotment 2145 as indicated by hatching on plan GP3489 hereunder. – (GP3489) – (07P368988)



This Legislative Instrument is effective from the date on which it is published in the Government Gazette.

Dated 9 February 2016

Responsible Minister HON LISA NEVILLE MP Minister for Environment, Climate Change and Water

> ANDREW ROBINSON Clerk of the Executive Council

# PRICING FOR SPECIAL GAZETTE, PERIODICAL GAZETTE AND VICTORIAN LEGISLATION

Retail price varies according to the number of pages in each Victoria Government Special Gazette, Victoria Government Periodical Gazette and Victorian legislation. The table below sets out the prices that apply.

Price Code	No. of Pages (Including cover and blank pages)	Price*
А	1–16	\$4.00
В	17–32	\$6.00
С	33–48	\$8.20
D	49–96	\$12.90
Е	97–144	\$16.60
F	145–192	\$19.70
G	193–240	\$22.70
Н	241–288	\$24.10
Ι	289–352	\$27.20
J	353-416	\$31.70
K	417–480	\$36.20
L	481–544	\$42.20
М	545-608	\$48.25
N	609–672	\$53.35
0	673–736	\$60.30
Р	737–820	\$66.45
#Q	821-886	\$72.25
#R	887–950	\$77.05
#S	951–1016 \$82.3	
#T	1017–1080	\$87.40
#U	1081–1146	\$92.65
#V	1147–1210	\$98.10
#W	1211–1276	\$103.20
#X	1277–1340	\$108.80
#Y	1341-1406	\$113.70

Price Code	No. of Pages (Including cover and blank pages)	Price*
#Z	1407–1470	\$119.05
#ZA	1471–1536	\$124.70
#ZB	1537–1610	\$129.45
#ZC	1611–1666	\$134.90
#ZD	1667–1730	\$140.00
#ZE	1731–1796	\$145.65
#ZF	1797–1860	\$150.90
#ZG	1861–1926	\$155.85
#ZH	1927–1990	\$161.50
#ZI	1991–2056	\$166.60

\* All prices include GST

# Printed as two volumes

## bluestar # PRINT

The *Victoria Government Gazette* is published by Blue Star Print with the authority of the Government Printer for the State of Victoria

© State of Victoria 2016

This publication is copyright. No part may be reproduced by any process except in accordance with the provisions of the Copyright Act.

Address all enquiries to the Government Printer for the State of Victoria Level 2, 1 Macarthur Street Melbourne 3002 Victoria Australia

#### How To Order

	Retail & Mail Sales	<b>Victoria Government Gazette</b> Level 5, 460 Bourke Street Melbourne 3000
		PO Box 1957 Melbourne 3001
		DX 106 Melbourne
C	Telephone	(03) 8523 4601
FAX	Fax	(03) 9600 0478
	email	gazette@bluestargroup.com.au

Recommended Retail Price \$2.10 (includes GST)