

Victoria Government Gazette

By Authority of Victorian Government Printer

No. G 7 Thursday 18 February 2016

www.gazette.vic.gov.au

222

TABLE OF F	ROVISIONS	
	Suzanne Lyttleton	228
22.4	Tolhurst Druce & Emmerson	228
224	Verhoeven & Curtain Solicitors	229
224	Verna Ann Cook	229
224	Warren, Graham & Murphy	229
	Wills & Probate Victoria	229
224	Government and Outer Rudget Sector	
		230
224	Agencies rottees	230
224	Orders in Council	270
224	Crown Land (Reserves);	
224	Education and Training Reform;	
225	Land Acquisition and Compensation	
225		
225		
226		
226		
226		
226		
226		
226		
227		
227		
227		
227		
227		
228		
228		
228		
228		
	224 224 224 224 224 224 225 225 225 226 226 226 226 227 227 227 227 227 228 228 228	Tolhurst Druce & Emmerson Verhoeven & Curtain Solicitors Verna Ann Cook Warren, Graham & Murphy Wills & Probate Victoria Government and Outer Budget Sector Agencies Notices Crown Land (Reserves); Education and Training Reform; Land Acquisition and Compensation Land Acquisition and Compensation Land Acquisition and Compensation 226 226 226 226 227 227 227 22

Advertisers Please Note

As from 18 February 2016

The last Special Gazette was No. 19 dated 17 February 2016. The last Periodical Gazette was No. 1 dated 27 May 2015.

How To Submit Copy

- See our webpage www.gazette.vic.gov.au
- or contact our office on 8523 4601 between 8.30 am and 5.30 pm Monday to Friday

PUBLICATION OF THE VICTORIA GOVERNMENT GAZETTE (GENERAL) LABOUR DAY WEEK 2016 (Monday 14 March 2016)

Please Note New Deadlines for General Gazette G11/16:

The Victoria Government Gazette (General) for LABOUR DAY week (G11/16) will be published on **Thursday 17 March 2016**.

Copy deadlines:

Private Advertisements
Government and Outer
Budget Sector Agencies Notices

9.30 am on Friday 11 March 2016

9.30 am on Tuesday 15 March 2016

Office Hours:

The Victoria Government Gazette Office is open during normal office hours over the holiday period, i.e. 8.30 am to 5.30 pm Monday to Friday, excluding public holidays. Where urgent gazettal is required after hours, arrangements should be made with the

Government Gazette Officer on 0419 327 321.

JENNY NOAKES Government Gazette Officer

PUBLICATION OF THE VICTORIA GOVERNMENT GAZETTE (GENERAL) EASTER WEEK 2016

Please Note New Deadlines for General Gazette G13/16:

The Victoria Government Gazette (General) for EASTER week (G13/16) will be published on **Thursday 31 March 2016**.

Copy deadlines:

Private Advertisements

9.30 am on Thursday 24 March 2016

Government and Outer

Budget Sector Agencies Notices

9.30 am on Tuesday 29 March 2016

Office Hours:

The Victoria Government Gazette Office is open during normal office hours over the holiday period, i.e. 8.30 am to 5.30 pm Monday to Friday, excluding public holidays.

Where urgent gazettal is required after hours, arrangements should be made with the Government Gazette Officer on 0419 327 321.

JENNY NOAKES Government Gazette Officer G 7

PRIVATE ADVERTISEMENTS

DIOCESE OF WANGARATTA

Diocesan Synod

Notice is hereby given that the Bishop of the Diocese of Wangaratta has convened the Diocesan Synod for Friday 13 May 2016 at 3.00 pm at St John's Village, 138 Williams Road, Wangaratta.

MR T. D. L. WILLIAMS, Registrar

Land Act 1958

Notice is hereby given that Vertical Telecoms Pty Ltd has applied for a lease pursuant to section 134 of the **Land Act 1958** for a term of twenty-one (21) years in respect of Crown Allotment 2026, Township of Warrnambool, Parish of Wangoom, County of Villiers, containing 136.00 square metres (more or less) as a site for construction, maintenance and operation of a telecommunications network and telecommunications services.

Ref No.: 2022239: Warrnambool.

DISSOLUTION OF PARTNERSHIP

Notice is hereby given that the partnership between Eimear Diviney and Anne Davies trading as Wirely has been dissolved with effect from 12.00 am on Friday 12 February 2016.

Re: MARIA GENTILE, of 42 Darling Street, Hughesdale, Victoria 3166, home duties, deceased.

Creditors, next-of-kin and others having claims in respect of the estate of the deceased, who died on 9 June 2015, are required by the trustees, Rosario Gentile and Gabriele Gentile, to send particulars to the trustees, care of the undermentioned solicitors, by a date not later than two months from the date of publication hereof, after which date the trustees may convey or distribute the assets, having regard only to the claims of which they have notice.

A. B. NATOLI PTY, solicitors, 24 Cotham Road, Kew 3101.

Re: MAVIS MARY SMITH, late of 22 A'Beckett Road, Bunyip, Victoria, gentlelady, deceased.

Creditors, next-of-kin and others having claims in respect of the estate of the deceased,

who died on 28 August 2015, are required by the trustees, Wendy June Saul and Michael Ross Smith, to send particulars to the trustees, care of the undermentioned solicitors, by a date not later than two months from the date of publication hereof, after which date the trustees may convey or distribute the assets, having regard only to the claims of which they have notice.

A. B. NATOLI PTY, solicitors, 24 Cotham Road, Kew 3101.

KEVIN MAXWELL TURNER, late of 2 Kemp Avenue, Thomastown, in the State of Victoria, pensioner, deceased.

Creditors, next-of-kin and others having claims in respect of the estate of the deceased, who died on 24 August 2015, are required by the executor, Wayne Charles Turner, care of Arthur J. Dines & Co., solicitors, 2 Enterprise Drive, Bundoora, in the said State, to send particulars to him by 18 April 2016, after which date the executor may convey or distribute the assets, having regard only to claims to which he has notice.

Dated 18 February 2016 ARTHUR J. DINES & CO., solicitors, 2 Enterprise Drive, Bundoora 3083.

Estate WINIFRED EVA MYLES, late of Craigcare Aged Care, 25 Parkhill Drive, Berwick, Victoria, home duties, deceased.

Creditors, next-of-kin and others having claims in respect of the estate of the deceased, who died on 2 October 2015, are required by the executors, Cheryl Anne Myles and Patricia Minnie Burridge, to send particulars care of the solicitors below, within two months from the publication hereof, after which date the executors may convey or distribute the assets, having regard only to the claims of which they then have notice.

BEAUMARIS LAW, 25 North Concourse, Beaumaris, Victoria 3193.

Re: SIMON KON, also known as Szymon Kon, late of Bupa Caulfield, 349 North Road, Caulfield South, Victoria 3162.

Creditors, next-of-kin and others having claims in respect of the estate of the deceased, who died on 17 November 2014, are required by Helen Stearn, the executor named in the Will

of the said SIMON KON, to send particulars thereof to the undermentioned solicitor by 22 April 2016, after which date she may convey or will distribute the assets, having regard only to the claims of which notice has been received. CELINA ROTH, solicitor.

146 Church Street, Brighton, Victoria 3186.

Re: GINO GIUSEPPE MARCATO, late of 16 Hawick Court, Greenvale, Victoria, deceased.

Creditors, next-of-kin and others having claims in respect of the estate of the deceased, who died on 18 September 2015, are required by the trustees, Robert John Marcato, Frank Marcato and Steven Marcato, to send particulars to the trustees, care of the undermentioned solicitors, within 60 days from the publication hereof, after which date the trustees may convey or distribute the assets, having regard only to the claims of which the trustees have notice.

DE MARCO LAWYERS, 794A Pascoe Vale Road, Glenroy 3046.

Re: ANTONIO PILEGGI, late of 114 Anderson Road, Fawkner, Victoria, gardener, deceased.

Creditors, next-of-kin and others having claims in respect of the estate of the deceased, who died on 21 October 2015, are required by the trustee, Vincent Pileggi, to send particulars to the trustee, care of the undermentioned solicitors, within 60 days from the publication hereof, after which date the trustee may convey or distribute the assets, having regard only to the claims of which the trustee has notice.

DE MARCO LAWYERS, 794A Pascoe Vale Road, Glenroy 3046.

ELIZABETH MARIAN ALLISON, late of 2/13 Estella Street, Glen Iris, Victoria, retired auditor, deceased.

Creditors, next-of-kin and others having claims in respect of the estate of the deceased, who died on 8 August 2015, are required by the trustees, Equity Trustees Limited and Ian Lindsay Allison, to send particulars to the trustees by 18 April 2016, care of the undermentioned solicitors, after which date the trustees may convey or distribute the assets, having regard only to the claims of which the trustees have notice.

FISCHER McCRAE, solicitors, Level 3, 389 Lonsdale Street, Melbourne 3000. ALLAN JOHN BENGTSSON, late of 86 Glenelg Drive, Mentone, Victoria, retired, deceased.

Creditors, next-of-kin and others having claims in respect of the estate of the deceased, who died on 10 July 2015, are required by the trustees, Roger Norman Bengtsson and Wendy Michelle Bentick, to send particulars to the trustees by 18 April 2016, care of the undermentioned solicitors, after which date the trustees may convey or distribute the assets, having regard only to the claims of which the trustees have notice.

FISCHER McCRAE, solicitors, Level 3, 389 Lonsdale Street, Melbourne 3000.

STELLIOS PAPAYIANNERIS, in the Will called Styllianos Papagianneris, also known as Stellios Papayanneris and Stellio Papayanneris, late of 335 Station Street, Thornbury, Victoria, electrician, deceased.

Creditors, next-of-kin and others having claims in respect of the estate of the deceased, who died on 25 May 2015, are required by the trustee, Denise Barbara Leggett, in the Will called Despina Barbara Contis, to send particulars to the trustee by 18 April 2016, care of the undermentioned solicitors, after which date the trustee may convey or distribute the assets, having regard only to the claims of which the trustee has notice.

FISCHER McCRAE, solicitors, Level 3, 389 Lonsdale Street, Melbourne 3000.

Re: LORRAINE VALERIE FROST, deceased.

Creditors, next-of-kin and others having claims in respect of the estate of the deceased, who died on 14 July 2015, are required by the personal representative, Susan Nicole Power, to send particulars to the personal representative, care of its below lawyers, by 18 April 2016, after which date the personal representative may convey or distribute the assets, having regard only to the claims of which it has notice.

HALL & WILCOX, lawyers,

Level 11, Rialto South Tower, 525 Collins Street, Melbourne 3000.

Trustee Act 1958

SECTION 33 NOTICE

Notice to Claimants

KLARA TORCYLO, late of 13 Maude Street, Box Hill North, Victoria, deceased.

Creditors, next-of-kin and others having claims in respect of the estate of the deceased, who died on 19 August 2015, are required by Equity Trustees Limited of Level 2, 575 Bourke Street, Melbourne, Victoria, the executor of the estate of the deceased, to send particulars of their claims to it, care of the undermentioned solicitor, by 18 April 2016, after which date the executor may convey or distribute the assets, having regard only to the claims of which it then has notice

HUNT & HUNT, lawyers, Level 26, 385 Bourke Street, Melbourne, Victoria 3000. Ref: 9605957

Re: THOR HARTMANN, deceased, of 4 Farmer Street, Brighton East, Victoria, chemical engineer.

Creditors, next-of-kin and others having claims in respect of the estate of the deceased, who died on 3 July 2015, are required to send particulars of their claims to the executrix, Donna Kathleen Scash, care of 31 Small Street, Hampton, Victoria 3188, by 20 April 2016, after which date the executrix may convey or distribute the assets, having regard only to the claims of which they may then have notice.

KEITH R. CAMERON, solicitor, 31 Small Street, Hampton, Victoria 3188.

Re: MICHAEL PATRICK CARR, late of 7 Somerset Close, Werribee, Victoria, computer programmer, deceased.

Creditors, next-of-kin and others having claims in respect of the estate of MICHAEL PATRICK CARR, deceased, who died on 30 December 2014, are required by the administrator to send particulars of their claim to the undermentioned firm, by 60 days from the date of this publication, after which date the administrator will convey or distribute assets, having regard only to the claims of which the administrator then has notice.

KEVIN GREGORY SOLICITOR, 8 Station Road, Cheltenham, Victoria 3192. Re: EVELYN HAUPTMAN, late of 1 Kelvin Court, East Prahran, retired, deceased.

Creditors, next-of-kin and others having claims in respect of the estate of EVELYN HAUPTMAN, deceased, who died on 11 September 2015, are required by the executor to send particulars of their claim to the undermentioned firm by 60 days from today, after which date the executor will convey or distribute assets, having regard only to the claims of which the executor then has notice.

KEVIN GREGORY SOLICITOR, 8 Station Road, Cheltenham, Victoria 3192.

Re: HAZEL JEAN McPHERSON, late of 7 Mair Street, Brighton, Victoria, retired, deceased.

Creditors, next-of-kin and others having claims in respect of the estate of HAZEL JEAN McPHERSON, deceased, who died on 10 December 2015, are required by the trustee, Maree Ann Stammers, to send particulars of their claim to the undermentioned firm by 1 May 2016, after which date the said trustee will convey or distribute assets, having regard only to the claims of which she then has notice.

KINGSTON LAWYERS PTY LTD, barristers and solicitors, 8 Station Road, Cheltenham, Victoria 3192.

Re: ANDREE ELIZABETH SHIEL, late of Broughtonlea, 9–17 Broughton Road, Surrey Hills, Victoria, deceased.

Creditors, next-of-kin and others having claims in respect of the estate of the deceased, who died on 16 November 2015, are required by the trustee, Gillian Antoinette Mary Adams, care of Level 11, 575 Bourke Street, Melbourne, Victoria, to send particulars to the trustee, care of the undermentioned solicitors, by 1 May 2016, after which date the trustee may convey or distribute the assets, having regard only to the claims of which the trustee then has notice.

McKEAN PARK, lawyers, Level 11, 575 Bourke Street, Melbourne, Victoria 3000.

Re: HELENA VERA CZECH, in the Will called Helen Vera Czech, deceased.

Creditors, next-of-kin and others having claims in respect of HELENA VERA CZECH, in the Will called Helen Vera Czech, late of 5 Myers Court, Melton, Victoria, retired woman, who died on 22 April 2015, are requested to

send particulars of their claims to the executors, Gregor Duncan Finchett and Alexis Ewing, care of the undersigned solicitors, by 18 April 2016, after which date they will convey or distribute the assets, having regard only to the claims of which they then have notice.

MELTON LAW OFFICES, solicitors, 18 Wallace Square, Melton, Victoria 3337.

ERNEST FRANK JONES, late of Waverley Valley Aged Care, 29 Chesterville Road, Glen Waverley, Victoria, deceased.

Creditors, next-of-kin and others having claims in respect of the estate of the deceased, who died on 5 October 2014, are required by the executor, John Scott Turnbull, care of Mills Oakley, Level 6, 530 Collins Street, Melbourne, Victoria, to send particulars to him by the date 18 April 2016, after which date the executor may convey or distribute the assets, having regard only to the claims of which the executor then has notice.

Re: MARIE JEAN-NOEL MOUTOU, late of 19 Morc Le Petit Morne, La Gaulette, Mauritius, deceased

Creditors, next-of-kin and others having claims in respect of the estate of the deceased, who died on 31 May 2015, are required by the administrators, Anne Marie Nicole Korner and Sydney Louis Rex Moutou, care of Nathan Yii Lawyers, Level 24, 570 Bourke Street, Melbourne 3000, to send particulars to them by 17 April 2016, after which date the administrators may convey or distribute the assets, having regard only to the claims of which they then have notice.

NATHAN YII LAWYERS, structuring and estate planning law, Level 24, 570 Bourke Street, Melbourne, Victoria 3000.

Re: LORRAINE JOY AIKMAN, late of 6 Dixon Street, Inverloch, Victoria 3996, seamstress, deceased.

Creditors, next-of-kin and others having claims in respect of the estate of the deceased, who died on 8 July 2015, are required by the trustees, Suzanne Louise Palmer and Clive William White, to send particulars to the trustees, care of the undermentioned solicitors,

by 18 April 2016, after which date the trustees may convey or distribute the assets, having regard only to the claims of which the trustees have notice.

OAKLEYS WHITE LAWYERS, 65 Main Street, Foster 3960.

Re: CLIVE ALEXANDER YOUNG, late of 11 Wood Court, Foster, Victoria 3960, public servant, deceased.

Creditors, next-of-kin and others having claims in respect of the estate of the deceased, who died on 18 May 2015, are required by the trustees, Maureen Carol Young and Clive William White, to send particulars to the trustees, care of the undermentioned solicitors, by 18 April 2016, after which date the trustees may convey or distribute the assets, having regard only to the claims of which the trustees have notice.

OAKLEYS WHITE LAWYERS, 65 Main Street, Foster 3960.

CORNELIS HENRICUS VAN BERKEL, late of 45 South Beach Road, Torquay, Victoria, human resources consultant, deceased.

Creditors, next-of-kin and others having claims in respect of the estate of the abovenamed deceased, who died on 17 July 2015, are required by the trustee, Sandra Vivien van Berkel, to send particulars of their claims to the trustee, in the care of the undermentioned legal practitioner, by 20 May 2016, after which date the trustee may convey or distribute the assets, having regard only to the claims of which they then have notice.

RALPH JAMES SMITH, solicitor, 6 The Centreway, Lara, Victoria 3212.

BRUCE ROBERT DUNCAN, deceased, late of 11 Turfan Close, Keilor Downs, Victoria.

Creditors, next-of-kin and others having claims in respect of the estate of the deceased, who died on 8 April 2015 at Parkville, are required by the administratrix of the last Will of the deceased dated 13 October 1997 and to whom a grant of representation was made by the Supreme Court of Victoria on 24 August 2015, to send particulars to her by 31 May 2016, after

which date the administratrix may convey or distribute the assets, having regard only to the claims of which she then has notice. Any such particulars may be sent to the administratrix, care of Robert M. Phelan & Co. Pty of 170 Buckley Street, Essendon, Victoria 3040, solicitors for the estate.

Re: KEITH LEY CUMING, deceased.

Creditors, next-of-kin and others having claims in respect of the estate of the deceased, who died on 5 October 2015, are required by the trustees, Alison Copeland and Elizabeth Van Cuylenburg, to send particulars of such claims to them, in care of the below mentioned lawyers, by 19 April 2016, after which date the trustees may convey or distribute the assets, having regard only to the claims of which they then have notice.

ROBERTS BECKWITH PARTNERS, lawyers, 16 Blamey Place, Mornington, Victoria 3931.

Re: BETTY MURRAY, deceased.

Creditors, next-of-kin and others having claims in respect of the estate of the deceased, who died on 1 November 2015, are required by the trustee, Janet Evison, to send particulars of such claims to her, in care of the below mentioned lawyers, by 19 April 2016, after which date the trustee may convey or distribute the assets, having regard only to the claims of which she then has notice.

ROBERTS BECKWITH PARTNERS, lawyers, 16 Blamey Place, Mornington, Victoria 3931.

Re: DOROTHY LILLIAN PREECE, late of Unit 3, 116 Murphy Street, East Bendigo, Victoria, florist, deceased.

Creditors, next-of-kin and others having claims in respect of the estate of the deceased, who died on 25 January 2016, are required by the trustee, Sandhurst Trustees Limited, ACN 004 030 737, of 18 View Street, Bendigo, Victoria, to send particulars to the trustee by 20 April 2016, after which date the trustee may convey or distribute the assets, having regard only to the claims of which the trustee then has notice.

SANDHURST TRUSTEES LIMITED, 18 View Street, Bendigo 3550.

Re: SANTA GAZZO, late of 369 Gaffney Street, Pascoe Vale, Victoria, widow, deceased.

Creditors, next-of-kin and others having claims in respect of the estate of the abovenamed deceased, who died on 13 April 2015, are required to send particulars of their claim to the executors, care of the undermentioned solicitors, by 28 April 2016, after which date the executors will convey or distribute the assets, having regard only to the claims of which the executors then have notice.

SEPTIMUS JONES & LEE, solicitors, Level 5, 99 William Street, Melbourne 3000.

Re: PATRICIA FAY TILLER, late of 1/116 Argyle Street, St Kilda, Victoria, retired, deceased.

Creditors, next-of-kin and others having claims in respect of the estate of the deceased, who died on 6 December 2014, are required by the executor, David Michael Elias, care of Suzanne Cilia Lawyer, Suite 9, 1 Grattan Street, Prahran, Victoria, to send particulars to him by 26 April 2016, after which date the executor may convey or distribute the assets, having regard only to the claims of which he then has notice.

SUZANNE CILIA LAWYER,

Suite 9, 1 Grattan Street, Prahran, Victoria 3181.

Re: ANTON JAMSEK, late of 27 Barrington Drive, Pakenham, Victoria, builder, deceased.

Creditors, next-of-kin and others having claims in respect of the estate of the deceased, who died on 3 September 2015, are required by the executor, Vincent Francis Lyttleton of Box 40/103 Beach Street, Port Melbourne, in the said State, to send particulars to him, care of the undermentioned solicitor, by 30 April 2016, after which date the executor will convey or distribute the assets, having regard only to the claims of which he then has notice.

SUZANNE LYTTLETON, lawyer, Box 40/103 Beach Street, Port Melbourne 3207. Telephone: 9646 4477.

Creditors, next-of-kin and others having claims against the estate of NORMAN GEORGE CURRY, late of Benetas Broughton Hall Residential Care, 2 Berwick Street, Camberwell,

Victoria, deceased, who died on 11 July 2015, are required to send particulars of their claims to Kevin James Batt, the executor of the said deceased, on or before 6 May 2016, after which date the executor will convey or distribute the assets, having regard only to the claims of which he then has notice.

TOLHURST DRUCE & EMMERSON, solicitors, 520 Bourke Street. Melbourne 3000.

VIOLET MARGARET HARRISON, late of Unit 6, 15 Burrage Court, Moe, in the State of Victoria, retired, deceased.

Creditors, next-of-kin and others having claims in respect of the estate of the deceased, who died on 12 August 2015, are required by the personal representatives, Christine Mary O'Reilly and Michael Thomas Curtain, both of 46 Haigh Street, Moe, to send particulars to them, care of the undermentioned solicitors, by 22 April 2016, after which date the personal representatives may convey or distribute the assets, having regard only to the claims of which they then have notice.

VERHOEVEN & CURTAIN SOLICITORS, Suite 4, 46 Haigh Street, Moe 3825.

BETTY RUTH STOKES, late of 36 Parkstone Avenue, Pascoe Vale South, Victoria, retired, deceased.

Creditors, next-of-kin and others having claims in respect of the estate of the deceased, who died on 30 July 2015, are required by the executor, Verna Ann Cook, to send particulars of such claims to her at her below address by 21 April 2016, after which date the executor may convey or distribute the assets, having regard only to the claims of which she then has notice.

VERNA ANN COOK, solicitor, 30 Sussex Street, Brighton, Victoria 3186.

Estate of JOSEF LUDWIG HOSCHEK, late of Maddocks Gardens, McKean Street, Bairnsdale, Victoria, plumber, deceased.

Creditors, next-of-kin and others having claims in respect of the estate of the deceased, who died on 31 August 2015, are required by the administrator, Velma Kathryn Radford, to send

particulars to her, care of Warren, Graham and Murphy, 119 Main Street, Bairnsdale, Victoria 3875, by 18 April 2016, after which date the administrator may convey or distribute the assets, having regard only to the claims of which she then has notice.

Re: EDWARD JAMES LYNCH, late of 81 Marriage Road, Brighton East, Victoria.

Creditors, next-of-kin and others having claims in respect of the estate of the deceased, who died on 20 August 2010, are required to send particulars of their claims to the executor, care of GPO Box 1946, Melbourne, Victoria 3001, by 4 May 2016, after which date the executor may convey or distribute the assets, having regard only to the claims of which he may then have notice.

WILLS & PROBATE VICTORIA, lawyers, Level 3, 20–22 McKillop Street, Melbourne 3000.

Re: QUINTA SAURO-GRAZIANO, late of 6 Margaret Street, Fawkner, Victoria.

Creditors, next-of-kin and others having claims in respect of the estate of the deceased, who died on 13 September 2015, are required to send particulars of their claims to the executor, care of GPO Box 1946, Melbourne, Victoria 3001, by 4 May 2016, after which date the executor may convey or distribute the assets, having regard only to the claims of which he may then have notice.

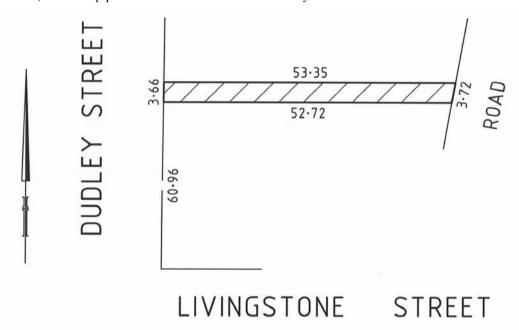
WILLS & PROBATE VICTORIA, lawyers, Level 3, 20–22 McKillop Street, Melbourne 3000.

GOVERNMENT AND OUTER BUDGET SECTOR AGENCIES NOTICES

BANYULE CITY COUNCIL

Road Discontinuance

Pursuant to section 206 and Clause 3 of Schedule 10 of the **Local Government Act 1989**, Banyule City Council, at its ordinary meeting held on 8 February 2016, formed the opinion that the road shown hatched on the plan below is not reasonably required as a road for public use and resolved to discontinue the road and to sell the land from the road to an abutting owner subject to any right, power or interest held by Yarra Valley Water Ltd in the road in connection with any sewers, drains or pipes under the control of that authority in or near the road.

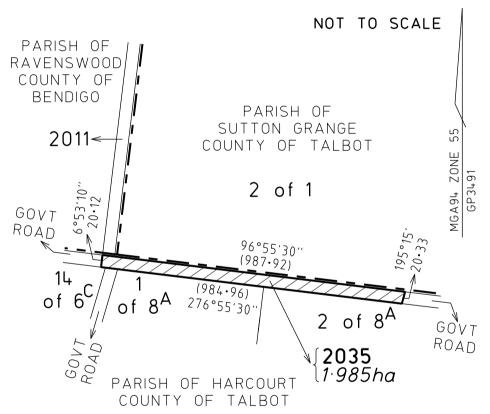


SIMON McMILLAN Chief Executive Officer



ROAD DISCONTINUANCE

Pursuant to section 206 and Clause 3 of Schedule 10 of the **Local Government Act 1989**, Mount Alexander Shire Council, at its Ordinary Meeting held on 9 February 2016, formed the opinion that the section of road shown hatched on the plan below is not reasonably required as a road for public use. The part road shown as Crown Allotment 2035 Parish of Harcourt County of Talbot will revert to the Crown and be subsequently transferred to the Dja Dja Wurrung Aboriginal Corporation in accordance with the State Government's Recognition and Settlement Agreement 2013.



PHIL ROWLAND Chief Executive Officer

Planning and Environment Act 1987

BALLARAT PLANNING SCHEME

Notice of the Preparation of an Amendment Amendment C194

The Ballarat City Council has prepared Amendment C194 to the Ballarat Planning Scheme

The land affected by the Amendment is all land within the municipality.

Amendment C194 proposes to update the Ballarat Planning Scheme to recognise the Ballarat Strategy and Ballarat Economic Program (2015–2019) by:

- rewriting the LPPF by deleting Clauses 21.01–21.09 of the Local Planning Policy Framework (LPPF) and replacing them with new Clauses 21.01–21.09 to implement 'Today, Tomorrow, Together: Ballarat Strategy' (2015) (in accordance with the recommendations of the Ballarat Planning Scheme Review Report 2015 (adopted 22 June 2015)):
- replacing existing Clause 21.10 with a new Clause 21.10 which updates the list of reference documents;
- combining Clause 22.05–22.12 into one heritage local policy (22.06);
- inserting a new Clause 22.08 Park Signage, based on existing content in Clause 21.06.

The Amendment also introduces two new reference documents into the MSS – 'Today Tomorrow Together: The Ballarat Strategy Our Vision for 2040' and 'Ballarat Economic Program 2015–2019' at Clause 21.10, along with making minor ancillary changes to clause numbers in Clause 22.

You may inspect the Amendment, any documents that support the Amendment and the explanatory report about the Amendment, free of charge, at the following locations: during office hours, at the office of the planning authority, City of Ballarat, The Phoenix Building, 25 Armstrong Street South, Ballarat, Victoria 3350; and at the Department of Environment, Land, Water and Planning website, www.delwp.vic.gov.au/public-inspection

Any person who may be affected by the Amendment may make a submission to the planning authority about the Amendment. Submissions must be made in writing giving the

submitter's name and contact address, clearly stating the grounds on which the Amendment is supported or opposed and indicating what changes (if any) the submitter wishes to make.

Name and contact details of submitters are required for Council to consider submissions and to notify such persons of the opportunity to attend Council meetings and any public hearing held to consider submissions. The closing date for submissions is 22 March 2016. A submission must be sent to Planning Strategy, City of Ballarat, PO Box 655, Ballarat, Victoria 3353, or via email strategy@ballarat.vic.gov.au

The planning authority must make a copy of every submission available at its office for any person to inspect, free of charge, for two months after the Amendment comes into operation or lapses.

JESSIE KEATING Coordinator Strategic Land Use Planning

Planning and Environment Act 1987

BOROONDARA PLANNING SCHEME

Notice of the Preparation of an Amendment

Amendment C236

The City of Boroondara has prepared Amendment C236 to the Boroondara Planning Scheme.

The land affected by the Amendment includes:

- 2 Barkers Road, Hawthorn (HO642);
- 18 to 32 (even only) Barkers Road, 3 to 35 (odd) and 2 to 26 (even) Elm Street, 3 to 7 (odd only) Findon Street, 3 to 6 Myrtle Street, 1 to 33 (odd) and 2 to 32 (even) Oak Street, Hawthorn, which form part of the Fairmount Park Estate Precinct (HO643) (excluding properties affected by an existing Heritage Overlay (HO));
- 2 to 8 Pine Street, Hawthorn, which form part of the Pine Street Precinct (HO644);
- 29 to 39 Mason Street, Hawthorn, which form part of the Mason Street Precinct (HO645);
- 4 to 16 (even only) Calvin Street, 3 to 15 (odd) and 2 to 12 (even) Creswick Street, 15 to 27 (odd) and 12 to 30 (even) Mason Street, Hawthorn, which form part of the Creswick Estate Precinct (HO646) (excluding properties affected by an existing HO); and
- 4 Grattan Street, Hawthorn (HO647).

The Amendment proposes to:

- amend Planning Scheme Map Nos. 6HO, 7HO and 11HO to apply the Heritage Overlay to the abovementioned properties;
- amend Clause 21.05 Heritage Policy to include the statement of significance for the new heritage precincts and make reference to the adopted heritage citations; and
- amend the Schedule to Clause 43.01 Heritage Overlay to include the above properties.

You may inspect the Amendment, any documents that support the Amendment and the explanatory report about the Amendment, free of charge, at the following locations: during office hours, at the office of the planning authority, Boroondara City Council, 8 Ingleseby Road, Camberwell, Victoria 3124; and at the Department of Environment, Land, Water and Planning website, www.delwp.vic.gov.au/public-inspection

Any person who may be affected by the Amendment may make a submission to the planning authority about the Amendment. Submissions must be made in writing giving the submitter's name and contact address, clearly stating the grounds on which the Amendment is supported or opposed and indicating what changes (if any) the submitter wishes to make.

Name and contact details of submitters are required for Council to consider submissions and to notify such persons of the opportunity to attend Council meetings and any public hearing held to consider submissions. The closing date for submissions is Friday 18 March 2016. Submissions should be lodged online at http://www.boroondara.vic.gov.au/C236. Submissions can also be sent via email to strategic.planning@boroondara.vic.gov.au or mail to Amendment C236, Strategic Planning Department, Boroondara City Council, Private Bag 1, Camberwell 3124.

The planning authority must make a copy of every submission available at its office for any person to inspect, free of charge, for two months after the Amendment comes into operation or lapses.

PHILLIP STORER Chief Executive Officer Boroondara City Council

Planning and Environment Act 1987

CASEY PLANNING SCHEME

Notice of the Preparation of an Amendment Amendment C220

The Casey City Council has prepared Amendment C220 to Casey Planning Scheme.

The land affected by the Amendment is land known as Collison Estate, being the land in Cranbourne East bounded by Linsell Boulevard to the north, Mayfield Road to the west, Berwick–Cranbourne Road to the south and the Cranbourne East Precinct Structure Plan boundary to the east.

The Amendment proposes to rezone the land in Collison Estate to the General Residential Zone and apply the Development Plan Overlay to facilitate urban development.

You may inspect the Amendment, any documents that support the Amendment and the explanatory report about the Amendment, free of charge, at the following locations: City of Casey, Customer Service Centre, Municipal Offices, Magid Drive, Narre Warren; City of Casey, Customer Service Centre, Cranbourne Park, Shopping Centre (opposite Post Office), Cranbourne; and Balla Balla Community Centre, Building 03, Casey Complex, 65 Berwick—Cranbourne Road, Cranbourne East.

The documents are also available at the City of Casey website: www.casey.vic.gov.au and the Department of Environment, Land, Water and Planning website: www.delwp.vic.gov.au/public-inspection

Any person who may be affected by the Amendment may make a submission to the planning authority about the Amendment. Submissions must be made in writing giving the submitter's name and contact address, clearly stating the grounds on which the Amendment is supported or opposed and indicating what changes (if any) the submitter wishes to make.

Name and contact details of submitters are required for Council to consider submissions and to notify such persons of the opportunity to attend Council meetings and any public hearing held to consider submissions. The closing date for submissions is 18 March 2016.

A submission must be sent to: Team Leader Integrated Planning, City of Casey, PO Box 1000, Narre Warren, Victoria 3805.

The planning authority must make a copy of every submission available at its office for any person to inspect, free of charge, for two months after the Amendment comes into operation or lapses.

KERI NEW Team Leader Integrated Planning Casev City Council

Planning and Environment Act 1987

MOUNT ALEXANDER PLANNING SCHEME

Notice of Preparation of Amendment Amendment C77

The Mount Alexander Shire Council has prepared Amendment C77 to the Mount Alexander Planning Scheme.

Land throughout the Shire will be affected by this Amendment, predominantly in Chewton, Golden Point, Metcalfe, Barkers Creek, and Sutton Grange.

The Amendment proposes to correct areas of the Heritage Overlay which have been incorrectly applied, applied to the wrong piece of land, or not applied at all. Respective areas in the Schedule to the Heritage Overlay, and errors in zoning maps will be corrected.

You may inspect the Amendment, any documents that support the Amendment and the explanatory report about the Amendment, free of charge, at the following locations: during office hours, at the office of the planning authority, Mount Alexander Shire Council, 27 Lyttleton Street, Castlemaine 3450; and at the Department of Environment, Land, Water and Planning website, www.dtpli.vic.gov.au/publicinspection

Any person who may be affected by the Amendment may make a submission to the planning authority. Submissions must be made in writing giving the submitter's name and contact address, clearly stating the grounds on which the Amendment is supported or opposed and indicating what changes (if any) the submitter wishes to make.

Name and contact details of submitters are required for Council to consider submissions and to notify such persons of the opportunity to attend Council meetings and any public hearing held to consider submissions. In accordance with the **Planning and Environment Act 1987**, Council must make available for inspection a copy of any submissions made.

The closing date for submissions is Monday 21 March 2016. A submission must be sent to the Mount Alexander Shire Council, PO Box 185, Castlemaine, Victoria 3450.

PHIL ROWLAND Chief Executive Officer

Planning and Environment Act 1987

WANGARATTA PLANNING SCHEME

Notice of the Preparation of an Amendment Amendment C70

The Wangaratta Rural City Council has prepared Amendment C70 to the Wangaratta Planning Scheme.

The land affected by the Amendment is 112 heritage places across the municipality.

The Amendment proposes to implement the recommendations of the 'Rural City of Wangaratta, Heritage Review, November 2015'. The Amendment proposes to apply the Heritage Overlay to 110 properties across the municipality.

The Amendment also proposes to delete HO123, a redundant provision (heritage property has been demolished), at the request of a private proponent.

The Amendment further proposes associated corrections to the Wangaratta Planning Scheme. The corrections include reordering of the Schedule to Clause 43.01 Heritage Overlay, amending the Schedule to Clause 63.01 to reflect correct maps and amending Planning Scheme Map Nos. 44HO and 45HO that were incorrectly excluded from Amendment C43 due to an administrative error.

You may inspect the Amendment, any documents that support the Amendment and the explanatory report about the Amendment, free of charge, at the following locations: during office hours, at the office of the planning authority, Rural City of Wangaratta, Wangaratta Government Centre at 62–68 Ovens Street, Wangaratta; and at the Department of Environment, Land, Water and Planning website, www.delwp.vic.gov.au/public-inspection

Any person who may be affected by the Amendment may make a submission to the planning authority about the Amendment. Submissions must be made in writing giving the submitter's name and contact address, clearly stating the grounds on which the Amendment is supported or opposed and indicating what changes (if any) the submitter wishes to make.

Name and contact details of submitters are required for Council to consider submissions and to notify such persons of the opportunity to attend Council meetings and any public hearing held to consider submissions.

The closing date for submissions is Thursday 24 March 2016. A submission must be sent to the Strategic Planning Unit – C70, Rural City of Wangaratta, PO Box 238, Wangaratta 3676, or via email Att: Strategic Planning Unit – C70 to council@wangaratta.vic.gov.au

The planning authority must make a copy of every submission available at its office for any person to inspect, free of charge, for two months after the Amendment comes into operation or lapses.

BRENDAN McGRATH Chief Executive Officer Rural City of Wangaratta

Planning and Environment Act 1987

YARRA RANGES PLANNING SCHEME Notice of the Preparation of an Amendment Amendment C158

The Yarra Ranges Shire Council has prepared Amendment C158 to the Yarra Ranges Planning Scheme

The Amendment deletes a number of redundant and unjustified provisions in the Heritage Overlay relating to external painting, internal modification and vegetation controls, and amends a number of planning scheme maps to correct and realign the boundaries of the mapped overlay areas.

You may inspect the Amendment, any documents that support the Amendment and the explanatory report about the Amendment, free of charge, at the following locations: during office hours, at the office of the planning authority, Yarra Ranges Council: Lilydale 15 Anderson Street, Lilydale; Monbulk – 21 Main Road, Monbulk; Healesville -110 River Street, Healesville; Upwey - 40 Main Street, Upwey; Yarra Junction – 2442– 2444 Warburton Highway/Hoddle Street, Yarra Junction; at the Yarra Ranges Council website, www.yarraranges.vic.gov.au, search C158; and at the Department of Environment, Land, Water and Planning website, www.delwp.vic.gov.au/ public-inspection

Any person who may be affected by the Amendment may make a submission to the planning authority about the Amendment. Submissions must be made in writing giving the submitter's name and contact address, clearly stating the grounds on which the Amendment is supported or opposed and indicating what changes (if any) the submitter wishes to make.

Name and contact details of submitters are required for Council to consider submissions and to notify such persons of the opportunity to attend Council meetings and any public hearing held to consider submissions. The closing date for submissions is 21 March 2016. A submission must be sent to the Manager Strategic Planning, Yarra Ranges Council, PO Box 105, Lilydale 3140 or mail@yarraranges.vic.gov.au

The planning authority must make a copy of every submission available at its office for any person to inspect, free of charge, until the end of the two months after the Amendment comes into operation or lapses.

DAMIAN CLOSS Manager Strategic Planning

Creditors, next-of-kin and others having claims against the estate of any of the undermentioned deceased persons are required to send particulars of their claims to State Trustees Limited, ABN 68 064 593 148, of 1 McNab Avenue, Footscray, Victoria 3011, the personal representative, on or before 19 April 2016, after which date State Trustees Limited may convey or distribute the assets, having regard only to the claims of which State Trustees Limited then has notice.

AMEY, Robert James, late of Loganville Hostel, 205 Bignell Road, Bentleigh East, Victoria 3165, deceased, who died on 4 January 2016.

BORG, John, late of Unit 178, 49 Union Street, Windsor, Victoria 3181, deceased, who died on 28 October 2015.

DAVIS, Donald James, late of Bayview Aged Care Services, 1295 Frankston–Dandenong Road, Carrum Downs, Victoria 3201, pensioner, deceased, who died on 8 December 2015. Date of Grant 4 February 2016.

GRIFFITHS, Christopher Mark, late of 28 Patterson Avenue, Burwood, Victoria 3125, deceased, who died on 12 December 2015.

- KRINGLE, Raymond John, late of Sambell Lodge, 1 South Terrace, Clifton Hill, Victoria 3068, deceased, who died on 6 January 2016.
- MARTINS, Luis, late of Unit 6, 32–42 Larch Crescent, Mount Waverley, Victoria 3149, deceased, who died on 21 November 2015.
- MURPHY, Robert Russell, late of Unit 2, 538 New Street, Brighton, Victoria 3186, deceased, who died on 21 December 2015.
- O'BRIEN, Oliver Patrick, late of Unit 17, 141 O'Shanassy Street, North Melbourne, Victoria 3051, deceased, who died on 27 October 2015.
- PYATT, Malcolm, late of Jacaranda Lodge Aged Care, 5 Monash Avenue, Nyah West, Victoria 3595, deceased, who died on 26 December 2015.
- RUSSELL, Craig, late of Unit 2, 102 Corrigan Road, Noble Park, Victoria 3174, deceased, who died on 9 December 2015.
- THURLEY, Christopher, late of Royal Melbourne Hospital, 300 Grattan Street, Parkville, Victoria 3052, deceased, who died on 16 November 2015.
- WHITTLE, Lillian May, late of Heritage Gardens Aged Care, 325 Canterbury Road, Bayswater, Victoria 3153, stenographer, deceased, who died on 27 June 2015. Date of Grant 5 February 2016.

Dated 9 February 2016

STEWART MacLEOD Manager

Creditors, next-of-kin and others having claims against the estate of any of the undermentioned deceased persons are required to send particulars of their claims to State Trustees Limited, ABN 68 064 593 148, of 1 McNab Avenue, Footscray, Victoria 3011, the personal representative, on or before 20 April 2016, after which date State Trustees Limited may convey or distribute the assets, having regard only to the claims of which State Trustees Limited then has notice.

- BISSETT, Roy, late of Regis Karingal Manor, 101F Major Road, Fawkner, Victoria 3060, deceased, who died on 27 September 2015. Date of Grant 4 February 2016.
- GAL, Frank, late of 71 Blackwood Street, Yarraville, Victoria 3013, deceased, who died on 24 September 2014.

HORVAT, Kristina, late of 3 Hawthorn Court, Mill Park, Victoria 3082, deceased, who died on 17 August 2015.

Dated 10 February 2016

STEWART MacLEOD Manager

Creditors, next-of-kin and others having claims against the estate of any of the undermentioned deceased persons are required to send particulars of their claims to State Trustees Limited, ABN 68 064 593 148, of 1 McNab Avenue, Footscray, Victoria 3011, the personal representative, on or before 22 April 2016, after which date State Trustees Limited may convey or distribute the assets, having regard only to the claims of which State Trustees Limited then has notice.

- BOWERS, Helen Louise, late of 34 Luck Street, Eltham, Victoria 3095, retired, deceased, who died on 16 September 2015.
- HUTCHESON, Leslie Ernest Edgar, late of 7 Arnold Street, Brunswick East, Victoria 3057, retired, deceased, who died on 15 November 2014.
- JONES, Winifred, late of Grantham Green Aged Care Facility, 28–32 Magnolia Street, St Albans, Victoria 3021, deceased, who died on 22 August 2015.
- REID, Patrick, late of Unit 2, 1A Munro Street, Hawthorn East, Victoria 3123, pensioner, deceased, who died on 29 July 2015.
- STONE, Michael Noel, late of 3/411 Geelong Road, Kingsville, Victoria 3012, pensioner, deceased, who died on 7 August 2015.
- ZAJDOW, Adam, late of 3/29 Kars Street, Frankston, Victoria 3199, pensioner, deceased, who died on 29 August 2015.

Dated 12 February 2016

STEWART MacLEOD Manager

Creditors, next-of-kin and others having claims against the estate of any of the undermentioned deceased persons are required to send particulars of their claims to State Trustees Limited, ABN 68 064 593 148, of 1 McNab Avenue, Footscray, Victoria 3011, the personal representative, on or before 25 April 2016, after which date State Trustees Limited may convey or distribute the assets, having regard only to the claims of which State Trustees Limited then has notice.

CHRISTENSON, Robert, late of Royal Freemasons Monash Gardens Village, 355 Wellington Road, Mulgrave, Victoria, tool maker, deceased, who died on 13 November 2015. Grant of Probate dated 8 February 2016.

COLLINS, Noel Valarie, late of Avoca Nursing Home, 10 Templeton Street, Avoca, Victoria, deceased, who died on 27 November 2015.

SAVIC, Cvijo Sam, late of Lovell House, 389 Alma Road, Caulfield, Victoria, deceased, who died on 12 December 2015.

SCHENK, Reinhard Gustav, late of 12 Gunther Avenue, Springvale, Victoria, retired, deceased, who died on 7 November 2015. Grant of Probate dated 9 February 2016.

Dated 15 February 2016

STEWART MacLEOD Manager

Cemeteries and Crematoria Act 2003

SECTION 41(1)

Notice of Approval of Cemetery Trust Fees and Charges

I, Bryan Crampton, as Delegate of the Secretary to the Department of Health and Human Services for the purposes of section 40(2) of the Cemeteries and Crematoria Act 2003, give notice that I have approved the scales of fees and charges fixed by the following cemetery trust.

The approved scales of fees and charges will take effect from the date of publication of this notice in the Victoria Government Gazette and will be published on the internet.

The fees will be published on the internet at http://www.health.vic.gov.au/cemeteries
Stratford Cemetery Trust

Dated 10 February 2016

BRYAN CRAMPTON
Manager
Cemeteries and Crematoria Regulation Unit

Electoral Act 2002

CHANGE TO REGISTER OF POLITICAL PARTIES

In accordance with section 51(5)(e) of the **Electoral Act 2002**, I hereby give notice of the following change to the Register of Political Parties.

Name of registered political party: Liberal Democratic Party.

New address: 21 Sandstone Island Circle, Bittern 3918.

Dated 15 February 2016

WARWICK GATELY, AM Victorian Electoral Commission

Firearms Act 1996

- I, Richard Koo, an authorised delegate of the Chief Commissioner of Police, in pursuance of section 3B(1) of the **Firearms Act 1996**, declare the following firearms to be category D firearms:
- the Alexander Arms, model R17
- the German Sports Guns, model 522
- the German Sports Guns, model StG44
- the German Sports Guns, model AK-47
- the Walther Arms, model H&K416.

RICHARD KOO Acting Superintendent Licensing & Regulation Division Victoria Police

Crown Land (Reserves) Act 1978

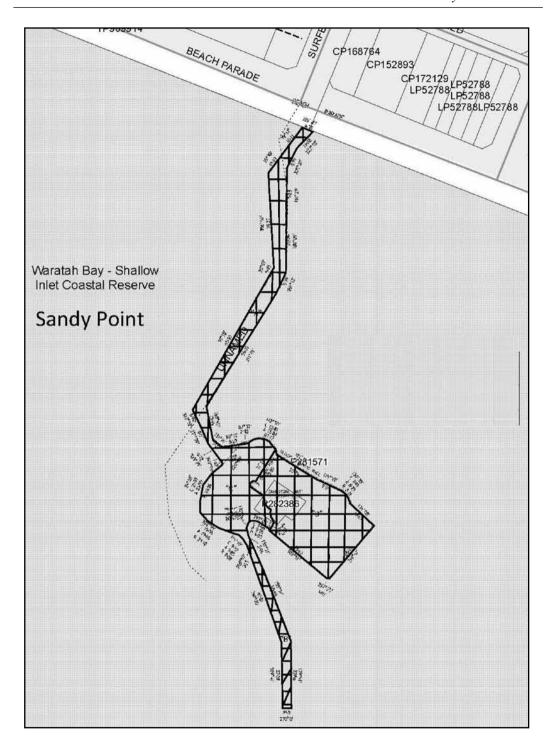
ORDER GIVING APPROVAL TO GRANT A LEASE AND LICENCE UNDER SECTIONS 17D, 17B AND 17DA

Under sections 17D, 17B and 17DA of the **Crown Land (Reserves) Act 1978**, I, Hon. Lisa Neville MP, Minister for Environment, Climate Change and Water, being satisfied that there are special reasons which make the granting of a lease and a licence reasonable and appropriate in the particular circumstances and to do this will not be substantially detrimental to the use and enjoyment of any adjacent land reserved under the **Crown Land (Reserves) Act 1978**, approve the granting of a lease and a licence by the Sandy Point Foreshore Committee of Management Incorporated to the Waratah Beach Surf Life Saving Club Inc. for the purposes of surf lifesaving club activities and maintenance in connection with the adjoining surf lifesaving club over part of the Sandy Point Foreshore Reserve as described in the Schedule below and, in accordance with sections 17D(3)(a) and 17B(3)(a) of the **Crown Land (Reserves) Act 1978**, state that –

- (a) there are special reasons which make granting a lease and a licence reasonable and appropriate in the particular circumstances; and
- (b) to do this will not be substantially detrimental to the use and enjoyment of any adjacent land reserved under the **Crown Land (Reserves) Act 1978**.

SCHEDULE

The area of land shown hatched on the following plan, being part of the land permanently reserved for Protection of the Coastline by Orders in Council of 17 March 1981 and 20 March 1984 (vide Government Gazettes dated 1981, page 961 and 1984 on page 962).



File Reference: 1508741 Dated 20 December 2015

Education and Training Reform Act 2006

MINISTERIAL ORDER NO. 878

Mitta Mitta Primary School Council

Order Amending the Constituting Order

The Deputy Secretary, Regional Services Group, DET, makes the following Order:

1. Objective

The objective of this Order is to amend the Constituting Order by increasing the total membership and the number of members from the DET category.

2. Definition

In this Order:

- 'Council' means Mitta Mitta Primary School Council constituted by the Constituting Order.
- 'Constituting Order' means the Order made under section 13(1) of the Education Act 1958 (since repealed) on 3 August 1976 by the Governor in Council.

3. Authorising provision

This Order is made under section 2.3.2(6)(d) and all other enabling provisions of the **Education and Training Reform Act 2006**.

4. Commencement

This Order takes effect on the day it is made.

5. Amendment to the Constituting Order

In Schedule 1 of the Constituting Order, for '9T 5P 1DET 3CO' (wherever occurring) substitute –

'10T 5P 2DET 3CO'.

This Order is made 9 February 2016

BRUCE ARMSTRONG
Acting Deputy Secretary
Regional Services Group
Delegate of the Minister for Education

Education and Training Reform Act 2006

MINISTERIAL ORDER NO. 876

Nilma Primary School Council

Order Amending the Constituting Order

The Deputy Secretary, Regional Services Group, DET, makes the following Order:

1. Objective

The objective of this Order is to amend the Constituting Order by increasing the total membership and the number of members from the community member category.

2. Definition

In this Order:

- 'Council' means Nilma Primary School Council constituted by the Constituting Order.
- 'Constituting Order' means the Order made under section 13(1) of the Education Act 1958 (since repealed) on 3 August 1976 by the Governor in Council.

3. Authorising provision

This Order is made under section 2.3.2(6)(d) and all other enabling provisions of the **Education and Training Reform Act 2006**.

4. Commencement

This Order takes effect on the day it is made.

5. Amendment to the Constituting Order

In Schedule 1 of the Constituting Order, for '9T 6P 3DET 0CO' (wherever occurring) **substitute** –

G 7

'10T 6P 3DET 1CO'.

This Order is made 9 February 2016

BRUCE ARMSTRONG
Acting Deputy Secretary
Regional Services Group
Delegate of the Minister for Education

Education and Training Reform Act 2006

MINISTERIAL ORDER NO. 877

Warrnambool Special Developmental School Council

Order Amending the Constituting Order

The Deputy Secretary, Regional Services Group, Department of Education and Training, makes the following Order:

1. Objective

The objective of this Order is to amend the Constituting Order by increasing the total membership of the Council.

The number of members from the parent category is increased and the number of members from the DET category is decreased.

2. Definition

In this Order:

'Council' means Warrnambool Special Developmental School Council constituted by the Constituting Order.

'Constituting Order' means the Order made under section 13(1) of the Education Act 1958 (since repealed) on 8 March 1989 by the Governor in Council.

3. Authorising provision

This Order is made under section 2.3.2(6)(d) and all other enabling provisions of the **Education and Training Reform Act 2006**.

4. Commencement

This Order takes effect on the day it is made.

5. Amendment to the Constituting Order

In Schedule 1 of the Constituting Order, for '8T 4P 2DET 2CO' (wherever occurring) substitute –

'10T 6P 3DET 1CO'.

This Order is made 9 February 2016

BRUCE ARMTRONG
Acting Deputy Secretary
Regional Services Group
Delegate of the Minister for Education

Food Act 1984

REGISTRATION OF A FOOD SAFETY PROGRAM TEMPLATE

- I, Dr Milena Canil, as delegate of the Secretary to the Department of Health and Human Services, under section 19DB of the **Food Act 1984** (the Act) –
- 1. state that the template entitled Coles Food Safety Plan template Version 9 (the template) is registered for use; and
- 2. specify that this template is suitable for use by food businesses trading as **Coles** carried out at, on or from class 2 food premises.

In this instrument –

'class 2 food premises' means food premises declared to be class 2 food premises under section 19C of the Act

This instrument takes effect on the date it is published in the Government Gazette.

DR MILENA CANIL Senior Manager Food Safety Unit

Food Act 1984

REVOCATION OF REGISTRATION OF A FOOD SAFETY PROGRAM TEMPLATE

- I, Dr Milena Canil, as delegate of the Secretary to the Department of Health and Human Services –
- (a) noting that the Coles Food Safety Plan Version 8 was registered under section 19DB of the Food Act 1984 (the Act) in a notice published in the Government Gazette on 2 January 2014;
- (b) revoke the registration of that food safety program template under section 19DB of the Act.

This revocation takes effect on the date this notice is published in the Government Gazette.

DR MILENA CANIL Senior Manager Food Safety Unit

Forests Act 1958

AMENDMENT OF DETERMINATION OF FIREWOOD COLLECTION AREAS

- I, Nicholas Ryan, Fire and Land Regional Manager, Port Phillip Region, Department of Environment, Land, Water and Planning, as delegate of the Secretary to the Department of Environment, Land, Water and Planning, under section 57U of the **Forests Act 1958**, amend the determination made under section 57U of the **Forests Act 1958** on 8 February 2016 and published in the Government Gazette No. G 6 pages 200–201 on 11 February 2016 by:
- (a) **substituting** 'LEGL./16-112' for 'LEGL./15-458' in column #1 of item 2, in the table in the determination;
- (b) **substituting** 'LEGL./16-113' for 'LEGL./15-467' in column #1 of item 11, in the table in the determination.

This amendment comes into operation on the date in which it is published in the Government Gazette.

Dated 15 February 2016

NICHOLAS RYAN

Fire and Land Regional Manager, Port Phillip Region Department of Environment, Land, Water and Planning as delegate of the Secretary to the Department of Environment, Land, Water and Planning

G 7

Forests Act 1958

DETERMINATION OF FIREWOOD COLLECTION AREAS

I, Shaun Lawlor, Fire and Land Regional Manager, Hume, Department of Environment, Land, Water and Planning, make the following determination under section 57U of the **Forests Act 1958**.

Definitions

In this determination and with reference to a numbered item in the table in the determination:

- (a) *closing date*, being the date of revocation of the determination of a firewood collection area, means the date specified in column 6 of the item;
- (b) *opening date*, being the date on which the determination of a firewood collection area comes into operation, means the date specified in column 5 of the item or, if no date is specified, the date on which this determination is published in the Government Gazette.

Determination

Each area of State forest identified in the below table within column one (1) is hatched on a plan lodged in the Central Plan Office of the Department of Environment, Land, Water and Planning, and is a firewood collection area for the purposes of section 57U of the **Forests Act 1958**, effective from the specified opening date in column five (5) until the identified closing date in column six (6) (inclusive).

700 1 1	T7*	11 4.	
	HIPOWADA	collection	arage
I athre —	riicwou	COHECHOH	aicas

T4	Column 1	Column 2	Column 3	Column 4	Column 5	Column 6
Item No.	LEGL no.	DELWP Region	DELWP District	Name of firewood collection area	Opening date	Closing date
1	LEGL./15-318	Hume	Goulburn	Harpers 1 Firewood	1/03/2016	30/06/2016
2	LEGL./15-319	Hume	Goulburn	Tiger Hill Firewood	1/03/2016	30/06/2016
3	LEGL./15-320	Hume	Goulburn	Glen Creek Road Firewood	1/03/2016	30/06/2016
4	LEGL./15-321	Hume	Goulburn	Honeysuckle Firewood	1/03/2016	30/06/2016
5	LEGL./15-322	Hume	Goulburn	Police Firewood	1/03/2016	30/06/2016
6	LEGL./15-323	Hume	Goulburn	Blue Range Firewood	1/03/2016	30/06/2016
7	LEGL./15-324	Hume	Goulburn	Spring Creek Rd Firewood	1/03/2016	30/06/2016
8	LEGL./15-325	Hume	Goulburn	Fair Weather Track	1/03/2016	30/06/2016
9	LEGL./15-326	Hume	Goulburn	Buttercup Firewood	1/03/2016	30/06/2016
10	LEGL./15-327	Hume	Goulburn	Carters Rd Firewood	1/03/2016	30/06/2016
11	LEGL./15-328	Hume	Goulburn	Merton Road Firewood	1/03/2016	30/06/2016
12	LEGL./15-329	Hume	Goulburn	Wilkinsons Firewood	1/03/2016	30/06/2016
13	LEGL./15-330	Hume	Goulburn	Duncans Firewood	1/03/2016	30/06/2016
14	LEGL./15-331	Hume	Goulburn	Sappers Track Firewood	1/03/2016	30/06/2016

Victoria Government Gazette

Itom	Column 1	Column 2	Column 3	Column 4	Column 5	Column 6
Item No.	LEGL no.	DELWP Region	DELWP District	Name of firewood collection area	Opening date	Closing date
15	LEGL./15-332	Hume	Goulburn	Doughty Road Firewood	1/03/2016	30/06/2016
16	LEGL./15-333	Hume	Goulburn	Frenchmans Gap Firewood	1/03/2016	30/06/2016
17	LEGL./15-334	Hume	Goulburn	Poletti Track Firewood	1/03/2016	30/06/2016
18	LEGL./15-335	Hume	Goulburn	Eildon Road Firewood	1/03/2016	30/06/2016
19	LEGL./15-385	Hume	Murrindindi	Devestation Track	1/03/2016	30/06/2016
20	LEGL./15-386	Hume	Murrindindi	Boundary Track	1/03/2016	30/06/2016
21	LEGL./15-387	Hume	Murrindindi	15 Mile Road	1/03/2016	30/06/2016
22	LEGL./15-389	Hume	Murrindindi	Toolangi roadside collection	1/03/2016	30/06/2016
23	LEGL./15-390	Hume	Murrindindi	Mt Robertson Rd	1/03/2016	30/06/2016
24	LEGL./15-393	Hume	Murrindindi	Little Wonder Road	1/03/2016	30/06/2016
25	LEGL./16-011	Hume	Murrindindi	The Triangle	1/03/2016	30/06/2016
26	LEGL./16-012	Hume	Murrindindi	Red Hill Tk	1/03/2016	30/06/2016
27	LEGL./16-013	Hume	Murrindindi	Granton Rd	1/03/2016	30/06/2016
28	LEGL./16-014	Hume	Murrindindi	Black Mohawk	1/03/2016	30/06/2016
29	LEGL./16-015	Hume	Murrindindi	SEC Triangle	1/03/2016	30/06/2016
30	LEGL./16-016	Hume	Murrindindi	Allisons Rd	1/03/2016	30/06/2016
31	LEGL./16-017	Hume	Murrindindi	Zappa	1/03/2016	30/06/2016
32	LEGL./16-018	Hume	Murrindindi	Cockpit	1/03/2016	30/06/2016
33	LEGL./16-027	Hume	Murrindindi	Hilliers	1/03/2016	30/06/2016
34	LEGL./15-336	Hume	Ovens	Dingle Road (part)	1/03/2016	30/06/2016
35	LEGL./15-337	Hume	Ovens	Carboor Range Tk (Section 1)	1/03/2016	30/06/2016
36	LEGL./15-338	Hume	Ovens	Eskdale Spur Tk (part)	1/03/2016	30/06/2016
37	LEGL./15-339	Hume	Ovens	Fletchers Rd	1/03/2016	30/06/2016
38	LEGL./15-340	Hume	Ovens	Fletchers Tk (Section 1)	1/03/2016	30/06/2016
39	LEGL./15-341	Hume	Ovens	Shamrock Track	1/03/2016	30/06/2016
40	LEGL./15-342	Hume	Ovens	Simmonds Creek Rd (part)	1/03/2016	30/06/2016
41	LEGL./15-343	Hume	Ovens	Wet Gully Track (part)	1/03/2016	30/06/2016

T.	Column 1	Column 2	Column 3	Column 4	Column 5	Column 6
Item No.	LEGL no.	DELWP Region	DELWP District	Name of firewood collection area	Opening date	Closing date
42	LEGL./15-344	Hume	Ovens	South Triangle Rd (Section 1)	1/03/2016	30/06/2016
43	LEGL./15-345	Hume	Ovens	South Triangle Rd (Section 2)	1/03/2016	30/06/2016
44	LEGL./15-346	Hume	Ovens	West Triangle Road	1/03/2016	30/06/2016
45	LEGL./15-347	Hume	Ovens	Plunkett Track and Verns Track	1/03/2016	30/06/2016
46	LEGL./15-348	Hume	Ovens	Verns Track	1/03/2016	30/06/2016
47	LEGL./15-349	Hume	Ovens	Magpie No 2 Track	1/03/2016	30/06/2016
48	LEGL./15-350	Hume	Ovens	Western Boundary Road	1/03/2016	30/06/2016
49	LEGL./15-351	Hume	Ovens	Yack Line Road	1/03/2016	30/06/2016
50	LEGL./15-352	Hume	Ovens	Lady Newton Drive (part)	1/03/2016	30/06/2016
51	LEGL./15-353	Hume	Ovens	Six Mile Road (part)	1/03/2016	30/06/2016
52	LEGL./15-354	Hume	Ovens	Flagstaff Road (Section 4)	1/03/2016	30/06/2016
53	LEGL./15-355	Hume	Ovens	Musgrove Road (Section 2)	1/03/2016	30/06/2016
54	LEGL./15-356	Hume	Ovens	Musgrove Road (Section 1)	1/03/2016	30/06/2016
55	LEGL./15-357	Hume	Ovens	Flagstaff Road (Section 3)	1/03/2016	30/06/2016
56	LEGL./15-358	Hume	Ovens	Flagstaff Road (Section 1)	1/03/2016	30/06/2016
57	LEGL./15-359	Hume	Ovens	Flagstaff Road (Section 2)	1/03/2016	30/06/2016
58	LEGL./15-360	Hume	Ovens	Bruarong Lane	1/03/2016	30/06/2016
59	LEGL./15-361	Hume	Ovens	Carrols Track	1/03/2016	30/06/2016
60	LEGL./15-362	Hume	Ovens	Wombat Spur Track	1/03/2016	30/06/2016
61	LEGL./15-363	Hume	Ovens	Yack Gate Rd (part)	1/03/2016	30/06/2016
62	LEGL./15-364	Hume	Ovens	Casagranda Track	1/03/2016	30/06/2016
63	LEGL./15-365	Hume	Ovens	Fletchers Track (Section 2)	1/03/2016	30/06/2016
64	LEGL./15-366	Hume	Ovens	Matthews Track (Section 1)	1/03/2016	30/06/2016
65	LEGL./15-367	Hume	Ovens	Matthews Track (Section 2)	1/03/2016	30/06/2016
66	LEGL./15-368	Hume	Ovens	Sands Track	1/03/2016	30/06/2016

Victoria Government Gazette

Itam	Column 1	Column 2	Column 3	Column 4	Column 5	Column 6
Item No.	LEGL no.	DELWP Region	DELWP District	Name of firewood collection area	Opening date	Closing date
67	LEGL./15-369	Hume	Ovens	Carboor Range Track (Section 2)	1/03/2016	30/06/2016
68	LEGL./15-370	Hume	Ovens	Basin Creek Track	1/03/2016	30/06/2016
69	LEGL./15-371	Hume	Ovens	Quins Gap Track (part)	1/03/2016	30/06/2016
70	LEGL./15-372	Hume	Ovens	Lake Buffalo— Whitfield Rd	1/03/2016	30/06/2016
71	LEGL./15-373	Hume	Ovens	Magpie No 1 Track	1/03/2016	30/06/2016
72	LEGL./15-375	Hume	Ovens	Old Coach Road	1/03/2016	30/06/2016
73	LEGL./15-376	Hume	Ovens	Mountain Creek Rd (Section 1)	1/03/2016	30/06/2016
74	LEGL./15-377	Hume	Ovens	Ritchies Track	1/03/2016	30/06/2016
75	LEGL./15-378	Hume	Ovens	Mt Barambogie Rd (Section 1)	1/03/2016	30/06/2016
76	LEGL./15-379	Hume	Ovens	Mt Barambogie Rd (Section 2)	1/03/2016	30/06/2016
77	LEGL./15-380	Hume	Ovens	Cemetery Lane	1/03/2016	30/06/2016
78	LEGL./15-381	Hume	Ovens	Back Creek Road	1/03/2016	30/06/2016
79	LEGL./15-382	Hume	Ovens	Stockyard Track (part)	1/03/2016	30/06/2016
80	LEGL./15-383	Hume	Ovens	Lower Nine Mile Rd (part)	1/03/2016	30/06/2016
81	LEGL./15-384	Hume	Ovens	Mountain Creek Rd (Section 2)	1/03/2016	30/06/2016
82	LEGL./15-415	Hume	Ovens	Braines Track (Section 1)	1/03/2016	30/06/2016
83	LEGL./15-416	Hume	Ovens	Braines Track (Section 2)	1/03/2016	30/06/2016
84	LEGL./15-405	Hume	Upper Murray	Dunstans Roadside	1/03/2016	30/06/2016
85	LEGL./15-408	Hume	Upper Murray	Dunstans Road	1/03/2016	30/06/2016
86	LEGL./15-410	Hume	Upper Murray	Walkers Roadside	1/03/2016	30/06/2016
87	LEGL./15-412	Hume	Upper Murray	Camp Creek Roadside	1/03/2016	30/06/2016
88	LEGL./16-019	Hume	Upper Murray	Mystery Lane Firewood	1/03/2016	30/06/2016

G 7

Item	Column 1	Column 2	Column 3	Column 4	Column 5	Column 6
No.	LEGL no.	DELWP Region	DELWP District	Name of firewood collection area	Opening date	Closing date
89	LEGL./16-020	Hume	Upper Murray	Powerline Road	1/03/2016	30/06/2016
90	LEGL./16-021	Hume	Upper Murray	Emperor Track	1/03/2016	30/06/2016
91	LEGL./16-022	Hume	Upper Murray	Powerline Roadside	1/03/2016	30/06/2016
92	LEGL./16-023	Hume	Upper Murray	Firebrace 02	1/03/2016	30/06/2016

Notes

- 1. The information in columns 2, 3 and 4 of the table is for information only.
- 2. **DELWP** means Department of Environment, Land, Water and Planning.
- 3. The legal plan of any firewood collection area may be obtained from the Central Plan Office of the Department of Environment, Land, Water and Planning at https://www.landata.vic.gov.au, select Central Plan Office, and LEGL Plan. Maps of firewood collection areas that are open from time to time may be obtained from www.delwp.vic.gov.au/firewood.
- 4. There are no firewood collection areas open outside the firewood collection seasons as defined in the **Forests Act 1958**.

Dated 29 January 2016

SHAUN LAWLOR

Fire and Land Regional Manager, Hume Department of Environment, Land, Water and Planning as delegate of the Secretary to the Department of Environment, Land, Water and Planning

Land Acquisition and Compensation Act 1986

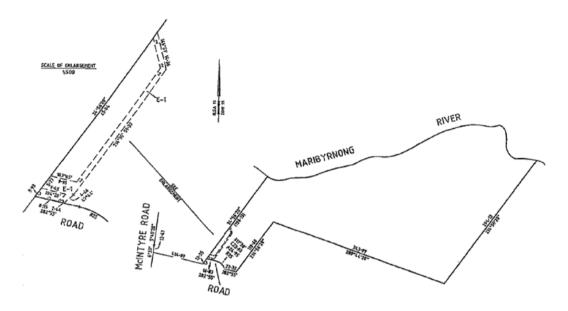
FORM 7

S. 21 Reg. 16

Notice of Acquisition

Compulsory Acquisition of Interest in Land

Brimbank City Council declares that by this notice it acquires an easement over part of the land contained in Certificate of Title Volume 8340 Folio 164 and described as part of 92 Imperial Avenue, North Sunshine 3020, and includes all the hatched area marked on the plan below.



Interest Acquired: That of Barry Neil Cook and all and any other interests.

Published with the authority of Brimbank City Council, Council Offices, 6-18 Alexandra Avenue, Sunshine 3020.

Dated 11 February 2016

NEIL WHITESIDE Director Infrastructure & Environment Brimbank City Council

Marine Safety Act 2010 Section 208(2)

NOTICE OF ACTIVITY EXCLUSION ZONE

In accordance with section 208(2) of the Marine Safety Act 2010, Parks Victoria (the waterway manager for the Yarra River upstream of the port waters of the Port of Melbourne) gives notice that the waters of the Yarra River between a diagonal line from the downstream edge of the VRA landing to the upstream edge of Federation Wharf and the upstream edge of Church Street Bridge are prohibited to all persons and vessels not registered to take part in the Australian Henley Rowing Regatta 2016. The exclusion zone takes effect between 7.30 am and 12.30 pm and 1.30 pm to 5.00 pm Saturday 20 February 2016.

Dated 27 January 2016

GRAEME DAVIS District Manager As delegate of Parks Victoria

G 7

Occupational Health and Safety Act 2004

OCCUPATIONAL HEALTH AND SAFETY REGULATIONS 2007

Exemption

This exemption from compliance with a provision of the Occupational Health and Safety Regulations 2007 (the OHS Regulations) is granted by the Victorian WorkCover Authority under regulation 7.2.2(1) of the OHS Regulations, in the form required by regulation 7.2.9:

The following class of person is exempt from compliance with regulation 3.6.1 of the OHS Regulations, which prohibits persons from doing any high risk work unless he or she holds an appropriate high risk work licence in relation to the work.

Exempt class of person

Non-Australian residents employed or engaged by Formula One Management Limited or a Formula One racing team to handle freight for the Australian Formula One Grand Prix held at Albert Park Grand Prix circuit, Albert Park, Victoria (the international operators).

High risk work that may be performed by the exempt class of person

Operation of a fork-lift truck operated by a person who does not hold a high risk work licence for the licence class of fork-lift truck operation licence in Part 2 of Schedule 3 of the OHS Regulations.

Conditions

In accordance with regulations 7.2.5 and 7.2.8 of the OHS Regulations the following conditions are imposed in granting the exemption which must be observed and apply to all work:

- 1. This exemption applies to only those persons who are non-Australian residents engaged or employed by Formula One Management Ltd or a Formula One (F1) racing team to operate fork-lift trucks at the Australian Formula One Grand Prix held at Albert Park Grand Prix circuit, Albert Park, Victoria (the Grand Prix).
- 2. The Grand Prix includes the period of fourteen days leading up to the Australian Formula One Grand Prix race and fourteen days after the conclusion of the Australian Formula One Grand Prix race
- 3. This exemption is limited to two international operators per racing team, and two international operators who are directly employed by Formula One Management Ltd.
- 4. This exemption commences fourteen days before the start of the Grand Prix and expires fourteen days after the completion of the Grand Prix held in the years 2016, 2017 and 2018 respectively unless earlier revoked by WorkSafe Victoria.
- 5. This exemption shall only apply to the designated fork-lift operating areas in accordance with those areas specified in the AGPC's exemption application and referred to as 'Forklift Exemption Plan 1 Defined Boundary Drawing Number APP016-C-DWG-113 dated 15 December 2015'.
- 6. The International Freight Logistics Operations Plan (the Plan) as provided in the AGPC's exemption application must be implemented.
- 7. Prior to being eligible to use a fork-lift, an international operator is to be assessed using the WorkSafe endorsed Performance Observation Checklist, Reference No. F03389 for fork-lifts (Performance Observation Checklist).
- 8. Once deemed competent under the Performance Observation Checklist, the international operator must be issued with a Fork-lift Competency Card under the name of the Registered Training Organisation (RTO) appointed by the AGPC to conduct fork-lift operation competency assessments on its behalf.
- 9. Fork-lift Competency Cards are to be valid for the period of the exemption.
- 10. Unless required by WorkSafe, any international operator who holds a valid Fork-lift Competency Card for 2016 will not require re-assessment to operate a fork-lift at the Grand Prix in 2016, 2017 and 2018 within the stated exemption periods.

- 11. WorkSafe Victoria retains the right to suspend, cancel and/or request re-assessment of any international operator should they be found to be operating a fork-lift in an unsafe manner or if an operator is involved in an incident or fails to adhere to any direction given by WorkSafe Victoria whilst covered by this exemption.
- 12. Each individual Fork-lift Competency Card must be issued with an identifying number and include the operator's name, date of issue and date of expiry.
- 13. All international operators must keep their Fork-lift Competency Card on them at all times whilst operating a fork-lift at the Grand Prix.
- 14. Both electronic and hard copies of the completed Performance Observation Checklists of all international operators must be kept by the AGPC.
- 15. An electronic database must be established by the AGPC to keep a record of details of all international operators issued with a Fork-lift Competency Card, including card number and the information set out in paragraphs 12, 16 and 17. This information must be readily available to and provided to WorkSafe Victoria on request.
- 16. The AGPC must ensure that all persons applying for a Fork-lift Competency Card provide original identification, which includes a colour photograph.
- 17. The AGPC must ensure that all persons applying for a Fork-lift Competency Card provide an original and valid (not expired) fork-lift licence or certificate of competency from country of issue.
- 18. The AGPC must provide WorkSafe Victoria with a complete list of the names of all international operators who have been issued with Competency Cards within three working days.
- 19. The AGPC is to ensure that all documentation pertaining to an individual's Fork-lift Competency Card is kept in a secure location.
- 20. A physical boundary must be erected to restrict unauthorised access to, and traffic egress from, the designated operating areas for fork-lift activities. Security personnel must be provided to enforce the secured area.
- 21. An AGPC supervisor or project manager must be present at all times that fork-lift operating activities are taking place at the Grand Prix.
- 22. A suitably competent safety officer/observer, independent of Formula One Management Ltd and the F1 racing teams, must be present at all times that fork-lift operating activities are taking place at the Grand Prix to monitor and enforce the implementation of any safety requirements and plans and the initiation of corrective action in the event those requirements and plans are not correctly or fully implemented.
- 23. Any international operator who holds a valid Fork-lift Competency Card for 2016 will not require re-assessment to operate a fork-lift at the Grand Prix in 2017 and 2018 within the stated exemption periods.

In accordance with regulation 7.2.5 of the OHS Regulations, the Victorian WorkCover Authority is satisfied that, provided the above conditions are met, the work that is the subject of this exemption can be performed as safely by a person who does not hold a relevant high risk work licence as it could be performed by a person who holds such a licence.

This exemption starts from the date of publication of this notice in the Government Gazette.

ANITA AIEZZA
Director, Specialist Services
for and on behalf of the Victorian WorkCover Authority

Residential Tenancies Act 1997

DECLARATION UNDER SECTION 19

- 1. The declaration under section 19 of the **Residential Tenancies Act 1997** (Act) made in the Victoria Government Gazette on 23 May 2013 is hereby revoked.
- 2. The Director of Housing has applied for a declaration under section 19 of the Act that the buildings listed in Schedule 1 are rooming houses for the purposes of the Act.
- 3. Community Housing Limited and Yarra Community Housing, as owners of the buildings specified in Schedule 2, have applied for a declaration under section 19(1) of the Act that the building is a rooming house for the purposes of the Act.
- 4. Under section 19 of the Act I declare each of the buildings listed in Schedule 1 and Schedule 2 to be a rooming house for the purposes of the Act.

Dated 27 January 2016

HON. MARTIN FOLEY MP Minister for Housing, Disability and Ageing

Schedule 1 – Director of Housing owned or leased properties for declaration as rooming houses 2016

Address			Suburb
1/1	Lock	Street	AIRPORT WEST
124	Victoria	Avenue	ALBERT PARK
1/60	Rose	Street	ALTONA
2/17	Epsom	Road	ASCOT VALE
185	Kent	Street	ASCOT VALE
30	Station	Street	ASPENDALE
4/12	Lord	Street	BACCHUS MARSH
1/72	Ballantine	Street	BAIRNSDALE
1/82	Francis	Street	BAIRNSDALE
3	Jennings	Street	BAIRNSDALE
2/50	Turnbull	Street	BAIRNSDALE
1/5	High	Street	BAIRNSDALE
8	Blair	Street	BALLARAT
2/217	Clayton	Street	BALLARAT
9	Club	Crescent	BALLARAT
1/606a	Darling	Street	BALLARAT
2/105A	English	Street	BALLARAT
3/105B	English	Street	BALLARAT
401	Eyre	Street	BALLARAT
17	Ford	Street	BALLARAT
19	Ford	Street	BALLARAT
7a	Fore	Street	BALLARAT
2/509	Havelock	Street	BALLARAT
3/509	Havelock	Street	BALLARAT
4/509	Havelock	Street	BALLARAT

Address			Suburb
701	Humffray	Street North	BALLARAT
225B/225	Humffray	Street	BALLARAT
108a	Leith	Street	BALLARAT
4/304	Richards	Street	BALLARAT
2/517	Ripon	Street	BALLARAT
1/208	Rubicon	Street	BALLARAT
2/519	Wilson	Street	BALLARAT
3/519	Wilson	Street	BALLARAT
2/514	Windermere	Street	BALLARAT
2/111	Winter	Street	BALLARAT
1/7	Highmoor	Avenue	BAYSWATER
7	Sydney	Road	BAYSWATER
6	Darriwell	Street	BELL POST HILL
18	Afton	Street	BENDIGO
2/9	Carolin	Street	BENDIGO
32	Ewing	Court	BENDIGO
1/25	Sherwood	Drive	BENDIGO
13	Solomon	Street	BENDIGO
1/646–648	Centre	Road	BENTLEIGH EAST
1/4	Tudor	Street	BENTLEIGH EAST
2/17	Warwick	Street	BENTLEIGH EAST
1/58	Canterbury	Road	BLACKBURN
1/30	Cootamundra	Crescent	BLACKBURN
2/12	Lawson	Street	BLACKBURN
2	Zadoc	Court	BLACKBURN
1/109	Surrey	Road	BLACKBURN NORTH
2/3	Bambury	Street	BORONIA
1A	Janville	Road	BORONIA
1/4	Oak	Avenue	BORONIA
1/8	Hill	Street	BOX HILL
4/32	Severn	Street	BOX HILL
5	Thomas	Street	BOX HILL
1	Marshall	Road	BOX HILL NORTH
1/391	South	Road	BRIGHTON EAST
5/40	Hopetoun	Street	BRUNSWICK WEST
2A	Ronald	Avenue	BULLEEN
11/205	Barkly	Street	BURNLEY
1/18	Sinnott	Street	BURWOOD
4	Varcoe	Close	BURWOOD

G 7

Address			Suburb
1	Elsworth	Street West	CANADIAN
702	Geelong	Road	CANADIAN
3/31	Coorigal	Street	CARNEGIE
9/406	Station	Street	CHELSEA
1/83-85	Bernard	Street	CHELTENHAM
6/2	Herald	Street	CHELTENHAM
1/143	Weatherall	Road	CHELTENHAM
3/8	Baringhup	Street	CHELTENHAM
8/12	Baringhup	Street	CHELTENHAM
2/46	Evelyn	Street	CLAYTON
12	Welwood	Court	CLAYTON SOUTH
5/91	Bruce	Street	COBURG
1/22	Lorensen	Avenue	COBURG
143	Queen	Street	COLAC
4	West	Street	COLAC
135	Purnell	Road	CORIO
14/18	Alfrick	Road	CROYDON
10/37–38	Beaufort	Street	CROYDON
1/230	Dorset	Road	CROYDON
1/422	Dorset	Road	CROYDON
2/422	Dorset	Road	CROYDON
2/33	Jackson	Street	CROYDON
4/35	Norman	Road	CROYDON
2/9	Brunet	Street	DANDENONG
1/12	Canberra	Avenue	DANDENONG
1/35	Hammond	Road	DANDENONG
54A	Hammond	Road	DANDENONG
1/37	Hammond	Road	DANDENONG
8	Henty	Street	DANDENONG
2/42	Kirkham	Road	DANDENONG
1/12	Kirkham	Road	DANDENONG
1/5	Rogers	Street	DANDENONG
4/18	Frazer	Street	DAYLESFORD
7	Parker	Street	DAYLESFORD
1/36	Kunat	Street	DEER PARK
1/59	Tunstall	Road	DONCASTER
5/232–234	Blackburn	Road	DONCASTER EAST
1/20	Wetherby	Road	DONCASTER EAST
93	Chestnut	Road	DOVETON

Address			Suburb
2/122	Doveton	Avenue	DOVETON
38	Rowan	Drive	DOVETON
2/10	Leslie	Street	EAGLEHAWK
3/10	Leslie	Street	EAGLEHAWK
230	Glen Huntly	Road	ELSTERNWICK
3/33	Grice	Crescent	ESSENDON
2/24	Ronald	Street	ESSENDON
2/14	Schofield	Street	ESSENDON
2/62	Kerford	Street	ESSENDON NORTH
18/1310	Sydney	Road	FAWKNER
2/1	Dorothy	Avenue	FERNTREE GULLY
1/25	Veronica	Street	FERNTREE GULLY
72	Illawarra	Road	FLEMINGTON
4/50	Edgar	Street	FOOTSCRAY
36	Moore	Street	FOOTSCRAY
1/1	Rayner	Street	FOOTSCRAY
2/199	Beach	Street	FRANKSTON
1/107	Frankston-Dandenong	Road	FRANKSTON
1/37	Lewis	Street	FRANKSTON
2/396	Nepean	Highway	FRANKSTON
1/49	Nursery	Avenue	FRANKSTON
2/49	Nursery	Avenue	FRANKSTON
4/64	Orwil	Street	FRANKSTON
1/14	Petrie	Street	FRANKSTON
2/13	Forrest	Street	GEELONG
2/9	McNichol	Street	GEELONG WEST
1/44	Royal	Avenue	GLEN HUNTLY
5/2	Wattle	Avenue	GLEN HUNTLY
663	Ferntree Gully	Road	GLEN WAVERLEY
2/158	Neerim	Road	GLENHUNTLY
7/9–11	Everard	Street	GLENROY
4/8	Kennedy	Street	GLENROY
39	Kanowindra	Crescent	GREENSBOROUGH
1/30	Arcadia	Street	HALLAM
1/1	Mannett	Street	HAMILTON
20	James	Crescent	HAMPTON
16	Ross	Street	HASTINGS
8	Monteath	Avenue	HAWTHORN EAST
12/90	Maroondah	Highway	HEALESVILLE

G 7

2/6 Lisgoold Street HEATHMONT 11 Sunset Drive HEATHMONT 1/134 Wickham Road HIGHETT 1/78 Baillie Street HORSHAM 3/9 Begg Street HORSHAM 2/6 James Street HORSHAM 4/13 Pynsent Street HORSHAM 4/13 Pynsent Street HORSHAM 1/53 Stawell Road HORSHAM 1/53 Stawell Road HORSHAM 1/53 Stawell Road HORSHAM 1/54 Wavell Street HORSHAM 1/53 Stawell Road HORSHAM 1/53 Stawell Road HORSHAM 1/53 Stawell Road HORSHAM 1/53 Stawell Road HORSHAM 1/5 Street HORSHAM HORSHAM 1/6 Ri Jaie Road KENNINGTON <th>Address</th> <th></th> <th></th> <th>Suburb</th>	Address			Suburb
11 Sunset Drive HEATHMONT 1/134 Wickham Road HIGHETT 1/78 Baillie Street HORSHAM 3/9 Begg Street HORSHAM 2/6 James Street HORSHAM 4/13 Pynsent Street HORSHAM 2a Rose Street HORSHAM 1/53 Stawell Road HORSHAM 59a Wavell Street HORSHAM 28 Bank Street KANGAROO FLAT 1/40 Miller Street KENNINGTON 17 Sibley Place KENNINGTON 8/150 St Aidans Road KEW EAST 8/11-13 Tennyson Avenue KILSYTH 3/45 King Parade KNOXFIELD 2/17 Sawers Avenue KVABRAM 2/12 Eastern Beach Road LAKES ENTRANCE 1/65 Roadknight Street LAKES ENTRANCE 1/24 Slevin Street LILYDALE 12 Trafalgar Crescent LILYDALE 4/45 Princes Highway LUCKNOW 3/93 Prin	2/6	Lisgoold	Street	HEATHMONT
1/78BaillieStreetHORSHAM3/9BeggStreetHORSHAM2/6JamesStreetHORSHAM4/13PynsentStreetHORSHAM2aRoseStreetHORSHAM1/53StawellRoadHORSHAM59aWavellStreetHORSHAM28BankStreetKANGAROO FLAT1/40MillerStreetKENNINGTON17SibleyPlaceKENNINGTON8/150St AidansRoadKENNINGTON35BelfordRoadKEW EAST8/11-13TennysonAvenueKILSYTH3/45KingParadeKNOXFIELD2/17SawersAvenueKYABRAM2/12Eastern BeachRoadLAKES ENTRANCE1/65RoadknightStreetLAKES ENTRANCE1/24SlevinStreetLILYDALE12TrafalgarCrescentLILYDALE12TrafalgarCrescentLILYDALE4/45PrincesHighwayLUCKNOW2/93PrincesHighwayLUCKNOW3/93PrincesHighwayLUCKNOW5/63TorbayStreetMELTON2/138CharmanRoadMENTONE957FourteenthStreetMILDURA11BVincentCourtMILDURA1/53PercyStreetMITCHAM1/53PercyStreetMITCHAM1/53Perc	11		Drive	
3/9 Begg Street HORSHAM 2/6 James Street HORSHAM 4/13 Pynsent Street HORSHAM 2a Rose Street HORSHAM 1/53 Stawell Road HORSHAM 59a Wavell Street HORSHAM 28 Bank Street KANGAROO FLAT 1/40 Miller Street KENNINGTON 17 Sibley Place KENNINGTON 8/150 St Aidans Road KEWAST 8/150 St Aidans Road KEW EAST 8/1-13 Tennyson Avenue KILSYTH 3/45 King Parade KNOXFIELD 2/17 Sawers Avenue KYABRAM 2/12 Eastern Beach Road LAKES ENTRANCE 1/65 Roadknight Street LILYDALE 1/24 Slevin Street LILYDALE 1/2 Trafalgar Crescent	1/134	Wickham	Road	HIGHETT
2/6 James Street HORSHAM 4/13 Pynsent Street HORSHAM 2a Rose Street HORSHAM 1/53 Stawell Road HORSHAM 59a Wavell Street HORSHAM 28 Bank Street KANGAROO FLAT 1/40 Miller Street KENNINGTON 17 Sibley Place KENNINGTON 8/150 St Aidans Road KENNINGTON 35 Belford Road KEW EAST 8/11-13 Tennyson Avenue KILSYTH 3/45 King Parade KNOXFIELD 2/17 Sawers Avenue KYABRAM 2/12 Eastern Beach Road LAKES ENTRANCE 1/65 Roadknight Street LAKES ENTRANCE 1/24 Slevin Street LILYDALE 12 Trafalgar Crescent LILYDALE 12 Trafalgar Cres	1/78	Baillie	Street	HORSHAM
2/6 James Street HORSHAM 4/13 Pynsent Street HORSHAM 2a Rose Street HORSHAM 1/53 Stawell Road HORSHAM 59a Wavell Street HORSHAM 28 Bank Street KANGAROO FLAT 1/40 Miller Street KENNINGTON 17 Sibley Place KENNINGTON 8/150 St Aidans Road KEW EAST 8/151 Tennyson Avenue KILSYTH 3/45 King Parade KNOXFIELD 2/17 Sawers Avenue KYABRAM 2/12 Eastern Beach Road LAKES ENTRANCE 1/65 Roadknight Street LAKES ENTRANCE 1/24 Slevin Street LILYDALE 12 Trafalgar Crescent LILYDALE 12 Trafalgar Crescent LILYDALE 4/45 Princes Hi	3/9	Begg	Street	HORSHAM
2a Rose Street HORSHAM 1/53 Stawell Road HORSHAM 59a Wavell Street HORSHAM 28 Bank Street KANGAROO FLAT 1/40 Miller Street KENNINGTON 17 Sibley Place KENNINGTON 8/150 St Aidans Road KENNINGTON 35 Belford Road KEW EAST 8/11-13 Tennyson Avenue KILSYTH 3/45 King Parade KNOXFIELD 2/17 Sawers Avenue KYABRAM 2/12 Eastern Beach Road LAKES ENTRANCE 1/65 Roadknight Street LAKES ENTRANCE 1/24 Slevin Street LILYDALE 1/24 Slevin Street LILYDALE 4/45 Princes Highway LUCKNOW 2/93 Princes Highway LUCKNOW 3/93 Princes Hi	2/6		Street	HORSHAM
1/53StawellRoadHORSHAM59aWavellStreetHORSHAM28BankStreetKANGAROO FLAT1/40MillerStreetKENNINGTON17SibleyPlaceKENNINGTON8/150St AidansRoadKEW EAST8/11-13TennysonAvenueKILSYTH3/45KingParadeKNOXFIELD2/17SawersAvenueKYABRAM2/12Eastern BeachRoadLAKES ENTRANCE1/65RoadknightStreetLILYDALE1/24SlevinStreetLILYDALE12TrafalgarCrescentLILYDALE4/45PrincesHighwayLUCKNOW2/93PrincesHighwayLUCKNOW3/93PrincesHighwayLUCKNOW5/63TorbayStreetMACLEOD4/27-31KurrajongCrescentMELTON2/138CharmanRoadMENTONE957FourteenthStreetMILDURA1BVincentCourtMILDURA1BVincentCourtMILDURA2/55CarweenAvenueMITCHAM1/53PercyStreetMITCHAM1/50WhitehorseRoadMITCHAM15TruscottRoadMOE3/10-12AlexanderStreetMOONEE PONDS	4/13	Pynsent	Street	HORSHAM
59aWavellStreetHORSHAM28BankStreetKANGAROO FLAT1/40MillerStreetKENNINGTON17SibleyPlaceKENNINGTON8/150St AidansRoadKEW EAST8/151TennysonAvenueKILSYTH3/45KingParadeKNOXFIELD2/17SawersAvenueKYABRAM2/12Eastern BeachRoadLAKES ENTRANCE1/65RoadknightStreetLAKES ENTRANCE1/24SlevinStreetLILYDALE12TrafalgarCrescentLILYDALE12TrafalgarCrescentLILYDALE4/45PrincesHighwayLUCKNOW2/93PrincesHighwayLUCKNOW3/93PrincesHighwayLUCKNOW5/63TorbayStreetMACLEOD4/27-31KurrajongCrescentMELTON2/138CharmanRoadMENTONE957FourteenthStreetMILDURA1BVincentCourtMILDURA1/53PercyStreetMITCHAM1/53PercyStreetMITCHAM1/50WhitehorseRoadMITCHAM15TruscottRoadMOE3/10-12AlexanderStreetMONTMORENCY80AtholStreetMOONEE PONDS	2a	Rose	Street	HORSHAM
28 Bank Street KANGAROO FLAT 1/40 Miller Street KENNINGTON 17 Sibley Place KENNINGTON 8/150 St Aidans Road KENNINGTON 35 Belford Road KEW EAST 8/11-13 Tennyson Avenue KILSYTH 3/45 King Parade KNOXFIELD 2/17 Sawers Avenue KYABRAM 2/12 Eastern Beach Road LAKES ENTRANCE 1/65 Roadknight Street LAKES ENTRANCE 1/24 Slevin Street LILYDALE 1/24 Slevin Street LILYDALE 1/24 Slevin Street LILYDALE 4/45 Princes Highway LUCKNOW 2/93 Princes Highway LUCKNOW 3/93 Princes Highway LUCKNOW 4/27-31 Kurrajong Crescent MELTON 2/138 Charman <td>1/53</td> <td>Stawell</td> <td>Road</td> <td>HORSHAM</td>	1/53	Stawell	Road	HORSHAM
1/40MillerStreetKENNINGTON17SibleyPlaceKENNINGTON8/150St AidansRoadKENNINGTON35BelfordRoadKEW EAST8/11-13TennysonAvenueKILSYTH3/45KingParadeKNOXFIELD2/17SawersAvenueKYABRAM2/12Eastern BeachRoadLAKES ENTRANCE1/65RoadknightStreetLAKES ENTRANCE1/24SlevinStreetLILYDALE12TrafalgarCrescentLILYDALE4/45PrincesHighwayLUCKNOW2/93PrincesHighwayLUCKNOW3/93PrincesHighwayLUCKNOW5/63TorbayStreetMACLEOD4/27-31KurrajongCrescentMELTON2/138CharmanRoadMENTONE957FourteenthStreetMILDURA1BVincentCourtMILDURA1/53PercyStreetMITCHAM1/53PercyStreetMITCHAM1/50WhitehorseRoadMITCHAM15TruscottRoadMOE3/10-12AlexanderStreetMONTMORENCY80AtholStreetMOONEE PONDS	59a	Wavell	Street	HORSHAM
17SibleyPlaceKENNINGTON8/150St AidansRoadKENNINGTON35BelfordRoadKEW EAST8/11-13TennysonAvenueKILSYTH3/45KingParadeKNOXFIELD2/17SawersAvenueKYABRAM2/12Eastern BeachRoadLAKES ENTRANCE1/65RoadknightStreetLAKES ENTRANCE1/24SlevinStreetLILYDALE12TrafalgarCrescentLILYDALE4/45PrincesHighwayLUCKNOW2/93PrincesHighwayLUCKNOW3/93PrincesHighwayLUCKNOW5/63TorbayStreetMACLEOD4/27-31KurrajongCrescentMELTON2/138CharmanRoadMENTONE957FourteenthStreetMILDURA1BVincentCourtMILDURA1BVincentCourtMITCHAM1/53PercyStreetMITCHAM1/53PercyStreetMITCHAM1/760WhitehorseRoadMITCHAM15TruscottRoadMOE3/10-12AlexanderStreetMONTMORENCY80AtholStreetMOONEE PONDS	28	Bank	Street	KANGAROO FLAT
8/150 St Aidans Road KENNINGTON 35 Belford Road KEW EAST 8/11-13 Tennyson Avenue KILSYTH 3/45 King Parade KNOXFIELD 2/17 Sawers Avenue KYABRAM 2/12 Eastern Beach Road LAKES ENTRANCE 1/65 Roadknight Street LAKES ENTRANCE 1/24 Slevin Street LILYDALE 12 Trafalgar Crescent LILYDALE 12 Trafalgar Crescent LUCKNOW 2/93 Princes Highway LUCKNOW 3/93 Princes Highway LUCKNOW 5/63 Torbay Street MACLEOD 4/27-31 Kurrajong Crescent MELTON 2/138 Charman Road MENTONE 957 Fourteenth Street MILDURA 1/53 Percy Street MITCHAM 1/53 Percy	1/40	Miller	Street	KENNINGTON
35BelfordRoadKEW EAST8/11-13TennysonAvenueKILSYTH3/45KingParadeKNOXFIELD2/17SawersAvenueKYABRAM2/12Eastern BeachRoadLAKES ENTRANCE1/65RoadknightStreetLILYDALE1/24SlevinStreetLILYDALE12TrafalgarCrescentLILYDALE4/45PrincesHighwayLUCKNOW2/93PrincesHighwayLUCKNOW3/93PrincesHighwayLUCKNOW5/63TorbayStreetMACLEOD4/27-31KurrajongCrescentMELTON2/138CharmanRoadMENTONE957FourteenthStreetMILDURA1BVincentCourtMILDURA1/53PercyStreetMITCHAM1/53PercyStreetMITCHAM1/760WhitehorseRoadMITCHAM15TruscottRoadMITCHAM15TruscottRoadMITCHAM15TruscottRoadMOE3/10-12AlexanderStreetMONTMORENCY80AtholStreetMOONEE PONDS	17	Sibley	Place	KENNINGTON
8/11-13TennysonAvenueKILSYTH3/45KingParadeKNOXFIELD2/17SawersAvenueKYABRAM2/12Eastern BeachRoadLAKES ENTRANCE1/65RoadknightStreetLIKES ENTRANCE1/24SlevinStreetLILYDALE12TrafalgarCrescentLILYDALE4/45PrincesHighwayLUCKNOW2/93PrincesHighwayLUCKNOW3/93PrincesHighwayLUCKNOW5/63TorbayStreetMACLEOD4/27-31KurrajongCrescentMELTON2/138CharmanRoadMENTONE957FourteenthStreetMILDURA1BVincentCourtMILDURA2/55CarweenAvenueMITCHAM1/53PercyStreetMITCHAM3/16PercyStreetMITCHAM1/760WhitehorseRoadMITCHAM15TruscottRoadMOE3/10-12AlexanderStreetMONTMORENCY80AtholStreetMOONTE PONDS	8/150	St Aidans	Road	KENNINGTON
3/45KingParadeKNOXFIELD2/17SawersAvenueKYABRAM2/12Eastern BeachRoadLAKES ENTRANCE1/65RoadknightStreetLAKES ENTRANCE1/24SlevinStreetLILYDALE12TrafalgarCrescentLILYDALE4/45PrincesHighwayLUCKNOW2/93PrincesHighwayLUCKNOW3/93PrincesHighwayLUCKNOW5/63TorbayStreetMACLEOD4/27-31KurrajongCrescentMELTON2/138CharmanRoadMENTONE957FourteenthStreetMILDURA1BVincentCourtMILDURA2/55CarweenAvenueMITCHAM1/53PercyStreetMITCHAM1/53PercyStreetMITCHAM1/760WhitehorseRoadMITCHAM15TruscottRoadMOE3/10-12AlexanderStreetMONTMORENCY80AtholStreetMOONEE PONDS	35	Belford	Road	KEW EAST
2/17SawersAvenueKYABRAM2/12Eastern BeachRoadLAKES ENTRANCE1/65RoadknightStreetLAKES ENTRANCE1/24SlevinStreetLILYDALE12TrafalgarCrescentLILYDALE4/45PrincesHighwayLUCKNOW2/93PrincesHighwayLUCKNOW3/93PrincesHighwayLUCKNOW5/63TorbayStreetMACLEOD4/27-31KurrajongCrescentMELTON2/138CharmanRoadMENTONE957FourteenthStreetMILDURA1BVincentCourtMILDURA2/55CarweenAvenueMITCHAM1/53PercyStreetMITCHAM3/16PercyStreetMITCHAM1/760WhitehorseRoadMITCHAM15TruscottRoadMOE18VictoriaStreetMOE3/10-12AlexanderStreetMONTMORENCY80AtholStreetMOONEE PONDS	8/11–13	Tennyson	Avenue	KILSYTH
2/12Eastern BeachRoadLAKES ENTRANCE1/65RoadknightStreetLAKES ENTRANCE1/24SlevinStreetLILYDALE12TrafalgarCrescentLILYDALE4/45PrincesHighwayLUCKNOW2/93PrincesHighwayLUCKNOW3/93PrincesHighwayLUCKNOW5/63TorbayStreetMACLEOD4/27-31KurrajongCrescentMELTON2/138CharmanRoadMENTONE957FourteenthStreetMILDURA1BVincentCourtMILDURA2/55CarweenAvenueMITCHAM1/53PercyStreetMITCHAM1/53PercyStreetMITCHAM1/760WhitehorseRoadMITCHAM15TruscottRoadMOE3/10-12AlexanderStreetMONTMORENCY80AtholStreetMOONEE PONDS	3/45	King	Parade	KNOXFIELD
1/65RoadknightStreetLAKES ENTRANCE1/24SlevinStreetLILYDALE12TrafalgarCrescentLILYDALE4/45PrincesHighwayLUCKNOW2/93PrincesHighwayLUCKNOW3/93PrincesHighwayLUCKNOW5/63TorbayStreetMACLEOD4/27-31KurrajongCrescentMELTON2/138CharmanRoadMENTONE957FourteenthStreetMILDURA1BVincentCourtMILDURA2/55CarweenAvenueMITCHAM1/53PercyStreetMITCHAM1/53PercyStreetMITCHAM1/760WhitehorseRoadMITCHAM15TruscottRoadMOE18VictoriaStreetMOE3/10-12AlexanderStreetMONTMORENCY80AtholStreetMOONEE PONDS	2/17	Sawers	Avenue	KYABRAM
1/24 Slevin Street LILYDALE 12 Trafalgar Crescent LILYDALE 4/45 Princes Highway LUCKNOW 2/93 Princes Highway LUCKNOW 3/93 Princes Highway LUCKNOW 5/63 Torbay Street MACLEOD 4/27–31 Kurrajong Crescent MELTON 2/138 Charman Road MENTONE 957 Fourteenth Street MILDURA 1B Vincent Court MILDURA 1B Vincent Court MILDURA 2/55 Carween Avenue MITCHAM 1/53 Percy Street MITCHAM 3/16 Percy Street MITCHAM 1/760 Whitehorse Road MITCHAM 1/760 Whitehorse Road MOE 18 Victoria Street MOE 3/10–12 Alexander Street MONTMORENCY 80 Athol Street MOONEE PONDS	2/12	Eastern Beach	Road	LAKES ENTRANCE
12TrafalgarCrescentLILYDALE4/45PrincesHighwayLUCKNOW2/93PrincesHighwayLUCKNOW3/93PrincesHighwayLUCKNOW5/63TorbayStreetMACLEOD4/27-31KurrajongCrescentMELTON2/138CharmanRoadMENTONE957FourteenthStreetMILDURA1BVincentCourtMILDURA2/55CarweenAvenueMITCHAM1/53PercyStreetMITCHAM3/16PercyStreetMITCHAM1/760WhitehorseRoadMITCHAM15TruscottRoadMOE18VictoriaStreetMOE3/10-12AlexanderStreetMONTMORENCY80AtholStreetMOONEE PONDS	1/65	Roadknight	Street	LAKES ENTRANCE
4/45 Princes Highway LUCKNOW 2/93 Princes Highway LUCKNOW 3/93 Princes Highway LUCKNOW 5/63 Torbay Street MACLEOD 4/27–31 Kurrajong Crescent MELTON 2/138 Charman Road MENTONE 957 Fourteenth Street MILDURA 1B Vincent Court MILDURA 2/55 Carween Avenue MITCHAM 1/53 Percy Street MITCHAM 3/16 Percy Street MITCHAM 1/760 Whitehorse Road MITCHAM 15 Truscott Road MOE 18 Victoria Street MOE 3/10–12 Alexander Street MONTMORENCY 80 Athol Street MOONEE PONDS	1/24	Slevin	Street	LILYDALE
2/93PrincesHighwayLUCKNOW3/93PrincesHighwayLUCKNOW5/63TorbayStreetMACLEOD4/27–31KurrajongCrescentMELTON2/138CharmanRoadMENTONE957FourteenthStreetMILDURA1BVincentCourtMILDURA2/55CarweenAvenueMITCHAM1/53PercyStreetMITCHAM3/16PercyStreetMITCHAM1/760WhitehorseRoadMITCHAM15TruscottRoadMOE18VictoriaStreetMOE3/10–12AlexanderStreetMONTMORENCY80AtholStreetMOONEE PONDS	12	Trafalgar	Crescent	LILYDALE
3/93PrincesHighwayLUCKNOW5/63TorbayStreetMACLEOD4/27-31KurrajongCrescentMELTON2/138CharmanRoadMENTONE957FourteenthStreetMILDURA1BVincentCourtMILDURA2/55CarweenAvenueMITCHAM1/53PercyStreetMITCHAM3/16PercyStreetMITCHAM1/760WhitehorseRoadMITCHAM15TruscottRoadMOE18VictoriaStreetMOE3/10-12AlexanderStreetMONTMORENCY80AtholStreetMOONEE PONDS	4/45	Princes	Highway	LUCKNOW
5/63TorbayStreetMACLEOD4/27-31KurrajongCrescentMELTON2/138CharmanRoadMENTONE957FourteenthStreetMILDURA1BVincentCourtMILDURA2/55CarweenAvenueMITCHAM1/53PercyStreetMITCHAM3/16PercyStreetMITCHAM1/760WhitehorseRoadMITCHAM15TruscottRoadMOE18VictoriaStreetMOE3/10-12AlexanderStreetMONTMORENCY80AtholStreetMOONEE PONDS	2/93	Princes	Highway	LUCKNOW
4/27-31KurrajongCrescentMELTON2/138CharmanRoadMENTONE957FourteenthStreetMILDURA1BVincentCourtMILDURA2/55CarweenAvenueMITCHAM1/53PercyStreetMITCHAM3/16PercyStreetMITCHAM1/760WhitehorseRoadMITCHAM15TruscottRoadMOE18VictoriaStreetMOE3/10-12AlexanderStreetMONTMORENCY80AtholStreetMOONEE PONDS	3/93	Princes	Highway	LUCKNOW
2/138CharmanRoadMENTONE957FourteenthStreetMILDURA1BVincentCourtMILDURA2/55CarweenAvenueMITCHAM1/53PercyStreetMITCHAM3/16PercyStreetMITCHAM1/760WhitehorseRoadMITCHAM15TruscottRoadMOE18VictoriaStreetMOE3/10-12AlexanderStreetMONTMORENCY80AtholStreetMOONEE PONDS	5/63	Torbay	Street	MACLEOD
957 Fourteenth Street MILDURA 1B Vincent Court MILDURA 2/55 Carween Avenue MITCHAM 1/53 Percy Street MITCHAM 3/16 Percy Street MITCHAM 1/760 Whitehorse Road MITCHAM 15 Truscott Road MOE 18 Victoria Street MOE 3/10–12 Alexander Street MONTMORENCY 80 Athol Street MOONEE PONDS	4/27-31	Kurrajong	Crescent	MELTON
1BVincentCourtMILDURA2/55CarweenAvenueMITCHAM1/53PercyStreetMITCHAM3/16PercyStreetMITCHAM1/760WhitehorseRoadMITCHAM15TruscottRoadMOE18VictoriaStreetMOE3/10-12AlexanderStreetMONTMORENCY80AtholStreetMOONEE PONDS	2/138	Charman	Road	MENTONE
2/55CarweenAvenueMITCHAM1/53PercyStreetMITCHAM3/16PercyStreetMITCHAM1/760WhitehorseRoadMITCHAM15TruscottRoadMOE18VictoriaStreetMOE3/10-12AlexanderStreetMONTMORENCY80AtholStreetMOONEE PONDS	957	Fourteenth	Street	MILDURA
1/53PercyStreetMITCHAM3/16PercyStreetMITCHAM1/760WhitehorseRoadMITCHAM15TruscottRoadMOE18VictoriaStreetMOE3/10-12AlexanderStreetMONTMORENCY80AtholStreetMOONEE PONDS	1B	Vincent	Court	MILDURA
3/16PercyStreetMITCHAM1/760WhitehorseRoadMITCHAM15TruscottRoadMOE18VictoriaStreetMOE3/10–12AlexanderStreetMONTMORENCY80AtholStreetMOONEE PONDS	2/55	Carween	Avenue	MITCHAM
1/760WhitehorseRoadMITCHAM15TruscottRoadMOE18VictoriaStreetMOE3/10–12AlexanderStreetMONTMORENCY80AtholStreetMOONEE PONDS	1/53	Percy	Street	MITCHAM
15TruscottRoadMOE18VictoriaStreetMOE3/10-12AlexanderStreetMONTMORENCY80AtholStreetMOONEE PONDS	3/16	Percy	Street	MITCHAM
18VictoriaStreetMOE3/10–12AlexanderStreetMONTMORENCY80AtholStreetMOONEE PONDS	1/760	Whitehorse	Road	MITCHAM
3/10–12 Alexander Street MONTMORENCY 80 Athol Street MOONEE PONDS	15	Truscott	Road	MOE
80 Athol Street MOONEE PONDS	18	Victoria	Street	MOE
	3/10–12	Alexander	Street	MONTMORENCY
1A Lorne Street MOONEE PONDS	80	Athol	Street	MOONEE PONDS
	1A	Lorne	Street	MOONEE PONDS

Address			Suburb
1/33	Salisbury	Street	MOONEE PONDS
2/9	Eldon	Court	MOORABBIN
4/46	Grandview	Grove	MOORABBIN
29a	Governor	Road	MORDIALLOC
3/22	Lucerne	Avenue	MORNINGTON
2/55	Van Ness	Avenue	MORNINGTON
2	Buna	Street	MORWELL
1/2	Cartledge	Avenue	MOUNT CLEAR
2/248	Lawrence	Road	MT WAVERLEY
4/119	Murrumbeena	Road	MURRUMBEENA
3/4	Pelling	Road	MURRUMBEENA
8/12	Rosella	Street	MURRUMBEENA
10	Churchill	Avenue	NEWTOWN
3/32	Alamein	Street	NOBLE PARK
1/2B	Charnfield	Crescent	NOBLE PARK
2/2B	Charnfield	Crescent	NOBLE PARK
2/3	George	Street	NOBLE PARK
2/11	Joy	Parade	NOBLE PARK
2/115	Lightwood	Road	NOBLE PARK
4/6	Myers	Court	NOBLE PARK
13	Moran	Place	NORLANE
55	Station	Street	NORLANE
1/3	Nicholson	Crescent	NORTH GEELONG
23	Eugenia	Street	NUNAWADING
2/36	Springvale	Road	NUNAWADING
2/56	Springvale	Road	NUNAWADING
7	Druitt	Street	OAKLEIGH SOUTH
2/18	Simmonds	Street	OAKLEIGH SOUTH
1/14	Hamilton	Street	ORBOST
1/29	Stanley	Street	ORBOST
1/257	Grange	Road	ORMOND
69	Meeking	Drive	PAKENHAM
4/25	Imes	Street	PARKDALE
5/26	Olive	Grove	PARKDALE
5/1	White	Street	PARKDALE
3/14	McCracken	Street	PASCOE VALE
1/532	Pascoe Vale	Road	PASCOE VALE
211	Princes	Street	PORT MELBOURNE
135	Stokes	Street	PORT MELBOURNE

Address			Suburb
228–238	Punt	Road	PRAHRAN
28	George	Street	PRESTON
29	George	Street	PRESTON
79	Murray	Road	PRESTON
2/342–4	Plenty	Road	PRESTON
4/43	Barton	Street	RESERVOIR
18B	Beatty	Street	RESERVOIR
1/49	Crookston	Road	RESERVOIR
3/326	Lower Plenty	Road	RESERVOIR
1/16	Massey	Avenue	RESERVOIR
2/52	Barkley	Street	RINGWOOD
2/1	Great Ryrie	Street	RINGWOOD
1/22	Greenwood	Avenue	RINGWOOD
2/7	Harrison	Street	RINGWOOD
2/24	Leonard	Street	RINGWOOD
2/14	Montgomery	Street	RINGWOOD
4/9–11	Montgomery	Street	RINGWOOD
1/102	Mt Dandenong	Road	RINGWOOD
1/49	Nelson	Street	RINGWOOD
5/14	Nelson	Street	RINGWOOD
1/22	New	Street	RINGWOOD
3/22	New	Street	RINGWOOD
2/55	Patterson	Street	RINGWOOD
2/55	Ringwood	Street	RINGWOOD
36/7	Turnbull	Court	RINGWOOD
1/56	Warrandyte	Road	RINGWOOD
1/63	Warrandyte	Road	RINGWOOD
1/101	Warrandyte	Road	RINGWOOD
1/38	Tagell	Road	RINGWOOD EAST
1/1094	Stud	Road	ROWVILLE
30	Leslie	Street	SALE
7/8	Bainbridge	Avenue	SEAFORD
4/51	Boonong	Avenue	SEAFORD
1/23	Carder	Avenue	SEAFORD
4/22–24	Carder	Avenue	SEAFORD
7	Klauer	Street	SEAFORD
1/209	Seaford	Road	SEAFORD
2/2	Wisewould	Avenue	SEAFORD
1/3	Alfred	Street	SEBASTOPOL

Address			Suburb
2/3	Alfred	Street	SEBASTOPOL
1/6	Alfred	Street	SEBASTOPOL
17	Bala	Street	SEBASTOPOL
1/6	Birdwood	Avenue	SEBASTOPOL
21	Canterbury	Road	SOUTH MELBOURNE
277	Dorcas	Street	SOUTH MELBOURNE
255–257	Dorcas	Street	SOUTH MELBOURNE
306–308	Dorcas	Street	SOUTH MELBOURNE
273–275	Moray	Street	SOUTH MELBOURNE
235	York	Street	SOUTH MELBOURNE
4	Aloha	Street	SPOTSWOOD
1/12	Albert	Avenue	SPRINGVALE
2/126	Athol	Road	SPRINGVALE
1/40	St Johns	Avenue	SPRINGVALE
1/5	Doris	Court	SPRINGVALE SOUTH
2/20	Adelaide	Street	ST ALBANS
3	Bent	Street	ST ALBANS
5	Bent	Street	ST ALBANS
35	Biggs	Street	ST ALBANS
2/3	Biggs	Street	ST ALBANS
9/13	Margrave	Street	ST ALBANS
1/22	Wilpena	Court	ST ALBANS
12	North Western	Road	ST ARNAUD
69A	Alma	Road	ST KILDA
342	Beaconsfield	Parade	ST KILDA
79	Blessington	Street	ST KILDA
12	Burnett	Street	ST KILDA
77–79	Grey	Street	ST KILDA
56	Jackson	Street	ST KILDA
1-18/41-43	Jackson	Street	ST KILDA
16	Octavia	Street	ST KILDA
137	Alma	Road	ST KILDA EAST
3/1	Hendry	Street	SUNSHINE
7/111	James	Street	TEMPLESTOWE
2/43	Estcourt	Street	TERANG
1/9	Garibaldi	Street	TRARALGON
5/28	George	Street	TRARALGON
10/14	Gilmour	Street	TRARALGON
136	Liddiard	Road	TRARALGON

Address			Suburb
447	Glenfern	Road	UPWEY
52	Centre	Road	VERMONT
18	Crestdale	Road	WANTIRNA
67A	Breton	Street	WARRNAMBOOL
2/3	Fairway	Crescent	WARRNAMBOOL
2/35A	Hopetoun	Road	WARRNAMBOOL
9	Ingpen	Court	WARRNAMBOOL
51	Laverock	Road	WARRNAMBOOL
33	Taits	Road	WARRNAMBOOL
61	Frensham	Road	WATSONIA
460	Greensborough	Road	WATSONIA
6	College	Street	WENDOUREE
24	Marigold	Street	WENDOUREE
32	Marigold	Street	WENDOUREE
5/7A	Clarke	Street	WEST FOOTSCRAY
2/1	Willman	Court	WHITE HILLS
1/6	Harvard	Court	WHITTINGTON
32	Gordon	Street	WONTHAGGI
55	Blackwood	Street	YARRAVILLE

Schedule 2 – Non Director of Housing owned properties for declaration as rooming houses 2016

Address			Suburb	Owner
69	Queens	Road	MELBOURNE	Community Housing Ltd
5	Bradshaw	Drive	HEALESVILLE	Community Housing Ltd
660	Elizabeth	Street	MELBOURNE	Yarra Community Housing

Road Safety Act 1986

DECLARATION UNDER SECTION 99B(4) IN RELATION TO NON-ROAD ACTIVITIES IN DAYLESFORD FOR THE CHILLOUT FESTIVAL PARADE ON SUNDAY 13 MARCH 2016

1 Purpose

The purpose of this Declaration is to exempt participants in the Chillout Festival Parade from specified provisions of the **Road Safety Act 1986** and regulations under that Act with respect to the Event, which is a non-road activity to be conducted on roads listed in Table 2 on Sunday 13 March 2016.

2 Authorising provision

This notice is made under section 99B(4) of the **Road Safety Act 1986**. Section 99B(4) provides that the Minister may, on the application of a person proposing to conduct a non-road activity on a highway, by notice published in the Government Gazette, declare that specified provisions of the **Road Safety Act 1986** and of the regulations made under that Act do not apply with respect to the non-road activity specified in the notice during the period specified in the notice.

3 Commencement

This notice takes effect on Sunday 13 March 2016 at 10.30 am.

4 Expiry

This notice expires on Sunday 13 March 2016 at 11.30 am.

5 Definitions

In this notice, unless the context or subject matter otherwise requires –

- a) 'Event' means the Chillout Festival Parade to be held on Sunday 13 March 2016; and
- b) 'Participants' means participants in the Event, including officers, members and authorised agents of the Event organiser, whose presence is reasonably required to ensure the safe conduct of the Event.

6 Declaration

I, Aidan McGann, as delegate of the Minister for Roads, under section 99B(4) of the **Road Safety Act 1986**, declare that the provisions of the **Road Safety Act 1986** and regulations specified in Table 1 do not apply to participants engaged in activities forming part of the Event on the highway specified in column 1 of Table 2 on the date and during the period specified in column 2 of Table 2.

Table 1 Provisions of the Road Safety Act 1986 and regulations under that Act that do not apply to participants in the Event

Road Safety Road Rules 2009

Rule 238	Pedestrians travelling along a road
Rule 256	Bicycle helmets
Rule 264	Wearing of seat belts by drivers
Rule 265	Wearing of seat belts by passengers 16 years old or older
Rule 268	How persons must travel in or on a motor vehicle
Rule 298	Driving with a person in a trailer

Table 2

Column 1 Highway	Column 2 Date and time
Duke Street (between Albert Street and Central Springs Road) Vincent Street (between Midland Highway and Stanbridge Street) Central Springs Road (between Bridport Street and Duke Street)	Sunday 13 March 2016 (10.30 am to 11.30 am)

Dated 10 February 2016

AIDAN McGANN
Acting Executive Director – Regional Operations
Roads Corporation
Delegate of the Minister for Roads

Subordinate Legislation Act 1994

NOTICE OF PREPARATION OF REGULATORY IMPACT STATEMENT

Non-Emergency Patient Transport Regulations 2016

Notice is given that, in accordance with section 11 of the **Subordinate Legislation Act 1994**, a Regulatory Impact Statement has been prepared in relation to the proposed Non-Emergency Patient Transport Regulations 2016.

The reason for, and the objectives of, the proposed Regulations are to set out standards and requirements for the provision of non-emergency patient transport services under the **Non-Emergency Patient Transport Act 2003**, including standards for the safety and quality of care of patients using these services. The proposed Regulations set minimum requirements, with the aim of minimising the risk of harm to patients, while not imposing onerous or unjustified costs on those being regulated.

The Regulatory Impact Statement assesses the costs and benefits of the proposed Regulations and possible alternative means of achieving the stated objectives and explains why the proposed Regulations are the best means of achieving the stated objectives.

Copies of the Regulatory Impact Statement and the proposed Regulations may be obtained:

- at www2.health.vic.gov.au/hospitals-and-health-services/patient-care/ambulance-and-nept/non-emergency-transport/nept-legislation
- by emailing: privatehospitals@dhhs.vic.gov.au
- by phoning (03) 9096 9990.

Public comments or submissions are invited on the Regulatory Impact Statement and the proposed Regulations. All comments must be in writing and be received no later than 5 pm on Friday 18 March 2016 via email to: privatehospitals@dhhs.vic.gov.au or by mail to:

Victor Di Paola, Manager Policy Instruments and Compliance, Private Hospitals Branch, Department of Health, 50 Lonsdale Street, Melbourne, Victoria 3000.

CARDINIA PLANNING SCHEME

Notice of Approval of Amendment Amendment C204

The Minister for Planning has approved Amendment C204 to the Cardinia Planning Scheme.

The Amendment comes into operation on the date this notice is published in the Government Gazette.

The Amendment:

- rezones 24 Baranbali Road, Maryknoll, from part Public Conservation and Resource Zone to Low Density Residential Zone;
- rezones 1 Mountain Road, Cockatoo, from part Public Park and Recreation Zone to Low Density Residential Zone;
- applies the Vegetation Protection Overlay Schedule 3 to 327, 356 and 368–370 Belgrave–Gembrook Road, Emerald; and
- removes the Heritage Overlay from 77B Emerald–Monbulk Road, Emerald (HO34).

A copy of the Amendment can be inspected, free of charge, at the Department of Environment, Land, Water and Planning website at www.delwp.vic.gov.au/public-inspection and free of charge, during office hours, at the offices of the Cardinia Shire Council, 20 Siding Avenue, Officer, Victoria.

JOHN GINIVAN
Acting Executive Director
Statutory Planning and Heritage
Department of Environment, Land, Water and Planning

Planning and Environment Act 1987

FRANKSTON PLANNING SCHEME

Notice of Approval of Amendment Amendment C110 (Part 2)

The Minister for Planning has approved Amendment C110 (Part 2) to the Frankston Planning Scheme.

The Amendment comes into operation on the date this notice is published in the Government Gazette.

The Amendment applies the Heritage Overlay (HO) to four properties in Frankston South and amends the Schedule to the HO at Clause 43.01 by including the heritage places.

A copy of the Amendment can be inspected, free of charge, at the Department of Environment, Land, Water and Planning website at www.delwp.vic.gov.au/public-inspection and free of charge, during office hours, at the offices of the Frankston City Council, Civic Centre, corner Davey and Young Streets, Frankston.

GANNAWARRA PLANNING SCHEME

Notice of Approval of Amendment

Amendment C40

The Minister for Planning has approved Amendment C40 to the Gannawarra Planning Scheme.

The Amendment comes into operation on the date this notice is published in the Government Gazette.

The Amendment rezones part of land at 64 King Albert Avenue, Leitchville (CP155867), from the Township Zone to the Industrial 3 Zone.

A copy of the Amendment can be inspected, free of charge, at the Department of Environment, Land, Water and Planning website at www.delwp.vic.gov.au/public-inspection and free of charge, during office hours, at the offices of the Gannawarra Shire Council, Patchell Plaza, 47 Victoria Street, Kerang, and Cohuna Office, 23–25 King Edward Street, Cohuna.

JOHN GINIVAN
Acting Executive Director
Statutory Planning and Heritage
Department of Environment, Land, Water and Planning

Planning and Environment Act 1987

GLENELG PLANNING SCHEME Notice of Approval of Amendment Amendment C84

The Minister for Planning has approved Amendment C84 to the Glenelg Planning Scheme.

The Amendment comes into operation on the date this notice is published in the Government Gazette.

The Amendment rezones land at Lot 1 PS715554T, Anderson Road, Casterton, and the adjoining road reserve land from Public Use Zone 7 to Urban Floodway Zone.

A copy of the Amendment can be inspected, free of charge, at the Department of Environment, Land, Water and Planning website at www.delwp.vic.gov.au/public-inspection and free of charge, during office hours, at the offices of the Glenelg Shire Council, 71 Cliff Street, Portland, Victoria 3305.

264

Planning and Environment Act 1987

GREATER BENDIGO PLANNING SCHEME

Notice of Approval of Amendment Amendment C219

The Minister for Planning has approved Amendment C219 to the Greater Bendigo Planning Scheme.

The Amendment comes into operation on the date this notice is published in the Government Gazette.

The Amendment applies heritage overlay HO892 (16 Crook Street, Kennington, house and palm tree) to part of 16 Crook Street, Kennington, to protect the existing dwelling and associated historic palm tree.

A copy of the Amendment can be inspected, free of charge, at the Department of Environment, Land. Water and Planning website at www.delwp.vic.gov.au/public-inspection and free of charge. during office hours, at the offices of the Greater Bendigo City Council, Planning Department, Hopetoun Mill, 15 Hopetoun Street, Bendigo.

> JOHN GINIVAN Acting Executive Director Statutory Planning and Heritage Department of Environment, Land, Water and Planning

Planning and Environment Act 1987

GREATER SHEPPARTON PLANNING SCHEME

Notice of Approval of Amendment Amendment C182

The Minister for Planning has approved Amendment C182 to the Greater Shepparton Planning Scheme.

The Amendment comes into operation on the date this notice is published in the Government Gazette.

The Amendment rezones land at 10 Orchard Court (Lot 10 on LP128818) and 275 Old Dookie Road, Grahamvale (Lot 2 on LP115406), from Farming Zone (Schedule 1) to Low Density Residential Zone.

A copy of the Amendment can be inspected, free of charge, at the Department of Environment, Land, Water and Planning website at www.delwp.vic.gov.au/public-inspection and free of charge, during office hours, at the offices of the Greater Shepparton City Council, 90 Welsford Street, Shepparton.

GREATER SHEPPARTON PLANNING SCHEME

Notice of Approval of Amendment Amendment C186

The Minister for Planning has approved Amendment C186 to the Greater Shepparton Planning Scheme

The Amendment comes into operation on the date this notice is published in the Government Gazette.

The Amendment amends Schedule 1 to Clause 32.09 – Neighbourhood Residential Zone, to increase the maximum building height permitted for a dwelling or residential building and additional building heights for any applicable flood level determined by a relevant referral authority.

A copy of the Amendment can be inspected, free of charge, at the Department of Environment, Land, Water and Planning website at www.delwp.vic.gov.au/public-inspection and free of charge, during office hours, at the offices of the Greater Shepparton City Council, 90 Welsford Street, Shepparton.

JOHN GINIVAN
Acting Executive Director
Statutory Planning and Heritage
Department of Environment, Land, Water and Planning

Planning and Environment Act 1987

HUME PLANNING SCHEME Notice of Approval of Amendment Amendment C210

The Minister for Planning has approved Amendment C210 to the Hume Planning Scheme.

The Amendment comes into operation on the date this notice is published in the Government Gazette.

Amendment C210 rezones 25–31 King William Street, Broadmeadows (Lot 5LP56974), from Mixed Use Zone to Commercial 2 Zone and removes the Development Plan Overlay Schedule 24 and Environmental Audit Overlay from the land.

A copy of the Amendment can be inspected, free of charge, at the Department of Environment, Land, Water and Planning website at www.delwp.vic.gov.au/public-inspection and free of charge, during office hours, at the offices of the Hume City Council, 1079 Pascoe Vale Road, Broadmeadows.

G 7

Planning and Environment Act 1987

KNOX PLANNING SCHEME

Notice of Approval of Amendment Amendment C140

The Minister for Planning has approved Amendment C140 to the Knox Planning Scheme.

The Amendment comes into operation on the date this notice is published in the Government Gazette.

The Amendment rezones part of the land at 19–21 Brenock Park Drive, Ferntree Gully, from Industrial 1 Zone to Special Use Zone 1 and applies the Design and Development Overlay – Schedule 2 to the land.

A copy of the Amendment can be inspected, free of charge, at the Department of Environment, Land, Water and Planning website at www.delwp.vic.gov.au/public-inspection and free of charge, during office hours, at the offices of the Knox City Council, 511 Burwood Highway, Wantirna South 3152.

JOHN GINIVAN
Acting Executive Director
Statutory Planning and Heritage
Department of Environment, Land, Water and Planning

Planning and Environment Act 1987

MELBOURNE PLANNING SCHEME

Notice of Approval of Amendment

Amendment C209

The Minister for Planning has approved Amendment C209 to the Melbourne Planning Scheme.

The Amendment comes into operation on the date this notice is published in the Government Gazette.

The Amendment introduces a public open space contribution requirement in the schedule to Clause 52.02 Public Open Space Contributions and Subdivision, and a new local policy at Clause 22.26 titled 'Public Open Space Contributions'.

A copy of the Amendment can be inspected, free of charge, at the Department of Environment, Land, Water and Planning website at www.delwp.vic.gov.au/public-inspection and free of charge, during office hours, at the offices of the Melbourne City Council, Level 3, 240 Little Collins Street, Melbourne.

MITCHELL PLANNING SCHEME

Notice of Approval of Amendment Amendment C91 (Part 2)

The Minister for Planning has approved Amendment C91 (Part 2) to the Mitchell Planning Scheme

The Amendment comes into operation on the date this notice is published in the Government Gazette.

The Amendment amends Planning Scheme Map Nos. 15DPO and 16DPO by removing the Development Plan Overlay (Schedule 7) from 99 properties north-east of the Northern Highway and Clarke Street, Kilmore, and amends Planning Scheme Map 16HO by deleting HO91 and applying HO81 to Ryans Road, Kilmore.

A copy of the Amendment can be inspected, free of charge, at the Department of Environment, Land, Water and Planning website at www.delwp.vic.gov.au/public-inspection and free of charge, during office hours, at the offices of the Mitchell Shire Council, 113 High Street, Broadford.

JOHN GINIVAN
Acting Executive Director
Statutory Planning and Heritage
Department of Environment, Land, Water and Planning

Planning and Environment Act 1987

MONASH PLANNING SCHEME Notice of Approval of Amendment Amendment C121

The Minister for Planning has approved Amendment C121 to the Monash Planning Scheme.

The Amendment comes into operation on the date this notice is published in the Government Gazette.

The Amendment changes various provisions of the Monash Planning Scheme to correct mapping and ordinance anomalies and deletes redundant controls.

A copy of the Amendment can be inspected, free of charge, at the Department of Environment, Land, Water and Planning website at www.delwp.vic.gov.au/public-inspection and free of charge, during office hours, at the offices of the Monash City Council, 293 Springvale Street, Glen Waverley.

JOHN GINIVAN

G 7

Planning and Environment Act 1987

MONASH PLANNING SCHEME Notice of Approval of Amendment Amendment C122 (Part 1)

The Minister for Planning has approved Amendment C122 (Part 1) to the Monash Planning Scheme.

The Amendment comes into operation on the date this notice is published in the Government Gazette.

The Amendment rezones 11–19 Stewart Street, Mount Waverley, to General Residential Zone Schedule 2. The Amendment rezones 1–5/615 Warrigal Road, Ashwood, to Mixed Use Zone. The Amendment also applies the Environmental Audit Overlay and deletes the Design Development Overlay Schedule 1 from the land being rezoned. The Amendment also amends Clause 22.08, the Schedule to Clause 32.04 and Schedule 1 to the Design Development Overlay to implement the findings of the Monash Industrial Land Use Strategy.

A copy of the Amendment can be inspected, free of charge, at the Department of Environment, Land, Water and Planning website at www.delwp.vic.gov.au/public-inspection and free of charge, during office hours, at the offices of the Monash City Council, 293 Springvale Road, Glen Waverley.

JOHN GINIVAN
Acting Executive Director
Statutory Planning and Heritage
Department of Environment, Land, Water and Planning

Planning and Environment Act 1987

MURRINDINDI PLANNING SCHEME

Notice of Approval of Amendment

Amendment C54

The Minister for Planning has approved Amendment C54 to the Murrindindi Planning Scheme.

The Amendment comes into operation on the date this notice is published in the Government Gazette.

The Amendment revises the Local Planning Policy Framework in accordance with the recommendations of the Murrindindi Planning Scheme Review and repositions local policy into the Municipal Strategic Statement.

A copy of the Amendment can be inspected, free of charge, at the Department of Environment, Land, Water and Planning website at www.delwp.vic.gov.au/public-inspection and free of charge, during office hours, at the offices of the Murrindindi Shire Council, Perkins Street, Alexandra.

WANGARATTA PLANNING SCHEME

Notice of Approval of Amendment

Amendment C56

The Minister for Planning has approved Amendment C56 to the Wangaratta Planning Scheme.

The Amendment comes into operation on the date this notice is published in the Government Gazette.

The Amendment rezones land at Lot 2 PS 7041222 Reith Road, Wangaratta (adjacent to 382 Reith Road, Wangaratta), from Farming Zone (FZ) to Special Use Zone Schedule 7 (SUZ7) and applies the Development Plan Overlay Schedule 5 (DPO5) to the same land to allow equine-related development associated with the Wangaratta Turf Club and Racecourse.

A copy of the Amendment can be inspected, free of charge, at the Department of Environment, Land, Water and Planning website at www.delwp.vic.gov.au/public-inspection and free of charge, during office hours, at the offices of the Rural City of Wangaratta, Wangaratta Government Centre, 62–68 Ovens Street, Wangaratta, Victoria 3677.

JOHN GINIVAN
Acting Executive Director
Statutory Planning and Heritage
Department of Environment, Land, Water and Planning

Planning and Environment Act 1987

WHITTLESEA PLANNING SCHEME

Notice of Approval of Amendment

Amendment C183

The Minister for Planning has approved Amendment C183 to the Whittlesea Planning Scheme.

The Amendment comes into operation on the date this notice is published in the Government Gazette.

The Amendment proposes to facilitate development of 143 hectares of land for the English Street Precinct Structure Plan.

A copy of the Amendment can be inspected, free of charge, at the Department of Environment, Land, Water and Planning website at www.delwp.vic.gov.au/public-inspection and free of charge, during office hours, at the offices of the Whittlesea City Council, Civic Centre Office, 25 Ferres Boulevard, South Morang, Victoria 3757.

G 7

ORDERS IN COUNCIL

Crown Land (Reserves) Act 1978

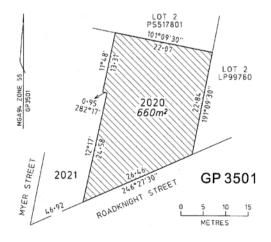
NOTICE OF INTENTION TO REVOKE TEMPORARY RESERVATIONS

Order in Council

The Governor in Council under section 10 of the **Crown Land (Reserves) Act 1978** gives notice of intention to revoke the following temporary reservations:

HARCOURT – The temporary reservation by Order in Council of 13 February, 1884 of an area of 13 hectares, more or less, of land in the Township of Harcourt, Parish of Harcourt (formerly described as Crown Allotment 19, Section 10A) as a site for Public Recreation, revoked as to part by various Orders so far only as Crown Allotments 2015 [area 3391 square metres, more or less] and 2016 [area 3.0 hectares, more or less], Township of Harcourt, Parish of Harcourt as shown on plan LEGL./14-581 lodged in the Central Plan Office of the Department of Environment, Land, Water and Planning. – (0606585)

LAKES ENTRANCE – The temporary reservation by Order in Council of 3 November, 1993 of an area of 2639 square metres of land being Crown Allotment 61F, Township of Lakes Entrance, Parish of Colquhoun as a site for Police purposes **so far only as** the portion containing 660 square metres being Crown Allotment 2020, Township of Lakes Entrance, Parish of Colquhoun as indicated by hatching on plan GP3501 hereunder. – (GP3501) – (Rs 163240)



LINTON – The temporary reservation by Order in Council of 25 July, 1950 of an area of 5944 square metres, more or less, of land in the Township of Linton, Parish of Argyle (now described as Crown Allotment 6A, Section 14) as a site for Police purposes **so far only as** the portion containing 2786 square metres being Crown Allotment 2009, Township of Linton, Parish of Argyle as shown on Original Plan No. OP123680 lodged in the Central Plan Office of the Department of Environment, Land, Water and Planning. – (Rs 6554)

LINTON – The temporary reservation by Order in Council of 8 December, 1981 of an area of 312 square metres of land being Crown Allotment 6, Section 14, Township of Linton, Parish of Argyle as a site for Police purposes.— (Rs 6554)

KOETONG – The temporary reservation by Order in Council of 5 October, 1993 of an area of 747 hectares, more or less, of land being Crown Allotments 53A, 53B, 54 and 54D, Parish of Koetong as a site for Facilities for the study of the natural environment **so far only as** the portion containing 4.251 hectares being Crown Allotment 2068, Parish of Koetong as shown on Original Plan No. OP123695 lodged in the Central Plan Office of the Department of Environment, Land, Water and Planning. – (Rs 1108282)

WYCHEPROOF – The temporary reservation by Order in Council of 29 July, 1958 of an area of 7082 square metres, more or less, of land in the Township of Wycheproof, Parish of Bunguluke (now described as Crown Allotment 12, Section A) as a site for a Swimming Pool so far only as the portion containing 2916 square metres being Crown Allotment 2002, Township of Wycheproof, Parish of Bunguluke as shown on Original Plan No. OP123523 lodged in the Central Plan Office of the Department of Environment, Land, Water and Planning. – (Rs 7738)

This Legislative Instrument is effective from the date on which it is published in the Government Gazette.

Dated 16 February 2016 Responsible Minister HON LISA NEVILLE MP Minister for Environment, Climate Change and Water

MATTHEW McBEATH Acting Clerk of the Executive Council

Crown Land (Reserves) Act 1978 TEMPORARY RESERVATION OF CROWN LANDS

Order in Council

The Governor in Council under section 4(1) of the **Crown Land (Reserves) Act 1978** temporarily reserves the following Crown lands which are required for the purposes mentioned:—

MUNICIPAL DISTRICTS OF THE INDIGO AND MOIRA SHIRE COUNCILS

BRIMIN and BUNDALONG – Propagation or management of wildlife or the preservation of wildlife habitat; total area 1130 hectares, more or less, being Crown Allotment 10, Section H, Crown Allotment 13, Section J, and Crown Allotments 2002, 2014, 2016, 2017, and 2018, Parish of Brimin and Crown Allotments 2C and 2D, Section 14 and Crown Allotments 112C and 2001, Parish of Bundalong as shown hatched on Plan No. LEGL./12-031 lodged in the Central Plan Office of the Department of Environment, Land, Water and Planning. – (1104712)

MUNICIPAL DISTRICT OF THE GREATER SHEPPARTON CITY COUNCIL

BUNBARTHA and TALLYGAROOPNA – Propagation or management of wildlife or the preservation of wildlife habitat; being Crown Allotment 2003, Township of Bunbartha, Parish of Tallygaroopna [area 3.4 hectares, more or less] and Crown Allotment 2008, Parish of Tallygaroopna [area 553.5 hectares, more or less] as shown hatched on Plan No. LEGL./13-211 lodged in the Central Plan Office of the Department of Environment, Land, Water and Planning. – (0800325)

MUNICIPAL DISTRICT OF THE SHIRE OF CAMPASPE

DIGGORRA – Water supply purposes: being Crown Allotment 2021 [area 22.7 square metres]; Crown Allotment 2022 [area 1409 square metres]; Crown Allotment 2023 [area 1638 square metres]; Crown Allotment 2042 [area 1395 square metres] and Crown Allotment 2043 [area 1562 square metres], Parish of Diggorra as shown on Original Plan No. OP123479 and Crown Allotments 2046 [area 1204 square metres] and 2047 [area 296 square metres], Parish of Diggorra as shown on Original Plan No. OP123600 both plans lodged in the Central Plan Office of the Department of Environment, Land, Water and Planning.

File reference: L6-11525; P133363; L6-11313; L6-11526; L6-11527 & P121898

ROCHESTER WEST – Water supply purposes: being Crown Allotment 2034 [area 143 square metres]; Crown Allotment 2035 [area 3889 square metres] and Crown Allotment 2037 [area 1178 square metres], Parish of Rochester West as shown on Original Plan No. OP123682 lodged in the Central Plan Office of the Department of Environment, Land, Water and Planning.

File reference: P123665; L6-11535; L6-11341 MUNICIPAL DISTRICT OF THE MANNINGHAM CITY COUNCIL

WARRANDYTE – Public purposes, area 152 square metres being Crown Allotment 2017, Township of Warrandyte, Parish of Warrandyte as shown on Original Plan No. 123607 lodged in the Central Plan Office of the Department of Environment, Land, Water and Planning. – (1204546)

This Legislative Instrument is effective from the date on which it is published in the Government Gazette.

Dated 16 February 2016
Responsible Minister
HON LISA NEVILLE MP
Minister for Environment, Climate Change
and Water

MATTHEW McBEATH Acting Clerk of the Executive Council

Crown Land (Reserves) Act 1978

SPECIFY PURPOSE OF PERMANENTLY RESERVED CROWN LAND

Order in Council

The Governor in Council under section 4(5) of the Crown Land (Reserves) Act 1978 specifies that the following Crown land, which is permanently reserved for an unspecified purpose, be permanently reserved for Propagation or management of wildlife or the preservation of wildlife habitat:—

MUNICIPAL DISTRICT OF THE INDIGO SHIRE COUNCIL

BRIMIN – being Crown Allotment 2010 (area 7.0 hectares, more or less) as shown **cross**-hatched on Plan No. LEGL./12-031 and Crown Allotment 2015 (area 12.0 hectares, more or less) as shown by **waved** hatching on Plan No. LEGL./12-031 lodged in the Central Plan Office of the Department of Environment, Land, Water and Planning. – (1104712)

This Legislative Instrument is effective from the date on which it is published in the Government Gazette.

Dated 16 February 2016 Responsible Minister HON LISA NEVILLE MP Minister for Environment, Climate Change and Water

MATTHEW McBEATH Acting Clerk of the Executive Council

Crown Land (Reserves) Act 1978

INCORPORATION OF COMMITTEES OF MANAGEMENT

Order in Council

The Governor in Council, under section 14A(1) of the **Crown Land (Reserves) Act 1978**, being satisfied that it is in the public interest to declare to be corporations the committees of management appointed under section 14(2) of the Act of the lands described in Column 2 hereunder:—

- (a) declares that the committees of management shall be corporations;
- (b) assigns the names shown in Column 1 to the corporations.

Schedule G1/2016

Column 1 Corporate name	Column 2 Crown Reserves currently managed by Committee
Yandoit Mechanics Institute and Free Library Committee Incorporated	Crown Allotment 8, Section F, Township of Yandoit, Parish of Yandoit permanently reserved as a site for a Mechanics' Institute and Free Library by Order in Council of 19 February, 1889 (vide Government Gazette of 22 February, 1889 – page 687). File Ref: Rs 2095, 0512622.
Rutherglen Historic Reserve Committee Incorporated	The Crown land in the Township of Rutherglen, Parish of Carlyle temporarily reserved as a site for Public purposes by Order in Council of 23 October, 1973 (vide Government Gazette of 31 October, 1973 – page 3641). File Ref: Rs 9793, 1104598.
Amphitheatre Recreation Reserve Committee Incorporated	The remaining Crown land in the Township of Amphitheatre [Formerly Township of Glenlogie], Parish of Glenlogie temporarily reserved as a site for Public Recreative purposes by Order in Council of 21 February, 1870 (vide Government Gazette of 25 February, 1870 – page 374) and the Crown lands in the Township of Amphitheatre [Formerly Township of Glenlogie], Parish of Glenlogie temporarily reserved as sites for Public Recreation by Orders in Council of 4 June, 1940, 1 April, 1941 and 12 August, 1969 (vide Government Gazettes of 5 June, 1940 – page 2203, 2 April, 1941 – page 1452 and 20 August, 1969 – page 2926 respectively). File Ref: Rs 705, 0503031.
Ellerslie and Ballangeich Soldiers Memorial Reserve Committee Incorporated	Crown Allotment 83A, Parish of Ballangeich permanently reserved as a site for a Public Park by Order in Council of 26 October, 1926 (vide Government Gazette of 3 November, 1926 – page 4187). File Ref: Rs 3370, 0303809.

This Legislative Instrument is effective from the date on which it is published in the Government Gazette.

Dated 16 February 2016 Responsible Minister

HON LISA NEVILLE

Minister for Environment, Climate Change and Water

MATTHEW McBEATH Acting Clerk of the Executive Council

Education and Training Reform Act 2006

APPOINTMENT OF CHAIRPERSON AND MEMBERS OF THE VICTORIAN REGISTRATION AND QUALIFICATIONS AUTHORITY

Order in Council

The Governor in Council under section 4.2.4(1)(a) and (d) of the **Education and Training Reform Act 2006** appoints Pam White as Chairperson and Sara Glover and Jim Williamson as members of the Victorian Registration and Qualifications Authority.

The terms and conditions of the appointments are contained in the attached Schedule.

Dated 16 February 2016

Responsible Minister:

THE HON. JAMES MERLINO, MP

Minister for Education

THE HON. STEVE HERBERT, MP Minister for Training and Skills

MATTHEW McBEATH Acting Clerk of the Executive Council

Education and Training Reform Act 2006

APPOINTMENT OF CHAIRPERSON AND MEMBERS OF THE VICTORIAN REGISTRATION AND QUALIFICATIONS AUTHORITY SCHEDULE TO THE ORDER IN COUNCIL

1. Appointment Arrangements

The appointments are on a part time basis.

2. Period of Appointment

Pam White, Sara Glover and Jim Williamson are appointed from the date of this Order to 3 February 2019 (both dates inclusive).

3. Duties and responsibilities of the position

The Victorian Registration and Qualifications Authority (VRQA) was established to provide regulation which ensures quality education and training is delivered by the providers it registers in Victoria, and to promote informed choice regarding the education and training decisions of Victorians. The VRQA is also responsible for the regulation of apprenticeships and traineeships in Victoria.

4. Termination Arrangements

Under section 4.2.4(3) of the **Education and Training Reform Act 2006** (the Act), an appointed member may resign from office by delivering to the Governor in Council a signed letter of resignation. Under section 4.2.4(4) of the Act, the Governor in Council may at any time remove an appointed member from office.

5. Payment Provisions

Under Schedule 2, section 3(1) of the Act, a member of the Authority, other than one who holds a full-time Government office, or a full-time position in the public service, teaching service, or with another statutory authority (other than a university), is entitled to receive the remuneration and fees that are fixed in the member's instrument of appointment or are fixed from time to time by the Governor in Council for that member.

The appointees are entitled to be remunerated at the rate of \$37,422 per annum for the Chairperson and members at the rate of \$14,698 per annum. In addition, in recognition for additional committee work, payments of \$4,600 per annum are made to the VRQA Chairperson and members at the end of each financial year.

6. Superannuation Obligations

Superannuation will be paid in accordance with the Superannuation Guarantee (Administration) Act 1992.

7. Travel and Personal Expenses arrangements

Under schedule 2, section 3(2) of the Act, each member or acting member of the Authority is entitled to receive the personal and travelling expenses that are fixed in the member's instrument of appointment or are fixed from time to time by the Governor in Council for that member. Reasonable travel and personal expenses will be paid in accordance with normal public service practice and policy.

8. Leave Arrangements

There are no leave arrangements for these part time statutory positions.

9. Prior Service

Not applicable.

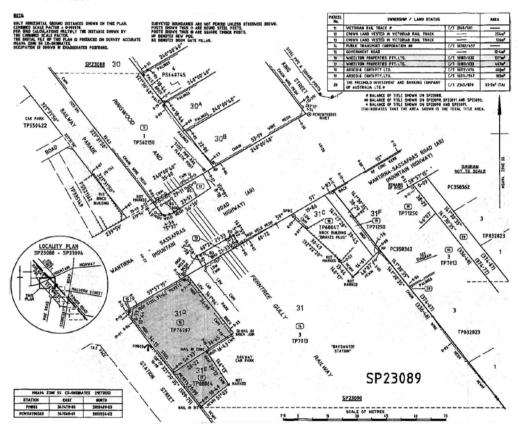
Land Acquisition and Compensation Act 1986 CERTIFICATION PURSUANT TO SECTION 5(3) OF THE LAND ACQUISITION AND COMPENSATION ACT 1986

Order in Council

Under section 5(3) of the Land Acquisition and Compensation Act 1986, the Governor in Council certifies the following land as land for which reservation is unnecessary, undesirable and contrary to the public interest.

The land shown as:

- Parcel 16 on Survey Plan 23089 prepared by the Roads Corporation and annexed to this Order in Council, being part of the land comprised in Certificate of Title Volume 10183 Folio 632; and
- Parcel 17 on Survey Plan 23089 prepared by the Roads Corporation and annexed to this Order in Council, being part of the land comprised in Certificate of Title Volume 10183 Folio 633.



This legislative instrument comes into effect on the date published in the Government Gazette.

Dated 16 February 2016 Responsible Minister HON MARTIN PAKULA MP Attorney-General

MATTHEW McBEATH Acting Clerk of the Executive Council

This page was left blank intentionally

This page was left blank intentionally

This page was left blank intentionally

PRICING FOR SPECIAL GAZETTE, PERIODICAL GAZETTE AND VICTORIAN LEGISLATION

Retail price varies according to the number of pages in each Victoria Government Special Gazette, Victoria Government Periodical Gazette and Victorian legislation. The table below sets out the prices that apply.

Price Code	No. of Pages (Including cover and blank pages)	Price*
A	1–16	\$4.00
В	17–32	\$6.00
С	33–48	\$8.20
D	49–96	\$12.90
Е	97–144	\$16.60
F	145–192	\$19.70
G	193–240	\$22.70
Н	241–288	\$24.10
I	289–352	\$27.20
J	353–416	\$31.70
K	417–480	\$36.20
L	481–544	\$42.20
M	545–608	\$48.25
N	609–672	\$53.35
О	673–736	\$60.30
P	737–820	\$66.45
#Q	821–886	\$72.25
#R	887–950	\$77.05
#S	951–1016	\$82.30
#T	1017–1080	\$87.40
#U	1081–1146	\$92.65
#V	1147–1210	\$98.10
#W	1211–1276	\$103.20
#X	1277–1340	\$108.80
#Y	1341–1406	\$113.70

Price Code	No. of Pages (Including cover and blank pages)	Price*
#Z	1407–1470	\$119.05
#ZA	1471–1536	\$124.70
#ZB	1537–1610	\$129.45
#ZC	1611–1666	\$134.90
#ZD	1667–1730	\$140.00
#ZE	1731–1796	\$145.65
#ZF	1797–1860	\$150.90
#ZG	1861–1926	\$155.85
#ZH	1927–1990	\$161.50
#ZI	1991–2056	\$166.60

^{*} All prices include GST

[#] Printed as two volumes

The Victoria Government Gazette is published by Blue Star Print with the authority of the Government Printer for the State of Victoria

© State of Victoria 2016

G 7

This publication is copyright. No part may be reproduced by any process except in accordance with the provisions of the Copyright Act.

Address all enquiries to the Government Printer for the State of Victoria
Level 2, 1 Macarthur Street
Melbourne 3002
Victoria Australia

How To Order				
Retail & Mail Sales		Victoria Government Gazette Level 5, 460 Bourke Street Melbourne 3000		
		PO Box 1957 Melbourne 3001		
		DX 106 Melbourne		
	Telephone	(03) 8523 4601		
FAX	Fax	(03) 9600 0478		
	email	gazette@bluestargroup.com.au		

Recommended Retail Price \$2.10 (includes GST)