

Victoria Government Gazette

By Authority of Victorian Government Printer

No. G 10 Thursday 10 March 2016

www.gazette.vic.gov.au

TABLE	OF F	PROVISIONS	
Private Advertisements Land Act 1958 – NBN Co. Limited	372	Norton Conveyancing and Legal Pietrzak Solicitors	375 376
Estates of Deceased Persons		Randall Bell	376
Armstrong Ross	372	Roberts Beckwith Partners	376
Arthur J. Dines & Co.	372	SLM Law	376
Beaumaris Law	372	Slater & Gordon	376
Beckwith Cleverdon Rees	372	Stidston Warren Lawyers	376
Christine Conway	372	Willis Simmonds Lawyers	377
Cole & Co.	372	Sales by the Sheriff	
Contested Wills and Probate Lawyers	373	2 Nails Pty Ltd	377
De Marco Lawyers	373	Laura Kellett	377
Donald & Ryan Lawyers	373	Community and Outside Dealers Control	
Dwyer Mahon & Robertson	373	Government and Outer Budget Sector	270
Equity Trustees Limited	373	Agencies Notices	378
Equity Trustees Wealth Services Ltd	373	Orders in Council	436
Featherbys Lawyers	374	Cemeteries and Crematoria	
Garden & Green	374	Obtainables	438
Hicks Oakley Chessell Williams	374		
Hodgson & Finlayson	374		
J. A. Middlemis	374		
McGuinness & Hosking Pty	374		
Mahons with Yuncken & Yuncken	375		
Michael Sharp Legal	375		
Mills Oakley	375		

Advertisers Please Note

As from 10 March 2016

The last Special Gazette was No. 49 dated 9 March 2016. The last Periodical Gazette was No. 1 dated 27 May 2015.

How To Submit Copy

- See our webpage www.gazette.vic.gov.au
- or contact our office on 8523 4601 between 8.30 am and 5.30 pm Monday to Friday

PUBLICATION OF THE VICTORIA GOVERNMENT GAZETTE (GENERAL) LABOUR DAY WEEK 2016 (Monday 14 March 2016)

Please Note New Deadlines for General Gazette G11/16:

The Victoria Government Gazette (General) for LABOUR DAY week (G11/16) will be published on **Thursday 17 March 2016**.

Copy deadlines:

Private Advertisements
Government and Outer
Budget Sector Agencies Notices

9.30 am on Friday 11 March 2016

9.30 am on Tuesday 15 March 2016

Office Hours:

The Victoria Government Gazette Office is open during normal office hours over the holiday period, i.e. 8.30 am to 5.30 pm Monday to Friday, excluding public holidays. Where urgent gazettal is required after hours, arrangements should be made with the Government Gazette Officer on 0419 327 321.

JENNY NOAKES Government Gazette Officer

PUBLICATION OF THE VICTORIA GOVERNMENT GAZETTE (GENERAL) EASTER WEEK 2016

Please Note New Deadlines for General Gazette G13/16:

The Victoria Government Gazette (General) for EASTER week (G13/16) will be published on **Thursday 31 March 2016**.

Copy deadlines:

Private Advertisements
Government and Outer
Budget Sector Agencies Notices

9.30 am on Thursday 24 March 2016

9.30 am on Tuesday 29 March 2016

Office Hours:

The Victoria Government Gazette Office is open during normal office hours over the holiday period, i.e. 8.30 am to 5.30 pm Monday to Friday, excluding public holidays.

Where urgent gazettal is required after hours, arrangements should be made with the Government Gazette Officer on 0419 327 321.

JENNY NOAKES Government Gazette Officer

PRIVATE ADVERTISEMENTS

Land Act 1958

NBN Co. Telecommunications Facility, Bannerton Hill, Victoria

Notice is hereby given that NBN Co. Limited has applied for a lease pursuant to section 134 of the **Land Act 1958** for a term of twenty (20) years in respect of Allotment 2025, Parish of Tol Tol, County of Karkarooc, containing 17.00 square metres as a site for 'construction, maintenance and operation of a telecommunications network and telecommunications service'.

Ref No.: 2021976: Mildura.

Re: LESLIE STUART McGREGOR, deceased.

LESLIE STUART McGREGOR, late of 5 Hands Road, Kalorama, Victoria, turner, fitter and welder.

Creditors, next-of-kin, and others having claims in respect of the estate of the deceased, who died on 17 March 2014, are required to send particulars of their claim to the executor, care of the undermentioned solicitors, by 8 May 2016, after which date the executor may convey or distribute the assets, having regard only to the claims of which the executor has notice.

ARMSTRONG ROSS, lawyers, Suite 1, 1693A Burwood Highway, Belgrave 3160.

MERLE ELSIE JORDAN, late of 600 Plenty Road, Mill Park, in the State of Victoria, retiree, deceased.

Creditors, next-of-kin and others having claims in respect of the estate of the deceased, who died on 17 November 2015, are required by the executor, Raymond Arthur Jordan, care of Arthur J. Dines & Co., solicitors, 2 Enterprise Drive, Bundoora, in the said State, to send particulars to him by 9 May 2016, after which date the executor may convey or distribute the assets, having regard only to claims to which he has notice.

Dated 10 March 2016 ARTHUR J. DINES & CO., solicitors, 2 Enterprise Drive, Bundoora 3083. Estate of ANDREW CHARLES MACKINNON, late of 2 Oxford Road, Sorrento, Victoria, merchant captain, deceased.

Creditors, next-of-kin and others having claims in respect of the estate of the deceased, who died on 27 September 2015, are required by the executor, Timothy John Ryan, to send particulars, care of the solicitors below, within two months from the publication hereof, after which date the executor may convey or distribute the assets, having regard only to the claims of which he then has notice.

BEAUMARIS LAW, 25 North Concourse, Beaumaris, Victoria 3193.

ANASTASIA ELLEN SIMPSON, late of 5 McDonald Street, Mordialloc, in the State of Victoria, home duties, deceased.

Creditors, next-of-kin and others having claims in respect of the estate of the abovenamed deceased, who died on 15 December 2015, are required to send particulars thereof to the executor, care of the undermentioned solicitors, by 13 May 2016, after which date the executor may convey or distribute the assets, having regard only to the claims of which he then has notice.

BECKWITH CLEVERDON REES, solicitors, 294 Collins Street, Melbourne 3000.

Re: BRIEN GREGORY CONWAY, Canterbury, Victoria, deceased.

Creditors, next-of-kin and others having claims in respect of the estate of the deceased, who died on 13 October 2011, are required by the trustee, Christine Maree Conway, to send particulars to the trustee by 30 April 2016, after which date the trustee may convey or distribute the assets, having regard only to the claims of which the trustee then has notice.

CHRISTINE CONWAY, PO Box 353, Canterbury, Victoria 3126.

Re: ALMA GERTRUDE SMITH, late of Mayflower Nursing Home, 7 Centre Road, Brighton East, Victoria, dressmaker, deceased.

Creditors, next-of-kin and others having claims in respect of the estate of the deceased, who died on 1 June 2015, are required by the trustee, Juan Dean Baxter, to send particulars of their claims to the trustee, care of the

undermentioned solicitors, by 10 May 2016, after which date the trustee may convey or distribute the assets, having regard only to the claims of which the trustee then has notice.

COLE & CO., lawyers, 3 Station Street, Oakleigh, Victoria 3166.

Re: DANIEL JAMES BARLETTA, deceased.

Creditors, next-of-kin and others having claims in respect of the estate of the deceased, who died on 25 May 2015, are required by the trustee, Sheree Nicolle Barletta, to send particulars to the trustee, care of the undermentioned solicitors, by 10 May 2016, after which date the trustee may convey or distribute the assets, having regard only to the claims of which the trustee has notice.

CONTESTED WILLS AND PROBATE LAWYERS, solicitors, Level 3, 15 Queen Street, Melbourne 3000.

Re: ELIZABETH GATT, late of 138 Odessa Avenue, Keilor Downs, Victoria, home duties, deceased.

Creditors, next-of-kin and others having claims in respect of the estate of the deceased, who died on 30 October 2015, are required by the trustee, Josephine Sultana, to send particulars to the trustee, care of the undermentioned solicitors, within 60 days from the publication hereof, after which date the trustee may convey or distribute the assets, having regard only to the claims of which the trustee has notice.

DE MARCO LAWYERS, 794A Pascoe Vale Road, Glenroy 3046.

Re: MARY ANNE ZAMMIT, late of 49 South Circular Road, Gladstone Park, Victoria, housewife, deceased.

Creditors, next-of-kin and others having claims in respect of the estate of the deceased, who died on 17 August 2015, are required by the trustees, Maurice Zammit and Malcolm Zammit, to send particulars to the trustees, care of the undermentioned solicitors, within 60 days from the publication hereof, after which date the trustees may convey or distribute the assets, having regard only to the claims of which the trustees have notice.

DE MARCO LAWYERS, 794A Pascoe Vale Road, Glenroy 3046.

Re: VALERIA IDA HEYBURN, deceased.

Creditors, next-of-kin and others having claims in respect of the estate of VALERIA IDA HEYBURN, late of 12 George Street, Camberwell, Victoria, and formerly of Repeater Station Road, Naracoorte, South Australia, retired, deceased, who died on 23 November 2015, are required by the executor to send particulars of their claim to him, care of the undermentioned solicitors, by 24 August 2016, after which date the said executor will distribute the assets of the deceased, having regard only to the claims of which he then shall have notice.

DONALD & RYAN LAWYERS, solicitors, 304 High Street, Kew 3101.

Re: Estate of GARY COLIN MONK, deceased.

Creditors, next-of-kin or others having claims in respect of the estate of GARY COLIN MONK, late of 5 River Street, Nyah, in the State of Victoria, mechanic, deceased, who died on 16 October 2015, are to send particulars of their claim to the executrices, care of the undermentioned legal practitioners, by 9 May 2016, after which the executrices will distribute the assets, having regard only to the claims of which they then have notice.

DWYER MAHON & ROBERTSON, legal practitioners, Beveridge Dome, 194–208 Beveridge Street, Swan Hill 3585.

Re: LESLIE JAMES PROUSE, deceased.

Creditors, next-of-kin and others having claims in respect of the estate of the deceased, who died on 8 November 2014, are required by the trustee, Equity Trustees Limited, ACN 004 031 298, of Level 2, 575 Bourke Street, Melbourne, Victoria, to send particulars to the trustee by 6 May 2016, after which date the trustee may convey or distribute the assets, having regard only to the claims of which the trustee has notice.

NOTICE OF CLAIMANTS UNDER TRUSTEE ACT 1958

(SECTION 33 NOTICE)

Notice to Claimants

SHIRLEY LILIAN PAGE, late of 16 Beauview Parade, East Ivanhoe, Victoria, home duties, deceased.

Creditors, next-of-kin and others having claims in respect of the estate of the deceased, who died on 28 November 2015, are required by the trustee, Equity Trustees Wealth Services Limited, of 2/575 Bourke Street, Melbourne, Victoria, one of the instituted executors named therein, Bruce Ernest Le Page, the other instituted executor appointed by the Will having predeceased the deceased, leave being reserved by Ian Bruce Le Page, the substitute executor, to send particulars to the trustee by 10 May 2016, after which date the trustee may convey or distribute the assets, having regard only to the claims of which the trustee has notice.

EQUITY TRUSTEES WEALTH SERVICES LTD, 2/575 Bourke Street, Melbourne, Victoria 3000.

Re: ELIZABETH MARY ANDREWS, deceased.

Creditors, next-of-kin and others having claims in respect of the estate of the deceased, who died on 30 July 2015, are required by the trustees, Darren Andrew Ray and Stuart Charles Karlson, care of Featherbys Lawyers of 14 Ninth Avenue, Rosebud, Victoria, to send particulars to the trustees by 11 May 2016, after which date the trustees may convey or distribute the assets, having regard only to the claims of which the trustees have notice.

FEATHERBYS LAWYERS, solicitors, 14 Ninth Avenue, Rosebud 3939.

Re: Estate DANIEL PETER KELLY, deceased.

Creditors, next-of-kin and others having claims in respect of the estate of the deceased, who died on 23 February 2016, are required by the trustee, Audrey May Kelly, to send particulars to her, care of the undersigned, within 60 days from the date of publication of this notice, after which date the trustee may convey or distribute the assets, having regard only to the claims of which she then has notice.

GARDEN & GREEN, lawyers, 4 McCallum Street, Swan Hill, Victoria 3585.

Estate of FLORENCE EVALINE MARGARET WELLINGTON, also known as Peggy Wellington.

Creditors, next-of-kin and others having claims against the estate of FLORENCE EVALINE MARGARET WELLINGTON, also known as Peggy Wellington, late of

Apartment 317, The George, 15 George Street, Sandringham, Victoria, retired office administrator, who died on 10 August 2015, are requested to send particulars of their claims to the executors, care of the undermentioned lawyers, by Friday 13 May 2016, after which date they will distribute the assets, having regard only to the claims of which they then have notice.

HICKS OAKLEY CHESSELL WILLIAMS, PO Box 16067, Collins Street West, Victoria 8007.

Re: ANN MARGARET ROGERSON, late of Noel Miller Centre, 9 Kent Street, Glen Iris, Victoria, occupational therapist, deceased.

Creditors, next-of-kin and others having claims in respect of the estate of the deceased, who died on 26 August 2015, are required by the trustees, Fiona Eve Vesely and James Sheridan Denis Mahoney, to send particulars to the trustees, care of the undermentioned solicitors, by 19 May 2016, after which date the trustees may convey or distribute the assets, having regard only to the claims of which the trustees then have notice.

HODGSON & FINLAYSON, solicitors, 2/1183 Burke Road, Kew 3101.

JOAN ETHEL PURTILL, late of Joan Pinder Nursing Home, 26 Gibson Street, North Bendigo, Victoria 3550, retired nursing sister, deceased.

Creditors, next-of-kin and others having claims in respect of the estate of the deceased, who died on 22 October 2015, are required by Patricia June Purtill and Elizabeth Shirley Leach, the executors of the Will of the deceased, to send particulars of their claims to them, care of the undermentioned address, by 16 May 2016, after which date the executors may convey or distribute the assets, having regard only to the claims of which they then have notice.

J. A. MIDDLEMIS, barrister and solicitor, 30 Myers Street, Bendigo, Victoria 3550.

JAMES BERNARD THOMAS, late of Rosebrook Aged Care, 441 Waterfall Gully Road, Rosebud, retired, deceased.

Creditors, next-of-kin and others having claims in respect of the estate of the deceased, who died on 18 March 2015, are required to send particulars of their claims to the trustee, care of the undermentioned solicitors, by 8 June 2016, after which date the trustee or

personal representative or applicant for grant of administration may convey or distribute the assets, having regard only to the claims of which he then has notice.

McGUINNESS & HOSKING PTY, solicitors, 3 Eighth Avenue, Rosebud 3939. Tel. (03) 5986 6999.

Re: GILLIAN MARGARET LITTLEDYKE, late of Peninsula Grange Aged Care Facility, 2 Booker Avenue, Mornington, Victoria, retired, deceased.

Creditors, next-of-kin and others having claims in respect of the estate of the deceased, who died on 13 May 2015, are required by the trustee, Logan Fraser Littledyke, to send particulars to the trustee, care of the undermentioned solicitors, by 13 May 2016, after which date the trustee may convey or distribute the assets, having regard only to the claims of which the trustee then has notice.

MAHONS with Yuncken & Yuncken, solicitors, 101/177 Surrey Road, Blackburn 3130. CD:HP:2151455

Re: Estate of EVA GEORGINA ORR, late of Hampton Heath Retirement Village, Unit 28, 40–42 Coral Drive, Hampton Park, deceased.

Creditors, next-of-kin and others having claims in respect of the estate of the deceased, who died on 20 October 2015, are required by the trustees to send particulars to the trustees, care of the undermentioned solicitors, by 10 June 2016, after which date the trustees may convey or distribute the assets, having regard only to the claims of which the trustees then have notice.

MAHONS with Yuncken & Yuncken, solicitors, 177 Surrey Road, Blackburn 3130. SM:CH2152234

Re: FRANCES LORRAINE PEART, late of 48 Alandale Road, Blackburn, Victoria, retired, deceased.

Creditors, next-of-kin and others having claims in respect of the estate of the deceased, who died on 29 June 2015, are required by the trustee, Ross Nicholas Peart, to send particulars to the trustee, care of the undermentioned solicitors, by 6 May 2016, after which date

the trustee may convey or distribute the assets, having regard only to the claims of which the trustee then has notice.

MAHONS with Yuncken & Yuncken, solicitors, Suite 101, 177 Surrey Road, Blackburn 3130. CD:HP:2151670

ANNA FORKASIEWICZ, late of 79 Stevenson Street, Kew, Victoria, accountant, deceased.

Creditors, next-of-kin and others having claims in respect of the estate of the deceased, who died on 6 January 2015, are required by the trustee, Eva Fumi, to send particulars to the trustee, by 10 May 2016, care of the undermentioned solicitors, after which date the trustee may convey or distribute the assets, having regard only to the claims of which the trustee has notice.

MICHAEL SHARP LEGAL, solicitors, 10 Cecil Place, Prahran 3181.

ANTONIO CAMPANALE, late of 113 Dundas Street, Preston, Victoria, deceased.

Creditors, next-of-kin and others having claims in respect of the estate of the deceased, who died on 18 February 2015, are required by the executors, Orazio Victor Campanale and Naomi Vittoria Campanale, care of Mills Oakley, Level 6, 530 Collins Street, Melbourne, Victoria, to send particulars to them by the date 10 May 2016, after which date the executors may convey or distribute the assets, having regard only to the claims of which the executors then have notice.

Re: PAUL HENRY O'BRIEN, late of 33 Acacia Lane, Taggerty, in the State of Victoria, computer engineer, deceased.

Creditors, next-of-kin and others having claims in respect of the estate of the deceased, who died on 18 October 2015, are required by the executor, Ann-Maree Linda O'Brien, to send particulars thereof to the undermentioned solicitors, within 60 days from the publication hereof, after which date the executor may convey or distribute the assets, having regard only to claims to which she has notice.

NORTON CONVEYANCING AND LEGAL, 93 Paisley Street, Footscray 3011.

Creditors, next-of-kin and others having claims in respect to the estate of JOSEPH McLEAN BALL, late of 72 Kellett Street, Northcote, deceased, who died on 20 September 2015, are required to send particulars of such claims to the executor, care of the undermentioned solicitors, by 9 May 2016, after which date the executor will convey or distribute the assets, having regard only to the claims of which the executor then has notice.

PIETRZAK SOLICITORS, 222 LaTrobe Street, Melbourne 3000.

ELVA OLIVE CARLAND, late of Homestead Lakes, 33 Homestead Avenue, Wallington, Victoria.

Creditors, next-of-kin and others having claims against the estate of the deceased, who died on 26 December 2015, are required by the executors, Clive Maxwell Carland, Rex Arthur Carland and Joy Darlene Carland, to send particulars of such claims to the executors, care of Randall Bell, lawyer, Level 4, 117 Myers Street, Geelong, Victoria 3220, on or before 10 June 2016, after which date the executors will convey or distribute the assets, having regard only to the claims of which they have notice.

Re: ALBERT HENRY GAYNOR, deceased.

Creditors, next-of-kin and others having claims in respect of the estate of the deceased, who died on 27 August 2015, are required by the trustee, Eric Thomas Gaynor, to send particulars of such claims to him, in care of the below mentioned lawyers, by 18 May 2016, after which date the trustee may convey or distribute the assets, having regard only to the claims of which he then has notice.

ROBERTS BECKWITH PARTNERS, lawyers, 16 Blamey Place, Mornington, Victoria 3931.

Re: LORNAMARGARET SKENE, formerly of Flat 1, 55 Fergusson Street, Camperdown, Victoria 3260, but late of Sunnyside House, 1 Adeney Street, Camperdown aforesaid, pensioner, deceased.

Creditors, next-of-kin and others having claims in respect of the estate of the deceased, who died on 11 December 2015, are required by the deceased's personal representative, Bernard

James Sinnott, to send particulars to him, care of the undermentioned lawyers, by 1 June 2016, after which date the personal representative may convey or distribute the assets, having regard only to the claims of which he then has notice.

SLM LAW, lawyers and advisors, 17 Pike Street, Camperdown, Victoria 3260.

Creditors, next-of-kin and others having claims in respect of the estate of VALDA MARY ASHCROFT, deceased, late of 21 Parkhill Drive, Berwick, pensioner, who died on 3 June 2013, are requested to send particulars of their claims to the administrators, Ann Shirley Wynd and Margaret Lilian Buckland, care of the undersigned solicitors, by 10 May 2016, after which date they will convey or distribute the assets, having regard only to the claims of which they then have notice.

SLATER & GORDON, lawyers, 485 La Trobe Street, Melbourne 3000.

Creditors, next-of-kin and others having claims in respect of the estate of MARK JOSEPH BAKER, deceased intestate, late of 126 McCurdy Road, Herne Hill, pensioner, who died on 20 August 2015, are requested to send particulars of their claims to the administrator, Yvette Jane Schroeter, care of the undersigned solicitors, by 13 May 2016, after which date she will convey or distribute the assets, having regard only to the claims of which she then has notice.

SLATER & GORDON, solicitors, 100 Paisley Street, Footscray 3011.

PEDRO RICARDO VILCA ALIAGA, also known as Ricardo Vilca, late of 8 Bethell Avenue, Parkdale, Victoria, deceased.

Creditors, next-of-kin and others having claims in respect of the estate of the deceased, who died on 30 August 2015, are required by the administrator, Anna Bagshaw-Vilca of 19 Karella Crescent, Mornington, to send particulars to her, care of Stidston Warren Lawyers, by 14 May 2016, after which date the administrator may convey or distribute the assets, having regard only to the claims of which she then has notice.

STIDSTON WARREN LAWYERS, Suite 1, 10 Blamey Place, Mornington 3931. Re: The estate of GLENYS JOY LOCKE, late of 15 Garden, Brighton Classic Residence, 3 Brewer Road, Brighton East, Victoria.

Creditors, next-of-kin and others having claims in respect of the estate of the deceased, who died on 9 July 2015, are required by the executors, Janice Cecilia Clyne and Martin John Renwick, to send particulars to them, care of the undersigned solicitors, by a date not later than two months from the date of publication hereof, after which date the trustees may convey or distribute the assets, having regard only to the claims of which the trustees have notice.

WILLIS SIMMONDS LAWYERS, legal practitioners, 6/1 North Concourse, Beaumaris 3193.

ADVERTISEMENT OF AUCTION BY THE SHERIFF

On Thursday 14 April 2016 at 1.30 pm in the afternoon at the Sheriff's Office, 444 Swanston Street, Carlton (unless process be stayed or satisfied).

All the estate and interest (if any) of 2 Nails Pty Ltd of Level 3, 7 Bowan Crescent, Melbourne, as shown on Certificate of Title as 2Nails Pty Ltd, sole proprietor of an estate in fee simple in 1 of a total of 2 equal undivided shares, registered as Tenants in Common with sole proprietor Simon Eid, as to 1 of a total of 2 equal undivided shares, being the land described on Certificate of Title Volume 7539 Folio 182, upon which is erected two double-storey townhouses currently under construction and known as 130 The Boulevard, Aberfeldie, will be auctioned by the Sheriff.

Registered Mortgage (Dealing Number AL079215S) and Registered Covenant 2324674 affect the said estate and interest. The Sheriff is unable to provide access to this property. This property is subject to GST.

Terms: 10% deposit on the fall of the hammer. Balance within 14 days unless as stated in particulars of sale in contract of sale. Payment is by cheque only.

Please contact Sheriff's Asset Administration Services by email at realestatesection@justice.vic.gov.au for an information sheet on Sheriff's auctions, a contract of sale and any other enquiries.

SHERIFF

ADVERTISEMENT OF AUCTION BY THE SHERIFF

On Thursday 14 April 2016 at 1.30 pm in the afternoon at the Sheriff's Office, 444 Swanston Street, Carlton (unless process be stayed or satisfied).

All the estate and interest (if any) of Laura Kellett of 1 Mineral Court, Big Hill, as shown on Certificate of Title as Lauren Michelle Kellett, sole proprietor of an estate in fee simple in the land described on Certificate of Title Volume 11196 Folio 381, upon which is erected a house and known as 1 Mineral Court, Big Hill (Bendigo), will be auctioned by the Sheriff.

Registered Mortgage (Dealing Number AJ267155D) and Registered Covenant AJ267154F affect the said estate and interest. The Sheriff is unable to provide access to this property.

Terms: 10% deposit on the fall of the hammer. Balance within 14 days unless as stated in particulars of sale in contract of sale. Payment is by cheque only.

Please contact Sheriff's Asset Administration Services by email at realestatesection@justice. vic.gov.au for an information sheet on Sheriff's auctions, a contract of sale and any other enquiries.

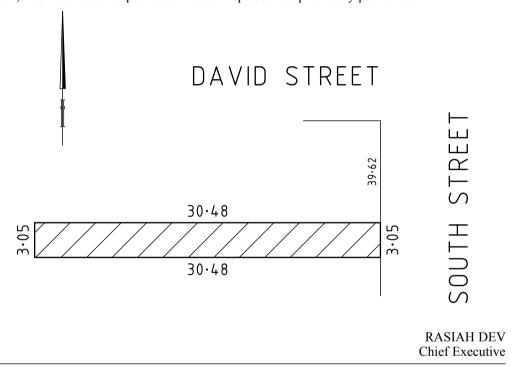
SHERIFF

GOVERNMENT AND OUTER BUDGET SECTOR AGENCIES NOTICES

DAREBIN CITY COUNCIL ERRATUM

Road Discontinuance – City of Preston Victoria Government Gazette G 36 16 September 1992 – Page 2744

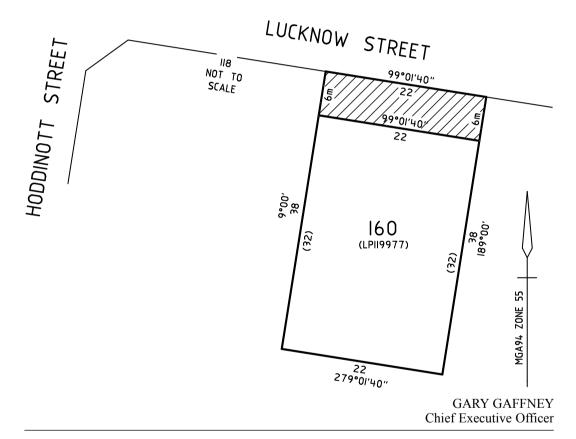
Notice is hereby given that the plan published on page 2744 of the Victoria Government Gazette G36 dated 16 September 1992, relating to the discontinuance of a 3.05m wide road off South Street, Preston, was incorrect. The plan shown below replaces that previously published.





ROAD DISCONTINUANCE

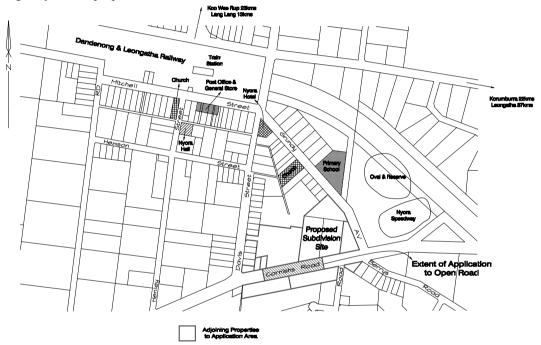
Pursuant to section 206 and Schedule 10, Clause 3 of the **Local Government Act 1989**, the East Gippsland Shire Council, at its ordinary meeting on 15 December 2015, formed the opinion that a portion of road reserve known as carpark at the front of 64 Lucknow Street, Bairnsdale, and shown on the plan below, is not reasonably required for public use and resolved to discontinue the section of road and to sell the section of road by private treaty to the adjoining landowner.





PUBLIC HIGHWAY DECLARATION OF ROAD

Council, at its 28 November 2012 meeting, resolved pursuant to section 204(2) of the **Local Government Act 1989**, declare the 200-metre section of unused government road between the east and west sections of Cornishs Road, in the Parish of Nyora Township (cross-hatched on the plan below), is required to be open to the public for traffic as a right and declares the road to be a public highway for the purposes of the Act.

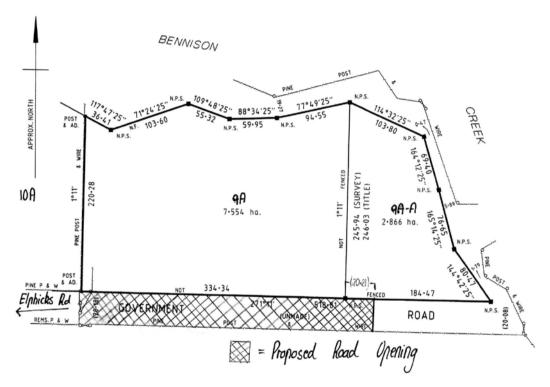


TIM TAMLIN Chief Executive Officer South Gippsland Shire Council



PUBLIC HIGHWAY DECLARATION OF ROAD

Council, at its 26 June 2013 meeting, resolved pursuant to section 204(2) of the **Local Government Act 1989**, declare the 354-metre section of unused government road to the east of Elphicks Road, Foster, Parish of Wonga Wonga South (shown cross-hatched on the plan below), is required to be open to the public for traffic as a right and declares the road to be a public highway for the purposes of the Act.



TIM TAMLIN Chief Executive Officer South Gippsland Shire Council

WARRNAMBOOL CITY COUNCIL

Proposed Governance Local Law Public Notice

Notice is hereby given that the Warrnambool City Council, at its meeting held on 7 March 2016, resolved to commence the statutory process in accordance with sections 119 and 223 of the **Local Government Act 1989** (the Act) to make a new Local Law, the Governance (Meeting Procedure) Local Law No. 1 – 2016 (the proposed Local Law).

The overall objectives of the proposed Local Law as set out in the draft are to:

- facilitate good government and provide a process for good decision-making of the Warrnambool City Council on matters affecting the municipality and community;
- provide for the procedures governing the conduct of Council Meetings, Special and Advisory Committee meetings;
- set the rules of behaviour for those participating in or present at Council Meetings, Special and Advisory Committee meetings;
- promote and encourage community engagement in local government while at the same time ensuring that Council conducts its business in an effective and efficient manner in line with the Act:
- regulate proceedings for the election of the Mayor and Chairs of various committees;
- regulate the use and control of the Common Seal; and
- revoke Council's Meeting Procedures Local Law (2009).

Written submissions about the proposed Local Law are invited. The written submissions will be considered in accordance with section 223 of the Act and should be addressed to the Chief Executive, Warrnambool City Council, PO Box 198, Warrnambool 3280, and received no later than 5 pm Tuesday 12 April 2016. You may also request to be heard in support of your submission at a Special Council Meeting to be held on Monday 18 April 2016.

A copy of the proposed Local Law is available from Warrnambool City Council, 25 Liebig Street, Warrnambool, or online at www.warrnambool.vic.gov.au

In addition to the proposed Local Law, an (annotated) version of the proposed Local Law and Community Impact statement have been developed to assist the community in understanding the new Local Law and how it complies and aligns with other legislation.

Any person requiring further information should direct their enquiries to Anne-Maree Neal, Manager Governance Projects and Risk on (03) 5559 4800.

BRUCE ANSON Chief Executive

Planning and Environment Act 1987 BRIMBANK PLANNING SCHEME

Notice of the Preparation of an Amendment

Amendment C173

The Brimbank City Council has prepared Amendment C173 to the Brimbank Planning Scheme.

The land affected by the Amendment is:

- 70 Kings Road, St Albans
- 3A/399 and 379 Melton Highway, Taylors Lakes
- 79 Anderson Road, Sunshine
- 25A Melton Highway, Taylors Lakes
- 392 Ballarat Road, Sunshine North
- 437A Ballarat Road, Sunshine
- 34 Conrad Street, St Albans
- 1 Kings Road, Kings Park
- 172 Main Road East, St Albans
- 25–27 St Albans Road. St Albans
- 31 St Albans Road, St Albans
- 283 Station Road, Albanvale
- 614 Fullarton Road, Keilor Park
- 559 Ballarat Road, Albion
- 265 Main Road West, St Albans
- 7–9 The Avenue, Sunshine West
- 149 Devonshire Road, Sunshine
- 32–36 Sun Crescent and 108 Anderson Road, Sunshine
- 101–107 Devonshire Road, Sunshine
- 85, 87–91 Hampshire Road, Sunshine
- 66–72 Hampshire Road, Sunshine

- 20 Neil Street, Sunshine
- 8A Service Street, Sunshine
- 324–328 Hampshire Road and 12, 14, 16, 18 Hertford Road, Sunshine
- 304–320 Hampshire Road, Sunshine
- parts of the former Massey Ferguson Factory Site, Hampshire and Devonshire Roads, Sunshine
- 20 Hertford Road, Sunshine.

The Amendment proposes to introduce an Environmental Audit Overlay to the abovementioned parcels of land.

You may inspect the Amendment, any documents that support the Amendment and the explanatory report about the Amendment, free of charge, at the following locations: during office hours, at the office of the planning authority, Brimbank City Council, Keilor Office, Old Calder Highway, Keilor; Brimbank City Council, Sunshine Office, Alexandra Avenue, Sunshine; at the Department of Environment, Land, Water and Planning website, www.delwp.vic.gov.au/public-inspection; and at the Brimbank City Council website, www.brimbank.vic.gov.au

Any person who may be affected by the Amendment may make a submission to the planning authority about the Amendment. Submissions must be made in writing giving the submitter's name and contact address, clearly stating the grounds on which the Amendment is supported or opposed and indicating what changes (if any) the submitter wishes to make.

Name and contact details of submitters are required for Council to consider submissions and to notify such persons of the opportunity to attend Council meetings and any public hearing held to consider submissions. The closing date for submissions is 11 April 2016. A submission must be sent to the Strategic Planning Office, Brimbank City Council, PO Box 70, Sunshine 3020.

The planning authority must make a copy of every submission available at its office for any person to inspect, free of charge, for two months after the Amendment comes into operation or lapses.

PAUL YOUNIS Chief Executive Officer

Planning and Environment Act 1987

GREATER GEELONG PLANNING SCHEME

Notice of the Preparation of an Amendment to a Planning Scheme and Notice of an Application for a Planning Permit Given Under Section 96C of the

Planning and Environment Act 1987

Amendment C328

Planning Permit Applications 762/2015 and 959/2015

The land affected by the Amendment is:

- 45 Staughton Vale Road, Staughton Vale;
- 2395 Ballan Road, Anakie;
- 600 Anakie Road, Lovely Banks; and
- 38–42 Mainsail Drive and 124 Pearl Bay Passage, St Leonards.

The land affected by Planning Permit application 762/2015 is 38–42 Mainsail Drive, St Leonards.

The land affected by Planning Permit application 959/2015 is 600 and 602 Anakie Road, Lovely Banks.

The Amendment proposes to rezone surplus Barwon Water land at four sites across the municipality from Public Use to the underlying zone, and apply relevant overlays to that land, consistent with surrounding land. The Amendment also applies appropriate zoning to existing and proposed Reserves in and adjacent to the Barwon Water site in St Leonards.

Planning Permit application 762/2015 is for a permit to subdivide to create two lots (to be zoned General Residential Zone Schedule 2) and two reserves, one to be retained by Barwon Water and one to be vested in Council as public open space.

Planning Permit application 959/2015 is for a permit to subdivide to create one lot (to be zoned Rural Living Zone and containing an existing dwelling) and one reserve, to be retained by Barwon Water.

The applicant for the permit is Barwon Water.

You may inspect the Amendment, the explanatory report about the Amendment, the application, and any documents that support the Amendment and the application, including the proposed permit, free of charge, at the following locations: during office hours, at Greater Geelong

City Council, Brougham Street Customer Service Centre, Ground Floor, 100 Brougham Street, Geelong – 8.00 am to 5.00 pm weekdays; 'Amendments' section of the City's website, www.geelongaustralia.com.au/amendments; and at the Department of Environment, Land, Water and Planning website, www.delwp.vic.gov.au/public-inspection

Any person who may be affected by the Amendment or by the granting of the permit may make a submission to the planning authority about the Amendment and the application. Submissions must be made in writing giving the submitter's name and contact address, clearly stating the grounds on which the Amendment is supported or opposed and indicating what changes (if any) the submitter wishes to make.

Name and contact details of submitters are required for Council to consider submissions and to notify such persons of the opportunity to attend Council meetings and any public hearing held to consider submissions.

The planning authority must make a copy of every submission available at its office for any person to inspect free of charge until the end of the of two months after the Amendment comes into operation or lapses.

The closing date for submissions is Monday 11 April 2016.

Submissions must be in writing and sent to: The Coordinator, Strategic Implementation Unit, City of Greater Geelong, PO Box 104, Geelong, Victoria 3220; or by email to strategicplanning@geelongcity.vic.gov.au; or lodged online at www.geelongaustralia.com.au/amendments

For further information call the Strategic Implementation Unit on 5272 4820.

PETER SMITH Coordinator Strategic Implementation

Creditors, next-of-kin and others having claims against the estate of any of the undermentioned deceased persons are required to send particulars of their claims to State Trustees Limited, ABN 68 064 593 148, of 1 McNab Avenue, Footscray, Victoria 3011, the personal representative, on or before 10 May 2016, after which date State Trustees Limited may convey or distribute the assets, having regard only to the claims of which State Trustees Limited then has notice.

- BERNARDEZ, Manuel, late of Flat 105, 94 Ormond Street, Kensington, Victoria 3031, deceased, who died on 6 December 2015.
- COLLINS, Ralph Leon, late of Unit 2, 253 Gaffney Street, Pascoe Vale, Victoria 3044, deceased, who died on 12 December 2015.
- GOURLAY, Edward, late of Flat 1, 50 Barkly Street, St Kilda, Victoria 3182, deceased, who died on 25 October 2015.
- LANE, John Evan, late of 35 Molesworth Street, Kew, Victoria 3101, retired, deceased, who died on 3 November 2015.
- SKOCZ, Urszula Helena, late of Grandview Aged Care, 19 Grandview Street, Wycheproof, Victoria 3527, deceased, who died on 10 December 2015.

Dated 1 March 2016

STEWART MacLEOD Manager

Creditors, next-of-kin and others having claims against the estate of any of the undermentioned deceased persons are required to send particulars of their claims to State Trustees Limited, ABN 68 064 593 148, of 1 McNab Avenue, Footscray, Victoria 3011, the personal representative, on or before 11 May 2016, after which date State Trustees Limited may convey or distribute the assets, having regard only to the claims of which State Trustees Limited then has notice.

- CHAMBERS, Christine, late of Inala Lodge, 220 Middleborough Road, Blackburn South, Victoria 3130, deceased, who died on 17 December 2015.
- GIZZI, Antonio, late of Caritas Christi, 104 Studley Park Road, Kew, Victoria 3101, deceased, who died on 21 January 2016.
- HALL, Cameron Maxwell, late of Bupa Aged Care, 208 Holdsworth Road, Bendigo, Victoria 3550, deceased, who died on 22 October 2015.
- KADVANY, Euphemia, late of Chestnut Gardens Aged Care, 2A Chestnut Road, Doveton, Victoria 3177, deceased, who died on 16 September 2015.

LAWLER, Clarence Daniel, late of Unit 7, 84 O'Brien Street, Mooroopna, Victoria 3629, deceased, who died on 2 December 2015.

Dated 2 March 2016

STEWART MacLEOD Manager

Creditors, next-of-kin and others having claims against the estate of any of the undermentioned deceased persons are required to send particulars of their claims to State Trustees Limited, ABN 68 064 593 148, of 1 McNab Avenue, Footscray, Victoria 3011, the personal representative, on or before 16 May 2016, after which date State Trustees Limited may convey or distribute the assets, having regard only to the claims of which State Trustees Limited then has notice.

- BOWEN, Brian Gregory, late of 191A Raglan Street, Preston, Victoria 3072, deceased, who died on 16 December 2015.
- FREW, Trevor Raymond, late of 10 Elm Crescent, Emerald, Victoria 3782, accountant, deceased, who died on 4 November 2015.
- HAINES, Beatrice Louise, late of Euroa Health Amaroo Lodge, PO Box 126, Euroa, Victoria 3666, deceased, who died on 6 December 2015.
- MITCHELL, Roy Thomas, late of 12 Tulip Street, Black Rock, Victoria 3193, deceased, who died on 29 September 2015. Date of Probate 2 March 2016.
- ROSARO, Anna, late of Hilltop Private Nursing Home, 10 Hotham Street, Preston, Victoria 3072, deceased, who died on 8 April 2011.
- SMITH, Yvonne Mabel, late of Room 27, Parkhill Gardens, 160 Mornington–Tyabb Road, Mornington, Victoria 3931, deceased, who died on 31 July 2015. Date of Probate 2 March 2016.
- STRINI, Herman, late of Capel Sands Aged Care, 8–16 Capel Avenue, Rosebud West, Victoria 3940, deceased, who died on 9 December 2015.
- VINING, Norma June, late of Flat 2, 11 Dillon Street, Braybrook, Victoria 3019, deceased, who died on 1 January 2016.

YIANNI, Chrisi, also known as Chrysi Yianni, late of 34 Wilkins Street, Yarraville, Victoria 3013, deceased, who died on 13 July 2015.

Dated 7 March 2016

STEWART MacLEOD Manager

Department of Treasury and Finance SALE OF CROWN LAND BY PUBLIC AUCTION

on Saturday 9 April 2016 at 11 am on site

Reference: F15/191.

Address of Property: Edwards Road, Werribee. Crown Description: Crown Allotment 2142,

Parish of Deutgam.

Terms of Sale: Deposit 10%, balance in 60 days or earlier by mutual agreement.

Area: 798 m².

Officer Co-ordinating Sale: Andrew Martin, Senior Project Manager, Land and Property, Department of Treasury and Finance, Level 5, 1 Treasury Place, Melbourne, Victoria 3002.

Selling Agent: First National Real Estate Westwood, 1 Synnot Street, Werribee, Victoria 3030.

> ROBIN SCOTT MP Minister for Finance

Associations Incorporation Reform Act 2012 SECTION 138

I, David Joyner, Deputy Registrar of Incorporated Associations, under delegation provided by the Registrar, hereby give notice that an application for the voluntary cancellation of incorporation, pursuant to section 136 of the Act, has been received by the Registrar from each of the associations mentioned below:

Aliya Inc.; Association of Women Engineering Students Inc.; Australia Chinese Arts & Cultural Center Inc.; Gan Rivka Playground Inc.; Gippsland Regional Association of Speech Pathologists (GRASP) Inc.; Greyt Companions Inc.; National Electric Wheelchair Sports Inc.; Probus Club of Bundoora Inc.; Rural Animation Project Incorporated; Streetbank Australia Inc.; Tarago Town Inc.; Taxi Industry Stakeholders Victoria (TISV) Inc.; The Healthy Village; The Kangaroo Flat Residents Association Inc.; The Tue Thanh (Viet Tu) Alumni Association (Victoria) Australia Inc.

I further advise that unless a person makes a written objection to cancellation to the Registrar within 28 days of the date of this notice, I intend to cancel the incorporation of the incorporated associations mentioned above.

Dated 10 March 2016

DAVID JOYNER Deputy Registrar of Incorporated Associations GPO Box 4567 Melbourne, Victoria 3001

Associations Incorporation Reform Act 2012

SECTION 135

I, David Joyner, Deputy Registrar under the **Associations Incorporation Reform Act 2012** (the Act), under delegation provided by the Registrar, hereby give notice that, pursuant to section 135(3) of the Act, I intend to cancel the incorporation of the incorporated associations mentioned below:

Ascension College Inc.; Australian College of Ambulance Professionals Inc.; Australian Infection Control Association Inc.; Colac Invitation Homing Club Inc.; Connect Church Global Inc.; Essendon Network for Employment and Training Inc.; I2I Ideas2Income Inc.; Institute of Chartered Professional Practitioners Inc.; North Shore Sports and Community Club Inc.; Oakleigh Skills Employment Training Inc.; Wangaratta Meals on Wheels Committee Inc.

I further advise that unless a person makes a written objection to cancellation to the Registrar within 28 days of the date of this notice, I intend to cancel the incorporation of the incorporated associations mentioned above.

Dated 10 March 2016

DAVID JOYNER Deputy Registrar of Incorporated Associations GPO Box 4567 Melbourne, Victoria 3001

Co-operatives National Law (Victoria)

LILYDALE HEIGHTS SECONDARY COLLEGE CO-OPERATIVE LTD

On application under section 601AA(2) of the **Corporations Act 2001** (the Act), by the co-operative named above, notice is hereby given under section 601AA(4) of the Act, as applied by section 453 of the **Co-operatives National Law (Victoria)** that, at the expiration of two months from the date of this notice, the name of the co-operative listed above will, unless cause is shown to the contrary, be removed from the register of co-operatives and the registration will be cancelled. Dated at Melbourne 10 March 2016

DAVID JOYNER Deputy Registrar of Cooperatives

Bus Safety Act 2009

DECLARATION UNDER SECTION 7(1)(c)

I, Stephen Turner, delegate of the Director, Transport Safety, in exercise of the powers vested in me under section 7(1)(c) of the **Bus Safety Act 2009**, hereby declare the following courtesy bus services within the meaning of section 3(1) of the **Bus Safety Act 2009** to be non-commercial courtesy bus services for the purpose of section 3(1) of the **Bus Safety Act 2009**:

Bus Operator Name:	ACN/ARBN:	Registered Address:	
PBJS (WA) Pty Ltd	160 088 371	2169 Fifteenth Street, Irymple, Victoria 3498	
Dong Wan Lim		35 Lemon Avenue, Mildura, Victoria 3500	
Goodfarmers Pty Ltd	167 319 744	82 Seventh Street, Mildura, Victoria 3500	
WLTC Pty Ltd	167 067 987	25 Jacaranda Street, Red Cliffs, Victoria 3496	

This declaration is made on the basis that the non-commercial courtesy bus operators specified above:

- have provided evidence that they do not derive any profit from the provision of the bus (a) service: and
- only use the bus service to transport their staff/employees in connection with their trade or (b) business.

This declaration is made following consultation with the affected operators and sectors of the industry as required under section 7(2) of the **Bus Safety Act 2009**.

Dated 7 March 2016

STEPHEN TURNER Delegate of the Director, Transport Safety Director, Bus Safety

Cemeteries and Crematoria Act 2003

SECTION 41(1)

Notice of Approval of Cemetery Trust Fees and Charges

I. Bryan Crampton, as Delegate of the Secretary to the Department of Health and Human Services for the purposes of section 40(2) of the Cemeteries and Crematoria Act 2003, give notice that I have approved the scales of fees and charges fixed by the following cemetery trust.

The approved scales of fees and charges will take effect from the date of publication of this notice in the Victoria Government Gazette and will be published on the internet.

The fees will be published on the internet at http://www.health.vic.gov.au/cemeteries Nirranda Cemetery Trust

Dated 4 March 2016

BRYAN CRAMPTON Manager Cemeteries and Crematoria Regulation Unit

Education and Training Reform Act 2006

MINISTERIAL ORDER NO. 874

Mount Waverley Heights Primary School Council

Order Changing the Council Name

The Minister for Education makes the following Order:

1. **Objective**

The objective of this Order is to change the name of the Sussex Heights Primary School Council to Mount Waverley Heights Primary School Council.

2. **Authorising provision**

This Order is made under section 2.3.2(6)(b) and all other enabling provisions of the **Education and Training Reform Act 2006.**

3. Definition

In this Order:

'Council' means Sussex Heights Primary School Council constituted by Order in Council of 3 August 1976 as amended.

'Constituting Order' means the Order made under section 13(1) of the **Education Act 1958** (since repealed) on 3 August 1976 by the Clerk of the Executive Council.

4. Commencement

This Order takes effect on the day it is made.

5. Amendment to Constituting Order

In the title to, and wherever else occurring in, the Constituting Order, for 'Sussex Heights Primary School Council', **substitute** –

'Mount Waverley Heights Primary School Council'.

This Order is made 22 January 2016

THE HON. JAMES MERLINO, MP Minister for Education

Electoral Act 2002

CHANGE TO REGISTER OF POLITICAL PARTIES

In accordance with section 51(5)(e) of the **Electoral Act 2002**, I hereby give notice of the following change to the Register of Political Parties.

Name of registered political party: National Party of Australia - Victoria.

Name of new Registered Officer: Ms Sally Branson.

Dated 7 March 2016

WARWICK GATELY AM Victorian Electoral Commission

Fisheries Act 1995

FURTHER QUOTA ORDER FOR THE ABALONE FISHERY

I, Travis Dowling, Executive Director Regulation and Compliance (Fisheries), as delegate of the Minister for Agriculture and having undertaken consultation in accordance with section 3A of the **Fisheries Act 1995** (the Act), make the following Further Quota Order under section 66D of the Act:

- 1. This Order applies for the period commencing on 1 April 2016 and ending on 31 March 2017 ('the quota period').
- 2. The total allowable catch for blacklip abalone in the western abalone zone for the quota period is 62.5 tonnes of unshucked blacklip abalone.
- 3. The total allowable catch for blacklip abalone in the central abalone zone for the quota period is 280.2 tonnes of unshucked blacklip abalone.
- 4. The total allowable catch for blacklip abalone in the eastern abalone zone for the quota period is 363.0 tonnes of unshucked blacklip abalone.
- 5. The total allowable catch for greenlip abalone in the western abalone zone for the quota period is 0 tonnes of unshucked greenlip abalone.
- 6. The total allowable catch for greenlip abalone in the central abalone zone for the quota period is 3.4 tonnes of unshucked greenlip abalone.
- 7. The quantity of fish comprising an individual blacklip abalone quota unit in the western abalone zone for the quota period is 223.21 kilograms of unshucked blacklip abalone.

- 8. The quantity of fish comprising an individual blacklip abalone quota unit in the central abalone zone for the quota period is 412.06 kilograms of unshucked blacklip abalone.
- 9. The quantity of fish comprising an individual blacklip abalone quota unit in the eastern abalone zone for the quota period is 789.13 kilograms of unshucked blacklip abalone.
- 10. The quantity of fish comprising an individual greenlip abalone quota unit in the western abalone zone for the quota period is 0 kilograms of unshucked greenlip abalone.
- 11. The quantity of fish comprising an individual greenlip abalone quota unit in the central abalone zone for the quota period is 100.00 kilograms of unshucked greenlip abalone.

This Order commences on 1 April 2016 and remains in force until 31 March 2017.

Dated 2 March 2016

Victoria Government Gazette

TRAVIS DOWLING

Executive Director Regulation and Compliance (Fisheries)

Fisheries Act 1995

FISHERIES NOTICE 2016

I, Travis Dowling, Executive Director Regulation and Compliance (Fisheries), as delegate of the Minister for Agriculture and having undertaken consultation in accordance with section 3A of the **Fisheries Act 1995** (the Act), make the following Fisheries Notice under section 152 of the Act: Dated 2 March 2016

TRAVIS DOWLING

Executive Director Regulation and Compliance (Fisheries)

FISHERIES (WESTERN ABALONE ZONE) NOTICE 2016

1. Title

This Notice may be cited as the Fisheries (Western Abalone Zone) Notice 2016.

2. Objectives

The objective of this Notice is to fix minimum size limits and catch limits for abalone taken in the western abalone zone.

3. Authorising provision

This Notice is made under section 152 of the Act.

4. Commencement

This Notice comes into operation on 1 April 2016.

5. Definitions

In this Fisheries Notice –

'western abalone zone' means all Victorian waters west of longitude 142° 31' East.

6. Minimum sizes for abalone taken from the western abalone zone

For the purposes of the Act, the minimum size with respect to –

- (a) the taking of abalone from the western abalone zone is 130 millimetres; and
- (b) the possession of abalone in, on or next to waters in the western abalone zone is 130 millimetres.

Notes: There are offences in sections 68A and 68B of the Act relating to taking or possessing fish of a species that are less than the minimum size specified for that species of fish in this Notice. Various penalties apply.

7. Catch and possession limits

390

- (1) For the purposes of the Act, the daily catch limit with respect to
 - (a) the taking of abalone from the western abalone zone; or
 - (b) the possession of abalone in, on or next to waters in the western abalone zone is 5 (of which no more than 2 can be greenlip abalone and 0 abalone may be less than 130 millimetres in length).
- (2) Sub-clause (1) does not apply to the holder of an Abalone Fishery Access Licence, or a person acting on behalf of that licence holder, when carrying out any fishing activities authorised by the licence.
- (3) For the purposes of the Act, the daily catch limit with respect to
 - (a) the taking of abalone less than 130 millimetres in length from the western abalone zone; or
 - (b) the possession of abalone less than 130 millimetres in length in, on or next to waters in the western abalone zone –

by the holder of an Abalone Fishery Access Licence or a person acting on behalf of the licence holder is 0.

Notes: There are offences in sections 68A and 68B of the Act relating to taking or possessing more fish of a species than the catch limit specified in a Fisheries Notice. Various penalties apply.

Regulation 241(2) of the Fisheries Regulations 2009 prescribes the possession limit for abalone anywhere in Victoria other than in, on or next to Victorian waters.

Under section 152(3) of the Act, if a provision of this Notice is inconsistent with any regulations, the Fisheries Notice prevails to the extent of the inconsistency. The general size limits specified in the Fisheries Regulations 2009 will continue to apply in circumstances where the size limits specified in Clause 6 do not apply.

8. Application to Fisheries Reserves

This Notice applies to a Fisheries Reserve, as declared under section 88 of the Act, to the extent that fishing is permitted in the Fisheries Reserve.

9. Revocation

Unless sooner revoked, this Notice will be revoked on 31 March 2017.

Fisheries Act 1995

FISHERIES NOTICE 2016

I, Travis Dowling, Executive Director Regulation and Compliance (Fisheries), as delegate of the Minister for Agriculture and having undertaken consultation in accordance with section 3A of the **Fisheries Act 1995** (the Act), make the following Fisheries Notice under section 152 of the Act: Dated 2 March 2016

TRAVIS DOWLING

Executive Director Regulation and Compliance (Fisheries)

FISHERIES (CENTRAL ABALONE ZONE) NOTICE 2016

1. Title

This Notice may be cited as the Fisheries (Central Abalone Zone) Notice 2016.

2. Objectives

The objective of this Notice is to fix minimum size limits for blacklip abalone and greenlip abalone taken under an Abalone Fishery Access Licence in the central abalone zone.

3. Authorising provision

This Notice is made under section 152 of the Act.

4. Commencement

This Notice comes into operation on 1 April 2016.

5. Definitions

In this Fisheries Notice -

'central abalone zone' means all Victorian waters between longitude 142° 31' East and longitude 148° East;

'size zone' means any of the areas described in paragraphs (a) to (k) in column 1 of Schedule 1 in Clause 6 or paragraphs (a) to (b) in column 1 of Schedule 2 in Clause 7 of this Notice.

6. Minimum sizes for blacklip abalone taken from the central abalone zone

For the purposes of the Act, the minimum size with respect to the taking of blacklip abalone from Victorian waters as specified in column 1 of Schedule 1 is the size specified for those waters in column 2 of Schedule 1.

Schedule 1

Column 1 Waters taken from: Victorian Marine waters –	Column 2 Minimum size (Millimetres)
a) Reef codes 4.01 (Lake Gillear) to 8.02 (Cumberland). i.e. between longitude 142° 30.50′ E and longitude 143° 58.01′ E.	123
b) Reef codes 8.03 (Eastern View) to 10.05 (The Anchor). i.e. between longitude 143° 58.01′ E and a straight line connecting coordinates longitude 144° 12.63′ E, latitude 38° 24.19′ S and longitude 144° 12.48′ E, latitude 38° 28.13′ S (the western boundary of Point Addis Marine National Park), between a straight line connecting coordinates longitude 144° 17.1′ E, latitude 38° 22.06′ S and longitude 144° 16.95′ E, latitude 38° 26.06′ S (the eastern boundary of Point Addis Marine National Park and between a straight line connecting coordinates longitude 144° 36.34′ E, latitude 38° 17.36′ S, longitude 144° 36.15′ E, latitude 38° 17.59′ S, longitude 144° 37.31′ E, latitude 38° 18.04′ S and longitude 144° 38.04′ E, latitude 38° 17.51′ S (the western and southern boundaries of Port Phillip Heads Marine National Park – Point Lonsdale), and between a straight line connecting coordinates longitude 144° 38.04′ E, latitude 38° 17.51′ S and longitude 144° 37.55′ E, latitude 38° 16.44′ S (the eastern boundary of Port Phillip Heads Marine National Park – Point Lonsdale) and a straight line connecting coordinates longitude 144° 43.14′ E, latitude 38° 10.45′ S and longitude 144° 42.99′ E, latitude 38° 14.88′ S.	110
c) Reef codes 11.01 (Indented Head) to 11.18 (Portsea Bayside). i.e. the portions of Port Phillip Bay extending north of latitude 38° 10.24′ S and east of a straight line connecting coordinates longitude 144° 42.84′ E, latitude 38° 19.13′ S and longitude 144° 42.85′ E, latitude 38° 18.75′ S, extending from the shoreline to a depth of 10 metres (Port Phillip Bay except reef codes 10.05 (The Anchor) and 12.01 (Nepean Bay)).	105
d) Reef codes 12.01 (Nepean Bay) to 12.05 (Gunnamatta). i.e. between a straight line connecting coordinates longitude 144°42.84′ E, latitude 38°19.13′ S and longitude 144° 42.85′ E, latitude 38° 18.75′ S and a straight line connecting coordinates longitude 144° 38.88′ E, latitude 38° 18.08′ S, longitude 144° 38.85′ E, latitude 38° 18.08′ S and longitude 144° 38.4′ E, latitude 38° 18.27′ S (excluding areas within 250 metres of the High Water Mark west of longitude 144° 41.22′ E (the northern boundary of Port Phillip Heads Marine National Park – Point Nepean) and the area bounded by coordinates longitude 144° 42.68′ E, latitude 38° 18.57′ S, longitude 144° 42.87′ E, latitude 38° 18.72′ S, longitude 144° 42.75′ E, latitude 38° 18.82′ S and longitude 144° 42.55′ E, latitude 38° 18.67′ S (Port Phillip Heads Marine National Park – Portsea Hole)), extending to a maximum depth of 10 metres, and between a straight line connecting coordinates longitude 144° 38.4′ E, latitude 38° 18.27′ S, longitude 144° 39.01′ E, latitude 38° 19.55′ S and longitude 144° 39.99′ E, latitude 38° 18.76′ S (the southern boundary of Port Phillip Heads Marine National Park – Point Nepean) and latitude 38°28.75′ S (extends from red rock structure onshore), extending to a maximum depth of 30 metres.	117

Column 1 Waters taken from:	Column 2 Minimum size	
Victorian Marine waters –	(Millimetres)	
e) Reef codes 12.06 (Cape Schanck) to 14.11 (Summerlands). i.e. between latitude 38° 28.75′ S (extending from red rock structure onshore) and a straight line connecting coordinates longitude 145° 7.70′ E, latitude 38° 23.46′ S and longitude 145° 8.72′ E, latitude 38° 24.03′ S (Cape Schanck to Westernport West), and between a straight line connecting coordinates longitude 145° 9.92′ E, latitude 38° 27.93′ S and longitude 145° 9.64′ E, latitude 38° 27.62′ S and a straight line connecting coordinates longitude 145° 21.85′ E, latitude 38° 31.10′ S, longitude 145° 21.10′ E, latitude 38° 31.45′ S and longitude 145° 22.29′ E, latitude 38° 32.95′ S (Ventnor – Flynns to Cape Woolamai East).	110	
f) Reef codes 15.01 (San Remo) and 15.02 (Powlett River). i.e. between a straight line connecting coordinates longitude 145°21.85′ E, latitude 38°31.10′ S, longitude 145° 21.10′ E, latitude 38° 31.45′ S and longitude 145° 22.29′ E, latitude 38° 32.95′ S and a straight line connecting coordinates longitude 145°33.63′ E, latitude 38° 39.05′ S and longitude 145°32.40′ E, latitude 38°40.47′ S.	115	
g) Reef codes 15.03 (Hamers Haven) to 16.03 (Cape Liptrap West). i.e. between a straight line connecting coordinates longitude 145° 33.63′ E, latitude 38° 39.05′ S and longitude 145° 32.40′ E, latitude 38° 40.47′ S and a straight line connecting coordinates longitude 145° 37.96′ E, latitude 38° 40.42′ S and longitude 145° 37.9′ E, latitude 38° 43.49′ S (western boundary of Bunurong Marine National Park), and between a straight line connecting coordinates longitude 145° 40.44′ E, latitude 38° 40.00′ S and longitude 145° 40.38′ E, latitude 38° 43.52′ S (eastern boundary of Bunurong Marine National Park) and longitude 145° 55.32′ E.	110	
h) Reef codes 16.04 (Cape Liptrap East) to 16.06 (Waratah Reef). i.e. between longitude 145°55.32′ E and longitude 146°2.42′ E.	105	
i) Reef codes 16.07 (Cotters Beach), 17.02 (Tongue Point), 17.04 (Leonard Point) and 17.05 (Pillar Point). i.e. longitude 146°2.42′ E to a straight line connecting coordinates longitude 146° 19.58′ E, latitude 39° 2.48′ S and longitude 146° 13.81′ E, latitude 39° 4.14′ S (the north-western boundary of the Wilsons Promontory Marine National Park).	115	

Column 1 Waters taken from: Victorian Marine waters –	Column 2 Minimum size (Millimetres)
j) Reef codes 17.01 (Shellback Island), 17.03 (Norman Island) and 17.10 (Great Glennie Island) to 17.13 (McHugh Island). i.e. the area between longitudes 146° 13.04′ E and 146° 14.38′ E and between latitudes 38° 57.66′ S and 38° 58.46′ S (Shellback Island), the waters around Norman Island extending to a maximum depth of 30 metres, and the area bounded on the east by waters within 300 metres of the Low Water Marks on McHugh, Dannevig and Great Glennie Islands (the western boundary of the Wilsons Promontory Marine National Park), on the south by latitude 39° 7.18′ S, on the north by latitude 39° 3.81′ S and on the west by a straight line connecting coordinates longitude 146° 13.20′ E, latitude 39° 3.81′ S, longitude 146° 13.20′ E, latitude 39° 5.16′ S, longitude 146° 14.00′ E, latitude 39° 6.03′ S and longitude 146° 14.00′ E, latitude 39° 7.18′ S (Great Glennie Island, Dannevig Island, Citadel Island and McHugh Island).	120
k) Reef codes 18.03 (Refuge Cove) to 18.08 (Seal Island Group). i.e. between a straight line connecting coordinates longitude 146° 28.72′ E, latitude 39° 3.99′ S and longitude 146° 28.69′ E, latitude 39° 4.05′ S (the eastern boundary of the Wilsons Promontory Marine National Park) and longitude 146° 44.73′ E.	110

Coordinate Datum used: WGS84

7. Minimum sizes for greenlip abalone taken from the central abalone zone

For the purposes of the Act, the minimum size with respect to the taking of greenlip abalone from Victorian waters as specified in column 1 of Schedule 2 is the size specified for those waters in column 2 of Schedule 2.

Schedule 2

Column 1 Waters taken from Victorian marine waters –	Column 2 Minimum size (Millimetres)
a) Mouth of Hopkins River to Point Nepean. i.e. between longitude 142° 30.498′ E and longitude 144° 38.88′ E.	145
b) Point Nepean to Lakes Entrance. i.e. between longitude 144° 38.88′ E and longitude 148° E.	150

Coordinate Datum used: WGS84

Notes: There are offences in sections 68A and 68B of the Act relating to taking or possessing fish of a species that are less than the minimum size specified for that species of fish in this Notice. Various penalties apply.

Under section 152(3) of the Act, if a provision of this Notice is inconsistent with any regulations, the Fisheries Notice prevails to the extent of the inconsistency. The general size limits specified in the Fisheries Regulations 2009 will continue to apply in circumstances where the size limits specified in clauses 6 and 7 do not apply.

8. Abalone not to be taken from more than one size zone

- (1) For the purposes of section 67 of the Act
 - a) the taking of blacklip abalone under an Abalone Fishery Access Licence from more than one size zone on any fishing trip; or
 - b) the possession of blacklip abalone taken from more than one size zone on-board any boat being used under an Abalone Fishery Access Licence; or
 - c) the landing of blacklip abalone taken under an Abalone Fishery Access Licence from more than one size zone;

is prohibited.

Note: It is an offence under section 67(3) of the Fisheries Act 1995 to fail to comply with a prohibition.

- (2) A person who contravenes the prohibition in sub-clause (1) is liable to a further penalty
 - a) in the case of a first offence, a penalty not exceeding 0.5 of a penalty unit for each fish taken, possessed or landed in contravention of the prohibition;
 - b) in the case of a subsequent offence, a penalty not exceeding 1 penalty unit for each fish taken, possessed or landed in contravention of the prohibition.

9. Revocation

Unless sooner revoked, this Notice will be revoked on 31 March 2017.

Fisheries Act 1995

FISHERIES NOTICE 2016

I, Travis Dowling, Acting Executive Director Regulation and Compliance (Fisheries), as delegate of the Minister for Agriculture and having undertaken consultation in accordance with section 3A of the **Fisheries Act 1995** (the Act), make the following Fisheries Notice under section 152 of the Act:

Dated 2 March 2016

TRAVIS DOWLING Executive Director Regulation and Compliance (Fisheries)

FISHERIES (EASTERN ABALONE ZONE) NOTICE 2016

1. Title

This Notice may be cited as the Fisheries (Eastern Abalone Zone) Notice 2016.

2. Objectives

The objective of this Notice is to fix minimum size limits for blacklip abalone taken under an Abalone Fishery Access Licence in the eastern abalone zone.

3. Authorising provision

This Notice is made under section 152 of the Act.

4. Commencement

This Notice comes into operation on 1 April 2016.

5. Definitions

In this Fisheries Notice –

'eastern abalone zone' means all Victorian waters east of longitude 148° East;

'Mallacoota airport area' means the area of marine waters enclosed by a line running from the trig. point on Little Rame Head through Little Rame Rock to the point 37° 41.203' South, 149° 41.430' East then to the point 37° 33.848' South, 149° 54.325' East on the shore in front of the pumphouse on Gabo Island then running around the shore of Gabo Harbour to Telegraph Point then in a straight line north to the shore of the mainland;

'size zone' means any of the areas described in paragraphs (a) to (l) in column 1 of Schedule 1 in Clause 6 of this Notice.

6. Minimum sizes for blacklip abalone taken from the eastern abalone zone

For the purposes of the Act, the minimum size with respect to the taking of blacklip abalone from Victorian waters as specified in column 1 of Schedule 1 is the size specified for those waters in column 2 of Schedule 1.

Schedule 1

Column 1 Waters taken from: Victorian marine waters –	Column 2 Minimum size (Millimetres)
a) Reef codes 22.01 (Marlo) to 22.06 (Yeerung Reef). i.e. between longitudes 148° 18′ E and 148° 52.24′ E, excluding Beware Reef Marine Sanctuary.	120
b) Reef codes 22.08 (Pearl Point) to 23.01(Point Hicks). i.e. between longitudes 148° 52.24′ E and a straight line connecting coordinates 149° 12.91′ E, 37° 46.64′ S and 149° 12.99′ E, 37°49.59′ S (western border of the Point Hicks National Marine Park).	125

Column 1	Column 2
Waters taken from:	Minimum size
Victorian marine waters –	(Millimetres)
c) Reef code 23.02 (Whaleback). i.e. between a straight line connecting coordinates 149° 16.9′ E, 37° 47.8′ S, 149° 16.92′ E, 37° 48.45′ S and 149° 17.67′ E, 37° 48.43′ S (eastern border of the Point Hicks Marine National Park) and longitude 149° 18.56′ E.	120
d) Reef codes 23.03 (Mueller) to 23.05 (Island Point). i.e. between longitudes 149° 18.56′ E and 149° 27.20′ E.	127
e) Reef codes 23.06 (Big Rame), 24.00 (The Skerries) and 24.03 (Easby Creek). i.e. between longitudes 149° 27.20′ E and 149° 32.76′ E.	138
f) Reef codes 24.04 (Red River) to 24.07 (Sandpatch Point Lee). i.e. between longitudes 149°32.76′ E and a straight line from coordinates 149°37.29′ E, 37°41.94′ S bearing 150.33°.	127
g) Reef code 24.08 (Benedore). i.e. between a straight line from coordinates 149° 37.29′ E, 37° 41.94′ S bearing 150.33° and longitude 149° 39.37′ E.	123
h) Reef code 24.09 (Little Rame). i.e. between longitude 149°39.37′ E and a straight line from coordinate longitude 149° 40.60′ E, latitude 37° 41.05′ S bearing 118.01°	115
i) Reef codes 24.10 (Little Rame Lee), 24.11 (Shipwreck – Seal Ck), 24.15 (Tullaberga Island), 24.16 (Gabo Island) and 24.21 (Quarry/Betka Beach). i.e. between a straight line from coordinate longitude 149° 40.60′ E, latitude 37° 41.05′ S bearing 118.01° and a straight line from coordinate 37° 35.15′ S, 149° 44.39′ E bearing 131.05° (Little Rame Lee, Shipwreck to Seal Creek and Quarry Beach and Betka Beach), the area bounded by longitude 149° 50.27′ E in the west, latitude 37° 33.12′ S in the north and longitude 149° 51.60′ E in the east (Tullaberga Island), and between longitude 149° 53.50′ E and a boundary consisting of a straight line from coordinate 149° 54.26′ E, 37° 32.57′ S bearing 167.52°, a straight line from coordinate 149° 54.34′ E, 37° 33.85′ S bearing 247.97° and the inner shoreline of Gabo Island connecting these two lines (Gabo Harbour).	120
j) Reef code 24.14 (Bastion Point). i.e. between a straight line 37°35.15′ S, 149°44.39′ E bearing 131.05° and longitude 149°53.50′ E (excluding Reef code 21.15 Tullaberga I. bounded by longitudes 149°50.27′ E in the west and 149°51.60′ E in the east and latitude 37°33.12′ S in the north).	115

Column 1 Waters taken from: Victorian marine waters –	Column 2 Minimum size (Millimetres)
k) Reef codes 24.17 (Gabo Island) to 24.19 (Iron Prince). i.e. between a boundary consisting of a straight line from coordinate 149° 54.26′ E, 37° 32.57′ S bearing 167.52°, a straight line from coordinate 149° 54.34′ E, 37° 33.85′ S bearing 247.97° and the outer shoreline of Gabo Island connecting these two lines, and a straight line connecting coordinates 149° 54.73′ E, 37° 32.11′ S and 149° 58.85′ E, 37° 34.69′ S (south-western border of Cape Howe Marine National Park) and inside an area bounded by straight lines connecting coordinates 149° 56.57′ E, 37° 31.15′ S, 149° 57.63′ E, 37° 32.05′ S, 149° 58.38′ E, 37° 31.24′ S and 149° 57.80′ E, 37° 30.76′ S (internal boundary of Cape Howe Marine National Park).	120
l) Reef codes 25.10 (Little Rame Lee), 25.11 (Shipwreck – Seal Ck), 25.15 (Tullaberga Island), 25.16 (Gabo Island) and 25.21 (Quarry/Betka Beach). i.e. Mallacoota airport nominated reef codes.	110

Coordinate Datum used: WGS84

Notes: There are offences in sections 68A and 68B of the Act relating to taking or possessing fish of a species that are less than the minimum size specified for that species of fish in this Notice. Various penalties apply.

Under section 152(3) of the Act, if a provision of this Notice is inconsistent with any regulations the Fisheries Notice prevails to the extent of the inconsistency. The general size limits specified in the Fisheries Regulations 2009 will continue to apply in circumstances where the size limits specified in Clause 6 do not apply.

7. Abalone not to be taken from more than one size zone

- (1) For the purposes of section 67 of the Act
 - a) the taking of blacklip abalone under an Abalone Fishery Access Licence from more than one size zone on any fishing trip; or
 - b) the possession of blacklip abalone taken from more than one size zone on-board any boat being used under an Abalone Fishery Access Licence; or
 - c) the landing of blacklip abalone taken under an Abalone Fishery Access Licence from more than one size zone;

is prohibited.

Note: It is an offence under section 67(3) of the Fisheries Act 1995 to fail to comply with a prohibition.

- (2) A person who contravenes the prohibition in Sub-clause (1) is liable to a further penalty
 - a) in the case of a first offence, a penalty not exceeding 0.5 of a penalty unit for each fish taken, possessed or landed in contravention of the prohibition;
 - b) in the case of a subsequent offence, a penalty not exceeding 1 penalty unit for each fish taken, possessed or landed in contravention of the prohibition.

8. Revocation

Unless sooner revoked, this Notice will be revoked on 31 March 2017.



Heritage Act 1995

NOTICE OF REGISTRATION

As Executive Director for the purpose of the Heritage Act 1995. I give notice under section 46 that the Victorian Heritage Register is amended by modifying the following place in the Heritage Register:

Number: H1510

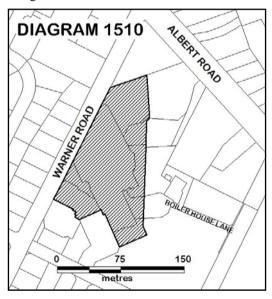
Category: Heritage Place

Place: Former Ovens Benevolent Asylum

Location: 3A and 5 Warner Road,

42 Gilchrist Avenue, 6 Boiler House Lane, and

26-28 Albert Road Beechworth Indigo Shire



All of the place shown hatched on Diagram 1510 encompassing all of Lot 3 on Plan of Subdivision 704124, all of Lots 1, 2 and CM1 and parts of Lots 5, 6, B and CM2 on Plan of Subdivision 708844.

Dated 10 March 2016

TIM SMITH **Executive Director**

Magistrates' Court Act 1989

NOTICE SPECIFYING MAGISTRATE ASSIGNED TO THE FAMILY VIOLENCE COURT DIVISION

Pursuant to section 4H(3) of the Magistrates' Court Act 1989, I assign the following magistrates to the Family Violence Court Division of the Magistrates' Court of

Victoria:

Duncan Reynolds Gregory Robinson Mark Stratmann

Dated 3 March 2016

PETER LAURITSEN Chief Magistrate

Pipelines Act 2005

SECTION 70

Significant Alteration to Authorised Route

PIPELINE LICENCE NUMBER	PL101	
NAME(S) OF LICENSEE(S)	APA VTS Australia (Operations) Pty Limited	
ADDRESS(ES) OF LICENSEE(S)	180 Greens Road Dandenong, Victoria 3175	
DESCRIPTION OF EXISTING AUTHORISED ROUTE	 The pipeline commences at the Keon Park offtake with a 600 mm nominal bore and heads north for 14.1 km to the Wollert Compressor Station. It then continues north for 269.4 km with a 300 mm nominal bore terminating at the Wodonga City Gate. The pipeline also includes a 34.5 km lateral with a 200 mm nominal bore from the Euroa City Gate to the Shepparton City Gate, a 27.8 km looping with a 400 mm nominal bore between Wollert and Wandong, a 33.6 km (400 mm diameter) looping of the existing 300 mm diameter pipeline between Longwood and Violet Town, 33 km (400 mm diameter) looping of the existing 300 mm diameter pipeline between Mangalore and Longwood, a 50.8 km (400 mm diameter) looping of the existing 300 mm diameter pipeline between Violet Town and Glenrowan and a 17.4 km (400 mm diameter) looping of the existing 300 mm diameter pipeline between Wandong and Broadford. The overall length of the pipeline is approximately 480.6 km. 	
ALTERATION	As from today:	
	1. The authorised route of the pipeline is altered to construct a 66.4 km (400 mm diameter) looping of the existing 300 mm diameter pipeline between Glenrowan and Barnawartha.	
	1. The authorised route of the pipeline is delineated by the red and green lines depicted on Drawing Numbers: A6-101-1 Rev U, A6-101-2 Rev M, A6-101-3 Rev P, A6-101-4 Rev J, A6-101-5 Rev J, A6-101-6 Rev P, A6-101-7 Rev K, A6-101-8 Rev K, A6-101-9 Rev K, A6-101-10 Rev J, A6-101-11 Rev M, A6-101-12 Rev N, A6-101-13 Rev J and A6-101-14 Rev M and replace all existing drawings.	

CONDITIONS:

As from today the conditions of Pipeline Licence 101 are revoked and replaced with the following conditions:

- 1. The pipeline shall have the following features:
 - a. Maximum Allowable Operating Pressure:

Line 1 - 2.760 kPa

Line 2 - 8,800 kPa (KP 00 to KP 123.6)

Line 3 – 7,400 kPa (KP 123.6 to KP 269.4)

Line 4 - 7,400 kPa

Line 5 - 15,300 kPa

- b. Contents: Gaseous hydrocarbons
- Internal diameter: 200 mm for a length of 34.5 km
 Internal diameter: 300 mm for a length of 269.4 km
 Internal diameter: 400 mm for a length of 229 km

Internal diameter: 600 mm for a length of 14.1 km

d. Overall length: 547 km.

Dated 19 February 2016

ROSS McGOWAN

Executive Director, Earth Resources Regulation Delegate of the Minister for Energy and Resources

Public Health and Wellbeing Act 2008

SECTIONS 151(3) AND (4) AND TABLE 1 OF THE SCHEDULE TO THE ACT

I, Kym Peake, Secretary to the Department of Health and Human Services, approve the following form of blood donation statement for the purposes of sections 151(3) and (4) of the **Public Health and Wellbeing Act 2008**, and item 1, column 2, paragraph (a), and item 2, column 2, paragraphs (b)(i) and (c)(i) of Table 1, of the Schedule to the **Public Health and Wellbeing Act 2008**.

This approved form of blood donation statement replaces any previous approved form of blood donation statement.

This approval takes effect on 13 March 2016.

KYM PEAKE

Secretary

Department of Health and Human Services

FORM OF BLOOD DONATION STATEMENT

All donors please complete this section

There are some people who MUST NOT give blood as it may transmit infections to those who receive it. To determine if your blood or blood products will be safe to be given to people in need, we would like you to answer some questions. These questions are a vital part of our efforts to eliminate diseases from the blood supply. All of the questions are important to answer. Answer each question on the form as honestly as you can and to the best of your knowledge. THERE ARE PENALTIES INCLUDING FINES AND IMPRISONMENT FOR ANYONE PROVIDING FALSE OR MISLEADING INFORMATION.

All donations of blood are tested for the presence of hepatitis B and C, HIV (the AIDS virus), HTLV and syphilis. If your blood test proves positive for any of these conditions, or for any reason the test shows a significantly abnormal result, you will be informed.

Please complete using a pen (not pencil) by placing a cross or a tick in the relevant box. Do not circle. If you make a mistake, cross it out and write your initials next to the correction.

To the best of your knowledge have you EVER:

1.	Thought you could be infected with HIV or have AIDS?	Yes/No
2.	'Used drugs' by injection or been injected, even once , with drugs not prescribed by a doctor or dentist?	Yes/No
3.	Had treatment with clotting factors such as factor VIII or factor IX?	Yes/No
4.	Had a test which showed you had hepatitis B, hepatitis C, HIV or HTLV?	Yes/No
In th	ne last 12 months have you:	
5.	Had an illness with both a rash AND swollen glands, with or without a fever?	Yes/No
6.	Engaged in sexual activity with someone you might think would answer 'yes' to any of questions (1–5)?	Yes/No
7.	Had sexual activity with a new partner who currently lives or has previously lived overseas?	Yes/No
8.	Had sex (with or without a condom) with a man who you think may have had oral or anal sex with another man?	Yes/No
9	Had male to male sex (that is, oral or anal sex) with or without a condom?	Yes/No
		I am female
10.	Been a male or female sex worker (e.g. received payment for sex in money, gifts or drugs)?	Yes/No
11.	Engaged in sexual activity with a male or female sex worker?	Yes/No
12.	Been imprisoned in a prison or been held in a lock-up or detention centre?	Yes/No
13.	Had a blood transfusion?	Yes/No
14.	Had (yellow) jaundice or hepatitis or been in contact with someone who has?	Yes/No
In th	ne last 6 months have you:	
15.	Been injured with a used needle (needlestick)?	Yes/No
16.	Had a blood/body fluid splash to eyes, mouth, nose or to broken skin?	Yes/No
17.	Had a tattoo (including cosmetic tattooing), body and/or ear piercing, electrolysis or acupuncture (including dry-needling)?	Yes/No

This declaration is to be initialled and signed in the presence of a Blood Service staff member. (Please read the following conditions)

Thank you for answering these questions. If you are uncertain about any of your answers, please discuss them with your interviewer.

We would like you to initial and sign this declaration in the presence of your interviewer (a Blood Service staff member) to show that you have understood the information on this form and have answered the questions in the declaration to the best of your knowledge.

Your donation is a gift to the Blood Service to be used to treat patients. In some circumstances, your donation may be used by the Blood Service or other organisations for the purposes of research, teaching, quality assurance, or the making of essential diagnostic reagents (including commercial reagents). A part of your donation will also be stored in the Blood Sample Archive for possible future testing and research; samples that are no longer required will be destroyed. Approval from an appropriate Human Research Ethics Committee is required before any research is undertaken on your donation or any part of it.

You may be asked by the Blood Service to undergo further testing which you have the option to decline.

Should you become aware of any reason why your blood should not be used for transfusion after your donation, please call us on 13 14 95. In particular, notify us immediately if:

- you develop a cough, cold, diarrhoea or other infection within a week after donating, or
- you are diagnosed or hospitalised with a serious infection within two months of donating.

Donor

Donation number

Acknowledgement of responsibilities and risks (NB: Please initial and sign only in the presence of the interviewer):

I agree to have blood taken from me under the conditions above and:

• I have been provided with 'Information about the risks of donating blood' on page 2 of this questionnaire. I have read and understood this information and have had the opportunity to ask questions. I accept the risks associated with donation and agree to follow the instructions of the Blood Service staff to minimise these risks.

of the B	slood Service staff to min	imise these	risks.	
				Please initial \square
in the d	e that I have understood leclaration honestly and t s, including fines and imp	to the best	of my knowledge. I u	inderstand that there are
Please Print:				
Surname/famil	y name			
Given name				
Date of birth	(DD/MM/YYYY)			
	Please ONLY sig	n in the pre	esence of the interviewe	er
Signature				
Date	(DD/MM/YYYY)			
Staff Witness	(please print)			
Donor identity	verified	Yes	No	
Checked spelli	ng of name	Yes	NA	
Supplementary	questions answered	Yes	NA	
Surname/famil	y name			
Given name				
Signature				
Time	Date	(DD/M	MM/YYYY)	

PUBLIC HEALTH AND WELLBEING REGULATIONS 2009

Regulation 78(a)(i) Regulation 79(b)

I hereby approve POPH90070 Clinical Sexual & Reproductive Health as:

- a unit of competency that persons can successfully complete, or demonstrate proficiency in, in order to be a 'person of a prescribed class' for the purposes of section 132 of the Public Health and Wellbeing Act 2008, in order to advise persons of positive HIV results for the purposes of that section; and
- a unit of competency that persons can successfully complete, or demonstrate proficiency in, in order to be a 'person of a prescribed class' for the purposes of section 134(1)(b)(i) of the **Public Health and Wellbeing Act 2008**, in order to provide counselling on the risks of transmission and the medical and social consequences of being infected with a specified infectious disease following certain incidents involving caregivers or custodians for the purposes of that section.

Dated 1 March 2016

KYM PEAKE Secretary Department of Health and Human Services



PROPOSED EXTENSION TO THE LAKE BOGA URBAN SEWER AND WATER DISTRICT

In accordance with section 122P of the **Water Act 1989**, Lower Murray Urban and Rural Water Corporation is proposing to extend the Lake Boga Urban Sewer and Water District.

The following land parcels are proposed to be included in the Lake Boga sewer district extension:

- Lot 3, PS 308814, 55 Hayes Road, Lake Boga
- Lot 2, PS 534129, 85 Hayes Road, Lake Boga (part of)
- Lot 1, PS 534129, 95 Hayes Road, Lake Boga.

The following land parcels are proposed to be included in the Lake Boga water district extension:

- Lot 2, PS 534129, 85 Hayes Road, Lake Boga (part of)
- Lot 1, PS 534129, 95 Hayes Road, Lake Boga.

Further information can be obtained from the Lower Murray Water office at 73 Beveridge Street, Swan Hill. A copy of the draft plan is also available for inspection at the above-listed address.

Submissions on the proposal are invited and should set out the grounds of any objections to the proposed extension of the Lake Boga Urban Sewer and Water District. Submissions must be received by the Corporation by 11 April 2016, being one month after the publication in the Government Gazette. Submissions will be received at the Corporation's Swan Hill office, 73 Beveridge Street, Swan Hill, or by mail to PO Box 1447, Swan Hill, Victoria 3585.

PHILIP ENDLEY Managing Director



PROPOSED EXTENSION TO THE SWAN HILL URBAN SEWER DISTRICT

In accordance with section 122P of the **Water Act 1989**, Lower Murray Urban and Rural Water Corporation is proposing to extend the Swan Hill Urban Sewer District.

The following land parcels are proposed to be included in the Swan Hill sewer district extension:

- Lot 1, PS 502667, 8 Saleyards Road, Swan Hill
- Lot 8, LP 136329, 7 Bombardieri Lane, Swan Hill
- Lot 7, LP 136329, 57 Bombardieri Lane, Swan Hill (part of)
- Lot 2, LP80343, 5507A Murray Valley Highway, Swan Hill (part of)
- Lot 1, PS 707566, 18 Aerodrome Road, Swan Hill.

Further information can be obtained from the Lower Murray Water office at 73 Beveridge Street, Swan Hill. A copy of the draft plan is also available for inspection at the above-listed address.

Submissions on the proposal are invited and should set out the grounds of any objections to the proposed extension of the Swan Hill Urban Sewer District. Submissions must be received by the Corporation by 11 April 2016, being one month after the publication in the Government Gazette. Submissions will be received at the Corporation's Swan Hill office, 73 Beveridge Street, Swan Hill, or by mail to PO Box 1447, Swan Hill, Victoria 3585.

PHILIP ENDLEY Managing Director

405

AGREEMENT FOR THE MELBOURNE CITY LINK AND AGREEMENT FOR THE EXHIBITION STREET EXTENSION PROJECT

Notice under Schedule 4 of the Agreement for Integrating and Facilitating the Project and the Exhibition Street Extension Project between the Crown in right of the State of Victoria, CityLink Melbourne Limited, Transurban Infrastructure Management Limited and City Link Extension Pty Limited (the 'IFA') (as substituted for (and as if incorporated in lieu of) Schedule 3 of the Agreement for the Melbourne City Link between the Crown in right of the State of Victoria, CityLink Melbourne Limited and Transurban Infrastructure Management Limited (the 'Concession Deed') and Schedule 1 of the Agreement for the Exhibition Street Extension Project between the Crown in right of the State of Victoria and City Link Extension Pty Limited ('the ESEP Deed')).

CityLink Melbourne Limited (ABN 65 070 810 678) (for itself and as agent of City Link Extension Pty Limited (ABN 40 082 058 615)) ('CityLink Melbourne') gives notice of the following Charge Tolls, Maximum Charge Tolls, Day Tolls, Taxi Tolls and Taxi Day Tolls for the Melbourne City Link and the Exhibition Street Extension:

Schedule of Charge Tolls and Maximum Charge Tolls Charge Tolls (\$/vehicle)

Category of Vehicle	Car	Light Commercial	Heavy Commercial	Motor Cycle
Tollable Section		Vehicle	Vehicle	Cycle
Tullamarine Freeway Upgrade, between Moreland Road and Brunswick Road	2.30	3.69	4.39	1.15
Western Link Section 1, between Racecourse Road and Dynon Road	2.30	3.69	4.39	1.15
Western Link Section 2, between Footscray Road and West Gate Freeway	2.89	4.62	5.48	1.45
Domain Tunnel and that part of the Southern Link leading into that Tunnel between the eastern portal of that Tunnel and Punt Road, other than that part of Southern Link Section 1:	2.89	4.62	5.48	1.45
(a) between Punt Road and the exit to Boulton Parade; and				
(b) comprising Boulton Parade				
Burnley Tunnel and that part of the Southern Link leading out of that Tunnel between the eastern portal of that Tunnel and Burnley Street	5.19	8.30	9.86	2.59
Southern Link Section 1, between Burnley Street and Punt Road and including that part of Southern Link Section 1: (a) between Punt Road and the exit to Boulton Parade; and (b) comprising Boulton Parade	2.30	3.69	4.39	1.15
Southern Link Section 5, between Punt Road and Burnley Street other than that part of the Southern Link leading out of the Burnley Tunnel between the eastern portal of that Tunnel and Burnley Street	2.30	3.69	4.39	1.15
Southern Link Section 1, between Glenferrie Road and Burnley Street	2.30	3.69	4.39	1.15
Southern Link Section 5, between Burnley Street and Glenferrie Road	2.30	3.69	4.39	1.15
Exhibition Street Extension	1.45	2.31	2.74	0.72

1	l and Sv	nk Section 1, between Punt wan Street Intersection, other	1.45	2.31	2.74	0.72
(a)	that p	part of Southern Link Section 1:				
	(i)	between Punt Road and the exit to Boulton Parade; and				
	(ii)	comprising Boulton Parade; and				
(b)	leadii betwo	oart of the Southern Link ng into the Domain Tunnel een the eastern portal of that el and Punt Road				
		nk Section 5, between Swan ection and Punt Road	1.45	2.31	2.74	0.72

Notes:

- When travelling on Southern Link Section 1 between Burnley Street and Punt Road and then onto Batman Avenue, the Tollable Sections may be combined for the purposes of levying Tolls.
- 2. When travelling on Southern Link Section 1 and into the Domain Tunnel, the Tollable Sections may be combined for the purposes of levying Tolls.
- 3. A reference in the description of a Tollable Section to a part of the Southern Link between a particular street or road and Burnley Street includes that part of the Southern Link between that particular street or road and where Burnley Street would cross the Southern Link if Burnley Street continued in a straight southerly direction from its southernmost extremity.
- 4. In this table:
 - 'Boulton Parade' includes the off-ramp connecting the rest of the Southern Link to Boulton Parade;
 - 'Burnley Tunnel' means the eastbound tunnel between Sturt Street and Burnley Street;
 - 'Domain Tunnel' means the westbound tunnel between Punt Road and Sturt Street; and
 - 'Swan Street Intersection' means the intersection between Swan Street and Batman Avenue.

Maximum Charge Tolls (\$/vehicle)

Category of Vehicle	Car	Light Commercial Vehicle	Heavy Commercial Vehicle	Motor Cycle
Trips where the passage of the Vehicle on the last Tollable Section comprising the Trip before exiting the Total Link occurs between 6.00 am and 8.00 pm	8.66	11.54	11.54	4.33
Trips where the passage of the Vehicle on the last Tollable Section comprising the Trip before exiting the Total Link occurs between 8.00 pm and 6.00 am	8.66	8.66	8.66	4.33

Day Tolls (\$/vehicle)

Category of Vehicle	Car	Light Commercial Vehicle	Heavy Commercial Vehicle	Motor Cycle
Day Toll	16.69	26.72	31.73	8.32

Taxi Tolls (\$/Taxi)

Trip	Taxi Toll
Trips involving use of any or all of the Tollable Sections which comprise the Western Link* and no other Tollable Sections	5.70
Trips involving use of any or all of the Tollable Sections which comprise the Southern Link** and/or Exhibition Street Extension*** and no other Tollable Sections	5.70
Trips involving use of Tollable Sections which comprise both the Western Link* and either or both of the Southern Link** and the Exhibition Street Extension***	7.90

- * The Western Link comprises the following three Tollable Sections:
 - 1. Tullamarine Freeway Upgrade, between Moreland Road and Brunswick Road.
 - 2. Western Link Section 1, between Racecourse Road and Dynon Road.
 - 3. Western Link Section 2, between Footscray Road and West Gate Freeway.
- ** The Southern Link comprises the following eight Tollable Sections:
 - 1. Domain Tunnel and that part of the Southern Link leading into that Tunnel between the eastern portal of that Tunnel and Punt Road, other than that part of Southern Link Section 1:
 - (a) between Punt Road and the exit to Boulton Parade; and
 - (b) comprising Boulton Parade.
 - 2. Southern Link Section 1, between Burnley Street and Punt Road and including that part of Southern Link Section 1:
 - (a) between Punt Road and the exit to Boulton Parade; and
 - (b) comprising Boulton Parade.
 - 3. Southern Link Section 5, between Punt Road and Burnley Street other than that part of the Southern Link leading out of the Burnley Tunnel between the eastern portal of that Tunnel and Burnley Street.
 - 4. Burnley Tunnel and that part of the Southern Link leading out of that Tunnel between the eastern portal of that Tunnel and Burnley Street.
 - 5. Southern Link Section 1, between Glenferrie Road and Burnley Street.
 - 6. Southern Link Section 5, between Burnley Street and Glenferrie Road.

- 7. Southern Link Section 1, between Punt Road and Swan Street Intersection, other than:
 - (a) that part of Southern Link Section 1:
 - (i) between Punt Road and the exit to Boulton Parade; and
 - (ii) comprising Boulton Parade; and
 - (b) that part of the Southern Link leading into the Domain Tunnel between the eastern portal of that Tunnel and Punt Road.
- 8. Southern Link Section 5, between Swan Street Intersection and Punt Road.
- *** The Exhibition Street Extension comprises the following Tollable Section:
 - Exhibition Street Extension.

Taxi Day Tolls (\$/Taxi)

Taxi	Taxi Day toll
Metropolitan Taxi	16.69
A Taxi not being a Metropolitan Taxi	7.00

CityLink Melbourne intends that each Charge Toll, Maximum Charge Toll, Day Toll, Taxi Toll and Taxi Day Toll specified above will first apply in the quarter ending 30 June 2016.

Capitalised terms in this notice that are defined in:

- (a) the Concession Deed have, subject to paragraph (b), that meaning in this notice;
- (b) the ESEP Deed have that meaning in this notice, but only to the extent that the provision applies to the ESEP Deed,

subject to the provisions of the IFA.

C. M. MURPHY Company Secretary CityLink Melbourne Limited (ABN 65 070 810 678) V. E. VASSALLO Director CityLink Melbourne Limited (ABN 65 070 810 678)

AGREEMENT FOR THE EXHIBITION STREET EXTENSION PROJECT

Notice under Schedule 1 of the Agreement for the Exhibition Street Extension Project between the Crown in right of the State of Victoria and City Link Extension Pty Limited (the 'ESEP Deed').

City Link Extension Pty Limited (ABN 40 082 058 615) ('Clepco') gives notice of the following Charge Tolls for the Exhibition Street Extension:

Charge Tolls (\$/vehicle)

Category of Vehicle Tollable Section	Car	Light Commercial Vehicle	Heavy Commercial Vehicle	Motor Cycle
Exhibition Street Extension	1.45	2.31	2.74	0.72

Clepco intends that these Charge Tolls will first apply in the quarter ending 30 June 2016.

Capitalised terms in this notice that are defined in the ESEP Deed have the same meaning as given by the ESEP Deed.

C. M. MURPHY Company Secretary City Link Extension Pty Limited ABN 40 082 058 615 V. E. VASSALLO Director City Link Extension Pty Limited ABN 40 082 058 615

AGREEMENT FOR THE MELBOURNE CITY LINK

Notice under Schedule 3 of the Agreement for the Melbourne City Link between the Crown in right of the State of Victoria, CityLink Melbourne Limited and Transurban Infrastructure Management Limited (the 'Concession Deed').

CityLink Melbourne Limited (ABN 65 070 810 678) ('CityLink Melbourne') gives notice of the following Charge Tolls, Maximum Charge Tolls, Day Tolls, Taxi Tolls and Taxi Day Tolls for the Melbourne City Link:

Charge Tolls (\$/vehicle)

Category of Vehicle Tollable Section	Car	Light Commercial Vehicle	Heavy Commercial Vehicle	Motor Cycle
Tullamarine Freeway Upgrade, between Moreland Road and Brunswick Road	2.30	3.69	4.39	1.15
Western Link Section 1, between Racecourse Road and Dynon Road	2.30	3.69	4.39	1.15
Western Link Section 2, between Footscray Road and West Gate Freeway	2.89	4.62	5.48	1.45
Domain Tunnel and that part of the Southern Link leading into that Tunnel between the eastern portal of that Tunnel and Punt Road, other than that part of Southern Link Section 1:	2.89	4.62	5.48	1.45
(a) between Punt Road and the exit to Boulton Parade; and				
(b) comprising Boulton Parade				
Burnley Tunnel and that part of the Southern Link leading out of that Tunnel between the eastern portal of that Tunnel and Burnley Street	5.19	8.30	9.86	2.59
Southern Link Section 1, between Burnley Street and Punt Road and including that part of Southern Link Section 1:	2.30	3.69	4.39	1.15
(a) between Punt Road and the exit to Boulton Parade; and				
(b) comprising Boulton Parade				

				1
Southern Link Section 5, between Punt Road and Burnley Street other than that part of the Southern Link leading out of the Burnley Tunnel between the eastern portal of that Tunnel and Burnley Street	2.30	3.69	4.39	1.15
Southern Link Section 1, between Glenferrie Road and Burnley Street	2.30	3.69	4.39	1.15
Southern Link Section 5, between Burnley Street and Glenferrie Road	2.30	3.69	4.39	1.15
Southern Link Section 1, between Punt Road and Swan Street Intersection, other than:	1.45	2.31	2.74	0.72
(a) that part of Southern Link Section 1:				
(i) between Punt Road and the exit to Boulton Parade; and				
(ii) comprising Boulton Parade; and				
(b) that part of the Southern Link leading into the Domain Tunnel between the eastern portal of that Tunnel and Punt Road				
Southern Link Section 5, between Swan Street Intersection and Punt Road	1.45	2.31	2.74	0.72

Notes:

- 1. When travelling on Southern Link Section 1 between Burnley Street and Punt Road and then onto Batman Avenue, the Tollable Sections may be combined for the purposes of levying Tolls.
- 2. When travelling on Southern Link Section 1 and into the Domain Tunnel, the Tollable Sections may be combined for the purposes of levying Tolls.
- 3. A reference in the description of a Tollable Section to a part of the Southern Link between a particular street or road and Burnley Street includes that part of the Southern Link between that particular street or road and where Burnley Street would cross the Southern Link if Burnley Street continued in a straight southerly direction from its southernmost extremity.
- 4. In this table:
 - 'Boulton Parade' includes the off-ramp connecting the rest of the Southern Link to Boulton Parade;
 - 'Burnley Tunnel' means the eastbound tunnel between Sturt Street and Burnley Street;
 - 'Domain Tunnel' means the westbound tunnel between Punt Road and Sturt Street: and
 - 'Swan Street Intersection' means the intersection between Swan Street and Batman Avenue.

Maximum Charge Tolls (\$/vehicle)

414

Category of Vehicle	Car	Light Commercial Vehicle	Heavy Commercial Vehicle	Motor Cycle
Trips where the passage of the Vehicle on the last Tollable Section comprising the Trip before exiting the Link occurs between 6.00 am and 8.00 pm	8.66	11.54	11.54	4.33
Trips where the passage of the Vehicle on the last Tollable Section comprising the Trip before exiting the Link occurs between 8.00 pm and 6.00 am	8.66	8.66	8.66	4.33

Day Tolls (\$/vehicle)

Category of Vehicle	Car	Light Commercial Vehicle	Heavy Commercial Vehicle	Motor Cycle
Day Toll	16.69	26.72	31.73	8.32

Taxi Tolls (\$/Taxi)

Trip	Taxi Toll
Trips involving use of any or all of the Tollable Sections which comprise the Western Link* and no other Tollable Sections	5.70
Trips involving use of any or all of the Tollable Sections which comprise the Southern Link** and no other Tollable Sections	5.70
Trips involving use of Tollable Sections which comprise both the Western Link* and the Southern Link**	7.90

- * The Western Link comprises the following three Tollable Sections:
 - 1. Tullamarine Freeway Upgrade, between Moreland Road and Brunswick Road.
 - 2. Western Link Section 1, between Racecourse Road and Dynon Road.
 - 3. Western Link Section 2, between Footscray Road and West Gate Freeway.
- ** The Southern Link comprises the following eight Tollable Sections:
 - 1. Domain Tunnel and that part of the Southern Link leading into that Tunnel between the eastern portal of that Tunnel and Punt Road, other than that part of Southern Link Section 1:
 - (a) between Punt Road and the exit to Boulton Parade; and
 - (b) comprising Boulton Parade.

- 2. Southern Link Section 1, between Burnley Street and Punt Road and including that part of Southern Link Section 1:
 - (a) between Punt Road and the exit to Boulton Parade; and
 - (b) comprising Boulton Parade.
- 3. Southern Link Section 5, between Punt Road and Burnley Street other than that part of the Southern Link leading out of the Burnley Tunnel between the eastern portal of that Tunnel and Burnley Street.
- 4. Burnley Tunnel and that part of the Southern Link leading out of that Tunnel between the eastern portal of that Tunnel and Burnley Street.
- 5. Southern Link Section 1, between Glenferrie Road and Burnley Street.
- 6. Southern Link Section 5, between Burnley Street and Glenferrie Road.
- 7. Southern Link Section 1, between Punt Road and Swan Street Intersection, other than:
 - (a) that part of Southern Link Section 1:
 - (i) between Punt Road and the exit to Boulton Parade; and
 - (ii) comprising Boulton Parade; and
 - (b) that part of the Southern Link leading into the Domain Tunnel between the eastern portal of that Tunnel and Punt Road.
- 8. Southern Link Section 5, between Swan Street Intersection and Punt Road.

Taxi Day Tolls (\$/Taxi)

Taxi	Taxi Day toll
Metropolitan Taxi	16.69
A Taxi not being a Metropolitan Taxi	7.00

CityLink Melbourne intends that each Charge Toll, Maximum Charge Toll, Day Toll, Taxi Toll and Taxi Day Toll specified above will first apply in the quarter ending 30 June 2016.

Capitalised terms in this notice that are defined in the Concession Deed have the same meaning as given by the Concession Deed.

C. M. MURPHY Company Secretary CityLink Melbourne Limited (ABN 65 070 810 678) V. E. VASSALLO Director CityLink Melbourne Limited (ABN 65 070 810 678)

Melbourne City Link Act 1995

NOTICE UNDER SECTION 71(1)

Under section 71(1)(b) of the **Melbourne City Link Act 1995** ('the Act'), CityLink Melbourne Limited ABN 65 070 810 678 (the relevant corporation in relation to the Link road) hereby fixes tolls which are payable in respect of the use of vehicles (as set out herein) on toll zones on the Link road.

For the purposes of this Notice, the following definitions apply:

Boulton Parade includes the off-ramp connecting the rest of the Link road to Boulton Parade;

Burnley Tunnel means the eastbound tunnel between Sturt Street and Burnley Street;

Bus is a Motor Vehicle having more than 12 seating positions (including that of the driver);

Car is a Motor Vehicle, other than:

- (a) a Motor Cycle;
- (b) a Light Commercial Vehicle;
- (c) a Heavy Commercial Vehicle; or
- (d) a Taxi;

even if such a Motor Vehicle is towing a trailer or caravan;

Domain Tunnel means the westbound tunnel between Punt Road and Sturt Street:

Full Link road is the road included within both the Link road and the Extension road;

Full Link Taxi Trip is a Trip by a Taxi on:

- (a) one or more of the toll zones described in this Notice as toll zones 1, 2 and 3; and
- (b) one or more of the toll zones described in this Notice as toll zones 4, 5, 6, 7, 8, 9, 10 and 11;

Half Link Taxi Trip is a Trip by a Taxi on:

- (a) one or more of the toll zones described in this Notice as toll zones 1, 2 and 3; or
- (b) one or more of the toll zones described in this Notice as toll zones 4, 5, 6, 7, 8, 9, 10 and 11, and no other toll zone;

Heavy Commercial Vehicle or **HCV** is a Motor Vehicle, other than a Taxi, which is:

- (a) a rigid Truck with three or more axles;
- (b) an articulated Truck:
- (c) a Bus; or
- (d) a two-axle rigid Truck having a gross vehicle mass which exceeds 4.5 tonnes;

Light Commercial Vehicle or **LCV** is a Motor Vehicle, other than a Taxi, which is a two-axle rigid Truck having a gross vehicle mass which exceeds 1.5 tonnes, but does not exceed 4.5 tonnes;

Motor Cycle is a two-wheeled Motor Vehicle (and includes such a Motor Vehicle even if it has a trailer, fore car or side car attached) other than a Taxi;

Motor Vehicle is a vehicle which is used or intended to be used on a highway or in a public place and which has its own motive power (other than human or animal power) but does not include:

- (a) a vehicle intended to be used on a railway or tramway; or
- (b) a motorised wheelchair capable of a speed of not more than 10 kilometres per hour which is used solely for the conveyance of an injured or disabled person;

Swan Street Intersection means the intersection between Swan Street and Batman Avenue;

Taxi is, at any particular time, a Motor Vehicle in relation to which a commercial passenger vehicle licence (issued under the **Transport Act 1983**) then subsists, being a licence allowing for the operation of the Motor Vehicle as a Taxi-Cab (within the meaning of the **Transport Act 1983**);

the Agreement has the same meaning as in the Act:

the Integration and Facilitation Agreement has the same meaning as in the Act;

Trip is the passage of a vehicle on one or more toll zones:

- (a) uninterrupted by exit and subsequent re-entry; or
- (b) if so interrupted, the interruption consists only of travel directly between:
 - (i) that part of the Link road between Bulla Road and the West Gate Freeway; and
 - (ii) that part of the Link road between Sturt Street and Glenferrie Road;

Truck is a Motor Vehicle other than a Bus which has a cab-chassis construction and a gross vehicle mass which exceeds 1.5 tonnes; and

vehicle has the same meaning as in the Act.

Under section 71(1)(b) of the Act and in accordance with the Agreement, the tolls listed in Table One are payable in respect of the use of vehicles on toll zones on the Link road, where those vehicles are a Car, a LCV, a HCV or a Motor Cycle:

	Table One					
Toll	Zone	Toll				
		Car	LCV	HCV	Motor Cycle	
1.	That part of the Link road between Moreland Road and Brunswick Road.	\$2.30	\$3.69	\$4.39	\$1.15	
2.	That part of the Link road between Racecourse Road and Dynon Road.	\$2.30	\$3.69	\$4.39	\$1.15	
3.	That part of the Link road between Footscray Road and the West Gate Freeway.	\$2.89	\$4.62	\$5.48	\$1.45	
4.	That part of the Link road being the Domain Tunnel and that part of the Link road leading into that Tunnel between the eastern portal of that Tunnel and Punt Road, other than that part of the Link road – (a) being the eastbound carriageways of the Link road; (b) between Punt Road and the exit to Boulton Parade; and (c) comprising Boulton Parade.	\$2.89	\$4.62	\$5.48	\$1.45	
5.	That part of the Link road being the Burnley Tunnel and that part of the Link road leading out of that Tunnel between the eastern portal of that Tunnel and Burnley Street.	\$5.19	\$8.30	\$9.86	\$2.59	
6.	That part of the Link road being the eastbound carriageways between Punt Road and Burnley Street other than that part of the Link road being the Burnley Tunnel and that part of the Link road leading out of that Tunnel between the eastern portal of that Tunnel and Burnley Street.	\$2.30	\$3.69	\$4.39	\$1.15	

7.	That part of the Link road between Burnley Street and Punt Road and including that part of the Link road –		unt Road and including that part	\$2.30	\$3.69	\$4.39	\$1.15
	(a)	to Bo	een Punt Road and the exit oulton Parade, other than the ound carriageways; and				
	(b)	comp	orising Boulton Parade,				
		other	than:				
		(i)	the eastbound carriageways between Burnley Street and Punt Road; and				
		(ii)	that part of the Link road being the Burnley Tunnel and that part of the Link road leading out of that Tunnel between the eastern portal of that Tunnel and Burnley Street.				
8.	eastb	ound c	the Link road being the arriageways between Burnley Glenferrie Road.	\$2.30	\$3.69	\$4.39	\$1.15
9.	That part of the Link road between Glenferrie Road and Burnley Street, other than the eastbound carriageways.		\$2.30	\$3.69	\$4.39	\$1.15	
10.	eastb	ound c	the Link road being the arriageways between Swan Street and Punt Road, other than –	\$1.45	\$2.31	\$2.74	\$0.72
	(a)		part of the Link road being the ley Tunnel; and				
	(b)		part of the Link road comprising ton Parade.				
11.			the Link road between Punt Road treet Intersection, other than –	\$1.45	\$2.31	\$2.74	\$0.72
	(a)	the ea	astbound carriageways;				
	(b)		part of the Link road being the ley Tunnel;				
	(c)	that p	part of the Link road:				
		(1)	between Punt Road and the exit to Boulton Parade; and				
		(2)	comprising Boulton Parade; and				
	(d)	Dom Link betwe	part of the Link road being the ain Tunnel and that part of the road leading into that Tunnel een the eastern portal of that lel and Punt Road.				

For the avoidance of doubt, a reference in this Notice to the specification of a toll zone by reference to Burnley Street refers to that point on the Link road where Burnley Street would cross the Link road if Burnley Street continued in a straight southerly direction from its southernmost extremity. For the avoidance of doubt, a reference in this Notice to 'eastbound' means in a general easterly direction from the eastern end of the West Gate Freeway towards Glenferrie Road.

Notwithstanding anything to the contrary in Table One, under section 71(1) (b) of the Act and in accordance with the Agreement, the maximum tolls payable in respect of the use of a vehicle on a toll zone on the Link road where that vehicle is a Car, a LCV, a HCV or a Motor Cycle for a Trip are as listed in Table Two:

	Table Two					
Trip Cap			Toll			
		Car	LCV	HCV	Motor Cycle	
1.	Where the passage of the vehicle on the last toll zone comprising the Trip before exiting the Full Link road occurs between 6 am and 8 pm on the same day.	\$8.66	\$11.54	\$11.54	\$4.33	
2.	Where the passage of the vehicle on the last toll zone comprising the Trip before exiting the Full Link road occurs between 8 pm on the one day and 6 am on the next.	\$8.66	\$8.66	\$8.66	\$4.33	

Under section 71(1)(b) of the Act, and in accordance with the Agreement, the tolls listed in Table Three are payable in respect of the use of vehicles on toll zones on the Link road where those vehicles are Taxis:

Table Three		
Taxis	Toll	
Each Half Link Taxi Trip	\$5.70	
Each Full Link Taxi Trip	\$7.90	

For the avoidance of doubt, this Notice does not set Charge Tolls, Maximum Charge Tolls or Taxi Tolls for the purposes of Schedule 3 (the Toll Calculation Schedule) of the Agreement, or Schedule 4 (the Toll Calculation Schedule) of the Integration and Facilitation Agreement.

For the avoidance of doubt, this Notice also:

- (i) revokes or repeals; or, in the alternative
- (ii) amends –

the NOTICE UNDER SECTION 71(1) dated 10 December 2015 and published in the Victoria Government Gazette No. G 50 (2690 to 2694), dated 17 December 2015 ('the Last Notice').

This notice takes effect on 1 April 2016 and for the avoidance of doubt, the Last Notice ceases to have effect when this Notice takes effect, and the revocation, repeal, amendment or ceasing to have effect of the Last Notice shall not:

- (a) revive anything not in force or existing at the time at which the revocation, repeal, amendment or ceasing to have effect becomes operative;
- (b) affect the previous operation of the Last Notice or anything duly done or suffered under the Last Notice;

- (c) affect any right, privilege, obligation or liability acquired, accrued or incurred under the Last Notice:
- (d) affect any penalty, forfeiture or punishment incurred in respect of any offence committed relating (directly or indirectly) to or in respect of the Last Notice; or
- (e) affect any investigation, legal proceeding or remedy in respect of any such right, privilege, obligation, liability, penalty, forfeiture or punishment as is mentioned in paragraphs (c) and (d) –

and any such investigation, legal proceeding or remedy may be instituted, continued or enforced, and any such penalty, forfeiture or punishment may be imposed, as if the Last Notice had not been revoked or repealed or amended or had not expired, lapsed or otherwise ceased to have effect.

For the avoidance of doubt, the revocation, repeal, amendment or ceasing to have effect of the Last Notice does not in any way affect the direct amendments made in or by the Last Notice to, or the operation or effect of those amendments to, any NOTICE UNDER SECTION 71(1) published in the Victoria Government Gazette prior to the publication of the Last Notice.

Dated 3 March 2016

C. M. MURPHY Company Secretary CityLink Melbourne Limited (ABN 65 070 810 678) V. E. VASSALLO Director CityLink Melbourne Limited (ABN 65 070 810 678)

Melbourne City Link Act 1995

NOTICE UNDER SECTION 71(1)

Under section 71(1)(b) of the **Melbourne City Link Act 1995** ('the Act'), City Link Extension Pty Limited ABN 40 082 058 615 (the relevant corporation in relation to the Extension road) hereby fixes tolls which are payable in respect of the use of vehicles (as set out herein) on the toll zone on the Extension road.

For the purposes of this Notice, the following definitions apply:

Bus is a Motor Vehicle having more than 12 seating positions (including that of the driver);

Car is a Motor Vehicle, other than:

- (a) a Motor Cycle;
- (b) a Light Commercial Vehicle;
- (c) a Heavy Commercial Vehicle; or
- (d) a Taxi;

even if such a Motor Vehicle is towing a trailer or caravan;

Heavy Commercial Vehicle or **HCV** is a Motor Vehicle, other than a Taxi, which is:

- (a) a rigid Truck with three or more axles;
- (b) an articulated Truck;
- (c) a Bus; or
- (d) a two-axle rigid Truck having a gross vehicle mass which exceeds 4.5 tonnes;

Light Commercial Vehicle or **LCV** is a Motor Vehicle, other than a Taxi, which is a two-axle rigid Truck having a gross vehicle mass which exceeds 1.5 tonnes, but does not exceed 4.5 tonnes;

Motor Cycle is a two-wheeled Motor Vehicle (and includes such a Motor Vehicle even if it has a trailer, fore car or side car attached) other than a Taxi;

Motor Vehicle is a vehicle which is used or intended to be used on a highway or in a public place and which has its own motive power (other than human or animal power) but does not include:

- (a) a vehicle intended to be used on a railway or tramway; or
- (b) a motorised wheelchair capable of a speed of not more than 10 kilometres per hour which is used solely for the conveyance of an injured or disabled person;

Taxi is, at any particular time, a Motor Vehicle in relation to which a commercial passenger vehicle licence (issued under the **Transport Act 1983**) then subsists, being a licence allowing for the operation of the Motor Vehicle as a Taxi-Cab (within the meaning of the **Transport Act 1983**);

the Extension Agreement has the same meaning as in the Act;

the Integration and Facilitation Agreement has the same meaning as in the Act;

Truck is a Motor Vehicle other than a Bus which has a cab-chassis construction and a gross vehicle mass which exceeds 1.5 tonnes; and

vehicle has the same meaning as in the Act.

Under section 71(1)(b) of the Act and in accordance with the Extension Agreement, the tolls listed in Table One are payable in respect of the use of vehicles on the toll zone on the Extension road, where those vehicles are a Car, a LCV, a HCV or a Motor Cycle:

	Table One				
Toll Zone Toll					
		Motor Cycle			
12.	The Extension road	\$1.45	\$2.31	\$2.74	\$0.72

For the avoidance of doubt, this Notice does not set Charge Tolls for the purposes of Schedule 1 (the Toll Calculation Schedule) of the Extension Agreement, or Schedule 4 (the Toll Calculation Schedule) of the Integration and Facilitation Agreement.

For the avoidance of doubt, this Notice also:

- (i) revokes or repeals; or, in the alternative
- (ii) amends –

the NOTICE UNDER SECTION 71(1) dated 10 December 2015 and published in the Victoria Government Gazette No. G 50 (pages 2695 to 2696), dated 17 December 2015 ('the Last Notice').

This Notice takes effect on 1 April 2016, and for the avoidance of doubt, the Last Notice ceases to have effect when this Notice takes effect, and the revocation, repeal, amendment or ceasing to have effect of the Last Notice shall not:

- (a) revive anything not in force or existing at the time at which the revocation, repeal, amendment or ceasing to have effect becomes operative;
- (b) affect the previous operation of the Last Notice or anything duly done or suffered under the Last Notice;
- (c) affect any right, privilege, obligation or liability acquired, accrued or incurred under the Last Notice;
- (d) affect any penalty, forfeiture or punishment incurred in respect of any offence committed relating (directly or indirectly) to or in respect of the Last Notice; or
- (e) affect any investigation, legal proceeding or remedy in respect of any such right, privilege, obligation, liability, penalty, forfeiture or punishment as is mentioned in paragraphs (c) and (d) –

and any such investigation, legal proceeding or remedy may be instituted, continued or enforced, and any such penalty, forfeiture or punishment may be imposed, as if the Last Notice had not been revoked or repealed or amended or had not expired, lapsed or otherwise ceased to have effect.

For the avoidance of doubt, the revocation, repeal, amendment or ceasing to have effect of the Last Notice does not in any way affect the direct amendments made in or by the Last Notice to, or the operation or effect of those amendments to, any NOTICE UNDER SECTION 71(1) published in the Victoria Government Gazette prior to the publication of the Last Notice.

Dated 3 March 2016

C. M. MURPHY Company Secretary City Link Extension Pty Limited (ABN 40 082 058 615) V. E. VASSALLO Director City Link Extension Pty Limited (ABN 40 082 058 615)

Melbourne City Link Act 1995

NOTICE UNDER SECTION 71(1)

Under section 71(1)(b) of the **Melbourne City Link Act 1995** ('the Act'), CityLink Melbourne Limited ABN 65 070 810 678 (the relevant corporation in relation to the Link road) ('CityLink Melbourne') hereby fixes tolls which are payable in respect of the use of vehicles on toll zones on the Link road where those vehicles are the subject of a CityLink Pass for that use.

For the purposes of this Notice, the following definitions apply:

Bus is a Motor Vehicle having more than 12 seating positions (including that of the driver);

Car is a Motor Vehicle, other than a Motor Cycle, a Light Commercial Vehicle, a Heavy Commercial Vehicle or a Taxi even if such a Motor Vehicle is towing a trailer or caravan;

CityLink Pass is a 24 Hour Pass, a Tulla Pass or a Weekend Pass;

Full Link road is the road included within both the Link road and the Extension road;

Heavy Commercial Vehicle or **HCV** is a Motor Vehicle, other than a Taxi, which is:

- (a) a rigid Truck with three or more axles;
- (b) an articulated Truck;
- (c) a Bus; or
- (d) a two-axle rigid Truck having a gross vehicle mass which exceeds 4.5 tonnes;

Light Commercial Vehicle or **LCV** is a Motor Vehicle, other than a Taxi, which is a two-axle rigid Truck having a gross vehicle mass which exceeds 1.5 tonnes, but does not exceed 4.5 tonnes;

Motor Cycle is a two-wheeled Motor Vehicle (and includes such a Motor Vehicle even if it has a trailer, fore car or side car attached) other than a Taxi;

Motor Vehicle is a vehicle which is used or intended to be used on a highway or in a public place and which has its own motive power (other than human or animal power) but does not include:

- (a) a vehicle intended to be used on a railway or tramway; or
- (b) a motorised wheelchair capable of a speed of not more than 10 kilometres per hour which is used solely for the conveyance of an injured or disabled person;

Taxi is, at any particular time, a Motor Vehicle in relation to which a commercial passenger vehicle licence (issued under the **Transport Act 1983**) then subsists, being a licence allowing for the operation of the Motor Vehicle as a Taxi-Cab (within the meaning of the **Transport Act 1983**);

the Agreement has the same meaning as in the Act;

the Integration and Facilitation Agreement has the same meaning as in the Act;

Trip is the passage of a vehicle on one or more toll zones:

- (a) uninterrupted by exit and subsequent re-entry; or
- (b) if so interrupted, consists only of travel directly between:
 - (i) that part of the Link road between Bulla Road and the West Gate Freeway; and
 - (ii) that part of the Link road between Sturt Street and Glenferrie Road;

Truck is a Motor Vehicle other than a Bus which has a cab-chassis construction and a gross vehicle mass which exceeds 1.5 tonnes;

Tulla Pass is an agreement with CityLink Melbourne for CityLink Melbourne to register a Car, Light Commercial Vehicle or Motor Cycle under Part 4 of the Act for use only on that part of the Link road being the Tullamarine Freeway Upgrade, between Bulla Road and Flemington Road including the toll zone between Moreland Road and Brunswick Road, for a fixed 24 hour period commencing at the time of the first Tulla Trip by that Car, Light Commercial Vehicle or Motor Cycle on a specified day;

Tulla Trip is the passage of a Car, Light Commercial Vehicle or Motor Cycle on that part of the Link road being the toll zone between Moreland Road and Brunswick Road;

24 Hour Pass is an agreement with CityLink Melbourne to register a vehicle (other than a Taxi) under Part 4 of the Act for use of any or all toll zones comprising the Full Link road for a fixed 24 hour period commencing at the time of the first Trip by the vehicle on a specified day;

vehicle has the same meaning as in the Act; and

Weekend Pass is an agreement with CityLink Melbourne to register a Car, Light Commercial Vehicle or Motor Cycle under Part 4 of the Act for use of any or all toll zones comprising the Full Link road for a fixed period commencing at 12.00 pm on the Friday immediately before a specified Saturday and ending at midnight on the Sunday immediately following that specified Saturday. The fact that CityLink Melbourne also registers a Car, Light Commercial Vehicle or Motor Cycle for an additional period at no extra charge does not prevent the agreement from being a Weekend Pass.

Under section 71(1)(b) of the Act and in accordance with the Agreement, the tolls listed in Table One are payable in respect of the use of vehicles on toll zones on the Link road where the vehicle is the subject of a 24 Hour Pass for that use.

Table One						
24 Hour Pass		Toll				
	Car	LCV	HCV	Motor Cycle		
	\$16.69	\$26.72	\$31.73	\$8.32		

Under section 71(1)(b) of the Act and in accordance with the Agreement, the tolls listed in Table Two are payable in respect of the use of vehicles on toll zones on the Link road where the vehicle is the subject of a Weekend Pass for that use.

Table Two						
Weekend Pass		Toll				
	Car	Car LCV Motor Cycle				
	\$16.69	\$26.72	\$8.32			

Under section 71(1)(b) of the Act and in accordance with the Agreement, the tolls listed in Table Three are payable in respect of the use of Cars, Light Commercial Vehicles or Motor Cycles on the toll zone, consisting of that part of the Link road between Moreland Road and Brunswick Road, where the Car, Light Commercial Vehicle or Motor Cycle is the subject of a Tulla Pass for that use.

Table Three					
Tulla Pass	Toll				
	Car	Car LCV Motor Cycle			
	\$5.94	\$9.51	\$2.95		

For the avoidance of doubt, this Notice does not set Charge Tolls or Day Tolls for the purpose of Schedule 3 (the Toll Calculation Schedule) of the Agreement or Schedule 4 (the Toll Calculation Schedule) of the Integration and Facilitation Agreement.

For the avoidance of doubt, this Notice also:

- (i) revokes or repeals; or, in the alternative
- (ii) amends –

the NOTICE UNDER SECTION 71(1) dated 10 December 2015 and published in the Victoria Government Gazette No. G 50 (pages 2697 to 2699), dated 17 December 2015 ('the Last Notice').

This Notice takes effect on 1 April 2016, and for the avoidance of doubt, the Last Notice ceases to have effect when this Notice takes effect, and the revocation, repeal, amendment or ceasing to have effect of the Last Notice shall not:

- revive anything not in force or existing at the time at which the revocation, repeal, amendment or ceasing to have effect becomes operative;
- (b) affect the previous operation of the Last Notice or anything duly done or suffered under the Last Notice;
- (c) affect any right, privilege, obligation or liability acquired, accrued or incurred under the Last Notice:
- (d) affect any penalty, forfeiture or punishment incurred in respect of any offence committed relating (directly or indirectly) to or in respect of the Last Notice; or
- (e) affect any investigation, legal proceeding or remedy in respect of any such right, privilege, obligation, liability, penalty, forfeiture or punishment as is mentioned in paragraphs (c) and (d) –

and any such investigation, legal proceeding or remedy may be instituted, continued or enforced, and any such penalty, forfeiture or punishment may be imposed, as if the Last Notice had not been revoked or repealed or amended or had not expired, lapsed or otherwise ceased to have effect.

For the avoidance of doubt, the revocation, repeal, amendment or ceasing to have effect of the Last Notice does not in any way affect the direct amendments made in or by the Last Notice to, or the operation or effect of those amendments to, any NOTICE UNDER SECTION 71(1) published in the Victoria Government Gazette prior to the publication of the Last Notice.

Dated 3 March 2016

C. M. MURPHY Company Secretary CityLink Melbourne Limited (ABN 65 070 810 678) V. E. VASSALLO Director CityLink Melbourne Limited (ABN 65 070 810 678)

Melbourne City Link Act 1995

NOTICE UNDER SECTION 71(1)

Under section 71(1)(b) of the **Melbourne City Link Act 1995** ('the Act'), City Link Extension Pty Limited ABN 40 082 058 615 (the relevant corporation in relation to the Extension road) hereby fixes tolls which are payable in respect of the use of vehicles on the toll zone on the Extension road where those vehicles are the subject of a CityLink Pass for that use.

For the purposes of this Notice, the following definitions apply:

Bus is a Motor Vehicle having more than 12 seating positions (including that of the driver);

Car is a Motor Vehicle, other than a Motor Cycle, a Light Commercial Vehicle, a Heavy Commercial Vehicle or a Taxi even if such a Motor Vehicle is towing a trailer or caravan;

CityLink is CityLink Melbourne Limited ABN 65 070 810 678, the relevant corporation for the purposes of section 73C of the Act;

CityLink Pass is a 24 Hour Pass or a Weekend Pass;

Full Link road is the road included within both the Link road and the Extension road;

Heavy Commercial Vehicle or HCV is a Motor Vehicle, other than a Taxi, which is:

- (a) a rigid Truck with three or more axles;
- (b) an articulated Truck;
- (c) a Bus; or
- (d) a two-axle rigid Truck having a gross vehicle mass which exceeds 4.5 tonnes;

Light Commercial Vehicle or **LCV** is a Motor Vehicle, other than a Taxi, which is a two-axle rigid Truck having a gross vehicle mass which exceeds 1.5 tonnes, but does not exceed 4.5 tonnes;

Motor Cycle is a two-wheeled Motor Vehicle (and includes such a Motor Vehicle even if it has a trailer, fore car or side car attached) other than a Taxi;

Motor Vehicle is a vehicle which is used or intended to be used on a highway or in a public place and which has its own motive power (other than human or animal power) but does not include:

- (a) a vehicle intended to be used on a railway or tramway; or
- (b) a motorised wheelchair capable of a speed of not more than 10 kilometres per hour which is used solely for the conveyance of an injured or disabled person;

Taxi is, at any particular time, a Motor Vehicle in relation to which a commercial passenger vehicle licence (issued under the **Transport Act 1983**) then subsists, being a licence allowing for the operation of the Motor Vehicle as a Taxi-Cab (within the meaning of the **Transport Act 1983**);

the Extension Agreement has the same meaning as in the Act;

the Integration and Facilitation Agreement has the same meaning as in the Act;

Trip is the passage of a vehicle on one or more toll zones:

- (a) uninterrupted by exit and subsequent re-entry; or
- (b) if so interrupted, consists only of travel directly between:
 - (i) that part of the Link road between Bulla Road and the West Gate Freeway; and
 - (ii) that part of the Link road between Sturt Street and Glenferrie Road;

Truck is a Motor Vehicle other than a Bus which has a cab-chassis construction and a gross vehicle mass which exceeds 1.5 tonnes;

24 Hour Pass is an agreement with CityLink to register a vehicle (other than a Taxi) under Part 4 of the Act for use of any or all toll zones comprising the Full Link road for a fixed 24 hour period commencing at the time of the first Trip by the vehicle on a specified day;

vehicle has the same meaning as in the Act; and

Weekend Pass is an agreement with CityLink to register a Car, Light Commercial Vehicle or Motor Cycle under Part 4 of the Act for use of any or all toll zones comprising the Full Link road for a fixed period commencing at 12.00 pm on the Friday immediately before a specified Saturday and ending at midnight on the Sunday immediately following that specified Saturday. The fact that CityLink also registers that Car, Light Commercial Vehicle or Motor Cycle for an additional period at no extra charge does not prevent the agreement from being a Weekend Pass.

Under section 71(1)(b) of the Act and in accordance with the Extension Agreement, the tolls listed in Table One are payable in respect of the use of vehicles on the toll zone on the Extension road where the vehicle is the subject of a 24 Hour Pass for that use.

Table One					
24 Hour Pass	Toll				
	Car	LCV	HCV	Motor Cycle	
	\$16.69	\$26.72	\$31.73	\$8.32	

Under section 71(1)(b) of the Act and in accordance with the Extension Agreement, the tolls listed in Table Two are payable in respect of the use of vehicles on the toll zone on the Extension road where the vehicle is the subject of a Weekend Pass for that use.

Table Two				
Weekend Pass	Toll			
	Car LCV Motor Cycle			
	\$16.69	\$26.72	\$8.32	

For the avoidance of doubt, this Notice does not set Charge Tolls or Day Tolls for the purpose of Schedule 1 (the Toll Calculation Schedule) of the Extension Agreement or Schedule 4 (the Toll Calculation Schedule) of the Integration and Facilitation Agreement.

For the avoidance of doubt, this Notice also:

- (i) revokes or repeals; or, in the alternative
- (ii) amends –

the NOTICE UNDER SECTION 71(1) dated 10 December 2015 and published in the Victoria Government Gazette No. G 50 (pages 2700 to 2702), dated 17 December 2015 ('the Last Notice').

This Notice takes effect on 1 April 2016, and for the avoidance of doubt, the Last Notice ceases to have effect when this Notice takes effect, and the revocation, repeal, amendment or ceasing to have effect of the Last Notice shall not:

- (a) revive anything not in force or existing at the time at which the revocation, repeal, amendment or ceasing to have effect becomes operative;
- (b) affect the previous operation of the Last Notice or anything duly done or suffered under the Last Notice;
- affect any right, privilege, obligation or liability acquired, accrued or incurred under the Last Notice;
- (d) affect any penalty, forfeiture or punishment incurred in respect of any offence committed relating (directly or indirectly) to or in respect of the Last Notice; or
- (e) affect any investigation, legal proceeding or remedy in respect of any such right, privilege, obligation, liability, penalty, forfeiture or punishment as is mentioned in paragraphs (c) and (d) –

and any such investigation, legal proceeding or remedy may be instituted, continued or enforced, and any such penalty, forfeiture or punishment may be imposed, as if the Last Notice had not been revoked or repealed or amended or had not expired, lapsed or otherwise ceased to have effect.

For the avoidance of doubt, the revocation, repeal, amendment or ceasing to have effect of the Last Notice does not in any way affect the direct amendments made in or by the Last Notice to, or the operation or effect of those amendments to, any NOTICE UNDER SECTION 71(1) published in the Victoria Government Gazette prior to the publication of the Last Notice.

Dated 3 March 2016

C. M. MURPHY Company Secretary City Link Extension Pty Limited (ABN 40 082 058 615) V. E. VASSALLO Director City Link Extension Pty Limited (ABN 40 082 058 615)

BULOKE PLANNING SCHEME

Notice of Approval of Amendment

Amendment C31

The Minister for Planning has approved Amendment C31 to the Buloke Planning Scheme.

The Amendment comes into operation on the date this notice is published in the Government Gazette.

The Amendment corrects errors in the mapping of the Heritage Overlay and in the Schedule to Clause 43.01 (the Heritage Overlay) of the Buloke Planning Scheme.

A copy of the Amendment can be inspected, free of charge, at the Department of Environment, Land, Water and Planning website at www.delwp.vic.gov.au/public-inspection and free of charge, during office hours, at the offices of the Buloke Shire Council, 367 Broadway, Wycheproof.

JOHN GINIVAN
Acting Executive Director
Statutory Planning and Heritage
Department of Environment, Land, Water and Planning

Planning and Environment Act 1987

CASEY PLANNING SCHEME Notice of Approval of Amendment

Amendment C206

The Minister for Planning has approved Amendment C206 to the Casey Planning Scheme.

The Amendment comes into operation on the date this notice is published in the Government Gazette.

The Amendment inserts a new incorporated document titled 'Cranbourne West Development Contributions Plan, August 2014' in the Schedule to Clause 81.01 and amends Schedule 12 of the Development Contributions Plan Overlay to give effect to the new Cranbourne West Development Contributions Plan.

A copy of the Amendment can be inspected, free of charge, at the Department of Environment, Land, Water and Planning website at www.delwp.vic.gov.au/public-inspection and free of charge, during office hours, at the offices of the Casey City Council, Magid Drive, Narre Warren.

GLENELG PLANNING SCHEME Notice of Approval of Amendment Amendment C144

The Minister for Planning has approved Amendment C144 to the Glen Eira Planning Scheme.

The Amendment comes into operation on the date this notice is published in the Government Gazette.

The Amendment deletes the Public Acquisition Overlay from the land at 53 Magnolia Road, Gardenvale, and rezones the land from Neighbourhood Residential Zone to Public Park and Recreation Zone.

A copy of the Amendment can be inspected, free of charge, at the Department of Environment, Land, Water and Planning website at www.delwp.vic.gov.au/public-inspection and free of charge, during office hours, at the offices of the Glen Eira Council, corner Glen Eira and Hawthorn Roads, Caulfield.

JOHN GINIVAN
Acting Executive Director
Statutory Planning and Heritage
Department of Environment, Land, Water and Planning

Planning and Environment Act 1987

GLENELG PLANNING SCHEME Notice of Approval of Amendment Amendment C78

The Minister for Planning has approved Amendment C78 to the Glenelg Planning Scheme.

The Amendment comes into operation on the date this notice is published in the Government Gazette.

The Amendment rezones public land along Wattle Hill Creek and other public reserves at Portland West, Portland North and Bolwarra from Rural Conservation Zone Schedule 2 (RCZ2), to either Public Park and Recreation Zone (PPRZ) or Public Conservation and Resource Zone (PCRZ), to reflect the public ownership and future management purpose of the land.

A copy of the Amendment can be inspected, free of charge, at the Department of Environment, Land, Water and Planning website at www.delwp.vic.gov.au/public-inspection and free of charge, during office hours, at the offices of the Glenelg Shire Council, 71 Cliff Street, Portland.

GREATER GEELONG PLANNING SCHEME

Notice of Approval of Amendment

Amendment C324

The Minister for Planning has approved Amendment C324 to the Greater Geelong Planning Scheme.

The Amendment comes into operation on the date this notice is published in the Government Gazette.

The Amendment rezones land at 357 and 359 Pakington Street, Newtown, from General Residential Zone Schedule 1 to Commercial 1 Zone.

The Minister has granted the following permit under Division Five Part Four of the Act:

Permit No.	Description of Land
1503/2014	357 Pakington Street, Newtown

A copy of the Amendment can be inspected, free of charge, at the Department of Environment, Land, Water and Planning website at www.delwp.vic.gov.au/public-inspection and free of charge, during office hours, at the offices of the Greater Geelong City Council, 100 Brougham Street, Geelong.

JOHN GINIVAN
Acting Executive Director
Statutory Planning and Heritage
Department of Environment, Land, Water and Planning

Planning and Environment Act 1987

GREATER SHEPPARTON PLANNING SCHEME

Notice of Approval of Amendment

Amendment C185

The Minister for Planning has approved Amendment C185 to the Greater Shepparton Planning Scheme.

The Amendment comes into operation on the date this notice is published in the Government Gazette.

The Amendment rezones 225 hectares of land north-east of Tatura generally bounded by Pyke Road, Bayunga Road, Ferguson Road and Dhurringile Road from Farming Zone (Schedule 2) to Rural Living Zone, Low Density Residential Zone, Urban Floodway Zone and Public Park and Recreation Zone; removes the Floodway Overlay; applies the Land Subject to Inundation Overlay and Development Plan Overlay (Schedule 22) to the land.

A copy of the Amendment can be inspected, free of charge, at the Department of Environment, Land, Water and Planning website at www.delwp.vic.gov.au/public-inspection and free of charge, during office hours, at the offices of the Greater Shepparton City Council, 90 Welsford Street, Shepparton.

INDIGO PLANNING SCHEME Notice of Approval of Amendment Amendment C65

The Minister for Planning has approved Amendment C65 to the Indigo Planning Scheme.

The Amendment comes into operation on the date this notice is published in the Government Gazette.

The Amendment amends the Schedule to Clause 43.01 Heritage Overlay to correct errors, omissions and anomalies, to include information to improve accessibility and clarify the location of places included in the Heritage Overlay.

A copy of the Amendment can be inspected, free of charge, at the Department of Environment, Land, Water and Planning website at www.delwp.vic.gov.au/public-inspection and free of charge, during office hours, at the offices of the Indigo Shire Council, 101 Ford Street, Beechworth.

JOHN GINIVAN
Acting Executive Director
Statutory Planning and Heritage
Department of Environment, Land, Water and Planning

Planning and Environment Act 1987

KINGSTON PLANNING SCHEME Notice of Approval of Amendment Amendment C128

The Minister for Planning has approved Amendment C128 to the Kingston Planning Scheme.

The Amendment comes into operation on the date this notice is published in the Government Gazette.

The Amendment introduces a new Schedule 22 to the Design and Development Overlay to the Kingston Planning Scheme providing design and development controls to the Mentone Junction.

A copy of the Amendment can be inspected, free of charge, at the Department of Environment, Land, Water and Planning website at www.delwp.vic.gov.au/public-inspection and free of charge, during office hours, at the offices of the City of Kingston, 1230 Nepean Highway, Cheltenham.

MELBOURNE PLANNING SCHEME

Notice of Approval of Amendment

Amendment C286

The Minister for Planning has approved Amendment C286 to the Melbourne Planning Scheme.

The Amendment comes into operation on the date this notice is published in the Government Gazette.

The Amendment inserts an exemption for minor buildings and works in the provisions for DDO10, and clarifies that applications made prior to the introduction of the interim built form controls (Melbourne C262) are subject to the provisions of the scheme as of the day before the gazette of Amendment C262.

A copy of the Amendment can be inspected, free of charge, at the Department of Environment, Land, Water and Planning website at www.delwp.vic.gov.au/public-inspection and free of charge, during office hours, at the offices of the Melbourne City Council, Melbourne Town Hall, Swanston Street, Melbourne.

JOHN GINIVAN
Acting Executive Director
Statutory Planning and Heritage
Department of Environment, Land, Water and Planning

Planning and Environment Act 1987

MORNINGTON PENINSULA PLANNING SCHEME

Notice of Approval of Amendment Amendment C188 Part 2

The Minister for Planning has approved Amendment C188 Part 2 to the Mornington Peninsula Planning Scheme.

The Amendment comes into operation on the date this notice is published in the Government Gazette.

The Amendment:

- inserts a new Environmental Significance Overlay Schedule 30 (ESO30) and applies it to part of the Tootgarook Wetland area in Boneo and Rosebud West, and deletes Environmental Significance Overlay Schedule 24 from the area affected by ESO30;
- inserts a new Design and Development Overlay Schedule 23 and applies it to part of Bittern;
 and
- applies the Vegetation Protection Overlay Schedule 1 to part of Bittern.

A copy of the Amendment can be inspected, free of charge, at the Department of Environment, Land, Water and Planning website at www.delwp.vic.gov.au/public-inspection and free of charge, during office hours, at the offices of the Mornington Peninsula Shire Council, 21 Marine Parade, Hastings; 2 Queen Street, Mornington, and 90 Besgrove Street, Rosebud.

WHITEHORSE PLANNING SCHEME

Notice of Approval of Amendment Amendment C155

The Minister for Planning has approved Amendment C155 to the Whitehorse Planning Scheme.

The Amendment comes into operation on the date this notice is published in the Government Gazette.

The Amendment rezones the land at 56 and 58–74 Station Street, Nunawading, to Mixed Use and Residential Growth Zones and applies a Development Plan Overlay and Environmental Audit Overlay to the site.

A copy of the Amendment can be inspected, free of charge, at the Department of Environment, Land, Water and Planning website at www.delwp.vic.gov.au/public-inspection and free of charge, during office hours, at the offices of the Whitehorse City Council, 379–397 Whitehorse Road, Nunawading, Victoria.

JOHN GINIVAN
Acting Executive Director
Statutory Planning and Heritage
Department of Environment, Land, Water and Planning

Planning and Environment Act 1987

YARRA PLANNING SCHEME Notice of Approval of Amendment Amendment C196

The Minister for Planning has approved Amendment C196 to the Yarra Planning Scheme.

The Amendment comes into operation on the date this notice is published in the Government Gazette.

The Amendment introduces interim heritage controls to 10 Smith Street, Richmond, until 31 May 2016.

A copy of the Amendment can be inspected, free of charge, at the Department of Environment, Land, Water and Planning website at www.delwp.vic.gov.au/public-inspection and free of charge, during office hours, at the offices of the Yarra City Council, Richmond Town Hall, 333 Bridge Road, Richmond, Victoria.

Victoria Government Gazette

YARRA RANGES PLANNING SCHEME

Notice of Approval of Amendment Amendment C138

The Minister for Planning has approved Amendment C138 to the Yarra Ranges Planning

The Amendment comes into operation on the date this notice is published in the Government Gazette.

The Amendment amends the incorporated document in the Schedule to Clause 52.03 and the Schedule to Clause 81.01 to enable a planning permit to be issued to allow the existing building to be used for a take-away food premises on land at 2876 Warburton Highway, Wesburn.

A copy of the Amendment can be inspected, free of charge, at the Department of Environment, Land, Water and Planning website at www.delwp.vic.gov.au/public-inspection and free of charge, during office hours, at the offices of the Yarra Ranges Shire Council, 15 Anderson Street, Lilydale.

JOHN GINIVAN

Acting Executive Director Statutory Planning and Heritage Department of Environment, Land, Water and Planning

Planning and Environment Act 1987

YARRA RANGES PLANNING SCHEME

Notice of Approval of Amendment

Amendment C151

The Minister for Planning has approved Amendment C151 to the Yarra Ranges Planning Scheme.

The Amendment comes into operation on the date this notice is published in the Government Gazette.

The Amendment updates the Schedule to the Erosion Management Overlay (EMO) by revising the permit exemptions and some information requirements and by removing redundant transitional arrangements.

A copy of the Amendment can be inspected, free of charge, at the Department of Environment, Land, Water and Planning website at www.delwp.vic.gov.au/public-inspection and free of charge, during office hours, at the offices of the Yarra Ranges Shire Council, 15 Anderson Street, Lilydale.

JOHN GINIVAN

ORDERS IN COUNCIL

Cemeteries and Crematoria Act 2003

ORDER TO INCLUDE ADDITIONAL RESERVED CROWN LAND INTO THE KINGLAKE RANGES CEMETERY

Order in Council

The Governor in Council under section 4(4)(b) of the **Cemeteries and Crematoria Act 2003** orders that the land known as Crown Allotment 2023, Parish of Kinglake, be included in the Kinglake Ranges Cemetery.

This Order comes into effect on the date it is published in the Government Gazette.

Dated 8 March 2016 Responsible Minister: HON JILL HENNESSY MP Minister for Health

> ANDREW ROBINSON Clerk of the Executive Council

This page was left blank intentionally

SUBORDINATE LEGISLATION ACT 1994 NOTICE THAT STATUTORY RULES ARE OBTAINABLE

Notice is hereby given under section 17(3) of the **Subordinate Legislation Act 1994** that the following Statutory Rules were first obtainable from SAI Global Bookshop, 85 Buckhurst Street, South Melbourne, on the date specified:

8. Statutory Rule: Fisheries (Fees,

Royalties and Levies) Amendment Regulations 2016

Authorising Act: Fisheries Act 1995

Date first obtainable: 8 March 2016

Code B

9. Statutory Rule: Working with

Children

Regulations 2016

Authorising Act: Working with

Children Act 2005

Date first obtainable: 8 March 2016

Code A

PRICING FOR SPECIAL GAZETTE, PERIODICAL GAZETTE AND **VICTORIAN LEGISLATION**

Retail price varies according to the number of pages in each Victoria Government Special Gazette, Victoria Government Periodical Gazette and Victorian legislation. The table below sets out the prices that apply.

Price Code	No. of Pages (Including cover and blank pages)	Price*
A	1–16	\$4.00
В	17–32	\$6.00
С	33–48	\$8.20
D	49–96	\$12.90
Е	97–144	\$16.60
F	145–192	\$19.70
G	193–240	\$22.70
Н	241–288	\$24.10
I	289–352	\$27.20
J	353–416	\$31.70
K	417–480	\$36.20
L	481–544	\$42.20
M	545–608	\$48.25
N	609–672	\$53.35
О	673–736	\$60.30
P	737–820	\$66.45
#Q	821–886	\$72.25
#R	887–950	\$77.05
#S	951–1016	\$82.30
#T	1017–1080	\$87.40
#U	1081–1146	\$92.65
#V	1147–1210	\$98.10
#W	1211–1276	\$103.20
#X	1277–1340	\$108.80
#Y	1341–1406	\$113.70

Victoria Government Gazette

Price Code	No. of Pages (Including cover and blank pages)	Price*
#Z	1407–1470	\$119.05
#ZA	1471–1536	\$124.70
#ZB	1537–1610	\$129.45
#ZC	1611–1666	\$134.90
#ZD	1667–1730	\$140.00
#ZE	1731–1796	\$145.65
#ZF	1797–1860	\$150.90
#ZG	1861–1926	\$155.85
#ZH	1927–1990	\$161.50
#ZI	1991–2056	\$166.60

^{*} All prices include GST

[#] Printed as two volumes

The Victoria Government Gazette is published by Blue Star Print with the authority of the Government Printer for the State of Victoria

© State of Victoria 2016

This publication is copyright. No part may be reproduced by any process except in accordance with the provisions of the Copyright Act.

Address all enquiries to the Government Printer for the State of Victoria
Level 2, 1 Macarthur Street
Melbourne 3002
Victoria Australia

How To Order			
	Retail & Mail Sales	Victoria Government Gazette Level 5, 460 Bourke Street Melbourne 3000	
		PO Box 1957 Melbourne 3001	
		DX 106 Melbourne	
	Telephone	(03) 8523 4601	
FAX	Fax	(03) 9600 0478	
	email	gazette@bluestargroup.com.au	

Recommended Retail Price \$2.10 (includes GST)