

Victoria Government Gazette

No. S 48 Wednesday 9 March 2016 By Authority of Victorian Government Printer

Fisheries Act 1995

FISHERIES NOTICE 2016

I, Travis Dowling, Executive Director Regulation and Compliance (Fisheries), as delegate of the Minister for Agriculture and having undertaken consultation in accordance with section 3A of the **Fisheries Act 1995** (the Act), make the following Fisheries Notice under sections 67 and 152 of the Act:

Dated 7 March 2016

TRAVIS DOWLING

Executive Director Regulation and Compliance (Fisheries)

FISHERIES (CENTRAL ABALONE ZONE – PHILLIP ISLAND, CAPE LIPTRAP AND PROM EASTSIDE CLOSURE) NOTICE 2016

1. Title

This Notice may be cited as the Fisheries (Central Abalone Zone – Phillip Island, Cape Liptrap and Prom Eastside Closure) Notice 2016.

2. Objectives

The objective of this Notice is to address sustainability concerns for Victorian Central Abalone Zone abalone stocks and related management issues by closing specified marine waters to commercial abalone harvest.

3. Authorising provision

This Notice is made under sections 67 and 152 of the Act.

4. Commencement

This Notice comes into operation on the day it is published in the Victoria Government Gazette.

5. Definitions

In this Fisheries Notice -

'abalone' means blacklip and greenlip abalone and includes all other species, forms, races and hybrids of abalone.

'closed waters' means the marine waters identified in clause 6 (Table 1) and on the map in Schedule 1 of this Fisheries Notice, seaward for a distance of three nautical miles.

6. Closed waters

For the purposes of section 67 of the Act,

- (a) the taking of abalone from closed waters by the holder of a commercial fishery access licence, or a person acting under the licence, is prohibited.
- (b) the possession of abalone in, on or next to closed waters by the holder of a commercial fishery access licence, or a person acting under the licence, is prohibited, unless under way and travelling by the most direct route to reach a point of landing or specified open waters for the purpose of commercial abalone diving.

Notes: Failure to comply with this prohibition is an offence under section 67 of the **Fisheries Act 1995**. A maximum penalty of 100 penalty units and/or six months imprisonment applies.

Closed waters are the marine waters between the points shown on this table and on the maps in Schedule 1 of this Fisheries Notice.

Closed Waters	Latitude and Longitude	
Phillip Island spatial management unit that includes:	Map 1: Coordinates bordering Phillip Island spatial management unit	
a. Reef Code 14.01 Ventnor – Flynns	1. 38°27′55″S 145°09′55″E	
b. Reef Code 14.02 Cat Bay	2. 38°27′38″S 145°09′39″E	
c. Reef Code 14.03 Seal Rocks	3. 38°31′11″S 145°06′19″E	
d. Reef Code 14.04 Penguin Reserve	4. 38°32′33″S 145°06′38″E	
e. Reef Code 14.05 Summerlands – Berry	5. 38°33′55″S 145°23′03″E	
f. Reef Code 14.06 Pyramid Rock West	6. 38°31′27″S 145°21′06″E	
g. Reef Code 14.07 Pyramid Rock East	7. 38°31′06″S 145°21′50″E	
h. Reef Code 14.08 Sunderland Bay	8. 38°31′00″S 145°21′42″E	
i. Reef Code 14.09 Cape Woolamai West		
j. Reef Code 14.10 Cape Woolamai East		
k. Reef Code 14.11 Summerlands		
Cape Liptrap spatial management unit that includes:	Map 2: Coordinates bordering Cape Liptrap spatial management unit	
a. Reef code 16.01 Venus Bay	1. 38°38′33″S 145°43′43″E	
b. Reef Code 16.02 Morgans Beach	2. 38°41′43″S 145°43′43″E	
c. Reef Code 16.03 Cape Liptrap West	3. 38°53′14″S 146°02′24″E	
d. Reef Code 16.04 Cape Liptrap East	4. 38°48′41″S 146°02′24″E	
e. Reef Code 16.05 Walkerville		
f. Reef Code 16.06 Waratah Reef		
Prom Eastside spatial management unit that includes:	Map 3: Coordinates bordering Prom Eastside spatial management unit	
1. Reef Code 18.03 Refuge Cove	1. 39°03′59″S 146°28′43″E	
m. Reef Code 18.04 Five Mile Beach	2. 38°04′02″S 146°28′41″E	
n. Reef Code 18.05 Monkey Point	3. 38°57′34″S 146°36′36″E	
o. Reef Code 18.06 Rabbit Island & Rock	4. 38°53′29″S 146°36′36″E	
p. Reef Code 18.07 Three Mile Beach	5. 38°53′29″S 146°44′43″E	
q. Reef Code 18.09 Ninety Mile Beach	6. 38°54′12″S 146°44′43″E	
	7. 37°55′45″S 148°00′04″E	
	8. 37°52′52″S 148°00′04″E	

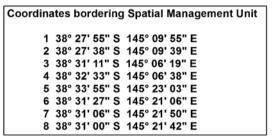
7. Revocation

Unless sooner revoked, this Notice will be revoked on 31 March 2016.

Victoria Government Gazette S 48 9 March 2016

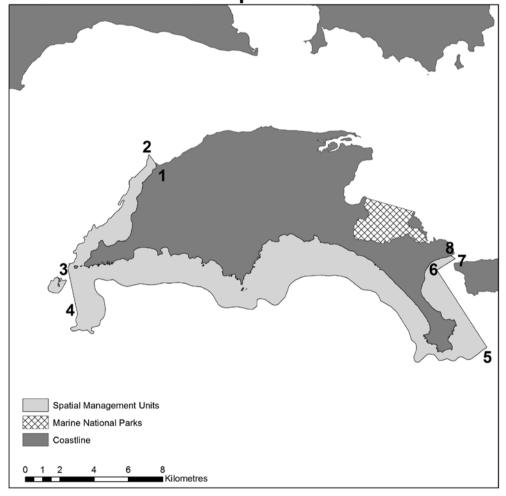
Schedule 1
Map 1: Phillip Island Spatial Management Unit





3

Phillip Island



Projections: Main Map - UTM Zone 55 (Southern Hemisphere), Overview Map - Mercator Coordinate system: WGS 1984 Version 1, March 2016

Schedule 1 Map 2: Cape Liptrap Spatial Management Unit



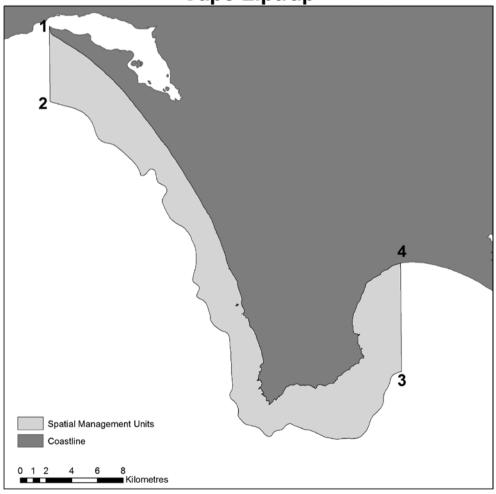
Coordinates bordering Spatial Management Unit

1 38° 38' 33" S 145° 43' 43" E

2 38° 41' 43" S 145° 43' 43" E

3 38° 53' 14" \$ 146° 02' 24" E 4 38° 48' 41" \$ 146° 02' 24" E


Cape Liptrap



Projections: Main Map - UTM Zone 55 (Southern Hemisphere), Overview Map - Mercator Coordinate system: WGS 1984 Version 1, March 2016

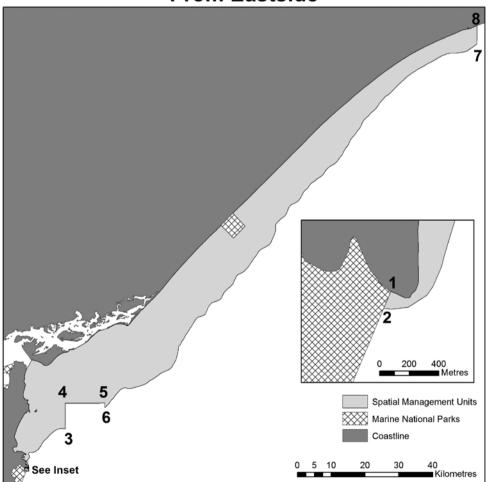
Schedule 1
Map 3: Prom Eastside Spatial Management Unit





5

Prom Eastside



Projections: Main Map and Inset - UTM Zone 55 (Southern Hemisphere), Overview Map - Mercator Coordinate system: WGS 1984 Version 1, March 2016

This page was left blank intentionally

This page was left blank intentionally

bluestar * PRINT

The Victoria Government Gazette is published by Blue Star Print with the authority of the Government Printer for the State of Victoria

© State of Victoria 2016

This publication is copyright. No part may be reproduced by any process except in accordance with the provisions of the Copyright Act.

Address all enquiries to the Government Printer for the State of Victoria
Level 2, 1 Macarthur Street
Melbourne 3002
Victoria Australia

How To Order		
	Retail & Mail Sales	Victoria Government Gazette Level 5, 460 Bourke Street Melbourne 3000
		PO Box 1957 Melbourne 3001
		DX 106 Melbourne
	Telephone	(03) 8523 4601
FAX	Fax	(03) 9600 0478
	email	gazette@bluestargroup.com.au