

# Victoria Government Gazette

No. S 80 Friday 1 April 2016

By Authority of Victorian Government Printer

### Road Management Act 2004 ROAD DECLARATIONS

VicRoads, pursuant to sections 11 and 14 of the **Road Management Act 2004**, upon publication of this notice declares or revokes the roads described in Schedule A and on the plans attached. VicRoads also authorises the access points described in Schedule B and on the plans attached.

The effects of these Road Declarations on road names are described in Table 1.

#### **SCHEDULE A**

#### **FREEWAY**

a) Those parts of Goulburn Valley Freeway identified by hatching on the plans numbered GP22844, GP21776, GP21846, GP21848, GP21850, GP21852, GP21855, GP21858, GP22847 and GP21742 are declared or revoked as described in the legend in the said plans.

#### ARTERIAL ROAD

- b) Those parts of Avenel-Nagambie Road identified by hatching on the plan numbered GP22845 are declared as described in the legend in the said plan.
- c) Those parts of Nagambie Main Road identified by hatching or heavy solid line on the plans numbered GP22845, GP336AR and GP22847A are declared or renamed as described in the legend in the said plans.

#### MUNICIPAL ROAD

- d) Those parts of Mitchellstown Road, Newnhams Road, Tabilk–Monea Road, Habel Road, Plain Road and Nagambie–Locksley Road identified by hatching on the plans numbered GP22844A and GP22846 are declared as described in the legend in the said plans.
- e) Those parts of Hayshed Road, Kirwans Bridge Road, Peppercorn Road and Grimwade Road identified by hatching on the plans numbered GP22847B and GP21742A are declared as described in the legend in the said plans.

#### SCHEDULE B

Plan No. (Identifier)	Purpose of Access Point	Authorised Users
GP21848 (AA41)	Private Stock Movement Access Point	Parcel 125 on SP21848A Only
GP21848 (AA42)	Private Stock Movement Access Point	Parcel 126 on SP21848A Only
GP21848 (AA1)	Public Stock Movement Access Point	Public Access – Stock Movement Only
GP21848 (AA2)	Public Stock Movement Access Point	Public Access – Stock Movement Only
GP21852 (AA31)	Private Stock Movement Access Point	Parcel 203 on SP21852A Only
GP21852 (AA32)	Private Stock Movement Access Point	Parcel 204 on SP21852A Only
GP21852 (AA20)	Emergency Services Access Point	Emergency Services Only
GP21852 (AA21)	Emergency Services Access Point	Emergency Services Only

The access points are authorised for the time being only and VicRoads may withdraw the authorisation at any time it so desires.

#### TABLE 1

## **EFFECTS ON ROAD NAMES**

- 1. Names in Column 2 are existing Vicmap Address names, which are unaffected by this notice.
- 2. Names in Column 1 are for VicRoads administrative purposes only and are independent of names in Column 2.
- 3. Names in Column 2 may not apply to the whole length of the road and are for general information only.

## **FREEWAY**

GP Number	VicRoads Administrative Road Name Column 1	Vicmap Address Road Name (for property addressing purposes) Column 2
GP22844 GP21776 GP21846	Goulburn Valley Freeway	Not Applicable
GP21848 GP21850 GP21852		
GP21855 GP21858 GP22847 GP21742		

#### ARTERIAL ROAD

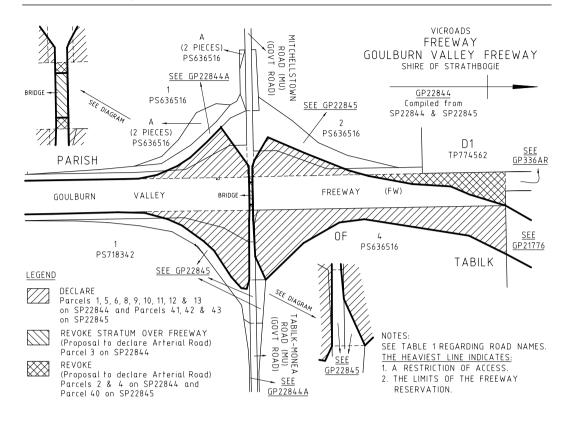
GP Number	VicRoads Administrative Road Name Column 1	Vicmap Address Road Name (for property addressing purposes) Column 2
GP22845	Avenel-Nagambie Road	Avenel–Nagambie Road
	Nagambie Main Road	Tabilk–Monea Road Mitchellstown Road Odwyer Road
	Note: Former administrative name (Avenel–Nagambie Road) ceases where revoked	·
GP336AR GP22847A	Nagambie Main Road	Odwyer Road High Street Grimwade Road
	Note: Former administrative name (Goulburn Valley Highway) ceases where revoked	

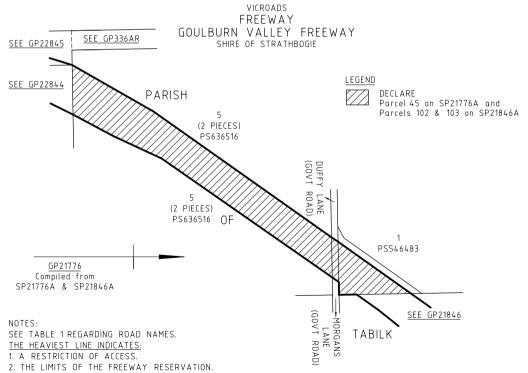
S 80

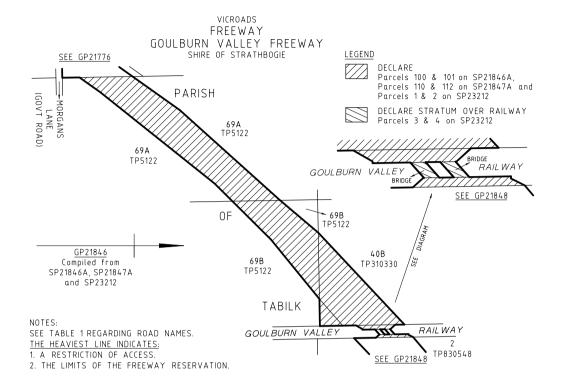
## MUNICIPAL ROAD

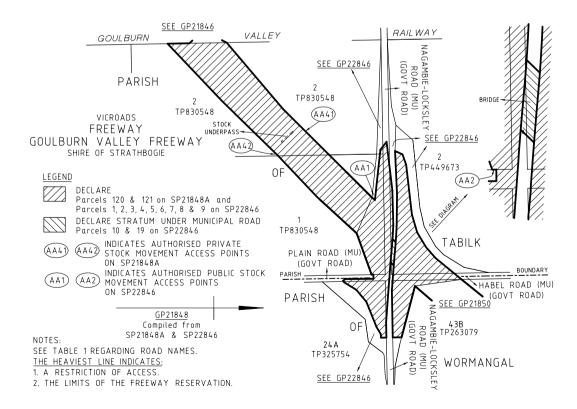
GP Number	VicRoads Administrative Road Name Column 1	Vicmap Address Road Name (for property addressing purposes) Column 2
GP22844A	Not applicable	Newnhams Road
GP22846	Not applicable	Habel Road Plain Road Nagambie–Locksley Road
GP22847B	Not applicable	Hayshed Road
GP21742A	Not applicable	Peppercorn Road

S 80

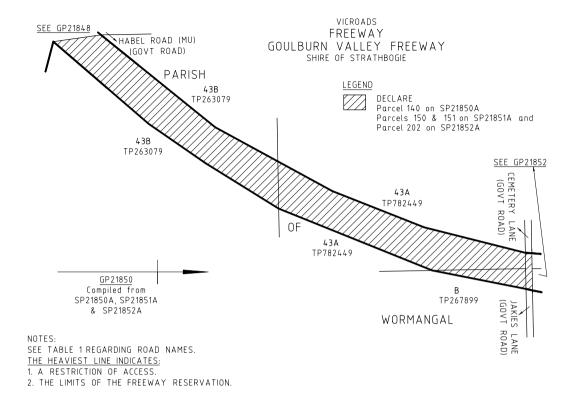


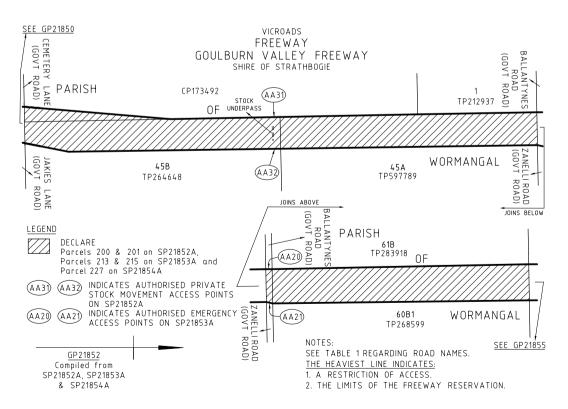






S 80

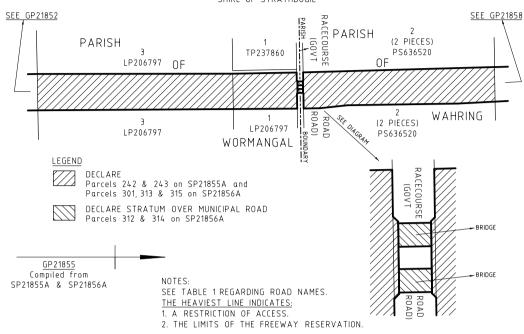


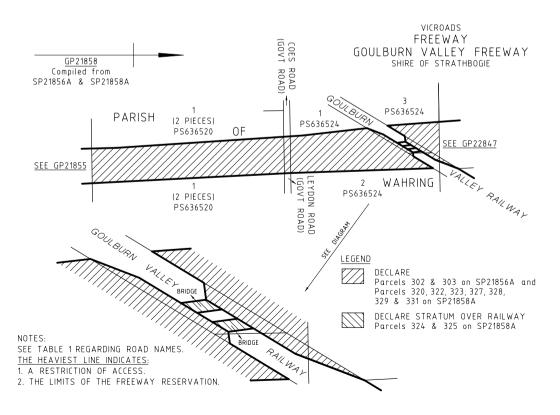


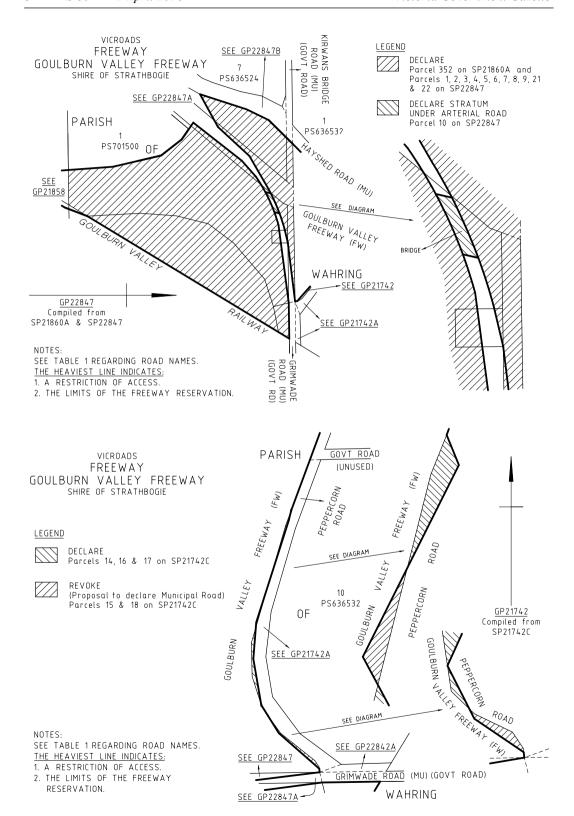
Victoria Government Gazette S 80 1 April 2016

7

#### VICROADS FREEWAY GOULBURN VALLEY FREEWAY SHIRF OF STRATHBOOJF

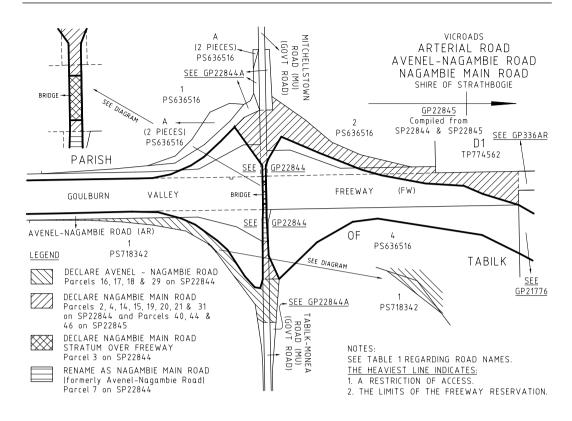


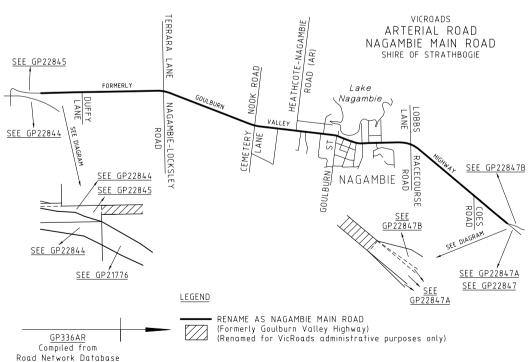




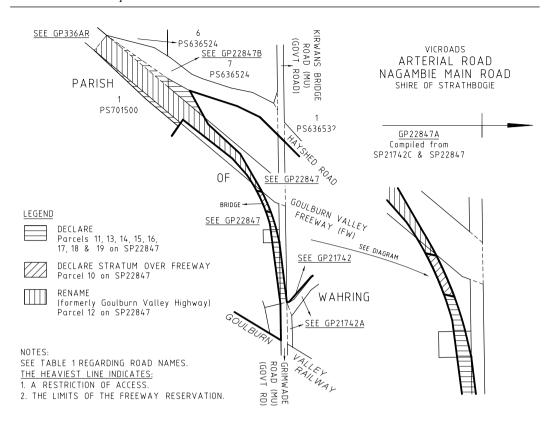
Victoria Government Gazette S 80 1 April 2016

9

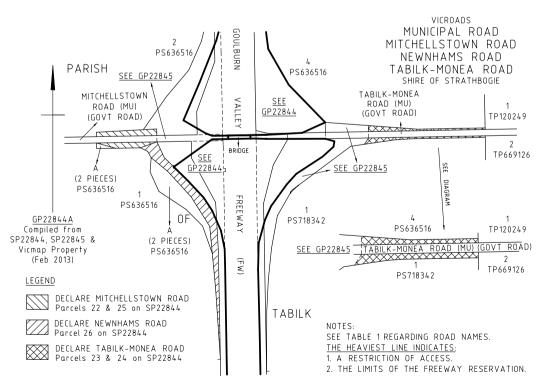


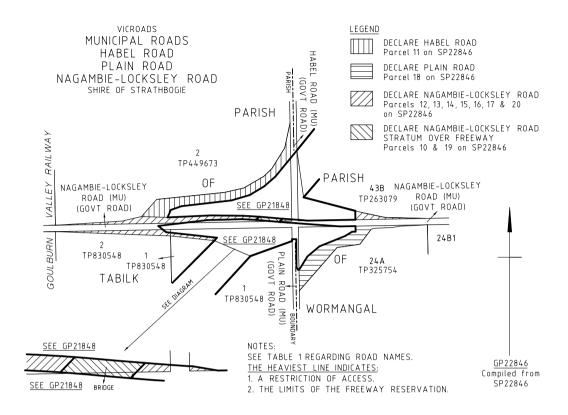


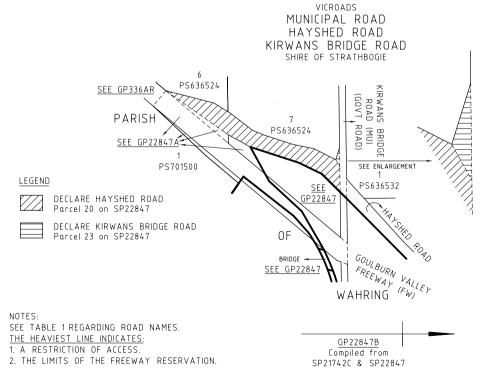
(August 2013)

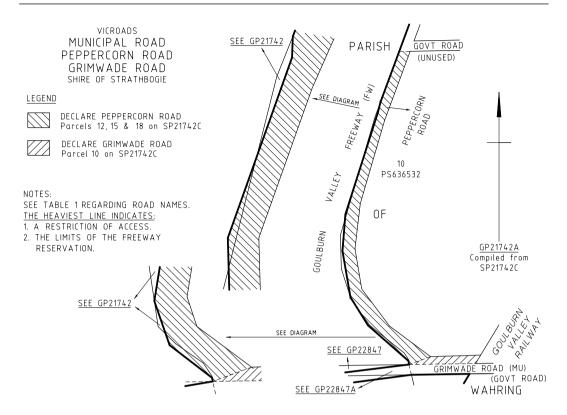


Victoria Government Gazette









Dated 24 March 2016

PETER TODD Chief Operating Officer VicRoads

Victoria Government Gazette

This page was left blank intentionally

This page was left blank intentionally

This page was left blank intentionally

## **bluestar**\*\*\*PRINT

The Victoria Government Gazette is published by Blue Star Print with the authority of the Government Printer for the State of Victoria

© State of Victoria 2016

This publication is copyright. No part may be reproduced by any process except in accordance with the provisions of the Copyright Act.

Address all enquiries to the Government Printer for the State of Victoria
Level 2, 1 Macarthur Street
Melbourne 3002
Victoria Australia

How To Order			
	Retail & Mail Sales	Victoria Government Gazette Level 5, 460 Bourke Street Melbourne 3000	
		PO Box 1957 Melbourne 3001	
		DX 106 Melbourne	
	Telephone	(03) 8523 4601	
FAX	Fax	(03) 9600 0478	
	email	gazette@bluestargroup.com.au	