

Victoria Government Gazette

By Authority of Victorian Government Printer

No. G 14 Thursday 7 April 2016

www.gazette.vic.gov.au

TABLE	OF F	PROVISIONS	
Private Advertisements Corporations Act 2001 – High Country Library Corporation Notice of Appointment of Liquidation	576	Sales by the Sheriff June Marie Vaughan Government and Outer Budget Sector	579
Dissolution of Partnership		Agencies Notices	580
Carly Pountney and Amanda Moore – The Creative Journal Carly Pountney and Elizabeth Rennie -		Orders in Council Major Transport Projects Facilitation; Valuation of Land	611
Petite Collective Regional Deals	576576	Obtainables	614
Estates of Deceased Persons			
Beaumaris Law	576		
Donald & Ryan Lawyers	576		
E.P. Johnson & Davies	576		
Hicks Oakley Chessell Williams	576		
Hunt & Hunt	577		
John Burgess & Co.	577		
MCL Legal	577		
O'Halloran Davis	577		
Parke Lawyers	578		
Pietrzak Solicitors	578		
SLM Law	578		
Sandhurst Trustees Limited	578		
Stidston Warren Lawyers	578		
Van Lierop Lawyers	579		
Verhoeven & Curtain Solicitors	579		

Advertisers Please Note

As from 7 April 2016

The last Special Gazette was No. 86 dated 5 April 2016. The last Periodical Gazette was No. 1 dated 27 May 2015.

How To Submit Copy

- See our webpage www.gazette.vic.gov.au
- or contact our office on 8523 4601 between 8.30 am and 5.30 pm Monday to Friday

PUBLICATION OF THE VICTORIA GOVERNMENT GAZETTE (General) ANZAC DAY WEEK 2016 (Monday 25 April 2016)

Please Note Deadlines for General Gazette G17/16:

The Victoria Government Gazette (General) for ANZAC week (G17/16) will be published on **Thursday 28 April 2016**.

Copy deadlines:

Private Advertisements

9.30 am on Friday 22 April 2016

Government and Outer

Budget Sector Agencies Notices

9.30 am on Tuesday 26 April 2016

Office Hours:

The Victoria Government Gazette Office is open during normal office hours over the holiday period, i.e. 8.30 am to 5.30 pm Monday to Friday, excluding public holidays.

Where urgent gazettal is required after hours, arrangements should be made with the Government Gazette Officer on 0419 327 321.

JENNY NOAKES Government Gazette Officer

PRIVATE ADVERTISEMENTS

NOTICE OF APPOINTMENT AS LIOUIDATOR HIGH COUNTRY LIBRARY CORPORATION ABN 15 078 014 065

Corporations Act 2001

Section 491(2)(b) Regulation 5.5.01

Notice is given that at a general meeting of the members of the corporation held on 21 March 2016, it was resolved that the corporation be wound up and that Gary Stephen Fettes be appointed as liquidator.

G. S. FETTES. liquidator

RODGERS REIDY,

Level 3, 326 William Street, Melbourne, Victoria 3000.

Phone: (03) 9670 8700, Fax: (03) 9642 0525.

DISSOLUTION OF PARTNERSHIP

Notice is hereby given that the partnership between Carly Pountney and Amanda Moore, carrying on the creative blog known as The Creative Journal, has been dissolved with effect from 24 March 2016.

DISSOLUTION OF PARTNERSHIP

Notice is hereby given that the partnership between Carly Pountney and Elizabeth Rennie, which traded under the name Petite Collective. has been dissolved with effect from 15 March 2015.

DISSOLUTION OF PARTNERSHIP

Notice is hereby given that the partnership between Cathleen Megan McGrath and Katherine Elizabeth Hopkins, which traded under the name of Regional Deals, has been dissolved with effect from 3 April 2016. Any enquiries can be directed to katherine@ regionaldeals.com.au

Estate COLIN ALEXANDER WALKER. late of Rose Hill Aged Care, 12 Maxflo Court, Highett, Victoria, retired industrial chemist, deceased.

Creditors, next-of-kin and others having claims in respect of the estate of the deceased. who died on 25 September 2015, are required by the executor, Carol Frances Walker, to send particulars, care of the solicitors below, within two months from the publication hereof, after which date the executor may convey or distribute the assets, having regard only to the claims of which she then has notice.

Victoria Government Gazette

BEAUMARIS LAW, 25 North Concourse, Beaumaris, Victoria 3193.

Re: Estate of PETER GAVIN HALL, deceased.

Creditors, next-of-kin and others having claims in respect of the estate of PETER GAVIN HALL, late of 28 Masons Road, Blackburn, who died on 9 January 2016, are required by the executor to send particulars of their claim to her, care of the undermentioned solicitors, by 22 September 2016, after which date the said executor will distribute the assets of the deceased, having regard only to the claims of which she then shall have notice.

DONALD & RYAN LAWYERS, solicitors, 304 High Street, Kew 3101.

Re: MERVYN THOMAS LUFF, late of 34/37–43 Victoria Street, Doncaster, Victoria, gentleman, deceased.

Creditors, next-of-kin and others having claims in respect of the estate of the abovenamed deceased, who died on 1 September 2015, are required to send particulars of their claim to the executor, care of the undermentioned solicitors, by 30 June 2016, after which date the executor will convey or distribute the assets, having regard only to the claims of which the executor then has notice.

E. P. JOHNSON & DAVIES, solicitors, Level 3, 52 Collins Street, Melbourne 3000.

Re: Estate of DOUGLAS NORMAN KELYNACK.

Creditors, next-of-kin and others having claims against the estate of DOUGLAS NORMAN KELYNACK, late of 30 Fernhill Street, Glen Waverley, Victoria, aircraft engineer, deceased, who died on 9 November 2015, are requested to send particulars of their claims to the executor, care of the undermentioned lawyers, by 8 June 2016, after which date she will distribute the assets, having regard only to the claims of which she then has notice.

HICKS OAKLEY CHESSELL WILLIAMS, lawyers,

The Central 1, Level 2, Suite 17, 1 Ricketts Road, Mount Waverley, Victoria 3149.

Trustee Act 1958

SECTION 33 NOTICE

Notice to Claimants

MARGERY ELIZABETH COWLEY, late of Rosanna Views, 269–271 Lower Plenty Road, Rosanna, Victoria, deceased.

Creditors, next-of-kin and others having claims in respect of the estate of the deceased, who died on 8 November 2015, are required by Equity Trustees Limited of Level 2, 575 Bourke Street, Melbourne, Victoria, the executor of the estate of the deceased, to send particulars of their claims to it, care of the undermentioned solicitor, by 7 June 2016, after which date the executor may convey or distribute the assets, having regard only to the claims of which it then has notice.

HUNT & HUNT, Level 26, 385 Bourke Street, Melbourne, Victoria 3000. Ref: 9608294

Trustee Act 1958

SECTION 33 NOTICE

Notice to Claimants

ALEC JAMES FRAZER STEVENS, also known as Steve Stevens, late of Mornington Centre, corner Tyalla Grove and Separation Street, Mornington, Victoria, deceased.

Creditors, next-of-kin and others having claims in respect of the estate of the deceased, who died on 7 September 2015, are required by Equity Trustees Limited of Level 2, 575 Bourke Street, Melbourne, Victoria, the executor of the estate of the deceased, to send particulars of their claims to it, care of the undermentioned

solicitor, by 7 June 2016, after which date the executor may convey or distribute the assets, having regard only to the claims of which it then has notice.

HUNT & HUNT, Level 26, 385 Bourke Street, Melbourne, Victoria 3000.

Ref: 9608296

Re: RUTH ELSA DERHUN, in the Will called Ruth Else Derhun, late of 41 Elizabeth Street, Bayswater, Victoria, widow, deceased.

Creditors, next-of-kin and others having claims in respect of the estate of the deceased, who died on 9 October 2015, are required by the trustee to send particulars of their claim to the trustee at the office of the trustee's solicitors, John Burgess & Co., solicitors, 255 Springvale Road, Springvale, Victoria 3171, by 16 June 2016, after which date the trustee may convey or distribute the assets, having regard only to the claims of which the trustee has notice.

ROY WILLIAM GILCHRIST, late of 8 Gray Street, Donald, Victoria 3480, farmer, deceased.

Creditors, next-of-kin and others having claims in respect of the estate of the abovenamed deceased, who died on 2 August 2015, are required by the executor, Elise Gilchrist, care of the undermentioned solicitors, to send particulars of their claims to her by 3 August 2016, after which date the executor may convey or distribute the assets, having regard only to the claims of which she then has notice.

MCL LEGAL, 78 Napier Street, St Arnaud, Victoria 3478.

Re: DOLORES ANNE FRASER, deceased.

Creditors, next-of-kin and others having claims in respect of the estate of the deceased, who died on 15 February 2016, are required by the trustee, Warrick John Fraser, of the below address, to send particulars to the trustee by 7 June 2016, after which date the trustee may convey or distribute the assets, having regard only to the claims of which the trustee has notice.

O'HALLORAN DAVIS, solicitors, 12–14 Kirk Street. Moe 3825.

ELIZABETH CATHERINE STEWART, also known as Catherine Elizabeth Stewart, late of Unit 1, 22 Nelson Street, Ringwood, in the State of Victoria, retired real estate agent, deceased.

Creditors, next-of-kin and others having claims in respect of the estate of the deceased, who died on 31 August 2015, are required by the executor and trustee, Braddon Stewart, to send particulars of their claim to him, care of the undermentioned solicitors, by 13 June 2016, after which date the executor and trustee make available or distribute the assets, having regard only to the claims of which they then have notice. PARKE LAWYERS,

GPO Box 66, Melbourne, Victoria 3001.

Creditors, next-of-kin and others having claims in respect to the estate of MARIA KOMAREC, late of The Alexander Aged Care Centre, 1720 Dandenong Road, Clayton North, Victoria, pensioner, deceased, who died on 9 January 2016, are required to send particulars of such claims to the executor, care of the undermentioned solicitors, by 6 June 2016, after which date the executor will convey or distribute the assets, having regard only to the claims of which the executor then has notice.

PIETRZAK SOLICITORS, 222 La Trobe Street, Melbourne 3000.

Re: JUDITH MAY VOSKRESENSKY, late of 15 Kettle Lane, Birregurra, Victoria, home duties, deceased.

Creditors, next-of-kin and others having claims in respect of the estate of the deceased, who died on 16 October 2015, are required by the deceased's personal representative, Michael Gualtiero Vaccari, to send particulars to him, care of the undermentioned lawyers, by 14 June 2016, after which date the personal representative may convey or distribute the assets, having regard only to the claims of which he then has notice.

SLM LAW, lawyers, 119 Murray Street, Colac 3250.

Re: DORIS MARIANNE FARRUGIA, also known as Doris Maryanne Farrugia, also known as Dolores Farrugia, late of 4 Yetta Court, East Keilor, Victoria 3033, housewife, deceased.

Creditors, next-of-kin and others having claims in respect of the estate of the deceased, who died on 2 February 2016, are required by the trustee, Sandhurst Trustees Limited, ACN 004 030 737, of 18 View Street, Bendigo, Victoria, to send particulars to the trustee by 20 June 2016, after which date the trustee may convey or distribute the assets, having regard only to the claims of which the trustee then has notice.

SANDHURST TRUSTEES LIMITED, 18 View Street, Bendigo 3550.

Re: MICHAEL MANNION, late of 217 Neale Street, Bendigo, Victoria 3550, carpet layer, deceased.

Creditors, next-of-kin and others having claims in respect of the estate of the deceased, who died on 20 February 2016, are required by the trustee, Sandhurst Trustees Limited, ACN 004 030 737, of 18 View Street, Bendigo, Victoria, to send particulars to the trustee by 10 June 2016, after which date the trustee may convey or distribute the assets, having regard only to the claims of which the trustee then has notice.

SANDHURST TRUSTEES LIMITED, 18 View Street, Bendigo 3550.

Re: CAROLYN JOY SHAW, late of 24 Rossdale Drive, Eaglehawk, Victoria, retired, deceased

Creditors, next-of-kin and others having claims in respect of the estate of the deceased, who died on 8 January 2016, are required by the trustees, Sandhurst Trustees Limited (ACN 004 030 737) and John Robert William Shaw, both care of 18 View Street, Bendigo, Victoria, to send particulars to the trustees by 1 June 2016, after which date the trustees may convey or distribute the assets, having regard only to the claims of which the trustees then have notice.

SANDHURST TRUSTEES LIMITED, 18 View Street, Bendigo 3550.

IVY WINIFRED CLARKE, late of Golf Links Road Palliative Care Unit, 125 Golf Links Road, Frankston, Victoria, deceased.

Creditors, next-of-kin and others having claims in respect of the estate of the deceased, who died on 31 December 2015, are required by the administrator, Patricia Elizabeth Earnshaw,

to send particulars to her, care of Stidston Warren Lawyers, by 4 June 2016, after which date the administrator may convey or distribute the assets, having regard only to the claims of which she then has notice.

STIDSTON WARREN LAWYERS, Suite 1, 10 Blamey Place, Mornington 3931.

PETREA TAINSH, late of 9 Glendenning Court, Frankston, Victoria, deceased.

Creditors, next-of-kin and others having claims in respect of the estate of the deceased, who died on 21 December 2015, are required by the executor, Karlton David Tainsh, to send particulars to him, care of Stidston Warren Lawyers, by 4 June 2016, after which date the executor may convey or distribute the assets, having regard only to the claims of which he then has notice.

STIDSTON WARREN LAWYERS, Suite 1, 10 Blamey Place, Mornington 3931.

Re: KEITH DUDMAN, also known as Valentine Keith Dudman, late of Unit 11, 294 Dorset Road, Croydon, Victoria, deceased.

Creditors, next-of-kin and others having claims in respect of the estate of the deceased, who died on 19 September 2015, are required by the executor, Peter Michael Van Lierop, to send particulars to him, care of the undermentioned legal practitioners, by 30 June 2016, after which date the executor may convey or distribute the assets, having regard only to the claims of which he then has notice.

VAN LIEROP LAWYERS, solicitors, 225 Maroondah Highway, Ringwood, Victoria 3134.

ROBERT JOSEPH SMITH, late of 4–6 Brennan Street, Mirboo North, in the State of Victoria, retired farmer, deceased.

Creditors, next-of-kin and others having claims in respect of the estate of the deceased, who died on 27 October 2015, are required by the personal representatives, Clifford Arnold Smith and Geoffrey Robert Smith, of 46 Haigh Street, Moe, to send particulars to them, care of the undermentioned solicitors, by 6 June 2016, after which date the personal representatives

may convey or distribute the assets, having regard only to the claims of which they then have notice.

VERHOEVEN & CURTAIN SOLICITORS, Suite 4, 46 Haigh Street, Moe 3825.

ADVERTISEMENT OF AUCTION BY THE SHERIFF

On Thursday 12 May 2016 at 1.30 pm in the afternoon at the Sheriff's Office, 444 Swanston Street, Carlton (unless process be stayed or satisfied).

All the estate and interest (if any) of June Marie Vaughan of 18–20 Stylebawn Drive, Berwick, as shown on Certificate of Title as June Marie Wettenhall, sole proprietor of an estate in fee simple as to 99 of a total of 100 equal undivided shares registered as Tenants in Common with sole proprietor Scott John Wettenhall as to 1 of a total of 100 equal and undivided shares in the land described as Lot 20 on Plan of subdivision 618886H being the land more particularly described on Certificate of Title Volume 11213 Folio 598, upon which is erected a house and known as 18–20 Stylebawn Drive, Berwick, will be auctioned by the Sheriff.

Registered Mortgage (Dealing Number AK711093S), Registered Caveat (Dealing Number AM330381S), Registered Caveat (Dealing Number AM380559T) and Agreement Section 173 **Planning and Environment Act 1987** AH292131T, affect the said estate and interest.

The Sheriff is unable to provide access to this property.

Terms: 10% deposit on the fall of the hammer. Balance within 14 days unless as stated in particulars of sale in contract of sale. Payment is by cheque only.

Please contact Sheriff's Asset Administration Services by email at realestatesection@justice. vic.gov.au for an information sheet on Sheriff's auctions, a contract of sale and any other enquiries.

SHERIFF

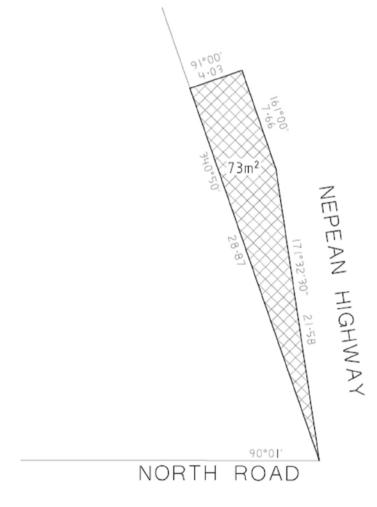
GOVERNMENT AND OUTER BUDGET SECTOR AGENCIES NOTICES

BAYSIDE CITY COUNCIL

Road Discontinuance

Acting under Clause 3 of Schedule 10 to the **Local Government Act 1989**, Bayside City Council resolved to discontinue and sell the road abutting 161 North Road, Brighton, being part of the land contained in Certificate of Title Volume 4890 Folio 989 and shown cross-hatched on the plan below (Road).

The Road is to be sold subject to any right, power or interest held by South East Water in connection with any sewers, drains or pipes under the control of that authority in the Road.



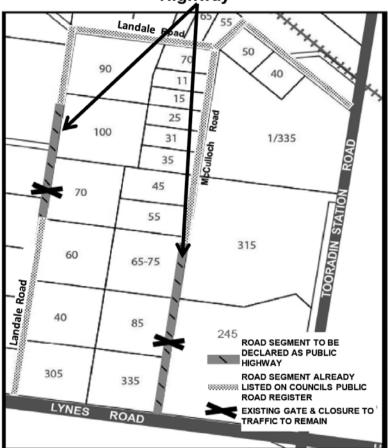
ADRIAN ROBB Chief Executive Officer Bayside City Council

CITY OF CASEY

Declaration of Public Highway

Pursuant to section 204(1) of the **Local Government Act 1989** (Act), the City of Casey declares the road segments in both McCulloch and Landale Roads, Tooradin, as shown hatched on the plan below, to be declared as Public Highway for the purposes of the Act.

Road Segments to be declared as Public Highway

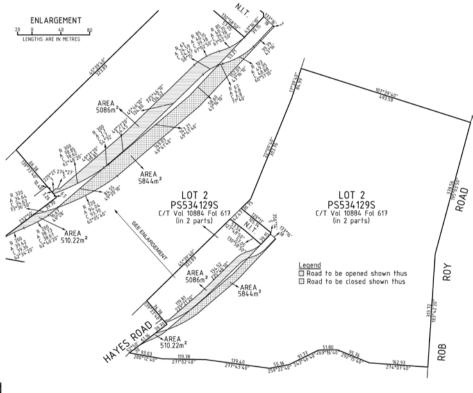


SWAN HILL RURAL CITY COUNCIL

Road Deviation and Land Exchange

At its Ordinary Meeting on 17 November 2015 and pursuant to section 206 and Schedule 10 Clause 3 of the **Local Government Act 1989** (Act), Swan Hill Rural City Council resolved to deviate the northern part of the government road known as Hayes Road, Lake Boga, cross-hatched on the plan below (Existing Road) to the location shown hatched (New Road) (Road Deviation Proposal).

Once the Existing Road is deviated pursuant to Clause 2 of Schedule 10 of the Act, the Existing Road will be sold by private treaty to Northern Aurora Developments Pty Ltd, ACN 606 629 074 (Developer), in exchange for Council purchasing the New Road from the Developer, both parcels of land being approximately of equal value.



Legend

- Road to be opened
- Road to be closed

JOHN McLINDEN Chief Executive Officer Swan Hill Rural City Council



TREE PROTECTION LOCAL LAW

Notice is hereby given pursuant to section 119(2) of the **Local Government Act 1989** that, at its meeting on 15 March 2016, Council resolved to make Tree Protection Local Law 2016 No. 22, to provide for the protection of trees in the municipal district.

The Local Law makes it an offence in certain circumstances to remove, damage, kill, destroy, lop or trim a tree, unless a permit has been obtained. The Local Law also sets out permit procedures, provides for the impoundment of items being used to undertake works in contravention of the Local Law, and prescribes penalties for offences under the Local Law.

A copy of the Local Law may be obtained from the Civic Centre, 30 Davey Street, Frankston, during office hours. The document can also be accessed on Council's website at www.frankston.vic.gov.au

DENNIS HOVENDEN Chief Executive Officer



AMENDMENT TO GENERAL LOCAL LAW

Notice is hereby given that at a meeting of the Glenelg Shire Council held on 22 March 2016, Council, having previously advertised its intention to amend the General Local Law 2008 and having called for submissions, resolved to adopt an amendment to Schedule 4 in the List of Schedules incorporated as a document to the General Local Law 2008, pursuant to section 119 of the Local Government Act 1989.

The purpose and general purport of the amendment to the General Local Law 2008 is to restrict the consumption of alcohol in a designated area of Portland's foreshore as described below, between 10.00 pm to 10.00 am, and 2.00 pm to 5.00 pm daily.

All Municipal Places within the area bounded by a line commencing at the south-west corner of Lee Breakwater Road and then extending in a northerly direction along the western side of Lee Breakwater Road to the southern side of the Portland Yacht Club and then extending in an easterly direction to the water edge, and then extending back in a southerly direction to Trawler Wharf Road, and then in a westerly direction to Lee Breakwater Road.

A copy of the General Local Law 2008 as amended can be viewed online at www.glenelg.vic.gov.au or inspected at, or obtained from Glenelg Shire Council Customer Service Centres in Portland, Heywood and Casterton, during office hours 8.30 am to 5.00 pm, Monday to Friday.

This amendment of the Local Law comes into effect from the date of publication of this notice.

GREG BURGOYNE Chief Executive Officer

Planning and Environment Act 1987 BRIMBANK PLANNING SCHEME

Notice of the Preparation of an Amendment

Amendment C150

The Brimbank City Council has prepared Amendment C150 to the Brimbank Planning Scheme.

The land affected by the Amendment is land included in the St Albans Activity Centre which includes land bounded by Alexina Street and McIvor Road to the north, Walmer Avenue and Beaver Street to the east, Pennell Avenue and Kate Street to the west and Howardson Circuit and the transmission easement to the south, St Albans.

The Amendment proposes to introduce Schedule 9 to the Design and Development Overlay to guide future development within the St Albans Activity Centre; the rezoning of Council owned land to the Public Use Zone and the rezoning of strategic development sites to the Mixed Use Zone.

You may inspect the Amendment, any documents that support the Amendment and the explanatory report about the Amendment, free of charge, at the following locations: during office hours, at the office of the planning authority: Brimbank City Council, Keilor Office, Old Calder Highway, Keilor; Brimbank City Council, Sunshine Office, Alexandra Avenue, Sunshine; at the Brimbank City Council website, www.brimbank.vic.gov.au;

and at the Department of Environment, Land, Water and Planning website, www.delwp.vic.gov.au/public-inspection

Any person who may be affected by the Amendment may make a submission to the planning authority about the Amendment. Submissions must be made in writing giving the submitter's name and contact address, clearly stating the grounds on which the Amendment is supported or opposed and indicating what changes (if any) the submitter wishes to make.

Name and contact details of submitters are required for Council to consider submissions and to notify such persons of the opportunity to attend Council meetings and any public hearing held to consider submissions. The closing date for submissions is 9 May 2016. A submission must be sent to: the Strategic Planning Office, Brimbank City Council, PO Box 70, Sunshine 3020; or by email to Catherineh@brimbank.vic.gov.au

The planning authority must make a copy of every submission available at its office for any person to inspect, free of charge, for two months after the Amendment comes into operation or lapses.

PAUL YOUNIS Chief Executive Officer

Planning and Environment Act 1987MANNINGHAM PLANNING SCHEME

Notice of the Preparation of an Amendment to a Planning Scheme and Notice of an Application for a Planning Permit Given Under Section 96C of the

Planning and Environment Act 1987

Amendment C111

Planning Permit Application PL15/025875

The land affected by the Amendment is 383–395 Manningham Road, Doncaster.

The land affected by the application is 383–395 Manningham Road, Doncaster.

The Amendment proposes to:

- rezone the site from a Public Use Zone
 Health and Community (PUZ3) to the Residential Growth Zone (RGZ2); and
- apply the Design and Development Overlay (DDO8-1) Main Road Sub-precinct to the site.

The application is for a planning permit to subdivide the land at 383–395 Manningham Road, Doncaster (known as Lot 1 LP 219314W), into two allotments and is owned by Manningham City Council. The Amendment and proposed subdivision affects the front portion of the site, which is currently vacant. The new lot (known as Lot 2) is proposed to have an area of approximately 2440 m².

The applicant for the permit is Manningham City Council.

You may inspect the Amendment, the explanatory report about the Amendment, the application, and any documents that support the Amendment and the application, including the proposed permit, free of charge, at the following locations: during office hours, at the office of the planning authority, Manningham City Council, 699 Doncaster Road, Doncaster; online at www.yoursaymanningham.com. au/Amendment-C111; at the Doncaster, The Pines, Bulleen and Warrandyte libraries; and on the Department of Environment, Land, Water and Planning website, www.delwp.vic.gov.au/public-inspection

Any person who may be affected by the Amendment or by the granting of the permit may make a submission to the planning authority about the Amendment and the application. Submissions must be made in writing giving the submitter's name and contact address, clearly stating the grounds on which the Amendment is supported or opposed and indicating what changes (if any) the submitter wishes to make.

Name and contact details of submitters are required for Council to consider submissions and to notify such persons of the opportunity to attend Council meetings and any public hearing held to consider submissions.

The closing date for submissions is Friday 20 May 2016. A submission must be sent to: the Manager Economic and Environmental Planning, Manningham City Council, PO Box 1, Doncaster, Victoria 3108; or submitted online at www.yoursaymanningham.com.au/Amendment-C111

The planning authority must make a copy of every submission available at its office for any person to inspect, free of charge, until the end of the two months after the Amendment comes into operation or lapses.

CHRIS POTTER Acting Chief Executive Officer

MELBOURNE PLANNING SCHEME

Notice of the Preparation of an Amendment Amendment C221

The Melbourne City Council has prepared Amendment C221 to the Melbourne Planning Scheme.

The land affected by the Amendment is part 156–174 Kensington Road, 176–178 Kensington Road, 180–194 Kensington Road, 196–214 Kensington Road and 216–232 Kensington Road, West Melbourne.

The Amendment proposes to:

- rezone the land from Commercial 2 Zone to the Mixed Use Zone (MUZ);
- apply a Development Plan Overlay (DPO) to the land and insert a new Schedule 12 to the Overlay (DPO12). DPO12 provides for a staged, development comprising four mixed use buildings ranging in height from three to fourteen storeys; and
- apply an Environmental Audit Overlay (EAO) to the land to ensure the land is satisfactorily remediated prior to being developed for a sensitive use.

You may inspect the Amendment, any documents that support the Amendment and the explanatory report about the Amendment, free of charge, at the following locations: during office hours, at the office of the planning authority, City of Melbourne, Level 3, 240 Little Collins Street, Melbourne; at Participate Melbourne, the City of Melbourne's online engagement hub, participate melbourne.vic.gov.au; and at the Department of Environment, Land, Water and Planning website, www.delwp.vic.gov.au/public-inspection

Any person who may be affected by the Amendment may make a submission to the planning authority about the Amendment. Submissions must be made in writing giving the submitter's name and contact address, clearly stating the grounds on which the Amendment is supported or opposed and indicating what changes (if any) the submitter wishes to make.

Name and contact details of submitters are required for Council to consider submissions and to notify such persons of the opportunity to attend Council meetings and any public hearing held to consider submissions.

The closing date for submissions is Friday 20 May 2016. A submission must be sent to: amendmentC221@melbourne.vic.gov.au; or Robyn Hellman, Coordinator Planning Scheme and Policy, Urban Strategy, City of Melbourne, PO Box 1603, Melbourne, Victoria 3001.

The planning authority must make a copy of every submission available at its office for any person to inspect, free of charge, for two months after the Amendment comes into operation or lapses.

Creditors, next-of-kin and others having claims against the estate of any of the undermentioned deceased persons are required to send particulars of their claims to State Trustees Limited, ABN 68 064 593 148, of 1 McNab Avenue, Footscray, Victoria 3011, the personal representative, on or before 7 June 2016, after which date State Trustees Limited may convey or distribute the assets, having regard only to the claims of which State Trustees Limited then has notice.

- ANTOINETTE, Marie Lydie, late of 17 Coats Street, Moonee Ponds, Victoria 3039, deceased, who died on 29 December 2015.
- BROWN, Derek, late of Blue Cross Monterey, 858 Pascoe Vale Road, Glenroy, Victoria 3046, deceased, who died on 23 December 2015.
- BURNE, Janette, late of Galls Gap Road, Euroa, Victoria 3666, deceased, who died on 2 February 2016.
- DE ANGELIS, Angelo, late of 12 Cremean Avenue, Ivanhoe, Victoria 3079, deceased, who died on 16 September 2015.
- ELTRINGHAM, Irene, late of Sandfield Hostel, 161a Centre Dandenong Road, Cheltenham, Victoria 3192, deceased, who died on 25 November 2008.
- GREEN, Charles William, late of 7 Minka Place, Skye, Victoria 3977, deceased, who died on 28 September 2015.
- MARSHALL, Nancy Joan, late of Arcare Overton Lea, 31 Trickey Avenue, Sydenham, Victoria 3037, deceased, who died on 17 December 2015.
- O'LOUGHLIN, Jessica May, late of Clarendon Grange, 40 Stud Road, Bayswater, Victoria 3153, deceased, who died on 7 November 2015.

PITMAN, June Kathleen, late of Unit 51, 25 Veronica Street, Northcote, Victoria 3070, deceased, who died on 13 July 2015.

RUSHEN, Ronald Laurence, late of 196 Scarsdale–Pitifield Road, Newtown, Victoria 3351, deceased, who died on 12 May 2015.

SCOTT, Mabel Teresa, late of Ardmillan Place, 88 Holmes Road, Moonee Ponds, Victoria 3039, deceased, who died on 5 July 2015.

SHADDICK, John Stewart, late of Flat 4, 99 Tyler Street, Preston, Victoria 3072, deceased, who died on 26 October 2015.

Dated 29 March 2016

STEWART MacLEOD Manager

INTERIM EXEMPTION

Application No. H232/2015

The Victorian Civil and Administrative Tribunal has considered an application pursuant to section 89 of the **Equal Opportunity Act 2010** (the Act) by Waite Group (the applicant). The application for exemption is to enable the applicant to, through its 'WomenSearch' business name, advertise for and recommend as candidates only women for specific roles for the purposes of assisting the applicant's clients to meet their diversity goals (the exempt conduct).

Upon reading the material filed in support of this application and having heard from the applicant and the Victorian Equal Opportunity and Human Rights Commission at a directions hearing today, the Tribunal is satisfied that it is appropriate to grant an interim exemption from sections 44, 107 and 182 of the Act to enable the applicant to engage in the exempt conduct until the application is finally heard and determined.

In granting this exemption, the Tribunal noted:

- The applicant specialises in senior executive appointments including Board and Director appointments with multinational and local corporations. It is aware that, despite initiatives to increase gender diversity on Australian boards, the percentage of women on ASX 200 boards was only 21% as at 30 September 2015. The applicant has registered the business name 'WomenSearch' to assist it to address diversity by advertising for and recommending female candidates to its clients who wish to increase their gender diversity.
- When making decisions about exemptions, the Tribunal is required to give proper consideration to relevant human rights as set out in the Charter of Human Rights and Responsibilities Act 2006 (Charter). Arguably, this exemption limits the right to equality and in particular the right to equal and effective protection against discrimination of men who wish to be considered for particular roles. I am satisfied that for the purposes of this interim exemption, the limit imposed by this exemption is reasonable and justified under the Charter.

The Tribunal hereby grants an interim exemption from the operation of sections 44, 107 and 182 of the Act to enable the applicant to engage in the exempt conduct.

This exemption is to remain in force from the day on which notice of the exemption is published in the Government Gazette until 31 July 2016.

Dated 4 April 2016

A. DEA Member

INTERIM EXEMPTION

Application No. H49/2016

The Victorian Civil and Administrative Tribunal has considered an application pursuant to section 89 of the **Equal Opportunity Act 2010** (the Act) by State of Victoria (Department of Environment, Land, Water and Planning) and the Secretary of the Department of Environment, Land, Water and Planning (the Applicants) for an exemption from sections 16, 18, 21, 105, 107 and 182 of the Act.

Upon reading the material filed in support of this application, including the affidavit of Alan Goodwin, the Tribunal is satisfied that it is appropriate to grant the interim exemption sought until the ongoing application is finally heard and determined.

Pursuant to section 89(5)(a) of the Act, an interim exemption is granted to the Applicant from the operation of sections 16, 18, 21, 105, 107 and 182 of the Act in respect of the 'exempt conduct' for the period 7 April 2016 (the next available date of publication in the Government Gazette) to 6 August 2016.

- 1. For the purposes of this interim exemption, the 'exempt conduct' in which the Applicants may engage is as follows:
 - request nationality information from current and prospective employees and contractors, and employees and volunteers of other Victorian agencies, who have or are to have access to ITAR-controlled material;
 - (b) take a person's nationality into account in determining who should be offered employment, contract or volunteer work on projects requiring access to ITAR-controlled material and when making decisions as to the participation of employees, contractors or volunteers in such work;
 - (c) maintain records of the nationalities of all persons who have or may have access to ITAR-controlled material;
 - (d) ensure that ITAR-controlled material is disclosed only to persons who are authorised by ITAR controls to receive it;
 - impose limitations or prohibitions on persons of particular nationalities having access to ITAR-controlled material;
 - (f) redeploy employees affected by the exemption to alternative roles not requiring access to ITAR-controlled material;
 - (g) disclose to USA-based exporters and to the USA government the nationalities of all employees and contractors who will have access to ITAR-controlled material in the performance of their work; and
 - (h) establish security systems which will prevent the unauthorised re-export or re-transfer of ITAR-controlled material.

'ITAR-controlled material' means the Fire and Safety Equipment owned and operated by the Applicants that contains defence articles including technical data that are deemed 'unclassified' under the International Traffic in Arms Regulation 22 CFR § 120 (2003) (USA) (ITAR) and which are subject to US export controls.

'Fire and Safety Equipment' means:

- (a) 2 x multi sensor imaging systems (L3 Wescam MX10);
- (b) 2 x aircraft scanners (Daedalus Thermal Linescan); and
- (c) 3 x night vision goggles.

Dated 1 April 2016

Adoption Act 1984

Under the functions and powers assigned to me by the Secretary to the Department of Health and Human Services under section 10(2) of the **Community Services Act 1970** in relation to section 5 of the **Adoption Act 1984**:

I, Denise Harrison, approve the following person under section 5(1) and section 5(1)(b) of the **Adoption Act 1984** as approved counsellor for the purposes of sections 35 and 87 of the **Adoption Act 1984**.

Georgia Friend

Dated 1 April 2016

DENISE HARRISON Acting Director, Child Protection South Division

Anglican Trusts Corporations Act 1884

Notice is given that publication of the notice published by the Registrar-General in the Government Gazette (G30) on 30 July 2015, commencing on page 1649, under section 4A of the **Anglican Trusts Corporations Act 1884**, was made in error.

The Bendigo Diocesan Trusts Corporation continues to be the name of the entity registered under the **Anglican Trusts Corporations Act 1884**.

Notice is given under section 14 of the **Anglican Trusts Corporations Act 1884**, that a resolution varying the rules of The Bendigo Diocesan Trusts Corporation has been deposited with the Registrar-General.

Dated 31 March 2016

CHRIS McRAE Registrar-General

Associations Incorporation Reform Act 2012SECTION 138

I, David Joyner, Deputy Registrar of Incorporated Associations, under delegation provided by the Registrar, hereby give notice that an application for the voluntary cancellation of incorporation, pursuant to section 136 of the Act, has been received by the Registrar from each of the associations mentioned below:

Bacchus Marsh Community Land Group Inc.; Brimbank Residents and Rate Pavers Association Inc.; Caroline Springs Badminton Club Inc.; Colac South West Primary School Netball Club Inc.; Frank Theatre Company Inc.; Freedom Walkers Incorporated; Geelong and District Olive Association Inc.; Grace Park Preschool Inc.: International Nurses Association (Ina) Inc.: Kinglake Ranges Arts Inc.: Melbourne Victory Community Foundation Inc.; Nailember for Women's Health and Wellbeing Inc.; Possibility Planners Inc.; Probus Club of Glen Waverley Inc.; Rich River T.O.W.N. Club Incorporated; Skye Valley Little Athletics Centre Inc.: The Deer Park Auxiliary Inc.; The Doors Café Inc.; The Mens Probus Club of Doncaster Central Inc.: The Type 1 Diabetes Network Inc.: United Probus Club of Strathmore Inc.; Vegan Choice Inc.; Vine Hotel Social Club Inc.; Wangaratta Masonic Social Club Inc.; Wodonga Blue Light Disco Inc.

I further advise that unless a person makes a written objection to cancellation to the Registrar within 28 days of the date of this notice, I intend to cancel the incorporation of the incorporated associations mentioned above.

Dated 7 April 2016

DAVID JOYNER Deputy Registrar of Incorporated Associations GPO Box 4567 Melbourne, Victoria 3001

Co-operatives National Law (Victoria)

DROMANA BASKETBALL CENTRE CO-OPERATIVE LTD

BERWICK PRIMARY SCHOOL BUILDING CO-OPERATIVE LIMITED

COORABIN CO-OPERATIVE LIMITED GOLDFIELDS COMMUNITY RADIO CO-OPERATIVE LIMITED

DERINYA CENTRE CO-OPERATIVE LTD

On application under section 601AA(2) of the Corporations Act 2001 (the Act), by the co-operatives named above, notice is hereby given under section 601AA(4) of the Act, as applied by section 453 of the Co-operatives National Law (Victoria) that, at the expiration of two months from the date of this notice, the names of the co-operatives listed above

will, unless cause is shown to the contrary, be removed from the register of co-operatives and their registration will be dissolved.

Dated at Melbourne 7 April 2016

DAVID JOYNER

Deputy Registrar of Cooperatives

Country Fire Authority Act 1958

VARIATION OF FIRE DANGER PERIOD

In pursuance of the powers conferred by section 4 of the Country Fire Authority Act 1958, I, Joe Buffone, Chief Officer of the Country Fire Authority, after consultation with the Secretary to the Department of Environment, Land, Water and Planning, hereby vary the declaration of the Fire Danger Periods previously published in the Government Gazette by declaring that such Fire Danger Periods shall end in respect of the undermentioned Municipal Districts of Municipalities or parts of Municipalities specified.

To terminate from 0100 hours on 11 April 2016:

- Mount Buller and Mount Stirling Resort Management Board
- Murrindindi Shire Council
- Mitchell Shire Council
- Banyule City Council (those portions not included in the Metropolitan Fire District)
- Nillumbik Shire Council (those portions not included in the Metropolitan Fire District)
- Whittlesea City Council (those portions not included in the Metropolitan Fire District)
- Glenelg Shire Council
- Southern Grampians Shire Council
- Moyne Shire Council
- Warrnambool City Council
- Baw Baw Shire Council
- South Gippsland Shire Council
- Bass Coast Shire Council
- French Island
- Cardinia Shire Council
- Casey City Council
- Mornington Peninsula Shire Council
- Frankston City Council

- Greater Dandenong City Council (those portions not included in the Metropolitan Fire District)
- Kingston City Council
- Knox City Council
- Yarra Ranges Shire Council (those portions not included in the Metropolitan Fire District)
- Maroondah City Council (those portions not included in the Metropolitan Fire District)
- Manningham City Council (those portions not included in the Metropolitan Fire District)
- Greater Geelong City Council
- Borough of Queenscliffe
- Surf Coast Shire Council
- Ballarat City Council
- Hepburn Shire Council
- Moorabool Shire Council
- Golden Plains Shire Council.

JOE BUFFONE PSM Chief Officer

Crown Land (Reserves) Act 1978

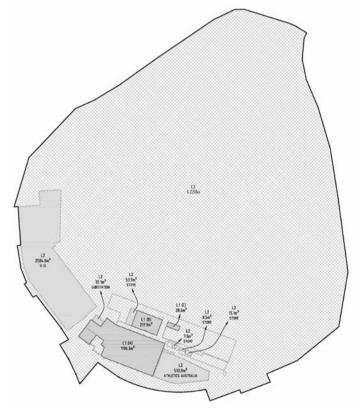
ORDER GIVING APPROVAL TO GRANT A LICENCE UNDER SECTIONS 17B, 17BAA AND 17DA

Under sections 17B, 17BAA and 17DA of the **Crown Land (Reserves) Act 1978**, I, Lisa Neville, Minister for Environment, Climate Change and Water, being satisfied that there are special reasons which make the grating of a licence reasonable and appropriate in the particular circumstances and to do this will not be substantially detrimental to the use and enjoyment of any adjacent land reserved under the **Crown Land (Reserves) Act 1978**, approve the grant of a licence by State Sport Centres Trust to South Melbourne Hellas Limited over part of the Lakeside Stadium Reserve described in the Schedule below for a term of 21 years for the purpose of sport, recreation, entertainment or social activities and related purposes, being satisfied, in accordance with section 17B(3)(a) of the **Crown Land (Reserves) Act 1978**, that:

- (a) there are special reasons which make the granting of the licence reasonable and appropriate in the particular circumstances; and
- (b) to do this will not be substantially detrimental to the use and enjoyment of any adjacent land reserved under the **Crown Land (Reserves) Act 1978**.

SCHEDULE

The area of land delineated by hatching on the following plan, being part of the land permanently reserved for a public park by Order in Council of 21 March 1876 (vide Victoria Government Gazette No. 24 of 24 March 1876, page 568).



File Reference: 2019330 Dated 31 March 2016

LISA NEVILLE MP Minister for Environment, Climate Change and Water

Disability Act 2006

DECLARATION AND REVOCATION OF RESIDENTIAL SERVICES AS GROUP HOMES The Minister under section 64(1) of the **Disability Act 2006**:

- 1. DECLARES the residential services listed in Table A as group homes.
- 2. REVOKES any and all previous declarations made under section 64(1) of the **Disability Act 2006** and published in the Victoria Government Gazette in respect of the residential services as group homes listed in Table B below.

This Declaration and Revocation is effective as from the date of publication of this Notice in the Government Gazette.

Dated 29 March 2016

MARTIN FOLEY MP Minister for Housing, Disability and Ageing

Table A - CSO and DAS Group Homes to Declare

Department of Health and Human Services	DHHS Area	Town/suburb	Facility ID
East Division	Inner East	Box Hill North	55213
East Division	Ovens Murray	Wangaratta	2148
South Division	Southern Melbourne	Dandenong North	850
West Division	Central Highlands	Canadian	2161
Community Service Organisations	DHHS area	Town/Suburb	Facility ID
West Division	Barwon	Colac	1972
		Marshall	1979
		Belmont	1983
		East Geelong	1987
		Grovedale	1990
		Newcomb	2081
		Whittington	2082
		Whittington	2163
		Whittington	2083
West Division	Western District	Warracknabeal	2045
West Division	Western Melbourne	Williamstown	2055
		Maidstone	2050
		Keilor East	2071
West Division	Central Highlands	Sebastapol	2084

Community Service Organisations	DHHS area	Town/Suburb	Facility ID
South Division	Bayside Peninsula	Mentone	1824
		Caulfield	1840
		Caulfield	1839
		Caulfield	1841
		Hastings	1844
		Glen Huntly	1866
		Carnegie	1907
		Carnegie	1908
		Carnegie	1909
		Carnegie	1910
		Carnegie	1911
		Frankston	1917
		Frankston	2149
		Frankston	2150
		Frankston	2151
		Frankston	2154
		Frankston	2155
		Caulfield East	1919
		Caulfield East	1920
		Caulfield East	1921
		Frankston	2086
South Division	Outer Gippsland	Yarram 214	
South Division	Southern Melbourne	Springvale South	1947
		Eumemmerring	1950
		Eumemmerring	2157
		Eumemmerring	2158
		Eumemmerring	2159
		Eumemmerring	2160
		Cranbourne North	1951
		Dandenong	1962
East Division	Goulburn	Shepparton	1589
		Cobram	1597
East Division	Outer Eastern Melbourne	Ringwood	2080
		Chirnside Park	1678
		Wantirna	1679
		Mooroolbark	1697
		Lilydale	1700

Community Service Organisations	DHHS area	Town/Suburb	Facility ID
East Division	Inner Eastern Melbourne	Nunawading	1606
		Nunawading	2040
		Nunawading	2041
Department of Health and Human Services	DHHS area	Town/suburb	Facility ID
		Mitcham	1611
		Forest Hill	1614
		Mitcham	1615
		Blackburn North	1634
		Glen Waverley	1641
North Division	Loddon	California Gully	1758
North Division	Mallee	Mildura	2145
North Division	North East Melbourne	Montmorency	1774
		Thornbury	1788
		Watsonia	1789
		Heidelberg Heights	1790
		Heidelberg Heights	1791
		Heidelberg	1792
		Heidelberg	1793
		Northcote	1797
		Northcote	1800
		Bellfield	1798

Table B – CSO and DAS Group Homes to Revoke

Department of Health and Human Services	DHHS area	Town/suburb	Facility ID
West Division	Western Melbourne	Werribee	99179
West Division	Central Highlands	Wendouree	19639
Community Service Organisations	DHHS area	Town/suburb	Facility ID
South Division	Outer Gippsland	Yarram	20509
East Division	Inner Eastern Melbourne	Oakleigh	12514
North Division	North Eastern Melbourne	Thornbury	88016

Education and Training Reform Act 2006

NOTIFICATION CANCELLING REGISTRATION OF A TEACHER

Pursuant to section 2.6.29 of the **Education and Training Reform Act 2006**, the Victorian Institute of Teaching must disqualify a registered teacher from teaching and cancel his/her registration where that person has been convicted or found guilty at any time in Victoria or elsewhere, of a sexual offence.

- On 2 March 2016, Phillip Gibbs was convicted of the following sexual offences:
- a) 3 counts of an indecent act with a child under 16.

On 2 March 2016, Phillip Gibbs was disqualified from teaching and his registration as a teacher in Victoria was cancelled.

Environment Protection Act 1970

Act No. 8056/1970

ENVIRONMENT PROTECTION (INDUSTRIAL WASTE RESOURCE) REGULATIONS 2009

Industrial Waste - Classification for Architectural and Decorative Paint

Pursuant to regulation 11(1)(b) of the Environment Protection (Industrial Waste Resource) Regulations 2009, the Environment Protection Authority Victoria (EPA) hereby classifies the industrial waste specified in this classification as non-prescribed industrial waste.

1. Classification number

2016/220

2. Waste to which this classification applies

- 2.1 The classification applies to waste architectural and decorative paint and containers of waste architectural and decorative paint of up to 20 litres from trade sources transported for no fee or reward.
- 2.2 Architectural and decorative waste paint includes the following.
 - 2.2.1 Interior and exterior architectural paint water and solvent based
 - 2.2.2 Deck coatings and floor paints
 - 2.2.3 Primers, undercoats and sealers
 - 2.2.4 Stains and shellacs
 - 2.2.5 Varnishes and urethanes (single component)
 - 2.2.6 Wood coatings (containing no pesticides)
- 2.3 For this classification **trade source** means any trade business or undertaking whether ordinarily carried on at fixed premises or at varying places which results in the discharge of wastes.

3. Limitations of this classification

- 3.1 This classification only applies to architectural and decorative paint for the purpose of transportation, consolidation and temporary storage at premises that are signatories to the National Paint Product Stewardship Scheme, in accordance with the conditions of this Classification detailed in section 5.
- 3.2 This classification does not apply to the transport of paint from the consolidation premises. Consolidated paint transported from the consolidation premises remains prescribed industrial waste (PIW). It must be transported using EPA approved vehicles and waste transport certificates to an appropriately licenced facility.

4. To whom this classification applies

- 4.1 This classification applies to:
 - 4.1.1 Any person who generates the waste architectural and decorative paint (Waste producer);
 - 4.1.2 Any person who transports waste architectural and decorative paint on behalf of the waste producer or waste receiver (Waste transporter);

4.1.3 Any occupier of premises in which waste architectural and decorative paint is temporarily stored (Consolidation premises).

Note: occupier has the same meaning as in the Environment Protection Act 1970.

5. Management options

- 5.1 The waste transporter can transfer a total of 10 waste architectural and decorative paint containers up to 20 litres in size to the consolidation premises at a time.
- 5.2 The consolidation premises must be a signatory to the National Paint Product Stewardship Scheme.
- 5.3 The consolidation premises must ensure that:
 - 5.3.1 the waste architectural and decorative paint is stored in a manner that enables all leaks or spills to be contained, such as an appropriate stillage or bunded area.
 - 5.3.2 the waste architectural and decorative paint is stored undercover.
- 5.4 The consolidation site must have a Spill Management Plan (SMP) to avoid and safely manage spills. The SMP must be made available to EPA upon request.
- 5.5 Consolidated paint must be directed to an appropriately licenced facility for reuse, recycling or recovery of energy consistent with the National Paint Product Stewardship Scheme as soon as reasonably practicable and no longer than 90 days from when the first load was placed in the stillage or consolidation area.
- 5.6 Consolidation premises must keep records of the weight (in kilograms) of waste architectural and decorative paint and associated packaging collected by the licenced waste service provider contracted to the National Waste Paint Stewardship Scheme. This information must be retained for a minimum of two years and must be made available to EPA upon request.
- 5.7 The EPA must be notified immediately of any incident or spill of wastes likely to have offsite impact on 1300 372 842 (1300 EPA VIC).
- 5.8 A copy of this Classification must be kept at every consolidation premises, in hard or electronic format

6. Notes

This classification may be amended or revoked by the EPA by way of written notice in the Victoria Government Gazette. Current general classifications can also be found on EPA's website at epa.vic.gov.au

Fisheries Act 1995

FISHERIES NOTICE NO. 5/2016

I, Mark Edwards, Executive Director Fisheries Victoria, as delegate of the Minister for Agriculture and having considered the outcome of consultation in accordance with section 3A of the **Fisheries Act 1995** (the Act), make the following Fisheries Notice under section 152 of the Act: Dated 18 March 2016

MARK EDWARDS Executive Director Fisheries Victoria

FISHERIES (GOLDEN PERCH) NOTICE NO. 5/2016

1. Title

This Notice may be cited as the Fisheries (Golden Perch) Notice No. 5/2016

2. Objectives

The objective of this Notice is to fix a reduced catch limit for Golden Perch in lakes and impoundments.

3. Authorising provision

This Notice is made under section 152 of the Act.

4. Commencement

This Notice comes into operation on 20 April 2016.

5. Catch and possession limit

For the purposes of the Act, the daily catch limit with respect to the taking of Golden Perch from, or the possession of Golden Perch in, on or next to any Victorian waters is 5 fish.

Note: There are offences in sections 68A and 68B of the Act relating to taking or possessing more fish of a species than the catch limit specified in a Fisheries Notice. Various penalties apply.

6. Revocation

Unless sooner revoked, this Notice will be automatically revoked 12 months after the day on which it comes into operation.

Note: Section 152(3) of the Act provides that if a Fisheries Notice is inconsistent with any regulations, management plan, Ministerial direction, licence or permit, the Fisheries Notice prevails to the extent of the inconsistency.

Flora and Fauna Guarantee Act 1988

FLORA AND FAUNA GUARANTEE REGULATIONS 2011

Notice of the Preparation of Draft Document

The draft Flora and Fauna Guarantee Strategy prepared under section 18 of the Act, also known as 'Protecting Victoria's Environment – Biodiversity 2036', has been prepared on 17 March 2016 and may be inspected during business hours from 7 April 2016 to 15 May 2016 in the foyer of 8 Nicholson Street, East Melbourne, Victoria 3002.

Electronic copies of the draft Strategy may also be obtained at haveyoursay.delwp.vic.gov.au/biodiversity-plan

Submissions may be made to the Secretary on the draft Flora and Fauna Guarantee Strategy prepared under section 18 of the Act.

Submissions must be in writing and must be provided to haveyoursay.delwp.vic.gov.au/biodiversity-plan or by completing a hard copy form at one of the community information sessions. Details of the community information sessions are available at haveyoursay.delwp.vic.gov.au/biodiversity-plan

If you have special accessibility requirements and would like to make a submission but are unable to do so online or at one of the community information sessions please contact the Department of Environment, Land, Water and Planning Customer Service Centre on 136 186. If you have a hearing or speech impairment you can contact the National Relay Service on 133 677 or www.relayservice.com.au

Submissions close at midnight on Sunday 15 May 2016 AEST. Late submissions, or requests for an extension of time for making a submission, will not be considered.

Enquiries can be directed to the Department of Environment, Land, Water and Planning Customer Service Centre on 136 186.

Date notice published: 7 April 2016

KATHRYN ANDERSON
Acting Secretary
Department of Environment, Land, Water and Planning

Forests Act 1958, No. 6254

VARIATION OF THE PROHIBITED PERIOD

In pursuance of the powers conferred by section 3 sub-section (2) of the **Forests Act 1958**, I, Alan Goodwin, delegated officer for the Minister for Environment, Climate Change and Water in the State of Victoria, hereby declare the variation of the Prohibited Period for all land within the Fire Protected Area (other than State forest, National Park and protected public land) within the municipalities and/or alpine resorts nominated for the period specified in Schedule 1 (below):

SCHEDULE 1

A Prohibited Period shall terminate at 0100 hours on Monday 11 April 2016 in the following municipalities and/or alpine resorts:

Mitchell Shire

Murrindindi Shire

Baw Baw Shire

ALAN GOODWIN Chief Fire Officer

Department of Environment, Land, Water and Planning Delegated Officer, pursuant to section 11, Conservation, Forests and Lands Act 1987

Gas Safety Act 1997

DECLARATION OF ACCEPTANCE SCHEME UNDER SECTION 68

- I, Paul Fearon, Director of Energy Safety, declare under section 68 of the **Gas Safety Act 1997** the following appliance acceptance scheme to be authorised for the purposes of the Act:
- the IAPMO R&T Oceana Tier 2 (T2) Certification Scheme operated by IAPMO R&T Oceana Pty Ltd, ACN 121 986 169, and detailed in the publication 'IAPMO R&T OCEANA Tier 2 (T2) 'Governance Rules' as amended or published from time to time.

The Governance Rules referred to in this notice are available at: www.iapmooceana.org Dated 1 April 2016

PAUL FEARON Director of Energy Safety

Interpretation of Legislation Act 1984

VICTORIAN ENERGY EFFICIENCY TARGET AMENDMENT (CEILING INSULATION AND INCANDESCENT LIGHTING) REGULATIONS 2016

Notice of Incorporation of Documents and Address for Inspection of Documents

As required by section 32(3) of the **Interpretation of Legislation Act 1984**, notice is given that the Victorian Energy Efficiency Target Amendment (Ceiling Insulation and Incandescent Lighting) Regulations 2016 ('the Regulations') apply, adopt or incorporate the following documents:

Table of Applied, Adopted or Incorporated Matter

Statutory Rule Provision	Title of applied, adopted or incorporated document	Matter in applied, adopted or incorporated document
Regulation 5, which amends regulation 6(2)(a) of the Victorian Energy Efficiency Target Regulations 2008 (the Principal Regulations), and regulation 6 which amends Schedule 11 to the Principal Regulations.	AS 3999:2015 Bulk thermal insulation – Installation. Published by Standards Australia on 23 July 2015.	The whole
Regulation 6, which amends Schedule 11 to the Principal Regulations.	AS/NZS 4859.1:2002 Materials for the thermal insulation of buildings – General criteria and technical provisions. Published by Standards Australia/Standards New Zealand on 15 October 2002 and reissued in December 2006 incorporating Amendment No. 1.	The whole
Regulation 7, which amends Schedule 21 to the Principal Regulations.	AS/NZS 4847.2:2010 Self ballasted lamps for general lighting services – Part 2: Minimum Energy Performance Standards (MEPS) requirements. 2nd Edition published by Standards Australia/Standards New Zealand on 21 May 2010.	The whole
Regulation 7, which amends Schedule 21 to the Principal Regulations.	International Electrotechnical Commission Technical Report 61341 Method of measurement of centre beam intensity and beam angle(s) of reflector lamps, Edition 2.0 published by the International Electrotechnical Commission on 18 February 2010.	The whole

A copy of the material applied, adopted or incorporated by the Regulations has been lodged with the Clerk of the Parliaments and is available for inspection by the public, free of charge, during normal business hours at the Essential Services Commission, Level 37, 2 Lonsdale Street, Melbourne 3000, telephone (03) 9032 1300.

HON. LILY D'AMBROSIO MP Minister for Energy and Resources

Local Government Act 1989

SCHEDULE 11 CLAUSE 4

Designation of Tow Away Areas 2016 World Superbike Championship 2016 WD-40 Phillip Island SuperSprint 2016 Australian Motorcycle Grand Prix

Clause 4 Schedule 11 to the **Local Government Act 1989** provide Councils with the power to tow away and impound vehicles which are causing an unlawful obstruction or are unlawfully parked or left standing in an area designated by the Minister, and to charge the owner of the vehicle a fee up to the amount of the fee set for the purposes of clause 3(1)(c).

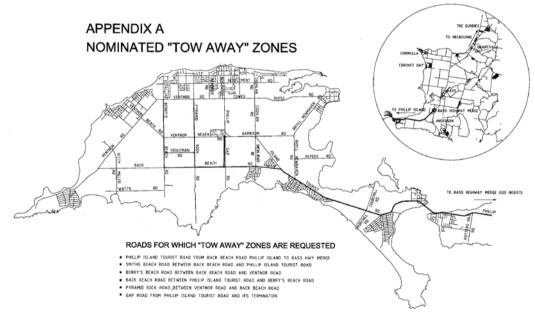
For the purpose of these provisions, I, Hon. Luke Donnellan, Minister for Roads and Road Safety, designate the areas contained in the reservations of the roads listed in the following as tow away areas.

THE SCHEDULE

A list of all the roads, streets and lanes included in this designation of tow away areas within the Shire of Bass Coast is detailed below.

- Phillip Island Tourist Road from Back Beach Road, Phillip Island to Bass Highway, Merge;
- Smiths Beach Road between Back Beach Road and Phillip Island Tourist Road;
- Berry's Beach Road between Back Beach Road and Ventnor Road;
- Back Beach Road between Phillip Island Tourist Road and Berry's Beach Road;
- Pyramid Rock Road between Ventnor Road and Back Beach Road; and
- Gap Road from Phillip Island Road and its termination.

The tow away areas listed above are to operate from 12.01 am on Friday 26 February 2016 to 11.59 pm on Sunday 28 February 2016; and 12.01 am on Friday 15 April 2016 to 11.59 pm on Sunday 17 April 2016; 12.01 am on Friday 21 October 2016 to 11.59 pm on Sunday 23 October 2016, 24 hours per day on both sides of every street, road and lane.



Dated 3 March 2016

HON. LUKE DONNELLAN MP Minister For Roads and Road Safety

Major Transport Projects Facilitation Act 2009

(Section 15)

APPOINTMENT OF PROJECT PROPONENT FOR A DECLARED PROJECT

I, Luke Donnellan, Minister for Roads and Road Safety, in accordance with section 15(1) of the **Major Transport Projects Facilitation Act 2009**, appoint VicRoads as the Project Proponent for the declared project known as the Darebin–Yarra Trail Link.

This notice takes effect on the date it is published in the Government Gazette.

THE HON. LUKE DONNELLAN MP Minister for Roads and Road Safety

Occupational Health and Safety Act 2004

OCCUPATIONAL HEALTH AND SAFETY REGULATIONS 2007

Notice of Amendment of Major Hazard Facility Licence

On 4 February 2016, the Licence to Operate a Major Hazard Facility MHL 008/04 held by APA GasNet Australia (Operations) Pty Ltd for the facility located at Dandenong LNG Facility, 180 Greens Road, Dandenong, Victoria 3175, for the period expiring on 22 February 2019 was amended to MHL 008/05 in accordance with regulation 6.1.34 of the Occupational Health and Safety Regulations 2007.

CLARE AMIES
Chief Executive
Delegate of the Victorian WorkCover Authority

Plant Biosecurity Act 2010

ORDER DECLARING A RESTRICTED AREA IN VICTORIA IN VICTORIA FOR THE CONTROL OF GIANT PINE SCALE

I, Jaala Pulford, Minister for Agriculture, being of the reasonable suspicion that giant pine scale (*Marchalina hellenica* (Gennadius)) is present in Victoria, make the following Order under section 32(1) of the **Plant Biosecurity Act 2010**, declaring the area described in clause 6 of this Order to be a restricted area:

1. Objective

The objectives of this Order are –

- (a) to declare a restricted area for the control of giant pine scale in Victoria; and
- (b) to specify the prohibitions, restrictions and requirements which are to operate in relation to the restricted area.

2. Authorising provision

This Order is made under section 32(1) of the **Plant Biosecurity Act 2010** ('the Act').

3. Commencement

This Order comes into operation on the day that it is published in the Government Gazette.

4. Revocation

The Order made under section 32 of the Act, and published in the Government Gazette S71 on 31 March 2015, is **revoked**.

5. Definitions

In this Order -

giant pine scale host plant means any plant or plant product, specified in clause 7, excepting plants in tissue culture;

giant pine scale host material means any giant pine scale host plant, agricultural equipment or used package.

601

6. Declaration of restricted area for the control of giant pine scale

The area described in the Schedule is declared to be a restricted area for the control of giant pine scale.

7. Affected plants and materials

This Order affects the following plants –

Pines	Firs	Spruces
Pinus radiata	Abies cephalonica	Picea engelmanni
Pinus halepensis	Abies nordmenniana	Picea orientalis
Pinus brutia		
Pinus pinea		
Pinus laricio tauricus		
Pinus sosnowskyi		
Pinus sylvestris		
Pinus kochiana		
Pinus nigra salzmannii		

8. Prohibitions, restrictions and requirements

- The removal of any giant pine scale host material from the restricted area described in clause 6 and the Schedule is prohibited.
- The pruning or destruction of any giant pine scale host plant in the restricted area is (2) prohibited.
- (3) Subclauses (1) and (2) do not apply to a person who removes any giant pine scale host material from the restricted area, or prunes or destroys any giant pine scale host plant, under and in accordance with a permit issued by an inspector under the Act and complies with any conditions set out in the permit.

9. **Inspector may issue directions**

An inspector is authorised to issue a direction to any person –

- requiring the person to (a)
 - take measures including destruction or pruning of any giant pine scale host (i) plant where this is considered necessary to control or prevent the spread of giant pine scale from the restricted area; or
 - apply, to any giant pine scale host plant, any treatment for the purpose of (ii) controlling giant pine scale, including the application of chemicals registered. approved or permitted for the purpose of controlling giant pine scale; or
 - (iii) clean equipment used in the destruction, pruning or mulching of giant pine scale host plants; or
- (b) prohibiting the planting or propagation of any giant pine scale host plants.

10. **Expiry**

This Order remains in force for a period of 12 months after the day that it is published in the Government Gazette.

Schedule

The area of land bounded by a line commencing at the intersection of Burwood Highway and Mount Dandenong Tourist Road, then in a north-easterly direction along Mount Dandenong Tourist Road to the intersection of Mount Dandenong Tourist Road and Olinda-Monbulk Road, then in a south-easterly direction along Olinda-Monbulk Road to the intersection of Olinda-Monbulk Road and Monbulk Road, then in a north-easterly direction along Monbulk Road and Parker Road, then in a northerly-easterly direction along parker Road to the intersection of Parker Road, which becomes Monbulk-Seville Road to the intersection of Monbulk-Seville Road and Beenak Road, then in an easterly direction along Beenak Road to the intersection of Beenak Road and Healesville-Koo Wee Rup Road, then in a southerly direction along Healesville-Koo Wee Rup Road to the intersection of Healesville-Koo wee rup Road and Beenak Road, then in a south-easterly direction along Beenak Road to the intersection of Beenak Road and Gembrook-Launching Place Road, then in a southerly direction Gembrook-Launching Place Road, to the intersection of Gembrook-Launching Place Road and Beenak East Road, then in an easterly direction along Beenak East Road to the intersection of Beenak East Road and Gembrook-Tonimbuk Road, then in a south-easterly direction along Gembrook-Tonimbuk Road, which becomes the Bunyip - Tonimbuk Road, to the intersection of the Bunyip-Tonimbuk Road and the Princes Highway, then in a westerly direction along the Princes Highway to the intersection of the Princes Highway and Soldiers Road, then in a southerly direction along Soldiers Road to the intersection of Soldiers Road and Thompsons Road, then in a westerly direction along Thompsons Road to the intersection of Thompsons Road and the Mornington Peninsula Freeway, then in a northerly direction along the Mornington Peninsula Freeway to the intersection of the Mornington Peninsula Freeway and Springvale Road, then in northerly direction along Springvale Road to the intersection of Springvale Road and Heatherton Road, then in a westerly direction along Heatherton Road, which becomes Kingston Road, to the intersection of Kingston Road and Warrigal Road, then in a northerly direction along Warrigal Road to the intersection of Warrigal Road and Keys Road, then in a westerly direction along Keys Road to the intersection of Keys Road and Chesterville Road, then in a northerly direction along Chesterville Road to the intersection of Chesterville Road and Wickham Road, then in a westerly direction along Wickham Road to the intersection of Wickham Road and Chapel Road, then in a northerly direction along Chapel Road to the intersection of Chapel Road and South Road, then in a westerly direction along South Road to the intersection of South Road and Tucker Road, then in a northerly direction along Tucker Road to the intersection of Tucker Road and North Road, then in an easterly direction along North Road to the intersection of North Road and Koornang Road, then in a northerly direction along Koornang Road to the intersection of Koornang Road and the Princes Highway, then in a north-westerly direction along the Princes Highway to the intersection of the Princes Highway and Glenferrie Road, then in a northerly direction along Glenferrie Road to the intersection of Glenferrie Road and Riversdale Road, then in an easterly direction along Riversdale Road to the intersection of Riversdale Road and Station Street, then in a southerly direction along Station Street to the intersection of Station Street and Eley Road, then in an easterly direction along Eley Road to the intersection of Eley Road and Blackburn Road, then in a southerly direction along Blackburn Road to the intersection of Blackburn Road and Burwood Highway, then in an easterly direction along Burwood Highway to the point of commencement.

Notes

Section 33 of the Act provides that it is an offence for a person to knowingly cause or permit the movement of any plant, plant product, plant vector, used package, used equipment, earth material or beehive to which the declaration of the restricted area applies into, within or from that area or to contravene any prohibition, restriction or requirement specified in this order, unless authorised to do so by a permit issued by an inspector and in accordance with that permit. A maximum penalty of 60 penalty units applies in the case of a natural person and 300 penalty units in the case of a body corporate.

Section 35(2) of the Act provides that an order under section 32 may authorise an inspector to issue directions to any person to do any of the things listed in section 35(1). Section 35(3) of the Act provides that a person must nor contravene any direction of an inspector under section 35(2). A penalty of 60 penalty units applies.

Terms used in this Order that are defined in the Act have that meaning.

Dated 24 March 2016

HON. JAALA PULFORD MP Minister for Agriculture

Swinburne University of Technology Act 2010

Governance and Administration Statute 2012 SWINBURNE UNIVERSITY OF TECHNOLOGY

Notice of Promulgation

In accordance with section 41(3) of the Swinburne University of Technology Governance and Administration Statute 2012, the following regulations made under the abovementioned statute are hereby promulgated:

• Election (Amendment) Regulations 2016

The regulations come into operation on the date of publication of this notice.

Copies of the regulations are available on the Swinburne University of Technology website.

TOM ROWAN University Secretary Swinburne University of Technology

BASS COAST PLANNING SCHEME

Notice of Approval of Amendment Amendment C134

The Minister for Planning has approved Amendment C134 to the Bass Coast Planning Scheme.

The Amendment comes into operation on the date this notice is published in the Government Gazette.

The Amendment updates the Municipal Strategic Statement at Clause 21 and the Cultural Heritage Policy at Clause 22.03; deletes the Cultural Heritage Precinct Policy at Clause 22.04; updates Schedule 1 to the Significant Landscape Overlay at Clause 42.03; updates the Schedule to the Public Acquisition Overlay at Clause 45.01; corrects a number of mapping anomalies; and updates the Schedule to Clause 61.03.

A copy of the Amendment can be inspected, free of charge, at the Department of Environment, Land, Water and Planning website at www.delwp.vic.gov.au/public-inspection and free of charge, during office hours, at the offices of the Bass Coast Shire Council, 76 McBride Avenue, Wonthaggi.

RACHAEL JOINER

Director

Planning Services and Impact Assessment Department of Environment, Land, Water and Planning

Planning and Environment Act 1987 BOROONDARA PLANNING SCHEME

Notice of Approval of Amendment

Amendment C178

The Minister for Planning has approved Amendment C178 to the Boroondara Planning Scheme.

The Amendment comes into operation on the date this notice is published in the Government Gazette.

The Amendment introduces permanent heritage controls to 14 heritage places and one heritage precinct, removes heritage controls from 165 Whitehorse Road, Deepdene, and 1045 Burke Road, Hawthorn East, and introduces a new statement of significance and reference document at Clause 22.05 (Heritage Policy).

A copy of the Amendment can be inspected, free of charge, at the Department of Environment, Land, Water and Planning website at www.delwp.vic.gov.au/public-inspection and free of charge, during office hours, at the offices of the Boroondara City Council, 8 Inglesby Road, Camberwell.

RACHAEL JOINER

Director

Planning Services and Impact Assessment Department of Environment, Land, Water and Planning

BRIMBANK PLANNING SCHEME

Notice of Approval of Amendment

Amendment C161

The Minister for Planning has approved Amendment C161 to the Brimbank Planning Scheme.

The Amendment comes into operation on the date this notice is published in the Government Gazette.

The Amendment rezones 51 and 63A Regan Street, St Albans, from Industrial 1 Zone to General Residential Zone Schedule 1 and Urban Floodway Zone; applies the Environmental Audit Overlay; applies Schedule 9 to the Development Plan Overlay; and deletes the Special Building Overlay from the land.

A copy of the Amendment can be inspected, free of charge, at the Department of Environment, Land, Water and Planning website at www.delwp.vic.gov.au/public-inspection and free of charge, during office hours, at the offices of the Brimbank City Council, 6–18 Alexandra Avenue, Sunshine.

RACHAEL JOINER

Director

Planning Services and Impact Assessment Department of Environment, Land, Water and Planning

Planning and Environment Act 1987

CORANGAMITE PLANNING SCHEME

Notice of Approval of Amendment

Amendment C42

The Minister for Planning has approved Amendment C42 to the Corangamite Planning Scheme.

The Amendment comes into operation on the date this notice is published in the Government Gazette.

The Amendment changes the mapped extent of land included in the Significant Landscape Overlay Schedule 1 for the volcanic geological features of Mount Koang, Wiridgil Hills, Mount Myrtoon, Staughton Hill and Cobrico Swamp.

A copy of the Amendment can be inspected, free of charge, at the Department of Environment, Land, Water and Planning website at www.delwp.vic.gov.au/public-inspection and free of charge, during office hours, at the offices of the Corangamite Shire Council, 181 Manifold Street, Camperdown.

RACHAEL JOINER Director Planning Services and Impact Assessment

Department of Environment, Land, Water and Planning

GREATER BENDIGO PLANNING SCHEME

Notice of Approval of Amendment Amendment C193

The Minister for Planning has approved Amendment C193 to the Greater Bendigo Planning Scheme.

The Amendment comes into operation on the date this notice is published in the Government Gazette.

The Amendment rezones 428 Calder Highway, Maiden Gully, from Farming Zone to General Residential Zone and applies the Bushfire Management Overlay to the land.

The Minister has granted the following permit under Division Five Part Four of the Act:

Permit No.	Description of Land
DS/873/2013	428 Calder Highway, Maiden Gully

A copy of the Amendment can be inspected, free of charge, at the Department of Environment, Land, Water and Planning website at www.delwp.vic.gov.au/public-inspection and free of charge, during office hours, at the offices of the Greater Bendigo City Council, Planning Department, Hopetoun Mill, 15 Hopetoun Street, Bendigo.

RACHAEL JOINER
Director
Planning Services and Impact Assessment
Department of Environment, Land, Water and Planning

Planning and Environment Act 1987

GREATER BENDIGO PLANNING SCHEME

Notice of Approval of Amendment Amendment C216

The Minister for Planning has approved Amendment C216 to the Greater Bendigo Planning Scheme.

The Amendment comes into operation on the date this notice is published in the Government Gazette.

The Amendment:

- rezones land along Barnard Street in Bendigo between Water Street and Arnold Street and part of the road reserves of Water Street and Uley Street from General Residential Zone to Residential Growth Zone as shown on Planning Scheme Map No. 19;
- rezones land along Joseph Street in Bendigo and part of the road reserves of Water Street, Joseph Street and Arnold Street near the Bendigo Creek from Commercial 2 Zone to Residential Growth Zone as shown on Planning Scheme Map No. 19;
- rezones land along the west side of Bridge Street in Bendigo between Park Road and Arnold Street, 79 Arnold Street, Bendigo, and part of the road reserves of Water Street, Uley Street, Cemetery Street and Bridge Lane from Commercial 2 Zone to Commercial 1 Zone as shown on Planning Scheme Map No. 19;
- rezones land along the east side of Bridge Street in Bendigo between Chapel Street and Arnold Street and part of the road reserves of Water Street, Joseph Street and Arnold Street from Commercial 2 Zone to Commercial 1 Zone as shown on Planning Scheme Map No. 19;

- rezones the road reserve of Park Road in Bendigo and land forming part of the Chinese Precinct between Bridge Street/Chapel Street, Farmers Lane and Bridge Street and land at 12–14 Bridge Street, Bendigo, and part of the road reserve of Joseph Street from Commercial 2 Zone to Public Park and Recreation Zone as shown on Planning Scheme Map No. 19;
- rezones the unnamed road reserve off Water Street from Commercial 2 Zone to Public Park and Recreation Zone as shown on Planning Scheme Map No. 19;
- rezones land at 109–111 Lucan Street, Bendigo, 78, 80 and 82 Arnold Street, Bendigo, 62 and 64 Bridge Street, Bendigo, and part of the road reserves of Uley Street, Bridge Street and Bailes Street from General Residential Zone to Commercial 1 Zone as shown on Planning Scheme Map No. 19;
- rezones land at 84–86, 88 and 90 Barnard Street, Bendigo, from General Residential Zone to Commercial 1 Zone as shown on Planning Scheme Map No. 19;
- rezones land at 138 and 140 Arnold Street, North Bendigo, and 1 Stewart Street, North Bendigo, and part of the road reserve of Stewart Street from General Residential Zone to Commercial 1 Zone as shown on Planning Scheme Map No. 19;
- rezones land at 192 and 187–189 Arnold Street, North Bendigo, from General Residential Zone to Commercial 1 Zone as shown on Planning Scheme Map No. 19;
- rezones land known as part of 61–77 Nolan Street, Bendigo, from Public Use Zone, Education to General Residential Zone as shown on Planning Scheme Map No. 19;
- deletes the Heritage Overlay (HO4 Drought Street Precinct) from land known as 10, 12, 14, 20, 24, Units 1–5 24, 28 and 30 Drought Street, North Bendigo, and 145 and 147 Arnold Street, North Bendigo, and from part of the road reserves of Drought Street and Arnold Street as shown on Planning Scheme Map No. 19HO;
- applies a new Design and Development Overlay (Clause 43.01), Schedule 21 to land within the Bridge Street Activity Area as shown on Planning Scheme Map 19DDO;
- applies a new Design and Development Overlay (Clause 43.02), Schedule 22 to land within the Health Precinct as shown on Planning Scheme Map 19DDO;
- deletes the Neighbourhood Character Overlay (Clause 43.05), Schedule 1 Bendigo Early Settlement Residential Character (NCO1) from land along the south side of Barnard Street in Bendigo between Water Street and Arnold Street (including part of the road reserves of Water Street and Uley Street), from land along the north side of Arnold Street in Bendigo between Bailes Street and Lucan Street (including part of the road reserves of Arnold Street, Bridge Street and Uley Street), from land along the south side of Lucan Street in Bendigo between Arnold Street and Bayne Street (including part of the road reserve of Bayne street), and along Bayne Street in Bendigo between Lucan Street and Stewart Street (including part of the road reserves of Harney Street and Thunder Street) as shown on Planning Scheme Map No. 19NCO;
- deletes the Parking Overlay (Clause 45.09), Schedule 1 from land forming part of the Bridge Street Activity Area in Bendigo between Park Road, Barnard Street, Arnold Street and the Bendigo Creek as shown on Planning Scheme Map 19PO;
- applies a new Parking Overlay (Clause 45.09), Schedule 2 to land within the Bridge Street Activity Area between Park Road, Barnard Street and the Bendigo Creek and along Arnold Street and the Health Precinct, which includes land along Lucan Street, Bayne Street, Stewart Street and Drought Street as shown on Planning Scheme Map 19PO;
- amends Clause 21.04 (Strategic Directions) of the Municipal Strategic Statement to include a new notation on the Bendigo Urban Area Strategic Framework Plan to recognise the Hospital Precinct as a mixed use and specialised activity centre;
- amends Clause 21.07 (Economic Development) of the Municipal Strategic Statement to include new policy direction for the Hospital Precinct, including new objectives, strategies and implementation actions;

- amends Clause 21.10 (Reference Documents) of the Municipal Strategic Statement to include the 'Hospital Precinct Structure Plan, 2014' as a new reference document;
- inserts a new Clause 22.30 (Hospital Precinct Medical Centres) within the Local Planning Policies to guide decision-making in relation to medical centre applications within the Hospital Precinct:
- inserts a new Clause 32.07 (Residential Growth Zone) and a new Schedule 1 to the Greater Bendigo Planning Scheme to support a concentration and diverse range of uses which are encouraged to be mixed vertically in the Hospital Precinct;
- inserts a new Schedule 21 to Clause 43.01 (Design and Development Overlay) to guide the design and built form of new development within the Bridge Street Activity Area;
- inserts a new Schedule 22 to Clause 43.01 (Design and Development Overlay) to guide the design and built form of new development within the Health Precinct;
- amends the existing Schedule 1 to Clause 45.09 (Parking Overlay) to make minor changes to
 one objective, to include a reference to sustainable transport initiatives in another and to revise
 the cash in lieu contribution per car space from \$10,000 to \$10,561.67 per car space (no GST);
 and
- inserts a new Schedule 2 to Clause 45.09 (Parking Overlay) to guide the provision of parking in the Bridge Street Activity Area and the Health Precinct.

A copy of the Amendment can be inspected, free of charge, at the Department of Environment, Land, Water and Planning website at www.delwp.vic.gov.au/public-inspection and free of charge, during office hours, at the offices of the Greater Bendigo City Council, Planning and Development Unit, Hopetoun Mill Office, 15 Hopetoun Street, Bendigo.

RACHAEL JOINER
Director
Planning Services and Impact Assessment
Department of Environment, Land, Water and Planning

Planning and Environment Act 1987

GREATER BENDIGO PLANNING SCHEME

Notice of Approval of Amendment Amendment C218

The Minister for Planning has approved Amendment C218 to the Greater Bendigo Planning Scheme.

The Amendment comes into operation on the date this notice is published in the Government Gazette.

The Amendment rezones land along the southern entrance into central Bendigo between Shamrock Street, Golden Square, and Short Street, Bendigo, from Commercial 2 Zone to Commercial 1 Zone, corrects zoning anomalies in the area and applies the Design and Development Overlay (Schedule 20 – High Street Boulevard) to guide the built form of future development.

A copy of the Amendment can be inspected, free of charge, at the Department of Environment, Land, Water and Planning website at www.delwp.vic.gov.au/public-inspection and free of charge, during office hours, at the offices of the Greater Bendigo City Council, Planning and Development Unit, Hopetoun Mill Office, 15 Hopetoun Street, Bendigo.

RACHAEL JOINER
Director
Planning Services and Impact Assessment
Department of Environment, Land, Water and Planning

LATROBE PLANNING SCHEME

Notice of Approval of Amendment

Amendment C94

The Minister for Planning has approved Amendment C94 to the Latrobe Planning Scheme.

The Amendment comes into operation on the date this notice is published in the Government Gazette.

The Amendment introduces Clause 45.09 – Parking Overlay into the Latrobe Planning Scheme; applies Schedules 1 and 2 to Clause 45.09 to land in the Traralgon and Morwell activity centres; updates Clauses 21.05 and 21.07 of the Municipal Strategic Statement; corrects planning scheme maps affecting land at 100 Cairnbrook Road, Glengarry; and updates the Schedule to Clause 61.03.

A copy of the Amendment can be inspected, free of charge, at the Department of Environment, Land, Water and Planning website at www.delwp.vic.gov.au/public-inspection and free of charge, during office hours, at the offices of the Latrobe City Council, 141 Commercial Road, Morwell.

RACHAEL JOINER

Director

Planning Services and Impact Assessment Department of Environment, Land, Water and Planning

Planning and Environment Act 1987

MANSFIELD PLANNING SCHEME

Notice of Approval of Amendment

Amendment C38

The Minister for Planning has approved Amendment C38 to the Mansfield Planning Scheme.

The Amendment comes into operation on the date this notice is published in the Government Gazette.

The Amendment rezones land at 4480 Mansfield-Woods Point Road, Kevington, from Public Conservation and Resource Zone to Rural Conservation Zone.

A copy of the Amendment can be inspected, free of charge, at the Department of Environment, Land, Water and Planning website at www.delwp.vic.gov.au/public-inspection and free of charge, during office hours, at the offices of the Mansfield Shire Council, 33 Highett Street, Mansfield.

RACHAEL JOINER

Planning Services and Impact Assessment Department of Environment, Land, Water and Planning

Planning and Environment Act 1987

MOYNE PLANNING SCHEME Notice of Approval of Amendment Amendment C55

The Minister for Planning has approved Amendment C55 to the Moyne Planning Scheme.

The Amendment comes into operation on the date this notice is published in the Government Gazette.

The Amendment implements the 'Port Fairy Heritage Review 2006-2012 (2012)' and the 'Review of the Moyne Shire Heritage Study Stage 2, 2006 (2013)' as it relates to Port Fairy and surrounds by amending the Local Planning Policy Framework, applying 15 new heritage precincts, 1 precinct extension and 8 new individual places, making minor changes to existing provisions and inserting 'Moyne Shire Heritage Overlay Planning Permit Exemptions Incorporated Document March 2015' in the Schedule to Clause 81.01.

A copy of the Amendment can be inspected, free of charge, at the Department of Environment, Land, Water and Planning website at www.delwp.vic.gov.au/public-inspection and free of charge, during office hours, at the offices of the Moyne Shire Council, Princes Street, Port Fairy.

RACHAEL JOINER
Director
Planning Services and Impact Assessment
Department of Environment, Land, Water and Planning

Planning and Environment Act 1987

YARRA PLANNING SCHEME

Notice of Approval of Amendment

Amendment C213

The Minister for Planning has approved Amendment C213 to the Yarra Planning Scheme.

The Amendment comes into operation on the date this notice is published in the Government Gazette.

The Amendment amends the schedule to Clause 43.01 (Heritage Overlay) and Planning Scheme Map 6HO to apply interim heritage controls to 50 York Street, Richmond, until 28 November 2016.

A copy of the Amendment can be inspected, free of charge, at the Department of Environment, Land, Water and Planning website at www.delwp.vic.gov.au/public-inspection and free of charge, during office hours, at the offices of the Yarra City Council, Richmond Town Hall, 333 Bridge Road, Richmond.

RACHAEL JOINER
Director
Planning Services and Impact Assessment
Department of Environment, Land, Water and Planning

ORDERS IN COUNCIL

Major Transport Projects Facilitation Act 2009

RESERVATION OF SURPLUS CROWN LAND

Order in Council

The Governor in Council under section 183(2) of the **Major Transport Projects Facilitation Act 2009** Orders that the surplus Crown land described in the Schedule attached to the Order in Council be reserved for the public purposes specified therein.

This Order takes effect from the date that it is published in the Government Gazette.

Dated 5 April 2016 Responsible Minister: LUKE DONNELLAN MP Minister for Roads and Road Safety

ANDREW ROBINSON Clerk of the Executive Council

SCHEDULE

Major Transport Projects Facilitation Act 2009 RESERVATION OF SURPLUS CROWN LAND

LEGL plan	Sheet	Description	Public
number	number		purpose
14./14-064	1	All land coloured pink except the land shown as Lot 1 on TP 694446 (also known as Crown Allotment 2705)	Road

Valuation of Land Act 1960

PROCLAMATION OF MOUNT BAW BAW ALPINE RESORT MANAGEMENT BOARD AS A RATING AUTHORITY

Order in Council

The Governor in Council, under section 2 of the **Valuation of Land Act 1960**, proclaims an amendment to the proclamation made under section 2 of that Act dated 10 November 2015, and published in the Government Gazette on 12 November 2015 on page 2415, by inserting the word 'Mount' before 'Baw Baw Alpine Resort Management Board'.

The Order comes into effect on the date it is published in the Government Gazette.

Dated 5 April 2016 Responsible Minister: HON RICHARD WYNNE MP Minister for Planning

ANDREW ROBINSON Clerk of the Executive Council

This page was left blank intentionally

This page was left blank intentionally

SUBORDINATE LEGISLATION ACT 1994 NOTICE THAT STATUTORY RULES ARE OBTAINABLE

Notice is hereby given under section 17(3) of the **Subordinate Legislation Act 1994** that the following Statutory Rules were first obtainable from SAI Global Bookshop, 85 Buckhurst Street, South Melbourne, on the date specified:

15. Statutory Rule: Geothermal

Energy Resources

Regulations 2016

Authorising Act: Geothermal

Energy Resources

Act 2005

Date first obtainable: 1 April 2016

Code C

16. Statutory Rule: Victorian Energy

Efficiency Target Amendment (Ceiling Insulation and Incandescent

Lighting)

Regulations 2016

Authorising Act: Victorian Energy

Efficiency Target

Act 2007

Date first obtainable: 1 April 2016

Code A

17. Statutory Rule: Magistrates'

Court General Civil Procedure (Miscellaneous Amendments) Rules 2016

Authorising Act: Magistrates' Court

Act 1989

Date first obtainable: 1 April 2016

Code B

PRICING FOR SPECIAL GAZETTE, PERIODICAL GAZETTE AND VICTORIAN LEGISLATION

Retail price varies according to the number of pages in each Victoria Government Special Gazette, Victoria Government Periodical Gazette and Victorian legislation. The table below sets out the prices that apply.

Price Code	No. of Pages (Including cover and blank pages)	Price*
A	1–16	\$4.00
В	17–32	\$6.00
С	33–48	\$8.20
D	49–96	\$12.90
Е	97–144	\$16.60
F	145–192	\$19.70
G	193–240	\$22.70
Н	241–288	\$24.10
I	289–352	\$27.20
J	353–416	\$31.70
K	417–480	\$36.20
L	481–544	\$42.20
M	545–608	\$48.25
N	609–672	\$53.35
О	673–736	\$60.30
P	737–820	\$66.45
#Q	821–886	\$72.25
#R	887–950	\$77.05
#S	951–1016	\$82.30
#T	1017–1080	\$87.40
#U	1081–1146	\$92.65
#V	1147–1210	\$98.10
#W	1211–1276	\$103.20
#X	1277–1340	\$108.80
#Y	1341–1406	\$113.70

Price Code	No. of Pages (Including cover and blank pages)	Price*
#Z	1407–1470	\$119.05
#ZA	1471–1536	\$124.70
#ZB	1537–1610	\$129.45
#ZC	1611–1666	\$134.90
#ZD	1667–1730	\$140.00
#ZE	1731–1796	\$145.65
#ZF	1797–1860	\$150.90
#ZG	1861–1926	\$155.85
#ZH	1927–1990	\$161.50
#ZI	1991–2056	\$166.60

^{*} All prices include GST

[#] Printed as two volumes

bluestar****PRINT

The *Victoria Government Gazette* is published by Blue Star Print with the authority of the Government Printer for the State of Victoria

© State of Victoria 2016

This publication is copyright. No part may be reproduced by any process except in accordance with the provisions of the Copyright Act.

Address all enquiries to the Government Printer for the State of Victoria
Level 2, 1 Macarthur Street
Melbourne 3002
Victoria Australia

How To Order		
	Retail & Mail Sales	Victoria Government Gazette Level 5, 460 Bourke Street Melbourne 3000
		PO Box 1957 Melbourne 3001
		DX 106 Melbourne
(Telephone	(03) 8523 4601
FAX	Fax	(03) 9600 0478
	email	gazette@bluestargroup.com.au

Recommended Retail Price \$2.10 (includes GST)