

Victoria Government Gazette

No. S 164 Thursday 26 May 2016 By Authority of Victorian Government Printer

Road Management Act 2004

ROAD DECLARATIONS

VicRoads, pursuant to sections 11 and 14 of the **Road Management Act 2004**, upon publication of this notice declares or revokes the roads described in the Schedule and on the plans attached.

The effects of these Road Declarations on road names are described in Table 1.

SCHEDULE

FREEWAY

a) That part of Hume Freeway identified by hatching on the plan numbered GP21637 is declared as described in the legend in the said plan.

ARTERIAL ROAD

- b) Those parts of Baxter–Tooradin Road identified by hatching on the plans numbered GP21635 and GP22963 are declared as described in the legend in the said plans.
- c) Those parts of Hall Road identified by hatching on the plan numbered GP22396 are declared as described in the legend in the said plan.
- d) Those parts of Cobden–Terang Road and Peterborough Road identified by hatching on the plan numbered GP338AR are revoked or declared as described in the legend in the said plan.

MUNICIPAL ROAD

- e) Those parts of Cobden–Terang Road and Estcourt Street identified by hatching on the plan numbered GP63MU are declared as described in the legend in the said plan.
- f) Those parts of Fultons Road and Hawkins Road identified by hatching on the plan numbered GP21522 are declared as described in the legend in the said plan.

EFFECTS ON ROAD NAMES

- 1. Names in Column 2 are existing Vicmap Address names, which are unaffected by this notice.
- 2. Names in Column 1 are for VicRoads administrative purposes only and are independent of names in Column 2.
- 3. Names in Column 2 may not apply to the whole length of the road and are for general information only.

FREEWAY

GP Number	VicRoads Administrative Road Name Column 1	Vicmap Address Road Name (for property addressing purposes) Column 2
GP21637	Hume Freeway	Not Applicable

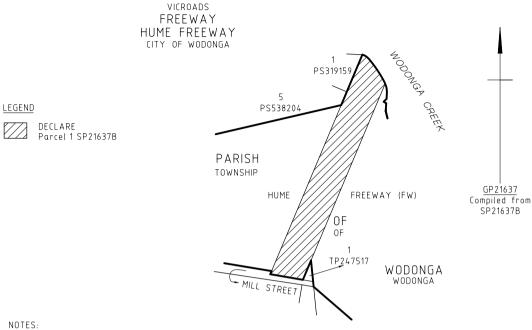
ARTERIAL ROADS

GP Number	VicRoads Administrative Road Name Column 1	Vicmap Address Road Name (for property addressing purposes) Column 2
GP21635 GP22963	Baxter-Tooradin Road	Not detailed – Road boundary adjustments only
GP22396	Hall Road	Hall Road

GP338AR	Cobden-Terang Road	Cobden–Terang Road Estcourt Street
	Peterborough Road	Peterborough Road
	Note: Former administrative name ceases where revoked	

MUNICIPAL ROAD

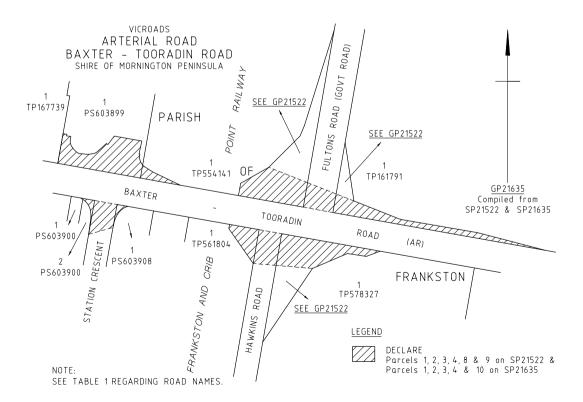
GP Number	VicRoads Administrative Road Name Column 1	Vicmap Address Road Name (for property addressing purposes) Column 2
GP63MU	Not applicable	Cobden-Terang Road Estcourt Street
GP21522	Not applicable	Not detailed – Road boundary adjustments only

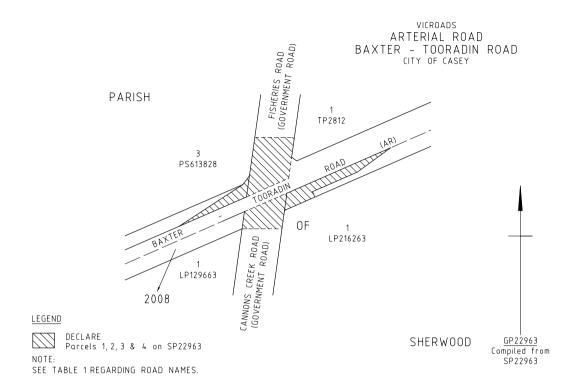


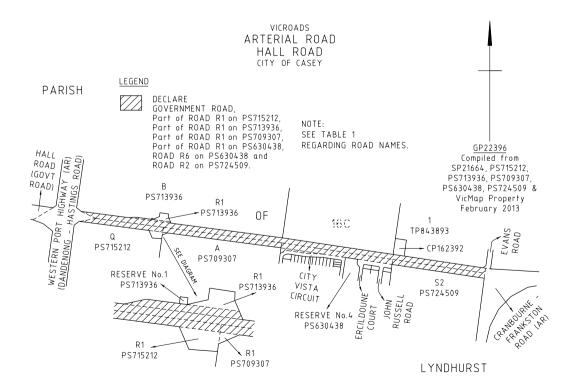
THE HEAVIEST LINE INDICATES:

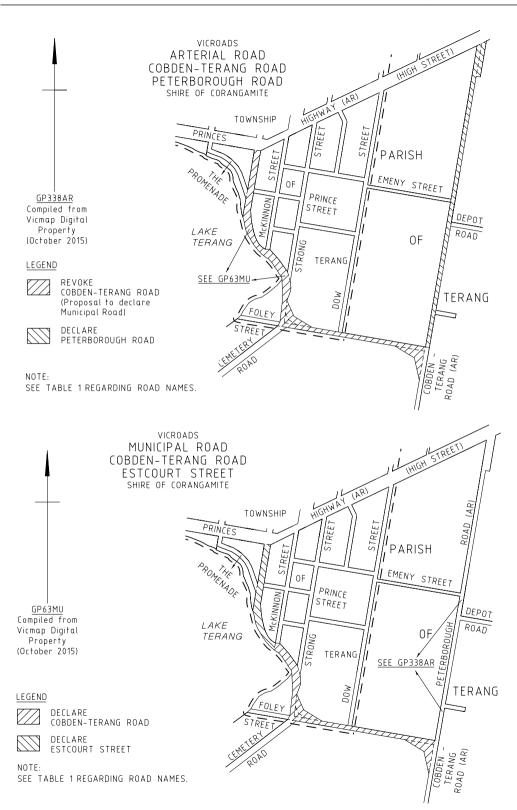
1. A RESTRICTION OF ACCESS.

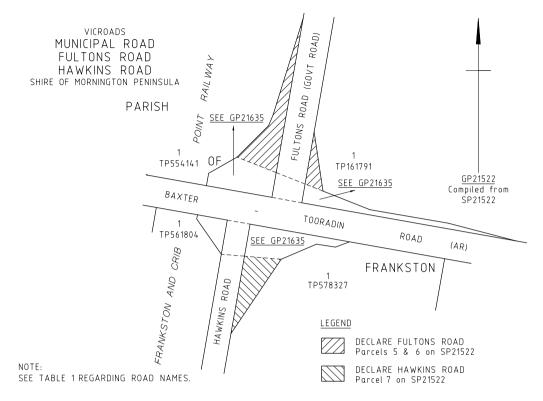
2. THE LIMITS OF THE FREEWAY RESERVATION.











Dated 23 May 2016

PETER TODD Chief Operating Officer VicRoads

This page was left blank intentionally

bluestar ** PRINT

The Victoria Government Gazette is published by Blue Star Print with the authority of the Government Printer for the State of Victoria

© State of Victoria 2016

This publication is copyright. No part may be reproduced by any process except in accordance with the provisions of the Copyright Act.

Address all enquiries to the Government Printer for the State of Victoria
Level 2, 1 Macarthur Street
Melbourne 3002
Victoria Australia

How To Order				
	Retail & Mail Sales	Victoria Government Gazette Level 5, 460 Bourke Street Melbourne 3000		
		PO Box 1957 Melbourne 3001		
		DX 106 Melbourne		
	Telephone	(03) 8523 4601		
FAX	Fax	(03) 9600 0478		
	email	gazette@bluestargroup.com.au		