

Victoria Government Gazette

No. S 213 Thursday 30 June 2016 By Authority of Victorian Government Printer

Road Management Act 2004

ROAD DECLARATIONS AND DISCONTINUANCE

ROAD DECLARATIONS

VicRoads, pursuant to sections 11 and 14 of the **Road Management Act 2004**, upon publication of this notice declares, renames or revokes the roads described in Schedule A and on the plans attached.

ROAD DISCONTINUANCE

VicRoads, pursuant to section 12 of the **Road Management Act 2004**, upon publication of this notice discontinues part of the road described in Schedule B and on the plan attached and approves the sale of the surplus land as provided in section 94 of the **Transport Integration Act 2010** and as delegated by the Minister for Roads and Road Safety under section 31 of the latter said Act.

The effects of these Road Declarations and Road Discontinuance on road names are described in Table 1

SCHEDULE A

FREEWAY

- a) Those parts of Monash Freeway identified by hatching on the plan numbered GP22816 are revoked as described in the legend in the said plan.
- b) Those parts of Monash Freeway identified by hatching on the plan numbered GP22816B are declared as described in the legend in the said plan.

ARTERIAL ROAD

- c) Those parts of Blackburn Road identified by hatching on the plan numbered GP22816A are revoked as described in the legend in the said plan.
- d) Those parts of Blackburn Road identified by hatching on the plan numbered GP22816C are declared as described in the legend in the said plan.
- e) That part of England Road identified by hatching on the plan numbered GP22816C is declared as described in the legend in the said plan.
- f) Those parts of Benambra–Corryong Road identified by heavy solid line, heavy dashed line or hatching on the plans numbered GP339AR, GP2398, GP340AR, GP23402, GP23403, GP23404, GP23405, GP23406, GP621 are declared or renamed as described in the legend in the said plans.
- g) That part of Pascoe Vale Road identified by hatching on the plan numbered GP23225 is declared as described in the legend in the said plan.
- h) That part of Old Geelong Road identified by hatching on the plan numbered GP22958 is declared as described in the legend in the said plan.
- i) That part of Sayers Road identified by hatching on the plan numbered GP22958 is declared as described in the legend in the said plan.
- j) That part of Ringwood–Warrandyte Road identified by hatching on the plan numbered GP23376 is revoked as described in the legend in the said plan.
- k) Those parts of Ringwood–Warrandyte Road identified by hatching on the plans numbered GP23376A and GP19469D are declared as described in the legend in the said plans.

MUNICIPAL ROAD

1) That part of England Road identified by hatching on the plan numbered GP22816D is declared as described in the legend in the said plan.

SCHEDULE B

ROAD

a) That part of Road identified by hatching on the plan numbered GP23376 is discontinued as described in the legend in the said plan.

TABLE 1

EFFECTS ON ROAD NAMES

- 1. Names in Column 2 are existing Vicmap Address names, which are unaffected by this notice.
- 2. Names in Column 1 are for VicRoads administrative purposes only and are independent of names in Column 2.
- 3. Names in Column 2 may not apply to the whole length of the road and are for general information only.

FREEWAY

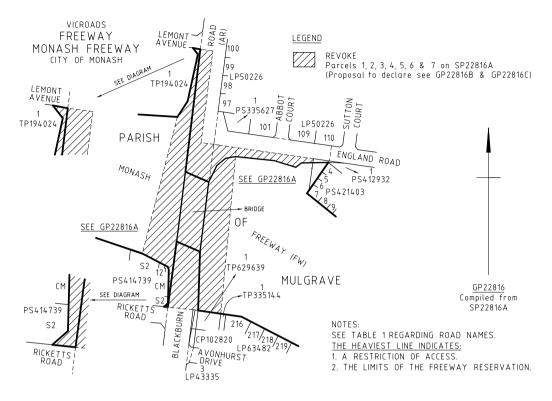
GP Number	VicRoads Administrative Road Name Column 1	Vicmap Address Road Name (for property addressing purposes) Column 2
GP22816 GP22816B	Monash Freeway	Not Applicable

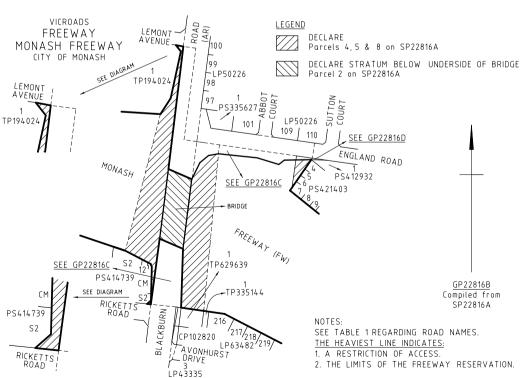
ARTERIAL ROADS

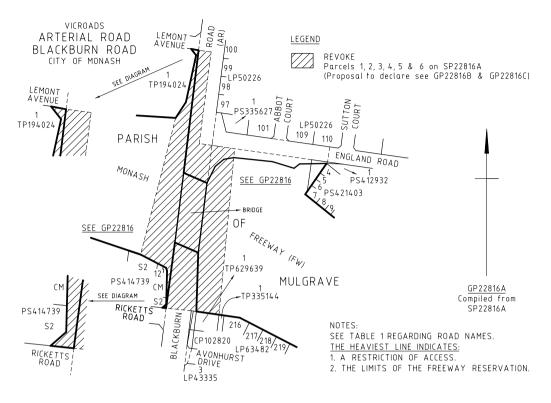
GP Number	VicRoads Administrative Road Name Column 1	Vicmap Address Road Name (for property addressing purposes) Column 2
GP22816A GP22816C	Blackburn Road	Not detailed – Road boundary adjustments only
GP22816C	England Road	England Road
GP339AR GP22398 GP340AR GP23402 GP23403 GP23404 GP23405 GP23406 GP621	Benambra–Corryong Road	Benambra—Corryong Road Gibbo Street
GP23225	Pascoe Vale Road	Not detailed – Road boundary adjustments only
GP22958	Old Geelong Road	Not detailed – Road boundary adjustments only
GP22958	Sayers Road	Not detailed – Road boundary adjustments only
GP23376 GP22376A GP19469D	Ringwood–Warrandyte Road	Not detailed – Road boundary adjustments only

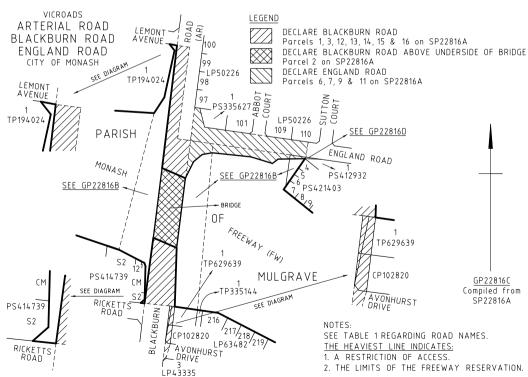
MUNICIPAL ROADS

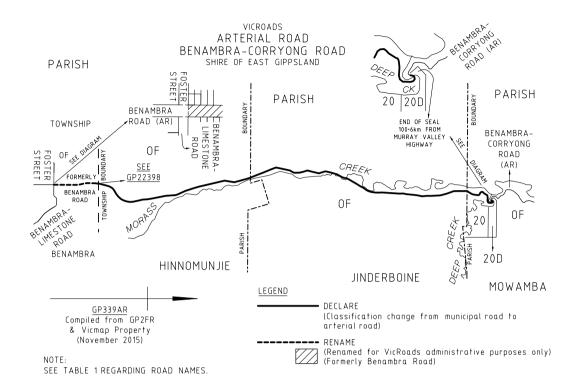
GP Number	VicRoads Administrative Road Name Column 1	Vicmap Address Road Name (for property addressing purposes) Column 2
GP22816D	Not Applicable	England Road

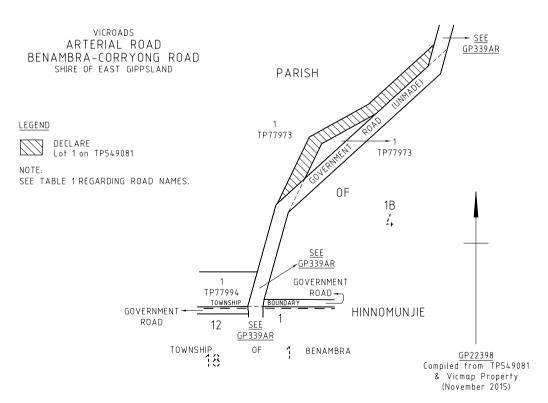




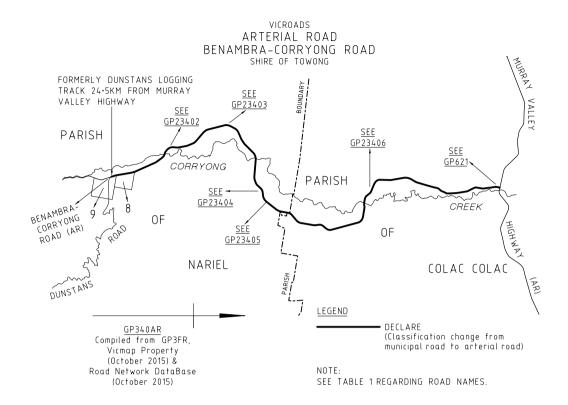


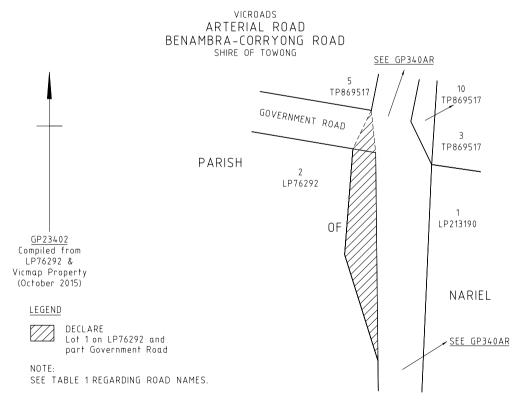


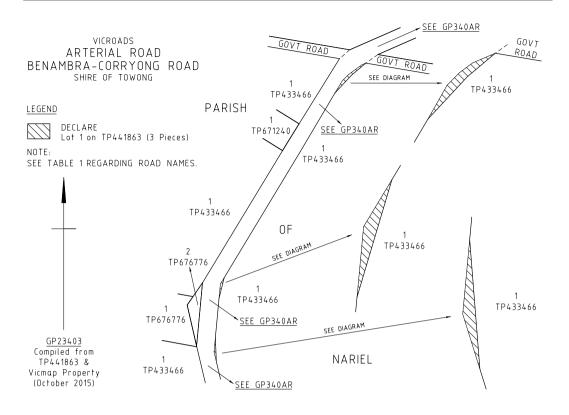




7

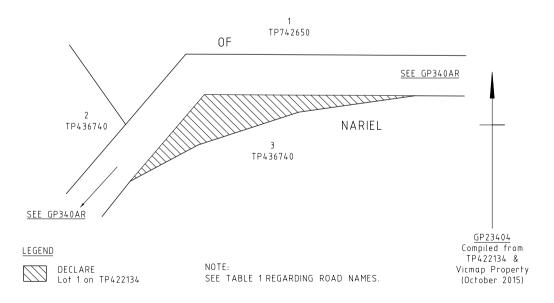


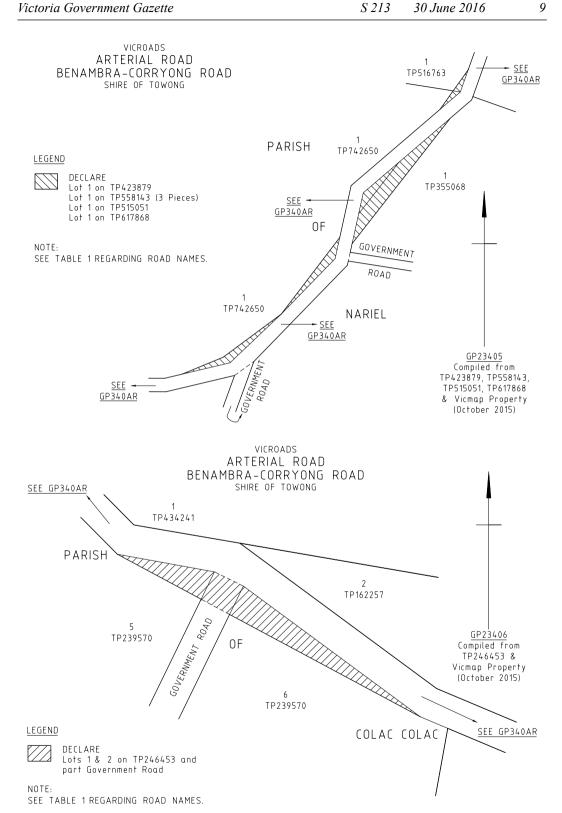


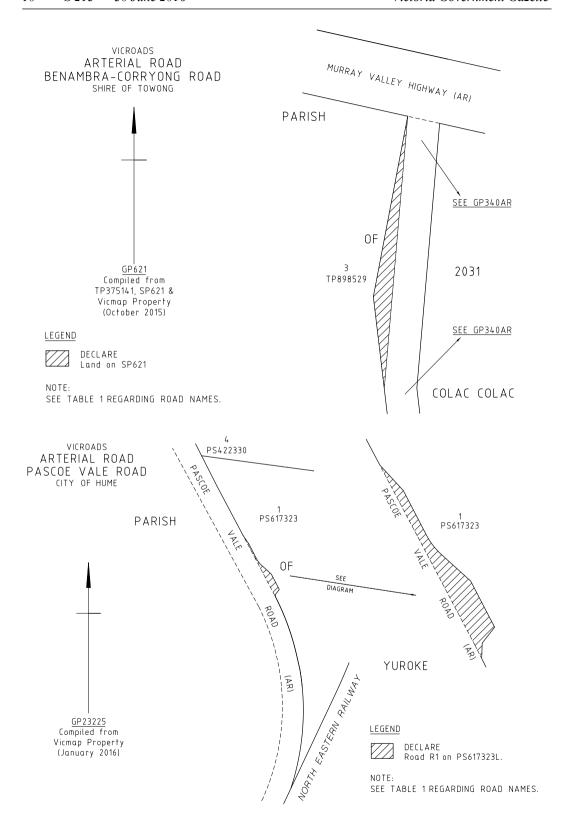


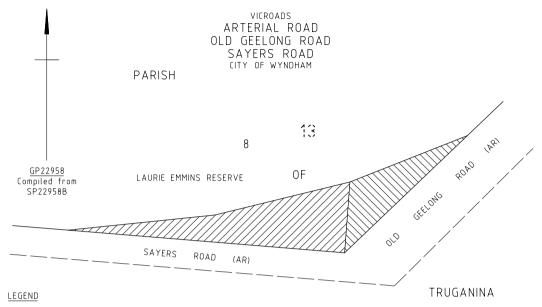
VICROADS
ARTERIAL ROAD
BENAMBRA-CORRYONG ROAD
SHIRE OF TOWONG







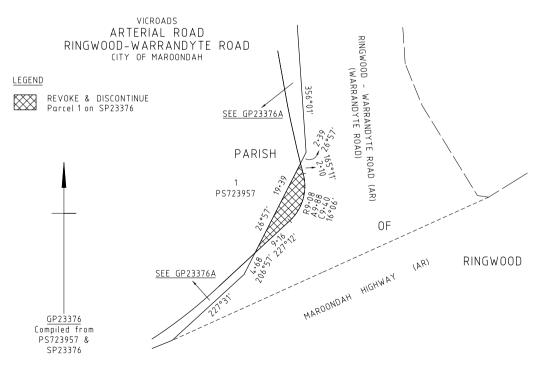




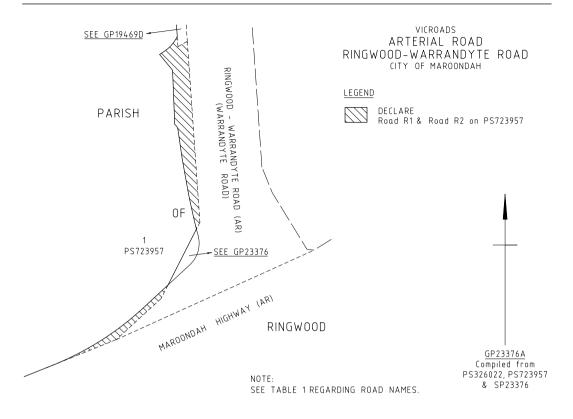
DECLARE OLD GEELONG ROAD Parcel 1 on SP22958B

DECLARE SAYERS ROAD Parcel 2 on SP22958B

NOTE: SEE TABLE 1 REGARDING ROAD NAMES.



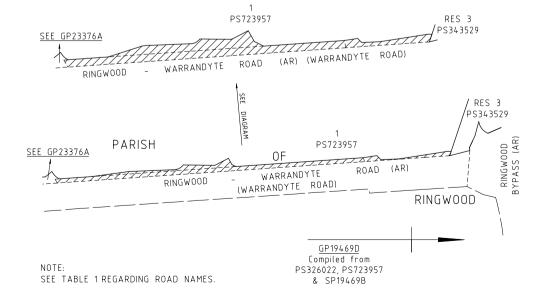
NOTE: SEE TABLE 1 REGARDING ROAD NAMES.

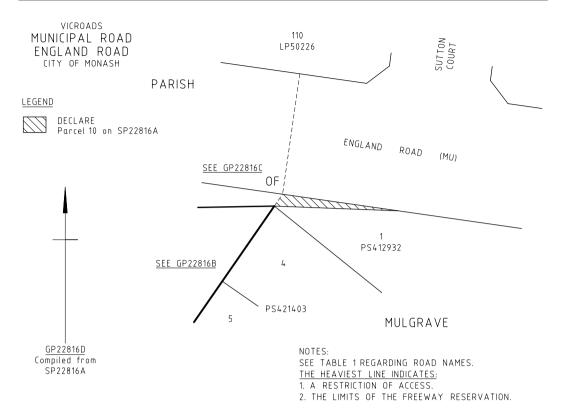




LEGEND

DECLARE
Road R2 on PS326022 and
Road R3 & Road R4 on PS723957





Dated 28 June 2016

JOHN MERRIT Chief Executive VicRoads This page was left blank intentionally

This page was left blank intentionally

bluestar * PRINT

The Victoria Government Gazette is published by Blue Star Print with the authority of the Government Printer for the State of Victoria

© State of Victoria 2016

This publication is copyright. No part may be reproduced by any process except in accordance with the provisions of the Copyright Act.

Address all enquiries to the Government Printer for the State of Victoria
Level 2, 1 Macarthur Street
Melbourne 3002
Victoria Australia

How To Order				
	Retail & Mail Sales	Victoria Government Gazette Level 5, 460 Bourke Street Melbourne 3000		
		PO Box 1957 Melbourne 3001		
		DX 106 Melbourne		
	Telephone	(03) 8523 4601		
FAX	Fax	(03) 9600 0478		
	email	gazette@bluestargroup.com.au		