

Victoria Government Gazette

By Authority of Victorian Government Printer

No. G 30 Thursday 28 July 2016

www.gazette.vic.gov.au

GENERAL

TABL	e of p	PROVISIONS	
Private Advertisements		Ralph James Smith	1898
Anglican Diocese of Melbourne	1895	Rigby Cooke Lawyers	1898
Forests Act 1958 –		Sandhurst Trustees Limited	1899
Notice of Lease Application – AusNet Transmission Group Pty Ltd	1895	Williams & Lay Lawyers	1899
Forests Act 1958 –	10,0	Willis Simmonds Lawyers	1900
Notice of Lease Application –		Galas has the Charles	
Barengi Gadjin Land Council Aboriginal Corporation	1895	Sales by the Sheriff	1000
	1070	Hulya Erdogan	1900
Dissolution of Partnership		Darryn Kenneth McGregor	1900
K. L. Skinner and M. F. Skinner	1895	Valerie Candy Neilson	1900
Slater Byrne and Green Partnership Melbourne Dental Group	1895 1895	Adam Shickle	1901
Melbourne Dental Group	1075	Government and Outer Budget Sector	
Estates of Deceased Persons		Agencies Notices	1902
A. B. Natoli Pty	1895	Orders in Council	1925
Alphastream Lawyers	1895		1925
Antippa Lawyers	1896	Environment Protection;	
Arthur J. Dines & Co.	1896	Plant Biosecurity;	
Behan Legal	1896	Regional Development Victoria	
Brendan Holland & Michael Cahir	1896		
Celina Roth	1896		
Cole & Co.	1896		
Dr J. White	1897		
Daniel Lawyers & Associates	1897		
David Davis & Associates	1897		
Dwyer Mahon & Robertson	1897		
G. & G. Legal	1897		
Hunt & Hunt	1897		
Hutchinson Legal	1898		
Keith R. Cameron	1898		
Martin J. Hull Lawyer	1898		

Advertisers Please Note

As from 28 July 2016 The last Special Gazette was No. 234 dated 26 July 2016. The last Periodical Gazette was No. 1 dated 18 May 2016.

How To Submit Copy

- See our webpage www.gazette.vic.gov.au ٠
- or contact our office on 8523 4601 • between 8.30 am and 5.30 pm Monday to Friday

PRIVATE ADVERTISEMENTS

ANGLICAN DIOCESE OF MELBOURNE

Notice is hereby given that the Archbishop of Melbourne has convened the first session of the meeting of the 52nd Synod of the Anglican Church of Australia within the Diocese of Melbourne, Victoria, for Wednesday 19 October 2016 at 7.00 pm in the Cathedral Church of St Paul in the State of Victoria.

KEN SPACKMAN,

Registrar of the Diocese of Melbourne.

Forests Act 1958

Notice is hereby given that AusNet Transmission Group Pty Ltd has applied for a lease pursuant to section 51 of the **Forests Act 1958** for a term of twenty-one (21) years in respect of Crown Allotment 2041, Parish of Glenpatrick, County of Kara Kara, containing approximately 0.0181 hectares as a site for 'construction, maintenance and operation of a radio transmitter site'.

Ref. No.: 2022022: Ballarat.

Forests Act 1958

Notice is hereby given that Barengi Gadjin Land Council Aboriginal Corporation has applied for a lease pursuant to section 51 of the **Forests Act 1958** for a term of twentyone (21) years in respect of part of Crown allotment 230 in the Parish of Wail, County of Borung, containing 14.19 hectares as a site for 'a business undertaking of growing plants and the sale of seedlings, plants and horticultural goods'.

Ref. No.: 2005722: Mildura.

NOTICE OF DISSOLUTION OF PARTNERSHIP

Notice is hereby given that the partnership known as K. L. Skinner and M. F. Skinner, ABN 56 325 339 271, previously subsisting between Kellie Louise Skinner and Michael Francis Skinner, has been dissolved as from 1 July 2016.

KWS LEGAL, lawyers, Suite G08, 181 St Kilda Road, St Kilda, Victoria 3182.

NOTICE OF DISSOLUTION OF PARTNERSHIP

Slater Byrne and Green Partnership

Notice is hereby given that the partnership previously subsisting between Patricia Maree Byrne and Susanne Jean Green, known as the 'Slater Byrne and Green Partnership', ABN 89 891 625 400, is dissolved effective from 30 June 2016.

HARWOOD ANDREWS,

70 Gheringhap Street, Geelong, Victoria 3220.

DISSOLUTION OF PARTNERSHIP

Notice is hereby given in accordance with section 41 of the **Partnership Act 1958** that the partnership between Greg Barton Pty Ltd, Peter Russell Tomlinson and Jeremy K. Sternson ABN 96 613 397 272, trading as Melbourne Dental Group, was dissolved on 1 July 2016.

Re: SUSAN ELIZABETH GERREY, late of 3 Parkgate Drive, Ringwood North, Victoria, registered nurse, deceased.

Creditors, next-of-kin and others having claims in respect of the estate of the deceased, who died on 6 October 2015, are required by the trustee, Paul Francis John Gerrey, to send particulars to the trustee, care of the undermentioned solicitors, by a date not later than two months from the date of publication hereof, after which date the trustee may convey or distribute the assets, having regard only to the claims of which he has notice.

A. B. NATOLI PTY, solicitors, 24 Cotham Road, Kew 3101.

LISA JANE READER, late of 5 Lucian Road, Rye, Victoria, accounts payable manager, deceased.

Creditors, next-of-kin and others having claims in respect of the estate of the abovenamed deceased, who died on 7 August 2014, are required by the administrator, Sheila Mary Reader, care of Alphastream Lawyers, 1 Dunoon Court, Mulgrave, Victoria 3170, to send particulars thereof to her, care of the undermentioned solicitors, within 60 days from the date of publication of this notice, after which the administrator will distribute the estate, having regard only to the claims of which she has notice.

ALPHASTREAM LAWYERS, 1 Dunoon Court, Mulgrave, Victoria 3170.

Re: MARY HADJIATHANASSIOU, deceased, late of 1/946 Doncaster Road, Doncaster East, Victoria, home duties.

Creditors, next-of-kin and others having claims in respect of the estate of the deceased, who died on 31 August 2015, at Wantirna Health, Wantirna, Victoria, leaving property in Victoria and, in particular, 1/946 Doncaster Road, Doncaster East, Victoria, are required by the trustee, Gary Freund, to send particulars to the trustee, care of Antippa Lawyers, of Room 3, Level 5, 2 Collins Street, Melbourne, Victoria, by 27 September 2016, after which date the trustee may convey or distribute the assets, having regard only to the claims of which the trustee then has notice.

HELEN VAKALOPOULOS, late of 3 Halston Road, Lalor, Victoria, pensioner, deceased.

Creditors, next-of-kin and others having claims in respect of the estate of the deceased, who died on 22 February 2016, are required by the executrix, Zacharoula Page, care of Arthur J. Dines & Co., solicitors, 2 Enterprise Drive, Bundoora, in the said State, to send particulars to her by 26 September 2016, after which date the executrix may convey or distribute the assets, having regard only to claims to which she has notice.

Dated 28 July 2016 ARTHUR J. DINES & CO., solicitors, 2 Enterprise Drive, Bundoora 3083.

Creditors, next-of-kin and others having claims on the estate of LORRAINE JOY EASTAUGH, late of 15 Bon Street, Alexandra, Victoria 3714, who died on 14 February 2016, must send particulars of their claims to Anne Marie Eastaugh and Raymond David Eastaugh, the executors at Behan Legal, by 28 September 2016, after which date the executors may convey or distribute assets, having regard only to claims which they have notice.

BEHAN LEGAL,

PO Box 745, Port Melbourne, Victoria 3207.

Re: Estate of ARIE VAN DER LOO, late of 139 Station Street, Aspendale, Victoria, deceased.

Creditors, next-of-kin or others having claims in respect of the estate of the deceased, who died on 5 April 2016, are required by the trustee, Anthony Vanderloo, to send particulars of their claims to the trustee, care of the undermentioned legal practitioners, by a date not later than two months from the date of publication of this notice, after which date the trustee may convey or distribute the assets, having regard only to the claims of which he then has notice.

BRENDAN HOLLAND & MICHAEL CAHIR, legal practitioners,

130 Balcombe Road, Mentone 3194.

Re: AUDREY MAY DISNEY, late of Allity-Riddell Gardens Aged Care, corner Spavin Drive and Riddell Road, Sunbury, Victoria.

Creditors, next-of-kin and others having claims in respect of the estate of the deceased, who died on 4 October 2015, are required by Jeffery Alan Disney, the executor named in the Will of the said AUDREY MAY DISNEY, to send particulars thereof to the undermentioned solicitor by 30 September 2016, after which date the executor may convey or distribute the assets, having regard only to the claims of which he then has notice.

CELINA ROTH, solicitor, 146 Church Street, Brighton, Victoria 3186.

Re: JOAN MARY LLOYD, late of 4 Faulkiner Street, Clayton, Victoria, nurse/midwife, deceased.

Creditors, next-of-kin and others having claims in respect of the estate of the deceased, who died on 4 November 2014, are required by the trustee, Equity Trustees Limited, of Level 2, 575 Bourke Street, Melbourne, Victoria 3000, to send particulars of their claims to the trustee by 27 September 2016, after which date the trustee may convey or distribute the assets, having regard only to the claims of which the trustee then has notice.

COLE & CO., lawyers, 3 Station Street, Oakleigh, Victoria 3166. CHARLES HAZLETT WOODS, late of 24 Alma Road, Bundoora, Victoria, gentleman, deceased.

Creditors, next-of-kin and others having such claim in respect of the estate of the deceased, who died at Heidelberg on 24 November 2015, are required to send particulars of their claim to the legal personal representatives, care of the undermentioned address, by 28 September 2016, after which date the legal personal representatives may convey or distribute the assets, having regard only to the claims of which they then have notice.

DR J. WHITE,

PO Box 7237, Shepparton, Victoria 3632.

Re: JOHN WALTER THORNTON of 76 Paxton Street, South Kingsville, Victoria 3015.

Creditors, next-of-kin and others having claims in respect of the estate of the deceased, who died on 4 May 2016, are required by the executor, Beatrice Isobelle Thornton, to send particulars of their claim to her, care of the undermentioned solicitors, by 28 September 2016, after which date the executor may convey or distribute the assets, having regard only to the claims of which she may then have notice.

DANIEL LAWYERS & ASSOCIATES, Level 1, 40 Droop Street, Footscray 3011.

Re: JOAN MARJORIE JOHNSON, late of Highgrove Residential Aged Care, 79 Stevenson Street, Kew, Victoria, home duties, deceased.

Creditors, next-of-kin and others having claims in respect of the estate of the deceased, who died on 17 April 2016, are required by the executor, Equity Trustees Limited, of Level 2, 575 Bourke Street, Melbourne, Victoria, to send particulars to it, care of the undermentioned solicitors, by 21 September 2016, after which date it may convey or distribute the assets, having regard only to the claims of which it then has notice.

DAVID DAVIS & ASSOCIATES, Suite 4, 368 George Street, Fitzroy, Victoria 3065.

Re: Estate of ELIZABETH BERYL BURNS, deceased.

Creditors, next-of-kin or others having claims in respect of the estate of ELIZABETH BERYL BURNS, formerly of Unit 2, 80 Splatt Street, Swan Hill, but late of care of Alcheringa Hostel, 2–14 Boree Drive, Swan Hill, in the State of Victoria, retired, deceased, who died on 2 February 2016, are to send particulars of their claim to the executors, care of the undermentioned legal practitioners, by 29 September 2016, after which the executors will distribute the assets, having regard only to the claims of which they then have notice.

DWYER MAHON & ROBERTSON, legal practitioners, Beveridge Dome, 194–208 Beveridge Street, Swan Hill 3585.

Re: Estate of ROBERT JOHN LOCKWOOD.

Creditors, next-of-kin or others having claims in respect of the estate of ROBERT JOHN LOCKWOOD, late of 2 Sherwood Street, Birchip, in the State of Victoria, school bus proprietor, deceased, who died on 28 October 2015, are to send particulars of their claim to the executors, care of the undermentioned legal practitioners, by 6 October 2016, after which the executors will distribute the assets, having regard only to the claims of which they then have notice.

DWYER MAHON & ROBERTSON, legal practitioners, Beveridge Dome, 194–208 Beveridge Street, Swan Hill 3585.

Re: Estate of GARY PAUL PROCTOR, late of 2 Kingston Heath Court, Craigieburn, Victoria, boilermaker/fitter, deceased.

Creditors, next-of-kin and others having claims in respect of the estate of the abovenamed deceased, who died on 23 July 2015, are required by the administrator, Brent Scott Proctor, to send particulars of their claim to him, care of the undermentioned legal practitioners, by 16 October 2016, after which date the administrator will distribute the assets of the deceased, having regard only to the claims of which he then has notice.

G. & G. LEGAL, legal practitioners, 14 Horne Street (PO Box 489), Sunbury 3429.

Trustee Act 1958

SECTION 33 NOTICE

Notice to Claimants

GRETA ALICE MARIE ANDERSON (also known as Greta Alice Marie Danielson), late of Unit 20, 1088 Heidelberg Road, Ivanhoe, Victoria, medical practitioner, deceased. Creditors, next-of-kin and others having claims in respect of the estate of the deceased, who died on 11 April 2016, are required by Equity Trustees Limited, of Level 2, 575 Bourke Street, Melbourne, Victoria, the executor of the estate of the deceased, to send particulars of their claims by 28 September 2016, after which date the executor may convey or distribute the assets, having regard only to the claims of which it then has notice.

HUNT & HUNT, Level 26, 385 Bourke Street, Melbourne, Victoria 3000. Ref: 9611693.

Trustee Act 1958

SECTION 33 NOTICE

Notice to Claimants

CHANDER PARKASH SHARMA, late of Monash Gardens Aged Care, 355 Wellington Road, Mulgrave, Victoria, deceased.

Creditors, next-of-kin and others having claims in respect of the estate of the deceased, who died on 28 January 2016, are required by Equity Trustees Limited, of Level 2, 575 Bourke Street, Melbourne, Victoria, the executor of the estate of the deceased, to send particulars of their claims to it, care of the undermentioned solicitor, by 28 September 2016, after which date the executor may convey or distribute the assets, having regard only to the claims of which it then has notice.

HUNT & HUNT,

Level 26, 385 Bourke Street, Melbourne, Victoria 3000. Ref: 9611930.

Re: PETER ROBERT MANSFIELD, late of 24 Bronhill Road, Ringwood East, Victoria.

Creditors, next-of-kin and others having claims in respect of the estate of the deceased, who died on 3 October 2015, are required by the trustee, Li Ping Zhang, to send particulars to her, care of the undersigned, by 28 September 2016, after which date the trustee may convey or distribute the assets, having regard only to the claims of which she then has notice.

HUTCHINSON LEGAL,

12 Warrandyte Road, Ringwood, Victoria 3134.

Re: JOHN LESLIE FARKAS BEDE, deceased, of 1 Le Fevre Street, Sandringham, Victoria, accountant.

Creditors, next-of-kin and others having claims in respect of the estate of the deceased, who died on 31 January 2016, are required to send particulars of their claims to the executrices, Jennifer Ann Bede and Amanda Marjorie Bede, care of 31 Small Street, Hampton, Victoria 3188, by 28 September 2016, after which date the executrices may convey or distribute the assets, having regard only to the claims of which they may then have notice.

KEITH R. CAMERON, solicitor, 31 Small Street, Hampton, Victoria 3188.

BENJAMIN JOHN WRIGHT, late of 31 Houlihan Road, Yarroweyah 3644, farmer, deceased.

Creditors, next-of-kin and others having claims in respect of the estate of the deceased, who died on 6 January 2016, are required by the administrator, Andrew John Wright, to send particulars to him, care of the undermentioned solicitors, by a date not later than 60 days from the date of publication hereof, after which date the administrator may convey or distribute the assets, having regard only to the claims of which the administrator then has notice.

MARTIN J. HULL LAWYER, 49 Blake Street, Nathalia, Victoria 3638.

BARBARA MAY STAFF, late of 13 Scarlett Grove, Lara, Victoria, deceased.

Creditors, next-of-kin and others having claims in respect of the estate of the abovenamed deceased, who died on 15 January 2016, are required by the trustee, Christopher John Staff, to send particulars of their claims to the trustee, in the care of the undermentioned legal practitioner, by 9 December 2016, after which date the trustee may convey or distribute the assets, having regard only to the claims of which he then has notice.

RALPH JAMES SMITH, solicitor, 6 The Centreway, Lara, Victoria 3212.

Creditors, next-of-kin or others having claims in respect of the estate of PAUL WILLIAM MURPHY, deceased, of 23 McAnally Drive, Sunshine Beach, Queensland, who died on 17 May 2016, are to send particulars of their claims to the executor, care of the undermentioned solicitors, by 29 September 2016, after which date the executor will distribute the assets, having regard only to the claims of which the executor then has notice.

RIGBY COOKE LAWYERS, Level 11, 350 Elizabeth Street, Melbourne, Victoria 3000.

Creditors, next-of-kin or others having claims in respect of the estate of FLORENCE FAY WOODS, deceased, of 3/42 McCaskill Street, Numurkah, Victoria, who died on 17 May 2016, are to send particulars of their claims to the executor, care of the undermentioned solicitors, by 29 September 2016, after which date the executor will distribute the assets, having regard only to the claims of which the executor then has notice.

RIGBY COOKE LAWYERS, Level 11, 350 Elizabeth Street, Melbourne, Victoria 3000.

Re: GWENNETH JANE BELLESINI, late of Unit 3, 28 Neale Street, Kennington, Victoria, home duties, deceased.

Creditors, next-of-kin and others having claims in respect of the estate of the deceased, who died on 9 June 2016, are required by the trustee, Sandhurst Trustees Limited, ACN 004 030 737, of 18 View Street, Bendigo, Victoria, to send particulars to the trustee by 30 September 2016, after which date the trustee may convey or distribute the assets, having regard only to the claims of which the trustee then has notice.

SANDHURST TRUSTEES LIMITED, 18 View Street, Bendigo 3550.

Re: NESTOR WOLODYMYR BOROWEC, late of Waranga Nursing Home, Coyle Street, Rushworth, previously of 37 McDonald Street, Rushworth, electronic engineer, deceased.

Creditors, next-of-kin and others having claims in respect of the estate of the deceased, who died on 22 August 2015, are required by the trustee, Sandhurst Trustees Limited, ACN 004 030 737, of 18 View Street, Bendigo, Victoria, to send particulars to the trustee by 30 September 2016, after which date the trustee may convey or distribute the assets, having regard only to the claims of which the trustee then has notice.

SANDHURST TRUSTEES LIMITED, 18 View Street, Bendigo 3550.

Re: LINDSAY JOHN McGILLIVRAY, late of 14 Milbanke Street, Portland, Victoria, storeman, deceased.

Creditors, next-of-kin and others having claims in respect of the estate of the deceased, who died on 22 April 2016, are required by the trustee, Sandhurst Trustees Limited, ACN 004 030 737, of 18 View Street, Bendigo, Victoria, to send particulars to the trustee by 10 October 2016, after which date the trustee may convey or distribute the assets, having regard only to the claims of which the trustee then has notice.

SANDHURST TRUSTEES LIMITED, 18 View Street, Bendigo 3550.

Re: THELMA WILLIS TODD (in the Will called Thelma Willia Todd), late of Stella Anderson Aged Care, 26 Gibson Street, Bendigo, Victoria, seamstress, deceased.

Creditors, next-of-kin and others having claims in respect of the estate of the deceased, who died on 9 June 2016, are required by the trustee, Sandhurst Trustees Limited, ACN 004 030 737, of 18 View Street, Bendigo, Victoria, to send particulars to the trustee by 3 October 2016, after which date the trustee may convey or distribute the assets, having regard only to the claims of which the trustee then has notice.

SANDHURST TRUSTEES LIMITED, 18 View Street, Bendigo 3550.

GARTH HOOD O'GORMAN, late of 28 The Ridge, Lilydale, Victoria 3140, electrician, deceased.

Creditors, next-of-kin and others having claims in respect of the Will/estate of the abovenamed deceased, who died on 14 February 2016, are required by the executor, Barbara Anne O'Gorman, care of 13 Castella Street, Lilydale, Victoria 3140, to send particulars of their claims to her by 30 September 2016, after which date the executor will distribute the assets and distribute the estate, having regard only to the claims of which she then has notice. Probate was granted in Victoria on 12 July 2016.

Dated 28 July 2016

WILLIAMS & LAY LAWYERS, 13 Castella Street, Lilydale, Victoria 3140. PO Box 125, Lilydale, Victoria 3140. DX 34048 Lilydale. Ph: 03 9737 6100, Fax: 03 9737 6155. EL:16/4461. Contact Evan Joseph Lay. Re: The estate of GRACE DIANA MILLICENT SPEIRS, late of 18–22 Fernhill Road, Sandringham, Victoria.

Creditors, next-of-kin and others having claims in respect of the estate of the deceased, who died on 11 April 2016, are required by the executors to send particulars to them, care of the undersigned solicitors, by a date not later than two (2) months from the date of publication hereof, after which date the trustees may convey or distribute the assets, having regard only to the claims of which the trustees have notice.

WILLIS SIMMONDS LAWYERS,

legal practitioners,

6/1 North Concourse, Beaumaris 3193.

ADVERTISEMENT OF AUCTION BY THE SHERIFF

On Thursday 1 September 2016 at 1.30 pm in the afternoon, at the Sheriff's Office, 444 Swanston Street, Carlton (unless process be stayed or satisfied).

All the estate and interest (if any) of Hulya Erdogan of 10 Chelsworth Place, Caroline Springs, sole proprietor of an estate in fee simple in the land described on Certificate of Title Volume 11468 Folio 311, upon which is erected a partially constructed dwelling and known as 4 Blueberry Street, Greenvale, will be auctioned by the Sheriff.

Registered Mortgage (Dealing Number AM454708T), Covenant PS718153W and Agreement Section 173 **Planning and Environment Act 1987** AJ891529E affect the said estate and interest. The Sheriff is unable to provide access to this property.

Terms: 10% deposit on the fall of the hammer. Balance within 14 days unless as stated in particulars of sale in contract of sale. Payment is by cheque only.

This property is subject to GST.

Please visit Sheriff's Office Real Estate Section website at www.justice.vic.gov.au/ sheriffrealestate for an information sheet on Sheriff's Auctions, a contract of sale and any other enquiries.

SHERIFF

ADVERTISEMENT OF AUCTION BY THE SHERIFF

On Thursday 1 September 2016 at 1.30 pm in the afternoon at the Sheriff's Office, 444 Swanston Street, Carlton (unless process be stayed or satisfied). All the estate and interest (if any) of Darryn Kenneth McGregor of 4 Chase Boulevard, Alfredton, as shown on Certificate of Title as Daryn Kenneth McGregor, joint proprietor with Susan McGregor of an estate in fee simple in the land described on Certificate of Title Volume 10249 Folio 050, upon which is erected a residential dwelling and known as 42 Paramount Crescent, St Albans Park, will be auctioned by the Sheriff.

Registered Mortgage (Dealing Number AF083876X), Registered Mortgage (Dealing Number AF131220P), Registered Caveat (Dealing Number AL490358Y), Registered Caveat (Dealing Number AL578139Y) and Agreement Section 173 **Planning and Environment Act 1987** S585040J affect the said estate and interest. The Sheriff is unable to provide access to this property.

Terms: 10% deposit on the fall of the hammer. Balance within 14 days unless as stated in particulars of sale in contract of sale. Payment is by cheque only.

Please visit Sheriff's Office Real Estate Section website at www.justice.vic.gov.au/ sheriffrealestate for an information sheet on Sheriff's Auctions, a contract of sale and any other enquiries.

SHERIFF

ADVERTISEMENT OF AUCTION BY THE SHERIFF

On Thursday 1 September 2016 at 1.30 pm in the afternoon, at the Sheriff's Office, 444 Swanston Street, Carlton (unless process be stayed or satisfied).

All the estate and interest (if any) of Valerie Candy Neilson of 19 Hatteras Court, Patterson Lakes, sole proprietor of an estate in fee simple in the land described on Certificates of Title Volume 10515 Folio 536 and Volume 10515 Folio 537, upon which is erected a residential dwelling and known as 19 Hatteras Court, Patterson Lakes, will be auctioned by the Sheriff.

Registered Mortgage (Dealing Number AL575415S), Registered Caveat (Dealing Number AL580178A), Registered Covenant X075260R and Agreement Section 173 **Planning and Environment Act 1987** T910620B affect the said estate and interest. The Sheriff is unable to provide access to this property. Terms: 10% deposit on the fall of the hammer. Balance within 14 days unless as stated in particulars of sale in contract of sale. Payment is by cheque only.

Please visit Sheriff's Office Real Estate Section website at www.justice.vic.gov.au/ sheriffrealestate for an information sheet on Sheriff's Auctions, a contract of sale and any other enquiries.

SHERIFF

ADVERTISEMENT OF AUCTION BY THE SHERIFF

On Thursday 1 September 2016 at 1.30 pm in the afternoon, at the Sheriff's Office, 444 Swanston Street, Carlton (unless process be stayed or satisfied).

All the estate and interest (if any) of Adam Shickle of Unit 7, 77–79 Frawley Road, Hallam, as shown on Certificate of Title as Adam Schickle, sole proprietor of an estate in fee simple in the land described on Certificate of Title Volume 11226 Folio 232, upon which is erected a residential unit and known as Unit 7, 77–79 Frawley Road, Hallam, will be auctioned by the Sheriff.

Registered Mortgage (Dealing Number AJ598607V), Unregistered Caveat (Dealing Number AM924011S) and Owners Corporation 1 Plan No. PS629219N affect the said estate and interest. The Sheriff is unable to provide access to this property.

Terms: 10% deposit on the fall of the hammer. Balance within 14 days unless as stated in particulars of sale in contract of sale. Payment is by cheque only.

Please visit Sheriff's Office Real Estate Section website at www.justice.vic.gov.au/ sheriffrealestate for an information sheet on Sheriff's Auctions, a contract of sale and any other enquiries.

SHERIFF

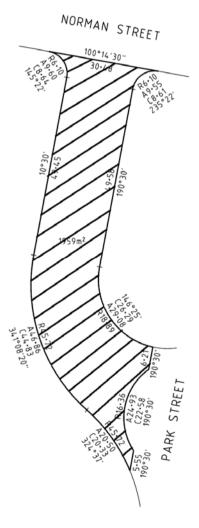
GOVERNMENT AND OUTER BUDGET SECTOR AGENCIES NOTICES

BALLARAT CITY COUNCIL

Road Discontinuance

Ballarat City Council, at its ordinary meeting held on 13 April 2016, formed the opinion that the northern end of Park Street, Wendouree, as shown hatched on the plan below, is not reasonably required as a road for public use.

As such, and pursuant to section 206 and Clause 3 of Schedule 10 of the Local Government Act 1989, Council resolved to discontinue the road and sell the land to the abutting owner.



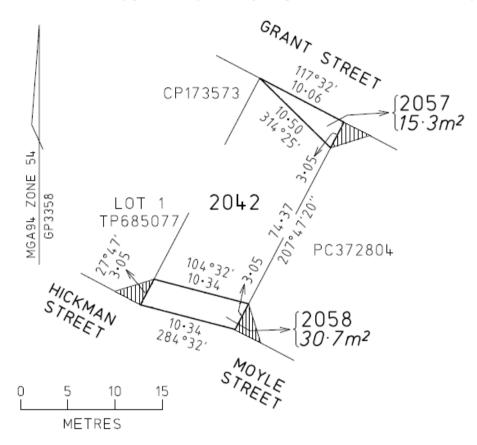
Published with the authority of the Ballarat City Council. Dated 22 July 2016

> JUSTINE LINLEY Chief Executive Officer

BALLARAT CITY COUNCIL

Road Discontinuance

Pursuant to section 206 and Clause 3 of Schedule 10 of the Local Government Act 1989, Ballarat City Council, at its ordinary meeting held on 13 July 2016, resolved to formally discontinue the roads shown hatched on the plan below. The roads are not reasonably required for public use and once discontinued will be sold by private treaty to the adjoining land owner, Federation University.



Published with the authority of the Ballarat City Council. Dated 22 July 2016

> JUSTINE LINLEY Chief Executive Officer

CASEY CITY COUNCIL

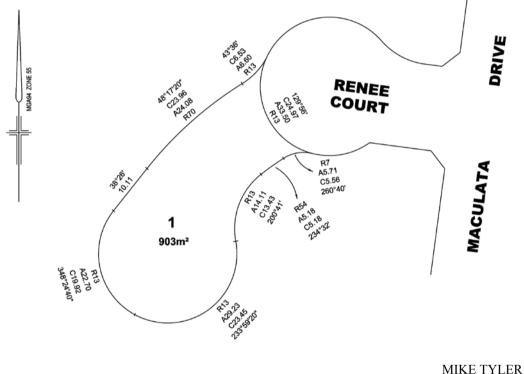
Road Discontinuance

Casey City Council at its meeting on 17 November 2015 and acting under Clause 3 of Schedule 10 to the **Local Government Act 1989**, resolved to discontinue the road abutting Renee Court, Cranbourne, being part of the land contained in Certificate of Title Volume 11354 Folio 101 and marked Lot 1 on title plan no. TP956661H (Road).

The Road is to be sold subject to any right, power or interest held by:

- 1. AusNet Electricity Services Pty Ltd in connection with any electrical cables; and
- 2. South East Water in connection with any sewers, drains or pipes,

under the control of that authority in the Road.



Chief Executive Officer

CITY OF CASEY

Asset Protection Local Law 2016 and Amendment to Community Local Law 2/2010

Notice is hereby given, that pursuant to section 119 of the Local Government Act 1989, the Casey City Council at its meeting on 19 July 2016, resolved to make the Asset Protection Local Law 2016 and amend Community Local Law 2/2010 by repealing clause 16.4 of this local law.

The purpose and general purport of the proposed Asset Protection Local Law and amendment to Community Local Law 2/2010 is to reduce the impacts of damage to public assets caused by building and construction works in the municipality, and to provide for the safety and health of the public by controlling activities associated with building and construction works in the municipality.

A copy of the Asset Protection Local Law 2016 and Community Local Law 2/2010 may be inspected at the City of Casey Civic Centre, Magid Drive, Narre Warren, and is also available on Council's website (www.casey.vic.gov.au).

CITY OF CASEY

Proposed Local Law No.1 Meeting Procedures and Use of the Common Seal 2016

Notice is hereby given that Casey City Council intends to make the proposed Local Law No. 1 Meeting Procedures and Use of the Common Seal 2016 ('proposed Local Law') in accordance with section 119 of the Local Government Act 1989 (the Act).

The purpose and general purport of the proposed Local Law is to govern the way in which the business of Council is conducted regarding meeting procedures, election of the Mayor and use of the Common Seal.

The proposed Local Law is being made under section 111 of the Act and will operate throughout the municipal district of Casey City Council.

A Community Impact Statement has been prepared to inform the community about the proposed Local Law to assist any member of the public who may wish to make a submission to Council.

A copy of the proposed Local Law, Community Impact Statement and associated documents are available for viewing on Council's website and for inspection at the City of Casey Offices, Magid Drive, Narre Warren.

Any person may make a written submission on the proposal under section 223 of the Act and submissions must be received by Friday 19 August 2016.

A person who has made a written submission and requested that they be heard in support of their submission is entitled to appear in person or by a person acting on their behalf before a Special Council meeting.

Submissions made under section 223 of the Act are not confidential and:

- will be incorporated in full (including person's name and suburb) into the agenda and minutes
 of any Council or Committee meeting at which the matter is considered;
- will be available on Council's website as part of any relevant Council or Committee agenda and minutes;
- must be made available for public inspection in accordance with the provisions of the Act.
 All submissions will be considered in accordance with section 223 of the Act.

Submissions should be addressed to the Chief Executive Officer, Casey City Council, PO Box 1000, Narre Warren, Victoria 3805.

MIKE TYLER Chief Executive Officer

CITY OF GREATER BENDIGO

New Animal Keeping Local Law No. 2 and Minor Amendments to Administration Local Law No. 10

At its meeting of 20 July 2016 the Greater Bendigo City Council resolved to adopt a new Animal Keeping Local Law No. 2 and an amendment of Administration Local Law No. 10.

The objective of Local Law No. 2 is to regulate and control activities associated with the keeping of animals, birds and poultry so as to provide for the welfare of animals, birds and poultry and to protect general amenity.

The purpose of the proposed Local Law is to regulate:

- Keeping of animals
- Limit on number of animals
- Keeping of poultry
- Fencing of properties to restrain animals
- Animal litter and amenity issues.

The changes to the current Animal Keeping Local Law are:-

- introducing a clause into the Local Law to provide for animals to be kept in accordance with the relevant industry code of practice or standards;
- changing the land zoning description of 'Business' to 'Commercial' within the Local Law definitions to be consistent with the Greater Bendigo Planning Scheme; and
- changing the penalty for any breaches of the Local Law that refer to 'conviction by any Court' to 'a finding of guilt by any Court'.

The amendments to the current Administration Local Law No. 10 are:-

- amendment to the appeal of decision to refuse to issue a permit provision, to enable appeals to be heard more quickly by expanding the range of suitably qualified people who can participate on a review panel;
- the inclusion of 'Senior Officer' within the Definitions; and
- amendment to change the notification of the panel's decision from 10 days to 28 days to allow for both parties to an appeal to have sufficient time to respond to the process, and all information to be gathered and considered when an appeal is made.

The new Local Law will come into effect on 1 August 2016. A copy of the Local Law may be inspected or obtained from City offices in Bendigo and Heathcote or www.bendigo.vic.gov.au

CRAIG NIEMANN Chief Executive

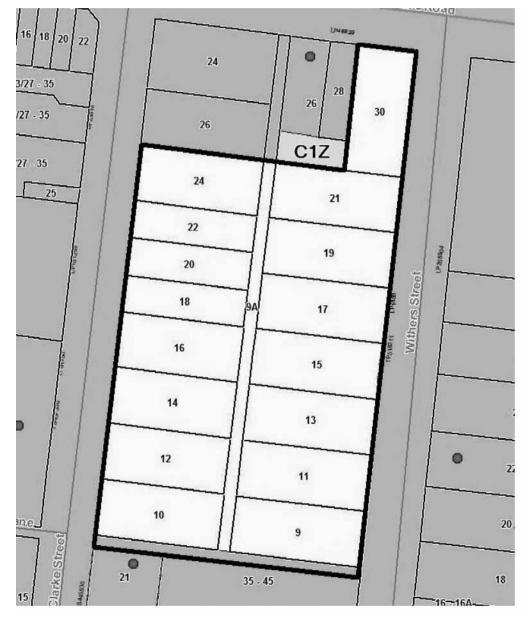
BRIMBANK PLANNING SCHEME

Notice of the Preparation of an Amendment

Amendment C185

The Brimbank City Council has prepared Amendment C185 to the Brimbank Planning Scheme. The land affected by the Amendment is Council-owned land known as:

- 10–24 Clarke Street, Sunshine
- 9–21 Withers Street, Sunshine
- 30 Devonshire Road, Sunshine.



The Amendment proposes to:

- rezone land at 10–24 Clarke Street, Sunshine, 9–21 Withers Street, Sunshine, and 30 Devonshire Road, Sunshine, from the Public Use Zone 6 – Local Government to the Activity Centre Zone Schedule 1;
- apply the Environmental Audit Overlay to land at 10–24 Clarke Street, Sunshine, 9–21 Withers Street, Sunshine, and 30 Devonshire Road, Sunshine;
- amend the Diagram 1 and 3 to the Activity Centre Zone Schedule 1 to show the subject land included in the structure plan area and Precinct map 1 for the site; and
- amend the Sunshine Town Centre Structure Plan (2014) which is a reference document in Schedule 1 to the Activity Centre Zone to include the site in Sunshine Town Centre Framework Plan.

You may inspect the Amendment, any documents that support the Amendment and the explanatory report about the Amendment, free of charge, at the following locations: during office hours, at the office of the planning authority, Brimbank City Council, Hampshire Road, Sunshine; and at the Department of Environment, Land, Water and Planning website, www.delwp.vic.gov.au/ public-inspection

Any person who may be affected by the Amendment may make a submission to the planning authority about the Amendment. Submissions must be made in writing giving the submitter's name and contact address, clearly stating the grounds on which the Amendment is supported or opposed and indicating what changes (if any) the submitter wishes to make.

Name and contact details of submitters are required for Council to consider submissions and to notify such persons of the opportunity to attend Council meetings and any public hearing held to consider submissions. The closing date for submissions is 29 August 2016. A submission must be sent to the Strategic Planning Office, PO Box 70, Sunshine 3020, or by email: Lorrained@ brimbank.vic.gov.au

The planning authority must make a copy of every submission available at its office for any person to inspect, free of charge, for two months after the Amendment comes into operation or lapses.

PAUL YOUNIS Chief Executive Officer

Planning and Environment Act 1987

EAST GIPPSLAND PLANNING SCHEME

Notice of the Preparation of an Amendment to a Planning Scheme and Notice of an Application for a Planning Permit Given Under Section 96C of the **Planning and Environment Act 1987**

Amendment C136

Planning Permit Application 160/2016/P

The land affected by the Amendment is land bounded by Majors Creek Road, Forest Road and Jarrahmond Road in the township of Orbost.

The land affected by the application is Lot 1 PS501364S, Lot 2 PS501364S, Lot 3 PS501364S and Lot 1 TP247654.

The Amendment proposes to rezone the precinct from Farming Zone to Rural Living Zone.

The application is for a permit to subdivide land into 13 lots.

The applicant for the permit is Jarrahmond Pty Ltd.

You may inspect the Amendment, the explanatory report about the Amendment, the application, and any documents that support the Amendment and the application, including the proposed permit, free of charge, at the following locations: during office hours, at the office of the planning authority, Corporate Centre, 273 Main Street, Bairnsdale, Victoria 3875; Service Centre, 24 Service Street,

Bairnsdale, Victoria 3875; Orbost Service Centre, 1 Ruskin Street, Orbost, Victoria 3888; and at the Department of Environment, Land, Water and Planning website, www.delwp.vic. gov.au/public-inspection

Any person who may be affected by the Amendment or by the granting of the permit may make a submission to the planning authority about the Amendment and the application. Submissions must be made in writing giving the submitter's name and contact address, clearly stating the grounds on which the Amendment is supported or opposed and indicating what changes (if any) the submitter wishes to make.

Name and contact details of submitters are required for Council to consider submissions and to notify such persons of the opportunity to attend Council meetings and any public hearing held to consider submissions.

The closing date for submissions is 25 August 2016. A submission must be sent to the Manager of Strategic Planning at East Gippsland Shire Council, PO Box 1618, Bairnsdale, Victoria 3875. Alternatively submissions may be lodged by email to feeback@egipps.vic. gov.au. Please include the words 'Attention Manager of Strategic Planning – Submission for Amendment C136' in the title.

The planning authority must make a copy of every submission available at its office for any person to inspect, free of charge, until the end of the of two months after the Amendment comes into operation or lapses.

The following panel hearing dates have been set for this Amendment:

- directions hearing: to commence in the week of 21 November 2016.
- panel hearing: to commence in the week of 12 December 2016.

If you have any queries regarding this matter please contact Bianca Wilkin, Strategic Planner for East Gippsland Shire, by email at biancaw@egipps.vic.gov.au or by telephone on 03 5153 9500.

FIONA WEIGALL Manager Strategic Planning

Planning and Environment Act 1987

NILLUMBIK PLANNING SCHEME

Notice of the Preparation of an Amendment Amendment C108

The Nillumbik Shire Council has prepared Amendment C108 to the Nillumbik Planning Scheme. The Amendment applies to part, or all, of the following properties:

- 142 Broadgully Road, Diamond Creek
- 185 Main-Hurstbridge Road, Diamond Creek
- 22 Herberts Lane, Diamond Creek
- 201 Main-Hurstbridge Road, Diamond Creek
- 203 Main-Hurstbridge Road, Diamond Creek
- 86 Wilson Road, Wattle Glen
- 26 Herberts Lane, Diamond Creek
- 65–135 Wilson Road, Wattle Glen
- 673 Heidelberg-Kinglake Road, Hurstbridge
- 687 Heidelberg–Kinglake Road, Hurstbridge
- 675–685 Heidelberg–Kinglake Road, Hurstbridge
- 1 Mary Place, Hurstbridge
- 666 Heidelberg–Kinglake Road, Hurstbridge
- 661 Heidelberg–Kinglake Road, Hurstbridge
- 137A Wilson Road, Wattle Glen
- 137 Wilson Road, Wattle Glen
- 50 Graysharps Road, Hurstbridge
- 183 Wadeson Road, Hurstbridge
- 55 Wadeson Road, Hurstbridge.

The Amendment proposes to enable future development and use of a public recreation trail for cyclists, pedestrians and horse-riders between Diamond Creek and Hurstbridge by:

- applying the Public Acquisition Overlay: Schedule 4 (PAO4) to land which the Nillumbik Shire Council wishes to acquire for the trail; and
- inserting a new Incorporated Document titled 'Diamond Creek Trail Extension (Diamond Creek to Hurstbridge) – Incorporated Document (May 2016)' into the Nillumbik Planning Scheme, which will exempt use and development associated with the trail project from the need for a planning permit, subject to conditions.

Specifically, the Amendment proposes to:

- apply the Public Acquisition Overlay: Schedule 4 (PAO4) to part of each of the following 12 properties:
 - 142 Broadgully Road, Diamond Creek
 - 185 Main–Hurstbridge Road, Diamond Creek
 - 22 Herberts Lane, Diamond Creek

- 201 Main–Hurstbridge Road, Diamond Creek
- 203 Main–Hurstbridge Road, Diamond Creek
- 86 Wilson Road, Wattle Glen
- 26 Herberts Lane, Diamond Creek
- 65–135 Wilson Road, Wattle Glen
- 673 Heidelberg–Kinglake Road, Hurstbridge
- 687 Heidelberg–Kinglake Road, Hurstbridge
- 675–685 Heidelberg–Kinglake Road, Hurstbridge
- 1 Mary Place, Hurstbridge;
- amend the Schedule to Clause 61.03 to update the maps comprising part of the scheme;
- amend the Schedule to Clause 45.01 Public Acquisition Overlay to make the Nillumbik Shire Council the acquiring authority for PAO4 applying to the Diamond Creek Trail Extension (Diamond Creek to Hurstbridge); and
- amend the Schedules to Clause 52.03 and Clause 81.01 to incorporate the 'Diamond Creek Trail Extension (Diamond Creek to Hurstbridge) – Incorporated Document (May 2016)' into the Nillumbik Planning Scheme.

You may inspect the Amendment, any documents that support the Amendment and the explanatory report about the Amendment, free of charge, at the following locations: during office hours, at the office of the planning authority, Nillumbik Shire Council, Civic Drive, Greensborough; at the Nillumbik Shire Council website at: http://www.nillumbik.vic.gov.au/ Planning-matters/Current-amendments; and at the Department of Environment, Land, Water and Planning website, www.delwp.vic.gov.au/ public-inspection

Any person who may be affected by the Amendment may make a submission to the planning authority about the Amendment. Submissions must be made in writing giving the submitter's name and contact address, clearly stating the grounds on which the Amendment is supported or opposed and indicating what changes (if any) the submitter wishes to make. Name and contact details of submitters are required for Council to consider submissions and to notify such persons of the opportunity to attend Council meetings and any public hearing held to consider submissions.

The closing date for submissions is Monday 29 August 2016.

A submission must be sent to: Strategic and Economic Planning, Nillumbik Shire Council, PO Box 476, Greensborough, Victoria 3088; or by email to: Nillumbik@nillumbik.vic.gov.au

The planning authority must make a copy of every submission available at its office for any person to inspect, free of charge, for two months after the Amendment comes into operation or lapses.

STUART BURDACK CEO Nillumbik Shire Council

Creditors, next-of-kin and others having claims against the estate of any of the undermentioned deceased persons are required to send particulars of their claims to State Trustees Limited, ABN 68 064 593 148, of 1 McNab Avenue, Footscray, Victoria 3011, the personal representative, on or before 28 September 2016, after which date State Trustees Limited may convey or distribute the assets, having regard only to the claims of which State Trustees Limited then has notice.

- CAMPBELL, Broden Aaron, late of 1/18 Hemmings Street, Dandenong, Victoria 3175, deceased, who died on 6 May 2016.
- MURRAY, John Anthony, late of care of Sacred Heart Mission, 101 Grey Street, St Kilda, Victoria 3182, deceased, who died on 11 May 2016.
- PAJIC, Vlastimir, late of Allanvale Nursing Home, 38–40 Ascot Street South, Altona Meadows, Victoria 3028, deceased, who died on 19 May 2016.
- SUARES, Kevin Lee, late of 3 London Road, Broadmeadows, Victoria 3047, pensioner, deceased, who died on 10 June 2016.

Dated 20 July 2016

STEWART MacLEOD Manager Creditors, next-of-kin and others having claims against the estate of any of the undermentioned deceased persons are required to send particulars of their claims to State Trustees Limited, ABN 68 064 593 148, of 1 McNab Avenue, Footscray, Victoria 3011, the personal representative, on or before 29 September 2016, after which date State Trustees Limited may convey or distribute the assets, having regard only to the claims of which State Trustees Limited then has notice.

FITZGERALD, Joan Marian, late of Community Residential, Unit 12, Curtin Court, Warrnambool, Victoria 3280, deceased, who died on 3 March 2016.

LOVE, Wayne Michael, late of Grantham Green Hostel, 28–32 Magnolia Street, St Albans, Victoria 3021, deceased, who died on 26 April 2016.

MOSES, Joan, late of Unit 17, Cumberland View, 101 Whalley Drive, Wheelers Hill, Victoria 3150, deceased, who died on 25 April 2016.

Dated 21 July 2016

STEWART MacLEOD Manager

Creditors, next-of-kin and others having claims against the estate of any of the undermentioned deceased persons are required to send particulars of their claims to State Trustees Limited, ABN 68 064 593 148, of 1 McNab Avenue, Footscray, Victoria 3011, the personal representative, on or before 3 October 2016, after which date State Trustees Limited may convey or distribute the assets, having regard only to the claims of which State Trustees Limited then has notice.

- BUI, Khiem, late of Mekong Senior Citizens Hostel, 6–12 Trott Place, Keilor East, Victoria 3033, deceased, who died on 5 November 2015.
- REID, Joyce, late of Unit 57, Summerhill Retirement Village, 2 Gremel Road, Reservoir, Victoria 3073, deceased, who died on 25 March 2016.
- REILLY, Norma Mary, late of Shanagolden Aged Care Facility, 153–177 Webster Way, Pakenham, Victoria 3810, deceased, who died on 26 May 2016.
- TATT, Allan Raymond, late of Noble Gardens, 55 Thomas Street, Noble Park, Victoria 3174, deceased, who died on 15 January 2016.

WORLEY, Jason Robert Leslie, late of 18 Croatia Place, Norlane, Victoria 3214, deceased, who died on 20 April 2016.

Dated 25 July 2016

STEWART MacLEOD Manager

Associations Incorporation Reform Act 2012

SECTION 134

I, David Joyner, under delegation provided by the Registrar; hereby give notice that, pursuant to section 134(1) of the Act, the registration of the incorporated associations mentioned below have been cancelled on this day:

Harmony Village Inc.; No to Violence Male Family Violence Prevention Association Inc.

Dated 28 July 2016

DAVID JOYNER Deputy Registrar of Incorporated Associations PO Box 4567 Melbourne, Victoria 3001

Back to Work Act 2015

NOTICE OF AN ADDITIONAL AMOUNT TO BE MADE AVAILABLE FOR PAYMENTS UNDER THE BACK TO WORK SCHEME

I, Tim Pallas, Treasurer, pursuant to section 5 of the **Back to Work Act 2015**, determine that the following additional amount shall be made available for the payments under the Back to Work Scheme.

Dated 1 July 2016

TIM PALLAS MP Treasurer

Back to Work Act 2015

ADDITIONAL AMOUNT TO BE MADE AVAILABLE FOR PAYMENTS UNDER THE BACK TO WORK SCHEME

As announced in the 2016–17 Budget, an additional amount of up to \$10 million is to be made available under the Back to Work Scheme. This additional funding is for the payment of claims by eligible employers in respect of an eligible employee who is a retrenched automotive worker and who commences employment with the eligible employer from 1 July 2016 to 31 March 2017 (inclusive). This additional funding is also available to an eligible employee with accredited training during the period from 1 July 2016 to 31 March 2017 (inclusive).

The notice dated 15 June 2016 and published on 23 June 2016 explains the criteria governing eligibility for payments under the Back to Work Scheme. It includes definitions of an eligible employer, eligible employee, eligible job and accredited training. It also states the amount of payments available and explains how and when claims for a payment can be made.

Back to Work Act 2015

NOTICE OF AN AMOUNT TO BE MADE AVAILABLE FOR PAYMENTS UNDER THE BACK TO WORK SCHEME

I, Tim Pallas, Treasurer, pursuant to section 5 of the **Back to Work Act 2015**, determine that the following amount shall be made available for the payments under the Back to Work Scheme. Dated 1 July 2016

TIM PALLAS MP Treasurer

Back to Work Act 2015

AN AMOUNT TO BE MADE AVAILABLE FOR PAYMENTS UNDER THE BACK TO WORK SCHEME

A media release by the Government on 26 May 2016 announced an extension of the Back to Work Scheme to make dairy industry workers a category of eligible employee. An amount of up to \$5 million is to be made available for the payment of claims by eligible employers in respect of an eligible employee who is a dairy industry worker and who commences employment with the eligible employer from 1 July 2016 to 31 March 2017 (inclusive). This funding is also available to an eligible employee with accredited training during the period from 1 July 2016 to 31 March 2017 (inclusive).

The notice dated 15 June 2016 and published on 23 June 2016 explains the criteria governing eligibility for payments under the Back to Work Scheme. It includes definitions of an eligible employer, eligible employee, eligible job and accredited training. It also states the amount of payments available and explains how and when claims for a payment can be made.

Disability Act 2006

DECLARATION AND REVOCATION OF RESIDENTIAL SERVICES AS GROUP HOMES

The Minister under section 64(1) of the **Disability Act 2006**:

1. DECLARES the residential services listed in Table A as group homes.

2. REVOKES the residential services listed in Table B as group homes.

This Declaration and Revocation is effective from the date of publication of this Notice in the Victoria Government Gazette.

Dated 20 July 2016

MARTIN FOLEY MP Minister for Housing, Disability and Ageing

Department of Health and Human Services	DHHS Area	Town / Suburb	Facility ID
West Division	Central Highlands	Delacombe	1048
West Division	Western Melbourne	Werribee	961
North Division	Loddon	Eaglehawk	1043
North Division	Loddon	North Bendigo	2233
North Division	Loddon	California Gully	2234
North Division	Loddon	Strathdale	2232

Table A - CSO and DAS Group Homes to Declare

Community Services Organisations	DHHS Area	Town / Suburb	Facility ID
South Division	Bayside Peninsula	Cranbourne	2221
West Division	Western Melbourne	Footscray	1813
West Division	Barwon	Hamlyn Heights	2261

Table B - CSO and DAS Group Homes to Revoke

Department of Health and Human Services	DHHS Area	Town / Suburb	Facility ID
East Division	Outer Eastern Melbourne	Croydon South	84533
East Division	Inner Eastern Melbourne	Box Hill South	16774
South Division	Inner Gippsland	Moe	58147
Community Services Organisations	DHHS Area	Town / Suburb	Facility ID
East Division	Ovens Murray	Wodonga	23678
South Division	Southern Melbourne	Springvale South	83355

Education and Training Reform Act 2006

NOTICE OF DETERMINATION OF APPROVED TRAINING SCHEMES

In accordance with section 5.5.2 of the **Education and Training Reform Act 2006** (Act), the Victorian Registration and Qualifications Authority gives notice of determinations that the following approved training schemes are the approved training schemes within the meaning of section 5.5.2 of the Act.

APPROVED TRAINING SCHEMES FOR:		DATE OF DETERMINATION
NWP	National Water Training Package Release 1.0	14/6/16
SIT	Tourism, Travel and Hospitality Training Package Release 1.1	16/6/16
AMP	Australian Meat Processing Training Package Release 1.0	20/6/16
TLI	Transport and Logistics Training Package Release 1.0 and 2.0	8/7/16
ICT	Information and Communications Technology Training Package Release 2.0	20/7/16
BSB	Business Services Training Package Release 2.0	21/7/16

Details of the vocations specified in the approved training schemes and copies of the approved training schemes can be obtained from the Victorian Registration and Qualification Authority, GPO Box 2317, Melbourne, Victoria 3001. Web: http://www.vrqa.vic.gov.au/apptrain/Pages/appdefault.aspx. Email: vrqa.apprenticeships@edumail.vic.gov.au. Telephone: 1300 722 603.

Environment Protection Act 1970

CODE OF PRACTICE – ONSITE WASTEWATER MANAGEMENT

The amended Code of Practice – Onsite Wastewater Management (EPA Victoria Publication 891.4) ('amended Code of Practice') was printed in Government Gazette No. G27 on 7 July 2016. The amended Code of Practice is an applied, adopted or incorporated document in the State Environment Protection Policy (Waters of Victoria).

In accordance with section 32(4) of the **Interpretation of Legislation Act 1984**, notice is given that the Code of Practice – Onsite Wastewater Management has been amended and republished (as EPA Victoria publication 891.4, July 2016). Copies of this incorporated document have been lodged with the Clerks of the Parliament.

A copy of the incorporated document is available for inspection during normal business hours at EPA Victoria, Level 3, 200 Victoria Street, Carlton 3053. For more information, contact EPA Victoria on 1300 372 842. The incorporated document is also available via EPA Victoria's website (www.epa.vic.gov.au).

Geographic Place Names Act 1998

NOTICE OF REGISTRATION OF GEOGRAPHIC NAMES

The Registrar of Geographic Names hereby gives notice of the registration of the undermentioned place names.

Road Naming:

Change Request Number	Road Name	Locality	Naming Authority and Location
88641	Nannys Creek Road	Kilmore East and Sunday Creek	Mitchell Shire Council Formerly known as Kilmore East–Sunday Creek Road. The road traverses west from Broadford–Wandong Road.

Feature Naming:

Change Request Number	Place Name	Naming Authority and Location	
92497	Maidstone Park	Maribyrnong City Council Located at 16 Thomson Street, Maidstone. For further details see map at www.delwp.vic.gov.au/namingplaces	

Office of Geographic Names

Land Victoria 570 Bourke Street Melbourne 3000

Land Acquisition and Compensation Act 1986

FORM 7

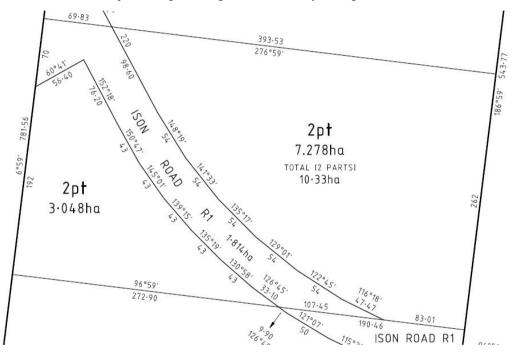
S. 21(a) Reg. 16

Notice of Acquisition

Compulsory Acquisition of Interest in Land

The Wyndham City Council declares that by this notice it acquires the following interest in the land described as 'Ison Road R1' on the proposed plan below, being part of the land described in Certificate of Title Volume 9434 Folio 231.

The estate in fee simple of Angela Kiing Nana and Kenny Chong and all other interests.



Published with the authority of the Wyndham City Council.

For and on behalf of the Wyndham City Council Signed KELLY GRIGSBY Name Kelly Grigsby Chief Executive Officer

Wyndham City Council

Dated 28 July 2016

Land Acquisition and Compensation Act 1986

FORM 7

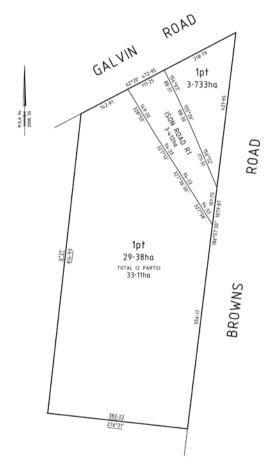
S. 21(a) Reg. 16

Notice of Acquisition

Compulsory Acquisition of Interest in Land

The Wyndham City Council declares that by this notice it acquires the following interest in the land described as 'Ison Road R1' on the proposed plan below, being part of the land described in the Certificate of Title Volume 3002 Folio 277.

The estate in fee simple of Menegazzo Enterprises Pty Ltd (ACN: 005 367 822) and all other interests.



Published with the authority of the Wyndham City Council. For and on behalf of the Wyndham City Council Signed KELLY GRIGSBY Name Kelly Grigsby Chief Executive Officer Wyndham City Council Dated 28 July 2016 1917

Major Transport Projects Facilitation Act 2009 (Section 10)

DECLARATION OF A TRANSPORT PROJECT

I, Daniel Andrews, Premier of Victoria, under section 10(1)(b) of the **Major Transport Projects Facilitation Act 2009** (the Act), declare the transport project known as the Caulfield Dandenong Rail Upgrade Project to be a declared project to which the Act (other than Parts 3 and 8) applies.

For the purpose of this declaration, 'Caulfield Dandenong Rail Upgrade Project' means the removal of the nine level crossings between Caulfield and Dandenong on the Cranbourne–Pakenham rail corridor and all associated works.

This declaration comes into effect on the date it is published in the Government Gazette. Dated 28 July 2016

THE HON. DANIEL ANDREWS MP Premier of Victoria

Major Transport Projects Facilitation Act 2009 (Section 14) APPOINTMENT OF MINISTER TO BE THE PROJECT MINISTER FOR A DECLARED PROJECT

I, Daniel Andrews, Premier of Victoria, in accordance with section 14 of the **Major Transport Projects Facilitation Act 2009**, appoint the Minister for Public Transport to be the Project Minister for the declared project known as the Caulfield Dandenong Rail Upgrade Project.

This notice comes into effect on the date it is published in the Government Gazette. Dated 28 July 2016

THE HON. DANIEL ANDREWS MP Premier of Victoria

BANYULE PLANNING SCHEME

Notice of Approval of Amendment

Amendment C112

The Minister for Planning has approved Amendment C112 to the Banyule Planning Scheme.

The Amendment comes into operation on the date this notice is published in the Government Gazette.

The Amendment amends a number of Design and Development Plan Overlay maps within the Ivanhoe Activity Centre to correctly align the overlay schedules with the precinct boundaries within the 'Ivanhoe Structure Plan (2014)'.

A copy of the Amendment can be inspected, free of charge, at the Department of Environment, Land, Water and Planning website at www.delwp.vic.gov.au/public-inspection and free of charge, during office hours, at the offices of Banyule City Council, 44 Turnham Avenue, Rosanna; 9–13 Flintoff Street, Greensborough; and 275 Upper Heidelberg Road, Ivanhoe.

> RACHAEL JOINER Director Planning Services and Impact Assessment Department of Environment, Land, Water and Planning

Planning and Environment Act 1987

BULOKE PLANNING SCHEME

Notice of Approval of Amendment

Amendment C30

The Minister for Planning has approved Amendment C30 to the Buloke Planning Scheme.

The Amendment comes into operation on the date this notice is published in the Government Gazette.

The Amendment rezones land at 57–61 Abbott Street, Birchip, from the Public Park and Recreation Zone to the Township Zone; part of the road reserve in Abbott Street, Birchip, from the Industrial 3 Zone to the Township Zone; part of land at 56 Cumming Avenue, Birchip, from the Public Park and Recreation Zone to the Township Zone and part of land at 21 Sherwood Street, Birchip, from the Public Use Zone 6 (Local Government) to the Township Zone.

A copy of the Amendment can be inspected, free of charge, at the Department of Environment, Land, Water and Planning website at www.delwp.vic.gov.au/public-inspection and free of charge, during office hours, at the offices of the Buloke Shire Council, 367 Broadway, Wycheproof.

COLAC OTWAY PLANNING SCHEME

Notice of Approval of Amendment

Amendment C78

The Minister for Planning has approved Amendment C78 to the Colac Otway Planning Scheme.

The Amendment comes into operation on the date this notice is published in the Government Gazette.

The Amendment facilitates the expansion of the Wyuna Residential Estate by:

- amending Clause 21.03 Settlement to include the subject land within the town's settlement boundary in the Colac Settlement Framework;
- rezoning 14.03 hectares of land from Farming Zone to General Residential 1 Zone;
- deleting the Significant Landscape Overlay Schedule 1 from the subject land; and
- applying a new Design and Development Overlay Schedule 17 to the land to require a permit for fences located within 5 metres of a public open space boundary and which are above 1.2 metres in height or less than 50 percent transparent.

A copy of the Amendment can be inspected, free of charge, at the Department of Environment, Land, Water and Planning website at www.delwp.vic.gov.au/public-inspection and free of charge, during office hours, at the offices of the Colac Otway Shire Council, 2–6 Rae Street, Colac.

RACHAEL JOINER Director Planning Services and Impact Assessment Department of Environment, Land, Water and Planning

Planning and Environment Act 1987

GREATER BENDIGO PLANNING SCHEME

Notice of Approval of Amendment

Amendment C215

The Minister for Planning has approved Amendment C215 to the Greater Bendigo Planning Scheme.

The Amendment comes into operation on the date this notice is published in the Government Gazette.

The Amendment:

- rezones 44.5 hectares of land known as Allotments 8, 8A, 8B, 8C, 8D, 8E, 8F,10, 10A, 11, 11A, 11B, 11C, 12A, Section 19, Parish of Huntly, Lot 7, TP340637, 149 Sawmill Road and part of 70 Willis Road (Lots 14 and 15, TP851042), Huntly, from Rural Living Zone to General Residential Zone;
- rezones 52.4 hectares of land known as 1, 13, 18 and 39 McCleans Road, 9, 31 and 57 Walmer Street, Lot 5, LP119277, part of 29 Emu Creek Road and 475 and 483 Somerset Park Road and part of 1108 and 1151 Strathfieldsaye Road, Strathfieldsaye, from Rural Living Zone to General Residential Zone;
- rezones 45.7 hectares of land known as part of 1108 and Allotment 49, Township of Strathfieldsaye, Strathfieldsaye Road, part of 29, 85, 87, 89 and 97 Emu Creek Road and 211, Lot 1, LP141858 and 249 Bakers Lane, Strathfieldsaye, from Rural Living Zone to Low Density Residential Zone;
- rezones 5.1 hectares of land known as Allotment 49A, Township of Strathfieldsaye, Walmer Street and Allotments 2008, 2009, 2011 and 2012, Township of Strathfieldsaye, Allotment 1, Section 10, Township of Strathfieldsaye, and Allotment 1, Section 11, Township of

Strathfieldsaye, Strathfieldsaye Road, Strathfieldsaye, from part Rural Living Zone and part Public Use 6 Zone to Public Conservation and Resource Zone;

- rezones 6.2 hectares of land known as 4, part of 6–16, part of 44–50 Goynes Road, Lots 2 and 4, LP79824 and part of 6 Montis Lane, Epsom, from Farming Zone to General Residential Zone;
- applies Schedule 6 to Clause 43.02 (Design and Development Overlay) to approximately 10.25 hectares of land known as parts of 1, 18, 39 and 13 McCleans Road and part of 29 Emu Creek Road, Strathfieldsaye;
- deletes Schedule 10 to Clause 43.02 (Design and Development Overlay) from approximately 61 hectares of land known as 596, part of 604, 606, 614, 620, 626, 638, 640, 646, 646A, 680, 708, 746, 746A and 830 Calder Highway, 20, 36, 40 and 70 Durstons Road, 26 and 28 Maiden Gully Road, 49 Homer Beacon Road and part of 30 and 89 Schumakers Lane, in 'Precinct 6' Maiden Gully;
- deletes Schedule 4 to Clause 43.04 (Development Plan Overlay) from approximately 7 hectares of land known as part of 85, 87, 89, 91 and part of 92 Taylors Lane, parts of 15, 16, 17, 18 and 19 Dunvegan Terrace, part of 139 Bakers Lane and part of 49 Regent Street, Strathfieldsaye;
- amends Clause 21.01 (Municipal Profile) to include updated population statistics, the current Council Vision and remove unnecessary information;
- amends Clause 21.02 (Key Issues and Influences) by replacing Future Housing section and including the key strategic directions from the Greater Bendigo Residential Strategy including Urban Containment, 10 minute neighbourhoods and Inner City Living;
- deletes the content of Clause 21.03 (Vision Strategic Framework);
- amends Clause 21.05 (Settlement) to implement the key strategic direction of the Greater Bendigo Residential Strategy (2014) and combines relevant sections of Clause 21.05 (Settlement) and Clause 21.06 (Housing) into an updated Clause 21.05 (Compact Bendigo);
- deletes the content of Clause 21.06 (Housing);
- amends Clause 21.10 to remove the 'Bendigo Residential Development Strategy (2004)' as a reference document and insert the 'Greater Bendigo Residential Strategy (2014)' as a Reference Document;
- amends Clause 22.01 (Urban-Forest Interface Policy) to reflect current Parks Victoria requirements in relation to access to Crown land;
- amends the Schedule to Clause 32.03 (Low Density Residential Zone) to specify a minimum subdivision area of 2 hectares for the land at 29 Emu Creek Road, Strathfieldsaye;
- amends the Schedule to Clause 61.03 to insert new Planning Scheme Map Nos. 25DDO and 33DDO; and
- amends the Schedule to Clause 81.01 (Incorporated Documents) to update the reference to 'Bendigo Residential Growth Plan, 2009 (Amended 2014)' to the 'Bendigo Residential Growth Plan, 2009 (Amended March 2016)'.

A copy of the Amendment can be inspected, free of charge, at the Department of Environment, Land, Water and Planning website at www.delwp.vic.gov.au/public-inspection and free of charge, during office hours, at the offices of the Greater Bendigo City Council, Hopetoun Mill, 15 Hopetoun Street, Bendigo.

GREATER GEELONG PLANNING SCHEME

Notice of Approval of Amendment

Amendment C317

The Minister for Planning has approved Amendment C317 to the Greater Geelong Planning Scheme.

The Amendment comes into operation on the date this notice is published in the Government Gazette.

The Amendment rezones land at 321–399 Ibbotson Street, St Leonards, from the Farming Zone to the General Residential Zone Schedule 1.

The Minister has granted the following permit(s) under Division Five Part Four of the Act:

Permit No.	Description of land	
PP970/2014	321–399 Ibbotson Street, St Leonards	

A copy of the Amendment can be inspected, free of charge, at the Department of Environment, Land, Water and Planning website at www.delwp.vic.gov.au/public-inspection and free of charge, during office hours, at the offices of the Greater Geelong City Council, 100 Brougham Street, Geelong.

> RACHAEL JOINER Director Planning Services and Impact Assessment Department of Environment, Land, Water and Planning

Planning and Environment Act 1987

HORSHAM PLANNING SCHEME

Notice of Approval of Amendment

Amendment C78

The Minister for Planning has approved Amendment C78 to the Horsham Planning Scheme.

The Amendment comes into operation on the date this notice is published in the Government Gazette.

The Amendment rezones part of the land at 25 Fisher Street, Pimpinio, also known as Allotment 2002, Township of Pimpinio, from Public Park and Recreation Zone to Township Zone.

A copy of the Amendment can be inspected, free of charge, at the Department of Environment, Land, Water and Planning website at www.delwp.vic.gov.au/public-inspection and free of charge, during office hours, at the offices of the Horsham Rural City Council, Municipal Offices, Roberts Avenue, Horsham.

MELTON PLANNING SCHEME

Notice of Approval of Amendment

Amendment C175

The Minister for Planning has approved Amendment C175 to the Melton Planning Scheme.

The Amendment comes into operation on the date this notice is published in the Government Gazette.

The Amendment updates a map in Schedule 3 to the Urban Growth Zone (Toolern Precinct Structure Plan).

A copy of the Amendment can be inspected, free of charge, at the Department of Environment, Land, Water and Planning website at www.delwp.vic.gov.au/public-inspection and free of charge, during office hours, at the offices of the Melton City Council, 232 High Street, Melton.

> RACHAEL JOINER Director Planning Services and Impact Assessment Department of Environment, Land, Water and Planning

Planning and Environment Act 1987

MOUNT ALEXANDER PLANNING SCHEME

Notice of Approval of Amendment

Amendment C76

The Minister for Planning has approved Amendment C76 to the Mount Alexander Planning Scheme.

The Amendment comes into operation on the date this notice is published in the Government Gazette.

The Amendment rezones part of the land at 94 Bulkeleys Road, McKenzie Hill, from Rural Living Zone to the General Residential Zone (Schedule 1), inserts the Vegetation Protection Overlay (VPO) into the planning scheme, inserts a new Schedule 1 to the VPO into the planning scheme and applies it to parts of the land, applies the Bushfire Management Overlay to part of the land, deletes Schedule 3 to the Development Plan Overlay (DPO) from the land and inserts a new Schedule 9 to the DPO into the planning scheme and applies it to the land.

A copy of the Amendment can be inspected, free of charge, at the Department of Environment, Land, Water and Planning website at www.delwp.vic.gov.au/public-inspection and free of charge, during office hours, at the offices of the Mount Alexander Shire Council, Town Hall, 27 Lyttleton Street, Castlemaine.

SWAN HILL PLANNING SCHEME

Notice of Approval of Amendment

Amendment C67

The Minister for Planning has approved Amendment C67 to the Swan Hill Planning Scheme.

The Amendment comes into operation on the date this notice is published in the Government Gazette.

The Amendment:

- rezones 1,300 m² of land at 20 Lloyd Street, Nyah West, from Public Use Zone, Other Public Use to General Residential Zone;
- rezones 1,695 m² of land known as Lots 1 and 2, PS742361C, forming part of 24 Lloyd Street, Nyah West, from part Public Use Zone, Other Public Use and part Public Park and Recreation Zone to General Residential Zone;
- rezones 297 m² of land known as Lot 3, PS742361C, forming part of 24 Lloyd Street, Nyah West, from Public Park and Recreation Zone to Commercial 1 Zone;
- rezones part of the road reserve of Lloyd Street abutting 20 and 24 Lloyd Street, Nyah West, from Commercial 1 Zone to General Residential Zone;
- deletes part of the Heritage Overlay (HO84 Monash Avenue Precinct, Nyah West) from land known as part of Lot 1 and Lot 2, PS742361C, forming part of 24 Lloyd Street, Nyah West;
- applies the Heritage Overlay (HO75 Former Picture Theatre, 14 Lloyd Street, Nyah West) to part of Lot 3, PS742361C, forming part of 24 Lloyd Street, Nyah West; and
- amends Planning Scheme Map Nos. 27 and 27HO.

A copy of the Amendment can be inspected, free of charge, at the Department of Environment, Land, Water and Planning website at www.delwp.vic.gov.au/public-inspection and free of charge, during office hours, at the offices of the Swan Hill Rural City Council, 45 Splatt Street, Swan Hill.

> RACHAEL JOINER Director Planning Services and Impact Assessment Department of Environment, Land, Water and Planning

Planning and Environment Act 1987

WEST WIMMERA PLANNING SCHEME

Notice of Approval of Amendment

Amendment C34

The Minister for Planning has approved Amendment C34 to the West Wimmera Planning Scheme.

The Amendment comes into operation on the date this notice is published in the Government Gazette.

The Amendment rezones various parcels of private land in Miga Lake and Gymbowen from Public Conservation and Resource Zone to Farming Zone.

A copy of the Amendment can be inspected, free of charge, at the Department of Environment, Land, Water and Planning website at www.delwp.vic.gov.au/public-inspection and free of charge, during office hours, at the offices of the West Wimmera Shire Council, 49 Elizabeth Street, Edenhope, or 25 Baker Street, Kaniva.

ORDERS IN COUNCIL

Environment Protection Act 1970

VARIATION TO THE STATE ENVIRONMENT PROTECTION POLICY

(AMBIENT AIR QUALITY)

Order in Council

The Governor in Council under section 16 and in accordance with section 17A of the **Environment Protection Act 1970** and on the recommendation of the Environment Protection Authority after it consulted with the National Environment Protection Council as required by section 17A(2), declares the following variations to the State Environment Protection Policy (Ambient Air Quality) made on 9 February 1999 and published in Government Gazette No. S19 on 9 February 1999, as varied by the State Environment Protection Policy (Ambient Air Quality) made on 27 November 2001 and published in Government Gazette No. S240 on 21 December 2001 at page 48.

- 1. In clause 1 for 'state environment protection policy' **substitute** 'State Environment Protection Policy'.
- 2. In clause 2(1):
 - (a) **omit** 'Council';
 - (b) for 'as the State environment protection policy (Ambient Air Quality)' **substitute** 'but with a more stringent environmental quality objective for particles as PM_{10} '.
- 3. In clause 2(2) for 'the State environment protection policy (Ambient Air Quality)' **substitute** 'this policy'.
- 4. In the definition of 'environmental quality objective' in clause 5(2) for 'is exactly equivalent to' **substitute** 'has the same meaning as'.
- 5. In clause 5(2), the definition of 'national ambient air quality measure' is **revoked**.
- 6. In clause 5(2) insert the following definitions:
 - (a) **''exceptional event**' means a fire or dust occurrence that adversely affects air quality at a particular location, and causes an exceedance of 1 day average standards in excess of normal historical fluctuations and background levels, and is directly related to:
 - (a) bushfire;
 - (b) authorised hazard reduction burning; or
 - (c) continental scale windblown dust;';
 - (b) ' 'national ambient air quality measure' means the National Environment Protection (Ambient Air Quality) Measure as in force on 3 March 2016; Notes:

For a compilation of the National Environment Protection (Ambient Air Quality) Measure as in force on 3 March 2016, see F2016C00215 on the Federal Register of Legislation maintained under the Legislation Act 2003 (Cwlth), which can be accessed on the internet at: https://www.legislation.gov.au/.

National Environment Protection Measures are made by the National Environment Protection Council operating under complementary legislation of the Commonwealth and each State and Territory, namely the:

- National Environment Protection Council Act 1994 (Cwlth),
- National Environment Protection Council (New South Wales) Act 1995 (NSW),
- National Environment Protection Council (Victoria) Act 1995 (Vic),
- National Environment Protection Council (Queensland) Act 1994 (Qld),
- National Environment Protection Council (Western Australia) Act 1996 (WA),
- National Environment Protection Council (South Australia) Act 1995 (SA),

- National Environment Protection Council (Tasmania) Act 1995 (Tas),
- National Environment Protection Council Act 1994 (ACT), and
- National Environment Protection Council (Northern Territory) Act 1994 (NT).'; and
- (c) '**particles as PM**_{2.5}' means particulate matter with an equivalent aerodynamic diameter of 2.5 micrometres or less;'.
- 7. For clause 6(2) **substitute**:
 - (2) The Goal of this policy is
 - (a) for carbon monoxide, nitrogen dioxide, photochemical oxidants (as ozone), sulphur dioxide, lead, particles as PM_{10} , particles as $PM_{2.5}$ and visibility reducing particles, to achieve the environmental quality objectives as assessed in accordance with clause 10, to the extent specified in Table 1 of Schedule 2; and
 - (b) for particles as $PM_{2.5}$, to achieve by 2025 further reductions in maximum concentrations to the extent specified in Table 2 of Schedule 2.'.
- 8. In clause 9
 - (a) for subclause (3) **substitute**:
 - '(3) For carbon monoxide, nitrogen dioxide, photochemical oxidants (as ozone), sulphur dioxide, lead, particles as PM_{10} and particles as $PM_{2.5}$, the environmental quality objective for an averaging period mentioned in Column 3 of Table 1 of Schedule 2 is the corresponding concentration in Column 4 of Table 1 of Schedule 2.'; and
 - (b) after subclause (3) **insert**:
 - ⁽⁴⁾ For visibility reducing particles, the environmental quality objective for an averaging period mentioned in Column 3 of Table 1 of Schedule 2 is the distance in Column 4 of Table 1 of Schedule 2.'.
- 9. For clause 14(1), **substitute**:
 - (1) To the extent practicable, performance monitoring stations should be sited in accordance with the requirements of Australian Standard AS/NZS 3580.1.1:2007 (Methods for sampling and analysis of ambient air Guide to air monitoring equipment). Any variations must be notified to the Council for use in assessing reports.'.
- 10. In clause 18(2)(b) after 'policy' insert ', other than in relation to Table 2 of Schedule 2,'.
- 11. After clause 18(2) insert:
 - '(2A) The Authority must evaluate and report population exposures to particles as $PM_{2.5}$ annually from June 2018.
 - Note: To ensure national consistency, evaluation and reporting shall be undertaken in accordance with any procedures or methods agreed by participating jurisdictions.'.
- 12. For clause 19 substitute:

'19. Reporting

- (1) The Authority must ensure that a report on Victoria's compliance with this policy, other than in relation to Table 2 of Schedule 2, is prepared in an approved form and the Victorian member of Council must submit it to Council by the 30 June next following each reporting year.
- (2) In this clause 'reporting year' means a year ending on 31 December.

- (3) The report must include:
 - (a) the evaluations and assessments mentioned in clause 18; and
 - (b) an analysis of the extent to which the environmental quality objectives of this policy are, or are not, met in the State of Victoria; and
 - (c) a statement of the progress made towards achieving the goal.
- (4) The report is not required to include information regarding environmental quality objectives for visibility reducing particles.
- (5) The description of the circumstances which led to exceedances, including the influence of natural events and fire management, must be reported to the extent that such information can be determined.
- (6) When reporting against particles as PM₁₀ and particles as PM_{2.5} 1 day average standards the Authority must report all measured data, including monitoring data that is directly associated with an exceptional event, and identify and describe any exceptional event.
- (7) The Authority must maintain and make available records relating to the determination of exceptional events.
- (8) For the purpose of reporting compliance against particles as PM_{10} and particles as $PM_{2.5}$ 1 day average standards, the Authority must exclude monitoring data that has been determined as being directly associated with an exceptional event.
- (9) For the purpose of reporting compliance against particles as PM_{10} and particles as $PM_{2.5}$ 1 year average standards, the Authority must include all measured data, including monitoring data that is directly associated with an exceptional event.
 - Note: To ensure national consistency, all reporting or record-keeping referred to in subclauses 19(6), (7), (8) or (9) must be undertaken in accordance with any procedures or methods agreed by participating jurisdictions.
- (10) A report for a pollutant must include the percentage of data available in the reporting period.'.
- 13. In Schedule 1 for 'as PM_{10} ' substitute '(as PM_{10} and $PM_{2.5}$)'.
- 14. In Schedule 2 above the table insert the heading 'Table 1: Environmental quality objectives for environmental indicators'.
- 15. In Table 1 of Schedule 2:
 - (a) In the title row of Column 5 for 'Goal within 10 years maximum allowable exceedences' **substitute** 'Maximum allowable exceedances';
 - (b) In Columns 3, 4 and 5 of Item 6 Particles as PM_{10} (maximum concentration), for:

ʻ1 day	50 µg/m ³	5 days a year'

ʻ1 day	50 µg/m ³	none
1 year	$20 \ \mu g/m^3$	none'.

(c) After item 6 of the Table, **insert** the following item:

'6A	Particles as PM _{2.5}	1 day	25 μg/m ³	none
	(maximum concentration)	1 year	8 μg/m ³	none'.

16. After Table 1 of Schedule 2 **insert** the following table:

'Table 2: Environmental quality objectives for particles as PM_{2.5} by 2025

Column 1 Environmental Indicator (Pollutant)	Column 2 Averaging period	Column 3 Environmental quality objectives
Particles as PM _{2.5}	1 day	20 μg/m³ by 2025
(maximum concentration)	1 year	7 μg/m³ by 2025'.

17. In Schedule 2:

- (a) In paragraph (3), after 'Column 3' **insert** 'of Table 1 and Column 2 of Table 2 of Schedule 2'.
- (b) In paragraph (4), after 'Column 5' insert 'of Table 1 of Schedule 2'.
- (c) In paragraph (4), for 'standard' substitute 'environmental quality objective'.
- (d) In paragraph (7), after 'Column 4' **insert** 'of Table 1 and Column 3 of Table 2 of Schedule 2'.
- (e) In paragraph (8), before 'objective', **insert** 'environmental quality'.
- 18. For Schedule 3 substitute:

SCHEDULE 3 – AUSTRALIAN STANDARDS METHODS FOR ENVIRONMENTAL INDICATOR MONITORING

Environmental indicator	Method title	Method number
Carbon monoxide	Determination of Carbon Monoxide – Direct Reading Instrumental Method	AS 3580.7.1-2011 (as amended by Amdt 1-2012)
Nitrogen dioxide	Determination of Oxides of Nitrogen – Direct Reading Instrumental Method	AS 3580.5.1-2011
Photochemical oxidants (as ozone)	Determination of Ozone – Direct Reading Instrumental Method	AS 3580.6.1-2011
Sulfur dioxide	Determination of Sulfur Dioxide – Direct Reading Instrumental Method	AS 3580.4.1-2008
Lead	Determination of Suspended Particulate Matter – Particulate metals high or low volume sampler gravimetric collection – Inductively coupled plasma (ICP) spectrometric method	AS/NZS 3580.9.15:2014
	Determination of Suspended Particulate Matter – Total suspended particulate matter (TSP) – High volume sampler gravimetric method	AS/NZS 3580.9.3:2015

1929

Environmental indicator	Method title	Method number
Particles as PM ₁₀	Determination of Suspended Particulate Matter – PM ₁₀ High Volume Sampler with Size Selective Inlet – Gravimetric Method	AS/NZS 3580.9.6:2003
	Determination of Suspended Particulate Matter – Dichotomous Sampler $(PM_{10}, COM_{10}, PM_{2.5})$ – Gravimetric Method	AS/NZS 3580.9.7:2009
	Determination of Suspended Particulate Matter – PM_{10} continuous direct mass method using tapered element oscillating microbalance analyser	AS 3580.9.8-2008
	Determination of Suspended Particulate Matter – PM ₁₀ Low Volume Sampler – Gravimetric Method	AS/NZS 3580.9.9:2006
	Determination of Suspended Particulate Matter $- PM_{10}$ beta attenuation monitors	AS/NZS 3580.9.11:2008 (as amended by Amdt 1:2009)
Particles as PM _{2.5}	Determination of Suspended Particulate Matter – PM _{2.5} low volume sampler – Gravimetric Method	AS/NZS 3580.9.10:2006
	Determination of Suspended Particulate Matter – $PM_{2.5}$ beta attenuation monitors	AS/NZS 3580.9:12:2013
	Determination of Suspended Particulate Matter $- PM_{2.5}$ continuous direct mass method using a tapered element oscillating microbalance monitor	AS/NZS 3580.9.13:2013
	Determination of Suspended Particulate Matter – $PM_{2.5}$ high volume sampler with size selective inlet – Gravimetric Method	AS/NZS 3580.9.14:2013'.

This Order is effective from the date it is published in the Government Gazette. Dated 26 July 2016 Responsible Minister: THE HON. LILY D'AMBROSIO Minister for Energy, Environment and Climate Change

> ANDREW ROBINSON Clerk of the Executive Council

Plant Biosecurity Act 2010

ORDER DECLARING A CONTROL AREA IN VICTORIA FOR THE PURPOSE OF PREVENTING THE SPREAD OF THE PEST POTATO CYST NEMATODE

Order in Council

The Governor in Council, under section 19(1) of the Plant Biosecurity Act 2010, makes the following Order

1 Purpose

The purpose of this Order is to declare control areas in Victoria for the purposes of preventing the spread of the potato cyst nematode to other parts of Victoria.

2 Authorising provision

This Order is made under section 19(1) of the Plant Biosecurity Act 2010.

3 Commencement

This Order comes into operation on the date of publication in the Government Gazette.

4 Revocation

The Order made on 28 July 2015 under section 19 of the Act, declaring an area in Victoria to be a control area for the purpose of preventing the spread of potato cyst nematode, and published in Victoria Government Gazette G30 at pages 1674–1676 on 30 July 2015, **is revoked**.

5 Definitions

In this Order -

'host material' means host plants, and any earth material, package or used equipment associated with the cultivation, harvesting, handling, transport or processing of host plants;

'host plants' means any plant or plant product of the *Solanaceae* family and any root vegetable, bulb, seedling, nursery plant or tree;

'potato cyst nematode' means the pest *Globodera rostochiensis* (Wollenweber) (Skarbilovich);

'Solanaceae' means the family of plants which includes potatoes, tomatoes, eggplants, and weeds including nightshade.

6 Declaration of a control area for preventing the spread of potato cyst nematode

The areas of land described in Schedules 1 and 2 are declared to be control areas for the purpose of preventing the spread of potato cyst nematode to other parts of Victoria.

7 Prohibitions, restrictions and requirements to apply in relation to control areas

- (1) For the purpose of preventing the spread of potato cyst nematode from control areas described in Clause 6, the removal of any host material from a control area is prohibited.
- (2) Sub-clause (1) does not apply if the host material is accompanied by an assurance certificate, plant health declaration or plant health certificate, certifying or declaring that the material meets the conditions prescribed in Schedule 3.

SCHEDULE 1

The parcels of land described by Property Title References: CP155572; CP155924; CP158255; LP37574 (Lot2); LP81504 (Lot 1); LP85720 (Lot 2); LP91933 (Lot 1); LP114477 (Lot 2); LP134410 (Lot 4); LP219882 (Lot 1, 2); LP221133 (Lot 1, 2); PS310682 (Lot 2); PS343549 (Lot 1); PS346644 (Lot 2); PS406485 (Lot 2); PS431278 (Lot 2); PS432333 (Lot 1); PS436252 (Lot 2); PS437075 (Lot 2); PS442623 (Lot 1); PS542747 (Lot 3); PS620061 (Lot 1, 2); PS627017 (Lot 2, 3, 4, 5); PS627026 (Lot 3, 4); PS638595 (Lot 2); PS715748 (Lot 3); TP222643 (Lot 1); TP396960 (Lot 1, 2, 3); TP439642 (Lot 1); TP444656 (Lot 1); TP529879 (Lot 3); TP529879 (Lot 4); TP591451 (Lot 1); TP665809 (Lot 2); TP803112 (Lot 1); TP852584 (Lot 2); TP858833 (Lot 1);

Parish of Gembrook (Allotment 70, 122E); Parish of Gembrook (Section G, Allotment 9); Parish of Kooweerup East (Section D, Allotment 2, 31, 32); Parish of Kooweerup (Section T, Allotment 6A); Parish of Kooweerup East (Section M, Allotment 5, 6, 7, 8, 9, 12, 13, 16); Parish Kooweerup East (Section O, Allotment 59, 60, 63, 76); Parish of Kooweerup East (Section V, Allotment 38A); Parish of Moe (Section B, Allotment 2).

SCHEDULE 2

The parcels of land described by Property Title References: CP151228; CP151457; CP171895; CP174878; LP4229 (Lot 2, 29); LP9292 (Lot 2); LP37574 (Lot 2); LP53641 (Lot 5); LP53796 (Lot 2, 3); LP64556 (Lot 1); LP91933 (Lot 2); LP121456 (Lot 2); LP121344 (Lot7); LP132115 (Lot 2); LP124456 (Lot 3): LP141061 (Lot 2): LP127968 (Lot 2): LP134410 (Lot 3): LP135393 (Lot 1): LP137963 (Lot 2); LP202810 (Lot 2); LP204562 (Lot 1, 2); LP210666 (Lot 2); LP214107 (Lot 4); LP216942 (Lot 2); LP217645 (Lot 2); LP222475 (Lot 4); PS310682 (Lot 1); PS310934 (Lot 2); PS343549 (Lot 2); PS346643 (Lot 3); PS346644 (Lot 1); PS400712 (Lot 3); PS401903 (Lot 3); PS404753 (Lot 1, 2); PS406485 (Lot 1); PS408685 (Lot 4); PS430475 (Lot 1); PS431278 (Lot 1, 2, 3); PS436252 (Lot 1); PS437075 (Lot 1); PS441955 (Lot 2); PS442623 (Lot 2); PS444083 (Lot 2); PS504903 (Lot 3); PS507889 (Lot 3); PS521280 (Lot 3); PS524526 (Lot 2); PS528102 (Lot 1); PS528109 (Lot 2); PS529447 (Lot 1); PS537446 (Lot 11, 12); PS537735 (Lot 3); PS537736 (Lot 3); PS542747 (Lot 2, 4); PS542775 (Lot 2); PS545105 (Lot 6, 7); PS609541 (Lot 4); PS620058 (Lot 1, 2, 3, 4); PS620061 (Lot 1, 2); PS627017 (Lot 1); PS627026 (Lot 1, 2); PS634279 (Lot 2); PS638559 (Lot 2); PS638595 (Lot 1, 2); PS641873 (Lot 2); PS645444 (Lot 2); PS649357 (Lot 1); PS649566 (Lot 2); PS649357 (Lot 2); PS715748 (Lot 1, 2); TP16308 (Lot 1); TP22414 (Lot 1); TP83292 (Lot 1); TP83866 (Lot 1); TP104088 (Lot 1); TP131498 (Lot 1); TP137281 (Lot 1); TP163253 (Lot 1, 2); TP205618 (Lot 1); TP234836 (Lot 1), TP243315 (Lot 1); TP252867 (Lot 1); TP258133 (Lot 1); TP324407 (Lot 2); TP372897 (Lot 1); TP383300 (Lot 1); TP390766 (Lot 1); TP392147 (Lot 1); TP403012 (Lot 1); TP403752 (Lot 1); TP408664 (Lot 3); TP421853 (Lot 1); TP443469 (Lot 1); TP511963 (Lot 1); TP513655 (Lot 1); TP529879 (Lot 1, 2); TP535414 (Lot 1); TP554986 (Lot1); TP563470 (Lot 1); TP574128 (Lot 1); TP591451 (Lot 1); TP622549 (Lot 1); TP624561 (Lot 1); TP643308 (Lot 1); TP665809 (Lot 2, 3); TP674375 (Lot 1, 2, 3, 4); TP674872 (Lot1, 2); TP675421 (Lot 1, 2); TP676532 (Lot 1, 2, 3); TP710709 (Lot 1); TP834721 (Lot 1, 2, 3); TP847634 (Lot 1); TP854849 (Lot 1); TP888464 (Lot 3); Parish of Gembrook (Allotment 67, 76, 88, 93A, 122D); Parish of Gembrook (Section G, Allotment 1, 6, 7, 8); Parish of Kooweerup (Section G, Allotment 26A, 29B); Parish of Kooweerup East (Allotment 15, 16, 18); Parish of Kooweerup East (Section B, Allotment 1, 1A, 10, 11A, 12, 13, 14); Parish of Kooweerup East (Section D, Allotment 1, 3, 4, 5, 6, 7, 8, 10, 11, 12, 13, 33, 34); Parish of Kooweerup East (Section M, Allotment 5A, 6A, 7A); Parish of Kooweerup East (Section N, Allotment 4, 9, 20, 21, 25); Parish of Kooweerup East (Section O, Allotment 2, 3, 4, 14, 15, 16, 43, 44, 45, 47, 50, 58, 61, 67, 75, 77, 187); Parish of Moe (Section B, Allotment 1A, 6, 7); Parish of Wandin–Wallock (Section B, Allotment 3).

SCHEDULE 3

Host materials must be grown on, or sourced from, land described in Schedule 2 of this Order.

Notes:

Section 20(1) of the Act provides an offence for a person who causes or permits the movement of any plant, plant product, used package, used equipment or earth material into or from a control area or within a control area or within a specified part of a control area contrary to any prohibition or restriction in an order declaring an area to be a control area if the person knows or may reasonably be expected to know that the place has been declared to be a control area, unless the person is authorised to do so under a permit issued by the Secretary. The maximum penalty for this offence is 60 penalty units in the case of an individual and 300 penalty units in the case of a body corporate.

Under section 20(2) of the Act, it is an offence for a person to transport, move or take any plant, plant product, used package, used equipment or earth material into or out of a control area, past a sign posted on or within sight of a public highway passing in or out of a control area contrary to a prohibition in an order if the sign indicates that the movement of those items into or out of the control area is prohibited. A penalty of 10 penalty units applies.

Section 20(3) of the Act provides that a person who contravenes any prohibition or restriction in an order declaring a place to be a control area, where that person is not liable for the offence in section 20(1) of the Act, is guilty of an offence and is liable to a penalty not exceeding 10 penalty units in the case of an individual and 60 penalty units in the case of a body corporate, unless the person is authorised to do so under a permit issued by the Secretary and complies with the conditions of that permit.

Dated 26 July 2016

Responsible Minister: HON. JAALA PULFORD, MP Minister for Agriculture

> ANDREW ROBINSON Clerk of the Executive Council

Regional Development Victoria Act 2002

APPOINTMENTS OF EIGHT MEMBERS AND A CHAIR TO THE REGIONAL DEVELOPMENT ADVISORY COMMITTEE

Order in Council

The Governor in Council under sections 11(2)(a) and 11(2)(b) of the **Regional Development Victoria Act 2002**:

- appoints Mr George Fong, Ms Irene Grant, Mr David Jochinke, Ms Emily Lee-Ack, Mr Nigel McGuckian, Ms Maree McPherson, Ms Winifred Scott and Ms Kylie Warne as members of the Regional Development Advisory Committee from the date of this Order to 30 June 2020;
- b) appoints Mr David McKenzie as a chairperson of the Regional Development Advisory Committee from the date of this Order to 30 June 2020.

The terms and conditions of the appointment(s) are contained in the attached Schedule.

Dated 26 July 2016

Responsible Minister: HON. JAALA PULFORD, MP Minister for Regional Development

> ANDREW ROBINSON Clerk of the Executive Council

Regional Development Victoria Act 2002

APPOINTMENTS OF EIGHT MEMBERS AND A CHAIR TO THE REGIONAL DEVELOPMENT ADVISORY COMMITTEE SCHEDULE TO THE ORDER IN COUNCIL

1. Appointment Arrangements

The appointments are on a part-time basis

2. Period of Appointment

The appointments are from the date of this Order to 30 June 2020 for Mr George Fong, Ms Irene Grant, Mr David Jochinke, Ms Emily Lee-Ack, Mr Nigel McGuckian, Ms Maree McPherson, Ms Winifred Scott and Ms Kylie Warne as members and Mr David McKenzie as a chairperson.

3. Duties and responsibilities of the position

The functions of the Regional Development Advisory Committee (RDAC) are set out in section 12 of the **Regional Development Victoria Act 2002** (the Act).

4. Termination Arrangements

In accordance with section 13(4) of the Act, a member of the RDAC may resign at any time by writing to the Minister.

In accordance with section 13(5) of the Act, the Governor in Council may remove any member of the RDAC from office.

5. Payment Provisions

In accordance with section 13 (3) of the Act, remuneration is fixed by the Governor in Council on the recommendation of the Minister.

Remuneration is currently fixed at \$18,000 per annum for the chairperson and \$11,000 per annum for eligible members.

6. Superannuation Obligations

Superannuation contributions will be paid out in accordance with the Commonwealth Superannuation Guarantee (Administration) Act 1992.

7. Travel and Personal Expenses arrangements

Reasonable expenses incurred in conducting the work of the RDAC will be reimbursed.

8. Leave Arrangements Not applicable.

9. Prior Service

Not applicable.

This page was left blank intentionally

PRICING FOR SPECIAL GAZETTE, PERIODICAL GAZETTE AND VICTORIAN LEGISLATION

Retail price varies according to the number of pages in each Victoria Government Special Gazette, Victoria Government Periodical Gazette and Victorian legislation. The table below sets out the prices that apply.

Price Code	No. of Pages (Including cover and blank pages)	Price*
А	1–16	\$4.00
В	17–32	\$6.00
С	33–48	\$8.20
D	49–96	\$12.90
Е	97–144	\$16.60
F	145–192	\$19.70
G	193–240	\$22.70
Н	241–288	\$24.10
Ι	289–352	\$27.20
J	353-416	\$31.70
К	417–480	\$36.20
L	481–544	\$42.20
М	545-608	\$48.25
N	609–672	\$53.35
0	673–736	\$60.30
Р	737–820	\$66.45
#Q	821-886	\$72.25
#R	887–950	\$77.05
#S	951–1016	\$82.30
#T	1017–1080	\$87.40
#U	1081–1146	\$92.65
#V	1147–1210	\$98.10
#W	1211–1276	\$103.20
#X	1277–1340	\$108.80
#Y	1341–1406	\$113.70

Price Code	No. of Pages (Including cover and blank pages)	Price*
#Z	1407–1470	\$119.05
#ZA	1471–1536	\$124.70
#ZB	1537–1610	\$129.45
#ZC	1611–1666	\$134.90
#ZD	1667–1730	\$140.00
#ZE	1731–1796	\$145.65
#ZF	1797–1860	\$150.90
#ZG	1861–1926	\$155.85
#ZH	1927–1990	\$161.50
#ZI	1991–2056	\$166.60

* All prices include GST

Printed as two volumes

bluestar # PRINT

The *Victoria Government Gazette* is published by Blue Star Print with the authority of the Government Printer for the State of Victoria

© State of Victoria 2016

This publication is copyright. No part may be reproduced by any process except in accordance with the provisions of the Copyright Act.

Address all enquiries to the Government Printer for the State of Victoria Level 2, 1 Macarthur Street Melbourne 3002 Victoria Australia

How To Order

	Retail & Mail Sales	Victoria Government Gazette Level 5, 460 Bourke Street Melbourne 3000
		PO Box 1957 Melbourne 3001
		DX 106 Melbourne
	Telephone	(03) 8523 4601
FAX	Fax	(03) 9600 0478
	email	gazette@bluestargroup.com.au

Recommended Retail Price \$2.10 (includes GST)