

Victoria Government Gazette

By Authority of Victorian Government Printer

No. G 43 Thursday 26 October 2017

www.gazette.vic.gov.au

TABL	E OF P	PROVISIONS	
Private Advertisements		Penelope Swales	2300
Estates of Deceased Persons		Peter Gardiner	2300
A. B. Natoli Pty	2296	Pietrzak Solicitors	2300
AUT Legal Services Pty Ltd	2296	Pointon Partners Pty Ltd	2300
Aitken Partners Pty Ltd	2296	Roberts Beckwith Partners	2301
Anthony Goldsmith & Associates	2296	Russell Kennedy	2301
Aughtersons	2296	Septimus Jones & Lee	2301
Basile & Co. Pty Ltd	2296	Sladen Legal	2301
Callea Pearce Lawyers	2297	Tivey & Holland	2301
Daniel Lawyers & Associates	2297	Tragear & Harris Lawyers	2301
David Ryan & Associates	2297	Warren Woolcock	2301
De Marco Lawyers	2297	Williams & Lay Lawyers	2302
Equity Trustees Wealth Services Ltd	2297	Sales by the Sheriff	
Estate Lawyers Melbourne	2298	Colin Leslie Mitchell and	
Garden & Green Lawyers	2298	Carmen Ann Mitchell	2302
Hall & Wilcox Lawyers	2299		2302
Hicks Oakley Chessell Williams	2299	Government and Outer Budget Sector	2303
Hunt & Hunt	2299	Agencies Notices	2303
Estate of Jo-Anne Carson	2299	Obtainables	2350
MST Lawyers	2299		
Marsh & Maher Richmond Bennison			
Momentum Wealth Management	2300		
Moores	2300		

Advertisers Please Note

As from 26 October 2017

The last Special Gazette was No. 364 dated 25 October 2017. The last Periodical Gazette was No. 1 dated 17 May 2017.

How To Submit Copy

- See our webpage www.gazette.vic.gov.au
- or contact our office on 8523 4601 between 8.30 am and 5.30 pm Monday to Friday

PUBLICATION OF THE VICTORIA GOVERNMENT GAZETTE (General) MELBOURNE CUP HOLIDAY WEEK 2017

Please Note New Deadlines for General Gazette G45/17:

The Victoria Government Gazette (General) for Melbourne Cup week (G45/17) will be published on **Thursday 9 November 2017**.

Copy deadlines:

Private Advertisements

9.30 am on Friday 3 November 2017

Government and Outer

Budget Sector Agencies Notices

9.30 am on Friday 3 November 2017

Office Hours:

The Victoria Government Gazette Office is open during normal office hours over the holiday period, i.e. 8.30 am to 5.30 pm Monday to Friday, excluding public holidays.

Where urgent gazettal is required after hours, arrangements should be made with the Government Gazette Officer on 0419 327 321.

JENNY NOAKES Government Gazette Officer

PRIVATE ADVERTISEMENTS

Re: PAUL ROBERT HOGAN, late of 7/611 Park Street, Brunswick, Victoria, retired, deceased.

Creditors, next-of-kin and others having claims in respect of the estate of the deceased, who died on 9 April 2017, are required by the trustee, Angelo James Natoli, to send particulars to the trustees, care of the undermentioned solicitors, by a date not later than two months from the publication hereof, after which date the trustees may convey or distribute the assets, having regard only to the claims of which they have notice.

A. B. NATOLI PTY, solicitors, 24 Cotham Road, Kew 3101.

ADAM JOSEPH FINNIGAN, late of 59 Northernhay Street, Reservoir, Victoria, operations manager, deceased.

Creditors, next-of-kin and others having claims in respect of the estate of the deceased, who died on 30 January 2017, are required to send particulars of their claims to the administrator, Niqui Alexandara Finnigan, care of the undermentioned solicitors, by 31 December 2017, after which date she may convey or distribute the assets, having regard only to the claims of which she then has notice.

AUT LEGAL SERVICES PTY LTD.

7/189 Flinders Lane, Melbourne, Victoria 3000.

Re: GARY ROBERT HANCOCK, late of 26 Hayfield Road, Mount Waverley, Victoria, deceased.

Creditors, next-of-kin and others having claims in respect of the estate of the abovenamed deceased, who died on 22 April 2015, are required by the trustee, Equity Trustees Limited, ABN 46 004 031 298, to send particulars to their claims, care of the undermentioned solicitors, by 28 December 2017, after which date the trustee may convey or distribute the assets, having regard only to the claims of which the trustee then has notice.

AITKEN PARTNERS PTY LTD, solicitors, Level 28, 140 William Street, Melbourne 3000. Re: SHIRLEY LYNETTE BRITTEN, late of Iris Manor, Room 25, 264 High Street, Ashburton, Victoria 3147, deceased.

Creditors, next-of-kin and others having claims in respect of the estate of the deceased, who died on 15 September 2017, are required by the executor of the estate, Clive Kenneth Britten, to send particulars to him, care of the undermentioned solicitors, by 16 April 2018, after which date the executor of the estate may convey or distribute the assets, having regard only to the claims of which he then has notice.

ANTHONY GOLDSMITH & ASSOCIATES, Level 1, 164 High Street, Ashburton, Victoria 3147.

GORDON JONES RAYSON, late of 502–514 Burwood Highway, Vermont South, Victoria, deceased.

Creditors, next-of-kin and others having claims in respect of the estate of the deceased, who died on 1 July 2017, are required by the personal representative, Deborah Decru, to send particulars to her, care of the undermentioned solicitors, by 26 December 2017, after which date the personal representative may convey or distribute the assets, having regard only to the claims of which she then has notice.

AUGHTERSONS, lawyers, 267 Maroondah Highway, Ringwood 3134.

Estate FRANKLIN CROSS, late of Unit 3/83 Wellington Street, Kerang, deceased.

Creditors, next-of-kin and others having claims in respect of the abovenamed deceased, who died on 2 July 2017, are required by the executors, Chery Maree Lindsay and Beverley Lynette Cottell, to send particulars of such claims to them, in care of the undermentioned solicitors, within two months from the date of publication of this notice, after which date they will distribute the assets, having regard only to the claims of which they then have notice.

Dated 16 October 2017

BASILE & CO. PTY LTD,

legal practitioners, consultants and conveyancers (Victoria and NSW), 46 Wellington Street, Kerang, Victoria 3579. RB:GR:17439

Re: Estate of ELSA MARIA LUCCHIARI.

Creditors, next-of-kin and others having claims in respect of the estate of ELSA MARIA LUCCHIARI, late of 3 Thrice Lane, Kurunjang, Victoria, home duties, who died 8 February 2017, are to send particulars of their claim to the administrator, care of the undermentioned legal practitioners, by 26 December 2017, after which the administrator will distribute the assets, having regard only to the claims of which they then have notice.

Dated 26 October 2017
CALLEA PEARCE LAWYERS,
legal practitioners,
262 High Street, Melton, Victoria 3337.

Re: ANDREW CAMILLERI, late of 154 Main Street, Thomastown, Victoria 3074.

Creditors, next-of-kin and others having claims in respect of the estate of the deceased, who died on 8 September 2016, are required by the executor, Christian Camilleri, to send particulars of their claim to him, care of the undermentioned solicitors, by 26 December 2017, after which date the executor may convey or distribute the assets, having regard only to the claims of which he may then have notice.

DANIEL LAWYERS & ASSOCIATES, Level 1, 40 Droop Street, Footscray 3011.

Re: ANNA McLEOD, late of 57 Intervale Drive, Avondale Heights, Victoria 3034.

Creditors, next-of-kin and others having claims in respect of the estate of the deceased, who died on 25 June 2017, are required by the executors, Debra Ann Coates (in the Will 'Debra Ann McLeod') and Andrew Ronald McLeod, to send particulars of their claim to them, care of the undermentioned solicitors, by 26 December 2017, after which date the executors may convey or distribute the assets, having regard only to the claims of which they may then have notice.

DANIEL LAWYERS & ASSOCIATES, Level 1, 40 Droop Street, Footscray 3011.

GERARD WILLIAM NOONAN, late of 404D Drummond Street North, Ballarat, Victoria 3350, salesman, deceased.

Creditors, next-of-kin and others having claims in respect of the Will/estate of the abovenamed, who died on 25 June 2017, are required by the executor, Kerrin Joseph Hayes, care of 152 Timor Street, Warrnambool, Victoria 3280, to send particulars of their claims to him by 15 January 2018, after which date the executor may convey or distribute the assets and distribute the estate, having regard only to the claims of which he then has notice. Probate was granted in Victoria on 15 September 2017.

DAVID RYAN & ASSOCIATES, lawyers, DA & JM Legal Pty Ltd, 152 Timor Street, Warrnambool, Victoria 3280.

Re: MARGARET LYNNETTE BROOKS, late of 1 Cupar Place, Greenvale, business owner, deceased.

Creditors, next-of-kin and others having claims in respect of the estate of the deceased, who died on 17 July 2017, are required by the trustee, Joseph De Marco, to send particulars to the trustee, care of the undermentioned solicitors, within 60 days from the publication hereof, after which date the trustee may convey or distribute the assets, having regard only to the claims of which the trustee has notice.

DE MARCO LAWYERS, 794A Pascoe Vale Road, Glenroy 3046.

NOTICE OF CLAIMANTS UNDER TRUSTEE ACT 1958

(SECTION 33 NOTICE)

Notice to Claimants

WARRICK JAMES LUKE, late of 24 Bettina Street, East Burwood, Victoria, bank manager, deceased.

Creditors, next-of-kin and others having claims in respect of the estate of the deceased, who died on 23 February 2017, are required by the trustee, Equity Trustees Wealth Services Limited of 1/575 Bourke Street, Melbourne, Victoria, to send particulars to the trustee by 26 December 2017, after which date the trustee may convey or distribute the assets, having regard only to the claims of which the trustee has notice.

EQUITY TRUSTEES WEALTH SERVICES LTD,

1/575 Bourke Street, Melbourne, Victoria 3000.

Re: STOIANA STREBINOS, late of 37 Menzies Parade, Lalor, Victoria.

Creditors, next-of-kin and others having claims in respect of the estate of the deceased, who died on 25 June 2017, are required to send particulars of their claims to the administrator, care of Mezzanine Floor, 411 Collins Street, Melbourne, Victoria 3000, by 25 December 2017, after which date the administrator may convey or distribute the assets, having regard only to the claims of which they may then have notice.

ESTATE LAWYERS MELBOURNE, Mezzanine Floor, 411 Collins Street, Melbourne 3000.

DONNA ELIZABETH GAMMOND, late of Swan Hill, Victoria, deceased.

Creditors, next-of-kin and others having claims in respect of the estate of the deceased, who died on 5 December 2016, are required by Alan Phillip Gammond, the executor of the Will of the deceased, to send particulars of their claims to him, care of the undermentioned solicitor, within 60 days from the date of publication of this notice, after which date the executor may convey or distribute the assets, having regard only to the claims of which he then has notice.

GARDEN & GREEN LAWYERS, 4 McCallum Street, Swan Hill, Victoria 3585.

MARGARET MacDONALD, late of Swan Hill, Victoria, deceased.

Creditors, next-of-kin and others having claims in respect of the estate of the deceased, who died on 17 June 2017, are required by Mary Isabella MacDonald, the executor of the Will of the deceased, to send particulars of their claims to her, care of the undermentioned solicitor, within 60 days from the date of publication of this notice, after which date the executor may convey or distribute the assets, having regard only to the claims of which she then has notice. GARDEN & GREEN LAWYERS.

4 McCallum Street, Swan Hill, Victoria 3585.

DOROTHY JEAN O'BREE, late of Swan Hill, deceased.

Creditors, next-of-kin and others having claims in respect of the estate of the deceased, who died on 2 June 2017, are required by Janice

Jean Warne and Marie Therese Macumber, the executors of the Will of the deceased, to send particulars of their claims to them, care of the undermentioned solicitor, within 60 days from the publication of this notice, after which date the executors may convey or distribute the assets, having regard only to the claims of which they then have notice.

GARDEN & GREEN LAWYERS, 4 McCallum Street, Swan Hill, Victoria 3585.

BETTY ELAINE PURTON, late of Swan Hill, Victoria, deceased.

Creditors, next-of-kin and others having claims in respect of the estate of the deceased, who died on 11 October 2016, are required by Phillip James Purton and Noel Leslie Purton, the executors of the Will of the deceased, to send particulars of their claims to them, care of the undermentioned solicitor, within 60 days from the date of publication of this notice, after which date the executors may convey or distribute the assets, having regard only to the claims of which they then have notice.

GARDEN & GREEN LAWYERS, 4 McCallum Street, Swan Hill, Victoria 3585.

NORMAN JACK SHEPHEARD, late of Lascelles, Victoria, deceased.

Creditors, next-of-kin and others having claims in respect of the estate of the deceased, who died on 29 March 2017, are required by Emma Louise Munz, the executor of the Will of the deceased, to send particulars of their claims to her, care of the undermentioned solicitor, within 60 days from the date of publication of this notice, after which date the executor may convey or distribute the assets, having regard only to the claims of which she then has notice.

GARDEN & GREEN LAWYERS, 4 McCallum Street, Swan Hill, Victoria 3585.

ELIZABETH MABEL SMITH, late of Nyah, Victoria, deceased.

Creditors, next-of-kin and others having claims in respect of the estate of the deceased, who died on 12 January 2017, are required by Alexander Douglas Smith, the executor of the

Will of the deceased, to send particulars of their claims to him, care of the undermentioned solicitor, within 60 days from the date of publication of this notice, after which date the executor may convey or distribute the assets, having regard only to the claims of which he then has notice.

GARDEN & GREEN LAWYERS, 4 McCallum Street, Swan Hill, Victoria 3585.

Re: JOSEPH GALEA, also known as Guzzeppi and Giuseppe, deceased, late of 43 York Street, Richmond, Victoria, who died on 16 January 2017.

Would anyone holding or knowing the whereabouts of a Will of the abovenamed deceased, please contact William Moore of Hall & Wilcox Lawyers, Level 11, Rialto South Tower, 525 Collins Street, Melbourne 3000. T: 03 9603 3433.

Estate PATRICIA WILLIS JAFFE.

Creditors, next-of-kin and others having claims against the estate of PATRICIA WILLIS JAFFE, late of Hesse Rural Health, 8 Gosney Street, Winchelsea, Victoria, retired marriage guidance counsellor, who died on 25 November 2016, are requested to send particulars of their claims to the executors, care of the undermentioned solicitors, by Friday 29 December 2017, after which date they will distribute the assets, having regard only to the claims of which they then have notice.

HICKS OAKLEY CHESSELL WILLIAMS, PO Box 16067, Collins Street West, Victoria 8007.

Trustee Act 1958 SECTION 33 NOTICE

Notice to Claimants

CECILIA MARGARET ROBESON, late of Scotsman Creek Aged Care, 450 Waverley Road, Mount Waverley, Victoria, widow, deceased.

Creditors, next-of-kin and others having claims in respect of the estate of the deceased, who died on 21 December 2016, are required by Equity Trustees Limited of Level 1, 575 Bourke Street, Melbourne, Victoria, the executor of the

estate of the deceased, to send particulars of their claims by 27 December 2017, after which date the executor may convey or distribute the assets, having regard only to the claims of which it then has notice.

HUNT & HUNT, lawyers, Level 5, 114 William Street, Melbourne, Victoria 3000. Ref: 9618937

Re: Estate of JO-ANNE PATRICIA CARSON.

Creditors, next-of-kin and others having claims in respect of the estate of JO-ANNE PATRICIA CARSON, late of 59 Bamfield Road, Heidelberg Heights, critical care nurse, deceased, who died on 28 June, are requested to send particulars of their claims to the executor, Mark John Bock, to the address below by 15 December 2017, after which date the executor may convey or distribute the assets, having regard only to the claims of which he has notice.

ESTATE OF JO-ANNE CARSON, PO Box 183, Heidelberg, Victoria 3084.

Re: MARNEY JOY MOSMAN, deceased.

Creditors, next-of-kin and others having claims in respect of the estate of the deceased, who died on 12 August 2017, are required by the trustee, Paul John Watkins, to send particulars to their solicitors, at the address below, by 26 December 2017, after which date the trustee may convey or distribute the assets, having regard only to the claims of which the trustee has notice.

MST LAWYERS, 315 Ferntree Gully Road, Mount Waverley 3149.

LOIS MARJORIE McLENNAN, late of Unit 3, 35 Anderson Road, Hawthorn East, Victoria, home duties, deceased.

Creditors, next-of-kin and others having claims in respect of the estate of the abovenamed deceased, who died on 31 March 2017, are required by the executors, Louise Brakenridge (formerly Keri Louise Brakenridge) and Maree Muir, to send particulars to them, care of Marsh & Maher Richmond Bennison of Level 2,

100 Wellington Parade, East Melbourne, by 26 December 2017 after which date the executors intend to convey or distribute the assets of the estate, having regard only to the claims of which the executors may have notice.

MARSH & MAHER RICHMOND BENNISON, solicitors, Level 2, 100 Wellington Parade, East Melbourne 3002.

Re: DIANE LESLEY BALDWIN, Melbourne, Victoria.

Late of 50 Tamarisk Avenue, Glen Waverley, Victoria 3150, retired, deceased.

Creditors, next-of-kin and others having claims in respect of the estate of the deceased, who died on 31 January 2017, are required by the executor, Adam James Lecki, to send particulars to him by 18 December 2017, after which date the executor may convey or distribute the assets, having regard only to the claims of which he then has notice.

MOMENTUM WEALTH MANAGEMENT, 4/410 Burwood Highway, Wantirna 3152.

Re: BRIAN CHARLES JONES, deceased.

Creditors, next-of-kin and others having claims in respect of the estate of the deceased, who died on 9 January 2017, are required by the legal personal representatives, Rhonda Louise Ferguson, Lindy Share and Aubrey Albert Cherry, to send particulars to the legal personal representatives, care of Moores, Level 1, 5 Burwood Road, Hawthorn, Victoria, by 27 December 2017, after which date the legal personal representatives may convey or distribute the assets, having regard only to the claims of which the legal personal representatives have notice.

MOORES.

Level 1, 5 Burwood Road, Hawthorn, Victoria 3122.

STEPHEN SWALES, late of 10 Wong Hee Road, Emerald, Victoria.

Creditors, next-of-kin and others having claims in respect of the estate of the deceased, who died 1 August 2017 at Box Hill Hospital in the State of Victoria, are required by the

personal representative, Penelope Swales, contactable at PO Box 136, Emerald, Victoria, to send particulars to her by 16 December 2017, after which date the personal representative may convey or distribute the assets, having regard only to the claims of which she then has notice.

Dated 16 October 2017

Creditors, next-of-kin and others having claims against the estate of PATRICIA ELEANOR HARRIS, late of 37–39 Yarra Street, Warrandyte, in the State of Victoria, retired, deceased, who died on 11 April 2017, are required to send particulars of the claims to the executor, Kerryn Patricia Harris, care of the undermentioned solicitor, by 1 January 2018, after which date she will distribute the estate of the deceased, having regard only to the claims of which she then has notice.

PETER GARDINER, solicitor, Office 1, 2 Colin Avenue, Warrandyte 3113.

Creditors, next-of-kin and others having claims in respect of the estate of ROZALIA SAL, also known as Rozalia Kakucska, deceased, late of 3 Meredith Street, Malvern, Victoria, pensioner, deceased, who died on 29 September 2017, are required to send particulars of such claims to the executor, care of the undermentioned solicitors, by 5 January 2018, after which date the executor will convey or distribute the assets, having regard only to the claims of which the executor then has notice.

PIETRZAK SOLICITORS, 832 High Street, Kew East, Victoria 3102.

ALAN MICHAEL, late of 684 Orrong Road, Toorak, Victoria.

Creditors, next-of-kin and others having claims in respect of the estate of the deceased, who died on 16 July 2016, are required by the executors, Peter Michael and Nicholas Brand, care of the undermentioned solicitors, to send particulars of their claim to the executors within two months from the date of this publication, after which date the executors may convey or distribute the assets, having regard only to the claims of which they then have notice.

POINTON PARTNERS PTY LTD, Level 14, 565 Bourke Street, Melbourne 3000. Re: KENNETH JOHN SLOCOMBE, deceased.

Creditors, next-of-kin and others having claims in respect of the estate of the deceased, who died on 11 October 2016, are required by the trustee, Brenda Jean Tatham, to send particulars of such claims to her, in care of the below mentioned lawyers, by 27 December 2017, after which date the trustee may convey or distribute the assets, having regard only to the claims of which she then has notice.

ROBERTS BECKWITH PARTNERS, 16 Blamey Place, Mornington, Victoria 3931.

Re: PETER STUART ISAACSON, 1 Highgate Hill, Toorak 3142, retired.

Creditors, next-of-kin and others having claims in respect of the estate of the deceased, who died on 7 April 2017, are required by the trustees, Ronald George Pitcher and Ian Fraser Bult, to send particulars to the trustees, care of the solicitors named below, by 25 December 2017, after which date the trustees may convey or distribute the assets, having regard only to the claims of which the trustees have notice.

RUSSELL KENNEDY, solicitors, Level 12, 469 La Trobe Street, Melbourne 3000.

Re: PETER ANTAL-JAKAB, deceased.

Creditors, next-of-kin and others having claims in respect of the estate of the deceased, who died on 27 November 2016, are required by Ilona Antal-Jakab, the trustee of the estate of the deceased, to send particulars of their claims to her, care of the undermentioned solicitors, by 29 December 2017, after which date the trustee may convey or distribute the assets, having regard only to the claims of which the trustee has notice.

SEPTIMUS JONES & LEE, solicitors, Level 5/99 William Street, Melbourne 3000.

KATHLEEN MARGARET MULRANEY, late of Trentham Nursing Home, Trentham, Victoria, private hospital owner, deceased.

Creditors, next-of-kin and others having claims in respect of the estate of the deceased, who died on 9 June 2014, are required by

the trustee of the deceased's estate to send particulars to him, care of the undermentioned lawyers, by 26 December 2017, after which date the trustee may convey or distribute the assets, having regard only to the claims of which he then has notice.

SLADEN LEGAL, Level 5, 707 Collins Street, Melbourne 3008.

JAMES PATRICK POLLAND, late of 27 Albert Street, Ararat, farmer, deceased.

Creditors, next-of-kin and others having claims in respect of the estate of the deceased, who died on 30 May 2017, are required by the executor, Jillian Ruth Tivey, care of the undermentioned solicitors, to send particulars to her by 18 December 2017, after which date the executor may convey or distribute the assets, having regard only to the claims of which she then has notice.

TIVEY & HOLLAND, solicitors, 97 Barkly Street, Ararat 3377.

Re HILDA BONELLO, late of 617 Lower Dandenong Road, Dingley, Victoria 3193, home duties, deceased.

Creditors, next-of-kin and others having claims in respect of the estate of the deceased, who died on 20 September 2017, are required by the executors, Margaret O'Reilly and Christopher O'Reilly, to send particulars to them, care of the undermentioned solicitors, by 29 December 2017, after which date the executors may convey and distribute the assets, having regard only to the claims of which they then have notice.

TRAGEAR & HARRIS LAWYERS, 1/23 Melrose Street, Sandringham 3191.

Re: Estate of NORMAN RICHARD HING, late of 11 Russell Street, East Hawthorn, Victoria 3123, oral and maxillofacial surgeon, deceased.

Creditors, next-of-kin and others having claims in respect of the estate of the deceased, who died on 6 July 2010, are required by the executors, Kelly Nichole Hing and Graham Wright, to send particulars to them, care of the undermentioned solicitor, by 12 January 2018,

after which date they may convey or distribute the assets, having regard only to the claims of which they then have notice.

WARREN WOOLCOCK, barrister and solicitor, 1582 High Street, Glen Iris, Victoria 3146. email: wwoolcock@mira.net

LINDSAY ROY JARVIS, late of 475 Swansea Road, Lilydale, Victoria 3140, policeman, deceased.

Creditors, next-of-kin and others having claims in respect of the Will/estate of the abovenamed deceased, who died on 5 June 2017, are required by the executors for Grant of Probate, John William Jarvis and Sandra Maggs, care of 13 Castella Street, Lilydale, Victoria 3140, to send particulars of their claims to them by 20 February 2018, after which date the executors may convey or distribute the assets, having regard only to the claims of which they receive notice. Probate was granted in Victoria on 20 September 2017.

Dated 16 October 2017
WILLIAMS & LAY LAWYERS,
13 Castella Street, Lilydale, Victoria 3140.
PO Box 125, Lilydale, Victoria 3140.
Ph: 03 9737 6100.

ADVERTISEMENT OF AUCTION BY THE SHERIFF

On Wednesday 29 November 2017 at 1.30 pm in the afternoon, at Level 6, 446 Collins Street, Melbourne (unless process be stayed or satisfied).

All the estate and interest (if any) of Colin Leslie Mitchell of 290 Tynong North Road, Tynong North, joint proprietor with Carmen Ann Mitchell of an estate in fee simple in the land described on Certificate of Title Volume 10792 Folio 931, upon which is erected a house and known as 14 Sheoak Court, Pakenham, will be auctioned by the Sheriff.

Registered Mortgage (Dealing Number AG707587Y), Registered Caveat (Dealing Number AM789066P), Registered Caveat (Dealing Number AM990505R), Registered Caveat (Dealing Number AN061920C), Covenant AC883920N, Agreement Section 173 Planning and Environment Act 1987

S992409C and Agreement Section 173 **Planning and Environment Act 1987** S992410C affect the said estate and interest. The Sheriff is unable to provide access to this property.

Terms: 10% deposit on the fall of the hammer. Balance within 14 days unless as stated in particulars of sale in contract of sale. Payment is by cheque only.

Please visit Sheriff's Office Real Estate Section website at www.justice.vic.gov.au/ sheriffrealestate for an information sheet on Sheriff's Auctions, a contract of sale and any other enquiries.

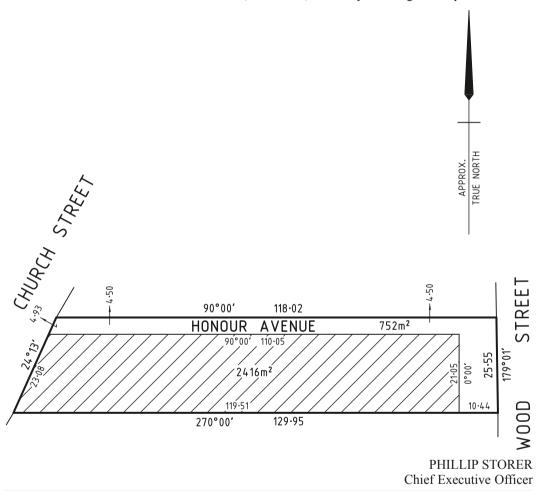
SHERIFF

GOVERNMENT AND OUTER BUDGET SECTOR AGENCIES NOTICES

BOROONDARA CITY COUNCIL

Road Discontinuance

Pursuant to section 206 and Schedule 10, Clause 3 of the **Local Government Act 1989**, the Boroondara City Council at its meeting held on 24 July 2017 resolved to discontinue part the Government Road known as Honour Avenue, Hawthorn, shown by hatching on the plan below.

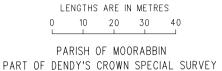


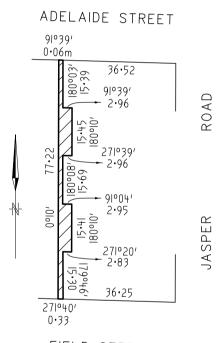
GLEN EIRA CITY COUNCIL

Road Discontinuance

Pursuant to section 206 and Schedule 10, Clause 3 of the **Local Government Act 1989**, the Glen Eira City Council has resolved to discontinue the road adjoining 237 to 243 Jasper Road, 10 and 12 Adelaide Street and 37 Field Street, McKinnon, shown by hatching on the plan below, and to sell the land from the road by private treaty to the abutting property owners.

The road is to be sold subject to the right, power or interest held by South East Water in the road in connection with any sewers, drains or pipes under the control of that authority in or near the road.





FIELD STREET

REBECCA McKENZIE Chief Executive Officer

GREATER SHEPPARTON CITY COUNCIL

Road Discontinuance

Pursuant to section 206 and Clause 3 of Schedule 10 of the **Local Government Act 1989**, the Greater Shepparton City Council, at its meeting on 17 October 2017, formed the opinion that the part of the court bowl abutting Lot 30 Marlboro Drive, Kialla, as shown hatched on the plan below, is not required for public use as a road, due to realignment of Kerang Avenue, and resolved to discontinue the road status.

Upon closure, the portion of court bowl will be transferred to the adjoining property owner and consolidated with Lot 30 Marlboro Drive, Kialla, being Certificate of Title Volume 11414 Folio 182 to form part of the proposed residential subdivision.



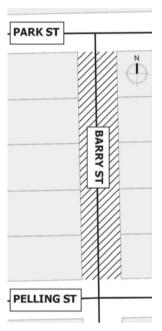
PETER ANDREW HARRIOTT Chief Executive Officer



ROAD DISCONTINUANCE

Pursuant to section 206 and Schedule 10, Clause 3 of the **Local Government Act 1989**, the Moira Shire Council, at its ordinary meeting held on 27 September 2017, resolved to discontinue the part of Barry Street, Nathalia, shown hatched on the diagram below.

The Council intends to transfer the land to the Crown.

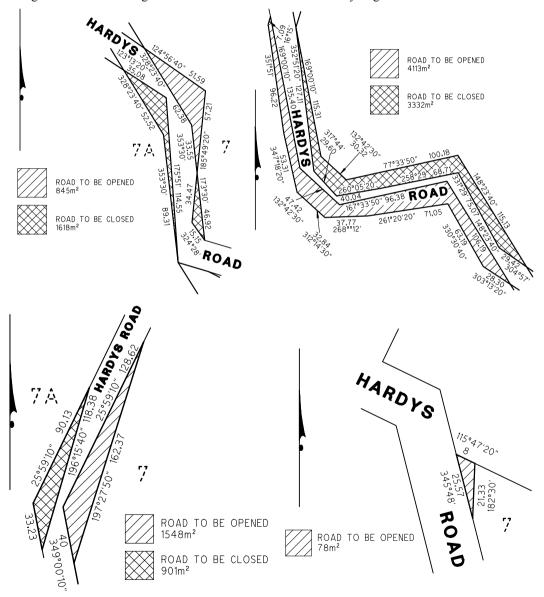


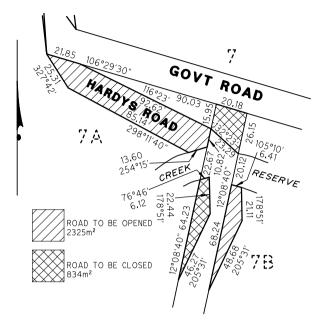
MARK HENDERSON Chief Executive Officer

TOWONG SHIRE COUNCIL

Proposed Road Deviation Hardys Road, Tallangatta

At its meeting on 1 August 2017, Council resolved, pursuant to Schedule 10 Clause 2 of the **Local Government Act 1989**, to deviate the sections of Hardys Road which are contained in Crown Allotments 7A and 7B, Parish of Beethang, and Lot G PS433373T, TSH Tallangatta, Parish of Beethang, as shown cross-hatched on the plan below, onto the land shown hatched on the plan, being parts of Crown Allotment 7, 7A and 7B Parish of Beethang and to transfer the closed road to the adjoining owners in exchange for the land onto which the road is deviated. This deviation is being undertaken on the grounds that the road does not currently align with the road reserve.





JULIANA PHELPS Chief Executive Officer

TOWONG SHIRE COUNCIL

Proposed Amendment of Road Management Plan

In accordance with the provisions of section 54 of the **Road Management Act 2004** and Division 2 of the Road Management (General) Regulations 2016, Towong Shire Council gives notice that it has conducted a review of its Road Management Plan (RMP) and it intends to amend its RMP. The purpose and general purport of the amendment is to: clarify its Road Management System in respect of Council's duty to inspect, maintain and repair public roads for which it is responsible; to maintain a sustainable inspection and maintenance program by aligning its levels of service with available resources; and ensure that the standards of inspection, maintenance and repair of its public roads are efficient and appropriate for use by its community. The proposed amendments will affect all roads and footpaths to which Council's RMP applies. A copy of the RMP and a report of the proposed amendments can be inspected at Council's Municipal Offices or at www.towong.vic.gov.au

Council published a public notice on 16 March 2017 of its intent to review the RMP and invited submissions for a 28 day period. No submissions were received and Council has amended the RMP. Any person who is aggrieved by the proposed amendments may make a submission to Council. Submissions should be addressed to the Chief Executive Officer, Towong Shire Council, PO Box 55, Tallangatta 3700. Any person wishing to be heard or represented in support of their submission must clearly specify this in their submission. Council will consider and hear any submissions on Tuesday 5 December 2017.

Submissions close 5.00 pm Monday 20 November 2017.

JULIANA PHELPS Chief Executive Officer

MANSFIELD SHIRE COUNCIL.

Notice of Intention to Make a Local Law

Notice is hereby given that, pursuant to section 119 of the **Local Government Act 1989** (the 'Act'), at a meeting of Mansfield Shire Council held 17 October 2017, Council resolved to give notice of its intention to make a local law entitled the Mansfield Shire Council Amenity, Environment and Community Protection Local Law No. 1 of the year 2017.

If made, the purpose of the proposed Local Law No. 1 will be to:

- 2.1.1 Provide for the peace, order and good government of the municipal district;
- 2.1.2 Create a safe, healthy and enjoyable environment for people who reside, work, own a business, own property in, or visit the municipal district;
- 2.1.3 Protect and enhance the amenity of the municipal district so that the community can enjoy a high quality of life;
- 2.1.4 Protect Council and community assets and infrastructure from damage and ensure they are maintained in a state that is fit for its intended or likely use;
- 2.1.5 Regulate and manage activities that may be detrimental to:
 - 2.1.5.1 The amenity of the municipal district;
 - 2.1.5.2 The environment of the municipal district;
 - 2.1.5.3 The health and safety of any person; and,
 - 2.1.5.4 The safety of property, infrastructure or assets;
- 2.1.6 Allow for fair and reasonable enjoyment of private land, while preventing annoying and unreasonable conditions or activities which interfere with the reasonable use or enjoyment of any other person;
- 2.1.7 Balance the benefits of conducting business activities on public spaces, such as roads and road reserves, with the broader community's enjoyment and safe use of these areas;
- 2.1.8 Ensure that public health and nuisance issues do not arise from the keeping of animals, while acknowledging that there is a significant amount of farming and animal-keeping activity on properties across the municipal district;
- 2.1.9 Regulate the use of the Resource Recovery Centre to avoid public health, safety and nuisance problems; and,
- 2.1.10 Avoid any nuisance, environmental damage or public health and safety issues through the regulation of activities on building sites.

The general purport of the proposed Local Law, if made, will be to:

- revoke the existing Mansfield Shire Council Community Local Law No 1, revised and adopted by Council on 19 February 2008;
- outline permit considerations for a number of activities including trading in public places, alcohol consumption, camping and caravans on private land, open air burning and livestock on roads are included for a to provide guidance around the issues to be considered when deciding upon an application;
- Part A OVERVIEW: Outline the title, purpose and power to make the Local Law, its
 commencement and end date, revocation of Community Local Law No 1 (revised and adopted
 by Council on 19 February 2008), the application of the Local Law throughout the municipal
 district and definitions for terms used in the Local Law;
- Part B PUBLIC PLACES AND ROADS: Regulate the use of public places and roads including activities such trading, consumption of alcohol including the designation of an alcohol free zone in Mansfield township, access to Council buildings, land and municipal reserves, collection of money and overhanging vegetation;

- Part C COUNCIL INFRASTRUCTURE: Protect Council drainage infrastructure, ensure a
 permit for works within a roads reserve permit is in place prior to building work commencing on
 a site if works are required within the road reserve and ensure all land is provided with suitable
 vehicle access;
- Part D AMENITY and SAFETY: Protect amenity and public safety by regulating activities such as visibility at intersections, condition of private land, camping and caravans on public and private land, open air burning and use of scareguns;
- Part E ANIMALS, BIRDS and LIVESTOCK: Regulate the number of animals that can be kept
 on land, conditions under which animals are kept, controls around noise and smell from animals,
 dog litter and requiring dogs to be on leads, provisions for wandering animals and the grazing
 and movement of livestock on roads:
- Part F WASTE COLLECTION SERVICE: Regulate the use of domestic garbage bins, recycling bins, use of rubbish bins in public places, bulk rubbish containers on private land, depositing of waste at the Resource Recover Centre and scavenging at the Resource Recover Centre;
- Part G BUILDING SITES: Ensure the provision of toilet facilities on building sites, minimise the risk of stormwater pollution, ensure refuse from building sites is adequately stored and disposed of and ensure that the address of building sites are clearly identified;
- Part H ADMINISTRATION: Outline provisions around the issue of permits by Council, information required to be submitted with permit applications, appeal provisions for Council's decision, waiving of permit fees, duration of permits, conditions that may be placed on permits, considerations when assessing permit applications and processes for amending or cancelling permits;
- Part I ENFORCEMENT: Create offences against the Local Law, identify the discretionary
 powers of Authorised Officers and reasonable directions by Authorised Officers, to identify
 the range of enforcement options available to Authorised Officers under the Local Law
 including official warnings, infringement notices, notices to comply, the power to act in urgent
 circumstances, impounding items and appeal mechanisms for requesting a withdrawal of an
 official warning or notice to comply.

A copy of the Proposed Local Law and the accompanying Community Impact Statement may be inspected at or obtained from the Council office at 33 Highett Street, Mansfield, between the hours of $8.30~\mathrm{am}-5.00~\mathrm{pm}$ Monday to Friday. A copy of these documents is also be available for inspection at the Mansfield Library in Collopy Street, Mansfield, and on Council's website, www.mansfield.vic.gov.au

Any person may make a written submission relating to the Proposed Local Law. Written submissions must be received by 5.00 pm on 27 November 2017. All submissions received by this date will be considered in accordance with section 223 of the Act.

Any person may, in their written submission, request to be provided with an opportunity to make a verbal representation, or have someone make the representation on their behalf, in support of their submission before the Special meeting of Council to be held at 10.00 am on 5 December 2017 in the Council Chamber at 33 Highett Street, Mansfield.

Written submissions must be lodged at the above office of the Council or posted to Mansfield Shire Council at Private Bag 1000, Mansfield, Victoria 3724, or emailed to council@mansfield. vic.gov.au and titled 'Section 223 Submission on Proposed Amenity, Environment and Community Protection Local Law No. 1 of the year 2017'.

All enquiries regarding the proposed Local Law should be directed to the Local Laws team on 5775 8555.

ALEX GREEN Chief Executive Officer Mansfield Shire Council

Planning and Environment Act 1987 BOROONDARA PLANNING SCHEME

Notice of the Preparation of an Amendment

Amendment C271

The Boroondara City Council has prepared Amendment C271 to the Boroondara Planning Scheme.

The land affected by the Amendment is located at 40 and 41 Charles Street, Kew.

The Amendment proposes to apply Heritage Overlay (Schedule 705) to two individually significant buildings and five associated trees within defined curtilages.

You may inspect the Amendment, any documents that support the Amendment and the explanatory report about the Amendment, free of charge, at the following locations: during office hours, at the office of the planning authority: City of Boroondara, Planning Counter, Level 1, 8 Inglesby Road, Camberwell, Victoria 3124; and at the Department of Environment, Land, Water and Planning website, www.delwp.vic.gov.au/public-inspection

Any person who may be affected by the Amendment may make a submission to the planning authority about the Amendment. Submissions must be made in writing giving the submitter's name and contact address, clearly stating the grounds on which the Amendment is supported or opposed and indicating what changes (if any) the submitter wishes to make.

Name and contact details of submitters are required for Council to consider submissions and to notify such persons of the opportunity to attend Council meetings and any public hearing held to consider submissions. The closing date for submissions is 27 November 2017. A submission should be lodged online at www.boroondara.vic.gov.au/C271 or be sent to Amendment C271, Strategic Planning Department, City of Boroondara, Private Bag 1, Camberwell, Victoria 3124.

The planning authority must make a copy of every submission available at its office for any person to inspect, free of charge, until two months after the Amendment comes into operation or lapses.

PHILLIP STORER Chief Executive Officer Boroondara City Council

Planning and Environment Act 1987

CASEY PLANNING SCHEME

Notice of the Preparation of an Amendment to a Planning Scheme and Notice of an Application for a Planning Permit Given Under Section 96C of the

Planning and Environment Act 1987

Amendment C228

Planning Permit Application PlnA00384/17

The land affected by the Planning Scheme Amendment covers approximately 285 hectares and is generally bounded by the Princes Freeway and future O'Shea Road alignment to the north, Cardinia Creek to the east, Grices Road to the south and Soldiers Road to the west.

The Amendment proposes to implement the Minta Farm Precinct Structure Plan. The Minta Farm precinct is a residential and employment precinct comprising approximately 2,850 residential lots (to accommodate approximately 8,000 people) and planning for approximately 11,000 jobs.

The application by Stockland Pty Ltd under Permit Application No. PlnA00384/17 is for multi-lot subdivision and creation of an easement or restriction within the Amendment area for 231 residential lots at 2–106 Soldiers Road, Berwick.

You may inspect the Amendment, the Explanatory Report about the Amendment, the application, and any documents that support the Amendment and application, including the proposed permit, free of charge, at the following locations: during office hours, at the office of the planning authority, Victorian Planning Authority (VPA), Level 25, 35 Collins Street, Melbourne, or at any time on the VPA website at https://vpa.vic.gov.au/project/minta-farm/; during office hours, at the Casey City Council offices at the Civic Centre, Magid Drive, Narre Warren; and at any time on the Department of Environment, Land, Water and Planning (DELWP) website at www.delwp.vic.gov.au/public-inspection

Information sessions regarding the Amendment will be held at the Gwendoline Family and Children's Centre at 25 Gwendoline Drive, Berwick, open to the public as follows: Wednesday 1 November 2017 (6.00 pm to 8.00 pm); or Tuesday 14 November 2017 (4.30 pm to 7.00 pm).

Any person who may be affected by the Amendment or by the granting of the permit may make a submission to the planning authority about the Amendment and the application. Submissions must be made in writing giving the submitter's name and contact address, clearly stating the grounds on which the Amendment is supported or opposed and indicating what changes (if any) the submitter wishes to make.

Name and contact details of submitters are required for the VPA to consider submissions and to notify such persons of the opportunity to attend any panel hearing held to consider submissions.

The closing date for submissions is Monday 4 December 2017.

Submissions must be addressed to the Victorian Planning Authority, Level 25, 35 Collins Street, Melbourne, Victoria 3000 or via email to amendments@ypa.vic.gov.au

The planning authority must make a copy of every submission available at its office for any person to inspect, free of charge, until the end of two months after the Amendment comes into operation or lapses.

For more information, visit www.vpa.vic. gov.au or call Brent McLean, Strategic Planning Manager or Steve Barclay, Senior Urban Planner on (03) 9651 9600.

STUART MOSELEY Chief Executive Officer



Planning and Environment Act 1987

GLENELG PLANNING SCHEME

Notice of the Preparation of an Amendment Amendment C89

The Glenelg Shire Council has prepared Amendment C89 to the Glenelg Planning Scheme.

The land affected by the Amendment is located in Bolwarra, Cashmore, Portland, Portland North and Portland West.

The Amendment proposes to implement the recommendations of the 'Portland Heritage Gaps Study (2016)' to include 45 individual heritage places, one group of heritage places, six heritage precincts and one precinct revision to the Heritage Overlay (HO) of the Glenelg Planning Scheme.

You may inspect the Amendment, any documents that support the Amendment and the explanatory report about the Amendment, free of charge, at the following locations: during office hours, at Glenelg Shire Council: Portland Customer Service Centre, 71 Cliff Street, Portland; Casterton Customer Service Centre, 67 Henty Street, Casterton; and Heywood Customer Service Centre, 77 Edgar Street, Heywood; Council's website at: www.glenelg.vic.gov.au/Strategic_Planning_Current_AmendmentsProjects; and Department of Environment, Land, Water and Planning website at: www.delwp.vic.gov.au/public-inspection

Any person who may be affected by the Amendment may make a submission to the planning authority about the Amendment. Submissions must be made in writing giving the submitter's name and contact address, clearly stating the grounds on which the Amendment is supported or opposed and indicating what changes (if any) the submitter wishes to make.

Name and contact details of submitters are required for Council to consider submissions and to notify such persons of the opportunity to attend Council meetings and any public hearing held to consider submissions. The closing date for submissions is 27 November 2017. A submission must be sent to Glenelg Shire Council, PO Box 152, Portland, Victoria 3305 or by email to planning@glenelg.vic.gov.au

The planning authority must make a copy of every submission available at its office for any person to inspect, free of charge, for two months after the Amendment comes into operation or lapses.

Enquiries can be made by contacting the Strategic Planner, Kelly Wynne, on (03) 5522 2547.

MATT BERRY Planning Manager

Planning and Environment Act 1987

KNOX PLANNING SCHEME

Notice of the Preparation of an Amendment Amendment C142

The Knox City Council has prepared Amendment C142 to the Knox Planning Scheme.

The land affected by the Amendment comprises Kingston Links Golf Course located at 14 Corporate Avenue, Rowville (Lot 1 on PS421343), and the adjoining Council Reserves (including Lot Res1 LP 215334, Lot 1 TP887516, Lot Res1 PS325008, Lot Res1 PS331610, Lot Res1 PS421343). The site is situated east-adjacent of the Eastlink Freeway road reserve, north of Wellington Road, south of the Corhanwarrabul Creek, south-west of Stamford Park, and west of adjoining residential development.

The Amendment proposes to rezone the current Kingston Links Golf Course to facilitate a future residential development.

Specifically the Amendment:

- rezones 14 Corporate Avenue, Rowville (Lot 1 on PS421343) from a Special Use Zone – Schedule 1 (SUZ1) to part General Residential Zone – Schedule 1 (GRZ1), part Mixed Use Zone (MUZ), and part Public Park and Recreation Zone (PPRZ)
- rezones adjacent Council Reserves (including Lot Res 1 LP 215334, Lot 1 TP 887516, Lot Res1 PS325008, Lot Res1 PS331610, Lot Res1 PS421343) from SUZ1 to GRZ1
- inserts a new Development Plan Overlay Schedule 13 (DPO13)
- amends Maps 5LSIO and 8LSIO to remove the Land Subject to Inundation Overlay (LSIO) from part of the site
- amends Planning Scheme Maps 5 and 8 to reflect rezoning
- amends Planning Scheme Maps 5DPO and 8DPO
- amends the Schedule to Clause 52.02 to specify requirements under Section 36 the Subdivision Act 1988 relating to the creation of reserves
- amends the Schedule to Clause 61.03 to include a new planning scheme map 8DPO in the Knox Planning Scheme.

You may inspect the Amendment, any documents that support the Amendment and the explanatory report about the Amendment, free of charge, at the following locations: during office hours, at the office of the planning authority, (Knox City Council), Council's Customer Service Building and Planning counter at the Knox Council Civic Centre, 511 Burwood Highway, Wantirna South, weekdays 8.30 am to 5 pm (Tuesdays: 8.30 am to 8 pm); and

the Department of Environment, Land, Water and Planning website, www.delwp.vic.gov.au/public-inspection

Any person who may be affected by the Amendment may make a submission to the planning authority about the Amendment. Submissions must be made in writing giving the submitter's name and contact address, clearly stating the grounds on which the Amendment is supported or opposed and indicating what changes (if any) the submitter wishes to make.

Name and contact details of submitters are required for Council to consider submissions and to notify such persons of the opportunity to attend Council meetings and any public hearing held to consider submissions. The closing date for submissions is 27 November 2017.

A submission must be sent to the Knox City Council by email: psamendments@knox.vic. gov.au or by post (no stamp required), Attention: Knox Amendment C142, City Futures, Knox City Council, Reply Paid 70243, Wantirna South, Victoria 3152.

The planning authority must make a copy of every submission available at its office for any person to inspect, free of charge, for two months after the Amendment comes into operation or lapses.

KNOX CITY COUNCIL



Planning and Environment Act 1987 MANNINGHAM PLANNING SCHEME

Notice of the Preparation of an Amendment

Amendment C104

The Manningham City Council has prepared Amendment C104 to the Manningham Planning Scheme.

The land affected by the Amendment is 619 Doncaster Road, Doncaster, and 20–34 Westfield Drive, Doncaster.

Amendment C104 to the Manningham Planning Scheme proposes to:

 amend the content of the Municipal Strategic Statement at Clause 21.09 (Activity Centres and Commercial Areas);

- amend Schedule 1 to the Activity Centre Zone at Clause 37.08 (ACZ1), and in particular, the provisions relating to Precinct 4: Westfield Doncaster;
- delete Clause 43.03 and Schedule 1 to the Incorporated Plan Overlay at Clause 43.03 (IPO1) and remove the overlay from the land at 619 Doncaster Road and 1 Grosvenor Street, Doncaster, and associated mapping;
- introduce a new Schedule 4 to the Development Plan Overlay at Clause 43.04 (DPO4) and apply it to the land at 619 Doncaster Road, Doncaster, and 20–34 Westfield Drive, Doncaster, and associated mapping. The DPO4 is not proposed to apply to 1 Grosvenor Street, Doncaster, on the basis that this site is no longer in Scentre Group ownership and has been developed as a 10-storey residential apartment-style development;
- introduce the Road Closure Overlay (RXO) at Clause 45.04 into the Manningham Planning Scheme and associated new map 7RXO. RXO is to be applied to the westernmost end of Westfield Drive adjoining the northern boundary of the Westfield site;
- amend Schedule 1 to the Development Contributions Overlay (DCPO1) at Clause 45.06 to clarify the development contributions that would apply in relation to development of the site;
- amend Schedule 1 to the Parking Overlay (PO1) at Clause 45.09 to specify retail (shop) and commercial (office) car parking rates specifically for the Westfield Doncaster site;
- amend the Schedule to Clause 61.03 to delete reference to map 7IPO and to introduce 7RXO; and
- amend the Schedule to Clause 81.01 to remove reference to the Incorporated Document which forms the basis of the IPO1 titled 'Westfield Shoppingtown Doncaster Concept Plan, September 1996'.

A Development Plan has also been submitted for review, as contemplated by DPO4.

You may inspect the Amendment, the Development Plan, any documents that support the Amendment, and the Explanatory Report about the Amendment, free of charge, at the following locations: during office hours, at the office of the planning authority, Manningham

City Council, 699 Doncaster Road, Doncaster; online at www.yoursaymanningham.com.au/ Amendment-C104; at the Doncaster/The Pines/ Bulleen/Warrandyte branch libraries and the Box Hill branch library; and at the Department of Environment, Land, Water and Planning website, www.delwp.vic.gov.au/public-inspection

Any person who may be affected by the Amendment may make a submission to the planning authority. Submissions must be made in writing giving the submitter's name and contact address, clearly stating the grounds on which the Amendment is supported or opposed and indicating what changes (if any) the submitter wishes to make.

Name and contact details of submitters are required for Council to consider submissions and to notify such persons of the opportunity to attend Council meetings and any public hearing held to consider submissions. In accordance with the **Planning and Environment Act 1987**, Council must make available for inspection a copy of any submissions made.

The closing date for submissions is 27 November 2017. A submission must be sent to the Manager City Strategy, Manningham City Council, PO Box 1, Doncaster, Victoria 3108, or submitted online at www.yoursaymanningham. com.au/Amendment-C104

The planning authority must make a copy of every submission available at its office for any person to inspect, free of charge, for two months after the Amendment comes into operation or lapses.

WARWICK WINN Chief Executive Officer

Creditors, next-of-kin and others having claims against the estate of any of the undermentioned deceased persons are required to send particulars of their claims to State Trustees Limited, ABN 68 064 593 148, of 1 McNab Avenue, Footscray, Victoria 3011, the personal representative, on or before 26 December 2017, after which date State Trustees Limited may convey or distribute the assets, having regard only to the claims of which State Trustees Limited then has notice.

KETTYLE, John Maxwell, late of Unit 26, 540 Little Collins Street, Melbourne, Victoria 3000, deceased, who died on 18 August 2017.

McINERNEY, William Vincent, late of Southern Cross Health, 500 Evans Road, Lynbrook, Victoria 3975, retired, deceased, who died on 14 September 2016.

MORVAY, Sophie, also known as Gunvor Morvay, late of Strathdon Community Facility, Jolimont Road, Forest Hill, Victoria 3131, deceased, who died on 15 July 2017.

Dated 17 October 2017

Creditors, next-of-kin and others having claims against the estate of any of the undermentioned deceased persons are required to send particulars of their claims to State Trustees Limited, ABN 68 064 593 148, of 1 McNab Avenue, Footscray, Victoria 3011, the personal representative, on or before 28 December 2017, after which date State Trustees Limited may convey or distribute the assets, having regard only to the claims of which State Trustees Limited then has notice.

MACDONALD, Betty Joan. Creditors, next-of-kin and others having claims in respect of the estate of BETTY JOAN MACDONALD, late of Blue Cross Aged Care Broughtonlea, 9–17 Broughton Road, Surrey Hills, Victoria, deceased, who died on 3 July 2017, are required to send particulars of their claims to State Trustees Limited ABN 68 064 593 148 and Linda Greta Pierce of 1 McNab Avenue, Footscray, Victoria 3011, the executors, after which date State Trustees Limited and Linda Greta Pierce may convey or distribute the assets, having regard to the claims of which State Trustees Limited and Linda Greta Pierce then have notice.

Dated 19 October 2017

Creditors, next-of-kin and others having claims against the estate of any of the undermentioned deceased persons are required to send particulars of their claims to State Trustees Limited, ABN 68 064 593 148, of 1 McNab Avenue, Footscray, Victoria 3011, the personal representative, on or before 29 December 2017, after which date State Trustees Limited may convey or distribute the assets, having regard only to the claims of which State Trustees Limited then has notice.

DEGENARO, Darryl James, late of Aaron Lodge, 36–38 Power Street, Dandenong, Victoria 3175, deceased, who died on 21 August 2017.

GALE, Nell Marguerite, late of Kiverton Park Private Nursing Home, 15–17 Webster Street, Malvern East, Victoria 3145, deceased, who died on 26 June 2017.

GOSS, Michael John, late of Janoak Villa, 25 First Avenue, Strathmore, Victoria 3041, deceased, who died on 14 July 2017.

JOHNSON, Emma Christine, late of Unit 38, 27 Courtney Street, North Melbourne, Victoria 3051, deceased, who died on 9 August 2017.

MEYER, Volker Albert Stefan, late of Unit 112, 500 Flinders Street, Melbourne, Victoria 3000, deceased, who died on 31 July 2017.

WILDNER, Gottfried, late of 10 Holgate Lane, Kensington, Victoria 3031, deceased, who died on 4 May 2017.

Dated 20 October 2017

Creditors, next-of-kin and others having claims against the estate of any of the undermentioned deceased persons are required to send particulars of their claims to State Trustees Limited, ABN 68 064 593 148, of 1 McNab Avenue, Footscray, Victoria 3011, the personal representative, on or before 1 January 2018, after which date State Trustees Limited may convey or distribute the assets, having regard only to the claims of which State Trustees Limited then has notice.

- COLLINS, Joseph Martin, late of Bent Street, Kensington, Victoria 3031, deceased, who died on 12 February 2013.
- GOODING, Rhoda Isabel, late of Regis Blackburn, 40 Central Road, Blackburn, Victoria 3130, pensioner, deceased, who died on 10 July 2017.
- JONES, David John, late of Unit 149, Waterford Valley Lakes, 175 Kelletts Road, Rowville, Victoria 3178, deceased, who died on 4 August 2017.
- PARISI, Antonio, late of 349 High Street, Thomastown, Victoria 3074, deceased, who died on 6 September 2017.

WARREN, William John, late of Domain, 3–5 Fort King Road, Paynesville, Victoria 3880, deceased, who died on 15 June 2017.

Dated 23 October 2017

EXEMPTION

Application No. H147/2017

The Victorian Civil and Administrative Tribunal has considered an application pursuant to section 89 of the **Equal Opportunity Act 2010** (the Act) by WellAware Pty Ltd (the applicant). The application for exemption is to enable the applicant to provide health and fitness services only to females and people whose gender identity is female (women) and advertise that matter (the exempt conduct).

Upon reading the material filed in support of this application, including the affidavit of Tani Gray, the Tribunal is satisfied that it is appropriate to grant an exemption from section 44, 107 and 182 of the Act to enable the applicant to engage in the exempt conduct.

In granting this exemption the Tribunal noted:

- The applicant wishes to offer a health and fitness centre in Eltham, Victoria, to provide services to women only for those women who are unable to exercise with men for cultural or religious reasons or who prefer to undertake those activities in a women only setting. The centre will offer fitness and weight loss classes and relaxation and mindfulness sessions. Mothers will be able to attend with their young children. In support of the application, the applicant produced letters from community members, a local general practitioner and a local counsellor. They all support services which benefit community health and well-being.
- Relying on media discussions and articles about anecdotal experience, polls and research in Australia and overseas and her own experience, Ms Gray believes there is a need for such a centre in Eltham for a range of reasons including those mentioned above. The applicant noted that there are already 13 uni-sex gyms or fitness studios operating in Eltham plus numerous group personal training service providers. Accordingly, the applicant says a women only fitness centre will not impact on options for men or for women who prefer to exercise in a mixed gender setting.

- The applicant has not provided specific evidence to support a finding that the exempt conduct as described amounts to a special measure under the Act or falls within the special needs exception in section 88 of the Act. It may be that evidence of that kind will be available in the future. As no exception or current exemption already applies to the exempt conduct, in the absence of an exemption the exempt conduct would amount to prohibited discrimination.
- When making decisions about exemptions, the Tribunal is required to give proper consideration to relevant human rights as set out in the Charter of Human Rights and Responsibilities Act 2006 (Charter). Arguably, this exemption limits the right to equality and in particular the right to equal and effective protection against discrimination of males and people whose gender identity is male who would wish to use the applicant's services. I am satisfied that in the circumstances discussed above, the limit imposed by this exemption is reasonable and justified under the Charter.

The Tribunal hereby grants an exemption from the operation of sections 44, 107 and 182 of the Act to enable the applicant to engage in the exempt conduct.

This exemption is to remain in force from the day on which notice of the exemption is published in the Government Gazette until 25 October 2022.

Dated 20 October 2017

A. DEA Senior Member

Associations Incorporation Reform Act 2012

SECTION 135

On 26 September 2017 I issued a notice under section 135(2) of the **Associations Incorporation Reform Act 2012** (the Act) to the incorporated associations listed below, requesting them to show cause as to why their incorporation should not be cancelled.

I am now satisfied that the incorporation of the below listed incorporated associations should be and are hereby cancelled in accordance with section 135(3) of the Act.

APTA (Australian Personal Trainers Association) Inc.; Ararat Family Care Inc.; Australian Kirsehir Cultural and Support Association Inc.: Ava Sports Association Inc.; Benambra Netball Club Inc.; Betfra Tennis Club Inc.; Border Community Repeater Group Inc.; Briar Hill Senior Citizens Club Inc.; Contempary and Baby Boomers Music Club Inc.: Eastern Ranges 4x4 Club Inc.; Empower Success Inc.; Global Justice Inc.; Hawkesdale Golf Club Inc.; Hume Weir Speedway Club Inc.; Islamic of Hidaya and Ihsan Inc.; Learmonth Environment Action Group Inc.: Les Artistes Amateurs Associes Inc.; Lindenow South Junior Football Club Inc.; Lisdale International Inc.; Loy Yang Tennis Association Inc.; Melton South Primary School Cricket Club Inc.: National Community Services Network Inc.; On Track for Life Foundation Inc.; Ozsom Sport Club Inc.; Punjabi Television Network Inc.; Rutherglen Food Group Incorporated; Sale and District Arthritis Support Group Inc.; Seymour Trail Riders Inc.; St Thomas' Greensborough North Netball Club Inc.; Sudanese Australians Organisations Union SAOU Inc.; Terang Coursing Club Inc.; The Pascoe / Hume Advocacy Committee Inc.; The Stawell and District Tennis Association Inc.; Thorpdale Badminton Club Inc.; Wimmera and Districts Association of Old Time Dance Clubs Inc.; Winchelsea District Action Group Inc.

Dated 26 October 2017

DAVID JOYNER

Deputy Registrar of Incorporated Associations PO Box 4567, Melbourne, Victoria 3001

Cemeteries and Crematoria Act 2003

SECTION 41(1)

Notice of Approval of Cemetery Trust Fees and Charges

I, Bryan Crampton, as Delegate of the Secretary to the Department of Health and Human Services for the purposes of section 40(2) of the Cemeteries and Crematoria Act 2003, give notice that I have approved the scales of fees and charges fixed by the following cemetery trust/s. The approved scales of fees and charges will take effect from the date of publication of this notice in the Victoria Government Gazette and will be published on the internet.

The fees will be published on the internet at http://www.health.vic.gov.au/cemeteries and will also be published on the cemetery trust website at http://www.gmct.com.au

Greater Metropolitan Cemeteries Trust: Lilydale Memorial Park (Yellow Gum and Pavilion Gardens; Yarra Gum Lawns)

Dated 19 October 2017

BRYAN CRAMPTON

Manager
Cemeteries and Crematoria Regulation Unit

Country Fire Authority Act 1958

DECLARATION OF FIRE DANGER PERIOD

In pursuance of the powers conferred by section 4 of the Country Fire Authority Act 1958, I, Steven Warrington, Chief Officer of the Country Fire Authority, after consultation with the Secretary to the Department of Environment, Land, Water and Planning, hereby declare the following periods to be the Fire Danger Period in the municipal districts of the municipalities or parts of municipalities specified, commencing on the dates shown and, unless varied by subsequent declaration, ending at 0100 hours on 1 May 2018.

To commence from 0100 hours on 30 October 2017:

- Hindmarsh Shire Council: That part north of the line described by the following: Sanders Road, Netting Fence track, Netting Fence Road easterly to Perkins Road, Pullet West Road, Pullet East Road and Galaquil West Road [formerly known as the wire netting fence]
- Gannawarra Shire Council
- Yarriambiack Shire Council: That part north of the line described by the following: Galaquil West Road and Galaquil East Road [formerly known as the wire netting fence]
- Mildura Rural City Council
- Swan Hill Rural City Council
- Buloke Shire Council: That part north of the Beulah–Birchip, Birchip–Wycheproof, Boort–Wycheproof arterial road, but excluding the road reserve and excluding the townships of Birchip and Wycheproof.

STEVEN WARRINGTON AFSM Chief Officer

Crown Land (Reserves) Act 1978

ORDER GIVING APPROVAL TO GRANT A LICENCE UNDER SECTIONS 17B AND 17DA

Under sections 17B and 17DA of the **Crown Land (Reserves) Act 1978**, I, Hon. Lily D'Ambrosio MP, Minister for Energy, Environment and Climate Change, being satisfied that there are special reasons which make the granting of a licence reasonable and appropriate in the particular circumstances and to do this will not be substantially detrimental to the use and enjoyment of any adjacent land reserved under the **Crown Land (Reserves) Act 1978**, approve the granting of a licence by Hobsons Bay City Council for 'provision of community services – counselling service to young people and associated office administration of service' purposes over part of Paine Reserve as described in the Schedule below and, in accordance with section 17B(3)(a) of the **Crown Land (Reserves) Act 1978**, state that –

- (a) there are special reasons which make granting a licence reasonable and appropriate in the particular circumstances; and
- (b) to do this will not be substantially detrimental to the use and enjoyment of any adjacent land reserved under the **Crown Land (Reserves) Act 1978**.

SCHEDULE

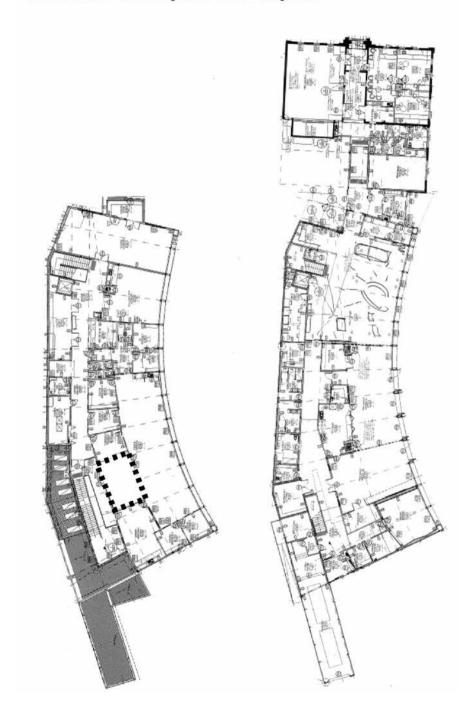
The area of land outlined by bold dotted line on the following plan, being part of the land permanently reserved for 'Baby Health Centre, Children's Playground, Public Gardens and Recreation of Elderly People' purposes by Order in Council of 6 November 1963 (vide Government Gazette dated 13 November 1963, page 3413).

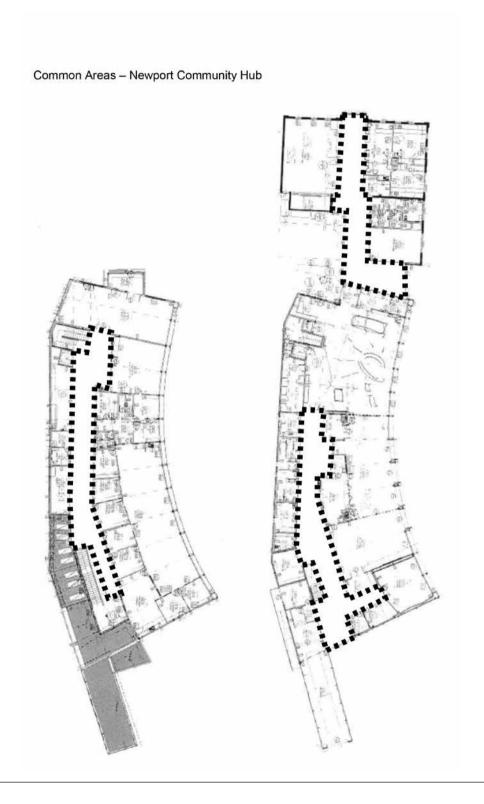
File Reference: 1204147 Dated 8 October 2017

HON. LILY D'AMBROSIO MP Minister for Energy, Environment and Climate Change

ANNEXURE "B" Plan - Proposed Licence Area and Common Areas

Licenced Area - Consulting Room 5 and waiting room





Food Act 1984

REVOCATION OF REGISTRATION OF A FOOD SAFETY PROGRAM TEMPLATE

- I, Dr Milena Canil, as delegate of the Secretary to the Department of Health and Human Services
- (a) noting that the Food Safety Program Template for Gloria Jean's Coffees was registered under section 19DB of the **Food Act 1984** (the Act) in a notice published in the Government Gazette on 13 March 2008;
- (b) revoke the registration of that food safety program template under section 19DB of the Act. This revocation takes effect on the date this notice is published in the Government Gazette.

MILENA CANIL Senior Manager Food Safety Unit

Food Act 1984

REGISTRATION OF A FOOD SAFETY PROGRAM TEMPLATE

- I, Dr Milena Canil, as delegate of the Secretary to the Department of Health and Human Services, under section 19DB of the **Food Act 1984** (the Act) –
- 1. state that the template entitled Gloria Jean's Coffees Food Safety Program Template Version 2 (the template) is registered for use; and
- 2. specify that this template is suitable for use by food businesses trading as Gloria Jean's Coffees carried out at, on or from class 2 food premises.

In this instrument –

'class 2 food premises' means food premises declared to be class 2 food premises under section 19C of the Act.

This instrument takes effect on the date it is published in the Government Gazette.

MILENA CANIL Senior Manager Food Safety Unit

Geographic Place Names Act 1998

NOTICE OF REGISTRATION OF GEOGRAPHIC NAMES

The Registrar of Geographic Names hereby gives notice of the registration of the undermentioned place names.

Road Naming

Change Request Number	Road Name	Locality	Naming Authority and Location
101405	Amburla Drive	Cranbourne North	Casey City Council Formerly known as Dillenia Drive. The road traverses north from Rossiter Retreat.
102614	Alliss Road	Morwell	Latrobe City Council Formerly known as Crinigan Road West. The road traverses west from Maryvale Road.
102619	Precinct Road	Charlemont	Greater Geelong City Council Formerly known as Lannaster Road. The road is located west of Amber Avenue and includes the eastern section where it will then join with the remainder of Precinct Road.
103114	Caulfield Lane	Beaufort	Pyrenees Shire Council The road traverses in a westerly direction north from Martins Lane.

School Naming

School Name	Naming Authority and Location
Armstrong Creek Department of Education and Training	
School	A new school entity located at 155–175 Batten Road, Armstrong Creek.

Office of Geographic Names

Land Use Victoria 2 Lonsdale Street Melbourne 3000

> CRAIG SANDY Registrar of Geographic Names

Geographic Place Names Act 1998

CORRIGENDUM

In the Victoria Government Gazette No. G16, 20 April 2017, page 722 under **Geographic Place Names Act 1998**, Notice of Registration of Geographic Names, Localities, under Location for the affected localities of Glen Alvie and Ryanston should read, the boundary realignment is from the centreline of Payne Road, the southern boundaries of Lots 1 and 2, LP209048X, then along the western boundary of Lot 2, LP209048X, being West Creek, then along the southern and then western boundaries of Lot 1, PS305202P, then along the northern boundary of Lot 1, PS305202P until the western boundary of Lot 2, TP857058Y, then along the western boundaries of Lots 2, 3 and 4, TP857058Y, then along the northern boundary of Lot 1, TP671460F.

Office of Geographic Names

Land Use Victoria 2 Lonsdale Street Melbourne 3000

> CRAIG SANDY Registrar of Geographic Names

Housing Act 1983

LAND THE DIRECTOR OF HOUSING IS DEEMED TO HAVE AN INTEREST IN UNDER SECTION 107 OF THE **HOUSING ACT 1983**

Aboriginal Housing Victoria Limited

I, Nick Foa, Director of Housing (the Director), hereby issue the following declaration pursuant to section 107 of the **Housing Act 1983** (the Act).

In accordance with an agreement 1 July, 2017 between the Director and Aboriginal Housing Victoria Limited, the following is land in which the Director is deemed to have an interest in under section 107 of the Act.

VOLUME	FOLIO	ADDRESS
7446	045	250 Ninth Street, Mildura
9259	718	108 Stawell Street, Echuca
9338	265	38 Gladstone Street, Glenrowan
7203	429	101 Bendigo Road, Kerang
8536	489	7 Boldrewood Drive, Swan Hill
8600	849	63 Grutzner Avenue, Shepparton
8610	692	603 Wyndham Street, Shepparton
10603	269	7 Foster Street, Merbein
9115	889	26 Lawford Street, Barmah
8123	321	17 Wattie Street, Swan Hill
8375	221	18 Standen Street, Swan Hill
8548	889	41 Ronald Street, Robinvale
8522	732	33 Ronald Street, Robinvale
8350	985	31 Ronald Street, Robinvale
8452	185	35 Pye Street, Swan Hill
11520	657	29 Parke Street, Robinvale

8609	428	15 Latrobe Road, Morwell
9198	422	5 Everard Court, Traralgon
8881	589	26 Warren Street, Stawell
8796	155	34 Teleta Crescent, Corio
8428	231	147 St Albans Road, Thomson
9532	678	4 Alcorn Street, Drouin
8678	374	27 Ruff Street, Sale
9150	182	267 Myrtle Street, Myrtleford
8680	392	31 Punt Road, Cobram
8884	427	5 Brook Court, Mooroopna
8418	396	95 Emma Street, Mooroopna
8455	491	10 Graeme Street, Mooroopna
8755	417	21 Howe Street, Mooroopna
9403	612	6 Norton Drive, Mooroopna
8698	547	58 Elizabeth Street, Mooroopna
8076	127	67 McKean Street, Mooroopna
8418	339	175 McLennan Street, Mooroopna
9098	983	7 Pelling Street, Nathalia
7323	562	115 Balaclava Road, Shepparton
8313	634	81 Cameron Avenue, Shepparton
8412	389	17 Cornish Street, Shepparton
8397	492	65 Fahey Street, Shepparton
8322	650	13 James Street, Shepparton
8046	825	18 Litani Street, Shepparton
8311	946	1 Runge Street, Shepparton
8610	635	30 Colliver Road, Shepparton
8610	721	37 Community Street, Shepparton
8678	682	23 Maltby Road, Shepparton
8770	638	39 Morrish Road, Shepparton
8770	602	8 Sidney Court, Shepparton
6428	415	61 St Georges Road, Shepparton
6088	446	75 St Georges Road, Shepparton
8610	738	18 Wilmot Road, Shepparton
8678	644	74 Wilmot Road, Shepparton
8511	237	647 Wyndham Street, Shepparton
8919	631	145 Archer Street, Shepparton
8904	403	13 Middlesex Crescent, Shepparton
8904	380	36 Poplar Avenue, Shepparton
8904	416	44 Poplar Avenue, Shepparton
8904	329	3 Rutland Court, Shepparton

8904	310	19 Westmorland Crescent, Shepparton
8904	279	2 Yorkshire Crescent, Shepparton
9367	894	8 Gray Court, Shepparton
9367	980	20 Olympic Avenue, Shepparton
8662	688	3 Clydesdale Street, Shepparton
8662	669	1 McDermott Street, Shepparton
8395	197	36 Spring Gully Road, Quarry Hill
8748	463	47 Glencoe Street, Kennington
8230	498	20 Nish Street, Flora Hill
8170	629	36 Marshall Crescent, Kennington
8816	913	6 Ironbark Road, Bendigo
9337	397	81 Holdsworth Road, North Bendigo
8755	967	67 Annesley Street, Echuca
8619	231	56 Eyre Street, Echuca
9388	134	4 Manning Avenue, California Gully
8565	299	12 Mellis Street, Kyabram
8516	366	32 Fenaughty Street, Kyabram
8142	508	7 Wight Street, Kyabram
9339	244	179 Tarcombe Road, Seymour
9336	758	7 Dove Place, Mildura
9383	427	2 Donmaria Court, Mildura
7817	185	37 Windsor Street, Mildura
7151	156	2 Murray Avenue, Mildura
8388	309	60 Murlong Street, Swan Hill
9304	786	137 Murlong Street, Swan Hill
8505	285	41 Thurla Street, Swan Hill
9040	806	4 Elizabeth Street, Dimboola
9336	691	89 Ellswood Crescent, Mildura
8705	478	337 Ogilvie Avenue, Echuca
8329	480	27 McIntosh Street, Echuca
8678	620	64 Wilmot Road, Shepparton
8888	148	18 Murray Street, Barmah
8504	185	307 Gray Street, Hamilton
8580	365	2 East Street, Kerang
8908	758	4 Margaret Street, Robinvale
8871	651	24 Gange Street, Mooroopna
9268	850	6 Florence Street, Horsham
8984	073	10 Cornwall Court, Shepparton
8397	366	1 28 Fahey Street, Shepparton
8397	366	2 28 Fahey Street, Shepparton

10442	972	553 Cowra Avenue, Mildura
8397	491	62 Fahey Street, Shepparton
8397	348	9 Packham Street, Shepparton
8474	585	13 Burwood Avenue, Shepparton
8644	898	29 Fairy Street, Bell Post Hill
9367	931	5 Carlos Court, Shepparton
9436	318	78 Lenne Street, Mooroopna
8059	716	28 Field Street, Shepparton
8914	689	44 Jacob Street, North Bendigo
8488	418	23 Forrest Street, Kyabram
9675	951	8 Jacobson Street, Mooroopna
8326	087	108 King Street, Portland
9227	503	21 Kanooka Drive, Corio
8564	920	9 Ross Street, Mooroopna
8487	500	249 Archer Street, Shepparton
9509	697	421 Lawrence Street, West Wodonga
9513	985	5509 Donald–Swan Hill Road, Swan Hill
9528	904	1 Ostram Court, Echuca
8848	083	20 Oberon Street, Dandenong North
6169	713	9 Tambo Road, Red Cliffs
8761	283	2901 Murray Valley Highway, Nyah
9504	627	1 Gina Court, Shepparton
9473	711	105 Solar Drive, Whittington
4559	721	24 Ashenden Street, Shepparton
9767	081	14 Northern Highway, Echuca
8847	405	7 Newlyn Street, Shepparton
9411	824	44 Collins Street, Kangaroo Flat
7298	530	40 Hopwood Street, Echuca
8434	438	292 Holdsworth Road, North Bendigo
8643	835	216 Latje Road, Robinvale
9384	833	10 Nethersole Court, Shepparton
8662	646	52 Gilchrist Street, Shepparton
9336	795	61 Ambleside Crescent, Mildura
8678	617	58 Wilmot Road, Shepparton
8489	610	12 Donovans Road, Warrnambool
8098	167	1 55 Isabella Street, Shepparton
8098	167	2 55 Isabella Street, Shepparton
9605	121	389 San Mateo Avenue, Mildura
8627	829	7 McIntosh Street, Echuca
9652	131	2 Robertson Street, Epsom

8418	528	27 Daisy Street, Mooroopna
9736	399	2 Etherington Drive, Mildura
8591	434	65 Pine Street, Echuca
9967	141	1 Kyle Court, West Wodonga
9661	119	333 Walnut Avenue, Mildura
6113	538	1 20 Hawdon Street, Shepparton
6113	538	2 20 Hawdon Street, Shepparton
9720	970	4 Buckmaster Court, Shepparton
9426	784	4 Amaroo Court, Echuca
9838	302	6 23-25 Skene Street, Shepparton
8711	633	15 Leffers Street, Shepparton
8688	595	27 Knight Street, Mooroopna
8785	886	8 Martin Street, Nathalia
10067	631	4 Hopwood Street, Echuca
9461	508	7 Leichardt Street, Echuca
10111	257	17 Templeton Place, West Wodonga
9998	688	9 Gerrish Court, Mooroopna
9408	610	136 Gray Street, Swan Hill
9943	964	4 Ridge Court, Mildura
9580	180	12 Opray Court, Mildura
9445	677	8 Ducat Court, Mooroopna
9112	297	23 Warlen Avenue, Robinvale
7034	693	283 Eleventh Street, Mildura
8215	497	255 Seventh Street, Mildura
10156	524	1 44 Rogers Street, Kyabram
10156	524	2 44 Rogers Street, Kyabram
9675	945	17 Menzies Street, Mooroopna
9403	589	4 Menzies Street, Mooroopna
9145	787	12 Byrnes Street, Swan Hill
9749	560	453 Walnut Avenue, Mildura
8952	101	14 Dobinson Street, Echuca
4567	228	40 Grant Street, Bairnsdale
9617	141	60 Paterson Road, Shepparton
8575	354	22 Malla Avenue, Robinvale
9171	997	49A Meaklim Street, Shepparton
10071	649	28 Maloney Drive, Mildura
9720	955	21 McCubbin Drive, Shepparton
10098	913	3 Ann Street, Mooroopna
9380	999	2 24 Harold Street, Shepparton
9130	125	23 Sydenham Avenue, North Bendigo

8643	881	13 Martin Street, Echuca
9598	100	10 McPherson Street, Swan Hill
9339	706	20 Waratah Way, Wodonga
9971	789	9 Cavallo Drive, Mildura
10186	649	136 Echuca Road, Mooroopna
9577	071	1 37 Knight Street, Shepparton
9341	389	14 Collodetti Crescent, Shepparton
9799	707	33 McCubbin Drive, Shepparton
10186	650	56 Carr Crescent, Mooroopna
10217	917	1 199 Archer Street, Shepparton
9778	309	7 Barwick Court, Swan Hill
10213	184	338 Ontario Avenue, Mildura
10127	648	373 Eleventh Street, Mildura
9475	133	1 197 St Georges Road, Shepparton
9475	134	2 197 St Georges Road, Shepparton
8545	899	59 Shackell Street, Echuca
10125	334	1 295 Ogilvie Avenue, Echuca
10125	334	2 295 Ogilvie Avenue, Echuca
9516	322	10 Ostram Court, Echuca
10175	229	3 16 Helmer Street, Mooroopna
9166	915	3 Magnolia Crescent, Wodonga
9371	330	14 Trood Street, Sale
9007	985	97 George Street, Korumburra
9698	666	8 Ledwidge Court, Swan Hill
9634	210	85 Gray Street, Swan Hill
10324	378	19 Roberts Court, Echuca
10324	353	29 Paroo Street, Echuca
9692	850	12 Wade Street, Drouin
9405	913	39 Poplar Avenue, Shepparton
9939	188	40 Mountain Ash Drive, Warrnambool
10365	635	1 7 Baden Powell Place, Strathdale
10365	635	2 7 Baden Powell Place, Strathdale
9120	705	14 Airlie Bank Road, Morwell
10293	417	367A Walnut Avenue, Mildura
9991	989	5 Sophie Court, Mooroopna
8455	508	8 Richard Court, Mooroopna
6291	125	52 Hawdon Street, Shepparton
6291	125	28 Thames Street, Shepparton
9469	923	43 Arnoldt Street, Swan Hill
10364	415	1 60 Leichardt Street, Echuca

9460	605	149 Stawell Street, Echuca
10006	959	8 Brauman Street, Shepparton
10006	960	2 8 Brauman Street, Shepparton
10317	598	7971 Goulburn Valley Highway, Kialla
10317	599	7973 Goulburn Valley Highway, Kialla
9740	744	1 494 Campbell Street, Swan Hill
10447	580	7 Bass Court, Mildura
10447	581	61 Matthew Flinders Drive, Mildura
10178	018	102A Gray Street, Swan Hill
8303	605	1 75 Eaglesham Street, Mildura
8303	605	2 75 Eaglesham Street, Mildura
9651	254	1 8 Arnott Street, Robinvale
9651	254	2 8 Arnott Street, Robinvale
9115	893	28 Lawford Street, Barmah
9064	860	14 Moor Street, Barmah
8418	401	85 Emma Street, Mooroopna
8958	766	15 Malla Avenue, Robinvale
8941	743	10 Carrington Street, Robinvale
8511	676	24 Rosalind Street, Mooroopna
8511	676	2 24 Rosalind Street, Mooroopna
11520	658	24 Parke Street, Robinvale
8158	240	12 Ronald Street, Robinvale
8904	296	22 Yorkshire Crescent, Shepparton
11516	611	3 Buchan Street, Swan Hill
8322	922	110 George Street, Robinvale
9115	891	30 Lawford Street, Barmah
9484	777	112 Bowen Street, Echuca
8380	022	3 Morris Street, Robinvale
9451	252	75 Twelfth Street, Mildura
8465	669	5 Douglas Avenue, Swan Hill
7324	703	30 Barry Street, Echuca
8313	602	17 Cameron Avenue, Shepparton
10750	447	3 Terry Court, Mildura
8571	969	252 Ogilvie Avenue, Echuca
8600	860	64 Newton Street, Shepparton
8109	900	10 Johnson Street, Shepparton
9661	116	327 Walnut Avenue, Mildura
8610	764	18 Douglas Avenue, Swan Hill
8542	285	29 Holloway Grove, Swan Hill
11417	503	1 203 MacKenzie Street, Golden Square

11417	502	220214 17 1 07 1 0 11 0
11417	503	2 203 MacKenzie Street, Golden Square
8770	622	5 Palmer Road, Shepparton
8511	222	4 Dear Court, Shepparton
8915	437	4 Domaille Crescent, Swan Hill
8444	935	1 10 Garden Court, Swan Hill
8444	935	2 10 Garden Court, Swan Hill
8847	924	20 Cadell Street, Swan Hill
7332	324	5 Dawn Avenue, Mildura
8608	737	1 27 Malla Avenue, Robinvale
8608	737	2 27 Malla Avenue, Robinvale
8458	403	7 Keam Crescent, Mildura
11510	428	8 Malcolm Crescent, Shepparton
8863	676	91 Chaffey Street, Merbein
9305	027	1 Patterson Avenue, Mildura
8380	033	4 Rowe Street, Robinvale
8458	518	459 Etiwanda Avenue, Mildura
8458	518	459A Etiwanda Avenue, Mildura
8287	004	1 206 Latje Road, Robinvale
8287	004	2 206 Latje Road, Robinvale
8452	657	42 Hume Street, Echuca
8452	657	88 Service Street, Echuca
11360	731	1 31 Garden Crescent, Echuca
11360	731	2 31 Garden Crescent, Echuca
8205	691	1 182 Thirteenth Street, Mildura
8205	691	2 182 Thirteenth Street, Mildura
7950	100	2 Brentwood Avenue, Mildura
7950	100	2A Brentwood Avenue, Mildura
10138	030	1 2 Gold Hill Court, Kangaroo Flat
10138	030	2 2 Gold Hill Court, Kangaroo Flat
8700	779	28 Dalgleish Street, Wodonga
9593	431	1 6 McCormack Avenue, Shepparton
9593	431	2 6 McCormack Avenue, Shepparton
8700	742	44 Dalgleish Street, Wodonga
11360	712	1 20 North Street, Echuca
11360	712	2 20 North Street, Echuca
10852	386	1 9 Ambrosia Rise, Epsom
10852	386	2 9 Ambrosia Rise, Epsom
10852	386	3 9 Ambrosia Rise, Epsom
8423	991	1 22 Surgey Street, Merbein
8423	991	2 22 Surgey Street, Merbein

9294	215	1 1 Alkira Place, Merbein
9294	215	2 1 Alkira Place, Merbein
8491	953	1 4 Pollard Street, Wodonga
8491	953	2 4 Pollard Street, Wodonga
11352	925	1 3 Lawry Street, Wodonga
11352	925	2 3 Lawry Street, Wodonga
9294	235	11 Birralee Avenue, Mildura
9294	235	11A Birralee Avenue, Mildura
9220	327	1 18 Harrison Crescent, Swan Hill
9220	327	2 18 Harrison Crescent, Swan Hill
8465	676	1 6 McPherson Street, Swan Hill
8465	676	2 6 McPherson Street, Swan Hill
8566	746	1 388 Etiwanda Avenue, Mildura
8566	746	2 388 Etiwanda Avenue, Mildura
11511	964	1 14 Hunter Street, Mildura
11511	964	2 14 Hunter Street, Mildura
8458	465	1 47 Brian Crescent, Mildura
8458	465	2 47 Brian Crescent, Mildura
8846	095	1 11 Swan Street, Wodonga
8846	095	2 11 Swan Street, Wodonga
8791	305	1 21 Rowe Street, Robinvale
8791	305	2 21 Rowe Street, Robinvale
8594	138	1 145 Murlong Street, Swan Hill
8594	138	2 145 Murlong Street, Swan Hill
8511	110	1 6 Tisdall Road, Kyabram
8511	110	2 6 Tisdall Road, Kyabram
8599	864	27 Ronald Street, Robinvale
8190	543	1 27 Sharland Street, Mildura
8190	543	2 27 Sharland Street, Mildura
8780	054	1 24 Cadell Street, Swan Hill
8780	054	2 24 Cadell Street, Swan Hill
7703	062	1 21 Warlen Avenue, Robinvale
7703	062	2 21 Warlen Avenue, Robinvale
9642	826	16 Adelaide Crescent, Echuca
10244	248	7 Wave Court, Echuca
9653	620	54 Ferguson Road, Shepparton
10106	646	131 George Street, Robinvale
9437	263	1B Haigh Street, Moe
10165	462	37 Milos Boulevard, Wodonga
9925	532	47 Mockridge Drive, Kangaroo Flat
		_

9891	133	187 Simpsons Road, Eaglehawk
9942	562	41 Murrumbidgee Drive, Echuca
9102	574	1 Maston Court, Robinvale
10152	210	23 Sunlight Court, Shepparton
10168	828	5 Madge Court, Shepparton
8822	759	17 McFarlane Road, Mooroopna
9270	010	12 Vickers Court, Corio
10110	929	5 Maggie Court, Echuca
10309	900	94 Service Street, Echuca
10051	782	1 Ellen Drive, Cobram
9824	326	254 Twelfth Street, Mildura
10167	454	29 Matthew Flinders Drive, Mildura
9752	616	44 Washington Drive, Mildura
9400	286	1 17 Blackwood Street, Shepparton
9400	287	2 17 Blackwood Street, Shepparton
10440	761	2 69 Darling Street, Echuca
9564	826	19 Cleary Drive, Robinvale
10539	134	2 21 Ophir Street, Golden Square
10104	964	9 Lukin Court, Kangaroo Flat
9942	604	61 Butcher Street, Echuca
8505	337	50 Stradbroke Avenue, Swan Hill
9980	124	1 Oak Street, Eaglehawk
9890	914	26 Murrumbidgee Drive, Echuca
9177	675	12 Butcher Street, Strathdale
4606	030	14 Gray Street, Swan Hill
10033	797	5 Tanderra Court, Echuca
10171	355	6 Spencer Drive, Kangaroo Flat
10457	430	5 Caloola Court, Mildura
10302	930	90 Service Street, Echuca
10568	350	2 54 Seventh Street, Mildura
9753	100	306 Ninth Street, Mildura
10608	279	1 137 Pasadena Grove, Mildura
10608	280	2 137 Pasadena Grove, Mildura
10457	440	9 Anniversary Drive, Robinvale
10457	452	8 Mary Court, Robinvale
10103	297	19 Wallan Street, Long Gully
10096	885	9 Wonnon Court, Swan Hill
10217	918	2 199 Archer Street, Shepparton
10137	885	2 479 Walnut Avenue, Mildura
10137	882	1 481 Walnut Avenue, Mildura

10137	883	2 481 Walnut Avenue, Mildura
9831	176	8 Emma Court, Echuca
9255	314	12 Gallery Court, Shepparton
10260	611	39 Butcher Street, Echuca
10566	313	4 Appletree Crescent, Shepparton
10580	349	39A Moran Street, Long Gully
9846	871	387 Walnut Avenue, Mildura
10395	956	3 Quinn Court, Echuca
10324	362	28 Alfred Avenue, Echuca
9674	253	321 Mackenzie Street West, Kangaroo Flat
9831	190	20 Pevensey Place, Echuca
8834	344	5 Webster Street, Eaglehawk
9509	676	30 Donelly Avenue, West Wodonga
9760	954	11 Asim Drive, Shepparton
10584	062	11 Olympic Way, Mildura
10185	520	29 Cavallo Drive, Mildura
10480	607	2 Pacino Court, Mildura
9535	774	159 Upper California Gully Road, California Gully
9661	090	2 Hartley Court, Mildura
10654	585	61 Seventh Street, Mildura
10654	584	61A Seventh Street, Mildura
10654	583	63 Seventh Street, Mildura
9120	492	3 Gibson Street, North Bendigo
9228	146	15 Clarence Street, Shepparton
10409	380	7 Counaut Place, Echuca
10191	343	2 Alliance Avenue, California Gully
9630	066	15 William Drive, Kangaroo Flat
9955	057	9 Brooks Avenue, Shepparton
10148	446	77 Church Street, Eaglehawk
10639	494	63 Averys Road, Jackass Flat
10395	973	20 Quinn Court, Echuca
9512	954	3 Howitt Road, Shepparton
9464	564	26 Elizabeth Street, Echuca
10728	706	3 13 Carrington Street, Robinvale
9939	577	32 Curtain Street, Eaglehawk
9291	740	15 Jamieson Court, West Wodonga
10506	277	3A Perrivale Drive, Shepparton
10213	743	3 98 Mitchell Street, Echuca
10032	366	102 Adam Street, Golden Square
10457	457	13 Mary Court, Robinvale
		-

10457	460	16 Mary Court, Robinvale
9294	714	17 Hakea Road, Huntly
9058	730	423 Benetook Avenue, Mildura
10741	261	11 Logan Avenue, Mildura
10401	224	30 Kingfisher Drive, West Wodonga
9032	068	47 Wright Avenue, Shepparton
10152	204	17 Sunlight Court, Shepparton
10324	380	15 Paroo Street, Echuca
10713	180	49 Hicken Crescent, Shepparton
10713	180	16 Newton Street, Shepparton
10515	118	24 Osborn Avenue, Kangaroo Flat
10395	961	8 Quinn Court, Echuca
10168	533	10 Isabella Street, Shepparton
10155	437	1 Caffrey Court, Irymple
9884	509	61 Brooks Avenue, Shepparton
10155	436	19 Elouera Drive, Irymple
10917	219	18 Elm Street, Echuca
10713	181	29 Hicken Crescent, Shepparton
10989	786	1 488 Ontario Avenue, Mildura
10989	787	2 488 Ontario Avenue, Mildura
10325	992	4 Clifford Court, West Wodonga
10688	595	25 Appletree Crescent, Shepparton
9894	382	1 1 Fletcher Court, West Wodonga
9383	350	1 40 Edward Street, Shepparton
10395	946	28 Bowen Street, Echuca
9015	692	19 Jude Avenue, Mildura
9783	397	1 73 Lenne Street, Mooroopna
10627	505	15 Semmens Crescent, Mildura
9918	029	75 Chaffey Park Drive, East Merbein
10822	649	5 Fair Street, Shepparton
10031	670	1 327 High Street, Echuca
9877	417	2 Sunrise Court, Shepparton
10615	625	1 12 Bourchier Street, Shepparton
10777	344	6 South Street, Echuca
10655	122	19 Peacock Avenue, West Wodonga
10023	088	1 70 Mayfair Drive, West Wodonga
9870	103	7 Hickey Court, Seymour
11211	092	1 26 Haverfield Street, Echuca
11211	093	2 26 Haverfield Street, Echuca
11211	094	3 26 Haverfield Street, Echuca

10974	550	21 Declan Way, Echuca
11251	607	64 Sturt Street, Echuca
11251	608	62 Sturt Street, Echuca
11251	609	74 Leichardt Street, Echuca
8468	483	32 Beamish Street, Warrnambool
8314	965	102 Canterbury Street, Brown Hill
8630	128	21 York Street, Golden Point
9070	657	1227 Norman Street, Wendouree
8678	965	1 132 Chapman Street, Swan Hill
8678	965	2 132 Chapman Street, Swan Hill
11137	324	22 Kakadu Drive, Shepparton
11255	832	21 Rembrandt Road, Shepparton
10177	537	134 Echuca Road, Mooroopna
11059	875	1 Rembrandt Road, Shepparton
11231	641	8 Imperial Drive, Kialla
8222	358	145 Myer Street, Lakes Entrance
8470	395	116 Shakespeare Street, Traralgon
8477	430	62 Washington Street, Traralgon

Dated 21 September 2017

Signed at Melbourne in the State of Victoria NICK FOA Director of Housing

Land Acquisition and Compensation Act 1986

FORM 7

S. 21

Reg. 16

Notice of Acquisition

Compulsory Acquisition of Interest in Land

Barwon Region Water Corporation of 55–67 Ryrie Street, Geelong, Victoria 3220 (Authority), declares that by this notice it acquires the following interest in the land described as Part of 690–716 Barwon Heads Road, Armstrong Creek, being more particularly described as Certificate of Title Volume 10789 Folio 869:

An easement for sewerage purposes over that part of the land comprised in Certificate of Title Volume 10789 Folio 869 shown as E-1 comprising 161.4 m² on Plan for Creation of Easement dated 4 August 2017, a copy of which is available for perusal at the offices of Barwon Region Water Corporation at 55–67 Ryrie Street, Geelong, Victoria 3220.

Published with the authority of Barwon Region Water Corporation.

For and on behalf of Barwon Region Water Corporation

Signed MICHAEL WATSON

Name and Michael Watson

Position Authorised Officer of the Authority

Dated 26 October 2017

Liquor Control Reform Act 1998

LIQUOR LICENSING POLLS

In the matter of the application by Ostlers North Balwyn Cellars, 67 Doncaster Road, Balwyn North, under the **Liquor Control Reform Act 1998** for an on-premises liquor licence, the resolution submitted to a poll on Tuesday 17 October 2017 was:

'That an on-premises liquor licence be granted in the neighbourhood of the premises situated at 67 Doncaster Road, Balwyn North.'

The result of the Ostlers North Balwyn Cellars poll was:

Votes polled for the resolution	729
Votes polled against the resolution	457
Informal votes polled	6
Total votes polled	1,192

W. GATELY, AM Victorian Electoral Commission

Marine Safety Act 2010

PUBLIC NOTICE

DECLARATION OF BOATING ACTIVITY EXEMPTION

Strathbogie Shire Council as the declared waterway manager for the Goulburn River from Hughes Creek to Goulburn Weir, including Lake Nagambie makes the following declaration under section 203(3) of the **Marine Safety Act 2010**:

For the purpose of conducting Rowing Victoria Regatta events on Lake Nagambie, as detailed in Table 1 below from 25 November 2017 to 29 April 2018, competing and rescue vessels are exempt from:

Competitors And Rescue Vessels During The Event Only:

- 1. Clause 2(c) 5 knots within 50 metres of another vessel.
- 2. Clause 91.10(b) 5 knot speed restriction zone on Lake Nagambie in Furlong Cove.

Rescue Vessels When Undertaking Rescue Activities Only:

- 3. Clause 2(a) 5 knots within 50 metres of a person in the water.
- 4. Clause 2(c) 5 knots within 50 metres of another vessel.
- 5. Clause 3(a) 5 knots within 50 metres of the waters' edge.
- 6. Clause 3(b) 5 knots within 50 metres fixed or floating structure.
- 7. Clause 91.10(b) 5 knot speed restriction zone on Lake Nagambie in Furlong Cove.
- 8. Clause 91.14 exclusive use and special purpose area (unpowered vessels).

Exemption Conditions

- Competitors are only exempt from items 1–2 when competing or practising for an event.
- The masters of vessels providing rescue are only exempt from items 3–8 when undertaking a rescue operation to retrieve persons in distress, provide for their initial medical or other needs and deliver them to a place of safety.
- The event is operating under the auspices of Rowing Victoria, including the Rowing Victoria Safety Management Plan, which meets the criteria of Clause 3 of the Exemption Notice made under the Marine Regulations 1999 in respect of the exemption for rowing vessels to not carry or wear a personal floatation device.

- Occupants of powered vessels including rescue vessels used in conjunction with the event must be wearing a personal floatation device at all times during the event.
- The exemptions apply for the dates and times detailed in Table 1, to the persons and vessels participating in the Rowing Victoria Regatta events on the waters of Lake Nagambie, provided the undertakings detailed in the event application and associated documentation are adhered to at all times.

Table 1

Date	Event	Times
25/11/2017	RV Schools Regatta	8 am – 2 pm
02/12/2017	Carrum Rowing Regatta	6 am – 6 pm
10/02/2018	Nagambie Rowing Regatta	6 am – 6 pm
11/02/2018	Nagambie Rowing Regatta	6 am – 6 pm
17/03/2018	Scotch Mercantile Regatta	7 am – 6 pm
24/03/2018	APS Heads of the River Regatta	6 am – 6 pm
28/04/2018	Victorian Masters Regatta	7 am – 5 pm
29/04/2018	Victorian Masters Regatta	7 am – 5 pm

Dated 20 October 2017

BY ORDER OF STRATHBOGIE SHIRE COUNCIL
Steve Crawcour
Chief Executive Officer

Marine Safety Act 2010

PUBLIC NOTICE

DECLARATION OF BOATING ACTIVITY EXEMPTION

I, Steve Crawcour, Chief Executive Officer of Strathbogie Shire Council, as the declared waterway manager for the Goulburn River from Hughes Creek to Goulburn Weir including Lake Nagambie, declare under section 203(3) of the Marine Safety Act 2010 that persons and vessels participating in the Nagambie Waterski Club event listed in the below table 1 and vessels approved by Strathbogie Shire Council, are exempt from the following requirements of the Notice under section 15 of the Marine Act 1988:

Competitor and Rescue vessel during the event only:

- 1. Clause 3(a) in respect to operating a vessel at a speed not exceeding 5 knots within 50 metres of the water's edge.
- 2. Clause 3(b) in respect to operating a vessel at a speed not exceeding 5 knots within 50 metres of a fixed or floating structure.

Rescue vessels when undertaking rescue duties only:

- 3. Exemption from 5 knots within 50 metres of a person in the water clause 2(a); and
- 4. Exemption from 5 knots within 50 metres of another vessel clause 2(c)

EXEMPTION CONDITIONS

The exemptions apply for the dates and times listed in Table 1 for the waters of the Goulburn River from downstream of the 5 knot zone in the vicinity of the Tahbilk Winery to 1300 metres downstream of Sandy Creek within the Exclusive use and special purpose zone, provided the stated safety controls and undertakings detailed in the Application for Boating Activity Exemption and associated documentation are adhered to.

Table 1

18 November 2017 – 8 am to 5 pm

6 January 2018 – 8 am to 5 pm

20 January 2018 – 8 am to 5 pm

3 February 2018 – 8 am to 5 pm

24 February 2018 – 8 am to 5 pm

31 March 2018 – 8 am to 5 pm

Dated 20 October 2017

STEVE CRAWCOUR Chief Executive Officer Strathbogie Shire Council

Mineral Resources (Sustainable Development) Act 1990

EXEMPTION OF LAND FROM AN EXPLORATION, MINING, RETENTION OR PROSPECTING LICENCE

I, Duncan Pendrigh, Director Statutory Authorisations, pursuant to section 7 of the **Mineral Resources (Sustainable Development) Act 1990** and under delegation of the Minister for Energy and Resources, hereby exempt all that Crown land situated within the boundaries of exploration licence application EL006606 from being subject to a licence under the **Mineral Resources (Sustainable Development) Act 1990**.

Dated 17 October 2017

DUNCAN PENDRIGH Director Statutory Authorisations Delegate of the Minister

Mineral Resources (Sustainable Development) Act 1990

EXEMPTION OF LAND FROM AN EXPLORATION, MINING, RETENTION OR PROSPECTING LICENCE

I, Duncan Pendrigh, Director Statutory Authorisations, pursuant to section 7 of the **Mineral Resources (Sustainable Development) Act 1990** and under delegation of the Minister for Energy and Resources, hereby exempt all that Crown land situated within the boundaries of exploration licence application EL006602 from being subject to a licence under the **Mineral Resources (Sustainable Development) Act 1990**.

Dated 19 October 2017

DUNCAN PENDRIGH Director Statutory Authorisations Delegate of the Minister

Pipelines Act 2005

SECTION 67

Minor Alteration to Authorised Route

PIPELINE LICENCE NUMBER	PL72	
NAME(S) OF LICENSEE(S)	Mobil Refining Australia Pty Ltd	
ADDRESS(ES) OF	Corner Millers and Kororoit Creek Roads,	
LICENSEE(S)	Altona, Victoria 3018	
DESCRIPTION OF EXISTING AUTHORISED ROUTE	The pipeline commences at the South Crude Tank Farm, which is located south west of the Kororoit Creek Road and Churchill Street corner, and terminates at the refinery area, which is located north east of the corner of Millers and Kororoit Creek Roads, Altona.	
	The current length of the pipeline is 1.037 km.	
ALTERATION	1. The authorised route of the pipeline is altered to relocate the north western licence extent from the first Block Valve back to the First Flange inside the southern end of the North Crude Tank Farm.	
	2. The authorised route of the pipeline is delineated by the red and green line on Drawing Number 212-KD-1076 Rev A and replaces all existing drawings.	

CONDITIONS:

As from today the conditions of Pipeline Licence PL72 are revoked and replaced with the following conditions:

- 1. The pipeline shall have the following features:
 - a. Maximum Allowable Operating Pressure: 1,920 kPa
 - b. Contents: Liquid hydrocarbons
 - c. Nominal diameter: 200 mm
 - d. Overall length: 0.5 km (approximately).

Dated 23 October 2017

DON HOUGH
Director, Pipeline Regulation
Delegate of the Minister for Energy, Environment and Climate Change

Plant Biosecurity Act 2010

ORDER PROHIBITING OR RESTRICTING THE ENTRY OR IMPORTATION INTO VICTORIA OF MATERIALS WHICH ARE HOSTS OF LUPIN ANTHRACNOSE

I, Rosa Crnov, as delegate of the Minister for Agriculture, being of the reasonable suspicion that the exotic disease lupin anthracnose exists within Australia but outside Victoria, make the following Order.

1 Objective

The objective of this Order is to prohibit, restrict or impose conditions upon the entry or importation into Victoria of materials which are hosts of lupin anthracnose.

2 Authorising provision

This Order is made under section 36(1) of the **Plant Biosecurity Act 2010** (the Act).

3 Commencement

This Order comes into force on the day of making.

4 Revocation

The Order made under section 36(1) of the **Plant Biosecurity Act 2010**, prohibiting or restricting the entry or importation of lupin anthracnose into Victoria, and published in Victoria Government Gazette G45 on 10 November 2016 at pages 2884–2885 is **revoked**.

5 Definitions

In this Order -

'lupin anthracnose' means the exotic disease caused by the fungus *Colletotrichum lupini* (Bondar) Nirenberg et al;

'host material' means any host plant and any agricultural equipment or used package used in growing, harvesting, processing or transport of host plants;

'host plant' means any plant or plant product of Lupinus species.

6 Prohibitions, restrictions and conditions

The following prohibitions, restrictions and conditions are specified in relation to the entry or importation of host material.

- (a) The entry or importation into Victoria of any host material is prohibited.
- (b) Sub-clause (a) does not apply if the host material
 - (i) was grown on, sourced from or last used on a property that is located in a State or Territory or part of a State or Territory for which an area freedom certificate, issued by an officer responsible for agriculture in the State or Territory where the host material was grown, sourced or last used, is currently in force certifying that the State or Territory or part of the State or Territory is known to be free of lupin anthracnose; or
 - (ii) is accompanied by a plant health certificate, assurance certificate or plant health declaration, certifying or declaring that the material has been treated in a manner described in the Schedule to this Order; or
 - (iii) enters Victoria under and in accordance with a permit issued by an Inspector and there is compliance with any conditions or requirements set out in the permit; or
 - (iv) in the case of whole or processed grain, is for human consumption; or
 - (v) in the case of grain, husks, hay, straw or fodder, is for processing or stock feed.

7 Expiry

This Order remains in force for a period of 12 months after the date of making.

Schedule

Host material must –

- (1) in the case of seed for sowing, be
 - (a) grown from seed tested and found free of lupin anthracnose; and
 - (i) sown and harvested using equipment which has not been used on crops known to be infected with lupin anthracnose within the previous two years; and
 - (ii) treated with a fungicide registered for the control of lupin anthracnose, at a rate specified on the label; or
 - (b) sampled, where for every 25 t of material in the consignment, 40 samples are taken, from which a 1.5 kg sub-sample is obtained, tested and found free of lupin anthracnose; and
- (2) in the case of host plants, where consigned during the period September to November, be inspected within 20 days before export by an officer of the department responsible for agriculture in the State or Territory where the plants were grown and found free of any symptoms of the disease.

Notes:

Section 38 of the Act provides that it is an offence for a person to cause, permit or assist any plant, plant product, plant vector, used equipment, used package, earth material or beehive to enter Victoria in contravention of an importation order under section 36. The maximum penalty of 60 penalty units applies in the case of a natural person, and 300 penalty units in the case of a body corporate.

Terms in this Order that are defined in the Act have that meaning.

Dated 17 October 2017

ROSA CRNOV Acting Chief Plant Health Officer

Plant Biosecurity Act 2010

ORDER PROHIBITING OR RESTRICTING THE ENTRY OR IMPORTATION INTO VICTORIA OF MATERIALS WHICH ARE HOSTS OF ASPARAGUS STEM BLIGHT

I, Rosa Crnov, as delegate of the Minister for Agriculture, being of the reasonable suspicion that the exotic disease asparagus stem blight exists within Australia but outside Victoria, make the following Order.

1 Objective

The objective of this Order is to prohibit, restrict or impose conditions upon the entry or importation into Victoria of materials which are hosts of asparagus stem blight.

2 Authorising provision

This Order is made under section 36(1) of the **Plant Biosecurity Act 2010** (the Act).

3 Commencement

This Order comes into force on the day of making.

4 Revocation

The Order made under section 36(1) of the **Plant Biosecurity Act 2010**, and published in Government Gazette G43 on 27 October 2016 at pages 2746–2747 is **revoked**.

5 Definitions

In this Order -

'asparagus stem blight' means the disease caused by the exotic fungus *Phomopsis asparagi* (Sacc.) Bubák.

'host material' means any host plant, agricultural machinery, used package or earth material in which any host plant has grown.

'host plant' means any plant or plant product of the genus Asparagus.

6 Prohibitions, restrictions and conditions

The following prohibitions, restrictions and conditions are specified in relation to the entry or importation of host material.

- (a) The entry or importation into Victoria of any host material is prohibited.
- (b) Sub-clause (a) does not apply if the host material
 - (i) was grown on, sourced from or last used on a property that is located in a State or Territory or part of a State or Territory for which an area freedom certificate, issued by an officer responsible for agriculture in the State or Territory where the host material was grown, sourced or last used, is currently in force certifying that the State or Territory or part of the State or Territory is known to be free of asparagus stem blight; or
 - (ii) is accompanied by a plant health certificate, assurance certificate or plant health declaration, certifying or declaring that the material has been tested or treated in accordance with requirements described in the Schedule; or
 - (iii) enters Victoria under and in accordance with a permit issued by an inspector and there is compliance with any conditions or requirements set out in the permit.

7 Verification of Consignments

Where requested by an inspector, host material imported into Victoria which is required by Clause 6(b)(ii) to be accompanied by a certificate or declaration must be –

- (a) presented to an inspector for inspection; or
- (b) verified by a person accredited to do so by the Department of Economic Development, Jobs, Transport and Resources.

8 Expiry

This Order remains in force for a period of 12 months after the day of making.

Schedule

Host materials -

- (1) in the case of asparagus spears, must undergo
 - (a) packing line treatment, at a minimum concentration at least 50 ppm available chlorine, at a rate of not less than 20 L/min, where the pH is maintained between 6.5 to 7.0; and where the spears remain wet for five minutes after treatment; or
 - (b) hydro cooling treatment after packing at a minimum concentration at least 50 ppm available chlorine, at a rate of not less than 20 L/min, where the pH is maintained between 6.5 to 7.0; and where the spears remain wet for five minutes after treatment.
- (2) In the case of agricultural equipment used in the cultivation, harvesting or transport of host plants, must be
 - (a) cleaned free of earth material and organic matter by
 - (i) brushing; or
 - (ii) high pressure water; or
 - (iii) steam; and
 - (b) inspected and found free of earth material and organic matter.
- (3) in the case of used packages, must be
 - (a) cleaned free of earth material and organic matter by
 - (i) brushing; or
 - (ii) high pressure water; or
 - (iii) steam; and
 - (b) disinfected by dipping or spray rinsing for at least 1 minute with
 - (i) a solution of phenolic disinfectant followed by rinsing with water; or
 - (ii) a solution of at least 50 ppm available chlorine where the pH is maintained between 6.5 and 7.0; and
 - (c) inspected and found free of earth material and organic matter.

Notes:

Section 38 of the Act provides that it is an offence for a person to cause, permit or assist any plant, plant product, plant vector, used equipment, used package, earth material or beehive to enter Victoria in contravention of an importation order under section 36. The maximum penalty of 60 penalty units applies in the case of a natural person, and 300 penalty units in the case of a body corporate.

Terms in this Order that are defined in the Act have that meaning.

Dated 17 October 2017

ROSA CRNOV Acting Chief Plant Health Officer

Retirement Villages Act 1986

SECTION 32

Extinguishment of Retirement Village Charge

I hereby declare that pursuant to section 29 of the **Retirement Villages Act 1986** Retirement Village Charge W030513K, registered on Certificate of Title Volume 07973 Folio 188 on 5 May 1999, under the **Transfer of Land Act 1958**, is extinguished.

Dated 18 October 2017

DR ELIZABETH LANYON Acting Deputy Secretary, Regulation and Acting Director, Consumer Affairs Victoria

Retirement Villages Act 1986

SECTION 39

Cancellation of Retirement Village Notice

I hereby declare that pursuant to section 9 of the **Retirement Villages Act 1986** Retirement Village Notice W030512N, registered on Certificate of Title Vol 07973 Folio 188 on 5 May 1999, under the **Transfer of Land Act 1958**, is cancelled.

Dated 18 October 2017

DR ELIZABETH LANYON

Acting Deputy Secretary, Regulation and Acting Director, Consumer Affairs Victoria

Water Act 1989

GOULBURN-MURRAY WATER CONNECTIONS PROJECT

Notice of Adoption of a Reconfiguration Plan

TO33 RP03

On 17 October 2017, the Connections Reconfiguration Committee, being a committee established by Goulburn–Murray Water under the **Water Act 1989**, determined to adopt Reconfiguration Plan TO33 RP03.

A copy of the Reconfiguration Plan map can be inspected, free of charge, at the Goulburn–Murray Water website at www.connectionsproject.com.au and free of charge, during office hours, at the offices of the Goulburn–Murray Water Connections Project, 55 Welsford Street, Shepparton.

FRANK FISSELER Project Director Connections Project Goulburn–Murray Water Gazette.

Planning and Environment Act 1987

BOROONDARA PLANNING SCHEME

Notice of Approval of Amendment Amendment C229

The Minister for Planning has approved Amendment C229 to the Boroondara Planning Scheme. The Amendment comes into operation on the date this notice is published in the Government

The Amendment updates the Local Planning Policy Framework (LPPF) including a revised Municipal Strategic Statement (MSS) and changes to Local Planning Policies. The Amendment also makes administrative and other minor changes to zones and overlays which have arisen from updating the LPPF.

A copy of the Amendment can be inspected, free of charge, at the Department of Environment, Land, Water and Planning website at www.planning.vic.gov.au/public-inspection and free of charge, during office hours, at the offices of the Boroondara City Council, 8 Inglesby Road, Camberwell.

MATT COHEN
Acting Director
State Planning Services
Department of Environment, Land, Water and Planning

Planning and Environment Act 1987

BOROONDARA PLANNING SCHEME

Notice of Approval of Amendment

Amendment C277

The Minister for Planning has approved Amendment C277 to the Boroondara Planning Scheme.

The Amendment comes into operation on the date this notice is published in the Victoria Government Gazette.

The Amendment corrects an error that occurred during the approval of Amendment C229, by inserting a new Clause 22.09 (Neighbourhood Centres and Commercial Corridors Urban Design Policy) into the Local Planning Policy Framework to facilitate a policy neutral translation of former Clause 22.10 (Neighbourhood Centres and Commercial Corridors Land Use and Urban Design Policy), and updates Clauses 21.02, 21.04 and 21.05 of the Municipal Strategic Statement to reference the new policy.

A copy of the Amendment can be inspected, free of charge, at the Department of Environment, Land, Water and Planning website at www.planning.vic.gov.au/public-inspection and free of charge, during office hours, at the offices of the Boroondara City Council, 8 Inglesby Road, Camberwell.

Planning and Environment Act 1987

COLAC OTWAY PLANNING SCHEME

Notice of Approval of Amendment Amendment C86

The Minister for Planning has approved Amendment C86 to the Colac Otway Planning Scheme.

The Amendment comes into operation on the date this notice is published in the Victoria Government Gazette.

The Amendment implements the 'Colac Township Economic Development, Commercial and Industrial Land Use Strategy 2017' by making various changes to local planning policy, zones and overlays, and including two incorporated documents in the Colac Otway Planning Scheme.

A copy of the Amendment can be inspected, free of charge, at the Department of Environment, Land, Water and Planning website at www.delwp.vic.gov.au/public-inspection and free of charge, during office hours, at the offices of the Colac Otway Shire Council, 2–6 Rae Street, Colac.

MATT COHEN
Acting Director
State Planning Services
Department of Environment, Land, Water and Planning

Planning and Environment Act 1987

GREATER GEELONG PLANNING SCHEME

Notice of Approval of Amendment

Amendment C332

The Minister for Planning has approved Amendment C332 to the Greater Geelong Planning Scheme.

The Amendment comes into operation on the date this notice is published in the Government Gazette.

The Amendment rezones land at 42 Leather Street, Breakwater, from Public Use Zone 1 to the Industrial 1 Zone and applies the Design and Development Overlay Schedule 20 to the land; and rezones part of the land at 350 Boundary Road, Breakwater, from Public Use Zone 1 to the Public Conservation and Resource Zone and from Public Conservation and Resource Zone to the Public Use Zone 1.

The Minister has granted the following permit(s) under Division Five Part Four of the Act:

Permit No.	Description of land
PP1303/2015	42 Leather Street and 350 Boundary Road, Breakwater

A copy of the Amendment can be inspected, free of charge, at the Department of Environment, Land, Water and Planning website at www.planning.vic.gov.au/public-inspection and free of charge, during office hours, at the offices of the Greater Geelong City Council, 100 Brougham Street, Geelong.

Planning and Environment Act 1987

WELLINGTON PLANNING SCHEME

Notice of Approval of Amendment Amendment C92 (Part 2)

The Minister for Planning has approved Amendment C92 (Part 2) to the Wellington Planning Scheme.

The Amendment comes into operation on the date this notice is published in the Victoria Government Gazette.

The Amendment applies the Heritage Overlay to the Federal Coffee Palace (former) at 303–305 Commercial Road, Yarram, replaces the incorporated document 'Wellington Shire Stage 2 Heritage Study, Volume 2: Citations, September 2016' with 'Wellington Shire Stage 2 Heritage Study, Volume 2: Citations, September 2016 (amended August 2017)' to make corrections to the citation for this place, and updates Clause 21.20 and Clause 22.03 to reflect this change.

A copy of the Amendment can be inspected, free of charge, at the Department of Environment, Land, Water and Planning website at www.planning.vic.gov.au/public-inspection and free of charge, during office hours, at the offices of the Wellington Shire Council, 18 Desailly Street, Sale, Victoria.

MATT COHEN
Acting Director
State Planning Services
Department of Environment, Land, Water and Planning

Planning and Environment Act 1987

YARRIAMBIACK PLANNING SCHEME

Notice of Approval of Amendment

Amendment C21

The Minister for Planning has approved Amendment C21 to the Yarriambiack Planning Scheme.

The Amendment comes into operation on the date this notice is published in the Victoria Government Gazette.

The Amendment deletes the Environmental Significance Overlay Schedule 3 from all land in the municipality and amends the list of maps in the Schedule to Clause 61.03.

A copy of the Amendment can be inspected, free of charge, at the Department of Environment, Land, Water and Planning website at www.planning.vic.gov.au/public-inspection and free of charge, during office hours, at the offices of the Minister for Planning and Yarriambiack Shire Council, 34 Lyle Street, Warracknabeal.

Planning and Environment Act 1987

GREATER DANDENONG PLANNING SCHEME

Notice of Lapsing of Amendment Amendment C194 (Part 2)

The City of Greater Dandenong has resolved to abandon Amendment C194 (Part 2) to the Greater Dandenong Planning Scheme.

Amendment C194 (Part 2) abandons part of the Amendment that applies to 10 Homeleigh Road, Keysborough.

The Amendment lapsed on 9 October 2017.

MATT COHEN
Acting Director
State Planning Services
Department of Environment, Land, Water and Planning

Planning and Environment Act 1987

MACEDON RANGES PLANNING SCHEME

Notice of Lapsing of Amendment Amendment C110 (Part 2)

The Macedon Ranges Shire Council has resolved to abandon Amendment C110 (Part 2) to the Macedon Ranges Planning Scheme.

The Amendment C110 (Part 2) proposed to rezone the land bound by Kyneton–Springhill Road, Harpers Lane, Lauriston–Reservoir Road and Harts Lane, Kyneton, from the Farming Zone to the Rural Living Zone and for an area north of Ochiltrees Road, Romsey, apply the Rural Living Zone 2 instead of the Rural Living Zone 1.

The Amendment C110 (Part 2) lapsed on 27 September 2017.

MATT COHEN
Acting Director
State Planning Services
Department of Environment, Land, Water and Planning

Planning and Environment Act 1987

MANNINGHAM PLANNING SCHEME

Notice of Lapsing of Amendment

Amendment C109 (Part 2)

The Manningham City Council has resolved to abandon Amendment C109 (Part 2) to the Manningham Planning Scheme.

Amendment C109 (Part 2) proposed to apply Schedules 2 and 3 to the Special Building Overlay. Amendment C109 (Part 2) lapsed on 26 September 2017.

This page was left blank intentionally

SUBORDINATE LEGISLATION ACT 1994 NOTICE THAT STATUTORY RULES ARE OBTAINABLE

Notice is hereby given under section 17(3) of the **Subordinate Legislation Act 1994** that the following Statutory Rules were first obtainable from SAI Global Bookshop, 85 Buckhurst Street, South Melbourne, on the date specified:

104. Statutory Rule: Metropolitan

Fire Brigades (General) Interim Regulations 2017

Authorising Act: Metropolitan Fire

Brigades Act 1958

Date first obtainable: 24 October 2017

Code C

105. Statutory Rule: Transport (Buses,

Taxi-Cabs and Other Commercial Passenger Vehicles) (Taxi-Cab Industry Accreditation and Other Matters) and (Infringements) Amendment Regulations 2017

Authorising Act: Transport

(Compliance and Miscellaneous) Act

1983

Date first obtainable: 24 October 2017

Code A

PRICING FOR SPECIAL GAZETTE, PERIODICAL GAZETTE AND VICTORIAN LEGISLATION

Retail price varies according to the number of pages in each Victoria Government Special Gazette, Victoria Government Periodical Gazette and Victorian legislation. The table below sets out the prices that apply.

Price Code	No. of Pages (Including cover and blank pages)	Price*
A	1–16	\$4.22
В	17–32	\$6.33
С	33–48	\$8.65
D	49–96	\$13.61
Е	97–144	\$17.51
F	145–192	\$20.78
G	193–240	\$23.95
Н	241–288	\$25.43
I	289–352	\$28.70
J	353–416	\$33.44
K	417–480	\$38.19
L	481–544	\$44.52
M	545–608	\$50.90
N	609–672	\$56.28
О	673–736	\$63.62
P	737–800	\$70.10
#Q	821–886	\$76.22
#R	887–950	\$81.29
#S	951–1016	\$86.83
#T	1017–1080	\$92.21
#U	1081–1146	\$97.75
#V	1147–1210	\$103.50
#W	1211–1276	\$108.88
#X	1277–1340	\$114.78
#Y	1341–1406	\$119.95

Price Code	No. of Pages (Including cover and blank pages)	Price*
#Z	1407–1470	\$125.60
#ZA	1471–1536	\$131.56
#ZB	1537–1610	\$136.57
#ZC	1611–1666	\$142.32
#ZD	1667–1730	\$147.70
#ZE	1731–1796	\$153.66
#ZF	1797–1860	\$159.20
#ZG	1861–1926	\$164.42
#ZH	1927–1990	\$170.38
#ZI	1991–2056	\$175.76

^{*} All prices include GST # Printed as two volumes

bluestar****PRINT

The Victoria Government Gazette is published by Blue Star Print with the authority of the Government Printer for the State of Victoria

© State of Victoria 2017

This publication is copyright. No part may be reproduced by any process except in accordance with the provisions of the Copyright Act.

Address all enquiries to the Government Printer for the State of Victoria
Level 2, 1 Macarthur Street
Melbourne 3002
Victoria Australia

How To Order			
	Retail & Mail Sales	Victoria Government Gazette Ground Floor, Building 8, 658 Church Street, Richmond 3121 DX 106 Melbourne	
	Telephone	(03) 8523 4601	
FAX	Fax	(03) 9600 0478	
	email	gazette@bluestargroup.com.au	

Recommended Retail Price \$2.10 (includes GST)