

Victoria Government Gazette

By Authority of Victorian Government Printer

No. G 51 Thursday 21 December 2017

www.gazette.vic.gov.au

GENERAL

TABLE OF PROVISIONS				
Private Advertisements Aerodrome Landing Fees Act 2003 – Mearabhin Airport Corporation Pty Ltd	2016	Government and Outer Budget Sector Agencies Notices	2921	
Moorabbin Airport Corporation Pty Ltd Estates of Deceased Persons A. B. Natoli Pty Arthur J. Dines & Co. Carew Counsel Daly Legal Donald & Ryan Lawyers G. A. Black & Co.	2916 2916 2916 2916 2917 2917 2917	Orders in Council Crown Land (Reserves); Development Victoria; Land; Land Acquisition and Compensation; Major Sporting Events Obtainables	2964 2976	
Hartwell Legal Harwood Andrews Hunt & Hunt Kingston Lawyers Pty Ltd Lawson Hughes Peter Walsh Lorraine Jones & Associates Matthew Shaw & Associates Moores Rennick & Gaynor Suzanne M. Lyttleton Tragear & Harris Lawyers Tucker Partners	2917 2917 2917 2918 2918 2918 2918 2918 2918 2919 2919			

TABLE OF PROVISIONS

Advertisers Please Note

As from 21 December 2017 The last Special Gazette was No. 451 dated 20 December 2017. The last Periodical Gazette was No. 1 dated 17 May 2017.

How To Submit Copy

- See our webpage www.gazette.vic.gov.au
- or contact our office on 8523 4601 between 8.30 am and 5.30 pm Monday to Friday

GENERAL GAZETTE G52/17 THURSDAY 28 DECEMBER 2017

Please Note:

The final Victoria Government Gazette (General) for 2017 (G52/17) will be published on **Thursday 28 December 2017**.

Copy deadlines:

Private Advertisements

Government and Outer Budget Sector Agencies Notices 9.30 am on Wednesday 20 December 2017

9.30 am on Wednesday 20 December 2017

Office Hours:

The Victoria Government Gazette Office is open during normal office hours over the holiday period, i.e. 8.30 am to 5.30 pm Monday to Friday, excluding public holidays.

Where urgent gazettal is required after hours, arrangements should be made with the Government Gazette Officer on 0419 327 321.

JENNY NOAKES Government Gazette Officer

FIRST GENERAL GAZETTE FOR 2018 THURSDAY 4 JANUARY 2018

Please Note:

The first Victoria Government Gazette (General) for 2018 (G1/18) will be published on **Thursday 4 January 2018**.

Copy deadlines:

Private Advertisements 9.30 am on Friday 29 December 2017

Government and Outer Budget Sector Agencies Notices

9.30 am on Tuesday 2 January 2018

Office Hours:

The Victoria Government Gazette Office is open during normal office hours over the holiday period, i.e. 8.30 am to 5.30 pm Monday to Friday, excluding public holidays.

Where urgent gazettal is required after hours, arrangements should be made with the Government Gazette Officer on 0419 327 321.

JENNY NOAKES Government Gazette Officer

PRIVATE ADVERTISEMENTS

Aerodrome Landing Fees Act 2003

Moorabbin Airport Corporation Pty Ltd gives notice that, under the Aerodrome Landing Fees Act 2003, the following fees have been fixed and operate at Moorabbin Airport from 1 January 2018.

The below fees apply to the use of airside infrastructure and open air parking facilities at Moorabbin Airport. Additional charges may apply for aircraft engaged in Regular Public Transport operations that are using MAC Terminal facilities. The charging unit is 1,000 kg MTOW of the aircraft and includes GST unless otherwise stated.

The charge is:	
Per Calendar Year	\$2,755.00
Per Calendar 6 Months	\$2,125.00
Per Month	\$425.00
Per Day	\$25.00 (aircraft under 7,000 kg MTOW)
Per Day	\$35.00 (aircraft over 7,000 kg MTOW)
Per Day	\$105.00 per landing (balloons) MTOW calculations do not apply to balloons
Per Day	\$515.00 (non VH-registered sport and recreational aircraft)

Moorabbin Airport Conditions of Use – Airport Access Charges 2018 contains full details along with additional charges and available discounts for certain categories of aircraft. This document can be obtained from Moorabbin Airport Corporation Pty Ltd, 66 Bundora Parade, Mentone, Victoria 3194, or www.moorabbinairport.com.au

Re: PHYLLIS ELLEN FOLKES, late of 19 Ligar Street, Stawell, Victoria 3380, deceased.

Creditors, next-of-kin and others having claims in respect of the estate of the deceased, who died on 14 August 2017, are required by the trustees, Joan Irene James and Bryan Charles James, to send particulars to the trustees, care of the undermentioned solicitors, by a date not later than two months from the date of publication hereof, after which date the trustees may convey or distribute the assets, having regard only to the claims of which they have notice.

A. B. NATOLI PTY, solicitors, 24 Cotham Road, Kew 3101.

BOSKO STEFANOVSKI, of 27 Federal Street, Footscray, in the State of Victoria, pensioner, deceased.

Creditors, next-of-kin and others having claims in respect of the estate of the deceased, who died on 18 March 2017, are required by the executrix, Violeta Nackovski, care of Arthur J. Dines & Co., solicitors, 2 Enterprise Drive, Bundoora, in the said State, to send particulars to her by 12 February 2018, after which date the executrix may convey or distribute the assets, having regards only to claims to which she has notice.

Dated 14 December 2017 ARTHUR J. DINES & CO., solicitors, 2 Enterprise Drive, Bundoora 3083.

Re: LAVINIA JANE GARDEN, late of Unit 11, 55 Alexandra Street, East St Kilda, Victoria 3183, retired office manager, deceased.

Creditors, next-of-kin and others having claims in respect of the Will/estate of the abovenamed deceased, who died on 24 May 2017, are required by Janine Valerie Gleeson, the applicant for a Grant of Probate of the last Will of the deceased, to send particulars of their claims to her, care of the undermentioned solicitors, by 5 February 2018, after which date she may convey or distribute the assets, having regard only to the claims of which she then has notice.

CAREW COUNSEL, solicitors, Level 10, 313 La Trobe Street, Melbourne, Victoria 3000.

Tel: (03) 9670 5711, Fax: (03) 9670 2226.

Re: Estate of the late ANTONIO NICOLI BOSCHETTI.

Creditors, next-of-kin and others having claims in respect of the estate of ANTONIO NICOLI BOSCHETTI, late of 28–30 Rymil Court, Altona North, Victoria, foreman, deceased, who died on 9 July 2017, are required by the executor to send particulars of their claim to him, care of the undermentioned solicitors, by 21 February 2018, after which date the said executor will distribute the assets of the deceased, having regard only to the claims of which he then shall have notice.

DALY LEGAL, solicitors,

5 Everage Street, Moonee Ponds, Victoria 3039.

Re: Estate of the late JO-ANNE PATRICIA CARSON, deceased.

Creditors, next-of-kin or others having claims in respect of the estate of JO-ANNE PATRICIA CARSON, late of 59 Bamfield Road, Heidelberg Heights, Victoria, deceased, who died on 28 June 2017, are to send particulars of their claims to the executor, care of the undermentioned solicitors, by 21 February 2018, after which the executor will distribute the assets, having regard only to the claims of which they then have notice.

DALY LEGAL, solicitors,

5 Everage Street, Moonee Ponds, Victoria 3039.

Re: KAYE GAUNT, deceased.

Creditors, next-of-kin and others having claims in respect of the estate of KAYE GAUNT, late of 2 Hitchcock Avenue, Barwon Heads, Victoria, gentlewoman, deceased, who died on 23 September 2017, are required by the executor to send particulars of their claim to him, care of the undermentioned solicitors, by 22 May 2018, after which date the said executor will distribute the assets of the deceased, having regard only to the claims of which he then shall have notice. DONALD & RYAN LAWYERS, solicitors, 304 High Street, Kew 3101.

Re: MARIE PATRICIA ALGER, late of Room 148, The Lodge, Arcare Knox, 478 Burwood Highway, Wantirna South, Victoria, deceased.

Creditors, next-of-kin and others having claims in respect of the estate of the deceased, who died on 5 December 2017, are required by the trustee, Michael Henry Alger, to send particulars to him, care of the undersigned, by 21 February 2018, after which date the trustee may convey or distribute the assets, having regard only to the claims of which the trustee has notice.

G. A. BLACK & CO., solicitors, 222 Maroondah Highway, Healesville 3777.

Trustee Act 1958

SECTION 33 NOTICE

Notice to Claimants

NORMA EMILY McDERMOTT, late of Lynch's Bridge, 44 Market Street, Kensington, Victoria 3031, retired music teacher, deceased.

Creditors, next-of-kin and others having claims in respect of the estate of the deceased, who died on 26 November 2016, are required by Bernard Joseph Welch, care of Hartwell Legal of 8/1 Milton Parade, Malvern, Victoria 3144, the executor of the estate of the deceased, to send particulars of their claims by 22 February 2018, after which date the executor may convey or distribute the assets, having regard only to the claims of which he then has notice.

HARTWELL LEGAL,

8/1 Milton Parade, Malvern, Victoria 3144.

BEATRICE WINIFRED ROOK, late of Uniting AgeWell, 9 Jolimont Road, Forest Hill, Victoria, home duties, deceased.

Creditors, next-of-kin and others having claims in respect of the estate of the deceased, who died on 1 September 2017, are required by Marilyn Joan Donnelly and Reginald Francis Donnelly, the executors of the deceased's Will, to send particulars to them, care of the undermentioned lawyers, by 19 February 2018, after which date the executors may convey or distribute the assets, having regard only to the claims of which they then have notice.

HARWOOD ANDREWS,

70 Gheringhap Street, Geelong 3220.

Trustee Act 1958 SECTION 33 NOTICE

Notice to Claimants

PHILLIP ALLAN ROBINSON, late of Jack Towney Hostel, Unit 2, 5 Stockings Crescent, Gilgandra, New South Wales, retired, deceased. Creditors, next-of-kin and others having claims in respect of the estate of the deceased, who died on 18 July 2017, are required by Equity Trustees Wealth Services Limited of Level 1, 575 Bourke Street, Melbourne, Victoria, the administrator of the estate of the deceased, to send particulars of their claims by 21 February 2018, after which date the executor may convey or distribute the assets, having regard only to the claims of which it then has notice.

HUNT & HUNT, Level 5, 114 William Street, Melbourne, Victoria 3000. Ref. 9619957.

Re: NOVA WORLLEY, late of 128 Spray Street, Rosebud, Victoria, retired, deceased.

Creditors, next-of-kin and others having claims in respect of the estate of NOVA WORLLEY, deceased, who died on 6 September 2017, are required by the trustee, Gay Worlley, to send particulars of their claim to the undermentioned firm by 26 February 2018, after which date the trustee will convey or distribute assets, having regard only to the claims of which she then has notice.

KINGSTON LAWYERS PTY LTD, barristers and solicitors, 8 Station Road, Cheltenham, Victoria 3192.

Creditors, next-of-kin and others having claims in respect of the estate of DAVID LEONARD MOORE, late of 51 Bruce Street, Coburg, Victoria, deceased, who died on 6 March 2016, are required by the trustee, Francesco Acquaro, to send particulars of their claims to the said trustee, care of the undermentioned lawyers, by 21 February 2018, after which date he will convey or distribute the assets, having regard only to the claims of which he then has notice.

LAWSON HUGHES PETER WALSH, lawyers, Level 2, 533 Little Lonsdale Street, Melbourne 3000. emily.purse@lhpw.com.au

Creditors, next-of-kin and others having claims in respect of the estate of ROBERT JOHN WATT, late of 293 Thompsons Road, Lower Templestowe, Victoria, deceased, who Victoria Government Gazette

died on 3 December 2016, are required by the trustee, Norma Ann Watt, to send particulars of their claims to the said trustee, care of her undermentioned solicitors, by 2 March 2018, after which date she will convey or distribute the assets, having regard only to the claims of which she then has notice.

LAWSON HUGHES PETER WALSH, lawyers, Level 2, 533 Little Lonsdale Street, Melbourne 3000.

Re: PAMELA RUTH BARTLETT, deceased.

Creditors, next-of-kin and others having claims in respect of the estate of the deceased, who died on 1 February 2017, are required by the trustees, Rodney Crowther, retired, and Lorraine Jones, solicitor, both care of 900 Main Road, Eltham, Victoria, solicitor, to send particulars to the trustees by 2 March 2018, after which date the trustees may convey or distribute the assets, having regard only to the claims of which the trustees have notice.

LORRAINE JONES & ASSOCIATES, solicitors,

900 Main Road, Eltham 3095.

Re: MARGARET ANNE MARUFF, deceased.

Creditors, next-of-kin and others having claims in respect of the estate of the late MARGARET ANNE MARUFF, late of 22–24 Hartley Road, Wonga Park, Victoria, self-employed businesswoman, deceased, who died on 22 July 2017, are required by the trustee, Rodney Nelson Maruff, to send particulars to him, care of the undermentioned solicitors, by 15 February 2018, after which date the trustee may convey or distribute the assets of the estate, having regard only to the claims of which he then has notice.

MATTHEW SHAW & ASSOCIATES, PO Box 214, Hampton, Victoria 3188.

Re: RYAN PAUL BOURKE, deceased.

Creditors, next-of-kin and others having claims in respect of the estate of the deceased, who died on 2 September 2017, are required by the personal representative, Christie Ann Hall, to send particulars to the personal representative, MOORES, Level 1, 5 Burwood Road, Hawthorn, Victoria 3122.

Re: IVAN JAMES KITCHINGMAN, deceased.

Creditors, next-of-kin and others having claims in respect of the estate of the deceased, who died on 7 October 2017, are required by the personal representatives, Catherine Faye Thurgood and Adam Thurgood, to send particulars to the personal representatives, care of Moores, Level 1, 5 Burwood Road, Hawthorn, Victoria, by 26 February 2018, after which date the personal representatives may convey or distribute the assets, having regard only to the claims of which the personal representatives have notice.

MOORES,

Level 1, 5 Burwood Road, Hawthorn, Victoria 3122.

LILLIAN NETA MEAGHER, late of Mary Mackillop Aged Care, 4 King Street, Hawthorn East, Victoria, retired, deceased.

Creditors, next-of-kin and others having claims in respect of the estate of the abovenamed deceased, who died on 19 August 2017, are required by the executor, Thomas Francis Meagher of 16 Cavendish Drive, Templestowe Lower, Victoria, to send particulars of their claims to him, care of the undersigned, by 21 February 2018, after which date he may convey or distribute the assets, having regard only to the claims of which he then has notice.

RENNICK & GAYNOR, solicitors, 431 Riversdale Road, Hawthorn East, Victoria 3123.

Re: KATHLEEN MARGUERITE HARDEN, late of Cameron Close, Unit 237, 155 Warrigal Road, Burwood, retired, deceased.

Creditors, next-of-kin and others having claims in respect of the estate of the deceased, who died on 24 September 2017, are required by the executors, James Barrett Jacoby and Christopher Andrew Grummet, to send particulars to them, care of the undermentioned lawyer, by a date not later than two months from the date of publication hereof, after which date the executors will convey or distribute the assets, having regard only to the claims of which they then have notice.

SUZANNE M. LYTTLETON, PO Box 2181, St Kilda West, Victoria 3182. Telephone: 9646 4477.

Re: MARGARET CATHERINE CORNWELL, late of 46 Shasta Avenue, Brighton East, Victoria 3187, home duties, deceased.

Creditors, next-of-kin and others having claims in respect of the estate of the deceased, who died 19 October 2017, are required by the executors, Cherry Dianne Fitzpatrick and Bradley James Cornwell, to send particulars to them, care of the undermentioned solicitors, by 25 February 2018, after which date the executors may convey and distribute the assets, having regard only to the claims of which they then have notice.

TRAGEAR & HARRIS LAWYERS, 1/23 Melrose Street, Sandringham 3191.

Re: LIONEL ALEXANDER GILFOYLE EDWARDS, also known as Lionel Alexander Guilfoyle Edwards, late of 72 Wellington Street, Cremorne 3121.

Creditors, next-of-kin and others having claims in respect of the estate of the deceased, who died 18 September 2017, are required by the executor, Lionel Alexander Edwards, to send particulars of their claim to him, care of the undermentioned solicitors, by 1 March 2018, after which date the said executor may convey or distribute the assets, having regard only to the claims of which he then has notice.

TUCKER PARTNERS,

Level 34, 360 Collins Street, Melbourne 3000.

Re: KATHLEEN MARGARET McCAIG, late of 32 Denman Street, Brunswick, Victoria.

Creditors, next-of-kin and others having claims in respect of the estate of the deceased, who died on 9 August 2017, are required to send particulars of their claims to the executor, care of GPO Box 1946, Melbourne, Victoria 3001,

by 9 March 2018, after which date the executor may convey or distribute the assets, having regard only to the claims of which he may then have notice.

WILLS & PROBATE VICTORIA, lawyers, Level 3, 20–22 McKillop Street, Melbourne 3000.

Re: CHRISTOPHER JOHN QUINN, late of 8 Sloans Road, Warrandyte, Victoria.

Creditors, next-of-kin and others having claims in respect of the estate of the deceased, who died on 10 September 2017, are required to send particulars of their claims to the executors, care of GPO Box 1946, Melbourne, Victoria 3001, by 9 March 2018, after which date the executors may convey or distribute the assets, having regard only to the claims of which they may then have notice.

WILLS & PROBATE VICTORIA, lawyers, Level 3, 20–22 McKillop Street, Melbourne 3000.

GOVERNMENT AND OUTER BUDGET SECTOR AGENCIES NOTICES

CITY OF PORT PHILLIP

Notice of Amendment of an Incorporated Document

Notice is given pursuant to section 112(2) of the Local Government Act 1989 that on 21 December 2017 the City of Port Phillip ('Council') made amendments to its Procedures and Protocols Manual 1 September 2013 ('Manual'), to designate that:

- Clause 54 of the City of Port Phillip Local Law (Community Amenity) 1 September 2013 ('Local Law') in respect to prohibiting the consumption and possession of liquor in certain circumstances, apply from 9.00 am on Tuesday 26 December 2017 to 8.00 pm on Thursday 4 January 2018 within the following areas along the foreshore areas within the City of Port Phillip:
 - North of Head Street, Elwood, and South of Ormond Esplanade between St Kilda Street, Elwood, and Glen Huntly Road, Elwood;
 - West of Marine Parade between Glen Huntly Road, Elwood, and Shakespeare Grove, St Kilda;
 - (iii) West of Jacka Boulevard, St Kilda, between Shakespeare Grove and Fitzroy Street;
 - (iv) West of Beaconsfield Parade between Fitzroy Street, St Kilda, and Esplanade East, Port Melbourne;
 - (v) West of Beach Street between Esplanade East, Port Melbourne, and Princes Street, Port Melbourne;
 - (vi) South of Waterfront Place, Port Melbourne, between the Port of Melbourne Authority and Princes Street, Port Melbourne;
 - (vii) South of Beach Street, Port Melbourne, between Princes Street and Beacon Cove; and
 - (viii) South of the Boulevard, Port Melbourne, between Beacon Cove and Todd Road.

Part 54, Alcohol Free Designated Areas, is amended to include the following:

A new provision Part 54.1(i):

'For the period from 9.00 am on Tuesday 26 December 2017 to 8.00 pm on Thursday 4 January 2018 along the foreshore areas within the City of Port Phillip:

- North of Head Street, Elwood, and South of Ormond Esplanade between St Kilda Street, Elwood, and Glen Huntly Road, Elwood;
- West of Marine Parade between Glen Huntly Road, Elwood, and Shakespeare Grove, St Kilda;
- (iii) West of Jacka Boulevard, St Kilda, between Shakespeare Grove and Fitzroy Street;
- (iv) West of Beaconsfield Parade between Fitzroy Street, St Kilda, and Esplanade East, Port Melbourne;
- (v) West of Beach Street between Esplanade East, Port Melbourne, and Princes Street, Port Melbourne;
- (vi) South of Waterfront Place, Port Melbourne, between the Port of Melbourne Authority and Princes Street, Port Melbourne;
- (vii) South of Beach Street, Port Melbourne, between Princes Street and Beacon Cove; and
- (viii) South of the Boulevard, Port Melbourne, between Beacon Cove and Todd Road.'

A new provision Part 54.2(b):

'For the period from 9.00 am on Tuesday 26 December 2017 to 8.00 pm on Thursday 4 January 2018 along the foreshore areas within the City of Port Phillip:

- (i) North of Head Street, Elwood, and South of Ormond Esplanade between St Kilda Street, Elwood, and Glen Huntly Road, Elwood;
- West of Marine Parade between Glen Huntly Road, Elwood, and Shakespeare Grove, St Kilda;
- (iii) West of Jacka Boulevard, St Kilda, between Shakespeare Grove and Fitzroy Street;
- (iv) West of Beaconsfield Parade between Fitzroy Street, St Kilda, and Esplanade East, Port Melbourne;
- (v) West of Beach Street between Esplanade East, Port Melbourne, and Princes Street, Port Melbourne;
- (vi) South of Waterfront Place, Port Melbourne, between the Port of Melbourne Authority and Princes Street, Port Melbourne;
- (vii) South of Beach Street, Port Melbourne, between Princes Street and Beacon Cove; and
- (viii) South of the Boulevard, Port Melbourne, between Beacon Cove and Todd Road.'

The 'Manual' is an incorporated document by reference in the 'Local Law'.

A copy of the Local Law and the incorporated documents is available from Council offices, or from Council's website at www.portphillip.vic.gov.au

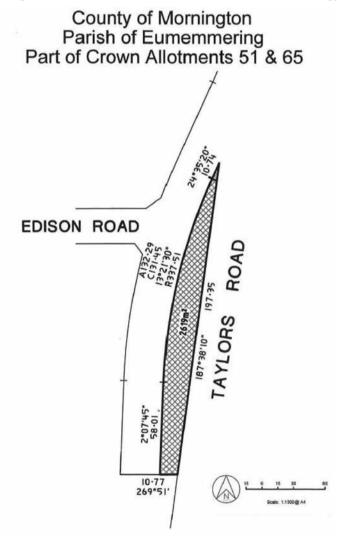
PETER SMITH Chief Executive Officer



ROAD DISCONTINUANCE

Pursuant to section 206 and Schedule 10, Clause 3 of the Local Government Act 1989, the Greater Dandenong City Council, at its ordinary meeting held on 14 August 2017, formed the opinion that part of Taylors Road, Dandenong South, shown cross-hatched on the plan below (Land), is not reasonably required as a road for public use and as such Council resolved to discontinue the road and to retain it and create the land as a reserve.

The Land is to be retained subject to any right, power or interest held by a public authority in the Land in connection with any sewers, drains, pipes, wires or cables under the control of the authority in or near the Land in particular in favour of South East Water and United Energy.

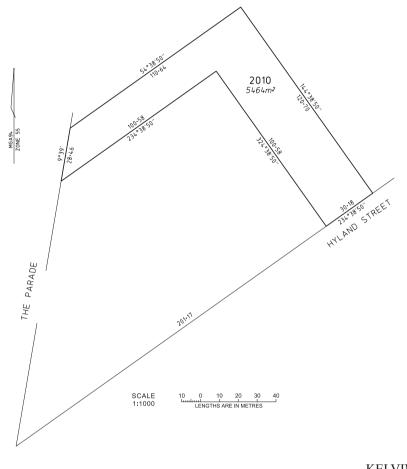


JOHN BENNIE PSM Chief Executive Officer

GREATER GEELONG CITY COUNCIL

Road Discontinuance

Pursuant to section 206 and Schedule 10, Clause 3 of the **Local Government Act 1989**, the Chief Executive Officer of Greater Geelong City Council under powers delegated by the Council by resolution has formed the opinion that the road known as Atkins Street, Fyansford, and as shown marked with 2010 on the plan below, is not reasonably required as a road for public use.



KELVIN SPILLER Chief Executive Officer

CITY OF BALLARAT

Notice of Adoption of Local Laws Community Local Law 2017

Notice is hereby given that, pursuant to section 119 of the Local Government Act 1989, City of Ballarat, at its meeting held on 13 December 2017, resolved to adopt a new Local Law entitled Community Local Law 2017.

The general purpose of this Local Law is to provide for the:

- a) safe and fair use and enjoyment of public places;
- b) safe and fair use of roads;
- c) regulation of street activities;
- d) keeping and control of animals;
- e) fair and reasonable use and enjoyment of private land;
- f) uniform and fair administration of this Local Law;
- g) peace, order and good government of the municipality; and to
- h) revoke Council's Local Law No. 17 endorsed 28 November 2007.

A copy of the Local Law may be inspected at the Phoenix Building, 25 Armstrong Street South, Ballarat Central, during normal office hours and copies may be obtained free of charge. The Local Law may also be viewed on Council's website at www.ballarat.vic.gov.au

The Local Law is to commence on the day after notice of its making appears in the Victoria Government Gazette.

JUSTINE LINLEY Chief Executive Officer



Meeting Procedure Law 2017

Pursuant to the Local Government Act 1989, Manningham City Council, at its meeting held on 12 December 2017, resolved to make the Meeting Procedure Law 2017.

The purpose and general purport of the Law is to:

- revoke the Meeting Procedure Law 2015;
- regulate and control the election of Mayor, Deputy Mayor and Council representatives on external bodies;

- regulate the use of the common seal;
- prohibit unauthorised use of the common seal or any device resembling the common seal;
- regulate proceedings and provide for the orderly and fair conduct of Council Meetings; and
- provide for penalties for non-observance of the provisions of the Law.

The Meeting Procedure Law 2017 may be inspected at the Manningham Civic Centre, 699 Doncaster Road, Doncaster, or viewed online at www.manningham.vic.gov.au

> WARWICK WINN Chief Executive Officer

Creditors, next-of-kin and others having claims against the estate of any of the undermentioned deceased persons are required to send particulars of their claims to State Trustees Limited, ABN 68 064 593 148, of 1 McNab Avenue, Footscray, Victoria 3011, the personal representative, on or before 23 February 2018, after which date State Trustees Limited may convey or distribute the assets, having regard only to the claims of which State Trustees Limited then has notice.

- ALLEN, Peter Leonard, late of Caritas Christi Hospice, 104 Studley Park Road, Kew, Victoria 3101, deceased, who died on 13 October 2017.
- ANDREJKO, Raymond, late of Hammond Care, 294 Kooyong Road, Caulfield, Victoria 3162, deceased, who died on 29 September 2017.
- BAKER, Marilyn, late of 4 Laurie Court, Eaglehawk, Victoria 3556, deceased, who died on 9 October 2017.
- CLINE, Margaret Rose, late of Unit 160, Cherry Tree Retirement Village, 67–81 Maroondah Highway, Croydon, Victoria 3136, deceased, who died on 4 September 2017.
- FRANKE, Phyllis, late of 2 McHarg Place, Beechworth, Victoria 3747, deceased, who died on 9 September 2017.
- GADSDEN, Vanessa, late of Hammond Care TCP, 294 Kooyong Road, Caulfield, Victoria 3162, deceased, who died on 10 August 2017.

- GREENWOOD, Kelvin Jeffrey, late of Princes Park Lodge, 238 High Street, Maryborough, Victoria 3465, deceased, who died on 25 September 2017.
- HENRY, Maurice John, late of 61 Staff Street, Moe, Victoria 3825, deceased, who died on 12 September 2017.
- ILLMAN, Peter, late of Lionsbrae, 29 Everard Road, Ringwood East, Victoria 3135, deceased, who died on 15 September 2017.
- KELLALEA, Glenn, late of Wintringham Hostel, 79 Swallow Street, Port Melbourne, Victoria 3207, deceased, who died on 30 October 2017.
- MITCHELL, Bruce, late of No Fixed Address, deceased, who died on 20 October 2017.
- MURRAY, Ivy Joyce, late of Estia Health Bendigo, 9 Brown Street, Bendigo, Victoria 3550, deceased, who died on 5 March 2017.
- NESTOROWYCZ, Anastasia, also known as Anastasia Pairamidou, late of 51 Comas Grove, Thornbury, Victoria 3071, deceased, who died on 13 July 2017.
- SANDERS, James William, late of Livingstone Gardens, 39 Livingstone Road, Vermont South, Victoria 3133, deceased, who died on 4 November 2017.
- SCHNEIDER, Mark, late of Foley House, 78 Ryan Street, Footscray, Victoria 3011, deceased, who died on 9 October 2017.
- SMALES, Patricia Ethel, late of St Judes Aged Care Services, 381–403 Narre Warren North Road, Narre Warren North, Victoria 3804, deceased, who died on 17 September 2017.

•

- TIEU, Quang Chi, late of Unit 7, 27 Yardley Street, Maidstone, Victoria 3012, deceased, who died on 30 October 2017.
- WRIGHT, Robert James, late of 4 Stephens Street, Burwood, Victoria 3125, deceased, who died on 8 July 2017.

Dated 15 December 2017

EXEMPTION

Application No. H298/2017

The Victorian Civil and Administrative Tribunal has considered an application pursuant to section 89 of the **Equal Opportunity Act 2010** (the Act) by Women's Health Grampians Inc. (the applicant). The application for exemption is to enable the applicant to:

- employ females only;
- provide services, including membership related services, to females only; and
- advertise these matters.

(together, the exempt conduct).

Upon reading the material filed in support of this application, including the affidavit of Marianne Hendron, the Tribunal is satisfied that it is appropriate to grant an exemption from sections 16, 44, 107 and 182 of the Act to enable the applicant to engage in the exempt conduct.

In granting this exemption the Tribunal noted:

- The applicant organisation is funded by the Department of Health and Human Services. It is a community based organisation run by women for women in the Grampians region of Victoria. The applicant's key purposes are to assist women on health issues and to respond to the needs of women who experience disadvantage and discrimination. There is a focus on the needs of women who have limited access to health services including Koori women, women from culturally and linguistically diverse backgrounds, women with disabilities and rural women. It seeks to improve the health and well-being of Victorian women through the development and dissemination of health information and research and through the provision of community and professional education.
- The applicant's services are wide ranging and include: leading and co-ordinating a prevention of violence regional plan which involves the delivery of workplace actions and strategies; providing training and education on matters including family violence awareness and prevention and gender equality to organisations including workplaces, schools, sporting clubs; research and consultancy on key areas of women's health with a focus on access and information for women in the most remote parts of the region as well as women from refugee or migrant backgrounds and women with disabilities; programs for the empowerment and inclusion of women such as programs which assist individual women to participate in economic and social life and develop their life skills.

- The services provided to members of the applicant organisation include access to programs and involvement in the running of the organisation.
- The applicant organisation is headed by a Chief Executive Officer. In addition, the applicant currently employs three full time employees and 10 part time employees. All staff are, from time to time, required to answer telephones or field enquiries from women seeking to use the service. It is appropriate that all staff are women so that clients can be confident that, when contacting the service, they will have their personal and confidential enquiries addressed by a woman. Having all female employees is also consistent with the services being provided to women by women and respect for the women's perspective being attributed the highest priority.
- On the evidence provided, I am satisfied that the services provided by the applicant direct to females who are seeking health and welfare information or who undertake programs which are designed to take account of particular needs and which are intended to assist them to better participate in economic and social life are special needs services under section 88 of the Act. That is because they meet the special needs of the applicant's female clients. I am further satisfied that the exception contained in section 28 of the Act applies in relation to those direct service provision aspects of the exempt conduct. That is because I am satisfied that the services where staff have direct and significant contact with the applicant's clients can be most effectively provided by female staff. However, the evidence does not establish that many of the applicant's other activities such as its policy, research and consultancy services, particularly when offered to other organisations, can be provided most effectively by females. Where I am not satisfied that an exception applies to the services provided by the holder of each role within the applicant organisation but accept that it is preferable that those services be provided by women only, it is appropriate that an exemption be granted. It is also appropriate to ensure that an organisation established to provide the kinds of services set out above, is able to, when appropriate, limit its services to females only.

- The applicant organisation was previously granted an exemption in like terms which expired on 31 October 2017 (A50/2012). In the absence of a further exemption, aspects of the exempt conduct would amount to prohibited discrimination.
- When making decisions about exemptions, the Tribunal is required to give proper consideration to relevant human rights as set out in the **Charter of Human Rights** and **Responsibilities Act 2006** (Charter). Arguably, this exemption limits the right to equality and in particular the right to equal and effective protection against discrimination of males who would wish to be employed by the applicant or who would wish to access services as a client or member. I am satisfied that, in the circumstances discussed above, the limit imposed by this exemption is reasonable and justified under the Charter.

The Tribunal hereby grants an exemption from the operation of sections 16, 44, 107 and 182 of the Act to enable the applicant to engage in the exempt conduct.

This exemption is to remain in force from the day on which notice of the exemption is published in the Government Gazette until 20 December 2022.

Dated 14 December 2017

A. DEA Senior Member

Cemeteries and Crematoria Act 2003 SECTION 41(1)

Notice of Approval of Cemetery Trust Fees and Charges

I, Bryan Crampton, as Delegate of the Secretary to the Department of Health and Human Services for the purposes of section 40(2) of the Cemeteries and Crematoria Act 2003, give notice that I have approved the scales of fees and charges fixed by the following cemetery trust/s. The approved scales of fees and charges will take effect from the date of publication of this notice in the Victoria Government Gazette and will be published on the internet.

The fees will be published on the internet at http://www.health.vic.gov.au/cemeteries and will also be published on the cemetery trust website at http://www.smct.org.au Southern Metropolitan Cemeteries Trust: Bunurong Memorial Park; Cheltenham Memorial Park and Springvale Botanical.

Dated 13 December 2017

BRYAN CRAMPTON Manager Cemetery Sector Governance Support

Cemeteries and Crematoria Act 2003

SECTION 41(1)

Notice of Approval of Cemetery Trust Fees and Charges

I, Bryan Crampton, as Delegate of the Secretary to the Department of Health and Human Services for the purposes of section 40(2) of the **Cemeteries and Crematoria Act 2003**, give notice that I have approved the scales of fees and charges fixed by the following cemetery trust/s.

The approved scales of fees and charges will take effect from the date of publication of this notice in the Victoria Government Gazette and will be published on the internet.

The fees will be published on the internet at http://www.health.vic.gov.au/cemeteries Violet Town

Dated 14 December 2017

BRYAN CRAMPTON Manager Cemetery Sector Governance Support

Electoral Act 2002

CHANGE TO REGISTER OF POLITICAL PARTIES

In accordance with section 51(5)(e) of the **Electoral Act 2002**, I hereby give notice of the following change to the Register of Political Parties.

Name of registered political party: National Party of Australia – Victoria.

New registered officer: Matthew Harris.

Dated 13 December 2015

WARWICK GATELY, AM Victorian Electoral Commission

Environment Protection Act 1970

I, Lily D'Ambrosio, Minister for Energy, Environment and Climate Change and Minister responsible for administering the **Environment Protection Act 1970** (the Act), hereby determine under section 19B(9) of the Act that a significant works approval application is a works approval application that:

- poses public health risks that cannot be adequately assessed and mitigated using the current Victorian policy framework and suite of relevant guidance as documented in the Environment Protection Authority publication 1658 (as updated): and
- the Chief Environmental Scientist, in consultation with the Chief Health Officer, believes that the Environment Protection Authority is unable to assess the public health risks and mitigation measures.

This determination comes into effect on 1 January 2018.

Dated 14 December 2017

HON. LILY D'AMBROSIO MP Minister for Energy, Environment and Climate Change

Food Act 1984

REGISTRATION OF A FOOD SAFETY PROGRAM TEMPLATE

I, Dr Milena Canil, as delegate of the Secretary to the Department of Health and Human Services, under section 19DB of the Food Act 1984 (the Act) –

- 1. state that the template entitled **Red Rooster** Food Safety Program template Version 1 (the template) is registered for use; and
- 2. specify that this template is suitable for use by food businesses trading as **Red Rooster** carried out at, on or from class 2 food premises.

In this instrument –

'class 2 food premises' means food premises declared to be class 2 food premises under section 19C of the Act.

This instrument takes effect on the date it is published in the Government Gazette.

DR MILENA CANIL Senior Manager Food Safety Unit

Geographic Place Names Act 1998

NOTICE OF REGISTRATION OF GEOGRAPHIC NAMES

The Registrar of Geographic Names hereby gives notice of the registration of the undermentioned place names.

Road Naming:

Change Request Number	Road Name	Locality	Naming Authority and Location
103867	Hangar Lane	Moorabbin Airport	Kingston City Council. (Private Road) The road traverses east from Kingston Central Boulevard.
104395	Hillman Road	Middle Creek	Ararat Rural City Council and Pyrenees Shire Council. Formerly a section of the Old Western Highway. The road extends west from Ferntree Gully Road and extends past Waldrons Road.
102867	Hurnall Lane	Great Western	Northern Grampians Shire Council. Formerly a section of unnamed road. The road traverses east from Garden Gully Road.
104978	Fisherman Way	Mornington	Mornington Peninsula Shire Council (Private Road) The road traverses east from King Georges Avenue.
104416	Luxe Lane	Brighton East	Bayside City Council. Formerly an unnamed laneway. The road traverses from Thomas Street through to Centre Road, Brighton East.
103347	Greymead Lane	Silvan	Yarra Ranges Shire Council. The unnamed road begins at Edmund Road, Silvan, and provides access to 30–32A Parker Road, Silvan.
104813	Avery Lane	Leongatha	South Gippsland Shire Council. The unnamed road is located on the northern boundary of 235 South Gippsland Highway and traverses east.
103295	Warralily Boulevard	Armstrong Creek	Greater Geelong City Council. The road connects the existing extents of Warralily Boulevard, which now runs from Torquay Road to Barwon Head Road, Armstrong Creek.
104022	Combs Lane	Merrijig	Mansfield Shire Council. The unnamed road is located at 410–439 Buttercup Road, Merrijig.

104499	Wedgetail Drive	Whittlesea	Whittlesea City Council. A section of Dunmart Boulevard, Whittlesea, will be renamed.
104899	Alpha Lane	Staffordshire Reef	Golden Plains Shire Council. An unnamed road located at adjacent to 109 Dales Road, Staffordshire Reef.
103979	Kiln Lane	Mossiface	East Gippsland Shire Council. An unnamed road located adjacent to 1147 Swan Reach Road, Mossiface.
N/A	Dingley Bypass	Oakleigh South/ Springvale South/ Clayton South/ Clarinda/Heatherton/ Dingley Village	VicRoads. The road begins at the junction of South Road, Bentleigh East, and ends at the junction with Springvale Bypass, Springvale South.

Feature Naming:

Change Request Number	Place Name	Naming Authority and Location
101578	Ted Gearon Bridge	Wangaratta Rural City Council. A footbridge located over Boggy Creek, Wangaratta–Whitfield Road, Moyhu.
105139	Taylor Park	Moira Shire Council. A reserve located at 19A Campbellfield Drive, Yarrawonga.
105062	Harrison Park	Moira Shire Council. A reserve located at 2 Katunga North Road, Katunga.
104461	La Larr Ba Gauwa Park	Department of Environment, Land, Water and Planning. A mountain bike park formerly known as Harcourt Mountain Bike Park, Harcourt.
100508	Harold Alexander Forecourt	City of Port Phillip. A previously unnamed area of land at 195–207 Bank Street, South Melbourne.
102044	Mary Bell Oval	Surf Coast Shire Council. Located at 10 Cemetery Road, Bellbrae.
104753	Charles Spetts Track	Baw Baw Shire Council. A section of Telecom Track, Walhalla will be renamed.
N/A	Lake Bolac (Lake Bolac Information Centre Car Park and Footpath area) Neighbourhood Safer Place	Country Fire Authority Located at Lake Bolac Information Centre Car Park and Footpath area.

N/A	Bright (Pioneer Park Pavilion) Neighbourhood Safer Place	Country Fire Authority Located at Pioneer Park Pavilion, Bright.
N/A	Cudgewa (Cudgewa Recreation Reserve Community Building (Football Netball Club)) Neighbourhood Safer Place	Country Fire Authority Located at the Cudgewa Recreation Reserve Community Building, Cudgewa.
N/A	Red Hill (Red Hill Recreation Reserve Top Oval (closest to Arthurs Seat Road)) Neighbourhood Safer Place	Country Fire Authority Located at Red Hill Recreation Reserve Top Oval.
103514	Taylors Lake	Wimmera Catchment Management Authority (Long-standing name) Located adjacent to Pine Lake, St Helens Plains.
103514	Taylors Lake Outlet Channel	Wimmera Catchment Management Authority (Long-standing name) Located north of Taylors Lake, St Helens Plains.
102571	Fehring Falls	Yarra Ranges Shire Council Located on Fehring Creek, near the township of Tanjil Bren in the Yarra Ranges National Park.
88825	Tunnel Falls	Mitchell Shire Council Located south east of Tunnel Hill in Mount Disappointment State Forest.
89808	Margaret Falls First Tier, Margaret Falls Second Tier, Margaret Falls Third Tier, Margaret Falls Fourth Tier	Mitchell Shire Council Located west of Digger Gully Falls in Mount Disappointment State Forest.

School Naming:

School Name	Naming Authority and Location
Edgars Creek Secondary College	Department of Education and Training A new school entity located at 2 Steen Avenue, Wollert.
Bridgewood Primary School	Department of Education and Training A new school entity located at 115 Bridge Road, Officer.

Change Request Number	Naming Authority	Affected Localities	Location
102674	Mornington Peninsula Shire Council	Capel Sound/ Rosebud	The suburb of Rosebud is to be increased. The south-eastern corner of Capel Sound, known locally as Rosebud Industrial estate will be included into Rosebud. The northern boundary of 190 Boneo Road will form the new suburb boundary, and will continue running south-west to the northern boundary of 40 Colchester Road, where it meets the existing boundary.
103424	Whitehorse City Council	Blackburn South/ Burwood East	The suburb of Burwood East is to be increased. The north-west corner will align to Eley Road, before turning south at the rear of 1–5 Neil Court, Blackburn South, where it meets the existing boundary which remains unchanged.
105084	Mildura Rural City Council	Colignan/ Hattah	The suburb of Colignan is to be increased. The south-eastern corner of Colignan, at the end of Brown Road, Colignan, will extend south along the border with New South Wales before turning south-west at the southern boundary of 2949 Kulkyne Way, Colignan, and the Murray–Kulkyne Park before re-joining the existing boundary.

Localities:

Office of Geographic Names Land Use Victoria 2 Lonsdale Street

Melbourne 3000

CRAIG SANDY Registrar of Geographic Names

Gambling Regulation Act 2003

Section 4.5.16(1)(c)

Notice is hereby given that the Victorian Commission for Gambling and Liquor Regulation approves a variation to the approval of the Australian Football League as a sports controlling body to include the following competitions and events over which it has control:

- all AFL games that fall within the AFL pre-season competition
- AFL Premiership season competition
- AFL Finals series
- Brownlow Medal vote count
- AFLW season competition
- AFLW Finals series
- AFLW Awards
- all AFLX games that fall within the AFLX competition. This notice takes effect on the date of publication.

Magistrates' Court Act 1989

NOTICE SPECIFYING ASSESSMENT AND REFERRAL COURT LIST AT MOORABBIN AND FRANKSTON

Pursuant to section 4S(4) of the **Magistrates' Court Act 1989**, I specify that the Assessment and Referral Court List of the Magistrates' Court of Victoria sit and act at the venues of the Magistrates' Court of Victoria at Moorabbin and Frankston.

Dated 13 December 2017

PETER LAURITSEN Chief Magistrate

Magistrates' Court Act 1989

NOTICE SPECIFYING MAGISTRATE ASSIGNED TO THE FAMILY VIOLENCE COURT DIVISION

Pursuant to section 4H(3) of the **Magistrates' Court Act 1989**, I assign the following magistrate to the Family Violence Court Division of the Magistrates' Court of Victoria: Meagan Keogh

Dated 13 December 2017

PETER LAURITSEN Chief Magistrate

Magistrates' Court Act 1989

MAGISTRATES' COURT VICTORIA

Practice Note No. 4 of 2017

Temporary Closure of the Court House at Ararat

In the 2015–2016 budget, monies were set aside for major renovations to the court house at Ararat.

Owing to the size, it is necessary to close the court house for all work, judicial and administrative, for about seven months. The purpose of this note is to advise of the closure and the transfer of all services to the court house at Stawell.

- 1. Until further notice, from 1 January 2018, the court house at Ararat will be closed.
- 2. From that date, all of the judicial and administrative services conducted at Ararat will be conducted at the court house at Stawell.

Dated 18 December 2017

PETER LAURITSEN Chief Magistrate

Major Sporting Events Act 2009 DECLARATION OF AN EVENT

In pursuance of the powers conferred by section 158 of the **Major Sporting Events Act 2009**, I, John Eren, Minister for Tourism and Major Events, hereby declare the 2018 Australian Football League Grand Final as a Sports Ticketing Event. This declaration only applies for the holding of

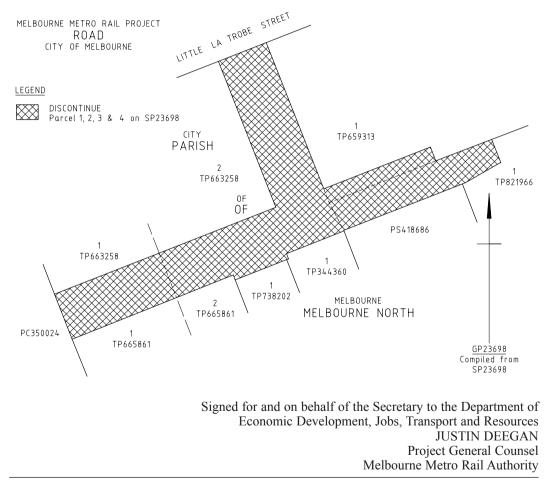
the event in 2018. Dated 11 December 2017

> HON. JOHN EREN MP Minister for Tourism and Major Events

Major Transport Projects Facilitation Act 2009 NOTICE OF DECISION TO DISCONTINUE ROAD

Pursuant to section 186 of the **Major Transport Projects Facilitation Act 2009** ('the Act'), I, Justin Deegan, Project General Counsel, Melbourne Metro Rail Authority (as delegate of the Secretary to the Department of Economic Development, Jobs, Transport and Resources, project authority for the Melbourne Metro Rail Project ('Metro Tunnel')) have made the decision to discontinue part of Corporation Lane CL0112 identified as Parcels 1, 2, 3 and 4 on Gazette Plan GP23698 as road, for the purposes of the Metro Tunnel, and to reserve the land for the purposes of the Metro Tunnel.

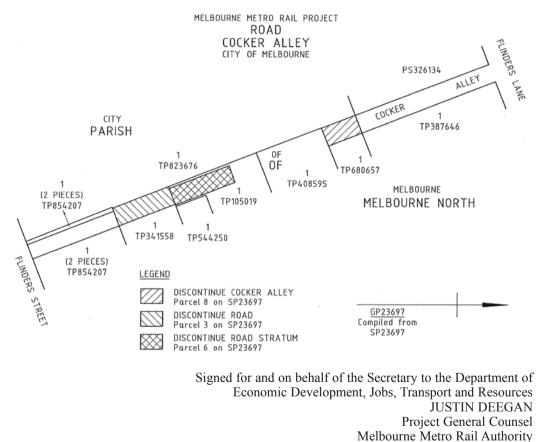
Pursuant to section 189 of the Act, upon publication of this notice, the decision to discontinue as a road part of Corporation Lane CL0112 identified as Parcels 1, 2, 3 and 4 on Gazette Plan GP23698 will take effect and the land will be taken to be temporarily reserved under section 4(1) of the **Crown Land (Reserves) Act 1978** for public purposes, being, in particular, the purposes of the Metro Tunnel.



Major Transport Projects Facilitation Act 2009 NOTICE OF DECISION TO DISCONTINUE ROAD

Pursuant to section 186 of the **Major Transport Projects Facilitation Act 2009** ('the Act'), I, Justin Deegan, Project General Counsel, Melbourne Metro Rail Authority (as delegate of the Secretary to the Department of Economic Development, Jobs, Transport and Resources, project authority for the Melbourne Metro Rail Project ('Metro Tunnel')) have made the decision to discontinue as a road the sections of Cocker Alley, identified as Parcels 3, 6 and 8 on Gazette Plan GP23697, for the purposes of the Metro Tunnel.

Pursuant to section 189 of the Act, upon publication of this notice, the decision to discontinue as a road the sections of Cocker Alley, identified as Parcels 3, 6 and 8 on Gazette Plan GP23697 will take effect and the land will be deemed to be temporarily reserved under section 4(1) of the **Crown Land (Reserves) Act 1978** for public purposes, being, in particular, the purposes of the Metro Tunnel.



Major Transport Projects Facilitation Act 2009

NOTICE UNDER SECTION 211

- TO: Each Utility (defined in section 3 of the **Major Transport Projects Facilitation Act 2009** (Vic.) (the Act)) that owns, operates or controls or may own, operate or control any utility infrastructure (as defined within section 3 of the Act) within the Ballarat Line Upgrade (BLU) project area (as defined below) or within the vicinity of the BLU project area.
- FROM: The Secretary to the Department of Economic Development, Jobs, Transport and Resources (the Secretary).
- 1. The BLU project was declared a project to which the Act applies (other than Parts 3 and 8) on 1 August 2017. The project area for the BLU project was designated pursuant to section 95 of the Act by order published in the Government Gazette on 29 September 2017. A copy of the project area is available at https://www.planning.vic.gov.au/__data/assets/ pdf_file/0024/74526/Attachment-1A-Project-Area-Plans.pdf
- 2. The Secretary is the project authority for the BLU project.
- 3. The scope of the BLU project will involve include:
 - a duplicate track on the northern side of the existing line between Deer Park West Junction and Melton Station;
 - new platforms, carpark and associated pedestrian link at Rockbank Station;
 - a new platform and associated pedestrian link at Bacchus Marsh Station;
 - a new crossing loop, including a new platform and associated pedestrian link, at Ballan Station;
 - a new crossing loop between Bungaree East Junction and Bungaree West Junction on the Bungaree Deviation;
 - a duplicate track on the southern side of the existing line at Warrenheip Junction; and
 - replacement of stabling at Bacchus Marsh Station with stabling at Kerrs Road,
 - along the Ballarat Rail Corridor (collectively, the BLU Works)
- 4. Pursuant to sections 211 and 212 of the Act, the Utility has 30 business days after receipt of this notice to notify the Secretary in writing:
 - a. as to whether the Utility owns, operates or controls utility infrastructure within the BLU project area or the vicinity of the BLU project area; and
 - b. if the Utility does so:
 - i. the nature and location of the utility infrastructure; and
 - ii. whether or not the Utility is of the view that the utility infrastructure will be affected by the BLU Works for the development of the BLU project and how the utility infrastructure will be affected.
- 5. For the purpose of complying with this notice, the Utility may provide the following information on the location of the utility infrastructure:
 - a. plans that show the location of the utility infrastructure within an area of 3 square metres or less; or
 - b. plans that show two or more known locations of the utility infrastructure, such that the Secretary is able to ascertain the precise location of the utility infrastructure.

6. Notification by the Utility in accordance with paragraphs 4 and 5 above should be addressed as follows:

Addressee: Melbourne Metro Rail Authority Address: Level 13, 121 Exhibition Street,

Melbourne, Victoria 3000

Attention: Mark Havryluk

7. If the Utility does not comply with this notice within the notification period referred to in paragraph 4 above, any utility infrastructure owned, operated or controlled by the utility located within the BLU project area or within the vicinity of the BLU project area will be taken to be unnotified utility infrastructure (as defined in section 209 of the Act) for the purposes of Part 7 of the Act.

Signed for and on behalf of the Secretary to the Department of Economic Development, Jobs, Transport and Resources MARK HAVRYLUK Project Director – Ballarat Line Upgrade Melbourne Metro Rail Authority

Marine Safety Act 2010

NOTICE OF BOATING ACTIVITY EXCLUSION ZONE

Gannawarra Shire Council, as the declared waterway manager for the waters of Lake Charm, hereby amends the dates of the following Ski Racing Victoria events on the Notice which was published on 7 September 2017 on page 1954 of the Victoria Government Gazette (G 36) under section 208(2) of the Marine Safety Act 2010.

Event	Date	Time
Point Score 3	20 and 21 January 2018	6.00 am to 6.00 pm each day
Point Score 4	24 and 25 February 2018	6.00 am to 6.00 pm each day
Point Score 5	24 and 25 March 2018	6.00 am to 6.00 pm each day
Point Score 5	24 and 25 March 2018	6.00 am to 6.00 pm each d

Table 1 – Ski Racing Victoria 2017/2018 events

GANNAWARRA SHIRE COUNCIL

Crown Land (Reserves) Act 1978

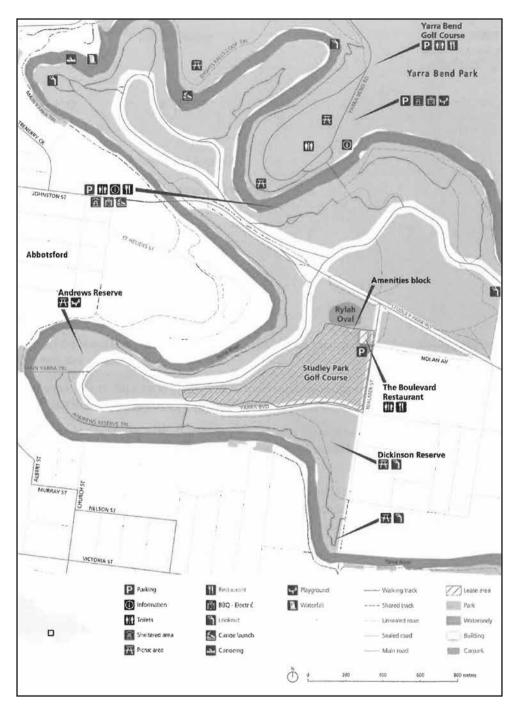
ORDER GIVING APPROVAL TO GRANT A LEASE UNDER SECTIONS 17D AND 17DA

Under sections 17D and 17DA of the **Crown Land (Reserves) Act 1978**, I, Hon. Lily D'Ambrosio MP, Minister for Energy, Environment and Climate Change, being satisfied that there are special reasons which make the granting of a lease reasonable and appropriate in the particular circumstances and to do this will not be substantially detrimental to the use and enjoyment of any adjacent land reserved under the **Crown Land (Reserves) Act 1978**, approve the granting of a lease by Parks Victoria for 'café, licensed restaurant, catering kitchen, function centre, golf course management and ancillary uses' purposes over part of Yarra Bend Park as described in the Schedule below and, in accordance with section 17D(3)(a) of the **Crown Land (Reserves) Act 1978**, state that –

- (a) there are special reasons which make granting a lease reasonable and appropriate in the particular circumstances; and
- (b) to do this will not be substantially detrimental to the use and enjoyment of any adjacent land reserved under the **Crown Land (Reserves) Act 1978**.

SCHEDULE

The area of land hatched on the following plan, being part of the land permanently reserved for 'public park and recreation' purposes by Order in Council of 26 March 1935, (vide Government Gazette dated 3 April 1935, page 1096);



File Reference: 1204312 Dated 14 December 2017

> HON LILY D'AMBROSIO MP Minister for Energy, Environment and Climate Change

Road Management Act 2004

DESIGNATION OF TOW AWAY AREA UNDER SCHEDULE 4 CLAUSE 5 FOR 2018 IRONMAN 70.3 IN GEELONG

Clause 5 of Schedule 4 to the **Road Management Act 2004** provides that a State road authority may move, keep or impound any vehicle that is unlawfully parked or left standing in an area designated by the Minister, (referred to in this instrument as a 'tow-away area'), and may charge the owner of the vehicle a reasonable fee.

For the purposes of that provision, I, Mark Koliba, Regional Director South Western of the Roads Corporation and delegate of the Minister for Roads, designate the locations specified and shown on the attached plan, to be a tow-away area to facilitate the 2018 IRONMAN 70.3, to be held in and around Geelong.

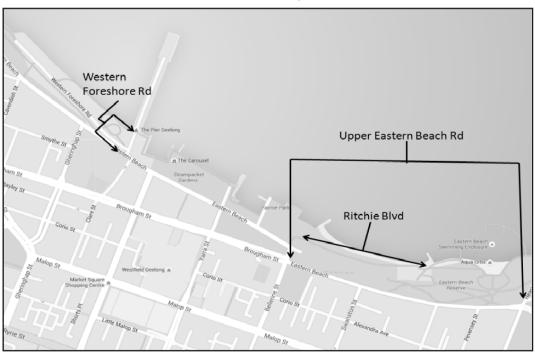
This instrument takes effect at 12.01 am on Sunday 18 February 2018 and expires at 11.59 pm on Sunday 18 February 2018.

- 1 Ritchie Boulevard, Geelong
- 1–72 Upper Eastern Beach Road, Geelong

Western Beach Foreshore Road between Western Beach Road and Cunningham Pier

Dated 11 December 2017

MARK KOLIBA Regional Director South Western, Roads Corporation Delegate of the Minister for Roads



Plan of Tow-Away Area

Road Management Act 2004

DESIGNATION OF TOW AWAY AREA UNDER SCHEDULE 4 CLAUSE 5 THE RAINBOW SERPENT FESTIVAL AT LEXTON

Clause 5 of Schedule 4 to the **Road Management Act 2004** provides that a State road authority may move, keep or impound any vehicle that is unlawfully parked or left standing in an area designated by the Minister (referred to in this instrument as a 'tow-away area'), and may charge the owner of the vehicle a reasonable fee.

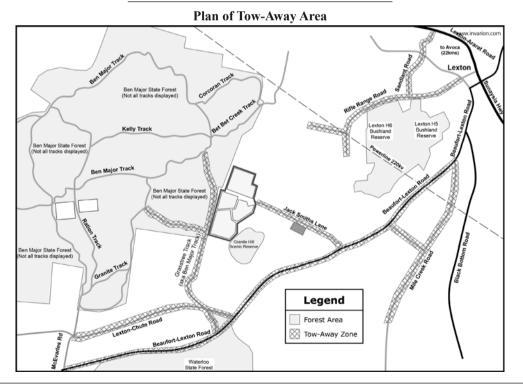
For the purposes of that provision, I, John Merritt, Chief Executive of the Roads Corporation and delegate of the Minister for Roads, designate the locations specified and shown on the attached plan, to be a tow-away area for the Rainbow Serpent Festival.

This instrument takes effect at 12.00 pm on Wednesday 24 January 2018 and expires at 12.00 pm on Tuesday 30 January 2018.

- Jack Smiths Lane
- Grasstree Track
- Lexton-Chute Road between Beaufort-Lexton Road and McErvales Road
- Beaufort-Lexton Road between McErvales Road and Mile Creek Road
- Rifle Range Road
- Sandlant Road
- Mile Creek Road
- Broidys Road

Dated 11 December 2017

JOHN MERRITT Chief Executive Roads Corporation Delegate of the Minister for Roads



Road Management Act 2004

DELEGATION BY THE ROADS CORPORATION

Under section 118(2) of the **Road Management Act 2004**, the Roads Corporation delegates to the Pyrenees Shire Council, in its capacity as a road authority, its powers under section 119A and Clause 5 of Schedule 4 of that Act in respect of the roads listed below, to facilitate the conduct of the Rainbow Serpent Festival.

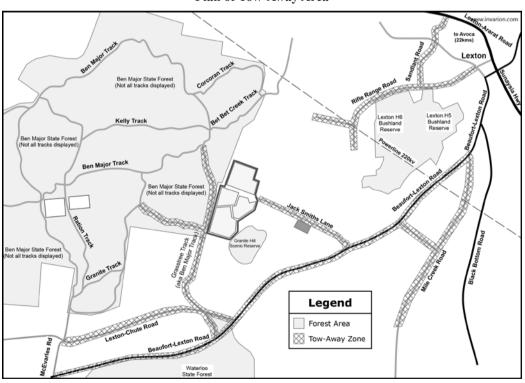
In exercising these powers, the Pyrenees Shire Council must ensure that appropriate signage is in place to provide adequate warning to motorists of tow-away zones. A failure to provide such signage does not invalidate this instrument.

This instrument takes effect at 12.00 pm on Wednesday 24 January 2018 and expires at 12.00 pm on Tuesday 30 January 2018.

- Jack Smiths Lane
- Grasstree Track
- Lexton-Chute Road between Beaufort-Lexton Road and McErvales Road
- Beaufort-Lexton Road between McErvales Road and Mile Creek Road
- Rifle Range Road
- Sandlant Road
- Mile Creek Road
- Broidys Road

Dated 11 December 2017

JOHN MERRITT Chief Executive Roads Corporation



Plan of Tow-Away Area

Road Safety Act 1986

DECLARATION UNDER SECTION 99B(4) IN RELATION TO NON-ROAD ACTIVITIES IN BALLARAT FOR THE CYCLING AUSTRALIA ROAD NATIONAL CHAMPIONSHIPS ON WEDNESDAY 3 JANUARY 2018 TO SUNDAY 7 JANUARY 2018

1 Purpose

The purpose of this Declaration is to exempt participants in the Cycling Australian Road National Championships from specified provisions of the **Road Safety Act 1986** and regulations under that Act with respect to the Event, which is a non-road activity to be conducted on roads listed in Table 2 from Wednesday 3 January 2018 to Sunday 7 January 2018.

2 Authorising provision

This notice is made under section 99B(4) of the **Road Safety Act 1986**. Section 99B(4) provides that the Minister may, on the application of a person proposing to conduct a non-road activity on a highway, by notice published in the Government Gazette, declare that specified provisions of the **Road Safety Act 1986** and of the regulations made under that Act do not apply with respect to the non-road activity specified in the notice during the period specified in the notice.

3 Commencement

This notice takes effect on Wednesday 3 January 2018 at 12.00 pm.

4 Expiry

This notice expires on Sunday 7 January 2018 at 6.00 pm.

5 Definitions

In this notice, unless the context or subject matter otherwise requires -

- a) 'Event' means the Cycling Australian Road National Championships to be held from Wednesday 3 January 2018 to Sunday 7 January 2018; and
- b) 'Participants' means participants in the Event, including officers, members and authorised agents of the Event organiser, whose presence is reasonably required to ensure the safe conduct of the Event.

6 Declaration

I, Bill Glasgow, as delegate of the Minister for Roads, under section 99B(4) of the **Road Safety Act 1986**, declare that the provisions of the **Road Safety Act 1986** and regulations specified in Table 1 do not apply to Participants engaged in activities forming part of the Event on the highway specified in column 1 of Table 2 on the date and during the period specified in column 2 of Table 2.

Table 1

Provisions of the Road Safety Act 1986 and regulations under that Act that do not apply to participants in the Event

Road Safety Road Rules 2009

ALL ROAD RULES

Table 2

Column 1 Highway	Column 2 Date and time
Sturt Street (between Lyons Street and Lydiard Street) Lyons Street (between Sturt Street divided road) Lydiard Street (between Sturt Street divided road)	Wednesday 3 January 2018 (12.00 pm to 10.00 pm)
Warrenheip Street (between Herriott Street and Buninyong–Mt Mercer Road) Buninyong–Mt Mercer Road (between Warrenheip Street and Dereel–Mount Mercer Road) Dereel–Mount Mercer Road (between Buninyong–Mount Mercer Road and turn-around point)	Thursday 4 January 2018 (10.00 am to 5.00 pm) Friday 5 January 2018 (10.00 am to 4.00 pm)
Haddon–Windermere Road between Cuthberts Road and Madden Road Madden Road Smarts Hill Road between Madden Road and Cuthberts Road Cuthberts Road between Smarts Hill Road and Haddon–Windermere Road	Friday 5 January 2018 (9.00 am to 4.00 pm)
Midland Highway (between Ballarat–Buninyong Road and Mount Buninyong Road) Mount Buninyong Road (between Midland Highway and Yendon Number One Road) Yendon Number One Road (between Mount Buninyong Road and Yankee Flat Road) Yankee Flat Road (between Yendon Number One Road and Gear Avenue) Gear Avenue (between Yankee Flat Road and Ballarat–Buninyong Road) East Terrace between Gear Avenue and Residence Drive Residence Drive between East Terrace and University Drive University Drive between Residence Drive and Enterprise Grove Enterprise Grove Wetlands Drive between Enterprise Grove and Gear Avenue Ballarat–Buninyong Road (between Fisken Road and Midland Highway)	Saturday 7 January 2017 (8.00 am to 7.00 pm) Sunday 8 January 2017 (8.00 am to 6.00 pm)

Dated 13 December 2017

BILL GLASGOW Executive Director – Regional Services Roads Corporation Delegate of the Minister for Roads

Road Safety Act 1986

DECLARATION UNDER SECTION 99B(4) IN RELATION TO NON-ROAD ACTIVITIES IN DAYLESFORD FOR THE NEW YEARS EVE GALA PARADE ON SUNDAY 31 DECEMBER 2017

1 Purpose

The purpose of this Declaration is to exempt participants in the Daylesford New Years Eve Gala Parade from specified provisions of the **Road Safety Act 1986** and regulations under that Act with respect to the Event, which is a non-road activity to be conducted on roads listed in Table 2 on Sunday 31 December 2017.

2 Authorising provision

This notice is made under section 99B(4) of the **Road Safety Act 1986**. Section 99B(4) provides that the Minister may, on the application of a person proposing to conduct a non-road activity on a highway, by notice published in the Government Gazette, declare that specified provisions of the **Road Safety Act 1986** and of the regulations made under that Act do not apply with respect to the non-road activity specified in the notice during the period specified in the notice.

3 Commencement

This notice takes effect on Sunday 31 December 2017 at 6.00 pm.

4 Expiry

This notice expires on Sunday 31 December 2017 at 9.30 pm.

5 Definitions

In this notice, unless the context or subject matter otherwise requires -

- a) 'Event' means the Daylesford New Years Eve Gala Parade to be held on Sunday 31 December 2017; and
- b) 'Participants' means participants in the Event, including officers, members and authorised agents of the Event organiser, whose presence is reasonably required to ensure the safe conduct of the Event.

6 Declaration

I, Bill Glasgow, as delegate of the Minister for Roads, under section 99B(4) of the **Road Safety Act 1986**, declare that the provisions of the **Road Safety Act 1986** and regulations specified in Table 1 do not apply to Participants engaged in activities forming part of the Event on the highway specified in column 1 of Table 2 on the date and during the period specified in column 2 of Table 2.

Table 1

Provisions of the Road Safety Act 1986 and regulations under that Act that do not apply to participants in the Event

Road Safety Road Rules 2009

Rule 238	Pedestrians travelling along a road
Rule 264	Wearing of seatbelts by drivers
Rule 265	Wearing of seatbelts by passengers 16 years old or older
Rule 268	How persons must travel in or on a motor vehicle
Rule 298	Driving with a person in a trailer

Table 2

Column 1	<i>Column 2</i>
Highway	Date and time
Duke Street (between Albert Street and Central Springs Road) Albert Street (between Duke Street and Midland Highway) Midland Highway (between Albert Street and Vincent Street) Vincent Street (between Midland Highway and Central Springs Road) Central Springs Road (between Vincent Street and Duke Street)	Sunday 31 December 2017 (6.00 pm to 9.30 pm)

Dated 13 December 2017

BILL GLASGOW Executive Director – Regional Services Roads Corporation Delegate of the Minister for Roads

Safety on Public Land Act 2004

DECLARATION OF PUBLIC SAFETY ZONES

I, Christopher Stephenson, Assistant Chief Fire Officer, Gippsland Region, as delegate of the Secretary to the Department of Environment Land Water and Planning, make the following declaration of public safety zone under section 4(1) of the **Safety on Public Land Act 2004**.

1. Definitions

In this declaration:

- (a) 'the Act' means the Safety on Public Land Act 2004;
- (b) 'the declared public safety zone' means the area declared under clause 2 of this declaration;

2. Declaration of Public Safety Zones

The land to which the declaration refers is the land referred to on the plan filed in the Central Plans Office reference LELG./17-735, which incorporates the Froam campground within the Moornapa State Forest.

3. Purpose for which the area has been declared

The purpose for which the declared public safety zone has been declared is for the maintenance of public safety due to the presence of asbestos in the Froam campsite.

4. **Period of the declaration**

The period for which the declared public safety zone is declared is the period commencing from 20 December 2017 and ending on 30 June 2018 inclusive.

5. Activities prohibited

The activities that are prohibited in the declared public safety zones are:

- (a) Knowingly entering a declared public safety zone during a period when access is prohibited; and
- (b) Knowingly remaining in or being present in a declared public safety zone during a period when access is prohibited.

6. Periods when access is prohibited

The times during which access to the declared public safety zone is prohibited is the period of declaration.

7. Exempt persons or classes of person

Pursuant to section 5(2) of the Act, the following persons or classes of person are exempt from the operation of this declaration:

(a) Employees, agents and contractors of the Department of Environment Land Water and Planning engaged in carrying out their functions with authorisation from the Department of Environment, Land, Water and Planning Macalister District Manager.

Dated 14 December 2017

Executed by the Secretary to the Department of Environment, Land, Water and Planning by being signed by its delegate CHRISTOPHER STEPHENSON Assistant Chief Fire Officer, Gippsland Region, pursuant to a delegation made under section 11(2) of the **Conservation, Forests and Lands Act 1987** and dated 3 November 2016

Notes:

- In addition to the above persons or classes of person exempted under section 5(2), section 9 of the Safety on Public Land Act 2004 provides that a public safety zone declaration does not apply to the following:
 - the Secretary;
 - an authorised officer;
 - a utility engaged in the carrying out of its functions in a State forest;
 - a transport authority engaged in the carrying out of its functions in a State forest;
 - a person or class of person authorised under section 10 of the Safety on Public Land Act 2004 to be in the public safety zone.

Subordinate Legislation Act 1994

NOTICE OF PREPARATION OF REGULATORY IMPACT STATEMENT

Proposed Firearms Regulations 2018

Notice is given in accordance with section 11 of the **Subordinate Legislation Act 1994** that a Regulatory Impact Statement (RIS) has been prepared to assess the impact of the proposed Firearms Regulations 2018 (the proposed Regulations).

The proposed Regulations are to be made under the **Firearms Act 1996** (the Act). The Act principally governs the regulation of firearms in Victoria. In line with the Act, the overarching objective of the proposed Regulations is to promote public safety and peace, while balancing the needs of legitimate firearm users and owners.

The specific objectives of the proposed Regulations are to prescribe:

- fees for applications, issue and renewal of licences and for permits granted under the Act and for applications for review of decisions of the Chief Commissioner;
- devices that are excluded from the definition of 'firearm';

- the particulars to be entered on firearm dealers' and collectors' registers;
- offences in respect of which infringement notices may be issued;
- requirements for certain uses of firearms on private land;
- the manner in which searches without warrant may be conducted; and
- other matters necessary to give effect to the Act.

In relation to the fees provided by the proposed Regulations, the proposed fee schedule would: modify the fee structure and levels towards full cost recovery; maintain the primary production waiver; keep fees for junior licences, provisional licences and decision reviews at their existing levels; and introduce a discount for pensioners and the aged.

The RIS provides a number of fee options and non-fee options and examines the costs and benefits of the proposed Regulations and possible alternatives. These options are assessed against a number of criteria, with the RIS concluding that the proposed Regulations should be preferred.

Copies of the RIS and the proposed Regulations may be obtained from the Victorian Government's online consultation platform at https://engage.vic.gov.au/firearmsregulations or by emailing firearmsregulationreview@justice.vic.gov.au.

Public comments and submissions are invited on the proposed Regulations and in response to information provided in the RIS.

All comments must be in writing and include the submitter's name, affiliation (where appropriate) and a contact address or email address. Submissions can be made online at engage.vic. gov.au/firearmsregulations; by email to firearmsregulationreview@justice.vic.gov.au; or by post to: Firearms Regulation Review, Police Policy and Governance, Department of Justice and Regulation, GPO Box 4356, Melbourne, Victoria 3001.

Written comments and submissions should be forwarded by no later than 5.00 pm AEST, 25 January 2018. Please note that all comments and submissions received will be treated as public documents.

LISA NEVILLE Minister for Police

BANYULE PLANNING SCHEME

Notice of Approval of Amendment

Amendment C108

The Minister for Planning has approved Amendment C108 to the Banyule Planning Scheme.

The Amendment comes into operation on the date this notice is published in the Government Gazette.

The Amendment implements the findings of the Banyule Integrated Transport Plan 2015–2035 and the Heidelberg Central & Bell Street Mall Parking Plan, April 2016, introducing 2 schedules to the Parking Overlay and making related changes to the Banyule Planning Scheme.

A copy of the Amendment can be inspected, free of charge, at the Department of Environment, Land, Water and Planning website at www.planning.vic.gov.au/public-inspection and free of charge, during office hours, at the offices of the Banyule City Council, 275 Upper Heidelberg Road, Ivanhoe.

> MATT COHEN Acting Director State Planning Services Department of Environment, Land, Water and Planning

Planning and Environment Act 1987

BASS COAST PLANNING SCHEME

Notice of Approval of Amendment

Amendment C147

The Minister for Planning has approved Amendment C147 to the Bass Coast Planning Scheme.

The Amendment comes into operation on the date this notice is published in the Victoria Government Gazette.

The Amendment amends Clause 21.02 and Clause 21.10 of the Municipal Strategic Statement to include the findings of the Bass Coast Shire Open Space Plan Review 2016 and introduces it as a reference document and amends the Schedule to Clause 52.01 to include a five per cent public open space contribution.

A copy of the Amendment can be inspected, free of charge, at the Department of Environment, Land, Water and Planning website at www.planning.vic.gov.au/public-inspection and free of charge, during office hours, at the offices of the Bass Coast Shire Council, 76 McBride Avenue, Wonthaggi.

> MATT COHEN Acting Director State Planning Services Department of Environment, Land, Water and Planning

Planning and Environment Act 1987

BOROONDARA PLANNING SCHEME

Notice of Approval of Amendment

Amendment C262

The Minister for Planning has approved Amendment C262 to the Boroondara Planning Scheme.

The Amendment comes into operation on the date this notice is published in the Victoria Government Gazette.

The Amendment corrects a number of anomalies related to the Heritage Overlay in the Boroondara Planning Scheme.

A copy of the Amendment can be inspected, free of charge, at the Department of Environment, Land, Water and Planning website at www.planning.vic.gov.au/public-inspection and free of charge, during office hours, at the offices of the Boroondara City Council, Planning Counter, 8 Inglesby Road, Camberwell.

> MATT COHEN Acting Director State Planning Services Department of Environment, Land, Water and Planning

Planning and Environment Act 1987

BOROONDARA PLANNING SCHEME

Notice of Approval of Amendment

Amendment C273

The Minister for Planning has approved Amendment C273 to the Boroondara Planning Scheme.

The Amendment comes into operation on the date this notice is published in the Victoria Government Gazette.

The Amendment introduces an interim Heritage Overlay (HO753) to 40 and 41 Charles Street in Kew (Trinity Grammar School), within defined curtilages, until 31 December 2018.

A copy of the Amendment can be inspected, free of charge, at the Department of Environment, Land, Water and Planning website at www.planning.vic.gov.au/public-inspection and free of charge, during office hours, at the offices of the Boroondara City Council, 8 Inglesby Road, Camberwell.

> MATT COHEN Acting Director State Planning Services Department of Environment, Land, Water and Planning

Planning and Environment Act 1987

BULOKE PLANNING SCHEME

Notice of Approval of Amendment

Amendment C33

The Minister for Planning has approved Amendment C33 to the Buloke Planning Scheme.

The Amendment comes into operation on the date this notice is published in the Victoria Government Gazette.

The Amendment rezones land at 14 Cumming Avenue, Birchip, and 15 Sherwood Street, Birchip, from the Public Use Zone – Service and Utility and the Township Zone to the Commercial 1 Zone.

A copy of the Amendment can be inspected, free of charge, at the Department of Environment, Land, Water and Planning website at www.planning.vic.gov.au/public-inspection and free of charge, during office hours, at the offices of the Buloke Shire Council, 367 Broadway, Wycheproof.

CAMPASPE PLANNING SCHEME

Notice of Approval of Amendment

Amendment C104

The Minister for Planning has approved Amendment C104 to the Campaspe Planning Scheme.

The Amendment comes into operation on the date this notice is published in the Victoria Government Gazette.

The Amendment:

- rezones land north and south of Brecon Court, south of Scott Road and west of Mary Ann Road from Rural Living Zone to Farming Zone, Schedule 1 as shown on Planning Scheme Map No. 7;
- applies the Rural Living Zone, Schedule 2 to land in the Rural Living Zone generally along Brecon Court and bounded by Mary Ann Road in the west, Kelsh Road in the south, Simmie Road in the east and the Murray Valley Highway and the Echuca–Toolamba Railway Line in the north as shown on Planning Scheme Map Nos 7 and 12;
- applies the Rural Living Zone, Schedule 1 to land in the Rural Living Zone at Kyabram and in the southern region of Rushworth (including Waranga Shores) as shown on Planning Scheme Map Nos 24, 25, 26, 33, 35, 37, 38 and 39;
- applies the Development Plan Overlay to land generally bounded by Mary Ann Road in the west, Kelsh Road in the south, Simmie Road in the east and the Murray Valley Highway, Echuca Racecourse and the Echuca–Toolamba Railway Line in the north;
- amends Clause 21.09 of the Municipal Strategic Statement to delete the reference to 'subject to future investigation' on the Echuca Town Structure Plan No. 3 and to include a new implementation action and reference document;
- replaces the Schedule to Clause 35.03 (Rural Living Zone) with a new Schedule 1;
- inserts a new Schedule 2 to Clause 35.03 to specify minimum subdivision areas and minimum areas for which no permit is required to use land for a dwelling;
- inserts a new Schedule 10 to Clause 43.04 (Development Plan Overlay) to guide the form and future development of land within the Echuca South East Rural Living Precinct; and
- replaces the Schedule to Clause 61.03 to insert a new Planning Scheme Map No. 12DPO into the Campaspe Planning Scheme.

A copy of the Amendment can be inspected, free of charge, at the Department of Environment, Land, Water and Planning website at www.planning.vic.gov.au/public-inspection and free of charge, during office hours, at the offices of the Campaspe Shire Council, Civic Centre, corner of Hare and Heygarth Streets, Echuca.

> MATT COHEN Acting Director State Planning Services Department of Environment, Land, Water and Planning

Planning and Environment Act 1987 CARDINIA PLANNING SCHEME Notice of Approval of Amendment Amendment C223

The Minister for Planning has approved Amendment C223 to the Cardinia Planning Scheme.

The Amendment comes into operation on the date this notice is published in the Victoria Government Gazette.

The Amendment amends the Schedule to the Heritage Overlay at Clause 43.01 by applying heritage controls to land at 231 Dalmore Road, Dalmore (HO275).

A copy of the Amendment can be inspected, free of charge, at the Department of Environment, Land, Water and Planning website at www.planning.vic.gov.au/public-inspection and free of charge, during office hours, at the offices of the Cardinia Shire Council, 20 Siding Avenue, Officer.

> MATT COHEN Acting Director State Planning Services Department of Environment, Land, Water and Planning

Planning and Environment Act 1987

BANYULE, FRANKSTON, KINGSTON, KNOX, MANNINGHAM, MAROONDAH, MORELAND, NILLUMBIK, WHITTLESEA, AND YARRA RANGES PLANNING SCHEMES

Notice of Approval of Amendment

Amendment GC76

The Minister for Planning has approved Amendment GC76 to the Banyule, Frankston, Kingston, Knox, Manningham, Maroondah, Moreland, Nillumbik, Whittlesea, and Yarra Ranges Planning Schemes.

The Amendment comes into operation on the date this notice is published in the Victoria Government Gazette.

The Amendment introduces a maximum building height for dwellings and residential buildings consistent with heights specified in existing overlays, where these heights exceed the default height in the General Residential Zone. The Amendment also removes local variations to the Neighbourhood Residential Zone which specify a maximum number of dwellings on a Lot, a maximum building height of 9 metres for dwellings and residential buildings and additional height exemptions for slope or land liable to flooding.

A copy of the Amendment can be inspected, free of charge, at the Department of Environment, Land, Water and Planning website at www.planning.vic.gov.au/public-inspection and free of charge, during office hours, at the offices of the Minister for Planning, 8 Nicholson Street, East Melbourne, Victoria 3002.

MATT COHEN Acting Director State Planning Services Department of Environment, Land, Water and Planning

Planning and Environment Act 1987

CASEY PLANNING SCHEME

GREATER DANDENONG PLANNING SCHEME

Notice of Approval of Amendment

Amendment GC87

The Minister for Planning has approved Amendment GC87 to the Casey and Greater Dandenong Planning Schemes.

The Amendment comes into operation on the date this notice is published in the Government Gazette.

The Amendment corrects an error in the 'Abbotts Road Level Crossing Removal Project Incorporated Document, November 2017' (incorporated document) by including the project area maps referred to in Clause 3.0 of the incorporated document.

A copy of the Amendment can be inspected, free of charge, at the Department of Environment, Land, Water and Planning website at www.planning.vic.gov.au/public-inspection and free of charge, during office hours, at the offices of Greater Dandenong City Council, Level 2, 225 Lonsdale Street, Dandenong, and Casey City Council, Narre Warren Customer Service Centre, Bunjil Place, Patrick Northeast Drive, Narre Warren.

> MATT COHEN Acting Director State Planning Services Department of Environment, Land, Water and Planning

Planning and Environment Act 1987

GLEN EIRA PLANNING SCHEME

Notice of Approval of Amendment

Amendment C154

The Minister for Planning has approved Amendment C154 to the Glen Eira Planning Scheme.

The Amendment comes into operation on the date this notice is published in the Victoria Government Gazette.

The Amendment extends interim Schedules 8 and 9 to Clause 43.02 – Design and Development Overlay (DDO8 and DDO9), applying to the Bentleigh and Carnegie Activity Centres until 31 December 2018 and corrects wording at Clause 22.08 and the Schedule to Clause 45.01.

A copy of the Amendment can be inspected, free of charge, at the Department of Environment, Land, Water and Planning website at www.planning.vic.gov.au/public-inspection and free of charge, during office hours, at the offices of the City of Glen Eira, corner Glen Eira and Hawthorn Roads, Caulfield.

> MATT COHEN Acting Director State Planning Services Department of Environment, Land, Water and Planning

Planning and Environment Act 1987

GLENELG PLANNING SCHEME

Notice of Approval of Amendment

Amendment C94

The Minister for Planning has approved Amendment C94 to the Glenelg Planning Scheme.

The Amendment comes into operation on the date this notice is published in the Victoria Government Gazette.

The Amendment corrects errors and anomalies in the Glenelg Planning Scheme maps and ordinance.

A copy of the Amendment can be inspected, free of charge, at the Department of Environment, Land, Water and Planning website at www.planning.vic.gov.au/public-inspection and free of charge, during office hours, at the offices of the Glenelg Shire Council, 71 Cliff Street, Portland, Victoria 3305.

GOLDEN PLAINS PLANNING SCHEME

Notice of Approval of Amendment

Amendment C76

The Minister for Planning has approved Amendment C76 to the Golden Plains Planning Scheme.

The Amendment comes into operation on the date this notice is published in the Government Gazette.

The Amendment inserts a new Local Planning Policy Framework, including a new Municipal Strategic Statement to implement the recommendations of the Golden Plains Local Planning Policy Framework Review – Background, Issues and Review Report, July 2016. Schedule 1 to Clause 42.01 – Environmental Significance Overlay is amended to relocate content from the Local Planning Policy Framework.

A copy of the Amendment can be inspected, free of charge, at the Department of Environment, Land, Water and Planning website at www.planning.vic.gov.au/public-inspection and free of charge, during office hours, at Golden Plains Shire, 2 Pope Street, Bannockburn, Victoria 3331.

> MATT COHEN Acting Director State Planning Services Department of Environment, Land, Water and Planning

Planning and Environment Act 1987

GREATER DANDENONG PLANNING SCHEME

Notice of Approval of Amendment

Amendment C182 (Part 1)

The Minister for Planning has approved Amendment C182 (Part 1) to the Greater Dandenong Planning Scheme.

The Amendment comes into operation on the date this notice is published in the Victoria Government Gazette.

The Amendment implements recommendations of the Greater Dandenong Residential Planning Policy and Controls Project 2015, by amending Clause 21 and Clause 22 of the Municipal Strategic Statement, amending the schedules to the residential zones and rezoning land within Dandenong, Springvale and Noble Park.

A copy of the Amendment can be inspected, free of charge, at the Department of Environment, Land, Water and Planning website at www.planning.vic.gov.au/public-inspection and free of charge, during office hours, at the offices of the City of Greater Dandenong, 225 Lonsdale Street, Dandenong.

GREATER DANDENONG PLANNING SCHEME

Notice of Approval of Amendment

Amendment C204

The Minister for Planning has approved Amendment C204 to the Greater Dandenong Planning Scheme.

The Amendment comes into operation on the date this notice is published in the Government Gazette.

The Amendment corrects obvious errors in Clause 21.03, Clause 21.04 and Clause 22.09 and residential zone schedules.

A copy of the Amendment can be inspected, free of charge, at the Department of Environment, Land, Water and Planning website at www.planning.vic.gov.au/public-inspection and free of charge, during office hours, at the offices of the City of Greater Dandenong, 225 Lonsdale Street, Dandenong.

> MATT COHEN Acting Director State Planning Services Department of Environment, Land, Water and Planning

Planning and Environment Act 1987

GREATER GEELONG PLANNING SCHEME

Notice of Approval of Amendment

Amendment C327

The Minister for Planning has approved Amendment C327 to the Greater Geelong Planning Scheme.

The Amendment comes into operation on the date this notice is published in the Victoria Government Gazette.

The Amendment rezones approximately 28 hectares of land in Portarlington bounded by Geelong–Portarlington Road, Batman Road, Allens Road and Tower Road from Farming Zone to General Residential Zone Schedule 1, and applies Development Plan Overlay Schedule 36 and Design and Development Overlay Schedule 14 to enable future residential development to the land.

A copy of the Amendment can be inspected, free of charge, at the Department of Environment, Land, Water and Planning website at www.planning.vic.gov.au/public-inspection and free of charge, during office hours, at the offices of the Greater Geelong City Council, 100 Brougham Street, Geelong.

GREATER GEELONG PLANNING SCHEME

Notice of Approval of Amendment

Amendment C338

The Minister for Planning has approved Amendment C338 to the Greater Geelong Planning Scheme.

The Amendment comes into operation on the date this notice is published in the Government Gazette.

The Amendment rezones part of the land at 176–194 Thornhill Road, Highton, from Public Use Zone Schedule 1 (Service and Utility) to General Residential Zone Schedule 1, and applies the Design and Development Overlay Schedule 14 to the rezoned portion of land.

The Minister has granted the following permit(s) under Division Five Part Four of the Act:

Permit No.	Description of land	
PP-1418-2015	176–194 Thornhill Road, Highton	

A copy of the Amendment can be inspected, free of charge, at the Department of Environment, Land, Water and Planning website at www.planning.vic.gov.au/public-inspection and free of charge, during office hours, at the offices of the Greater Geelong City Council, 100 Brougham Street, Geelong.

> MATT COHEN Acting Director State Planning Services Department of Environment, Land, Water and Planning

Planning and Environment Act 1987

GREATER GEELONG PLANNING SCHEME

Notice of Approval of Amendment

Amendment C351 (Part 1)

The Minister for Planning has approved Amendment C351 (Part 1) to the Greater Geelong Planning Scheme.

The Amendment comes into operation on the date this notice is published in the Victoria Government Gazette.

The Amendment applies Public Acquisition Overlay Schedule 7 to part of the land located at 732–770 Banks Road, Ocean Grove.

A copy of the Amendment can be inspected, free of charge, at the Department of Environment, Land, Water and Planning website at www.planning.vic.gov.au/public-inspection and free of charge, during office hours, at the offices of the Greater Geelong City Council, 100 Brougham Street, Geelong.

GREATER GEELONG PLANNING SCHEME

Notice of Approval of Amendment

Amendment C356

The Minister for Planning has approved Amendment C356 to the Greater Geelong Planning Scheme.

The Amendment comes into operation on the date this notice is published in the Government Gazette.

The Amendment rezones a portion of the land at 42–44 Ponds Drive and 60 Forest Road North, Lara, from Urban Floodway Zone to General Residential Zone Schedule 1, and applies a Special Building Overlay to part of the land.

The Minister has granted the following permit(s) under Division Five Part Four of the Act:

Permit No.	Description of land	
PP-1027/2016	42-44 Ponds Drive and 60 Forest Road North, Lara	

A copy of the Amendment can be inspected, free of charge, at the Department of Environment, Land, Water and Planning website at www.planning.vic.gov.au/public-inspection and free of charge, during office hours, at the offices of the Greater Geelong City Council, 100 Brougham Street, Geelong.

> MATT COHEN Acting Director State Planning Services Department of Environment, Land, Water and Planning

Planning and Environment Act 1987

GREATER GEELONG PLANNING SCHEME

Notice of Approval of Amendment

Amendment C358

The Minister for Planning has approved Amendment C358 to the Greater Geelong Planning Scheme.

The Amendment comes into operation on the date this notice is published in the Victoria Government Gazette.

The Amendment introduces a site-specific provision that enables the three existing ground-level commercial tenancies at 55, 57 and 59 Kilgour Street, Geelong, to be used for Office, Shop (other than Adult sex bookshop), and Food and Drink Premises (other than Hotel and Tavern) without a planning permit.

A copy of the Amendment can be inspected, free of charge, at the Department of Environment, Land, Water and Planning website at www.planning.vic.gov.au/public-inspection and free of charge, during office hours, at the offices of the Greater Geelong City Council, 100 Brougham Street, Geelong.

GREATER GEELONG PLANNING SCHEME

Notice of Approval of Amendment

Amendment C369

The Minister for Planning has approved Amendment C369 to the Greater Geelong Planning Scheme.

The Amendment comes into operation on the date this notice is published in the Victoria Government Gazette.

The Amendment applies a Public Acquisition Overlay Schedule 3 to the required additional land at Drysdale to facilitate the development of the Drysdale Bypass Project. The Amendment amends Clause 21.14, introduces site-specific controls under the schedules to Clauses 52.03 and 52.17, and introduces the Incorporated Document 'Drysdale Bypass – November 2017' in the Schedule to Clause 81.01.

A copy of the Amendment can be inspected, free of charge, at the Department of Environment, Land, Water and Planning website at www.planning.vic.gov.au/public-inspection and free of charge, during office hours, at the office of VicRoads, 180 Fyans Street, Geelong.

> MATT COHEN Acting Director State Planning Services Department of Environment, Land, Water and Planning

Planning and Environment Act 1987

HUME PLANNING SCHEME

Notice of Approval of Amendment

Amendment C220

The Minister for Planning has approved Amendment C220 to the Hume Planning Scheme.

The Amendment comes into operation on the date this notice is published in the Victoria Government Gazette.

The Amendment rezones land at 46 and 48 Macedon Street, Sunbury, from Commercial 1 Zone (C1Z) to Public Use Zone Schedule 6 – Local Government (PUZ6) and applies the Environmental Audit Overlay (EAO).

A copy of the Amendment can be inspected, free of charge, at the Department of Environment, Land, Water and Planning website at www.planning.vic.gov.au/public-inspection and free of charge, during office hours, at the offices of the Hume City Council, 1079 Pascoe Vale Road, Broadmeadows.

MATT COHEN Acting Director State Planning Services Department of Environment, Land, Water and Planning

Planning and Environment Act 1987 LATROBE PLANNING SCHEME Notice of Approval of Amendment Amendment C85

The Minister for Planning has approved Amendment C85 to the Latrobe Planning Scheme.

The Amendment comes into operation on the date this notice is published in the Victoria Government Gazette.

The Amendment rezones Lot 1 on PS634891, north of Crinigan Road, Morwell, from the Farming Zone to the General Residential Zone Schedule 1, and applies the Development Plan Overlay Schedule 5 Residential Growth Areas to the land to facilitate development in accordance with the approved 'Crinigan Road Development Plan 2012'.

A copy of the Amendment can be inspected, free of charge, at the Department of Environment, Land, Water and Planning website at www.planning.vic.gov.au/public-inspection and free of charge, during office hours, at the offices of the Latrobe City Council, 141 Commercial Road, Morwell, Victoria.

> MATT COHEN Acting Director State Planning Services Department of Environment, Land, Water and Planning

Planning and Environment Act 1987

MACEDON RANGES PLANNING SCHEME

Notice of Approval of Amendment

Amendment C114

The Minister for Planning has approved Amendment C114 to the Macedon Ranges Planning Scheme.

The Amendment comes into operation on the date this notice is published in the Victoria Government Gazette.

The Amendment implements the key findings of the 'Macedon Urban Design Guidelines', August 2016 (revised August 2017).

Specifically, the Amendment:

- applies the Design and Development Overlay to approximately 2.6 hectares of land in the town centre of Macedon, on either side of Victoria Street between Bruce Street and Smith Street as shown on Planning Scheme Map No. 27DDO;
- amends Clause 21.13-6 (Macedon) of the Municipal Strategic Statement to update the objectives and strategies, and to insert a new strategy, specific implementation action and reference document titled 'Macedon Urban Design Guidelines', August 2016 and to replace the existing Macedon Township Framework Plan;
- inserts a new Schedule 26 to Clause 43.02 (Design and Development Overlay) to guide future commercial and residential development in the town centre of Macedon;
- amends Schedule 1 to Clause 43.04 (Development Plan Overlay) to delete reference to the 'Indicative Infrastructure Requirements in the Kyneton Township', Macedon Ranges Shire Council, 2016 document that was inserted in error in Amendment C99 to the Macedon Ranges Planning Scheme; and
- amends the Schedule to Clause 61.03 to insert a new Planning Scheme Map No. 27DDO into the Macedon Ranges Planning Scheme.

A copy of the Amendment can be inspected, free of charge, at the Department of Environment, Land, Water and Planning website at www.planning.vic.gov.au/public-inspection and free of charge, during office hours, at the offices of the Macedon Ranges Shire Council, Gisborne Administration Centre, 40 Robertson Street, Gisborne.

MANNINGHAM PLANNING SCHEME

Notice of Approval of Amendment

Amendment C113

The Minister for Planning has approved Amendment C113 to the Manningham Planning Scheme.

The Amendment comes into operation on the date this notice is published in the Victoria Government Gazette.

The Amendment allows prohibited uses for HO74 (South Warrandyte Hall) and makes a number of corrections to errors and anomalies in the Schedule to the Heritage Overlay and planning scheme maps.

A copy of the Amendment can be inspected, free of charge, at the Department of Environment, Land, Water and Planning website at www.planning.vic.gov.au/public-inspection and free of charge, during office hours, at the offices of the Manningham City Council, 699 Doncaster Road, Doncaster.

> MATT COHEN Acting Director State Planning Services Department of Environment, Land, Water and Planning

Planning and Environment Act 1987

MELTON PLANNING SCHEME

Notice of Approval of Amendment

Amendment C189

The Minister for Planning has approved Amendment C189 to the Melton Planning Scheme.

The Amendment comes into operation on the date this notice is published in the Victoria Government Gazette.

The Amendment corrects errors in mapping and ordinance gazetted as part of Melton Planning Scheme Amendment C162 (Mt Atkinson and Tarneit Plains Precinct Structure Plan).

A copy of the Amendment can be inspected, free of charge, at the Department of Environment, Land, Water and Planning website at www.planning.vic.gov.au/public-inspection and free of charge, during office hours, at the offices of the Melton City Council, 232 High Street, Melton.

> MATT COHEN Acting Director State Planning Services Department of Environment, Land, Water and Planning

Planning and Environment Act 1987

MOORABOOL PLANNING SCHEME

Notice of Approval of Amendment

Amendment C76

The Minister for Planning has approved Amendment C76 to the Moorabool Planning Scheme.

The Amendment comes into operation on the date this notice is published in the Victoria Government Gazette.

The Amendment rezones land at Geelong–Bacchus Marsh Road, Parwan (PC 362391), from Industrial 1 Zone to Farming Zone (FZ), and deletes the Development Plan Overlay 1 (DPO1 Parwan South Industrial Estate); rezones Geelong–Bacchus Marsh Road, Parwan (Lots 1 and 2 TP188461, Lot 1 TP253271 and Lot 1 TP175583), from Farming Zone (FZ), to Industrial 1 Zone (IN1Z) and applies the Development Plan Overlay 1 (DPO1 Moorabool Agribusiness Industrial Area); and amends Clauses 21.01, 21.04 and 21.07 to recognise the limitation for development on (PC 362391) and to facilitate agribusiness development and uses on Lots 1 and 2 TP188461, Lot 1 TP253271 and Lot 1 TP175583.

A copy of the Amendment can be inspected, free of charge, at the Department of Environment, Land, Water and Planning website at www.planning.vic.gov.au/public-inspection and free of charge, during office hours, at the offices of the Moorabool Shire Council, 15 Stead Street, Ballan.

> MATT COHEN Acting Director State Planning Services Department of Environment, Land, Water and Planning

Planning and Environment Act 1987

MURRINDINDI PLANNING SCHEME

Notice of Approval of Amendment

Amendment C57

The Minister for Planning has approved Amendment C57 to the Murrindindi Planning Scheme.

The Amendment comes into operation on the date this notice is published in the Government Gazette.

The Amendment rezones 1274 Whittlesea–Yea Road, Kinglake West, from Rural Living Zone to Township Zone and amends the Kinglake West–Pheasant Creek Framework Plan at Clause 21.02 to reflect the change.

The Minister has granted the following permit(s) under Division Five Part Four of the Act:

Permit No.	Description of land	
2016/2	1274 Whittlesea–Yea Road, Kinglake West; Lot 7 PS 630072K	

A copy of the Amendment can be inspected, free of charge, at the Department of Environment, Land, Water and Planning website at www.planning.vic.gov.au/public-inspection and free of charge, during office hours, at the offices of the Murrindindi Shire Council, Perkins Street, Alexandra.

> MATT COHEN Acting Director State Planning Services Department of Environment, Land, Water and Planning

Planning and Environment Act 1987

PORT PHILLIP PLANNING SCHEME

Notice of Approval of Amendment

Amendment C150

The Minister for Planning has approved Amendment C150 to the Port Phillip Planning Scheme.

The Amendment comes into operation on the date this notice is published in the Victoria Government Gazette.

The Amendment introduces an interim Heritage Overlay (HO504) to 77 Park Street, South Melbourne, until 31 December 2018 by including the property in the Schedule to Clause 43.01 and amending Heritage Overlay maps HO3 and HO4, and makes consequential changes to Clauses 21.07, 22.04 and 81.01 to update the Port Phillip Heritage Review and City of Port Phillip Heritage Policy Map.

A copy of the Amendment can be inspected, free of charge, at the Department of Environment, Land, Water and Planning website at www.planning.vic.gov.au/public-inspection and free of charge, during office hours, at the offices of the City of Port Phillip, St Kilda Town Hall, corner Carlisle Street and Brighton Street, St Kilda.

> MATT COHEN Acting Director State Planning Services Department of Environment, Land, Water and Planning

Planning and Environment Act 1987

PORT PHILLIP PLANNING SCHEME

Notice of Approval of Amendment

Amendment C153

The Minister for Planning has approved Amendment C153 to the Port Phillip Planning Scheme.

The Amendment comes into operation on the date this notice is published in the Victoria Government Gazette.

The Amendment extends the interim Schedule 27 to Clause 43.02 – Design and Development Overlay (DDO27), applying to the St Kilda Road South Precinct, by 12 months until 31 December 2018. This provides a longer period of time for the assessment of Amendment C122 which seeks to apply permanent controls for the Precinct.

A copy of the Amendment can be inspected, free of charge, at the Department of Environment, Land, Water and Planning website at www.planning.vic.gov.au/public-inspection and free of charge, during office hours, at the offices of the City of Port Phillip, St Kilda Town Hall, corner Carlisle Street and Brighton Street, St Kilda.

> MATT COHEN Acting Director State Planning Services Department of Environment, Land, Water and Planning

Planning and Environment Act 1987

WELLINGTON PLANNING SCHEME

Notice of Approval of Amendment

Amendment C96

The Minister for Planning has approved Amendment C96 to the Wellington Planning Scheme.

The Amendment comes into operation on the date this notice is published in the Victoria Government Gazette.

The Amendment rezones land at Burrnett Court (CA188B1) and Draper Road (Lots 1, 2 and 3 PS 344819Y, PTL 2 PS 344819Y, Lots 4 and 5 310433), Heyfield, to the Low Density Residential Zone, deletes the Development Plan Overlay Schedule 1 from the land in Burrnett Court, applies and inserts a new Development Plan Overlay Schedule 11 to the land in Draper Road, amends the Municipal Strategic Statement at Clause 21.08 to reflect the above changes and to align with the updated Local Planning Policy Framework formatting, and amends Clause 21.20 to include the Heyfield Low Density Residential Land Supply Study (March 2017) as a reference document.

A copy of the Amendment can be inspected, free of charge, at the Department of Environment, Land, Water and Planning website at www.planning.vic.gov.au/public-inspection and free of charge, during office hours, at the offices of the Wellington Shire Council, 18 Desailly Street, Sale.

WELLINGTON PLANNING SCHEME

Notice of Approval of Amendment

Amendment C97

The Minister for Planning has approved Amendment C97 to the Wellington Planning Scheme.

The Amendment comes into operation on the date this notice is published in the Victoria Government Gazette.

The Amendment rezones land at Park Street and Foster Street, Sale, to Public Use Zone 1 – Service and Utility (PUZ1) and deletes Design Development Overlay Schedule 2 (DD02) to facilitate the construction of a new sewerage pump station. The Amendment also rezones adjacent public land to Public Park and Recreation Zone and Public Conservation and Resource Zone.

A copy of the Amendment can be inspected, free of charge, at the Department of Environment, Land, Water and Planning website at www.planning.vic.gov.au/public-inspection and free of charge, during office hours, at the offices of the Wellington Shire Council, 18 Desailly Street, Sale, Victoria.

> MATT COHEN Acting Director State Planning Services Department of Environment, Land, Water and Planning

Planning and Environment Act 1987

WHITEHORSE PLANNING SCHEME

Notice of Approval of Amendment

Amendment C192

The Minister for Planning has approved Amendment C192 to the Whitehorse Planning Scheme.

The Amendment comes into operation on the date this notice is published in the Victoria Government Gazette.

The Amendment rezones six properties from General Residential Zone – Schedule 1 to Commercial 1 Zone, introduces the Design and Development Overlay – Schedule 4 across the sites and an Environmental Audit Overlay to one property.

A copy of the Amendment can be inspected, free of charge, at the Department of Environment, Land, Water and Planning website at www.planning.vic.gov.au/public-inspection and free of charge, during office hours, at the offices of the Whitehorse City Council, 379–397 Whitehorse Road, Nunawading.

ORDERS IN COUNCIL

Crown Land (Reserves) Act 1978 NOTICE OF INTENTION TO REVOKE TEMPORARY RESERVATIONS

Order in Council

The Governor in Council under section 10 of the **Crown Land (Reserves) Act 1978** gives notice of intention to revoke the following temporary reservations:

ANGAHOOK – The temporary reservation by Order in Council of 27 April, 1983 of an area of 7700 square metres of land in the Parish of Angahook (formerly described as Crown Allotment 10B, Parish of Angahook) as a site for Water Supply purposes. – (Rs 12435)

CASTLEMAINE – The temporary reservation by Order in Council of 11 April, 2000 of an area of 2.029 hectares of Crown land being Crown Allotment 20A, Section D13, Parish of Castlemaine as a site for State School purposes. – (Rs 06015)

DOUTTA GALLA - Crown Allotments 2397 [area 4766 square metres, more or less], 2395 [area 2915 square metres, more or less] and 2393 [area 4050 square metres], Parish of Doutta Galla as shown on Original Plan No. OP123622 and Crown Allotment 2126 [area 648 square metres]. Parish of Doutta Galla, as shown on Original Plan No. OP122682; both plans lodged in the Central Plan Office of the Department of Environment, Land, Water and Planning and deemed, pursuant to section 141(7) of the Major Transport Projects Facilitation Act 2009, to be temporarily reserved for Public purposes [East West Link Project] under section 4(1) of the Crown Land (Reserves) Act 1978. -(2019883)

This Legislative Instrument is effective from the date on which it is published in the Government Gazette.

Dated 19 December 2017

Responsible Minister

HON LILY D'AMBROSIO MP Minister for Energy, Environment and Climate Change

> ANDREW ROBINSON Clerk of the Executive Council

Crown Land (Reserves) Act 1978

TEMPORARY RESERVATION OF CROWN LANDS

Order in Council

The Governor in Council under section 4(1) of the **Crown Land (Reserves) Act 1978** temporarily reserves the following Crown lands which are required for the purposes mentioned:–

MUNICIPAL DISTRICT OF THE MURRINDINDI SHIRE COUNCIL

ALEXANDRA – Public purposes [Police purposes], area 1592 square metres, being Crown Allotment 8, Section 47, Township of Alexandra, Parish of Alexandra as shown on Original Plan No. OP120438 lodged in the Central Plan Office of the Department of Environment, Land, Water and Planning. – (0902555)

MUNICIPAL DISTRICT OF THE BAW BAW SHIRE COUNCIL

DROUIN – Public purposes, area 1345 square metres, being Crown Allotment 2004, Township of Drouin, Parish of Drouin West as shown on Original Plan No. OP124027 lodged in the Central Plan Office of the Department of Environment, Land, Water and Planning. – (1504356)

MUNICIPAL DISTRICT OF THE SWAN HILL RURAL CITY COUNCIL

GOSCHEN – Preservation of an area of ecological significance; being Crown Allotment 2004 [area 11.90 hectares] and Crown Allotment 22, Section E, [area 2289 square metres], Township of Goschen, Parish of Kooem as shown on Original Plan No. 124131 and Crown Allotment 2002 [area 7.1 hectares, more or less], Township of Goschen, Parish of Kooem as shown on plan LEGL./15-205; both plans lodged in the Central Plan Office of the Department of Environment, Land, Water and Planning. – (0104924)

MUNICIPAL DISTRICT OF THE MOUNT ALEXANDER SHIRE COUNCIL

HARCOURT – Public Recreation, area 226 hectares, more or less, being Crown Allotment 2002, Parish of Harcourt as shown on plan No. LEGL./16-499 lodged in the Central Plan Office of the Department of Environment, Land, Water and Planning. – (L6-11583)

MUNICIPAL DISTRICT OF THE MILDURA RURAL CITY COUNCIL

KARAWINNA – Conservation of an area of natural interest; being Crown Allotment 2001 [area 1563 square metres, more or less], Township of Karawinna, Parish of Murrnroong as shown on Plan No. LEGL./14-591 and Crown Allotment 2002 [area 1.016 hectares], Township of Karawinna, Parish of Karawinna as shown on Original Plan No. OP124109; both plans lodged in the Central Plan Office of the Department of Environment, Land, Water and Planning. – (0105145)

MUNICIPAL DISTRICT OF THE MOUNT ALEXANDER SHIRE COUNCIL

TARADALE – Public purposes [Mineral Springs]; area 459 square metres, being Crown Allotment 2013, Township of Taradale, Parish of Elphinstone as shown on Original Plan No. OP124335 lodged in the Central Plan Office of the Department of Environment, Land, Water and Planning. – (0610027)

This Legislative Instrument is effective from the date on which it is published in the Government Gazette.

Dated 19 December 2017

Responsible Minister

HON LILY D'AMBROSIO MP Minister for Energy, Environment and Climate Change

> ANDREW ROBINSON Clerk of the Executive Council

Crown Land (Reserves) Act 1978

AMENDMENT OF TEMPORARY RESERVATION – DROUIN

Order in Council

The Governor in Council under section 4(1) of the **Crown Land (Reserves) Act 1978** amends the following Order in Council:–

DROUIN – The Order in Council made on 6 January, 1953 and published in the Government Gazette on 14 January, 1953 – page 87 of the temporary reservation of an area of 3149 square metres of land Section 13, Township of Drouin, Parish of Drouin West as a site for an Infant Welfare Centre

...by deletion of the words 'site for an Infant Welfare Centre' from the reservation purpose and substitution therefor of the words 'Public purposes'. File Ref: Rs 1067

This Legislative Instrument is effective from the date on which it is published in the Government Gazette

Dated 19 December 2017

Responsible Minister

HON LILY D'AMBROSIO MP Minister For Energy, Environment and Climate Change

> ANDREW ROBINSON Clerk of the Executive Council

Land Act 1958

CLOSURE OF UNUSED ROAD

Order in Council

The Governor in Council under section 349 of the Land Act 1958 and with the concurrence in writing of the municipality in which the road is situated and the owner/s of any land adjoining the road closes the following unused road:

MUNICIPAL DISTRICT OF THE MOUNT ALEXANDER SHIRE COUNCIL

TARADALE – The road in the Township of Taradale, Parish of Elphinstone being Crown Allotment 2013 as shown on Original Plan No. OP124335 lodged in the Central Plan Office of the Department of Environment, Land, Water and Planning. – (0610027)

This Legislative Instrument is effective from the date on which it is published in the Government Gazette.

Dated 19 December 2017

Responsible Minister

HON LILY D'AMBROSIO MP

Minister for Energy, Environment and Climate Change

ANDREW ROBINSON Clerk of the Executive Council

Development Victoria Act 2003

GRANT OF AN ESTATE IN FEE SIMPLE TO DEVELOPMENT VICTORIA

Order in Council

The Governor in Council under section 40(1) of the **Development Victoria Act 2003** grants to Development Victoria being the authority established under section 5(1) of the **Development Victoria Act 2003**, for an estate in fee simple the land comprised in Crown Allotment 2053 TP964022Y and Crown Allotment 2037 TP955051S.

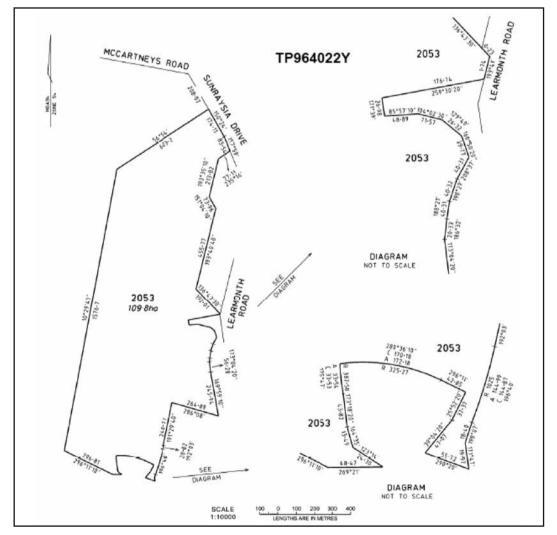
Dated 19 December 2017

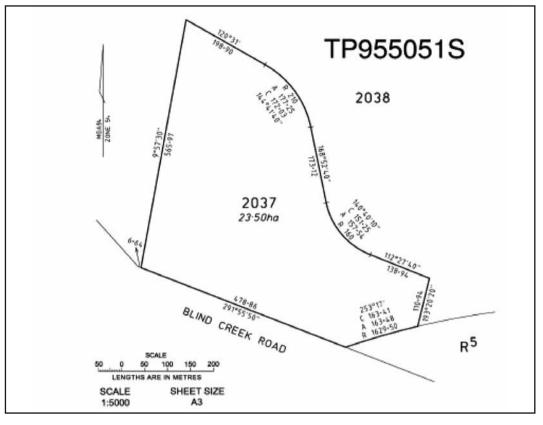
Responsible Minister:

HON JACINTA ALLAN MP Minister for Major Projects

> ANDREW ROBINSON Clerk of the Executive Council

ATTACHMENT 1 – PLAN OF CROWN ALLOTMENT & TITLE PLAN CA 2037 TP964022Y





ATTACHMENT 2 – PLAN OF CROWN ALLOTMENT & TITLE PLAN CA 2053 TP955051S

Land Acquisition and Compensation Act 1986 CERTIFICATION PURSUANT TO SECTION 5(3) OF THE LAND ACQUISITION AND COMPENSATION ACT 1986

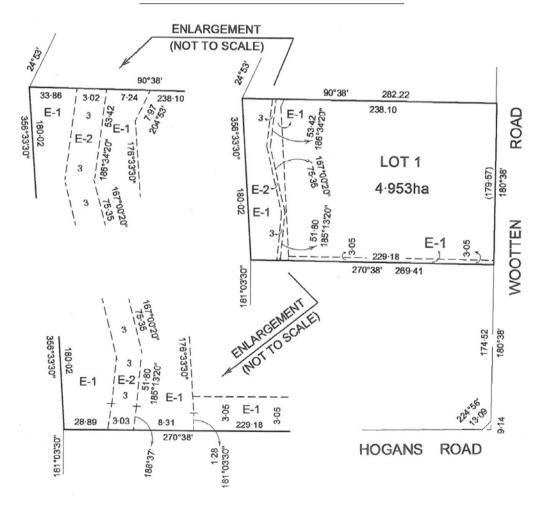
Order in Council

The Governor in Council, under section 5(3) of the Land Acquisition and Compensation Act 1986, certifies the land shown as Lot 1 on Title Plan 603039X and annexed to this Order in Council, being the land described in Certificate of Title Volume 09319 Folio 444, as land for which reservation is unnecessary, undesirable and contrary to the public interest.

This legislative instrument comes into effect on the date published in the Government Gazette. Dated 19 December 2017

Responsible Minister HON MARTIN PAKULA MP Attorney-General

ANDREW ROBINSON Clerk of the Executive Council



Major Sporting Events Act 2009 MAJOR SPORTING EVENT ORDER KEY CRICKET MATCHES FROM 2018 TO 2022

Order in Council

The Governor in Council under section 7 of the **Major Sporting Events Act 2009** (the Act) specifies each of the matters in Column 2 of Tables 1, 2, 3, 4 and 5 in accordance with the corresponding section of the Act in Column 1 of Tables 1, 2, 3, 4 and 5.

Table 1: Boxing Day Cricket matches held at the MCG from 2018 to 2022		
Column	1 – Section and Description	Column 2 – Matter Specified
8(1)(a)	Major sporting event:	Any Boxing Day cricket test match held at the event venue in the years 2018 to 2022
8(1)(b)	Event venue:	Melbourne Cricket Ground
8(2)(a)	Event organiser:	Cricket Australia ACN 006 089 130
8(2)(b)	Event area:	The land within Yarra Park Reserve outlined by the red border and cross-hatched in red on the plan LEGL./09-406 lodged in the Central Plan Office.
8(2)(e)	Crowd management period:	Starting at 7.00 am and ending at midnight on each day of the sporting event specified in this table.
8(2)(i)	Parts of the Act that apply to the major sporting event specified in this table:	Divisions 1, 2, 4 and 5 of Part 3 (Commercial Arrangements); and Part 4 (Crowd Management).
12(2)(a)	Commercial arrangements period:	Starting at 12.01 am on the first day of play and ending at midnight on day 5 of play.

Table 2: One Day International matches and Twenty20 International matches held at the MCG from 2018 to 2022

Column Section a	1 Ind Description	Column 2 Matter Specified
8(1)(a)	Major sporting event:	Any One Day International cricket match and Twenty20 International cricket match held at the event venue in the years 2018 to 2022
8(1)(b)	Event venue:	Melbourne Cricket Ground
8(2)(a)	Event organiser:	Cricket Australia ACN 006 089 130
8(2)(b)	Event area:	The land within Yarra Park Reserve outlined by the red border and cross-hatched in red on the plan LEGL./09-406 lodged in the Central Plan Office.
8(2)(e)	Crowd management period:	Starting at 10.00 am and ending at midnight on the day of the sporting event specified in this table.

8(2)(i)	Parts of the Act that apply to the major sporting event specified in this table:	Divisions 1, 2, 4 and 5 of Part 3 (Commercial Arrangements); and Part 4 (Crowd Management).
12(2)(a)	Commercial arrangements period:	Starting at 12.01 am on the day of the sporting event specified in this table and ending at midnight.

	-	
Column 1 Section a	l nd Description	Column 2 Matter Specified
8(1)(a)	Major sporting event:	Any Twenty20 Domestic cricket match held at the event venue in the years 2018 to 2022.
8(1)(b)	Event venue:	Melbourne Cricket Ground
8(2)(a)	Event organiser:	Cricket Australia ACN 006 089 130
8(2)(b)	Event area:	The land within Yarra Park Reserve outlined by the red border and cross-hatched in red on the plan LEGL./09-406 lodged in the Central Plan Office.
8(2)(e)	Crowd management period:	From 10.00 am until midnight on the day of each major sporting event specified in this order.
8(2)(i)	Parts of the Act that apply to the major sporting event specified in this table:	Part 4 (Crowd Management) Divisions 1, 2, 4 & 5 of Part 3 (Commercial Arrangements) Part 8 (Aerial Advertising)
11(2)(a)	Aerial advertising venue:	Melbourne Cricket Ground
11(2)(b)	Aerial advertising limitation time	Starting at 2.00 pm and ending at 11.00 pm on each day of the major sporting event specified in this table.
12(2)(a)	Commercial arrangements period:	Starting at 12.01 am on the day of the sporting event specified in this table and ending at midnight.

Table 4:	Table 4: Twenty20 Domestic Cricket matches held at Docklands Stadium from 2018 to 2022		
Column	1 – Section and Description	Column 2 – Matter Specified	
8(1)(a)	Major sporting event:	Any Twenty20 Domestic cricket match held at the event venue in the years 2018 to 2022.	
8(1)(b)	Event venue:	Docklands Stadium	
8(2)(a)	Event organiser:	Cricket Australia ACN 006 089 130	
8(2)(b)	Event area:	As depicted by the area outlined red on the plan LEGL./13-047 lodged in the Central Plan Office.	

r		
8(2)(c)	Aerial advertising event	Any Twenty20 Domestic cricket match held at the event venue in the years 2018 to 2022.
8(2)(e)	Crowd management period	From 10.00 am until midnight on the day of each major sporting event specified in this order.
8(2)(i)	Parts of the Act that apply to the major sporting event specified in this table:	Divisions 1, 2, 4 & 5 of Part 3 (Commercial Arrangements) Part 8 (Aerial Advertising)
11(2)(a)	Aerial advertising venue:	Docklands Stadium
11(2)(b)	Aerial advertising limitation time	Starting at 2.00 pm and ending at 11.00 pm on each day of the major sporting event specified in this table.
12(2)(a)	Commercial arrangements period	Starting at 12.01 am on the day of the sporting event specified in this table and ending at midnight.

Table 5: Twenty20 Domestic Cricket matches held at Kardinia Park		
Column Section a	1 and Description	Column 2 Matter Specified
8(1)(b)	Event venue:	Kardina Park Stadium as depicted by the area outlined yellow on the plan LEGL./14-004 lodged in the Central Plan Office.
8(2)(a)	Event organiser:	Cricket Australia A.C.N. 006 089 130
8(2)(b)	Event area:	The land within and adjoining Kardinia Park and including Moorabool Street in Geelong outlined by the red border and cross-hatches in red on the plan LEGL./14-004 lodged in the Central Plan Office.
8(2)(c)	Aerial advertising event	Any Twenty20 Domestic cricket match held at the event venue in the years 2018 to 2022.
8(2)(e)	Crowd management period	Starting at 2.00 pm and ending at midnight on the day of the match.
8(2)(i)	Parts of the Act that apply to the major sporting event specified in this table:	Part 4 Divisions 1, 2, 4 and 5 of Part 3 (Commercial Arrangements) Event Area: Part 4 (Crowd Management) except for section 66. Part 4 (Crowd Management) does not apply to items described in paragraphs (a) and (h) of the definition of <i>prohibited item</i> in section 3. Part 8 (Aerial Advertising)

11(2)(a)	Aerial advertising venue:	Kardinia Park Stadium
11(2)(b)	Aerial advertising limitation time	Starting at 2.00 pm and ending at 11.00 pm on each day of the major sporting event specified in this table.
12(2)(a)	Commercial arrangements period	Starting at 12.01 am on the day of the sporting event specified in this table and ending at midnight.
This Order takes effect on the day that it is published in the Government Gazette.		

Dated 19 December 2017 Responsible Minister: HON JOHN EREN MP Minister for Tourism and Major Events

> ANDREW ROBINSON Clerk of the Executive Council

Major Sporting Events Act 2009 MAJOR SPORTING EVENT ORDER 2018 TO 2021 AUSTRALIAN OPEN TENNIS Order in Council

The Governor in Council under section 7 of the **Major Sporting Events Act 2009** (the Act) specifies each of the matters in Column 2 of Table 1 in accordance with the corresponding section of the Act in Column 1 of Table 1.

Table 1: Australian Open Tennis Championships 2018 to 2021		
Column 1 – Section and Description		Column 2 – Matter Specified
8(1)(a)	Major sporting event:	Australian Open Tennis Championships
8(1)(b)	Event venue:	National Tennis Centre Land
8(2)(a)	Event organiser:	Tennis Australia Ltd. ABN 61 006 281 125
8(2)(b)	Event area:	The land cross-hatched in yellow on the plan LEGL./17-414 lodged in the Central Plan Office which is described as the following: The boundary of the Princes Walk/Birrarung Marr section of the event area commences at the north-western corner of Princes Walk near St Kilda Road at the row of bollards. From here it travels in an easterly direction along the line of the built form of Federation Square, turning north and then east again until it reaches the boundary of Birrarung Marr. It then continues easterly and then north easterly along the wall of the car park, up some steps and along a path to the corner of Birrarung Marr at Batman Avenue. The boundary then follows the property line of Birrarung Marr south easterly and then south along the western corner of Birrarung Marr which is marked by a row of bollards opposite Margaret Court Arena. The boundary then follows the edge of Birrarung Marr west along the northern bank of the Yarra River until it reaches a point south of the eastern end of the bluestone wall that runs along Princes Walk. Here it turns north until it reaches the end of the bluestone wall and turns west along the back of the bluestone wall to the line of bollards and the starting point.
8(2)(e)	Crowd management period:	Two hours before the advertised commencement of day's play until two hours after the conclusion of play for the day.
8(2)(i)	Parts of the Act that apply to the major sporting event specified in this table:	Event Area: Part 4 (Crowd Management)

	8(2)(1)	Any opening or closing ceremony, parade or similar activity or event connected with the major sporting event to be part of the major sporting event	Australian Open Festival	
--	---------	--	--------------------------	--

This Order takes effect on the day that it is published in the Government Gazette. Dated 19 December 2017 Responsible Minister: HON JOHN EREN MP Minister for Tourism and Major Events

ANDREW ROBINSON Clerk of the Executive Council

Major Sporting Events Act 2009

MAJOR SPORTING EVENT ORDER

CADEL EVANS GREAT OCEAN ROAD RACE (ELITE MEN'S ROAD RACE)

ON 28 JANUARY 2018

Order in Council

The Governor in Council under section 7 of the **Major Sporting Events Act 2009** (the Act) specifies each of the matters in Column 2 of Table 1 in accordance with the corresponding section of the Act in Column 1 of Table.

Table 1: Cadel Evans Great Ocean Road Race (Elite Men's Road Race) on 28 January 2018			
Column 1 – Section and Description		Column 2 – Matter Specified	
8(1)(a)	Major sporting event:	Cadel Evans Great Ocean Road Race (Elite Men's Road Race) on 28 January 2018	
8(1)(b)	Event venue:	A road circuit in Geelong as depicted by the broken red line and described on the plan LEGL/15-026 lodged in the Central Plan Office. The event venue comprises the made surface of the identified roads to the outside of the barriers or the edge of the road on each side.	
8(2)(a)	Event organiser:	Cycling Australia Ltd, ABN 86 600 984 576, ACN 600 948 576	
8(2)(b)	Event area:	Steampacket Gardens, Fairnie Park and Stony Point Pier, Transvaal Square, pavements and car parking bays adjacent to these parks up to the barriers that will line the event venue, and a car parking area along the southern side of Eastern Beach Road between Moorabool Street and Yarra Street, as shown and described on the plan LEGL/15-026 lodged in the Central Plan Office.	
8(2)(e)	Crowd management period:	From 7.00 am until 11.00pm on 28 January 2018.	
8(2)(i)	Parts of the Act that apply to the major sporting event specified in this table:	Event venue: Part 4 (Crowd management) Event area: Part 4 (Crowd management). Part 4 does not apply to items described in paragraphs (a) and (h) of the definition of <i>prohibited item</i> in section 3.	

This Order takes effect on the day that it is published in the Government Gazette.

Dated 19 December 2017 Responsible Minister: HON JOHN EREN MP Minister for Tourism and Major Events

> ANDREW ROBINSON Clerk of the Executive Council

SUBORDINATE LEGISLATION ACT 1994 NOTICE THAT STATUTORY RULES ARE OBTAINABLE

Notice is hereby given under section 17(3) of the **Subordinate Legislation Act 1994** that the following Statutory Rule was first obtainable from SAI Global Bookshop, 85 Buckhurst Street, South Melbourne, on the date specified:

128. Statutory Rule:	Magistrates' Court General Civil
	Procedure and
	Miscellaneous
	Proceedings (Costs
	Amendment)
	Rules 2017
Authorising Act:	Magistrates' Court Act 1989
Date first obtainable:	19 December 2017
Code A	

PRICING FOR SPECIAL GAZETTE, PERIODICAL GAZETTE AND VICTORIAN LEGISLATION

Retail price varies according to the number of pages in each Victoria Government Special Gazette, Victoria Government Periodical Gazette and Victorian legislation. The table below sets out the prices that apply.

Price Code	No. of Pages (Including cover and blank pages)	Price*
А	1–16	\$4.22
В	17–32	\$6.33
С	33–48	\$8.65
D	49–96	\$13.61
Е	97–144	\$17.51
F	145–192	\$20.78
G	193–240	\$23.95
Н	241–288	\$25.43
Ι	289–352	\$28.70
J	353–416	\$33.44
K	417–480	\$38.19
L	481–544	\$44.52
М	545-608	\$50.90
N	609–672	\$56.28
0	673–736	\$63.62
Р	737–800	\$70.10
#Q	821-886	\$76.22
#R	887–950	\$81.29
#S	951–1016	\$86.83
#T	1017–1080	\$92.21
#U	1081–1146	\$97.75
#V	1147–1210	\$103.50
#W	1211–1276	\$108.88
#X	1277–1340	\$114.78
#Y	1341–1406	\$119.95

Price Code	No. of Pages (Including cover and blank pages)	Price*
#Z	1407–1470	\$125.60
#ZA	1471–1536	\$131.56
#ZB	1537–1610	\$136.57
#ZC	1611–1666	\$142.32
#ZD	1667–1730	\$147.70
#ZE	1731–1796	\$153.66
#ZF	1797–1860	\$159.20
#ZG	1861–1926	\$164.42
#ZH	1927–1990	\$170.38
#ZI	1991–2056	\$175.76

* All prices include GST

Printed as two volumes

bluestar # PRINT

The *Victoria Government Gazette* is published by Blue Star Print with the authority of the Government Printer for the State of Victoria

© State of Victoria 2017

This publication is copyright. No part may be reproduced by any process except in accordance with the provisions of the Copyright Act.

Address all enquiries to the Government Printer for the State of Victoria Level 2, 1 Macarthur Street Melbourne 3002 Victoria Australia

How To Order

	Retail & Mail Sales	Victoria Government Gazette Ground Floor, Building 8, 658 Church Street, Richmond 3121 DX 106 Melbourne
() FAX	Telephone Fax	(03) 8523 4601 (03) 9600 0478
1717	email	gazette@bluestargroup.com.au

Recommended Retail Price \$2.10 (includes GST)