

Victoria Government Gazette

No. S 22 Tuesday 7 February 2017 By Authority of Victorian Government Printer

Road Management Act 2004

ROAD DECLARATIONS AND DISCONTINUANCES

ROAD DECLARATIONS

VicRoads, pursuant to sections 11 and 14 of the **Road Management Act 2004**, upon publication of this notice revokes or declares the roads described in Schedule A and on the plans attached.

VicRoads also authorises the freeway access points described in Schedule B and on the plan attached.

ROAD DISCONTINUANCES

VicRoads, pursuant to section 12 of the Road Management Act 2004, upon publication of this notice:

- a) discontinues the parts of the road described in Schedule C and on the plans attached, subject to the right, power and interest held by the Authority/Beneficiary over the Identified Land shown in Schedule D and on the plans attached, as provided for in section 207C of the Local Government Act 1989; and
- b) approves the sale of the surplus land as provided in section 94 of the **Transport Integration** Act 2010 and as delegated by the Minister for Roads and Road Safety under section 31 of the latter said Act.

The effects of these Road Declarations and Road Discontinuances on road names are described in Table 1.

SCHEDULE A

FREEWAY

a) Those parts of Princes Freeway identified by hatching on the plan numbered GP22397 and GP23233 are declared and revoked as described in the legend in the said plans.

ARTERIAL ROAD

- b) Those parts of Ballarat–Buninyong Road identified by hatching on the plans numbered GP23127 and GP22909 are declared as described in the legend in the said plans.
- c) That part of Footscray–Sunshine Road identified by hatching on the plan numbered GP22634 is revoked as described in the legend in the said plan.
- d) Those parts of Keilor–Derrimut Road identified by hatching on the plan numbered GP23482 are declared as described in the legend in the said plan.
- e) That part of Western Highway identified by hatching on the plan numbered GP23211 is declared as described in the legend in the said plan.
- f) That part of Williamstown Road identified by hatching on the plan numbered GP23471 is declared as described in the legend in the said plan.

MUNICIPAL ROAD

g) That part of Recreation Road identified by hatching on the plan numbered GP23127A is declared as described in the legend in the said plan.

SPECIAL

| Plan No. (Identifier) Purpose of Access Point | | Authorised Users | |
|---|---------------------------------|---|--|
| GP23233 (AA12) | Access from the Princes Freeway | Lot 1 on PC352513T (unregistered) only | |
| GP23233 (AA13) | Access to the Princes Freeway | Lot 1 on PC352513T (unregistered) only | |

SCHEDULE B

The access authorised above represent the sole points of access (both ingress and egress) for the land described as Parcel 1 on SP23233A and Lot 1 on PS748702 – proposed as Lot 1 on PC352513T (unregistered). Access is deemed to be provisionally granted for the time being only and is deemed to be granted upon registration of PC352513T at Land Registration Services. The access points are authorised for the time being only and VicRoads may withdraw the authorisation at any time it so desires.

SCHEDULE C

ROAD

- a) That part of Princes Freeway identified by hatching on the plan numbered GP23233 is discontinued as described in the legend in the said plan.
- b) That part of Footscray–Sunshine Road identified by hatching on the plan numbered GP22634 is discontinued as described in the legend in the said plan.
- c) That part of ROAD identified by hatching on the plan numbered GP18525 is discontinued as described in the legend in the said plan.

| Plan No. | Identified Land | Authority/Beneficiary |
|----------|-----------------------|-----------------------|
| GP18525 | E-1 on GP18525 | Lots on LP58801 |
| GP18525 | E-1 and E3 on GP18525 | Yarra Valley Water |
| GP18525 | E-2 on GP18525 | AusNet Gas Services |
| GP18525 | E-4 on GP18525 | Yarra Valley Water |

SCHEDULE D

TABLE 1

EFFECTS ON ROAD NAMES

- 1. Names in Column 2 are existing Vicmap Address names, which are unaffected by this notice.
- 2. Names in Column 1 are for VicRoads administrative purposes only and are independent of names in Column 2.
- 3. Names in Column 2 may not apply to the whole length of the road and are for general information only.

FREEWAY

| Plan No. | VicRoads Administrative Road Name Column 1 | Vicmap Address Road Name (for property addressing purposes) Column 2 |
|--------------------|--|--|
| GP22397 GP23233 | Princes Freeway | Not Applicable |

ARTERIAL ROAD

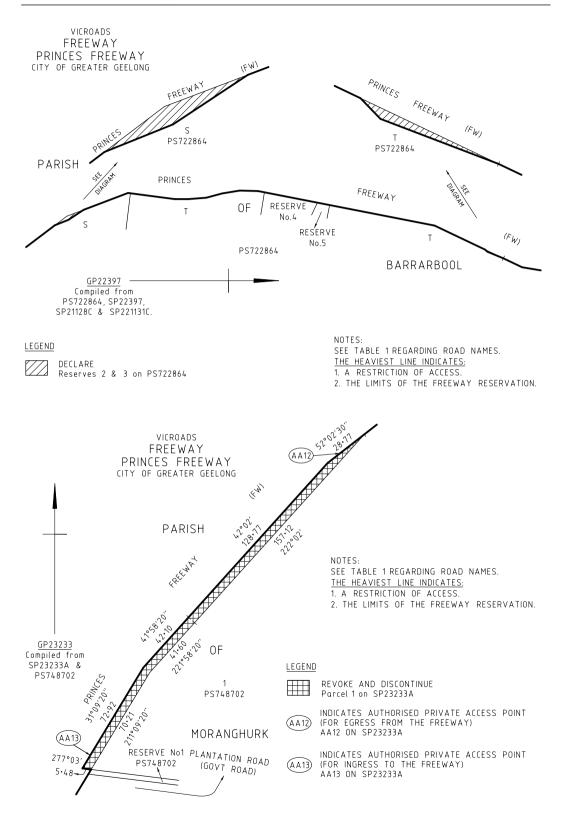
| Plan No. | VicRoads Administrative Road Name Column 1 | Vicmap Address Road Name (for property addressing purposes) Column 2 |
|--------------------|--|--|
| GP23127 GP22909 | Ballarat–Buninyong Road | Geelong Road |
| GP22634 | Footscray–Sunshine Road | Sunshine Road |
| GP23482 | Keilor–Derrimut Road | Kings Road Taylors Road |
| GP23211 | Western Highway | Western Highway |
| GP23471 | Williamstown Road | Melbourne Road |

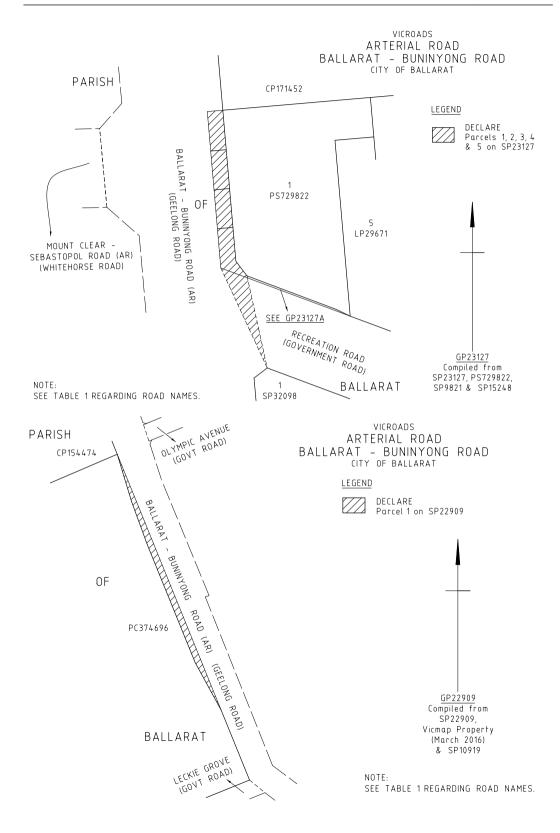
MUNICIPAL ROAD

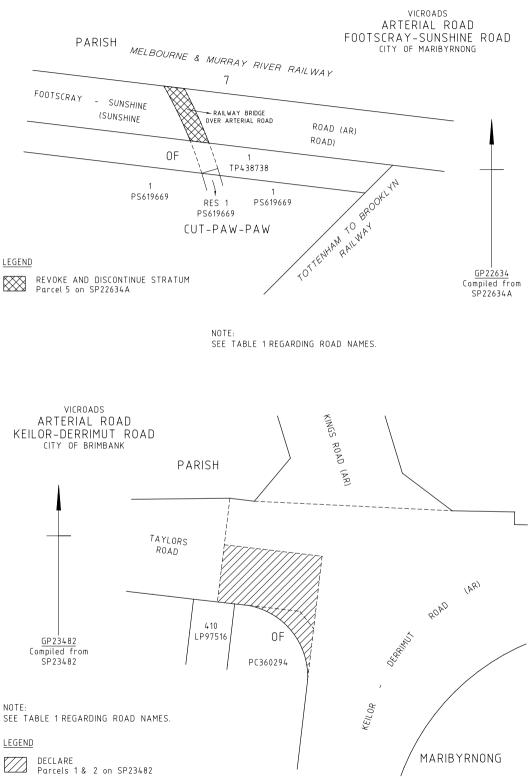
| Plan No. | VicRoads Administrative Road Name Column 1 | Vicmap Address Road Name (for property addressing purposes) Column 2 |
|----------|--|--|
| GP23127A | Not Applicable | Recreation Road |

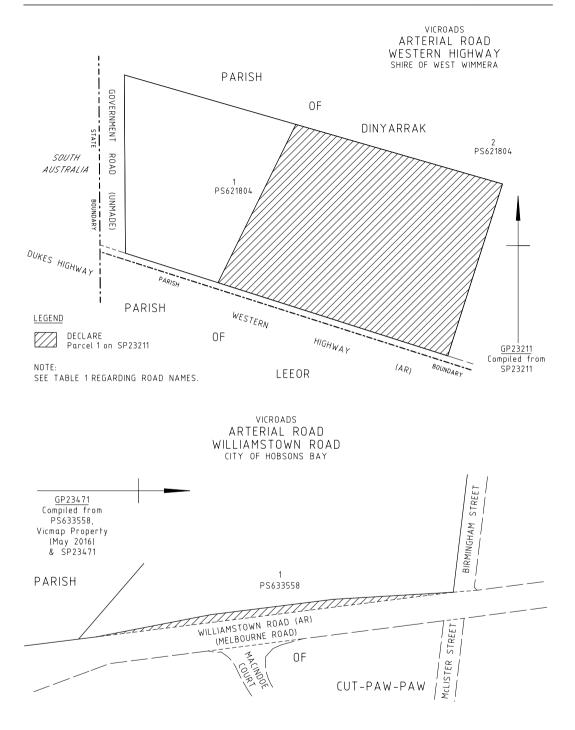
ROAD

| Plan No. | VicRoads Administrative Road Name Column 1 | Vicmap Address Road Name (for property addressing purposes) Column 2 |
|----------|--|--|
| GP18525 | Not Applicable | Not Applicable |



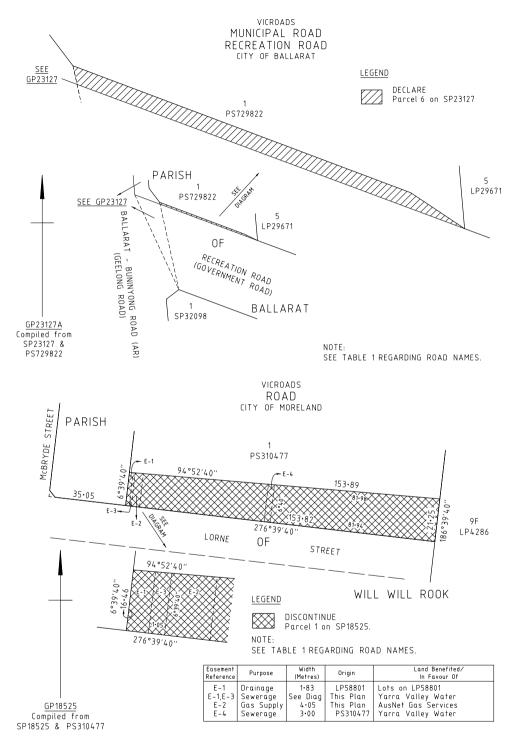












Dated 1 February 2017

JOHN MERRIT Chief Executive VicRoads This page was left blank intentionally

This page was left blank intentionally

This page was left blank intentionally

bluestar * PRINT

The *Victoria Government Gazette* is published by Blue Star Print with the authority of the Government Printer for the State of Victoria

© State of Victoria 2017

This publication is copyright. No part may be reproduced by any process except in accordance with the provisions of the Copyright Act.

Address all enquiries to the Government Printer for the State of Victoria Level 2, 1 Macarthur Street Melbourne 3002 Victoria Australia

How To Order

| | Retail & Mail Sales | Victoria Government Gazette Ground Floor, Building 8, 658 Church Street, Richmond 3121 |
|-----|------------------------|--|
| | | DX 106 Melbourne |
| | Telephone | (03) 8523 4601 |
| FAX | Fax | (03) 9600 0478 |
| | email | gazette@bluestargroup.com.au |

Price Code A