

Victoria Government Gazette

By Authority of Victorian Government Printer

No. G 13 Thursday 30 March 2017

www.gazette.vic.gov.au

G 13

30 March 2017

TABLE OF PROVISIONS			
Private Advertisements		Septimus Jones & Lee	491
Bankruptcy Act 1966 –		Stidston Warren Lawyers	491
Notice of intention to declare a first and final dividend –		Verna A. Cook	491
Estate of Troy Keith Webster	488	White Cleland	491
Land Act 1958 –		Willerby's Solicitors	491
Brian Barugh Golf Professional Pty Ltd		Willis Simmonds Lawyers	491
lease application	488	Wills & Probate Victoria	491
Land Act 1958 – Roads Corporation – lease application	488	Zenith Lawyers & Consultants	492
Dissolution of Partnership		Sales by the Sheriff	
On Deck Kitchens	488	Sandra Jane King	492
		Antony Edward Di Berardino	493
Estates of Deceased Persons	400	Virak Ly	493
Beaumaris Law	488	Government and Outer Budget Sector Agencies Notices	
Beckwith Cleverdon Rees	489		494
Daniel Lawyers & Associates	489		., .
Dwyer Mahon & Robertson	489	Orders in Council	549
Equity Trustees Wealth Services Ltd	489	Administrative Arrangements;	
Featherbys Lawyers	489	Deakin University;	
Garden & Green Lawyers	489	Monash University;	
Gray and Gray Solicitors	489	Victoria University;	
Lorraine Jones & Associates	490	Plant Biosecurity	
McCluskys Lawyers	490	·	
MST Lawyers	490		
Moores	490		
Oakley Thompson & Co.	490		
Perpetual Legal Services Pty Ltd	490		
Ryans Law Offices	490		

Advertisers Please Note

As from 30 March 2017

The last Special Gazette was No. 98 dated 29 March 2017. The last Periodical Gazette was No. 1 dated 18 May 2016.

How To Submit Copy

- See our webpage www.gazette.vic.gov.au
- or contact our office on 8523 4601 between 8.30 am and 5.30 pm Monday to Friday

VICTORIA GOVERNMENT GAZETTE New Location as from Monday 30 January 2017

Subscribers and Advertisers

Our new contact details are as follows:

Victoria Government Gazette Office Ground Floor, Building 8, 658 Church Street. Richmond 3121

POST

Ground Floor, Building 8, 658 Church Street, Richmond 3121

DX MAIL

DX 106 Melbourne

CONTACT DETAILS

Telephone: (03) 8523 4601

Mobile (after hours): 0419 327 321 Email: gazette@bluestargroup.com.au Website: www.gazette.vic.gov.au

JENNY NOAKES Government Gazette Officer

PUBLICATION OF THE VICTORIA GOVERNMENT GAZETTE (GENERAL) EASTER WEEK 2017

Please Note New Deadlines for General Gazette G16/17:

The Victoria Government Gazette (General) for EASTER week (G16/17) will be published on **Thursday 20 April 2017**.

Copy deadlines:

Private Advertisements
Government and Outer
Budget Sector Agencies Notices

9.30 am on Thursday 13 April 2017

9.30 am on Tuesday 18 April 2017

Office Hours:

The Victoria Government Gazette Office is open during normal office hours over the holiday period, i.e. 8.30 am to 5.30 pm Monday to Friday, excluding public holidays.

Where urgent gazettal is required after hours, arrangements should be made with the Government Gazette Officer on 0419 327 321.

JENNY NOAKES Government Gazette Officer

PRIVATE ADVERTISEMENTS

Bankruptcy Act 1966

NOTICE TO CREDITORS OF INTENTION TO DECLARE A FIRST AND FINAL DIVIDEND

No. VIC 210 of 2011/5

Re: TROY KEITH WEBSTER

Take notice that, as the joint and several trustee of the above bankrupt estate, I intend to declare a first and final dividend in this matter.

If you do not lodge your proof of debt with me on or before 20 April 2017 you will be excluded from the dividend.

The date of bankruptcy is 25 January 2011.

Dated 24 March 2017

MICHAEL CARRAFA, joint and several trustee, SV PARTNERS.

Level 17, 200 Queen Street, Melbourne, Victoria 3000.

Phone 9669 1100, Fax 9670 4435.

Land Act 1958

Pursuant to the Leasing Policy for Crown Land in Victoria 2010 and the Land Act 1958, notice is given that Brian Barugh Golf Professional Pty Ltd has applied for a lease pursuant to section 134 of the Land Act 1958 for a term of twenty—one (21) years in respect of Crown Allotment 2027, Parish of Narre Warren containing 38.5 hectares (more or less) as a site for Public Golf Course for use by members of the public, including ancillary uses typically associated with public golf courses. Ref. No. 2015314.

Land Act 1958

Notice is hereby given that Roads Corporation has applied to lease, pursuant to section 134A of the **Land Act 1958**, for a term of 10 years in respect of Crown Allotment 192K, Section C, Parish at Bendigo, Parish of Sandhurst, containing 5302 square meters for 'Roads Corporation patrol depot facilities'.

DISSOLUTION OF PARTNERSHIP

Notice is hereby given that the partnership between Nick Paterakis and Brenton Paul Di Cocco, which traded under the name of On Deck Kitchens (ABN 40 400 211 759), has been dissolved with effect from 1 September 2016. Any enquiries can be directed to PO Box 4033, Richmond, Victoria 3121.

Estate of BRUCE MALCOLM GRAY, late of 26 Cannes Grove, Beaumaris, retired, sales representative, deceased.

Creditors, next-of-kin and others having claims in respect of the estate of the deceased, who died on 23 December 2016, are required by the executors, Carolyn Elizabeth Gray and John Francis Gray, to send particulars care of the solicitors below, within two months from the publication hereof after which date the executor may convey or distribute the assets, having regard only to the claims of which they then have notice.

BEAUMARIS LAW,

25 North Concourse, Beaumaris, Victoria 3193.

Estate IRIS HOWIESON, late of 6 Kirkwood Street, Beaumaris, Victoria, retired telephone operator, deceased.

Creditors, next-of-kin and others having claims in respect of the estate of the deceased, who died on 29 June 2016, are required by the executor, William Henry Howieson, to send particulars, care of the solicitors below, within two months from the publication hereof, after which date the executor may convey or distribute the assets, having regard only to the claims of which he then has notice.

BEAUMARIS LAW,

25 North Concourse, Beaumaris, Victoria 3193.

Estate JESSIE CAMERON WATSON, late of Mercy Place Fernhill, 18–22 Fernhill Road, Sandringham, Victoria, retired shop assistant, deceased.

Creditors, next-of-kin and others having claims in respect of the estate of the deceased, who died on 6 November 2016, are required by the executor, William Russell Young Watson, to send particulars, care of the solicitors below, within two months from the publication hereof, after which date the executor may convey or distribute the assets, having regard only to the claims of which he then has notice.

BEAUMARIS LAW,

25 North Concourse, Beaumaris, Victoria 3193.

GRAHAM STEPHEN AITKEN, late of 3 Park Street, Crib Point, in the State of Victoria, deceased.

Victoria Government Gazette

Creditors, next-of-kin, and others having claims in respect of the estate of the abovenamed deceased, who died on 13 February 2017, are required to send particulars thereof to the executor, care of the undermentioned solicitors, by 30 May 2017, after which date the executor may convey or distribute the assets, having regard only to the claims of which he then has notice.

BECKWITH CLEVERDON REES, solicitors, 294 Collins Street, Melbourne 3000.

Re: STOJAN GROZDIC, late of Unit 9, 30 Eldridge Street, Footscray, Victoria 3011.

Creditors, next-of-kin and others having claims in respect of the estate of the deceased, who died on 23 October 2016, are required by the executor, Milka Milosevic, to send particulars of their claim to her, care of the undermentioned solicitors, by 30 May 2017, after which date the executor may convey or distribute the assets, having regard only to the claims of which she may then have notice.

DANIEL LAWYERS & ASSOCIATES, Level 1, 40 Droop Street, Footscray 3011.

Creditors, next-of-kin and others having claims in respect of the estate of HECTOR WILLIAM DICKIE, late of 6/3 Morrison Street, Birchip, in the State of Victoria, retired farmer, deceased, who died on 12 September 2016, are to send particulars to the executors, care of the undermentioned legal practioners, by 12 June 2017, after which date the executors will distribute the assets, having regard only to the claims of which they then have notice.

DWYER MAHON & ROBERTSON, legal practitoners, Beveridge Dome, 194–208 Beveridge Street, Swan Hill, Victoria 3585.

NOTICE OF CLAIMANTS UNDER TRUSTEE ACT 1958

(Section 33 Notice) Notice to Claimants

ROBERT JOHN PAUL DUPUY, late of 65 Chamberlain Road, Newborough, Victoria, pipeliner, deceased.

Creditors, next-of-kin and others having claims in respect of the estate of the deceased,

who died on 1 November 2016, are required by the trustee, Equity Trustees Wealth Services Limited of 2/575 Bourke Street, Melbourne, Victoria, to send particulars to the trustee, by 30 May 2017, after which date the trustee may convey or distribute the assets, having regard only to the claims of which the trustee has notice.

EQUITY TRUSTEES WEALTH SERVICES LTD,

2/575 Bourke Road, Melbourne, Victoria 3000.

Re: MARJORIE ENID MORTON, deceased.

Creditors, next-of-kin and others having claims in respect of the estate of the deceased, who died on 23 August 2016, are required by the trustee, Diane Elizabeth Torcasio, care of Featherbys lawyers of 14 Ninth Avenue, Rosebud, Victoria, to send particulars to the trustee by 31 May 2017, after which date the trustee may convey or distribute the assets, having regard only to the claims of which the trustee has notice.

FEATHERBYS LAWYERS, solicitors, Ninth Avenue, Rosebud, Victoria 3939.

KENNETH JOHN THOMPSON, late of Vinifera, Victoria, deceased.

Creditors, next-of-kin and others having claims in respect of the estate of the deceased, who died on 13 July 2016, are required by Margaret Rose Thompson, the executor of the Will of the deceased, to send particulars of their claims to her, care of the undermentioned solicitor, within 60 days from the publication of this notice, after which date the executor may convey or distribute the assets, having regard only to the claims of which she then has notice.

GARDEN & GREEN LAWYERS, 4 McCallum Street, Swan Hill, Victoria 3585.

Creditors, next-of-kin and others having claims in respect of the estate of ROBERT LESLIE FRASER, deceased, late of 6 Lakeside Court, Melton West, storeman, who died on 20 July 2009, are requested to send particulars of their claims to the executor, Simone Anne Fraser, care of the undersigned solicitors, by 30 May 2017, after which date she will convey or distribute the assets, having regard only to the claims of which she then has notice.

GRAY AND GRAY SOLICITORS, 188 High Street, Northcote, Victoria 3070.

Re: MATTHEW KENT ORCHARD.

Creditors, next-of-kin and others having claims in respect of the estate of the deceased, who died on 8 May 2016, are required by the trustee, Leah Maree Quinton, care of 900 Main Road, Eltham, Victoria, financial controller, to send particulars to the trustee by 1 June 2017, after which date the trustee may convey or distribute the assets, having regard only to the claims of which the trustee has notice.

LORRAINE JONES & ASSOCIATES, solicitors, 900 Main Road, Eltham 3095.

JOHN LIONEL GORFINE, late of 33 Tyrone Street, Werribee, Victoria, retired, deceased.

Creditors, next-of-kin and others having claims in respect of the estate of the deceased, who died on 22 December 2016, are required by the executor to send particulars of their claims to the undermentioned lawyers by 25 May 2017, after which date the executor may convey or distribute the estate, having regard only to the claims of which he has notice.

McCLUSKYS LAWYERS, 111 Bay Street, Port Melbourne, Victoria 3207.

MARTIN PETER HUNTER, deceased.

Creditors, next-of-kin, and others having claims in respect of the estate of the deceased, who died on 14 December 2016, are required by the trustee, Deidre Patricia Hunter, to send particulars to their solicitors at the address below by 30 May 2017, after which date the trustee may convey or distribute the assets, having regard only to the claims of which the trustee has notice.

MST LAWYERS, 315 Ferntree Gully Road, Mount Waverley, 3149.

Re: DOROTHY ADELA JOYCE, deceased.

Creditors, next-of-kin and others having claims in respect of the estate of the deceased, who died on 20 November 2016, are required by the trustee, Paul Joseph Joyce, to send particulars to his solicitors at the address below by 30 May 2017, after which date the trustee may convey or distribute the assets, having regard only to the claims of which the trustee has notice.

MST LAWYERS,

315 Ferntree Gully Road, Mount Waverley 3149.

Re: ANTHONY LEONARD SMITH, deceased.

Creditors, next-of-kin and others having claims in respect of the estate of the deceased, who died on 24 December 2016, are required by the legal personal representative, Michael John Smith, to send particulars to the legal personal representative, care of Moores, Level 1, 5 Burwood Road, Hawthorn, Victoria, by 25 May 2017, after which date the legal personal representative may convey or distribute the assets, having regard only to the claims of which the legal personal representative has notice.

MOORES.

Level 1, 5 Burwood Road, Hawthorn, Victoria 3122.

MICHAEL ALLAN MATTSCHOSS, late of 11/894 Burke Road, Canterbury, Victoria, tennis coach. deceased.

Creditors, next-of-kin, and others having claims in respect of the estate of the deceased, who died on 14 October 2015, are required by the trustee/administrator, Margaret Ellen Mattschoss, to send particulars to her, care of the undermentioned lawyers, by 31 May 2017, after which date the trustee may convey or distribute the assets, having regard only to the claims of which she then has notice.

OAKLEY THOMPSON & CO., lawyers, Level 17, 459 Collins Street, Melbourne, Victoria 3000.

LORNA TAYLOR, late of Southern Cross Care, 288 Melbourne Road, Newport, Victoria, Australia, retired, deceased.

Creditors, next-of-kin, and others having claims in respect of the estate of the deceased, who died on 3 October 2016, are required by Perpetual Trustee Company Limited, ACN 000 001 007, of 35/525 Collins Street, Melbourne, Victoria, the executor, to send particulars to it by 8 June 2017, after which date it may convey or distribute the assets, having regard only to the claims of which it then has notice.

PERPETUAL LEGAL SERVICES PTY LTD, 35/525 Collins Street, Melbourne, Victoria 3000.

Re: JENNIFER ANNE CORBEN YOUNG, late of Doncaster Melaleuca Lodge, 383–395 Manningham Road, Doncaster, Victoria 3108, home duties, deceased.

Creditors, next-of-kin and all others having claims in respect of the estate of the deceased, who died on 16 September 2016, are required by the executor, Francis James Ryan, to send particulars of their claims to him, care of the undermentioned solicitors, by a date not later than two months from the date of publication hereof, after which date the executor will distribute the assets, having regard only to the claims of which he has notice.

RYANS LAW OFFICES, 2a Brunswick Road, East Brunswick, Victoria 3057.

Re: MARGARET MARY MITUMER, deceased.

Creditors, next-of-kin and others having claims in respect of the estate of the deceased, who died on 25 May 2016, are required by Tamara Lee-Anne Priestley, in the Will called Tammy Leanne Priestley, the trustee of the estate of the deceased, to send particulars of their claims to her, care of the undermentioned solicitors, by 22 May 2017, after which date the trustee may convey or distribute the assets, having regard only to the claims of which the trustee has notice.

SEPTIMUS JONES & LEE, solicitors, Level 5, 99 William Street, Melbourne 3000.

LINDSAY DAVID THOMSON, late of The Elm Aged Care, 130 Country Club Drive, Safety Beach, Victoria, deceased.

Creditors, next-of-kin, and others having claims in respect of the estate of the deceased, who died on 8 November 2016, are required by the executor, Ian Leslie Thomson, to send particulars to him care of the undermentioned solicitors, by 4 June 2017, after which date the executor may convey or distribute the assets, having regard only to the claims of which he then has notice.

STIDSTON WARREN LAWYERS, Suite1, 10 Blamey Place, Mornington 3931.

MARGARET WALTON, late of Park Hill Gardens Residential Aged Care Facility, 160 Tyabb Road, Mornington, Victoria, deceased. Creditors, next-of-kin and others having claims in respect of the estate of the deceased, who died on 5 December 2016, are required by the executor, Geoffrey Ian Kidd, to send particulars to him, care of the undermentioned solicitors, by 4 June 2017, after which date the executor may convey or distribute the assets, having regard only to the claims of which he then has notice.

STIDSTON WARREN LAWYERS, Suite 1, 10 Blamey Place, Mornington 3931.

MARY KONY, late of Unit 1, 3 Carinya Crescent, Caulfield North, Victoria, retired, deceased.

Creditors, next-of-kin and others having claims in respect of the estate of the deceased, who died on 9 September 2016, are required by the executor, Susan Burubu, to send particulars of such claims to her, care of the undermentioned solicitor, by 30 May 2017, after which date the executor may convey or distribute the assets, having regard only to the claims of which she then has notice.

VERNA A. COOK, solicitor, 30 Sussex Street, Brighton, Victoria 3186.

Re: SYLVIA JEAN KESTLE, deceased.

Creditors, next-of-kin and others having claims in respect of the estate of the deceased, who died on 4 January 2017, are required by the trustee, Wendy Josephine Jones, to send particulars to the trustee, care of the undermentioned lawyers, by 16 June 2017, after which date the trustee may convey or distribute the assets, having regard only to the claims of which the trustee has notice.

WHITE CLELAND, lawyers and consultants, 3/35 Wannaeue Place, Rosebud 3939.

MICHAEL JOHN RODHOUSE, late of 22/311 Cranbourne Road, Frankston, Victoria.

Creditors, next-of-kin and others having claims in respect of the estate of the deceased, who died on 24 April 2016, are required by the personal representative, Ian Rodhouse, care of Willerby's Solicitors, 408 Nepean Highway, Frankston, Victoria 3199, to send particulars of their claim to him by 30 May 2017, after which date the personal representative may convey or distribute the estate, having regard only to the claims of which he then has notice.

Re: The estate of MARIE JOYCE MILLS, late of Villa Maria Catholic Home, 1428 Plenty Road, Bundoora, Victoria.

Creditors, next-of-kin and others having claims in respect of the estate of the deceased, who died on 15 November 2016, are required by the executors, Graham Roberts and Ronald John McCann, to send particulars to them, care of the undersigned solicitors, by a date not later than two months from the date of publication hereof, after which date the trustees may convey or distribute the assets, having regard only to the claims of which the trustees have notice.

WILLIS SIMMONDS LAWYERS, legal practitioners, 6/1 North Concourse, Beaumaris 3193.

The estate of FORBES THOMAS ROBERT WRIGHT, late of 58 Cochrane Street, Brighton, Victoria.

Creditors, next-of-kin, and others having claims in respect of the estate of the deceased, who died on 30 November 2016, are required by the executors, Peter Forbes Wright and David Bruce Wright, to send particulars to them care of the undersigned solicitors, by a date not later than two months from the date of publication hereof, after which date the trustees may convey or distribute the assets, having regard only to the claims of which the trustees have notice.

WILLIS SIMMONDS LAWYERS, legal practitioners, 6/1 North Concourse, Beaumaris 3193.

OLGA OLIVE CLARK, late of Unit 17, 11–13 Olive Street, Reservoir, Victoria.

Creditors, next-of-kin, and others having claims in respect of the estate of the deceased, who died on 3 September 2016, are required to send particulars of their claims to the executors, care of GPO Box 1946, Melbourne, Victoria 3001, by 21 June 2017, after which date the executors may convey or distribute the assets, having regard only to the claims of which they may then have notice.

WILLS & PROBATE VICTORIA, lawyers, Level 3, 20–22 McKillop Street, Melbourne 3000.

PEGGY DAISY JANSZ, late of 17 Jacobs Drive, Clarinda, Victoria 3169, dry cleaner manager, deceased.

Creditors, next-of-kin, and others having claims in respect of the Will or estate of the abovenamed, who died on 15 October 2016,

are required by the executors, Geoffrey Jansz, Randolph Adrian Jansz and Cedric Miles Jansz, care of 10 Oaklands Avenue, Ferntree Gully, Victoria 3156, to send particulars of their claims to them by 30 May 2017, after which date the executors may convey or distribute the assets and distribute the estate, having regard only to the claims of which they have notice.

Probate was granted in Victoria on 10 March 2017.

Date 23 March 2017

ZENITH LAWYERS & CONSULTANTS, Head Office, 10 Oaklands Avenue, Ferntree Gully, Victoria 3156. PO Box 2024, Mountain Gate PO, Victoria 3156. Ph (03) 9758 3366, Fax (03) 9758 9366. GT:83637. Contact George Tzilantonis.

ADVERTISEMENT OF AUCTION BY THE SHERIFF

On Thursday 4 May 2017 at 1.30 pm in the afternoon, at the Sheriff's Office, 444 Swanston Street, Carlton (unless process be stayed or satisfied).

All the estate and interest (if any) of Sandra Jane King of 177 Gladstone Street, Quarry Hill, sole proprietor of an estate in fee simple in Lot 9 on Plan of Subdivision 426941W, consisting of 8.009 hectares or thereabouts and being the land more particularly described on Certificate of Title Volume 10466 Folio 258, upon which is erected a house and known as 941 Axe Creek Road, Axe Creek, will be auctioned by the Sheriff.

Registered Mortgage (Dealing Number AG792678P) and Agreement Section 173 **Planning and Environment Act 1987** W118722C affect the said estate and interest. The Sheriff is unable to provide access to this property.

Terms: 10% deposit on the fall of the hammer. Balance within 14 days unless as stated in particulars of sale in contract of sale. Payment is by cheque only.

The property can be located by travelling south-east from Australia Post Bendigo Central Post Shop on Williamson Street towards Lyttleton Terrace, at the roundabout take the 1st exit onto Townsend Street and travel for 1.7 km, at the next roundabout continue onto Condon Street and travel for 9.5 km, turn right onto Axe Creek Road and travel for 9.8 km. The property will be located on the left–hand side of the road and known as 941 Axe Creek Road, Axe Creek. Refer RACV VicRoads Country Directory Edition 7, Map 44, G8.

Please visit Sheriff's Office Real Estate Section website at www.justice.vic.gov.au/sheriffrealestate for an information sheet on Sheriff's Auctions, a contract of sale and any other enquiries.

SHERIFF

ADVERTISEMENT OF AUCTION BY THE SHERIFF

On Thursday 11 May 2017 at 1.30 pm in the afternoon, at the Sheriff's Office, 444 Swanston Street, Carlton (unless process be stayed or satisfied).

All the estate and interest (if any) of Antony Edward Di Berardino of 15 Belvedere Road, Seaford, sole proprietor of an estate in fee simple in the land described on Certificate of Title Volume 08357 Folio 871, upon which is erected a residential house and known as 15 Belvedere Road, Seaford, will be auctioned by the Sheriff.

Registered Mortgage (Dealing Number AL249762Q) affects the said estate and interest. The Sheriff is unable to provide access to this property.

Terms: 10% deposit on the fall of the hammer. Balance within 14 days unless as stated in particulars of sale in contract of sale. Payment is by cheque only.

Please visit Sheriff's Office Real Estate Section website at www.justice.vic.gov.au/ sheriffrealestate for an information sheet on Sheriff's Auctions, a contract of sale and any other enquiries.

SHERIFF

ADVERTISEMENT OF AUCTION BY THE SHERIFF

On Thursday 11 May 2017 at 1.30 pm in the afternoon, at the Sheriff's Office, 444 Swanston Street, Carlton (unless process be stayed or satisfied).

All the estate and interest (if any) of Virak Ly of 13 Delville Avenue, Mentone, sole proprietor of an estate in fee simple in the land described on Certificate of Title Volume 08380 Folio 027, upon which is erected a house and known as 13 Morris Street, Robinvale, will be auctioned by the Sheriff.

Registered Mortgage (Dealing Number AH148951K) affects the said estate and interest. The Sheriff is unable to provide access to this property.

Terms: 10% deposit on the fall of the hammer. Balance within 14 days unless as stated in particulars of sale in contract of sale. Payment is by cheque only.

Please visit Sheriff's Office Real Estate Section website at www.justice.vic.gov.au/ sheriffrealestate for an information sheet on Sheriff's Auctions, a contract of sale and any other enquiries.

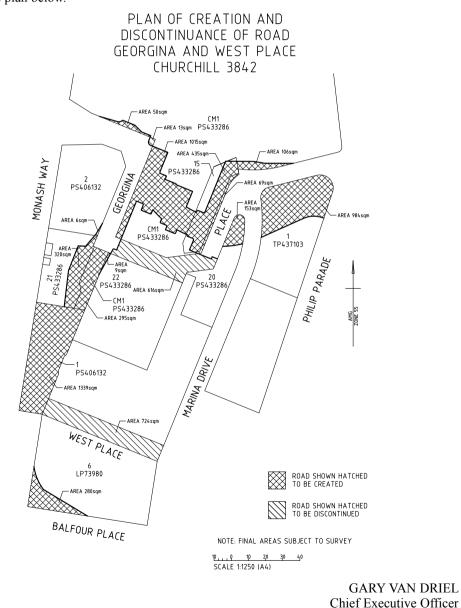
SHERIFF

GOVERNMENT AND OUTER BUDGET SECTOR AGENCIES NOTICES

LATROBE CITY COUNCIL

Road Discontinuance and Public Highway Declarations Georgina Place and West Place, Churchill

Pursuant to section 206 and Schedule 10, Clause 3 of the **Local Government Act 1989**, the Latrobe City Council, at its ordinary meeting held on 21 November 2011, having given public notice and considered submissions to discontinue parts of Georgina Place and West Place, Churchill, resolved to declare the new alignments of Georgina Place and West Place, Churchill, as shown on the plan below.

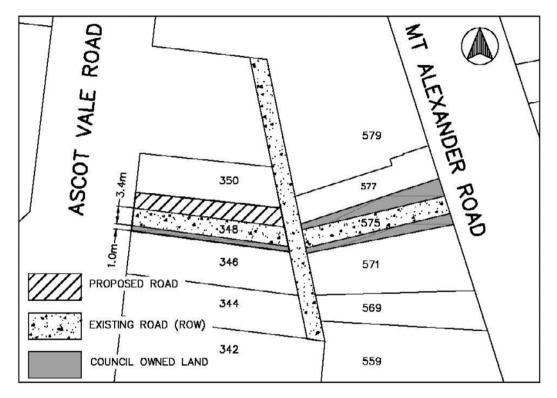




Victoria Government Gazette

DECLARATION OF ROAD

Pursuant to section 11(1) of the Road Management Act 2004 ('the Act'), the Moonee Valley City Council, at its meeting held on 28 February 2017, declared that the northern strip of the land owned by Moonee Valley City Council, at 348 Ascot Vale Road, Moonee Ponds, as shown hatched on the plan below, be a road for the purposes of the Act from the date of publication of this notice.

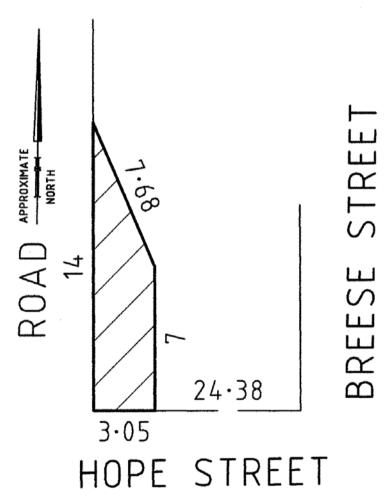


BRYAN LANCASTER Chief Executive

MORELAND CITY COUNCIL

Declaration of a Public Highway

Pursuant to section 204(1) of the **Local Government Act 1989**, the Moreland City Council at its ordinary meeting held on 14 September 2016, declared that the land shown hatched on the plan below, forming part of Council's car park at 1–9 Breese Street, Brunswick, to be a public highway for the purposes of the **Local Government Act 1989**, on and from the date of publication of this notice.



NERINA DI LORENZO Chief Executive Officer

MAROONDAH CITY COUNCIL

Notice of Intention to Amend Road Management Plan

In accordance with the **Road Management Act 2004** (Act), Maroondah City Council gives notice that it proposes to amend its Road Management Plan (RMP).

The RMP details the standards in relation to, and the priorities to be given to, the inspection, maintenance and repairs of roads, road related infrastructure and pathways to which the RMP applies.

The purpose of the review, consistent with the role, function and responsibilities of Council as a Road Authority under the Act, is to clarify the work process, update references, revise selected intervention standards, revise selected response times and make miscellaneous updates where required.

Copies of the amended RMP may be inspected at Maroondah City Council Offices at Braeside Avenue, Ringwood, or Civic Square, Croydon, or Realm, 179 Maroondah Highway, Ringwood, or via Council's website at www.maroondah.vic.gov.au

Any person proposing to make a written submission on the proposed amendment must do so before 5.00 pm on Friday 28 April 2017. All submissions will be considered in accordance with section 223 of the **Local Government Act 1989**.

Submissions should be posted to: Chief Executive Officer, Maroondah City Council, PO Box 156, Ringwood 3134; or sent by email to maroondah@maroondah.vic.gov.au

Enquiries about the RMP should be directed to the Manager Assets on 1300 88 22 33 or 9298 4598.

STEVE KOZLOWSKI Chief Executive Office



NOTICE OF INTENTION TO REVIEW LOCAL LAW MEETING PROCEDURE 2007

Moira Shire Council is undertaking a review of its Local Law Meeting Procedures 2007 in accordance with the Local Government Act 1989.

The purpose of the Local Law is to:

- specify the process for the election of the Mayor;
- establish procedures for the general conduct of Council, Section 86 and Advisory Committee meetings;
- provide guidance for public interaction in Council meetings; and
- prescribe penalties for breaches of the Local Law.

A copy of the draft Local Law and an explanatory document may be found on the Council's website and at our service centres in Cobram and Yarrawonga.

Any person wishing to make a submission in respect of the draft Local Law must do so in writing no later than close of business on Thursday 27 April 2017.

Submissions can be lodged online, at our service centres in Cobram and Yarrawonga or by mail addressed to: Office of CEO, Moira Shire Council, PO Box 578, Cobram, Victoria 3644.

A person who wishes to address Council in respect to their submission must indicate in writing at the time of lodging the submission. A committee of Council meeting to hear submissions will commence at 5 pm Wednesday 10 May 2017 at the Civic Centre, Cobram.

ANDREW CLOSE Acting Chief Executive Officer



Road Management Act 2004

PROPOSED ROAD MANAGEMENT PLAN 2017

In accordance with section 54(5) of the **Road Management Act 2004**, Murrindindi Shire Council (Council) gives notice that it has conducted a review of its Road Management Plan.

The purpose of the review, consistent with the role, functions and responsibilities of the Council as a road authority under the Act, is to ensure the standards in relation to, and the priorities to be given to, the inspection, maintenance and repair of the roads and the classes of road to which the Council's Road Management Plan applies are safe, efficient and appropriate for use by the community served by the Council.

The review applied to all of the roads and classes of roads to which the Road Management Plan applies.

A copy of the Council's proposed Road Management Plan may be inspected from 9.00 am–5.00 pm at the Council Offices, Alexandra, Yea and Kinglake or on Council's website at www.murrindindi.vic.gov.au by searching 'Road Management Plan'.

Members of the public are invited to make written submissions on the proposed Road Management Plan. Written submissions should be marked 'Proposed Road Management Plan 2017' and addressed to the Manager Infrastructure Assets, Murrindindi Shire Council, PO Box 138, Alexandra, Victoria 3714. Written submissions must be received by 5.00 pm on Monday 1 May 2017.

Anyone who wishes to speak in support of their written submission is invited to speak at a Council briefing session held on Wednesday 10 May 2017 at 6.30 pm at the Alexandra Council Chambers.

For further information please contact Council's Manager Infrastructure Assets, John Canny, on 5772 0333 or via email at jcanny@murrindindi.vic.gov.au



PROPOSED REVISION OF COMMUNITY AMENITY LOCAL LAW

Wangaratta Rural City Council intends to make a revised Local Law (replacing existing Local Law No. 1 Community Amenity and Local Law No. 3 Murray to Mountains Rail Trail).

The proposed revised Local Law No. 1 of 2017 Community Amenity intends to:

- consolidate the continuing provisions of the existing Local Law No. 1 and Local Law No. 3, and will update and simplify the language and reorganise the structure of the local law document to current best standards;
- be consistent with similar local law provisions of other municipalities;
- cover some gaps to allow response to concerns of the public over amenity issues;
- review a limited number of infringement penalties; and
- be more comprehensive and reduce reliance on Local Law Policies for its implementation.

A Community Impact Statement has been prepared to inform the community about the proposed Local Law and to assist any member of the public who may wish to make a submission to Council.

Copies of the proposed Local Law and the Community Impact Statement can be obtained from the Wangaratta Government Centre and on Council's website at www.wangaratta.vic.gov.au

How do I make my written submission?

Any person affected by the proposed Local Law may make a written submission relating to the proposed policy. Submissions will be received up to 5.00 pm on Friday 28 April 2017.

In their written submission, a person may also request to be heard by a Committee of Council in support of their submission, prior to Council considering the proposal. Submitters will be notified before the relevant meeting date. By email: council@wangaratta.vic.gov. au. Please include 'Proposed Revision of Community Amenity Local Law' in the subject line. By mail: PO Box 238, Wangaratta, Victoria 3676. Please include 'Proposed Revision of Community Amenity Local Law' as the reference. In person: you may submit your written submission to: Customer Services, Wangaratta Government Centre – corner Ford and Ovens Street, Wangaratta. Please include 'Proposed Revision of Community Amenity Local Law' as the reference to your submission.

For all enquiries, please contact Council's Manager Building, Planning and Compliance or our Community Compliance Coordinator on 5722 0888 or council@wangaratta.vic.gov.au

BRENDAN McGRATH Chief Executive Officer



REVIEW OF ROAD MANAGEMENT PLAN 2017

In accordance with section 302 of the Road Management (General) Regulations 2005, the Rural City of Wangaratta gives notice of its intention to conduct a review of its Road Management Plan.

The purpose of the review is to assess current road management practices, including the inspection, maintenance and repair of all Council's roads as listed in its Register of Public Roads, with consideration of Council's resources and community expectations.

Notable changes to the RMP include changes to the road hierarchy with the addition of a fourth classification being Limited Access road. Another notable change is to the levels of service for maintenance management in relation to response times. In regards to path assets, the medium path classification has been removed from the hierarchy. Path assets are now classed as either 'high' or 'low'.

Copies of the reviewed Road Management Plan can be inspected at the Wangaratta Government Centre, 62–68 Ovens Street, Wangaratta, during normal business hours or online at www.wangaratta.vic.gov.au Any person wishing to make a submission to the review can do so in writing. Submissions must be received by close of business Friday 28 April 2017.

Submissions should be addressed to Maree Walker – Manager Infrastructure Planning and Delivery, Rural City of Wangaratta, PO Box 238, Wangaratta 3676, or emailed to council@wangaratta.vic.gov.au

For further information please contact Anne Richardson – Asset Planning Coordinator on 5722 0888.

BRENDAN McGRATH Chief Executive Officer

WELLINGTON SHIRE COUNCIL

Road Management Plan Review

Wellington Shire Council is conducting a review of its Road Management Plan in accordance with the **Road Management Act 2004** and the Road Management (General) Regulations 2016.

The purpose of the review is to ensure the standards and priorities related to the inspection, maintenance and repair of Wellington Shire Council roads are appropriate. The Road Management Plan applies to all roads that Wellington Shire Council is responsible for.

Copies of the current Road Management Plan 2013 and Draft Road Management Plan 2017 can be inspected at Wellington Shire Council Service Centres located in Sale and Yarram, and also Council's website, www.wellington.vic.gov.au

Any person who wishes to make a submission in relation to the Draft Road Management Plan 2017 may do so by post or email by 30 April 2017.

Submissions should be addressed to the Chief Executive Officer, Wellington Shire Council, PO Box 506, Sale 3850, or via email to enquiries@wellington.vic.gov.au

LAND ACQUISITION AND COMPENSATION REGULATIONS 2010 NO. 44 FORM 7

S. 21(a) Reg. 16

Notice of Acquisition

Compulsory Acquisition of Interest in Land

The Wellington Shire Council declares that by this notice it acquires all the following interests being the whole of each property and interest described as:

Ninety Mile Beach

Volume 8430 Folio 567

Folio 614

Restructure Plans Stages R7, R8 and R9

Joe Corso 13 Mermaid PL Golden Beach Lot 3076 PS 56916 Volume 8430 Folio 505

Galliano and Guido Colla 279 Flamingo Dve Golden Beach Lot 3082 PS 56916 Volume 8430 Folio 511

Giorgio Galantini 644 Shoreline Dve Golden Beach Lot 3110 PS 56916 Volume 8430 Folio 539

Ralph Chandler 19 Sailors Way Golden Beach Lot 3121 PS 56916 Volume 8430 Folio 550

Anthony G S Durham 243 Flamingo Dve Golden Beach Lot 3132 PS 56916 Volume 8430 Folio 561 Patricia and Estate of Vincent Moran 231 Flamingo Dve Golden Beach Lot 3138 PS 56916

Valentino Chiacchia 19 Winklers Way Golden Beach Lot 3143 PS 56916 Volume 8430 Folio 572 Estate of Albino Venzon 12 and 14 Salt Spray Crt Golden Beach Lots 3177 and 3178 PS 56916

Volume 8430 Folio 606 and Volume 8430 Folio 607 **Salvatore Mercogliano** 632 Shoreline Dve Golden Beach Lot 3185 PS 56916 Volume 8430

Donato Di Fabio 604 Shoreline Dve Golden Beach Lot 3208 PS 56916 Volume 8430 Folio 637 **Estate of Ivan Pavelic** 584 Shoreline Dve Golden Beach Lot 3239 PS 56916 Volume 8430 Folio 668 **Estate of Geoffrey and Kathleen Shaw** 13 Ebb Tide Way Golden Beach Lot 3245 PS 56916 Volume 8430 Folio 674

William Isbel 568 Shoreline Dve Golden Beach Lot 3298 PS 56916 Volume 8430 Folio 727

Anna Demetriou 572 Shoreline Dve Golden Beach Lot 3300 PS 56916 Volume 8430 Folio 729

Catina Georghiou 190 Flamingo Dve Golden Beach Lot 3416 PS 56916 Volume 8430 Folio 845

Estate of Spiros Venizelos 268 Flamingo Dve Golden Beach Lot 3453 PS 56916 Volume 8430 Folio 882

Joseph Mizzi 293 Flamingo Dve Golden Beach Lot 4209 PS 58836 Volume 8514 Folio 259 **William and Cornelia Suyker** 307 Flamingo Dve Golden Beach Lot 4216 PS 58836 Volume 8514 Folio 266

Joseph Mizzi 311 Flamingo Dve Golden Beach Lot 4218 PS 58836 Volume 8514 Folio 268
George Viner 11 Clipper Crt Golden Beach Lot 4240 PS 58836 Volume 8514 Folio 290
ILona Zsidai 690 Shoreline Dve Golden Beach Lot 4256 PS 58836 Volume 8514 Folio 306
John Dimitrakakis 696 Shoreline Dve Golden Beach Lot 4259 PS 58836 Volume 8514 Folio 309
Rocco Zahra 13 Anchorage Way Golden Beach Lot 4267 PS 58836 Volume 8514 Folio 317
John Rangott 10 Barbados Way Golden Beach Lot 4283 PS 58836 Volume 8514 Folio 333
Estate of Florence Nellie Rowney 708 Shoreline Dve Golden Beach Lot 4302 PS 58836 Volume 8514 Folio 352

Stevan Miles 714 Shoreline Dve Golden Beach Lot 4305 PS 58836 Volume 8514 Folio 355 **Vito Bono and Maria Rosa Bono** 11 Barbados Way Golden Beach Lot 4319 PS 58836 Volume 8514 Folio 369

Estate of Oana Alexander 357 Flamingo Dve Golden Beach Lot 4331 PS 58836 Volume 8514 Folio 381

Estate of Edna Riordan 11 and 13 Cadence Crt Golden Beach Lots 4343 and 4344 PS 58836 Volume 8514 Folio 393 and Volume 8514 Folio 394

Helen Winifred Hadden 8 Cadence Crt Golden Beach Lot 4348 PS 58836 Volume 8514 Folio 398 John Graham Day and Heather Margaret De Kessler 5 Captains Crt Golden Beach Lot 4364 PS 58836 Volume 8514 Folio 414

Jane Elizabeth Golding 4 Captains Crt Golden Beach Lot 4366 PS 58836 Volume 8514 Folio 416

Ninety Mile Beach Restructure Plan Stage R10

Patricia Planner 3 Caribbean Way Golden Beach Lot 4371 PS 58836 Volume 8514 Folio 421

Gerhard Herbert Richard Ludtke and Estate Susan Ann Ludtke 5 Caribbean Way Golden
Beach Lot 4372 PS 58836 Volume 8514 Folio 422

Frank Jelynek 9 Caribbean Way Golden Beach Lot 4374 PS 58836 Volume 8514 Folio 424

Damian Zammit 377 Flamingo Dve Golden Beach Lot 4386 PS 58836 Volume 8514 Folio 436

Gianni Pellegrini 30 Balboa Way Golden Beach Lot 4394 PS 58836 Volume 8514 Folio 444

Lillian Mercieca 28 Balboa Way Golden Beach Lot 4395 PS 58836 Volume 8514 Folio 445

Stephen Charles Norris Howell 20 Eldorado Dve Golden Beach Lot 4408 PS 58836 Volume 8514

Folio 458

Hassan Aziz 748 Shoreline Dve Golden Beach Lot 4419 PS 55836 Volume 8514 Folio 469 **Joseph and Pelagia Fitkowski** 6 Balboa Way Golden Beach Lot 4443 PS 58836 Volume 8514 Folio 493

Elio Coghetto 764 Shoreline Dve Golden Beach Lot 4460 PS 58836 Volume 8514 Folio 510 **Alfeo Coghetto** 766 Shoreline Dve Golden Beach Lot 4461 PS 58836 Volume 8514 Folio 511 **Hendrikus and Guurtje Wagemaker** 3 and 5 Balboa Way Golden Beach Lots 4463 and 4464 PS 58836 Volume 8514 Folio 513 and Volume 8514 Folio 514

George Woods 7 Balboa Way Golden Beach Lot 4465 PS 58836 Volume 8514 Folio 515 **Pietro Ghegin** 11 and 13 Balboa Way Golden Beach Lots 4467 and 4468 PS 58836 Volume 8514 Folio 517 and Volume 8514 Folio 518

Sydney Keith Cairns 15 Balboa Way Golden Beach Lot 4469 PS 58836 Volume 8514 Folio 519 **Laurence John and Edith Angelina Neate** 17 Balboa Way Golden Beach Lot 4470 PS 58836 Volume 8514 Folio 520

Guido Fornaro 33 Eldorado Dve Golden Beach Lot 4473 PS 58836 Volume 8514 Folio 523 **Luigi Angelini** 14 and 16 Panama Way Golden Beach Lots 4478 and 4479 PS 58836 Volume 8514 Folio 528 and Volume 8514 Folio 529

Roland Heutter 770 Shoreline Dve Golden Beach Lot 4485 PS 58836 Volume 8514 Folio 535 Lawrence John Borg 778 Shoreline Dve Golden Beach Lot 4489 PS 58836 Volume 8514 Folio 539 Estate of Francis John O'Shea 4 and 6 Manila Way Golden Beach Lots 4507 and 4508 PS 58836 Volume 8514 Folio 557 and Volume 8514 Folio 558

Jim Kavellaris 9 Manila Way Golden Beach Lot 4522 PS 58836 Volume 8514 Folio 572 Nikolaos Economou 45 Eldorado Dve Golden Beach Lot 4526 PS 58836 Volume 8514 Folio 576 Annunziata Santoro 47 Eldorado Dve Golden Beach Lot 4527 PS 58836 Volume 8514 Folio 577 Keith Graham Howell 788 Shoreline Dve Golden Beach Lot 4541 PS 58836 Volume 8514 Folio 591 Paul Giordmaina 9 Galleon Way Golden Beach Lot 4550 PS 58836 Volume 8514 Folio 600

Unico and Olema Cipriani 17 Galleon Way Golden Beach Lot 4554 PS 58836 Volume 8514 Folio 604

Unico Cipriani 20 Foreshore Dve Golden Beach Lot 4559 PS 58836 Volume 8514 Folio 609 Catina Georghiou 18 Foreshore Dve Golden Beach Lot 4560 PS 58836 Volume 8514 Folio 610

Napoleone and Aileen Timpani 401 Flamingo Dve Golden Beach Lot 4599 PS 58836 Volume 8514 Folio 643

Estate of Frank and Francis Harris 403 Flamingo Dve Golden Beach Lot 4600 PS 58836 Volume 8514 Folio 644

Wolfgang and Elfriede Gerhardt 431 Flamingo Dve Golden Beach Lot 4614 PS 58836 Volume 8514 Folio 658

Franco De Filippis 28 Foreshore Dve Golden Beach Lot 4616 PS 58836 Volume 8514 Folio 660 **Malcolm Edwards and Ann Vincent** 354 Flamingo Dve Golden Beach Lot 4624 PS 58836 Volume 8514 Folio 668

Estate of Anna Tabone 386 Flamingo Dve Golden Beach Lot 4652 PS 58836 Volume 8514 Folio 696

Estate of Edward George Anderson 380 Flamingo Dve Golden Beach Lot 4655 PS 58836 Volume 8514 Folio 699

Ninety Mile Beach Restructure Plan Stage R11

Peter Cafarella 15 Foreshore Dve Golden Beach Lot 4669 PS 58838 Volume 8516 Folio 497

Estate of Emilio Svich 800 Shoreline Dve Golden Beach Lot 4684 PS 58838 Volume 8516 Folio 512

William Isbel 802 Shoreline Dve Golden Beach Lot 4685 PS 58838 Volume 8516 Folio 513

David Albert Thomas 4 Juan Dve Golden Beach Lot 4690 PS 58838 Volume 8516 Folio 518

Dragica Ball 10 Juan Dve Golden Beach Lot 4698 PS 58838 Volume 8516 Folio 526

Pamela Vlach 12 Juan Dve Golden Beach Lot 4699 PS 58838 Volume 8516 Folio 527

Charlie and Paula Zarb 15 Leeward Way Golden Beach Lot 4702 PS 58838 Volume 8516 Folio 530 **Estate of Francis Byron Henderson** 5 Leeward Way Golden Beach Lot 4707 PS 58838 Volume 8516 Folio 535

Estate of Emilio Svich 3 Leeward Way Golden Beach Lot 4708 PS 58838 Volume 8516 Folio 536 Dina Grajzman 12 Leeward Way Golden Beach Lot 4713 PS 58838 Volume 8746 Folio 896 Mario Valteri 16 Leeward Way Golden Beach Lot 4715 PS 58838 Volume 8516 Folio 543 Rosario Bonanno 445 Flamingo Dve Golden Beach Lot 4734 PS 58838 Volume 8516 Folio 562 Biruto Rita Timmermanis 11 Columbia Crt Golden Beach Lot 4748 PS 58838 Volume 8516 Folio 576

Robin Noel Wassell 21 Foreshore Dve Golden Beach Lot 4754 PS 58838 Volume 8945 Folio 708 **Ann Vincent** 376 Flamingo Dve Golden Beach Lot 4767 PS 58838 Volume 8516 Folio 595

Ronald James Pike 386 and 388 Flamingo Dve Golden Beach Lots 4772 and 4773 PS 58838 Volume 8516 Folio 600 and Volume 8516 Folio 601

Ferruccio Pilotto 400 Flamingo Dve Golden Beach Lot 4779 PS 58838 Volume 8516 Folio 607 **Barbara Ludwicka Helena Maria Prior** 402 Flamingo Dve Golden Beach Lot 4780 PS 58838 Volume 8516 Folio 608

Russell Charles Camm 404 Flamingo Dve Golden Beach Lot 4781 PS 58838 Volume 8516 Folio 609

Ian and Anne Denise Russell 430 Flamingo Dve Golden Beach Lot 4794 PS 58838 Volume 8516 Folio 622

Robert Emmanuel Bologna 3 Juan Dve Golden Beach Lot 4796 PS 58838 Volume 8516 Folio 624 **John Scieluna** 9 Juan Dve Golden Beach Lot 4799 PS 58838 Volume 8516 Folio 627

Frank Stuart McGregor 16 Nicaragua Way Golden Beach Lot 4823 PS 58838 Volume 8516 Folio 651

Penzo Dante 14 Nicaragua Way Golden Beach Lot 4824 PS 58838 Volume 8516 Folio 652

Giono Taldo 12 Nicaragua Way Golden Beach Lot 4825 PS 58838 Volume 8516 Folio 653

Ian Glew 9 Nicaragua Way Golden Beach Lot 4838 PS 58838 Volume 8516 Folio 666

Estate of Grace Mary Taylor 473 Flamingo Dve Golden Beach Lot 4845 PS 58838 Volume 8516 Folio 673

Estate of William White 8 Honduras Rd Golden Beach Lot 4855 PS 58838 Volume 8516 Folio 683 William John Cunningham 17 Honduras Rd Golden Beach Lot 4870 PS 58838 Volume 8516 Folio 698

Estate of Giuseppe Zanotto 483 Flamingo Dve Golden Beach Lot 4871 PS 58838 Volume 8516 Folio 699

Morre and Gwen Charny 6 Santiago Way Golden Beach Lot 4885 PS 58838 Volume 8516 Folio 713

Liane Link 6 Christobal Crt Golden Beach Lot 4894 PS 58838 Volume 8516 Folio 722

Malcolm Edwards 850 Shoreline Dve Golden Beach Lot 4905 PS 58838 Volume 8516 Folio 733

Malcolm Edwards 852 Shoreline Dve Golden Beach Lot 1 TP 142847G (formerly Lot 4906 PS 58838) Volume 9924 Folio 899

Carlo Perozzi and Maria Perozzi 860 Shoreline Dve Golden Beach Lot 4910 PS 58838 Volume 8516 Folio 738

Domenico Cimino 2 Puerto Rica Way Golden Beach Lot 4913 PS 58838 Volume 8516 Folio 741 **Estate James Gould and Debbie Gould** 8 Puerto Rica Way Golden Beach Lot 4916 PS 58838 Volume 8516 Folio 744

Estates of Francesco and Giovanni Tuccio 23 Nassau Ave Golden Beach Lot 4917 PS 58838 Volume 8516 Folio 745

Maria and Sebastiano Gallo 21 Nassau Ave Golden Beach Lot 4918 PS 58838 Volume 8516 Folio 746

Peter Melville 13 Nassau Ave Golden Beach Lot 4922 PS 58838 Volume 8516 Folio 750

Fortunato Mercuri 511 Flamingo Dve Golden Beach Lot 4957 PS 58838 Volume 8516 Folio 785

Ninety Mile Beach Restructure Plan Stage R12

Gustina Costa 531 Flamingo Dve Golden Beach Lot 4977 PS 58838 Volume 8516 Folio 805

Biruto Rita Timmermanis 16 Habana Way Golden Beach Lot 4985 PS 58838 Volume 8516 Folio 813

Ernest and Gertude Tobias 12 Habana Way Golden Beach Lot 4987 PS 58838 Volume 8516 Folio 815

Marian Albonyi 8 Habana Way Golden Beach Lot 4989 PS 58838 Volume 8516 Folio 817

Luigi Camboni 11 Convoy Crt Golden Beach Lot 4996 PS 58838 Volume 8516 Folio 824

Andreas Bouziotis 10 Convoy Crt Golden Beach Lot 4997 PS 58838 Volume 8516 Folio 825

Helenih Steel 1 Habana Way Golden Beach Lot 5006 PS 58838 Volume 8516 Folio 834

Ronald George Howe and Frank Macdonald and Leslie Macdonald 882 Shoreline Dve Golden Beach Lot 5007 PS 58838 Volume 8516 Folio 835

Barry James Cleland~906~Shoreline~Dve~Golden~Beach~Lot~5019~PS~58838~Volume~8516~Folio~847

Mike Batistini 7 Habana Way Golden Beach Lot 5035 PS 58838 Volume 8516 Folio 863

John Goranitis 14 Tampico Ave Golden Beach Lot 5042 PS 58838 Volume 8516 Folio 870

Filippo Di Natale 6 Kingston Way Golden Beach Lot 5021 PS 58838 Volume 8516 Folio 849

Mary Angela Mooney 12 Kingston Way Golden Beach Lot 5052 PS 58838 Volume 8516 Folio 880 Steven Maxwell Thomson 567 Flamingo Dve Golden Beach Lot 5057 PS 58838 Volume 8516 Folio 885

Estate of Wasyl Danylczow 559 Flamingo Dve Golden Beach Lot 5061 PS 58838 Volume 8516 Folio 889

Les and Jeanette Bamford 555 Flamingo Dve Golden Beach Lot 5063 PS 58838 Volume 8516 Folio 891

Leila Calder 17 Habana Way Golden Beach Lot 5071 PS 58838 Volume 8516 Folio 899

Zissis Karafilopoulos 9 Kingston Way Golden Beach Lot 5076 PS 58838 Volume 8516 Folio 904

Ferruccio Pilotto 11 Kingston Way Golden Beach Lot 5077 PS 58838 Volume 8516 Folio 905

Paul Tabone 13 Kingston Way Golden Beach Lot 5078 PS 58838 Volume 8516 Folio 906

Noleen Lurje 3 Costa Rica Crt Golden Beach Lot 5098 PS 58838 Volume 8516 Folio 926

Margaret E and Estate of Alfred Henry Teal 16 and 18 San Felipe Way Golden Beach Lots 5132 and 5133 PS 58839 Volume 8516 Folio 960 and Volume 8516 Folio 961

Domenico Cerantonio 10 San Felipe Way Golden Beach Lot 5136 PS 58838 Volume 8516 Folio 964 **Mancinelli Antonio Narni** 6 San Felipe Way Golden Beach Lot 5138 PS 58838 Volume 8516 Folio 966

Estate of Alfred Henry Teal 5 San Felipe Way Golden Beach Lot 5146 PS 58838 Volume 8516 Folio 974

Brien Shears 9 San Felipe Way Golden Beach Lot 5148 PS 58838 Volume 8516 Folio 976 Columb Mellon 17 San Felipe Way Golden Beach Lot 5152 PS 58838 Volume 8516 Folio 980 Estate of Ninfa Bisiani 936 Shoreline Dve Golden Beach Lot 5169 PS 58838 Volume 8516 Folio 997 Christina Athanasiadis 596 Flamingo Dve Golden Beach Lot 5189 PS 58838 Volume 8517 Folio 018

Ninety Mile Beach

Restructure Plan Stage R13

Columb Mellon 5 Mirrabella Dve Flamingo Beach Lot 6035 PS 58839 Volume 8517 Folio 241 **Estate of Dimitra Spyrou** 15 Mirrabella Dve Flamingo Beach Lot 6040 PS 58839 Volume 8517 Folio 246

Fiona Margaret Macleod 619 Flamingo Dve Flamingo Beach Lot 6041 PS 58839 Volume 8517 Folio 247

Estate of Paul Cini 623 Flamingo Dve Flamingo Beach Lot 6043 PS 58839 Volume 8517 Folio 249 **Elsie Louisa Hamblin** 631 Flamingo Dve Flamingo Beach Lot 6047 PS 58839 Volume 8517 Folio 253

Estate of Antonio and Maria Pino 639 Flamingo Dve Flamingo Beach Lot 6051 PS 58839 Volume 8517 Folio 257

Zygfryd Cwik 645 Flamingo Dve Flamingo Beach Lot 6054 PS 58839 Volume 8517 Folio 260 **Juerge Scheppan** 30 Caravellas Way Flamingo Beach Lot 6060 PS 58839 Volume 8517 Folio 266

Josepa Diez 24 Caravellas Way Flamingo Beach Lot 6063 PS 58839 Volume 8517 Folio 269 **Estate of Henry Riessbeck** 4 Caravellas Way Flamingo Beach Lot 6073 PS 58839 Volume 8517 Folio 279

Paul William and Janice Isabel May 5 and 7 Caravellas Way Flamingo Beach Lots 6075 and 6076 PS 58839 Volume 8517 Folio 281 and Volume 8517 Folio 282

Alfred Seisun 11 Caravellas Way Flamingo Beach Lot 6078 PS 58839 Volume 8517 Folio 284 **Estate of Cornelius Teeken** 14 San Nicola Dve Flamingo Beach Lot 6088 PS 58839 Volume 8517 Folio 294

Wanda Laskowski 20 Santos Way Flamingo Beach Lot 6096 PS 58839 Volume 8517 Folio 302 Aldo Barbieri 6 San Nicola Dve Flamingo Beach Lot 6112 PS 58839 Volume 8517 Folio 318 Joseph Talia 9 Belmonte Way Flamingo Beach Lot 6134 PS 58839 Volume 8517 Folio 340 Guiseppe Zimbardi 19 Belmonte Way Flamingo Beach Lot 6139 PS 58839 Volume 8517 Folio 345 Peter Waldbuhm Marke 6 San Remo Dve Flamingo Beach Lot 6143 PS 58839 Volume 8517 Folio 349

Karl and Aline Bozelle 8 Catamarca Crt Flamingo Beach Lot 6159 PS 58839 Volume 8517 Folio 365

Peter Bouziotis 15 San Nicola Dve Flamingo Beach Lot 6168 PS 58839 Volume 8517 Folio 374

Charles Micallef 651 Flamingo Dve Flamingo Beach Lot 6177 PS 58839 Volume 8517 Folio 383

Angelo De Lorenzo 655 Flamingo Dve Flamingo Beach Lot 6179 PS 58839 Volume 8517 Folio 385

Ivy Minnie Ward 22 San Remo Dve Flamingo Beach Lot 6191 PS 58839 Volume 8517 Folio 397

Patrick Joseph Weldon 3 Amigo Crt Flamingo Beach Lot 6198 PS 58839 Volume 8517 Folio 404

Gustina Costa 11 Amigo Crt Flamingo Beach Lot 6202 PS 58839 Volume 8517 Folio 408

Erna Golz 13 Amigo Crt Flamingo Beach Lot 6203 PS 58839 Volume 8517 Folio 409

Hendrika Van Den Berg 8 Amigo Crt Flamingo Beach Lot 6209 PS 58839 Volume 8517 Folio 415

Estate of Michael John Stepien and Barbara Yolanda Chapman 4 Belmonte Way Flamingo Beach Lot 6213 PS 58839 Volume 8517 Folio 419

Renzo Turicchi 11 San Remo Dve Flamingo Beach Lot 6222 PS 58839 Volume 8517 Folio 428 Antonio Speziale 15 San Remo Dve Flamingo Beach Lot 6224 PS 58839 Volume 8517 Folio 430 Luigi Renda 19 San Remo Dve Flamingo Beach Lot 6226 PS 58839 Volume 8517 Folio 432 Giuseppe Labozzetta 68 San Jose Dve Flamingo Beach Lot 6231 PS 58839 Volume 8517 Folio 437 Charles Horvath 11 and 13 San Pedro Way Flamingo Beach Lots 6256 and 6257 PS 58839 Volume 8517 Folio 462 and Volume 8517 Folio 463

Lino Primon 28 San Antonio Dve Flamingo Beach Lot 6268 PS 58839 Volume 8517 Folio 474 **Romano Miotto** 20 and 22 San Antonio Dve Flamingo Beach Lots 6271 and 6272 PS 58839 Volume 8517 Folio 477 and Volume 8517 Folio 478

Peter Nicolosi 4 San Julian Way Flamingo Beach Lot 6289 PS 58839 Volume 8517 Folio 495 Frederick and Elizabeth Miller Croft 21 San Antonio Dve Flamingo Beach Lot 6299 PS 58839 Volume 8517 Folio 505

George and Estate of Gracie Stellini 25 San Antonio Dve Flamingo Beach Lot 6301 PS 58839 Volume 8517 Folio 507

Lino Primon 29 San Antonio Dve Flamingo Beach Lot 6303 PS 58839 Volume 8517 Folio 509 Joseph Stellini 26 San Julian Way Flamingo Beach Lot 6310 PS 58839 Volume 8517 Folio 516 Giuseppe Nesci 10 San Julian Way Flamingo Beach Lot 1 TP 108542Y (former Lot 6318 PS 58839) Volume 9684 Folio 106

Carmine Greco 6 San Julian Way Flamingo Beach Lot 6320 PS 58839 Volume 8517 Folio 526

Harold and Patricia Spencer 61 San Jose Dve Flamingo Beach Lot 6328 PS 58839 Volume 8517 Folio 534

Joseph Fugiel 63 San Jose Dve Flamingo Beach Lot 6329 PS 58839 Volume 8517 Folio 535

Ted Wolany 71 San Jose Dve Flamingo Beach Lot 6333 PS 58839 Volume 8517 Folio 539

John Philippona 683 and 685 Flamingo Dve Flamingo Beach Lots 6352 and 6353 PS 58839 Volume 8517 Folio 558 and Volume 8517 Folio 559

Helen Vassou 691 Flamingo Dve Flamingo Beach Lot 6356 PS 58839 Volume 8517 Folio 562

Wallace Stuart and Susan Jennifer Cameron 693 Flamingo Dve Flamingo Beach Lot 6357 PS 58839 Volume 8517 Folio 563

Frank Galea-Pace 36 San Julian Way Flamingo Beach Lot 6362 PS 58839 Volume 8517 Folio 568 **Peter Traurig** Helen Crt Flamingo Beach Lot 7655 PS 58839 Volume 8517 Folio 933

Chris Alexopoulos Helen Crt Flamingo Beach Lot 7660 PS 58839 Volume 8517 Folio 938

Ninety Mile Beach Restructure Plan Stage R14

Frank Galea-Pace 1002 Shoreline Dve Flamingo Beach Lot 6363 PS 58839 Volume 8517 Folio 569 **Gerardo and Marie Bevilacqua** 1004 Shoreline Dve Flamingo Beach Lot 6364 PS 58839 Volume 8517 Folio 570

Stefania Toffetti 1006 and 1008 Shoreline Dve Flamingo Beach Lots 6365 and 6366 PS 58839 Volume 8517 Folio 571 and Volume 8517 Folio 572

Peter Nicolosi 11 San Julian Way Flamingo Beach Lot 6371 PS 58839 Volume 8517 Folio 577 Giovanni Baldassin 13 San Julian Way Flamingo Beach Lot 6372 PS 58839 Volume 8517 Folio 578 Bruce Noel and Margaret Harvey 24 San Flores Way Flamingo Beach Lot 6376 PS 58839 Volume 8517 Folio 582

Antonio Baldassin 14 San Flores Way Flamingo Beach Lot 6381 PS 58839 Volume 8517 Folio 587 Ernest and J King 6 San Flores Way Flamingo Beach Lot 6385 PS 58839 Volume 8517 Folio 591 Antonio D'Allessandro 7 San Flores Way Flamingo Beach Lot 6398 PS 58839 Volume 8517 Folio 604

John Newlands Pty Ltd 23 San Flores Way Flamingo Beach Lot 6406 PS 58839 Volume 8517 Folio 612

Rosette Wanda Lazar 25 San Flores Way Flamingo Beach Lot 6407 PS 58839 Volume 8517 Folio 613

Kevin William Glanfield 21 San Julian Way Flamingo Beach Lot 6412 PS 58839 Volume 8517 Folio 618

Albert Bartolo 30 San Jose Dve Flamingo Beach Lot 6425 PS 58839 Volume 8517 Folio 631 **William and Doris Day** 20 San Jose Dve Flamingo Beach Lot 6430 PS 58839 Volume 8517 Folio 636

Helen Theos 3 San Jose Dve Flamingo Beach Lot 6446 PS 58839 Volume 8517 Folio 652

Tony Nicolosi 13 San Jose Dve Flamingo Beach Lot 6451 PS 58839 Volume 8517 Folio 657

Nicola Nicolosi 15 San Jose Dve Flamingo Beach Lot 6452 PS 58839 Volume 8517 Folio 658

Trajan Laboski 21 San Jose Dve Flamingo Beach Lot 6457 PS 58839 Volume 8517 Folio 663

James Fleming Kerr McNabb 711 Flamingo Dve Flamingo Beach Lot 6482 PS 58839 Volume 8517 Folio 688

George Howard 717 Flamingo Dve Flamingo Beach Lot 6485 PS 58839 Volume 8517 Folio 691

Estate of Michele Rodi 12 Santa Cruz Ave Flamingo Beach Lot 6507 PS: 58839 Volume 8517 Folio 713

Estate of Josephine Hellner 15 Santa Cruz Ave Flamingo Beach Lot 6524 PS 58839 Volume 8517 Folio 730

George Bilnancic 18 San Rafael Dve Flamingo Beach Lot 6534 PS 58839 Volume 8517 Folio 740 **Estate of Martti Johannes Vainala** 11 Calama Crt Flamingo Beach Lot 6550 PS 58839 Volume 8517 Folio 756

Estate of James Hatzaras 25 Santa Cruz Ave Flamingo Beach Lot 6562 PS 58839 Volume 8517 Folio 768

Elizabeth Schultz 36 San Rafael Dve Flamingo Beach Lot 6577 PS 58839 Volume 8517 Folio 783 Menios Kefallianos 22 San Rafael Dve Flamingo Beach Lot 6584 PS 58839 Volume 8517 Folio 790 Mario Langone 22 and 24 Valvida Way Flamingo Beach Lots 6585 and 6586 PS 58839 Volume 8517 Folio 791 and Volume 8517 Folio 792

Lawrence John Borg 9 Calio Crt Flamingo Beach Lot 6592 PS 58839 Volume 8517 Folio 798 **Joseph Mifsud** 8 Calio Crt Flamingo Beach Lot 6597 PS 58839 Volume 8517 Folio 803

Carmen Zuereb 21 San Rafael Dve Flamingo Beach Lot 6611 PS 58839 Volume 8517 Folio 817 **Velia Tomei** 22 San Real Ave Flamingo Beach Lot 6623 PS 58839 Volume 8517 Folio 829

Dimiter Lasaroff and Charlotte Laue 19 San Real Ave Flamingo Beach Lot 6640 PS 58839 Volume 8517 Folio 846

Inge Stolz 27 San Luis Dve Flamingo Beach Lot 6661 PS 58839 Volume 8517 Folio 867

Keith Robert Suares 13, 19 and 21 San Luis Dve Flamingo Beach Lots 6668, 6664 and 6665 PS 58839 Volume 8517 Folio 874 and Volume 8517 Folio 870 and Volume 8517 Folio 871

Tony Galea 11 San Luis Dve Flamingo Beach Lot 6669 PS 58839 Volume 8517 Folio 875

George and Traesa Magri 7 San Real Ave Flamingo Beach Lot 6676 PS 58839 Volume 8517 Folio 882

Edgar and Mary Xuereb 4 San Real Ave Flamingo Beach Lot 6681 PS 58839 Volume 8517 Folio 887

Sergio and Filomena Burdian 9 San Rafael Dve Flamingo Beach Lot 6682 PS 58839 Volume 8517 Folio 888

William Isbel 1052 Shoreline Dve Flamingo Beach Lot 6703 PS 58839 Volume 8517 Folio 908 Ernesto Falbo 1056 Shoreline Dve Flamingo Beach Lot 6705 PS 58839 Volume 8517 Folio 910 Stephen Charles Norris Howell 6 Santa Rosa Ave Flamingo Beach Lot 6709 PS 58839 Volume 8517 Folio 914

Keith Robert Suares 10 and 12 Santa Rosa Ave Flamingo Beach Lots 6711 and 6712 PS 58839 Volume 8517 Folio 916 and Volume 8517 Folio 917

Helen Mavroideas 22 Santa Rosa Ave Flamingo Beach Lot 6717 PS 58839 Volume 8517 Folio 922 **Haido Rodionow** 28 Santa Rosa Ave Flamingo Beach Lot 6720 PS 58839 Volume 8517 Folio 925

Ninety Mile Beach Restructure Plan Stage R15

Con Gatsis 1066 Shoreline Dve Flamingo Beach Lot 6724 PS 57812 Volume 8518 Folio 029

Robert William Splatt 9 Santa Rosa Ave Flamingo Beach Lot 6729 PS 57812 Volume 8518 Folio 034

Estate of Hertha Schulz 17 Santa Rosa Ave Flamingo Beach Lot 6733 PS 57812 Volume 8518 Folio 038

Estate of Giuseppe Grosso 785 Flamingo Dve Flamingo Beach Lot 6746 PS 57812 Volume 8518 Folio 051

Gennaro and Giusepina Orifici 795 Flamingo Dve Flamingo Beach Lot 6751 PS 57812 Volume 8518 Folio 056

Estate of Michael Charles Azzopardi 18 San Domingo Ave Flamingo Beach Lot 6760 PS 57812 Volume 8518 Folio 065

Estates Aart Gerard and Sara Maria Van Roest 50 San Paulo Cres Flamingo Beach Lot 6780 PS 57812 Volume 8518 Folio 085

Ferruccio Pilotto 40 San Paulo Cres Flamingo Beach Lot 6785 PS 57812 Volume 8518 Folio 090

Paul Tedesco 26 San Paulo Cres Flamingo Beach Lot 6793 PS 57812 Volume 8518 Folio 097

Saviour Grima 18 San Paulo Cres Flamingo Beach Lot 6797 PS 57812 Volume 8518 Folio 101

John Glover 16 San Paulo Cres Flamingo Beach Lot 6798 PS 57812 Volume 8518 Folio 102

John Aquilina 6 and 8 San Paulo Cres Flamingo Beach Lots 6802 and 6803 PS 57812 Volume 8518 Folio 106 and Volume 8518 Folio 107

Estate of Michele and Maria Venlenza Ferola 37 San Paulo Cres Flamingo Beach Lot 6817 PS 57812 Volume 8518 Folio 120

Theodorus Joseph De Jong 31 San Paulo Cres Flamingo Beach Lot 6820 PS 57812 Volume 8518 Folio 123

Maria and Tony Gialiota 23 San Paulo Cres Flamingo Beach Lot 6824 PS 57812 Volume 8518 Folio 127

Stavrakis Skordoulis 7 San Paulo Cres Flamingo Beach Lot 6832 PS 57812 Volume 8518 Folio 135

Elhman Kourtessis 5 San Paulo Cres Flamingo Beach Lot 6833 PS 57812 Volume 8518 Folio 136

Dick De Jong 34 San Montego Ave Flamingo Beach Lot 6857 PS 57812 Volume 8518 Folio 160

Antonio D'Allessandro 11 San Domingo Ave Flamingo Beach Lot 6873 PS 57812 Volume 8518 Folio 176

Leslie Arnold Schilling 5 San Montego Ave Flamingo Beach Lot 6882 PS 57812 Volume 8518 Folio 185

Elio Dodaro 11 San Montego Ave Flamingo Beach Lot 6885 PS 57812 Volume 8518 Folio 188 **Aldo and Angelo Di Battista** 813 Flamingo Dve Flamingo Beach Lot 6899 PS 57812 Volume 8518 Folio 202

Alfio Bonanno 817 Flamingo Dve Flamingo Beach Lot 6901 PS 57812 Volume 8518 Folio 204 **Estate of Angelo Simiele** 819 Flamingo Dve Flamingo Beach Lot 6902 PS 57812 Volume 8518 Folio 205

Carrie Relf 34 Gallapogos Way Flamingo Beach Lot 6907 PS 57812 Volume 8518 Folio 210

Peter Visser 24 Gallapogos Way Flamingo Beach Lot 6912 PS 57812 Volume 8518 Folio 215

Estate of Giuseppe Cantone 12 Gallapogos Way Flamingo Beach Lot 6918 PS 57812 Volume 8518 Folio 221

Anastasios and Hrisoula Sidiropoulos 11 Corsica Crt Flamingo Beach Lot 6925 PS 57812 Volume 8795 Folio 183

Dennis John and Susan Sutherland 27 Corsica Crt Flamingo Beach Lot 6933 PS 57812 Volume 8518 Folio 236

Alex and Luba Sherbak 6 and 8 Lima Way Flamingo Beach Lots 6939 and 6940 PS 57812 Volume 8518 Folio 242 and Volume 8518 Folio 243

Oton and Elfriede Zajec 1090 Shoreline Dve Flamingo Beach Lot 6950 PS 57812 Volume 8518 Folio 253

Estate of Gracie Stellini 26 Santiago Dve Flamingo Beach Lot 6974 PS 57812 Volume 8518 Folio 277

Domenic Furina and Caterina Grigolett 40 Santiago Dve Flamingo Beach Lot 6981 PS 57812 Volume 8518 Folio 284

Ferruccio Pilotto 45 Gallapogos Way Flamingo Beach Lot 6989 PS 57812 Volume 8518 Folio 292 **Vincenzo Frazzetta** 3 Corsica Crt Flamingo Beach Lot 7012 PS 57812 Volume 8518 Folio 315

Ninety Mile Beach

Restructure Plan Stage R16

Gaetana Natalia Brogglan 1110 Shoreline Dve Flamingo Beach Lot 7014 PS 57812 Volume 8518 Folio 317

Karen Reschke 9 Santiago Dve Flamingo Beach Lot 7018 PS 57812 Volume 8518 Folio 321

Edwin John Rayner 11 Santiago Dve Flamingo Beach Lot 7019 PS 57812 Volume 8518 Folio 322 **Adamo Brandi** 3 Quito Way Flamingo Beach Lot 7024 PS 57812 Volume 8518 Folio 327

Elizabeth Veronica Maxwell 23 Santiago Dve and 24 San Michelle Ave Flamingo Beach Lots 7027 and 7048 PS 57812 Volume 8518 Folio 330 and Volume 8518 Folio 351

Barry Ronald Lord 38 San Michelle Ave Flamingo Beach Lot 7041 PS 57812 Volume 8518 Folio 344

George Howe and Frank Macdonald and Leslie Macdonald 32 San Michelle Ave Flamingo Beach Lot 7044 PS 57812 Volume 8518 Folio 347

George Howe and Frank Macdonald and Leslie Macdonald 12 San Michelle Ave Flamingo Beach Lot 7056 PS 57812 Volume 8518 Folio 359

Popi Kassani 25 Avocado Ave Flamingo Beach Lot 7083 PS 57812 Volume 8518 Folio 386

Dimitrios Tseros 19 Avocado Ave Flamingo Beach Lot 7086 PS 57812 Volume 8518 Folio 389

Sydney Charles Gregory and Estate of Amy Gregory 14 Amarillo Way Flamingo Beach Lot 7107 PS 57812 Volume 8518 Folio 410

Olga Pieri 16 and 18 and 20 Amarillo Way Flamingo Beach Lots 7108 and 7109 and 7110 PS 58712 Volume 8518 Folio 411 and Volume 8518 Folio 412 and Volume 8518 Folio 413

Charlie Falzon 36 Talara Ave Flamingo Beach Lot 7123 PS 57812 Volume 8518 Folio 426

Mariano Alvarez 27 San Michelle Ave Flamingo Beach Lot 7132 PS 57812 Volume 8518 Folio 435 Blazenko Lovric 5 Calao Crt Flamingo Beach Lot 7153 PS 57812 Volume 8518 Folio 456

Estate of Ignatius Desmond Cresp 1 Calao Crt Flamingo Beach Lot 7155 PS 57812 Volume 8518 Folio 458

Patricia Mary and Estate of Lena Beryl Simpson 18 Avocado Ave Flamingo Beach Lot 7156 PS 57812 Volume 8518 Folio 459

Estate of Domenico Carnevale 10 San Fernando Way Flamingo Beach Lot 7158 PS 57812 Volume 8518 Folio 461

Peter Niarros 22 San Fernando Way Flamingo Beach Lot 7164 PS 57812 Volume 8518 Folio 467 **John William Ferguson** 17 Amarillo Way Flamingo Beach Lot 7174 PS 57812 Volume 8518 Folio 477

Estate of Emmanuel and Sophia Lambrou 16 Santa Maria Way Flamingo Beach Lot 7192 PS 57812 Volume 8518 Folio 495

Angelo and Connie Cumbo 30 Santa Maria Way and 29 San Fernando Way Flamingo Beach Lots 7199 and 7207 PS 57812 Volume 8518 Folio 502 and Volume 8518 Folio 510

Zoe Hannah Ringrose and Sophie Jane Ringrose and Christian Marcus George Ringrose and Caspar Adam Mungo Ringrose 34 Santa Maria Way Flamingo Beach Lot 7201 PS 57812 Volume 8518 Folio 504

Carlo and Maria Perozzi 17 and 19 and 21 and 23 San Fernando Way Flamingo Beach Lots 7210 and 7211 and 7212 and 7213 PS 57812 Volume 8518 Folio 513 and Volume 8518 Folio 514 and Volume 8518 Folio 515 and Volume 8518 Folio 516

Charlie Cumbo 5 San Fernando Way Flamingo Beach Lot 7219 PS 57812 Volume 8518 Folio 522 Estate of Ivy Walden 4 San Gemini Ave Flamingo Beach Lot 7224 PS 57812 Volume 8518 Folio 527 Christian and Ragna Warming 8 San Gemini Ave Flamingo Beach Lot 7226 PS 57812 Volume 8518 Folio 529

Vincenzo and Elizabetta Colella 10 San Gemini Ave Flamingo Beach Lot 7227 PS 57812 Volume 8518 Folio 530

Estate of Ivy Walden 12 San Gemini Ave Flamingo Beach Lot 7228 PS 57812 Volume 8518 Folio 531

Paul Favaro 32 San Gemini Ave Flamingo Beach Lot 7238 PS 57812 Volume 8518 Folio 541 **Ruth Evelyn and Ian Miller** 13 Santa Maria Way Flamingo Beach Lot 7254 PS 57812 Volume 8518 Folio 557

Giuseppe Cincotta 7 Santa Maria Way Flamingo Beach Lot 7257 PS 57812 Volume 8518 Folio 560 **George Ac** 38 Amarillo Way Flamingo Beach Lot 7261 PS 57812 Volume 8518 Folio 564

John Maxwell Humphries 48 Amarillo Way Flamingo Beach Lot 7266 PS 57812 Volume 8518 Folio 569

Rafeal and Caterin Mifsud 56 Amarillo Way Flamingo Beach Lot 7270 PS 57812 Volume 8518 Folio 573

Johannus Vanderbroek 58 Amarillo Way Flamingo Beach Lot 7271 PS 57812 Volume 8518 Folio 574

Athol Gardner San Gemini Ave Flamingo Beach Lot 7274 PS 57812 Volume 10330 Folio 889

Barbara Chakovan 26 Talara Ave Flamingo Beach Lot 7288 PS 57812 Volume 8518 Folio 591 **Frank Sieben** 846 Flamingo Dve Flamingo Beach Lot 7292 PS 57812 Volume 8518 Folio 595

Estate of Amelia Cutajar 834 Flamingo Dve Flamingo Beach Lot 7298 PS 57812 Volume 8518 Folio 601

Rosina Margaret Owens 861 Flamingo Dve Flamingo Beach Lot 7329 PS 57812 Volume 8518 Folio 632

Carmel Ilena Corrigan 857 Flamingo Dve Flamingo Beach Lot 7331 PS 57812 Volume 8518 Folio 634

A Rule 855 Flamingo Dve Flamingo Beach Lot 7332 PS 57812 Volume 8518 Folio 635

Anthony Peter Carter 849 Flamingo Dve Flamingo Beach PC 352622N Volume 10053 Folio 844 **Emmanuel Xuereb** 894 Flamingo Dve Flamingo Beach Lot 7627 PS 57812 Volume 8518 Folio 930 **Eugene Thomas McElroy** 880 Flamingo Dve Flamingo Beach Lot 7634 PS 57812 Volume 8518 Folio 937

Keith Crawford Martin and Patience Fannie Paterson Williamson 878 Flamingo Dve Flamingo Beach Lot 7635 PS 57812 Volume 8518 Folio 938

Eugene Thomas McElroy 868 Flamingo Dve Flamingo Beach Lot 7640 PS 57812 Volume 8518 Folio 943

Ninety Mile Beach

Restructure Plan Stage R17

Mariano Alvarez 1162 Shoreline Dve Flamingo Beach Lot 7341 PS 57812 Volume 8518 Folio 644 Estate of Clementa Chircop 14 Santa Ventura Dve Flamingo Beach Lot 7350 PS 57812 Volume 8518 Folio 653

Gregorios and Efrosini Karabelas 42 Bogota Dve Flamingo Beach Lot 7354 PS 57812 Volume 8518 Folio 657

Estate of Bartolo Zagami 5 Santa Ventura Dve Flamingo Beach Lot 7388 PS 57812 Volume 8518 Folio 691

Nick Petinatos 1200 Shoreline Dve Flamingo Beach Lot 7393 PS 57812 Volume 8518 Folio 696

William Long 4 San Salvadore Dve Flamingo Beach Lot 7394 PS 57812 Volume 8518 Folio 697

Joseph Cini 11 San Porto Way Flamingo Beach Lot 7413 PS 57812 Volume 8518 Folio 716

Carrie Relf 5 San Porto Way Flamingo Beach Lot 7416 PS 57812 Volume 8518 Folio 719

Rex Allan Collins 12 Bogota Dve Flamingo Beach Lot 7434 PS 57812 Volume 8518 Folio 737

Maria Paschali 18 Bogota Dve Flamingo Beach Lot 7437 PS 57812 Volume 8518 Folio 740

Amelio Peresan 13 Santa Ventura Dve Flamingo Beach Lot 7446 PS 57812 Volume 8518 Folio 749

Giuseppe Cincotta 31 Bogota Dve Flamingo Beach Lot 7449 PS 57812 Volume 8518 Folio 752

Estate of Eleanor Eve Elizabeth Howell 25 Bogota Dve Flamingo Beach Lot 7452 PS 57812 Volume 8518 Folio 755

Estate of Ronald Montague Leslie Taylor 11 and 13 Bogota Dve Flamingo Beach Lots 7458 and 7459 PS 57812 Volume 8518 Folio 761 and Volume 8518 Folio 762

Rudolf Hillenberg 18 Campania Way Flamingo Beach Lot 7475 PS 57812 Volume 8518 Folio 778 **Estate Alfredo and Anna Mennillo** 36 Campania Way Flamingo Beach Lot 7484 PS 57812 Volume 8518 Folio 787

Jean Kathleen Page 17 Santa Ventura Dve Flamingo Beach Lot 7485 PS 57812 Volume 8518 Folio 788

Estate of Gianna Boffa 887 and 889 Flamingo Dve Flamingo Beach Lots 7500 and 7501 PS 57812 Volume 8518 Folio 803 and Volume 8518 Folio 804

Gerard Van Den Broek 33 and 35 San Gemini Ave Flamingo Beach Lots 7504 and 7505 PS 57812 Volume 8518 Folio 807 and Volume 8518 Folio 808

Giuseppe Cincotta 33 Campania Way Flamingo Beach Lot 7514 PS 57812 Volume 8518 Folio 817 **Hilary and Denis Standing** 21 Campania Way Flamingo Beach Lot 7520 PS 57812 Volume 8518 Folio 823

Joseph Ridgeway Bristow 21 Santa Ventura Dve Flamingo Beach Lot 7551 PS 57812 Volume 8518 Folio 854

Martino Tomaso and Valentina Trevisan 40 and 42 Ascunsion Way Flamingo Beach Lots 7570 and 7571 PS 57812 Volume 8518 Folio 873 and Volume 8518 Folio 874

Estate of Janice Doyle 919 Flamingo Dve Flamingo Beach Lot 7577 PS 57812 Volume 8518 Folio 880

Alex and Luba Sherbak 893 Flamingo Dve Flamingo Beach Lot 7590 PS 57812 Volume 8518 Folio 893

Werner Schalle 938 Flamingo Dve Flamingo Beach Lot 7606 PS 57812 Volume 8518 Folio 909

Ninety Mile Beach

Restructure Plans Stages R18 and R19

Adam Mos 20 Orions Way Glomar Beach Lot 21 PS 73676 Volume 8639 Folio 668

William John Cunningham 6 San Cristo Way Glomar Beach Lot 59 PS 73676 Volume 8639 Folio 706

Charles Gornik 31 Tamarisk Ave Glomar Beach Lot 82 PS 73676 Volume 8639 Folio 729 **Simon Khy** 23 Tamarisk Ave Glomar Beach Lot 86 PS 73676 Volume 8639 Folio 733

Maria Wrzosek 1202 and 1204 Shoreline Dve Glomar Beach Lots 99 and 100 PS 73676 Volume 8639 Folio 746 and Volume 8639 Folio 747

Slavko Prasnjak 1250 Shoreline Dve Glomar Beach Lot 123 PS 73676 Volume 8639 Folio 770 Giovanni and Clementina Cursio 41 San Cristo Way Glomar Beach Lot 133 PS 73676 Volume 8639 Folio 780

Antonietta Cover 17 San Cristo Way Glomar Beach Lot 145 PS 73676 Volume 8639 Folio 792 **Craig Stewart Anderson** 1287 Shoreline Dve Glomar Beach Lot 186 PS 73676 Volume 8639 Folio 833

Wemyss William and Estate of Sylvia Thomson 1345 Shoreline Dve Glomar Beach Lot 253 PS 73676 Volume 8639 Folio 900

Helen Petersen 30 Toledo Dve Glomar Beach Lot 270 PS 73676 Volume 8639 Folio 917

Zbigniew Kwarcinski 38 Toledo Dve Glomar Beach Lot 274 PS 73676 Volume 8639 Folio 921

Antonio and Genoveffa De Santis 52 Toledo Dve Glomar Beach Lot 281 PS 73676 Volume 8639 Folio 928

George Nicholas Turkowsky 70 Toledo Dve Glomar Beach Lot 290 PS 73676 Volume 8639 Folio 937

Estate of Brian Wardrop 72 Toledo Dve Glomar Beach Lot 291 PS 73676 Volume 8639 Folio 938 **John Mark Anthony and Karen Dirckze** 30 Seascape Ave Glomar Beach Lot 347 PS 73676 Volume 8639 Folio 994

Peter George Koopmans and James Edward Poulton 34 and 36 Seascape Ave Glomar Beach Lots 349 and 350 PS 73676 Volume 8639 Folio 996 and Volume 8639 Folio 997

Jeanette Amelia Caton 124 Glomar Dve Glomar Beach Lot 394 PS 73676 Volume 8640 Folio 042 Santo Puglisi 126 Glomar Dve Glomar Beach Lot 395 PS 73676 Volume 8640 Folio 043 Lilias Hollingworth 6 Valencia Way Glomar Beach Lot 447 PS 73676 Volume 8640 Folio 095

Ninety Mile Beach

Restructure Plans Stages R20, R21 and R22

Kazimeras Jnr Poskus 51 Valencia Way Glomar Beach Lot 467 PS 73676 Volume 8640 Folio 115 **Keith and Deborah Clare Porter** 35 Valencia Way Glomar Beach Lot 475 PS 73676 Volume 8640 Folio 123

Estate of Heather Emma Lynch 26 Marino Way Glomar Beach Lot 644 PS 76283 Volume 8662 Folio 247

Bruce McQuilkin 44 Marino Way Glomar Beach Lot 652 PS 76283 Volume 8662 Folio 255

Fairlie Goodlet Bugg 7 Palermo Way Glomar Beach Lot 679 PS 76283 Volume 8662 Folio 282

Lexie Joy Dwyer 72 Barcelona Way Glomar Beach Lot 755 PS 76283 Volume 8662 Folio 358

Phillip Warren Bramhall 74 and 76 Barcelona Way Glomar Beach Lots 756 and 757 PS 76283 Volume 8662 Folio 359 and Volume 8662 Folio 360

Joseph and Joanne Cassar 101 Valencia Way Glomar Beach Lot 776 PS 76283 Volume 8662 Folio 379

Estate of Albert Francis Caldwell 48 and 50 Valencia Way Glomar Beach Lot 1 TP 189376G and Lot 1 TP 189377E (formerly Lots 802 and 803 PS 76283) Volume 9474 Folio 461 and Volume 9474 Folio 462

Perry Dwyer 66 Valencia Way Glomar Beach Lot 810 PS 76283 Volume 8662 Folio 413 Christian Friedrich August Fitz 84 Valencia Way Glomar Beach Lot 819 PS 76283 Volume 8662 Folio 422

Steven Charles Clarke and David Allen Field 94 Valencia Way Glomar Beach Lot 824 PS 76283 Volume 8662 Folio 427

John Francis Charles Peterson 1429 Shoreline Dve Glomar Beach Lot 856 PS 76283 Volume 8662 Folio 459

Helen Mary and S B Hislop 1434 Shoreline Dve Glomar Beach Lot 890 PS 76283 Volume 8662 Folio 493

Queenie Gatt 1498 Shoreline Dve Glomar Beach Lot 920 PS 76283 Volume 8662 Folio 523

Estates of Rino and Elisa Demunari 5 Eureka Crt Glomar Beach Lot 1025 PS 79440 Volume 8710 Folio 130

Anthony Laro and Stuart R Jeffries 3 Eureka Crt Glomar Beach Lot 1026 PS 79440 Volume 8710 Folio 131

Estate of Angelos Kazias 1 Eureka Crt Glomar Beach Lot 1027 PS 79440 Volume 8710 Folio 132 **Peter and Estate of Tasia Kopsidas** 1571 Shoreline Dve Glomar Beach Lot 1055 PS 79440 Volume 8710 Folio 160

John Fraser-Brown 21 Kimberley Way Glomar Beach Lot 1076 PS 79440 Volume 8710 Folio 181 **Giuseppe Trotta** 1595 Shoreline Dve Glomar Beach Lot 1136 PS 79440 Volume 8710 Folio 241

John Megson 3 Dorado Crt Glomar Beach Lot 1141 PS 79440 Volume 8710 Folio 246

Giulio and Assunta Baraciolli 1609 Shoreline Dve Glomar Beach Lot 1149 PS 79440 Volume 8710 Folio 254

Amedeo Paolucci 21 Palermo Way Glomar Beach Lot 672 PS 76283 Volume 8662 Folio 275 **Milovan Iloski** 1556 Shoreline Dve Glomar Beach Lot 1165 PS 79440 Volume 8710 Folio 270

Norman Gordon Miller 1594 Shoreline Dve Glomar Beach Lot 1183 PS 79440 Volume 8710 Folio 288

You can contact us on 1300 366 244 or enquiries@wellington.vic.gov.au about this Notice. Please quote the Ninety Mile Beach Restructure Plan Stage and the relevant person and land description.

Published with the authority of the Wellington Shire Council.

Signed DAVID MORCOM

Chief Executive Officer

Date of Notice 30 March 2017

LAND ACQUISITION AND COMPENSATION REGULATIONS 2010 NO. 44 FORM 7

S. 21(a) Reg. 16

Notice of Acquisition

Compulsory Acquisition of Interest in Land

The Wellington Shire Council declares that by this notice it acquires all the following interests being the whole of each property and interest described as:

Frank Nayce Lowe 217 Flamingo Dve Golden Beach Lot 3260 PS 56916 Volume 8430 Folio 689 **Gennaro Materazzo** 13 Corvette Crt Golden Beach Lot 4292 PS 58836 Volume 8514 Folio 342

Dorothy Irma Nottage 724 Shoreline Dve Golden Beach Lot 4367 PS 58836 Volume 8514 Folio 417

Jillian Elizabeth Raine 449 Flamingo Dve Golden Beach Lot 4732 PS 58838 Volume 8516 Folio 560

Estate of Michael Joseph Stapleton 11 San Felipe Way Golden Beach Lot 5149 PS 58838 Volume 8516 Folio 977

Estate of John Giannopoulos 14 Caravellas Way Flamingo Beach Lot 6068 PS 58839 Volume 8517 Folio 274

Marjorie Clark 6 San Montego Ave Flamingo Beach Lot 6843 PS 57812 Volume 8518 Folio 146 Vincenzo Moro 28 Colony Place Glomar Beach Lot 978 PS 76283 Volume 8662 Folio 581

You can contact us on 1300 366 244 or enquiries@wellington.vic.gov.au about this Notice. Please quote the Ninety Mile Beach Restructure Plan Stage and the relevant person and land description.

Published with the authority of the Wellington Shire Council.

Signed DAVID MORCOM

Chief Executive Officer

Dated 30 March 2017

Planning and Environment Act 1987

MELBOURNE PLANNING SCHEME

Notice of the Preparation of an Amendment

Amendment C258

The Melbourne City Council has prepared Amendment C258 to the Melbourne Planning Scheme.

The land affected by the Amendment is all land within the Melbourne municipal area affected by a Heritage Overlay and land within West Melbourne.

The Amendment proposes to replace the existing A to D heritage grading system with the Significant/ Contributory/Non-contributory grading system and implements the recommendations of the 'Heritage Policies Review 2016' by:

- making changes to the local policies Clause 22.04 (Heritage Places within the Capital City Zone) and Clause 22.05 (Heritage Places Outside the Capital City Zone);
- amending the Schedule to Clause 81.01 (Incorporated Documents) to:
 - replace the existing incorporated document 'Heritage Places Inventory June 2016' which grades heritage places using the A to D heritage grading system with a new incorporated document 'Melbourne Planning Scheme, Heritage Places Inventory 2017', which grades all heritage places within a heritage overlay using the Significant/Contributory/Non-contributory grading system; and
 - introduce a new incorporated document 'Melbourne Planning Scheme Amendment C258:
 Heritage Precinct Statements of Significance 2017' which comprises the statements of
 significance currently included within Clause 22.04 (Heritage Places Within the Capital
 City Zone) and additional statements of significance for the six largest existing heritage
 precincts outside the Capital City Zone.

The Amendment also proposes to implement the recommendations of the 'West Melbourne Heritage Review 2016' by making the following changes:

- modify the Schedule to Clause 43.01 Heritage Overlay to introduce 20 new heritage places and revise the descriptions of five existing heritage places in West Melbourne;
- amend the Schedule to Clause 81.01 (Incorporated Documents) to introduce the new incorporated document 'West Melbourne Heritage Review 2016: Statements of Significance'. The heritage gradings assessed under the 'West Melbourne Heritage Review 2016' are included in the proposed 'Melbourne Planning Scheme, Heritage Places Inventory 2017'; and
- amend planning scheme maps 5HO, 7HO and 8HO to introduce 20 new Heritage Overlays and revise the boundaries of eight existing Heritage Overlays in West Melbourne.

You may inspect the Amendment, any documents that support the Amendment and the explanatory report about the Amendment, free of charge, at the following locations: during office hours, at the office of the planning authority, the City of Melbourne, on Level 3, Council House 2, 240 Little Collins Street, Melbourne; on the City of Melbourne website: www.participate. melbourne.vic.gov.au/AmendmentC258; and at the Department of Environment, Land, Water and Planning website, www.delwp.vic.gov.au/public-inspection

Any person who may be affected by the Amendment may make a submission to the planning authority about the Amendment. Submissions must be made in writing giving the submitter's name and contact address, clearly stating the grounds on which the Amendment is supported or opposed and indicating what changes (if any) the submitter wishes to make.

Name and contact details of submitters are required for Council to consider submissions and to notify such persons of the opportunity to attend Council meetings and any public hearing held to consider submissions.

The closing date for submissions is 12 May 2017. A submission must be written and sent to Team leader – Planning Policy, City of Melbourne, and lodged via: an online form available at participate.melbourne.vic.gov.au/AmendmentC258; emailed to planningpolicy@melbourne.vic.gov.au; or posted to Team Leader – Planning Policy, City of Melbourne, GPO Box 1603, Melbourne, Victoria 3001.

The planning authority must make a copy of every submission available at its office for any person to inspect, free of charge, for two months after the Amendment comes into operation or lapses.

Creditors, next-of-kin and others having claims against the estate of any of the undermentioned deceased persons are required to send particulars of their claims to State Trustees Limited, ABN 68 064 593 148, of 1 McNab Avenue, Footscray, Victoria 3011, the personal representative, on or before 30 May 2017, after which date State Trustees Limited may convey or distribute the assets, having regard only to the claims of which State Trustees Limited then has notice.

- DAVEY, John Harry, late of Villa Maria Berwick, 89–93 Avebury Drive, Berwick, Victoria 3806, deceased, who died on 31 October 2016.
- GATES, Shauna, late of Manalin House Supported Residential Service, 18 Viney Street, Clarinda, Victoria 3169, deceased, who died on 31 August 2016.
- GREENWAY, Gordon William, late of Unit 171, Waterford Park Retirement Village, 10 Waterford Park Avenue, Knoxfield, Victoria 3180, deceased, who died on 8 November 2016.
- LONG, Nelson Edwin, late of Geoffrey Cutter Nursing Home, Kenny Street, Ballarat, Victoria 3350, pensioner, deceased, who died on 10 November 2016.
- PERRY, Gwenda Eileen, late of Craigcare Aged Care, 1A Virginia Street, Pascoe Vale, Victoria 3044, retired, deceased, who died on 21 December 2016.
- SMITH, Olive May, late of Noble Manor, 33 Frank Street, Noble Park, Victoria 3174, pensioner, deceased, who died on 26 December 2016.

Dated 21 March 2017

Creditors, next-of-kin and others having claims against the estate of any of the undermentioned deceased persons are required to send particulars of their claims to State Trustees Limited, ABN 68 064 593 148, of 1 McNab Avenue, Footscray, Victoria 3011, the personal representative, on or before 31 May 2017, after which date State Trustees Limited may convey or distribute the assets, having regard only to the claims of which State Trustees Limited then has notice.

- CAMPBELL, Donald George, late of Iona Digby Harris Home, 45–49 Nelson Street, Nhill, Victoria 3418, deceased, who died on 4 November 2016.
- LOGAN, Carmel Terese, late of Walmsley Village, Greeves Drive, Kilsyth, Victoria 3137, deceased, who died on 17 January 2017.

Dated 22 March 2017

Creditors, next-of-kin and others having claims against the estate of any of the undermentioned deceased persons are required to send particulars of their claims to State Trustees Limited, ABN 68 064 593 148, of 1 McNab Avenue, Footscray, Victoria 3011, the personal representative, on or before 1 June 2017, after which date State Trustees Limited may convey or distribute the assets, having regard only to the claims of which State Trustees Limited then has notice.

- BARRAND, Edith Fay, late of Belvedere Aged Care, 41–45 Fintonia Road, Noble Park, Victoria 3174, deceased, who died on 13 August 2014.
- DURWARD, Quentin John, late of Royal Freemasons Coppin Centre, 45 Moubray Street, Melbourne, Victoria 3004, deceased, who died on 1 January 2017.
- MURPHY, Francis, late of Manor Lakes, 15 Buffalo Crescent, Wyndham Vale, Victoria 3024, deceased, who died on 1 March 2017.
- PETERSON, Almon Dunbar, late of Estia Health, 9 Brown Street, Bendigo, Victoria 3550, deceased, who died on 21 November 2016
- REILLY, Gifford James, late of James Barker House, 64 Buckley Street, Footscray, Victoria 3011, deceased, who died on 12 November 2016.
- WALSH, John, late of Unit 4, 9A Murphy Street, Preston, Victoria 3072, deceased, who died on 17 February 2017.

Dated 23 March 2017

Creditors, next-of-kin and others having claims against the estate of any of the undermentioned deceased persons are required to send particulars of their claims to State Trustees Limited, ABN 68 064 593 148, of 1 McNab Avenue, Footscray, Victoria 3011, the personal representative, on or before 2 June 2017, after which date State Trustees Limited may convey or distribute the assets, having regard only to the

claims of which State Trustees Limited then has notice.

ADYCHEV, Serguei, late of Unit 132, 150 Inkerman Street, St Kilda, Victoria 3182, deceased, who died on 2 February 2017.

IBRAHIM, Samir, late of Ralac Inc., 29 Everard Road, Ringwood East, Victoria 3135, deceased, who died on 14 January 2017.

OWSIANNY, Ronald, late of Unit 5, 14 Union Street, Northcote, Victoria 3070, deceased, who died on 16 January 2017.

Dated 24 March 2017

Creditors, next-of-kin and others having claims against the estate of any of the undermentioned deceased persons are required to send particulars of their claims to State Trustees Limited, ABN 68 064 593 148, of 1 McNab Avenue, Footscray, Victoria 3011, the personal representative, on or before 5 June 2017, after which date State Trustees Limited may convey or distribute the assets, having regard only to the claims of which State Trustees Limited then has notice.

BARKER, Shannon Rose, late of Eliza Lodge, 347–349 Nepean Highway, Frankston, Victoria 3199, deceased, who died on 17 February 2017.

BURKE, Anthony Martin, late of Sacred Heart Community, 101 Grey Street, St Kilda, Victoria 3182, deceased, who died on 20 February 2017.

DYSTER, Beverley Diane, late of Allambee Nursing Home – Kingston Centre, 376 Warrigal Road, Cheltenham, Victoria 3192, deceased, who died on 29 August 2016. Date of Grant 21 March 2017.

GUY, David James, late of Estia Health, 9 Brown Street, Long Gully, Victoria 3550, deceased, who died on 15 February 2017.

MULLEN, Janet, late of Arcare, Maidstone, 31 Hampstead Road, Maidstone, Victoria 3012, deceased, who died on 28 September 2016.

SHEEDY, Fay, late of Aberdeen Care Facility, 1 Aberdeen Street, Reservoir, Victoria 3073, deceased, who died on 26 July 2016.

WALTON, John, late of 362 Swanpool Road, Moorngag, Victoria 3673, deceased, who died on 13 February 2017.

Dated 27 March 2017

Department of Treasury and Finance SALE OF CROWN LAND BY PUBLIC AUCTION

On Thursday 13 April 2017 at 11.00 am at 'Barkly Park', 47 Reid Street, Rutherglen

Reference: F16/631.

Address of Property: CA 2037, Chiltern Valley Road, Rutherglen.

Crown Description: Crown Allotment 2037, Parish of Chiltern West, Title Plan No. TP949189V.

Terms of Sale: Deposit 10%, Balance 90 days.

Area: 75.34 ha.

Officer Co-ordinating Sale: Joe Rossello, Land and Property Group, Department of Treasury and Finance, Level 5, 1 Treasury Place, Melbourne, Victoria 3002.

Selling Agent: Brian Unthank Real Estate, 98 Main Street, Rutherglen, Victoria 3685.

ROBIN SCOTT MP Minister for Finance

Associations Incorporation Reform Act 2012 SECTION 138

I, David Joyner, Deputy Registrar of Incorporated Associations, under delegation provided by the Registrar, hereby give notice that an application for the voluntary cancellation of incorporation, pursuant to section 136 of the Act, has been received by the Registrar from each of the associations mentioned below:

Al Albait Association Inc.; Apollo Bay Little Athletics Club Inc.; Association of Independent Medical Practices Inc.; Australia Melbourne Chinese Women Rejoice Association Inc.; Australia Song Ching Ling Foundation Inc.; Australian Hi-Fi Association Inc.; Avonsleigh Tennis Club Inc.; Blastmetro Incorporated; Cairns Film Festival Incorporated; Central Victorian Rifle Club Incorporated; Club 100 Inc.; Columbia Park Pre-School Association Inc.; Croydon Central Kindergarten Inc.; Friends of Taylors Creek Inc.; Friends of the Mansfield Mullum Wetlands Inc.; Friends to Mankind (Australia) Inc.; Geelong Town Club of Australia Incorporated; Grace Harvest Church Inc.; Gyro Victoria Inc.; Industry to Classroom Inc.; Kiwanis Club of Albury Wodonga Inc.; Mailors Flat Progress Association Inc.; Manningham Eisteddfod Society Inc.; Murrumbeena Kindergarten Inc.; Prace College Incorporated; Procedamus Group Inc.; Rangeela Musical Group of Melbourne Vic. Australia Incorporated; Salt Shakers Inc.; Springvale Multicultural Men's Shed Inc.; St Peters Tennis Club Toorak Inc.; Support and Opportunities for Learning Disabilities (Aka: S.O.L.D.) Inc.; The Recovery Resource Centre Inc.; The Rotary Club of Chirnside Park Inc.; The Victorian Homeless Fund Inc.; Victorian Environmental Law Student Network Incorporated; Whittlesea and Northern District Art Society Inc.

I further advise that unless a person makes a written objection to cancellation to the Registrar within 28 days of the date of this notice, I intend to cancel the incorporation of the incorporated associations mentioned above.

Dated 30 March 2017

DAVID JOYNER Deputy Registrar of Incorporated Associations GPO Box 4567 Melbourne, Victoria 3001

Country Fire Authority Act 1958 VARIATION OF FIRE DANGER PERIOD

In pursuance of the powers conferred by section 4 of the Country Fire Authority Act 1958, I, Steven Warrington, Chief Officer of the Country Fire Authority, after consultation with the Secretary to the Department of Environment, Land, Water and Planning, hereby vary the declaration of the Fire Danger Periods previously published in the Government Gazette by declaring that such Fire Danger Periods shall end in respect of the undermentioned Municipal Districts of Municipalities or parts of Municipalities specified.

To terminate from 0100 hours on 3 April 2017:

- Gannawarra Shire Council
- Yarriambiack Shire Council
- West Wimmera Shire Council: That part north of the line described by the following: Natimuk–Frances Road, Lake Charliegrark Road, Kaniva–Edenhope Road, Sims Road, Charam–Wombelano Road, Wombelano Road and Harrow–Clear Lake Road

- Hindmarsh Shire Council
- Horsham Rural City Council: That part north of the line described by the following: Harrow-Clear Lake Road, Jallumba-Douglas Road, Jallumba-Mockinya Road, Wonwondah-Toolondo Road, North East Wonwondah Road, Grampians Road, Wonwondah-Dadswells Bridge Road, Fulbrooks Road thence easterly to the Wimmera River
- Swan Hill Rural City Council
- Mildura Rural City Council
- Buloke Shire Council
- Wyndham City Council (those portions not included in the Metropolitan Fire District)
- Melton City Council
- Hume City Council (those portions not included in the Metropolitan Fire District)
- Banyule City Council (those portions not included in the Metropolitan Fire District)
- Nillumbik Shire Council (those portions not included in the Metropolitan Fire District)
- Whittlesea City Council (those portions not included in the Metropolitan Fire District).

STEVEN WARRINGTON Chief Officer

Electoral Act 2002

RE-REGISTRATION OF POLITICAL PARTY

In accordance with section 58D of the **Electoral Act 2002**, the following party is hereby re-registered:

Australian Sex Party - Victoria

Dated 22 March 2017

WARWICK GATELY, AM Victorian Electoral Commission



Electricity Industry Act 2000

GENERAL RENEWABLE ENERGY FEED-IN TERMS AND CONDITIONS

These are the general renewable energy feed-in terms and conditions for ERM Power Retail Pty Ltd ABN 87 126 175 460 (referred to as 'we', 'our' or 'us') and are published in accordance with section 40G of the **Electricity Industry Act 2000** ('Act'). They apply to each person or entity that is one of our current electricity retail customers in Victoria (referred to as 'you' or 'your') that has a small renewable energy generation facility (as defined in the Act) ('facility') at a premises and meets the eligibility requirements for the scheme for purchase of small renewable generation electricity as set out in section 40G and associated sections of the Act (the 'Scheme'). These general renewable energy feed-in terms and conditions are effective 2 months from the date of this notice.

- 1. We will pay or credit you for all excess electricity generated by a small renewable energy generation facility (as defined in the Act) at your premises ('the facility') and exported from your premises to the electricity grid with the same frequency as we bill you for electricity supplied to your premises. Our obligation to pay or credit starts once the facility has been properly installed and metered in accordance with all relevant regulatory requirements and with the consent of the electricity distributor. Our obligation to pay or credit ends when you are no longer our retail electricity customer, when you fail to meet the eligibility requirements in clause 6, or when the Scheme ends (whichever is earlier). If for any reason we do not receive a credit from the electricity distributor for the exported electricity, our obligation to pay or credit you does not apply.
- 2. You must pay all costs associated with installing the facility, including any connection costs and the cost of installing and maintaining any necessary additional metering.
- 3. You do not need to transfer any renewable energy certificates to us.
- 4. We will pay or credit you at no less than the rate per kilowatt hour determined by the Essential Services commission or as is otherwise required under the **Electricity Act 2000** (Vic.) (the 'Feed-in Tariff Rate') for excess electricity exported to the electricity grid. We may vary the Feed-in Tariff Rate by notice to you, provided that the Feed-in Tariff Rate must not at any time be less than any minimum rate determined by the Essential Services Commission. The notice will be given as soon as practicable and in any event no later than the next billing and payment cycle.
- 5. If requested by you, we must make a request to the relevant distributor to connect your small renewable energy generation facility to the distributor's distribution system as soon as practicable (and no later than one business day) after receiving from you all documentation required under the **Electricity Safety Act 1998** and all documentation reasonably required by us or the relevant distributor.
- 6. You are eligible for the Scheme only if you are a qualifying customer with a qualifying solar energy generating facility at your premises. 'Qualifying customer' and 'qualifying solar energy generating facility' have the meanings given in the Act. You must notify us if you are no longer eligible for the Scheme due to a change in circumstances in relation to your facility or your premises.
- 7. We must base our payment or credit on an exact reading of your NEM-compliant meter that records the supply of electricity from your premises to the distribution system. We must use our best endeavours to ensure that the meter is read at least once in every 12 month period. However, we will not be in breach of this clause if we are unable to read a meter in any relevant period as a result of you breaching clause 14 or some other event outside our

520

- control. A NEM-compliant meter is a meter that is compliant with the Australian Energy Market Operator ('AEMO') Metrology Procedure as published on the AEMO website from time to time.
- 8. If we are not able to reasonably or reliably base a feed-in tariff payment or credit on a reading of the meter, we will not make a payment or credit unless the relevant distributor estimates the generation in accordance with applicable regulatory instruments.
- 9. We will review a feed-in payment or credit to you at your request, to be conducted on the basis specified in clause 29 of the Energy Retail Code or the relevant clause in any amended version of the Energy Retail Code.
- 10. If we seek to bill you to make up overpaying or over-crediting you for electricity supplied by you, we will proceed on the basis specified in clause 30 of the Energy Retail Code or the relevant clause in any amended version of the Energy Retail Code.
- 11. If we have underpaid or under-credited you for electricity supplied by you, we will credit the amount on your next bill.
- 12. If an event occurs which is outside the reasonable control of either of us (i.e. a force majeure event) and either of us breaches these terms and conditions due to this event only, the breach is to be dealt with on the basis specified in clause 17 of our Market Contract Terms and Conditions or the relevant clause in any amended version of those terms and conditions.
- 13. For the purpose of reading the meter that records the supply of electricity from your premises to the distribution system and for connection, disconnection, reconnection and repair, you must allow either, us, the responsible person or a representative of us or the responsible person safe, convenient and unhindered access to your premises and to the meter that records the supply of electricity from your premises to the distribution system. We, the responsible person or the representative (as relevant) will carry or wear official identification and, on request, must show that identification to you.
- 14. You must inform us as soon as possible of any relevant change to your contact details.
- 15. On request, we must provide you with reasonable information on any feed-in tariffs we may offer you. This information must be given within 10 business days of your request, and if you request it, in writing.
- 16. We will retain your historical feed-in payment or crediting data for at least two years. The termination of these terms and conditions does not release us from this obligation.
- 17. We will process your request for historical data relating to these terms and conditions in the same manner as a request for historical data relating to a supply of electricity to you under clause 28 of the Energy Retail Code or the relevant clause in any amended version of the Energy Retail Code.
- 18. A complaint by you in relation to these terms and conditions will be handled by us in accordance with clause 16 of our Market Contract Terms and Conditions or the relevant clause in any amended version of those terms and conditions.
- 19. These terms and conditions continue until the first to occur of any of the following:
 - a. you terminate the contract (which you may do at any time);
 - b. you no longer occupy your premises;
 - c. if we and you enter a new feed-in contract in respect of your premises, the expiry of any cooling-off period in respect of the new feed-in contract; or
 - d. if you terminate the these terms and conditions because you want to enter a feed-in contract with another retailer, the date when the other retailer becomes responsible for the feed-in contract; or
 - e. if our contract with you for the supply of electricity to your premises is terminated with regard to the premises having been disconnected, the date when you no longer have a right under the Energy Retail Code to be reconnected;

- f. if you are no longer eligible for the Scheme (whether due to a change in circumstances in relation to your facility or your premises or because of a change in the Scheme) or the Scheme is repealed, the date that you cease to be eligible for the Scheme or the date of repeal of the Scheme.
- 20. Termination of these terms and conditions does not end your electricity retail contract with us.
- 21. If these terms and conditions end or are terminated and you have not entered into a new feed-in contract with us or another retailer, you must ensure that no small renewable energy generation is exported to the distribution system from your facility or your premises. We may take appropriate action (including arranging for the disconnection of the meter) to ensure that no small renewable energy generation electricity is exported from your facility.
- 22. You are responsible for your facility and its use. We are not responsible for any act, omission, default or negligence of any third party including the distributor. You agree that we will not be liable for any loss damage or injury that may be caused by your facility or its use.
- 23. You must install adequate protection devices to protect your facility from faults (including without limitation, power surges) on the distribution system.
- 24. A notice, consent, document or other communication given by us under these terms and conditions will be given in a manner specified in clause 3F of the Energy Retail Code or the relevant clause in any amended version of the Energy Retail Code.
- 25. To the extent permitted under the Act, we may vary these terms and conditions by the gazettal of replacement terms and conditions under the Act or by notice from us to you where we reasonably believe the variation is needed in connection with a change to the Scheme or the Act. Otherwise, the terms and conditions of this agreement may only be varied by agreement between you and us.
- 26. We may only assign these terms and conditions with your consent, unless the assignment forms part of the transfer to the same third party of all or substantially all of our retail business.

2017/2018 FURTHER QUOTA ORDER FOR THE SCALLOP DIVE (PORT PHILLIP BAY) FISHERY

- I, Travis Dowling, Executive Director Fisheries, as delegate of the Minister for Agriculture and having undertaken consultation in accordance with section 3A of the **Fisheries Act 1995**, make the following Further Quota Order under section 64A(1) of the Act:
- 1. The total allowable catch of unshucked commercial scallops (*Pecten fumatus*) for each scallop commercial fishing management zone is specified in the following table.
- 2. The quantity of commercial scallops comprising a quota unit for the quota period in each scallop commercial fishing management zone of the Scallop Dive (Port Phillip Bay) Fishery is specified in the following table.

Fishery Management Zone	TACC (tonnes of unshucked commercial scallops)	Quantity of one quota unit (tonnes of unshucked commercial scallops)
1	10	10
2	0	0
3	1	1
4	1	1
5	48	48
6	0	0
Total	60	

- 3. The total allowable catch for doughboy scallops (*Chlamys asperrimus*) for each scallop commercial fishing management zone is 100 kilograms of unshucked doughboy scallops.
- 4. The quantity of doughboy scallops comprising a quota unit for the quota period in each scallop commercial fishing management zone of the Scallop Dive (Port Phillip Bay) Fishery is 100 kilograms.

Notes:

- 1. There are six scallop commercial fishing management zones in the Scallop Dive (Port Phillip Bay) Fishery.
- 2. There is one quota unit for commercial scallops in each scallop commercial fishing management zone in the Scallop Dive (Port Phillip Bay) Fishery.
- There is one quota unit for doughboy scallops in each scallop commercial fishing management zone in the Scallop Dive (Port Phillip Bay) Fishery.
- 4. The quota period for this Further Quota Order is 1 April 2017 to 31 March 2018.

This Order commences on 1 April 2017.

Dated 27 March 2017

TRAVIS DOWLING Executive Director Fisheries

FISHERIES NOTICE 2017

I, Travis Dowling, Executive Director Fisheries, as delegate of the Minister for Agriculture and having undertaken consultation in accordance with section 3A of the **Fisheries Act 1995** (the Act), make the following Fisheries Notice under section 152 of the Act:

Dated 17 March 2017

TRAVIS DOWLING Executive Director Fisheries

FISHERIES (WESTERN ABALONE ZONE) NOTICE 2017

1. Title

This Notice may be cited as the Fisheries (Western Abalone Zone) Notice 2017.

2. Objectives

The objective of this Notice is to fix minimum size limits for blacklip and greenlip abalone taken under an Abalone Fishery Access Licence in the western abalone zone.

3. Authorising provision

This Notice is made under section 152 of the Act.

4. Commencement

This Notice comes into operation on 1 April 2017.

5. Definitions

In this Fisheries Notice -

'western abalone zone' means all Victorian waters west of longitude 142° 31' East.

6. Minimum sizes for abalone taken from the western abalone zone

For the purposes of the Act, the minimum size with respect to the taking of blacklip abalone under an Abalone Fishery Access Licence from Victorian waters as specified in column 1 of Schedule 1 is the size specified for those waters in Column 2 of Schedule 1.

Schedule 1

Column 1 Waters taken from: Victorian Marine waters –	Column 2 Minimum size (Millimetres)
Reef code 1.01 (Discovery Bay) i.e. from the South Australian border to the eastern boundary defined by a line running through a shore-based boundary marker at the start of Discovery Bay Beach (38° 19.99′ S,141° 24.08′ E) at the North West corner of the Discovery Bay MNP at 38° 20′ S,141° 19.06′ E	125
Western abalone zone with the exception of reef code 1.01	130

7. Minimum sizes for greenlip abalone taken from the western abalone zone

For the purposes of the Act, the minimum size with respect to the taking of greenlip abalone under an Abalone Fishery Access Licence from Victorian waters as specified in column 1 of Schedule 2 is the size specified for those waters in Column 2 of Schedule 2.

Schedule 2

Column 1 Waters taken from: Victorian marine waters –	Column 2 Minimum size (Millimetres)
Western abalone zone i.e. all Victorian waters west of longitude 142° 31′ East.	135

Coordinate Datum used: WGS84

Under section 152(3), of the Act, if a provision of this Notice is inconsistent with any regulations, the Fisheries Notice prevails to the extent of the inconsistency. The general size limits specified in the Fisheries Regulations 2009 will continue to apply in circumstances where the size limits specified in clauses 6 and 7 do not apply. This includes abalone taken by a person who is not acting under an abalone fishery access licence.

8. Abalone not to be taken from more than one size zone

- (1) For the purposes of section 67 of the Act
 - a) the taking of blacklip abalone under an Abalone Fishery Access Licence from more than one size zone on any fishing trip; or
 - b) the possession of blacklip abalone taken from more than one size zone onboard any boat being used under an Abalone Fishery Access Licence; or
 - c) the landing of blacklip abalone taken under an Abalone Fishery Access Licence from more than one size zone;

is prohibited.

Note: It is an offence under section 67(3) of the Fisheries Act 1995 to fail to comply with a prohibition.

- (2) A person who contravenes the prohibition in sub-clause (1) is liable to a further penalty
 - a) in the case of a first offence, a penalty not exceeding 0.5 of a penalty unit for each fish taken, possessed or landed in contravention of the prohibition;
 - b) in the case of a subsequent offence, a penalty not exceeding 1 penalty unit for each fish taken, possessed or landed in contravention of the prohibition.

9. Revocation

Unless sooner revoked, this Notice will be revoked on 31 March 2018.

FISHERIES NOTICE 2017

I, Travis Dowling, Executive Director Fisheries, as delegate of the Minister for Agriculture and having undertaken consultation in accordance with section 3A of the **Fisheries Act 1995** (the Act), make the following Fisheries Notice under section 152 of the Act:

Dated 16 March 2017

TRAVIS DOWLING Executive Director Fisheries

FISHERIES (EASTERN ABALONE ZONE) NOTICE 2017

1. Title

This Notice may be cited as the Fisheries (Eastern Abalone Zone) Notice 2017.

2. Objectives

The objective of this Notice is to fix minimum size limits for blacklip abalone taken under an Abalone Fishery Access Licence in the eastern abalone zone.

3. Authorising provision

This Notice is made under section 152 of the Act.

4. Commencement

This Notice comes into operation on 1 April 2017.

5. Definitions

In this fisheries notice -

'eastern abalone zone' means all Victorian waters east of longitude 148° East;

'Mallacoota airport area' means the area of marine waters enclosed by a line running from the trig. point on Little Rame Head through Little Rame Rock to the point 37° 41.203' South, 149° 41.430' East then to the point 37° 33.848' South, 149° 54.325' East on the shore in front of the pumphouse on Gabo Island then running around the shore of Gabo Harbour to Telegraph Point then in a straight line north to the shore of the mainland;

'size zone' means each area of Victorian marine waters between the coordinates specified in Column 2 of Schedule 1 under the name specified in Column 1 of Schedule 1 corresponding to that area.

'spatial management unit' means each area of Victorian marine waters specified in Column 1 of Schedule 1.

6. Minimum sizes for blacklip abalone taken from the eastern abalone zone

For the purposes of the Act, the minimum size with respect to the taking of blacklip abalone under an Abalone Fishery Access Licence from Victorian waters as specified in Columns 1 and 2 of Schedule 1 is the size specified for those waters in Column 3 of Schedule 1.

Schedule 1

C.L 1			
Column 1 Spatial management unit name	Column 2 Coordinates bordering spatial management unit	Column 3 Minimum size (Millimetres)	
Marlo spatial management unit that includes:			
a. Reef Code 21.00 Lakes Entrance			
b. Reef Code 22.01 Marlo			
c. Reef Code 22.02 French's			
d. Reef Code 22.03 Point Ricardo	1. 37°52′53″S 148°00′04″E		
e. Reef Code 22.04 Cape Conran	2. 37°55′46″S 148°00′04″E	120 mm	
f. Reef Code 22.05 East Cape	3. 37°47′59″S 149°12′56″E 4. 37°46′39″S 149°12′54″E		
g. Reef Code 22.06 Yeerung Reef	4. 37 40 39 S 149 12 34 E		
h. Reef Code 22.08 Pearl Point			
i. Reef Code 22.09 Tamboon Reef			
j. Reef Code 22.10 Clinton Rocks			
k. Reef Code 23.01 Point Hicks			
Mallacoota West spatial management unit that includes:	1. 37°47′53″S 149°16′54″E		
a. Reef Code 23.02 Whaleback	2. 37°48′26″S 149°16′55″E 3. 37°48′25″S 149°17′40″E		
b. Reef Code 23.03 Mueller	4. 37°48′30″S 149°17′40″E	125 mm	
c. Reef Code 23.04 Petrel Point	5. 37°47′17″S 149°27′12″E		
d. Reef Code 23.05 Island Point	6. 37°46′11″S 149°27′12″E		
Mallacoota Large spatial management unit that includes:	1. 37°46′11″S 149°27′12″E		
a. Reef Code 23.06 Big Rame	2. 37°47′17″S 149°27′12″E 3. 37°45′05″S 149°32′45″E	138 mm	
b. Reef Code 24.00 The Skerries	4. 37°43′45″S 149°32′45″E		
c. Reef Code 24.03 Easby Creek			
Mallacoota Central spatial management unit that includes:			
a. Reef Code 24.04 Red River	1. 37°43′45″S 149°32′45″E		
b. Reef Code 24.05 Secret Reef	2. 37°45′05″S 149°32′45″E	125 mm	
c. Reef Code 24.06 Sandpatch Point	3. 37°42′10″S 149°39′22″E 4. 37°41′23″S 149°39′22″E		
d. Reef Code 24.07 Sandpatch Point Lee			
e. Reef Code 24.08 Benedore			

Column 1 Spatial management unit name	Column 2 Coordinates bordering spatial management unit		Column 3 Minimum size (Millimetres)
Mallacoota Small spatial management unit that includes: a. Reef Code 24.09 Little Rame b. Reef Code 24.14 Bastion Point	2. 37°42′ 10″S 14′ 3. 37°41′ 27″S 14′ 4. 37°41′ 04″S 14′ Bastion Point 1. 37°35′05″S 14′ 2. 37°36′42″S 14′ 3. 37°34′23″S 14′ 4. 37°33′07″S 14′ 5. 37°33′07″S 14′ 6. 37°33′59″S 14′ 7. 37°33′41″S 14′	9°39′ 22″E 9°39′ 22″E 9°41′ 22″E 9°40′ 39″E 9°44′19″E 9°50′16″E 9°50′16″E 9°51′36″E 9°51′36″E 9°53′30″E	115 mm
Airport spatial management unit that includes: a. Reef Code 24.10 Little Rame Lee b. Reef Code 24.11 Shipwreck – Seal Ck c. Reef Code 24.15 Tullaberga Island d. Reef Code 24.16 Gabo Harbour e. Reef Code 24.21 Quarry/Betka Beach	2. 37°41′ 27″S 14′ 3. 37°36′ 42″S 14′ 4. 37°35′ 05″S 14′ 5. 37°34′ 23″S 14′ 6. 37°33′ 07″S 14′ 7. 37°33′ 07″S 14′ 8. 37°33′ 59″S 14′ 9. 37°32′ 28″S 14′ 10. 37°33′ 41″S 14′ 11. 37°33′ 57″S 14′ 12. 37°33′ 50″S 14′ 13. 37°32′ 55″S 14′	9°40′ 39″E 9°41′ 22″E 9°44′ 19″E 9°50′ 16″E 9°50′ 16″E 9°51′ 36″E 9°51′ 36″E 9°53′ 30″E 9°53′ 30″E 9°54′ 02″E 9°54′ 20″E 9°54′ 16″E	120 mm

Column 1 Spatial management unit name	Column 2 Coordinates bordering spatial management unit	Column 3 Minimum size (Millimetres)
Airport spatial management unit that includes: a. Reef Code 25.10 Little Rame Lee b. Reef Code 25.11 Shipwreck – Seal Ck c. Reef Code 25.15 Tullaberga Island d. Reef Code 25.16 Gabo Harbour e. Reef Code 25.21 Quarry/Betka Beach	1. 37°41′ 04″S 149°40′ 39″E 2. 37°41′ 27″S 149°41′ 22″E 3. 37°36′ 42″S 149°46′ 10″E 4. 37°35′ 05″S 149°44′ 19″E 5. 37°34′ 23″S 149°50′ 16″E 6. 37°33′ 07″S 149°50′ 16″E 7. 37°33′ 07″S 149°51′ 36″E 8. 37°33′ 59″S 149°51′ 36″E 9. 37°32′ 28″S 149°53′ 30″E 10. 37°33′ 57″S 149°53′ 30″E 11. 37°33′ 50″S 149°54′ 02″E 12. 37°32′ 55″S 149°54′ 20″E 14. 37°32′ 34″S 149°54′ 16″E	110 mm
Mallacoota East spatial management unit that includes: a. Reef Code 24.17 Gabo Island b. Reef Code 24.18 Gunshot c. Reef Code 24.19 Iron Prince	1. 37°32′ 34″S 149°54′ 16″E 2. 37°32′ 55″S 149°54′ 20″E 3. 37°33′ 50″S 149°54′ 20″E 4. 37°33′ 57″S 149°54′ 02″E 5. 37°32′ 56″S 149°55′ 58″E 6. 37°32′ 07″S 149°54′ 45″E 7. 37°31′ 09″S 149°56′ 34″E 8. 37°32′ 02″S 149°57′ 37″E 9. 37°31′ 14″S 149°58′ 22″E 10. 37°30′ 46″S 149°57′ 49″E	120 mm

Notes: There are offences in sections 68A and 68B of the Act relating to taking or possessing fish of a species that are less than the minimum size specified for that species of fish in this Notice. Various penalties apply.

Under section 152(3), of the Act, if a provision of this Notice is inconsistent with any regulations the Fisheries Notice prevails to the extent of the inconsistency. The general size limits specified in the Fisheries Regulations 2009 will continue to apply in circumstances where the size limits specified in clause 6 do not apply.

7. Abalone not to be taken from more than one size zone

- (1) For the purposes of section 67 of the Act
 - a) the taking of blacklip abalone under an Abalone Fishery Access Licence from more than one size zone on any fishing trip; or
 - b) the possession of blacklip abalone taken from more than one size zone on-board any boat being used under an Abalone Fishery Access Licence; or
 - c) the landing of blacklip abalone taken under an Abalone Fishery Access Licence from more than one size zone;

is prohibited.

Note: It is an offence under section 67(3) of the Fisheries Act 1995 to fail to comply with a prohibition.

- (2) A person who contravenes the prohibition in sub-clause (1) is liable to a further penalty
 - a) in the case of a first offence, a penalty not exceeding 0.5 of a penalty unit for each fish taken, possessed or landed in contravention of the prohibition;
 - b) in the case of a subsequent offence, a penalty not exceeding 1 penalty unit for each fish taken, possessed or landed in contravention of the prohibition.

8. Revocation

Unless sooner revoked, this Notice will be revoked on 31 March 2018.

FISHERIES NOTICE 2017

I, Travis Dowling, Executive Director Fisheries, as delegate of the Minister for Agriculture and having undertaken consultation in accordance with section 3A of the **Fisheries Act 1995** (the Act), make the following Fisheries Notice under section 152 of the Act:

Dated 16 March 2017

TRAVIS DOWLING Executive Director Fisheries

FISHERIES (CENTRAL ABALONE ZONE) NOTICE 2017

1. Title

This Notice may be cited as the Fisheries (Central Abalone Zone) Notice 2017.

2. Objectives

The objective of this Notice is to:

- a. fix minimum size limits for blacklip abalone and greenlip abalone taken under an Abalone Fishery Access Licence in the central abalone zone.
- address sustainability concerns for Victorian Central Abalone Zone abalone stocks and related management issues by closing specified marine waters to commercial abalone harvest.

3. Authorising provision

This Notice is made under section 152 of the Act.

4. Commencement

This Notice comes into operation on 1 April 2017.

5. Definitions

In this fisheries notice –

'central abalone zone' means all Victorian waters between longitude 142° 31' East and longitude 148° East;

'closed waters' means the marine waters within a spatial management unit for which the upper limit has been reached or exceeded as specified in Column 3 of Schedule 3.

'size zone' means each area of Victorian marine waters between the coordinates specified in Column 1 of Schedule 1 for blacklip abalone and Column 1 of Schedule 2 for greenlip abalone.

'spatial management unit' means each area of Victorian marine waters specified in Column 1 of Schedule 3.

'upper limit' for the spatial management unit specified in Column 1 of Schedule 3 means the amount of abalone specified in Column 3 of Schedule 3 corresponding to that spatial management unit.

6. Minimum sizes for blacklip abalone taken from the central abalone zone

For the purposes of the Act, the minimum size with respect to the taking of blacklip abalone under an Abalone Fishery Access Licence from Victorian waters as specified in Columns 1 of Schedule 1 is the size specified for those waters in Column 2 of Schedule 1.

Schedule 1

Column 1 Waters taken from: Victorian Marine waters –	Column 2 Minimum size (Millimetres)
a) Reef codes 4.01 (Lake Gillear) to 8.02 (Cumberland). i.e. between longitude 142°30.50'E and longitude 143°58.01'E.	123
b) Reef codes 8.03 (Eastern View) to 10.05 (The Anchor) i.e. between longitude 143° 58.01′ E and a straight line connecting coordinates longitude 144° 12.63′ E, latitude 38° 24.19′ S and longitude 144° 12.48′ E, latitude 38° 28.13′ S (the western boundary of Point Addis Marine National Park), between a straight line connecting coordinates longitude 144° 17.1′ E, latitude 38° 22.06′ S and longitude 144° 16.95′ E, latitude 38° 26.06′ S (the eastern boundary of Point Addis Marine National Park and between a straight line connecting coordinates longitude 144° 36.34′ E, latitude 38° 17.36′ S, longitude 144° 36.15′ E, latitude 38° 17.59′ S, longitude 144° 37.31′ E, latitude 38° 18.04′ S and longitude 144° 38.04′ E, latitude 38° 17.51′ S (the western and southern boundaries of Port Phillip Heads Marine National Park – Point Lonsdale), and between a straight line connecting coordinates longitude 144° 38.04′ E, latitude 38° 17.51′ S and longitude 144° 37.55′ E, latitude 38° 16.44′ S (the eastern boundary of Port Phillip Heads Marine National Park – Point Lonsdale) and a straight line connecting coordinates longitude 144° 43.14′ E, latitude 38° 10.45′ S and longitude 144° 42.99′ E, latitude 38° 14.88′ S.	110
c) Reef codes 11.01 (Indented Head) to 11.18 (Portsea Bayside). i.e. the portions of Port Phillip Bay extending north of latitude 38° 10.24′ S and east of a straight line connecting coordinates longitude 144° 42.84′ E, latitude 38° 19.13′ S and longitude 144° 42.85′ E, latitude 38° 18.75′ S, extending from the shoreline to a depth of 10 metres (Port Phillip Bay except reef codes 10.05 (The Anchor) and 12.01 (Nepean Bay))	105
d) Reef codes 12.01 (Nepean Bay) to 12.05 (Gunnamatta). i.e. between a straight line connecting coordinates longitude 144°42.84′E, latitude 38°19.13′S and longitude 144° 42.85′ E, latitude 38° 18.75′ S and a straight line connecting coordinates longitude 144° 38.88′ E, latitude 38° 18.08′ S, longitude 144° 38.85′E, latitude 38° 18.08′S and longitude 144° 38.4′ E, latitude 38° 18.27′S (excluding areas within 250 metres of the High Water Mark west of longitude 144° 41.22′ E (the northern boundary of Port Phillip Heads Marine National Park – Point Nepean) and the area bounded by coordinates longitude 144° 42.68′ E, latitude 38° 18.57′ S, longitude 144° 42.87′ E, latitude 38° 18.72′ S, longitude 144° 42.75′ E, latitude 38° 18.82′ S and longitude 144° 42.55′ E, latitude 38° 18.67′ S (Port Phillip Heads Marine National Park – Portsea Hole)), extending to a maximum depth of 10 metres, and between a straight line connecting coordinates longitude 144° 38.4′E, latitude 38° 18.27′ S, longitude 144° 39.01′ E, latitude 38° 19.55′ S and longitude 144° 39.99′ E, latitude 38° 18.76′ S (the southern boundary of Port Phillip Heads Marine National Park – Point Nepean) and latitude 38°28.75′ S (extends from red rock structure onshore), extending to a maximum depth of 30 metres.	117

Column 1 Waters taken from: Victorian Marine waters –	Column 2 Minimum size (Millimetres)
e) Reef codes 12.06 (Cape Schanck) to 14.11(Summerlands). i.e. between latitude 38° 28.75′ S (extending from red rock structure onshore) and a straight line connecting coordinates longitude 145° 7.70′ E, latitude 38° 23.46′ S and longitude 145° 8.72′ E, latitude 38° 24.03′ S (Cape Schanck to Westernport West), and between a straight line connecting coordinates longitude 145° 9.92′ E, latitude 38° 27.93′ S and longitude 145° 9.64′ E, latitude 38° 27.62′ S and a straight line connecting coordinates longitude 145° 21.85′ E, latitude 38° 31.10′ S, longitude 145° 21.10′ E, latitude 38° 31.45′ S and longitude 145° 22.29′ E, latitude 38° 32.95′ S (Ventnor - Flynns to Cape Woolamai East)	110
f) Reef codes 15.01 (San Remo) and 15.02 (Powlett River). i.e. between a straight line connecting coordinates longitude 145°21.85' E, latitude 38°31.10' S, longitude 145° 21.10' E, latitude 38° 31.45' S and longitude 145° 22.29' E, latitude 38° 32.95' S and a straight line connecting coordinates longitude 145°33.63' E, latitude 38° 39.05' S and longitude 145°32.40' E, latitude 38°40.47' S.	115
g) Reef codes 15.03 (Hamers Haven) to 16.03 (Cape Liptrap West). i.e. between a straight line connecting coordinates longitude 145° 33.63′E, latitude 38° 39.05′ S and longitude 145° 32.40′ E, latitude 38° 40.47′ S and a straight line connecting coordinates longitude 145° 37.96′ E, latitude 38° 40.42′ S and longitude 145° 37.9′ E, latitude 38° 43.49′ S (western boundary of Bunurong Marine National Park), and between a straight line connecting coordinates longitude 145° 40.44′ E, latitude 38° 40.00′ S and longitude 145° 40.38′ E, latitude 38° 43.52′ S (eastern boundary of Bunurong Marine National Park) and longitude 145° 55.32′ E	110
h) Reef codes 16.04 (Cape Liptrap East) to 16.06 (Waratah Reef). i.e. between longitude 145°55.32′E and longitude 146°2.42′E.	105
i) Reef codes 16.07 (Cotters Beach), 17.02 (Tongue Point), 17.04 (Leonard Point) and 17.05 (Pillar Point). i.e. longitude 146°2.42′E to a straight line connecting coordinates longitude 146° 19.58′ E, latitude 39° 2.48′ S and longitude 146° 13.81′ E, latitude 39° 4.14′ S (the north-western boundary of the Wilsons Promontory Marine National Park).	115

Column 1 Waters taken from: Victorian Marine waters –	Column 2 Minimum size (Millimetres)
j) Reef codes 17.01 (Shellback Island), 17.03 (Norman Island) and 17.10 (Great Glennie Island) to 17.13 (McHugh Island). i.e. the area between longitudes 146° 13.04′ E and 146° 14.38′ E and between latitudes 38° 57.66′ S and 38° 58.46′ S (Shellback Island), the waters around Norman Island extending to a maximum depth of 30 metres, and the area bounded on the east by waters within 300 metres of the Low Water Marks on McHugh, Dannevig and Great Glennie Islands (the western boundary of the Wilsons Promontory Marine National Park), on the south by latitude 39° 7.18′ S, on the north by latitude 39° 3.81′S and on the west by a straight line connecting coordinates longitude 146° 13.20′ E, latitude 39° 3.81′S, longitude 146° 13.20′ E, latitude 39° 5.16′ S, longitude 146° 14.00′ E, latitude 39° 6.03′ S and longitude 146° 14.00′ E, latitude 39° 7.18′ S (Great Glennie Island, Dannevig Island, Citadel Island and McHugh Island).	120
k) Reef codes 18.03 (Refuge Cove) to 18.08 (Seal Island Group) i.e. between a straight line connecting coordinates longitude 146° 28.72′ E, latitude 39° 3.99′ S and longitude 146° 28.69′ E, latitude 39° 4.05′ S (the eastern boundary of the Wilsons Promontory Marine National Park) and longitude 146° 44.73′ E.	110

7. Minimum sizes for greenlip abalone taken from the central abalone zone

For the purposes of the Act, the minimum size with respect to the taking of greenlip abalone from Victorian waters as specified in column 1 of Schedule 2 is the size specified for those waters in Column 2 of Schedule 2.

Schedule 2

Column 1 Waters taken from: Victorian marine waters –	Column 2 Minimum size (Millimetres)
a) Mouth of Hopkins River to Point Nepean i.e. between longitude 142°30.498′E and longitude 144°38.88′E	145
b) Point Nepean to Lakes Entrance i.e. between longitude 144°38.88′E and longitude 148°E	150

Notes: There are offences in sections 68A and 68B of the Act relating to taking or possessing fish of a species that are less than the minimum size specified for that species of fish in this Notice. Various penalties apply.

Under section 152(3), of the Act, if a provision of this Notice is inconsistent with any regulations, the Fisheries Notice prevails to the extent of the inconsistency. The general size limits specified in the Fisheries Regulations 2009 will continue to apply in circumstances where the size limits specified in clauses 6 and 7 do not apply.

Coordinate Datum used: WGS84

8. Abalone not to be taken from more than one size zone

- (1) For the purposes of section 67 of the Act
 - a) the taking of blacklip abalone under an Abalone Fishery Access Licence from more than one size zone on any fishing trip; or
 - b) the possession of blacklip abalone taken from more than one size zone on-board any boat being used under an Abalone Fishery Access Licence; or

c) the landing of blacklip abalone taken under an Abalone Fishery Access Licence from more than one size zone:

is prohibited.

Note: It is an offence under section 67(3) of the Fisheries Act 1995 to fail to comply with a prohibition

- (2) A person who contravenes the prohibition in sub-clause (1) is liable to a further penalty
 - a) in the case of a first offence, a penalty not exceeding 0.5 of a penalty unit for each fish taken, possessed or landed in contravention of the prohibition;
 - b) in the case of a subsequent offence, a penalty not exceeding 1 penalty unit for each fish taken, possessed or landed in contravention of the prohibition.

9. Closed waters

- (1) For the purposes of section 67 of the Act
 - a) the taking of abalone from closed waters; or
 - b) the possession of abalone in or on closed waters –

by the holder of an access licence, or a person acting or purporting to act under an access licence, is prohibited.

Note: Failure to comply with this prohibition is an offence under section 67 of the **Fisheries Act 1995**. A maximum penalty of 100 penalty units and/or six months imprisonment applies.

- (2) Sub-clause (1)(b) does not apply to a person possessing abalone on-board a boat under way and travelling by the most direct route to reach a point of landing or specified open waters for the purpose of commercial abalone diving.
- (3) In addition to the penalty under section 67(3), a person who contravenes the prohibition in sub-clause (1) is liable to a further penalty
 - a) In the case of a first offence, a penalty not exceeding 0.5 of a penalty unit for each abalone taken or possessed;
 - b) In the case of a subsequent offence, a penalty not exceeding 1 penalty unit for each abalone taken or possessed

Closed waters are the marine waters within a spatial management unit for which the upper limit has been reached as specified in Column 3 of Schedule 3.

Schedule 3

Column 1 Spatial management unit name	Column 2 Coordinates bordering spatial management unit	Column 3 Upper limit
Shipwreck Coast spatial management unit that includes: a. Reef Code 4.01 Lake Gillear b. Reef Code 4.02 Antares c. Reef Code 5.01 Peterborough d. Reef Code 5.02 Point Hesse e. Reef Code 5.03 Port Campbell	1. 38°24′14″S 142°31′00″E 2. 38°26′29″S 142°31′00″E 3. 38°39′19″S 143°03′00″E 4. 38°38′52″S 143°03′18″E	27.6 tonnes

Column 1 Spatial management unit name	Column 2 Coordinates bordering spatial management unit	Column 3 Upper limit
Cape Otway spatial management unit that includes: a. Reef Code 6.01 Moonlight Head b. Reef Code 6.02 Milanesia Beach c. Reef Code 6.03 Rotten Point d. Reef Code 7.03 East Otway e. Reef Code 7.04 Blanket Bay f. Reef Code 7.05 Apollo Bay g. Reef Code 7.06 Skenes Creek h. Reef Code 7.07 Franklin – Parker i. Reef Code 7.08 Parker River West Outside j. Reef Code 8.01 Kennett & Wye	1. 38°44′01″S 143°11′08″E 2. 38°44′46″S 143°09′58″E 3. 38°38′06″S 143°55′30″E 4. 38°38′06″S 143°53′29″E	60.1 tonnes
Surf Coast spatial management unit that includes: a. Reef Code 8.02 Cumberland b. Reef Code 8.03 Eastern View c. Reef Code 9.01 Anglesea d. Reef Code 9.02 Jan Juc e. Reef Code 10.01 Point Impossible f. Reef Code 10.02 Thirteenth Beach g. Reef Code 10.03 Ocean Grove h. Reef Code 10.04 Lonsdale Back Beach i. Reef Code 10.05 The Anchor	1. 38°38′06″S 143°53′29″E 2. 38°38′06″S 143°55′30″E 3. 38°18′32″S 144°36′17″E 4. 38°18′00″S 144°37′11″E 5. 38°16′29″S 144°42′55″E 6. 38°10′27″S 144°43′08″E	5.2 tonnes

Column 1 Spatial management unit name	Coordinates bordering spatial management unit	Column 3 Upper limit
Port Phillip Bay spatial management unit that includes: a. Reef Code 11.01 Indented Head b. Reef Code 11.02 Bellarine c. Reef Code 11.03 Point Wilson d. Reef Code 11.04 Kirks Point e. Reef Code 11.05 Werribee f. Reef Code 11.06 Sheoak g. Reef Code 11.07 Point Cook h. Reef Code 11.08 Altona Bay i. Reef Code 11.09 Sticks Reef j. Reef Code 11.10 Williamstown k. Reef Code 11.11 St Kilda l. Reef Code 11.12 Brighton m. Reef Code 11.13 Black Rock n. Reef Code 11.14 Mordialloc o. Reef Code 11.15 Frankston p. Reef Code 11.16 Canadian Bay q. Reef Code 11.17 Mount Martha r. Reef Code 11.18 Portsea Bayside	1. 38°10′14″S 144°43′08″E 2. 38°10′14″S 144°44′27″E 3. 38°18′44″S 144°42′50″E 4. 38°19′07″S 144°42′50″E	0 tonnes
Back Beaches spatial management unit that includes: a. Reef Code 12.01 Nepean Bay b. Reef code 12.02 Portsea Ocean Beach c. Reef Code 12.03 Sorrento Ocean Beach d. Reef Code 12.04 Rye Ocean Beach e. Reef Code 12.05 Gunnamatta	1. 38°19′07″S 144°42′50″E 2. 38°18′44″S 144°42′50″E 3. 38°19′28″S 144°38′58″E 4. 38°21′41″S 144°38′49″E 5. 38°28′45″S 144°51′09″E 6. 38°28′45″S 144°53′09″E	86.1 tonnes
Flinders spatial management unit that includes: a. Reef Code 12.06 Cape Schanck b. Reef code 13.01 Bushrangers Bay c. Reef Code 13.02 Symmonds Bay West d. Reef Code 13.03 Symmonds Bay East e. Reef Code 13.04 Cairns Bay f. Reef Code 13.05 Flinders g. Reef Code 13.06 Western Port West h. Reef Code 13.07 West Head Tide	1. 38°28′45″S 144°53′09″E 2. 38°28′45″S 144°51′09″E 3. 38°30′23″S 145°00′32″E 4. 38°31′11″S 145°06′19″E 5. 38°27′38″S 145°09′39″E 6. 38°24′01″S 145°08′43″E 7. 38°23′27″S 145°07′42″E	30.0 tonnes

Column 1	Column 2	Column 3
Spatial management unit name	Coordinates bordering spatial management unit	Upper limit
Phillip Island spatial management unit that includes: a. Reef Code 14.01 Ventnor – Flynns b. Reef Code 14.02 Cat Bay c. Reef Code 14.03 Seal Rocks d. Reef Code 14.04 Penguin Reserve e. Reef Code 14.05 Summerlands – Berry f. Reef Code 14.06 Pyramid Rock West g. Reef Code 14.07 Pyramid Rock East h. Reef Code 14.08 Sunderland Bay i. Reef Code 14.09 Cape Woolamai West j. Reef Code 14.10 Cape Woolamai East k. Reef Code 14.11 Summerlands	1. 38°27′55″S 145°09′55″E 2. 38°27′38″S 145°09′39″E 3. 38°31′11″S 145°06′19″E 4. 38°32′33″S 145°06′38″E 5. 38°33′55″S 145°23′03″E 6. 38°31′27″S 145°21′06″E 7. 38°31′06″S 145°21′50″E 8. 38°31′00″S 145°21′42″E	48.0 tonnes
Kilcunda spatial management unit that includes: a. Reef Code 15.01 San Remo b. Reef Code 15.02 Powlett c. Reef Code 15.03 Harmers Haven d. Reef Code 15.04 Cape Patterson e. Reef Code 15.05 Inverloch	1. 38°31′12″S 145°22′02″E 2. 38°31′06″S 145°21′50″E 3. 38°31′27″S 145°21′06″E 4. 38°33′55″S 145°23′03″E 5. 38°41′43″S 145°43′43″E 6. 38°38′33″S 145°43′43″E 7. 38°38′21″S 145°43′30″E	18.3 tonnes
Cape Liptrap spatial management unit that includes: a. Reef code 16.01 Venus Bay b. Reef Code 16.02 Morgans Beach c. Reef Code 16.03 Cape Liptrap West d. Reef Code 16.04 Cape Liptrap East e. Reef Code 16.05 Walkerville f. Reef Code 16.06 Waratah Reef	1. 38°38′33″S 145°43′43″E 2. 38°41′43″S 145°43′43″E 3. 38°53′14″S 146°02′24″E 4. 38°48′41″S 146°02′24″E	16.3 tonnes

Column 1	Column 2	Column 3
Spatial management unit name	Coordinates bordering spatial management unit	Upper limit
Prom Westside spatial management unit that includes: a. Reef Code 16.07 Cotters Beach b. Reef Code 17.01 Shellback Island c. Reef Code 17.02 Tongue Point d. Reef Code 17.03 Norman Island e. Reef Code 17.04 Leonard Point f. Reef Code 17.05 Pillar Point g. Reef Code 17.10 Great Glennie Island h. Reef Code 17.11 Dannevig Island i. Reef Code 17.12 Citadel Island j. Reef Code 17.13 McHugh Island	1. 38°48′41″S 146°02′24″E 2. 38°53′14″S 146°02′24″E 3. 39°02′59″S 146°17′47″E 4. 39°02′28″S 146°19′34″E 5. Between the High Water Mark of Norman Island and a maximum depth of 30m 6. 39°03′48″S 146°13′11″E 7. 39°05′09″S 146°13′11″E 8. 39°06′01″S 146°14′00″E 9. 39°07′10″S 146°14′00″E 10. Within 300 m of the High Water Marks of Great Glennie, Dannevig and McHugh Islands	26.0 tonnes
Prom Eastside spatial management unit that includes: a. Reef Code 18.03 Refuge Cove b. Reef Code 18.04 Five Mile Beach c. Reef Code 18.05 Monkey Point d. Reef Code 18.06 Rabbit Island & Rock e. Reef Code 18.07 Three Mile Beach f. Reef Code 18.09 Ninety Mile Beach	1. 39°03′59″S 146°28′43″E 2. 39°04′02″S 146°28′41″E 3. 38°57′34″S 146°36′36″E 4. 38°53′29″S 146°36′36″E 5. 38°53′29″S 146°44′43″E 6. 38°54′12″S 146°44′43″E 7. 37°55′45″S 148°00′00″E 8. 37°52′52″S 148°00′00″E	8.1 tonnes
Cliffy Group spatial management unit that includes: a. Reef Code 18.08 Seal Island Group	1. 38°57′34″S 146°36′36″E 2. 38°53′29″S 146°36′36″E 3. 38°53′29″S 146°44′43″E 4. 38°54′12″S 146°44′43″E	6.5 tonnes

9. Revocation

Unless sooner revoked, this Notice will be revoked on 31 March 2018.

FURTHER QUOTA ORDER FOR THE ABALONE FISHERY

I, Travis Dowling, Executive Director Fisheries, as delegate of the Minister for Agriculture and having undertaken consultation in accordance with section 3A of the **Fisheries Act 1995** (the Act), make the following Further Quota Order under section 66D of the Act:

- 1. This Order applies for the period commencing on 1 April 2017 and ending on 31 March 2018 ('the quota period').
- 2. The total allowable catch for blacklip abalone in the western abalone zone for the quota period is 63.2 tonnes of unshucked blacklip abalone.
- 3. The total allowable catch for blacklip abalone in the central abalone zone for the quota period is 274.0 tonnes of unshucked blacklip abalone.
- 4. The total allowable catch for blacklip abalone in the eastern abalone zone for the quota period is 352.5 tonnes of unshucked blacklip abalone.
- 5. The total allowable catch for greenlip abalone in the western abalone zone for the quota period is 1.4 tonnes of unshucked greenlip abalone.
- 6. The total allowable catch for greenlip abalone in the central abalone zone for the quota period is 3.4 tonnes of unshucked greenlip abalone.
- 7. The quantity of fish comprising an individual blacklip abalone quota unit in the western abalone zone for the quota period is 225.71 kilograms of unshucked blacklip abalone.
- 8. The quantity of fish comprising an individual blacklip abalone quota unit in the central abalone zone for the quota period is 402.94 kilograms of unshucked blacklip abalone.
- 9. The quantity of fish comprising an individual blacklip abalone quota unit in the eastern abalone zone for the quota period is 766.30 kilograms of unshucked blacklip abalone.
- 10. The quantity of fish comprising an individual greenlip abalone quota unit in the western abalone zone for the quota period is 100.00 kilograms of unshucked greenlip abalone.
- 11. The quantity of fish comprising an individual greenlip abalone quota unit in the central abalone zone for the quota period is 100.00 kilograms of unshucked greenlip abalone.

This Order commences on 1 April 2017 and remains in force until 31 March 2018.

Dated 16 March 2017

TRAVIS DOWLING Executive Director Fisheries

Interpretation of Legislation Act 1984

PIPELINES REGULATIONS 2017 S.R. NO. 9/2017

Notice of Incorporation of Documents and Address for Inspection of Documents

As required by section 32(3) of the **Interpretation of Legislation Act 1984**, notice is given that the Pipelines Regulations 2017 ('the Regulations') apply, adopt or incorporate the following documents:

Table of Applied, Adopted or Incorporated Matter

Statutory Rule Provision	Title of applied, adopted or incorporated document	Matter in applied, adopted or incorporated document
Regulations 5, 8(1)(a)(ix) and 22(1)	AS 2885.1: Pipelines – Gas and liquid petroleum Part 1: Design and construction as published and amended from time to time	Whole
Regulations 5, 17(1)(i), 22(2) and 23(1)(a)	AS 2885.3: Pipelines – Gas and liquid petroleum Part 3: Operation and maintenance as published and amended from time to time	Whole

A copy of the material applied, adopted or incorporated by the Regulations has been lodged with the Clerk of the Parliaments and is available for inspection by the public, free of charge, during normal business hours, at the Department of Environment, Land, Water and Planning, Level 3, 8 Nicholson Street, East Melbourne, Victoria 3002, telephone (03) 9412 4574.

HON. LILY D'AMBROSIO MP Minister for Energy, Environment and Climate Change

Liquor Control Reform Act 1998

LIQUOR LICENSING POLLS

In the matter of the application by Murphy's Wine Bar, 386 Burke Road, Camberwell, under the **Liquor Control Reform Act 1998** for an on-premises liquor licence, the resolution submitted to a poll on Tuesday 21 March 2017 was:

'That an on-premises liquor licence be granted in the neighbourhood of the premises situated at 386 Burke Road, Camberwell.'

The result of the Murphy's Wine Bar poll was:

Votes polled for the resolution	699
Votes polled against the resolution	306
Informal votes polled	5
Total votes polled	1,010

W. GATELY, AM Victorian Electoral Commission

Magistrates' Court Act 1989

NOTICE SPECIFYING MAGISTRATE ASSIGNED TO THE DRUG COURT

Pursuant to section 4A(3) of the **Magistrates' Court Act 1989**, I assign the following magistrates to the Drug Court Division of the Magistrates' Court of Victoria:

Bernard Fitz-Gerald Meagan Keogh

Mary-Anne MacCallum

Dated 22 March 2017

PETER LAURITSEN Chief Magistrate

Monetary Units Act 2004

NOTICE UNDER SECTION 6, FIXING THE VALUE OF A FEE UNIT AND A PENALTY UNIT

- I, Tim Pallas, Treasurer of the State of Victoria, under section 6 of the **Monetary Units Act 2004**, by notice fix the value of a fee unit and a penalty unit for the financial year commencing 1 July 2017 as follows:
- (a) The value of a fee unit is \$14.22; and
- (b) The value of a penalty unit is \$158.57. Dated 20 March 2017

TIM PALLAS MP Treasurer

Retirement Villages Act 1986

SECTION 39

Cancellation of Retirement Village Notice

I hereby declare that pursuant to section 9 of the **Retirement Villages Act 1986** Retirement Village Notice U739790Y, registered on 24 April 1997 on Certificate of Title Vol 11461 Folio 114, under the **Transfer of Land Act 1958**, is cancelled.

Dated 23 March 2017

SIMON COHEN

Deputy Secretary, Regulation and Director, Consumer Affairs Victoria

Plant Biosecurity Act 2010

ORDER PROHIBITING OR RESTRICTING THE ENTRY OR IMPORTATION INTO VICTORIA OF MATERIALS WHICH ARE HOSTS OF FIRE ANT

I, Gabrielle Vivian-Smith, as delegate of the Minister for Agriculture, being of the reasonable suspicion that the exotic pest fire ant exists within Australia but outside Victoria, make the following Order:

1 Objective

The objective of this Order is to prohibit, restrict or impose conditions upon the entry or importation into Victoria of materials which are hosts of fire ant.

2 Authorising provision

This Order is made under section 36(1) of the **Plant Biosecurity Act 2010** (the Act).

3 Commencement

This Order comes into force on the day of making.

4 Definitions

In this Order -

'fire ant' means the exotic pest red imported fire ant, Solenopsis invicta (Buren).

'host material' means any material capable of harbouring fire ants including plants, plant products, agricultural equipment and used packages, but excludes tissue culture, bare rooted plants washed free of soil and seedlings in plugs/cells.

5 Prohibitions, restrictions and conditions

The following prohibitions, restrictions and conditions are specified in relation to the entry or importation of host materials.

- (a) The entry or importation into Victoria of any host material is prohibited.
- (b) Sub-clause (a) does not apply if the host material
 - (i) was grown on, sourced from or last used on a property that is located in a State or Territory or part of a State or Territory for which an area freedom certificate, issued by an officer responsible for agriculture in the State or Territory where the host material was grown, sourced or last used, is currently in force certifying that the State or Territory or part of the State or Territory is known to be free of fire ants; or
 - (ii) is accompanied by a plant health certificate, assurance certificate or plant health declaration, certifying or declaring that the material has been treated in a manner described in the Schedule to this Order; or
 - (iii) enters Victoria under and in accordance with a permit issued by an inspector and there is compliance with any conditions or requirements set out in the permit.

6 Verification of consignments

Host material imported into Victoria which is required by clause 5(b)(ii) to be accompanied by a certificate or declaration must be:

- (a) presented to an Inspector for inspection; or
- (b) presented for verification by a person accredited to do so by the Department of Economic Development, Jobs, Transport and Resources.

7 Expiry

This Order remains in force for a period of 12 months after the date of making.

Schedule

Host material must –

- 1) be grown or sourced from a property located more than 5 km of a known or suspected infestation of fire ants; or
- 2) be grown on, or sourced from, a property
 - a) which has been inspected within the last 28 days and found free of fire ants; and
 - b) which has not shared host material with another property known to be infested with fire ant unless that host material has been given approved treatment; and
 - c) where the host material has been stored in a manner to prevent infestation; and
 - d) where the host material has been inspected and found free of fire ants; or
- 3) in the case of containerised, potted and root-balled plants, trees and propagules, be
 - a) stored in an isolated secure area, more than 5m from plants that have not been treated in accordance with sub-clause (b) or (c); and
 - b) for food plants and fruit trees, with fruits removed, treated, not less than 48 hours prior to dispatch, in accordance with any label instructions and AVPMA permit, with
 - i) 30–40 ml of a 500 g/L chlorpyrifos concentrate per 100 L of water as either a drench treatment, or by full immersion in a prepared dip, or
 - ii) 16 ml of a 12.5 g/L cyfluthrin concentrate per 10 L of water as a drench treatment.
 - c) for ornamental nursery plants, other than food plants or fruit trees, treated, not less than 48 hours prior to dispatch, in accordance with any label instructions and AVPMA permit, with,
 - i) 30–40 ml of a 500 g/L chlorpyrifos concentrate per 100 L of water as either a drench treatment, or by full immersion in a prepared dip, or
 - ii) 16 ml of a 12.5 g/L cyfluthrin concentrate per 10 L of water as a drench treatment, or
 - iii) 2 g/kg bifenthrin granular insecticide at 10–25 ppm per cubic metre of potting media: or
 - iv) 100 g/kg chlorpyrifos granular insecticide (suSCon Green) at 1 kg per cubic metre of potting media; and
 - d) inspected and found free of fire ants; or
- 4) in the case of any earth and landscaping material, including potting media and organic mulch, be
 - a) treated by
 - i) heating the entire mass to a minimum temperature of 65.5°C using steam or dry heat; or
 - ii) fumigating with a product containing 1000 g/kg methyl bromide, at the rate of 48 g/m³ at 21°C for at least 24 hours; or
 - iii) in the case of diagnostic samples, freezing to at least -20°C for at least 24 hours; and
 - b) produced, stored, handled and consigned in such a manner that would prevent infestation or destroy all life stages of fire ants; and
 - c) remain packed in the original sealed bag or container in which it was first commercially packed; or

- 5) in the case of hay and straw, be
 - a) treated by
 - i) fumigation with a product containing 1000 g/kg methyl bromide at a rate of 48 g/m³ at 21°C for at least 24 hours, and
 - ii) stored, handled and consigned after treatment so as to prevent infestation with fire ants, and
 - iii) Inspected and found free of fire ants, and
 - iv) dispatched within 28 days of treatment; or
 - b) processed by hammer milling where
 - i) the property has been inspected not less than seven days prior to consignment and found free of fire ant, and
 - ii) the material is
 - (A) passed through a mesh of not more than 50 mm in size; and
 - (B) passed over a mesh of not more than 3 mm in size to remove small particulates; and
 - (C) immediately bagged into vacuum sealed bags; and
 - (D) inspected at the rate of 1 in 50 bags to ensure they are properly sealed; or
- 6) in the case of turf, be
 - a) treated by cover spraying, at least 48 hours before lifting, with a solution containing 500 g/l of chlorpyrifos applied at the rate of 2 L/ha; and
 - b) despatched within 28 days of treatment; or
- 7) in the case of agricultural equipment and used packages, be
 - a) cleaned free of soil and organic matter by
 - i) brushing; or
 - ii) high pressure water; or
 - iii) steam; and
 - b) inspected and found free of soil, organic matter and fire ants.

Notes:

Section 38 of the Act provides that it is an offence for a person to cause, permit or assist any plant, plant product, plant vector, used equipment, used package, earth material or beehive to enter Victoria in contravention of an importation order under section 36. The maximum penalty of 60 penalty units applies in the case of a natural person, and 300 penalty units in the case of a body corporate.

Terms in this Order that are defined in the Act have that meaning.

Dated 26 March 2017

GABRIELLE VIVIAN-SMITH Chief Plant Health Officer

Plant Biosecurity Act 2010

ORDER PROHIBITING OR RESTRICTING THE ENTRY OR IMPORTATION INTO VICTORIA OF MATERIALS WHICH ARE HOSTS OF TOMATO POTATO PSYLLID AND ZEBRA CHIP

I, Gabrielle Vivian-Smith, as delegate of the Minister for Agriculture, being of the reasonable suspicion that the exotic pest tomato potato psyllid and the exotic disease zebra chip exist within Australia but outside Victoria, make the following Order:

1. Objective

The objective of this Order is to prohibit, restrict or impose conditions upon the entry or importation into Victoria of materials which are hosts of tomato potato psyllid and zebra chip.

2. Authorising provision

This Order is made under section 36(1) of the **Plant Biosecurity Act 2010** (the Act).

3. Commencement

This Order comes into force on the day of making.

4. Revocation

The Order made under section 36(1) of the **Plant Biosecurity Act 2010**, prohibiting or restricting the entry or importation of tomato potato psyllid host material into Victoria, and published in Government Gazette G8 on 23 February 2017 at pages 263–264 is **revoked**.

5. Definitions

In this Order -

'host material' means any host plant, and any agricultural equipment or packages used in the cultivation, processing, packaging or transport of any host plant.

'host plant' means any plant or plant product belonging to the family Amaranthaceae, Asclepiadaceae, Asteraceae, Brassicaceae, Chenopodiaceae, Convolvulaceae, Cupressaceae, Fabaceae, Lamiaceae (formerly Menthaceae), Malvaceae, Pinaceae, Plantaginaceae, Poaceae, Polygonaceae, Ranunculaceae, Rosaceae, Salicaceae, Solanaceae, Violaceae, Zygophyllaceae.

'tomato potato psyllid' means the pest Bactericera cockerelli (Sulc).

'zebra chip' means the bacterium Candidatus Liberibacter solanacearum.

6. Prohibitions, restrictions and conditions

The following prohibitions, restrictions and conditions are specified in relation to the entry or importation of host materials.

- (a) The entry or importation into Victoria of any host material is prohibited.
- (b) Sub-clause (a) does not apply if the host material
 - (i) was grown on, sourced from or last used on a property that is located in a State or Territory or part of a State or Territory for which an area freedom certificate, issued by an officer responsible for agriculture in the State or Territory where the host material was grown, sourced or last used, is currently in force certifying that the State or Territory or part of the State or Territory is known to be free of tomato potato psyllid and zebra chip; or
 - (ii) is accompanied by a plant health certificate, assurance certificate or plant health declaration, certifying or declaring that the material has been treated in a manner described in the Schedule to this Order; or
 - (iii) enters Victoria under and in accordance with a permit issued by an inspector and there is compliance with any conditions or requirements set out in the permit.

7. Verification of consignments

Host material imported into Victoria which is required by clause 6(b)(ii) to be accompanied by a certificate or declaration must be:

- (a) presented to an Inspector for inspection; or
- (b) presented for verification by a person accredited to do so by the Department of Economic Development, Jobs, Transport and Resources.

8. Expiry

546

This Order remains in force for a period of 12 months after the date of making.

Schedule

Host material must –

- (1) in the case of flowers, foliage (including herbs and fresh leafy vegetables) or fruit of plants belonging to the family *Convolvulaceae*, *Solanaceae* or *Lamiaceae* (formerly *Menthaceae*), be
 - (a) fumigated with methyl bromide at:
 - (i) $10^{\circ}\text{C} 10.9^{\circ}\text{C}$ @ 56 g/m³ for 2 hours; or
 - (ii) $11^{\circ}\text{C} 15.9^{\circ}\text{C}$ @ 48 g/m³ for 2 hours; or
 - (iii) $16^{\circ}\text{C} 20.9^{\circ}\text{C}$ @ 40 g/m³ for 2 hours; or
 - (iv) $21^{\circ}\text{C} 31.9^{\circ}\text{C}$ @ 32 g/m³ for 2 hours; and
 - (b) inspected and found free of
 - (i) tomato potato psyllid; and
 - (ii) symptoms of zebra chip; and
- (2) in the case of plants, flowers, foliage (including herbs and fresh leafy vegetables) or fruit of plants belonging to the family *Amaranthaceae*, *Asclepiadaceae*, *Asteraceae*, *Brassicaceae*, *Chenopodiaceae*, *Cupressaceae*, *Fabaceae*, *Malvaceae*, *Pinaceae*, *Poaceae*, *Polygonaceae*, *Ranunculaceae*, *Rosaceae*, *Salicaceae*, *Plantaginaceae*, *Violaceae* or *Zygophyllaceae* be
 - (a) fumigated with methyl bromide at:
 - (i) $10^{\circ}\text{C} 10.9^{\circ}\text{C}$ @ 56 g/m³ for 2 hours; or
 - (ii) $11^{\circ}\text{C} 15.9^{\circ}\text{C}$ @ 48 g/m³ for 2 hours; or
 - (iii) $16^{\circ}\text{C} 20.9^{\circ}\text{C}$ @ 40 g/m³ for 2 hours; or
 - (iv) $21^{\circ}\text{C} 31.9^{\circ}\text{C}$ @ 32 g/m³ for 2 hours; and
 - (b) inspected and found free of
 - (i) tomato potato psyllid; and
 - (ii) symptoms of zebra chip; and
- (3) in the case of agricultural equipment and used packages, be cleaned free of soil and organic matter by
 - (a) brushing; or
 - (b) high pressure water; or
 - (c) steam.

Notes:

Section 38 of the Act provides that it is an offence for a person to cause, permit or assist any plant, plant product, plant vector, used equipment, used package, earth material or beehive to enter Victoria in contravention of an importation order under section 36. The maximum penalty of 60 penalty units applies in the case of a natural person, and 300 penalty units in the case of a body corporate.

Terms in this Order that are defined in the Act have that meaning.

Dated 24 March 2017

Water Act 1989

CENTRAL GIPPSLAND REGION WATER CORPORATION SEWERAGE DISTRICT DETERMINATION 2017

I, Andrew Cooney, Executive Director, Policy, Governance and Legislation, Department of Environment, Land, Water and Planning, as delegate for the Minister administering the **Water Act** 1989, make the following determination:

1 Citation

This determination may be cited as the Central Gippsland Region Water Corporation Sewerage District Determination 2017.

2 Purpose

The purpose of this determination is to establish the extent of Central Gippsland Region Water Corporation's Sewerage District.

3 Authorising Provision

This determination is made in accordance with section 122GAB of the Water Act 1989.

4 Commencement

This determination comes into effect on the day it is published in the Victoria Government Gazette.

5 District Area

Pursuant to section 122GAB of the **Water Act 1989** the Central Gippsland Region Water Corporation Sewerage District Determination 2017 is the land delineated on the plans numbered:

LEGL./13-333	LEGL./13-335	LEGL./13-334	LEGL./13-403	LEGL./13-404
LEGL./13-405	LEGL./13-406	LEGL./13-407	LEGL./13-408	LEGL./13-409
LEGL./13-410	LEGL./13-411	LEGL./13-412	LEGL./13-413	LEGL./13-414
LEGL./13-415	LEGL./16-431	LEGL./13-417	LEGL./13-418	LEGL./13-419
LEGL./16-481	LEGL./16-486	LEGL./13-422	LEGL./13-423	LEGL./13-424

lodged in the Central Plan Office.

Dated 23 March 2017

ANDREW COONEY

Executive Director, Policy, Governance and Legislation

Water Act 1989

CENTRAL GIPPSLAND REGION WATER CORPORATION WATER DISTRICT DETERMINATION 2017

I, Andrew Cooney, Executive Director, Policy, Governance and Legislation, Department of Environment, Land, Water and Planning, as delegate for the Minister administering the **Water Act 1989**, make the following determination:

1 Citation

This determination may be cited as the Central Gippsland Region Water Corporation Water District Determination 2017.

2 Purpose

The purpose of this determination is to establish the extent of Central Gippsland Region Water Corporation's Water District.

3 Authorising Provision

This determination is made in accordance with section 122GAB of the Water Act 1989.

4 Commencement

This determination comes into effect on the day it is published in the Victoria Government Gazette.

5 District Area

Pursuant to section 122GAB of the **Water Act 1989** the Central Gippsland Region Water Corporation Water District Determination 2017 is the land delineated on the plans numbered:

LEGL./13-309	LEGL./13-324	LEGL./16-426	LEGL./16-427	LEGL./13-315
LEGL./16-428	LEGL./13-317	LEGL./13-316	LEGL./13-312	LEGL./13-313
LEGL./13-314	LEGL./13-325	LEGL./13-331	LEGL./13-332	LEGL./16-429
LEGL./13-319	LEGL./13-320	LEGL./13-326	LEGL./13-327	LEGL./13-322
LEGL./16-430	LEGL./13-328	LEGL./13-329	LEGL./13-330	

lodged in the Central Plan Office.

Dated 23 March 2017

ANDREW COONEY

Executive Director, Policy, Governance and Legislation

ORDERS IN COUNCIL

Administrative Arrangements Act 1983

ADMINISTRATIVE ARRANGEMENTS ORDER (NO. 224) 2017

The Governor in Council makes the following Order:

Dated 27 March 2017

Responsible Minister: THE HON DANIEL ANDREWS MP Premier

MONICA BIRD

Acting Clerk of the Executive Council

1. Title

This Order is called the Administrative Arrangements Order (No. 224) 2017.

2. Authorising provision

This Order is made under section 3 of the Administrative Arrangements Act 1983.

3. Commencement

This Order takes effect on 3 April 2017.

4. Definitions

In this Order –

'Body' means Minister, Department or officer;

'instrument' includes contract and agreement;

'New Body' means a Body or Bodies specified in Column 3 of an item in the Schedule;

'Old Body' means a Body specified in Column 1 of an item in the Schedule;

'Schedule' means the Schedule to this Order;

'transaction' includes -

- (a) agreement, bond, contract, deed or other consensual arrangement; and
- (b) action, appeal, arbitration, prosecution or other legal proceeding; and
- (c) assignment, charge, lease, mortgage, transfer or other dealing with property; and
- (d) loan, guarantee, indemnity or other dealing with money; and
- (e) approval, consent, delegation, direction, licence, order, permit, requirement or other authority; and
- (f) notice; and
- (g) any other act, entitlement or liability at law.

5. Construction of references

In respect of each item in the Schedule, a reference to an Old Body –

- (a) in a provision of an Act specified in Column 2 of an item in the Schedule; or
- (b) in a statutory instrument or other instrument made under a provision of an Act specified in Column 2 of an item in the Schedule; or
- (c) in respect of any other matter or thing done under a provision of an Act specified in Column 2 of an item in the Schedule; or
- (d) in an instrument specified in Column 2 of an item in the Schedule is taken to be a reference to the New Body.

6. Saving of existing transactions

If a transaction happened in relation to an Old Body before this Order takes effect in respect of that Old Body –

- (a) the transaction shall continue in the same way as it would have continued if this Order had not been made; and
- (b) the transaction may be given effect to, or enforced or completed, by or in relation to the New Body in the same way as it would have been given effect to, or enforced or completed, by or in relation to the Old Body if this Order had not been made.

7. Keeping financial accounts and reports

The Secretary, Department of Health and Human Services must ensure that financial accounts are kept and reports are provided to the Secretary, Department of Justice and Regulation for the purposes of the **Financial Management Act 1994** for the period commencing 1 July 2016 and ending on 31 March 2017 in respect of a function under an Act or Regulation specified in the Schedule that is transferred as if the function had not been transferred.

8. Providing financial accounts and reports

The Secretary, Department of Justice and Regulation, to whom a function is transferred must, if requested by the Secretary to the Department of Health and Human Services, who is an Old Body, provide that Old Body with any financial accounts and records or other information required to enable the Old Body to comply with clause 7.

SCHEDULE TO THE ADMINISTRATIVE ARRANGEMENTS ORDER (NO. 224) 2017

Item No.	Column 1 (Old Body)	Column 2 (Legislation or Instrument)	Column 3 (New Body)
1. Secretary, Department of Health and Human Services	 Children, Youth and Families Act 2005 Section 3, definition of youth justice officer Sections 15, 16A and 17, insofar as it relates to the functions and powers conferred on the Secretary, Department of Justice and Regulation under the Act 	Secretary, Department of Justice and Regulation	
		• Section 16B(1), first reference to 'Secretary' insofar as it relates to the functions and powers conferred on the Secretary, Department of Justice and Regulation under the Act	
		• Section 16B(2), insofar as it relates to a dealing with land by the Secretary, Department of Justice and Regulation	
		• Section 16B(3), first and third references to 'Secretary' insofar as it relates to a dealing with land by the Secretary, Department of Justice and Regulation or the duties of the Secretary, Department of Justice and Regulation	
		• Sections 16D(1), (2) and (3), insofar as it relates to a dealing with land by the Secretary, Department of Justice and Regulation	
2.	Secretary,	Children, Youth and Families Act 2005	Secretary,
	Department of Health and Human Services	• Section 16B(1), second reference to 'Secretary' insofar as it relates to a dealing with land by the Secretary, Department of Justice and Regulation or the duties of the Secretary, Department of Justice and Regulation	Department of Justice and Regulation; or Secretary, Department of Health and
	 Section 16B(3), second reference to 'Secretary' insofar as it relates to a dealing with land by the Secretary, Department of Justice and Regulation or the duties of the Secretary, Department of Justice and Regulation 	Human Services	
		Secretary, Department of Justice and Regulation or the duties of the Secretary, Department of	Trumai

Item No.	Column 1 (Old Body)	Column 2 (Legislation or Instrument)	Column 3 (New Body)
3.	'Secretary, Department of Health and Human Services'	 Children, Youth and Families Act 2005 Section 16B(2), insofar as it relates to the name in which any dealing with land by the Secretary, Department of Justice and Regulation is made Section 16C(1), insofar as it relates to the name under which the Secretary, Department of Justice and Regulation may be a committee of management Section 16C(2), insofar as it relates to the name in which any committee of management comprised of the Secretary, Department of Justice and Regulation is recorded Sections 16D(1) and (3), insofar as it relates to the name in which any acquisition or dealing with land by the Secretary, Department of Justice and Regulation is recorded 	'Secretary, Department of Justice and Regulation'
4.	'Secretary, Department of Health and Human Services'	 Children, Youth and Families Act 2005 Section 16B(3), insofar as it relates to the name in which land disposed of or dealt with by the Secretary, Department of Justice and Regulation is recorded Section 16D(2), first reference to 'Secretary to the Department of Human Services' insofar as it relates to the name in which land is recorded as being held 	'Secretary, Department of Justice and Regulation'; or 'Secretary, Department of Human Services'
5.	'Secretary, Department of Health and Human Services'	 Children, Youth and Families Act 2005 Section 16D(2), second reference to 'Secretary to the Department of Human Services' insofar as it relates to the name in which land disposed of or dealt with by the Secretary, Department of Justice and Regulation is recorded 	'Secretary, Department of Justice and Regulation'
6.	Secretary, Department of Health and Human Services	Children, Youth and Families Act 2005 • Sections 20B(1)(b) and (c)	Secretary, Department of Justice and Regulation
7.	Department of Health and Human Services	Children, Youth and Families Act 2005 • Sections 20B(1)(b) and (c)	Department of Justice and Regulation

Item No.	Column 1 (Old Body)	Column 2 (Legislation or Instrument)	Column 3 (New Body)
8.	Secretary, Department of Health and Human Services	 Children, Youth and Families Act 2005 Section 355, insofar as it relates to who may be ordered to prepare a pre-sentence report for a matter referred to the Secretary, Department of Health and Human Services under section 349 Section 358(a) Section 381, except subsection (4)(g) Sections 383, 384 and 385 Sections 389, 390, 391, 392, 394, 398, 399, 401, 402, 403, 404, 406, 407, 408, 409, 414, 416, 421 and 422 Section 430I, except subsection (4) Sections 442, 444, 453, 458, 464, 466, 467, 468, 469, 470, 471, 472, 473 and 479 	Secretary, Department of Justice and Regulation
9.	Department of Health and Human Services	Children, Youth and Families Act 2005 Section 479	Department of Justice and Regulation
10.	Secretary, Department of Health and Human Services	Children, Youth and Families Act 2005 • Section 480	Secretary, Department of Justice and Regulation
11.	Department of Health and Human Services	Children, Youth and Families Act 2005 Section 480	Department of Justice and Regulation
12.	Secretary, Department of Health and Human Services	Children, Youth and Families Act 2005 • Section 482	Secretary, Department of Justice and Regulation
13.	Department of Health and Human Services	 Children, Youth and Families Act 2005 Section 482A, definition of officer in charge Section 482B 	Department of Justice and Regulation
14.	Secretary, Department of Health and Human Services	Children, Youth and Families Act 2005 • Sections 483, 484, 485, 488, 488AD, 488D, 488J, 488K, 488L, 488M, 488N, 489, 492A and 501	Secretary, Department of Justice and Regulation

Item No.	Column 1 (Old Body)	Column 2 (Legislation or Instrument)	Column 3 (New Body)
15.	Department of Health and Human Services	 Children, Youth and Families Act 2005 Section 492A(1), paragraph (e) of the definition of <i>position</i> 	Department of Justice and Regulation
16.	Secretary, Department of Health and Human Services	Children, Youth and Families Act 2005 • Section 527(3)(d)	Secretary, Department of Justice and Regulation; or Secretary, Department of Health and Human Services; or both
17.	Secretary, Department of Health and Human Services	 Children, Youth and Families Act 2005 Section 503, insofar as it relates to the performance of the duties of the Secretary, Department of Justice and Regulation under this Act Sections 543 and 544 	Secretary, Department of Justice and Regulation
18.	Secretary, Department of Health and Human Services	Children, Youth and Families Act 2005 • Sections 550 and 552, except subsection 3(c)	Secretary, Department of Justice and Regulation; or Secretary, Department of Health and Human Services
19.	Secretary, Department of Health and Human Services	 Children, Youth and Families Act 2005 Sections 572 and 573 and 597(1)(b) Sections 597(3) and 597(4), insofar as it relates to a child referred in subsection (1)(b) 	Secretary, Department of Justice and Regulation
20.	Secretary, Department of Health and Human Services	 Children, Youth and Families Act 2005 Sections 600(1)(h) insofar as it relates to prescribing standards to be observed for the protection of persons placed in the care of the Secretary or under control or supervision of the Secretary Sections 600(1)(k) and (q) 	Secretary, Department of Justice and Regulation; or Secretary, Department of Health and Human Services
21.	Secretary, Department of Health and Human Services	Children, Youth and Families Act 2005 • Sections 600(1)(l), (m), (t) and (w)	Secretary, Department of Justice and Regulation

Item No.	Column 1 (Old Body)	Column 2 (Legislation or Instrument)	Column 3 (New Body)
22.	Secretary, Department of Health and Human Services	Children, Youth and Families Act 2005 • Schedule 2, clauses 3, 4, 5, 7, 9, 12, 15 and 16	Secretary, Department of Justice and Regulation
23.	Secretary, Department of Health and Human Services	Sentencing Act 1991 • Section 8A(4)(a)	Secretary, Department of Justice and Regulation
24.	Secretary, Department of Health and Human Services	 Crimes (Mental Impairment and Unfitness to be Tried) Act 1997 Section 47(1) insofar as it relates to sub-sections (ab)(i) and (b)(iii) Sections 47(3), (4) and (5) insofar as these subsections relate to a certificate issued by the Secretary of the Department of Justice and Regulation under section 47(1) 	Secretary, Department of Justice and Regulation
25.	Secretary, Department of Health and Human Services	 Criminal Procedure Act 2009 Section 3, paragraph (d) of the definition of in detention Section 3, paragraph (d) of the definition of responsible person Section 333(1)(c) 	Secretary, Department of Justice and Regulation
26.	Secretary, Department of Health and Human Services	Commission for Children and Young People Act 2012 Section 39(2)(b) insofar as it relates to youth justice services Sections 46, 48 and 49 insofar it relates to a report on youth justice services Sections 60 and 60A insofar as it relates to youth justice matters	Secretary, Department of Justice and Regulation
27.	Secretary, Department of Health and Human Services	Bail Act 1977 • Section 5A(1)(c)	Secretary, Department of Justice and Regulation
28.	Secretary, Department of Health and Human Services	Sex Offenders Registration Act 2004 • Section 3, definition of strict supervision	Secretary, Department of Justice and Regulation

Item No.	Column 1 (Old Body)	Column 2 (Legislation or Instrument)	Column 3 (New Body)
29.	Department of Health and Human Services	Sex Offenders Registration Act 2004 • Section 3, definition of strict supervision	Department of Justice and Regulation
30.	Secretary, Department of Health and Human Services	 Sex Offenders Registration Act 2004 Section 66M, except if the child is subject to a <i>child protection order</i> Sections 66R(3) and 4, except if the child is subject to a <i>child protection order</i> and is under 17 years of age 	Secretary, Department of Justice and Regulation
31.	Secretary, Department of Health and Human Services	Magistrates Court Act 1999 ■ Section 4Q	Secretary, Department of Justice and Regulation; or Secretary, Department of Health and Human Services; or both
32.	Secretary, Department of Health and Human Services	Magistrates Court Act 1999 • Section 79(1)(d)(iii) • Section 81(a)	Secretary, Department of Justice and Regulation
33.	Secretary, Department of Health and Human Services	Coroners Act 2008 • Section 3, paragraph (c) of the definition of person placed in custody or care	Secretary, Department of Justice and Regulation
34.	Secretary, Department of Health and Human Services	Mental Health Act 2014 ■ Section 269(a)(i)	Secretary, Department of Justice and Regulation
35.	Secretary, Department of Health and Human Services	Terrorism (Community Protection) Act 2003 ■ Sections 13D(7), 13E(8), 13F(8), 13I(8), 13N(6), 13N(8), 13O(5), 13O(8), 13WA(1), (3) and (9), 13ZM(3) and (4)	Secretary, Department of Justice and Regulation
36.	Department of Health and Human Services	Terrorism (Community Protection) Act 2003 • Section 13WA(9)	Department of Justice and Regulation

Item No.	Column 1 (Old Body)	Column 2 (Legislation or Instrument)	Column 3 (New Body)
37.	Department of Health and Human Services	Terrorism (Community Protection) Act 2003 • Section 13ZJ(4) and note to section 13ZJ(4)	Department of Justice and Regulation; or Department of Health and Human Services
38.	Secretary, Department of Health and Human Services	Crimes Act 1958 • Section 507(6)	Secretary, Department of Justice and Regulation
39.	Department of Health and Human Services	Independent Broad-based Anti-corruption Commission Act 2011 • Section 3, definition of detained person	Department of Justice and Regulation
40.	Department of Health and Human Services	Victorian Inspectorate Act 2011 ■ Section 3, definition of <i>detained person</i>	Department of Justice and Regulation
41.	Secretary, Department of Health and Human Services	Magistrates' Court Criminal Procedure Rules 2009 Form 21	Secretary, Department of Justice and Regulation
42.	Department of Health and Human Services	Children's Court Criminal Procedure Rules 2009 • Form 11	Department of Justice and Regulation
43.	Secretary, Department of Health and Human Services	Children's Court Criminal Procedure Rules 2009 Forms 11, 15, 16, 18 and 20	Secretary, Department of Justice and Regulation
44.	Secretary, Department of Health and Human Services	 Children Youth and Families Regulations 2007 Regulation 35 Forms 9 and 11 in Schedule 4 	Secretary, Department of Justice and Regulation
45.	Department of Health and Human Services	The Prohibited Weapons exemptions made under section 8B of the Control of Weapons Act 1990 and published in Victorian Government Gazette No. S16, Friday 27 January 2017	Department of Justice and Regulation

Note: The Administration of Acts – General Order may be located at the Department of Premier and Cabinet's website: www.dpc.vic.gov.au

Deakin University Act 2009

APPOINTMENT OF GOVERNOR IN COUNCIL MEMBER TO THE DEAKIN UNIVERSITY COUNCIL

Order in Council

The Governor in Council under section 12 and Clause 1 of Schedule 1 of the **Deakin University Act 2009** appoints Lynette Roberts as a Governor in Council member of the Deakin University Council from 1 April 2017 to 31 December 2017 (both dates inclusive).

The terms and conditions of the appointment are contained in the attached Schedule.

Dated 27 March 2017

Responsible Minister: THE HON GAYLE TIERNEY MP Minister for Training and Skills

MONICA BIRD Acting Clerk of the Executive Council

Deakin University Act 2009

APPOINTMENT OF GOVERNOR IN COUNCIL MEMBER TO THE DEAKIN UNIVERSITY COUNCIL

SCHEDULE TO THE ORDER IN COUNCIL

1. Appointment Arrangements

This appointment is part-time.

2. Period of Appointment

The period of appointment is from 1 April 2017 to 31 December 2017 (both dates inclusive).

3. Duties and responsibilities of the position

Pursuant to section 8 of the **Deakin University Act 2009** (Act), the Council is the governing body of the University and has the entire direction and superintendence of the University. Its primary responsibilities include appointing and monitoring the performance of the Vice-Chancellor, approving the mission and strategic direction, overseeing and reviewing management, overseeing and monitoring academic activities, and approving any significant commercial activities.

4. Termination Arrangements

Pursuant to section 12(5)(a) of the Act, a member of the Council appointed by the Governor in Council may, at any time, be removed by the Governor in Council.

5. Payment Provisions

Pursuant to section 16 of the Act, the Minister may fix the remuneration of a member.

6. Superannuation Obligations

Superannuation will be paid in accordance with the Commonwealth's **Superannuation Guarantee (Administration) Act 1992**.

7. Travel and Personal Expenses arrangements

All members of the Council are entitled to reimbursement of reasonable travelling and personal expenses.

8. Leave Arrangements

There are no leave provisions for this part-time statutory position.

9. Prior Service

The appointee is a new appointment to the Council.

Monash University Act 2009

APPOINTMENT OF GOVERNOR IN COUNCIL MEMBER TO THE MONASH UNIVERSITY COUNCIL

Order in Council

The Governor in Council under section 12 and clause 1 of Schedule 1 of the **Monash University Act 2009** appoints Yehudi Blacher as a Governor in Council member of the Monash University Council from 1 April 2017 to 31 December 2019 (both dates inclusive).

The terms and conditions of the appointment are contained in the attached Schedule.

Dated 27 March 2017

Responsible Minister: THE HON GAYLE TIERNEY MP Minister for Training and Skills

MONICA BIRD Acting Clerk of the Executive Council

Monash University Act 2009

APPOINTMENT OF GOVERNOR IN COUNCIL MEMBER TO THE MONASH UNIVERSITY COUNCIL

SCHEDULE TO THE ORDER IN COUNCIL

1. Appointment Arrangements

This appointment is part-time.

2. Period of Appointment

The period of appointment is from 1 April 2017 to 31 December 2019 (both dates inclusive).

3. Duties and responsibilities of the position

Pursuant to section 8 of the **Monash University Act 2009** (Act), the Council is the governing body of the University and has the entire direction and superintendence of the University. Its primary responsibilities include appointing and monitoring the performance of the Vice-Chancellor, approving the mission and strategic direction, overseeing and reviewing management, overseeing and monitoring academic activities, and approving any significant commercial activities.

4. Termination Arrangements

Pursuant to section 12(5)(a) of the Act, a member of the Council appointed by the Governor in Council may, at any time, be removed by the Governor in Council.

5. Payment Provisions

Pursuant to section 16 of the Act, the Minister may fix the remuneration of a member.

6. Superannuation Obligations

Superannuation will be paid in accordance with the Commonwealth's **Superannuation Guarantee (Administration) Act 1992**.

7. Travel and Personal Expenses arrangements

All members of the Council are entitled to reimbursement of reasonable travelling and personal expenses.

8. Leave Arrangements

There are no leave provisions for this part-time statutory position.

9. Prior Service

The appointee has previously served on the Monash University Council.

Victoria University Act 2010

APPOINTMENT OF GOVERNOR IN COUNCIL MEMBER TO THE VICTORIA UNIVERSITY COUNCIL

Order in Council

The Governor in Council under section 12 and Clause 1 of Schedule 1 of the Victoria University Act 2010 appoints Mark Toohey as a Governor in Council member of the Victoria University Council from 1 April 2017 to 31 December 2019 (both dates inclusive).

The terms and conditions of the appointment are contained in the attached Schedule.

Dated 27 March 2017

Responsible Minister: THE HON GAYLE TIERNEY MP Minister for Training and Skills

MONICA BIRD Acting Clerk of the Executive Council

Victoria University Act 2010

APPOINTMENT OF GOVERNOR IN COUNCIL MEMBER TO THE VICTORIA UNIVERSITY COUNCIL

SCHEDULE TO THE ORDER IN COUNCIL

1. Appointment Arrangements

This appointment is part-time.

2. Period of Appointment

The period of appointment is from 1 April 2017 to 31 December 2019 (both dates inclusive).

3. Duties and responsibilities of the position

Pursuant to section 8 of the **Victoria University Act 2010** (Act), the Council is the governing body of the University and has the entire direction and superintendence of the University. Its primary responsibilities include appointing and monitoring the performance of the Vice-Chancellor, approving the mission and strategic direction, overseeing and reviewing management, overseeing and monitoring academic activities, and approving any significant commercial activities.

4. Termination Arrangements

Pursuant to section 12(5)(a) of the Act, a member of the Council appointed by the Governor in Council may, at any time, be removed by the Governor in Council.

5. Payment Provisions

Pursuant to section 16 of the Act, the Minister may fix the remuneration of a member.

6. Superannuation Obligations

Superannuation will be paid in accordance with the Commonwealth's Superannuation Guarantee (Administration) Act 1992.

7. Travel and Personal Expenses arrangements

All members of the Council are entitled to reimbursement of reasonable travelling and personal expenses.

8. Leave Arrangements

There are no leave provisions for this part-time statutory position.

9. Prior Service

The appointee has served on the Victoria University Council since 21 October 2014.

Plant Biosecurity Act 2010

ORDER DECLARING CONTROL AREAS IN VICTORIA FOR THE CONTROL OF GRAPE PHYLLOXERA

Order in Council

The Governor in Council, under section 19(1) of the **Plant Biosecurity Act 2010**, makes the following Order –

1. Purpose

The purpose of this Order is to declare control areas in Victoria for the purposes of preventing the spread of the pest grape phylloxera from the control areas to other parts of Victoria.

2. Authorising provision

This Order is made under section 19(1) of the **Plant Biosecurity Act 2010**.

3. Commencement

This Order comes into operation on the day it is published in the Government Gazette.

4. Revocation

The Order made under section 19(1) of the **Plant Biosecurity Act 2010** on 12 April 2016, declaring areas in Victoria to be control areas for the purpose of preventing the spread of grape phylloxera, and published in Victoria Government Gazette G15 on 14 April 2016 at pages 732–737, is **revoked**.

5. Definitions

In this Order -

'grape phylloxera' means the pest Daktulosphaira vitifolii (Fitch);

'host material' means host plants; and earth material, package or used equipment associated with the cultivation, harvesting, handling, transport or processing of host plants;

'host plant' means plants and plant products of the genus *Vitis*, including potted vines, cuttings, rootlings, grapes, grape marc, grape must and germplasm.

6. Declaration of control areas for preventing the spread of grape phylloxera to other parts of Victoria

- The area described in the Schedule 1, known as the North East Phylloxera Infested Zone, is declared to be a control area for the purpose of preventing the spread of grape phylloxera to other parts of Victoria.
- (2) The area described in the Schedule 2, known as the Nagambie Phylloxera Infested Zone, is declared to be a control area for the purpose of preventing the spread of grape phylloxera to other parts of Victoria.
- (3) The area described in the Schedule 3, known as the Upton Phylloxera Infested Zone, is declared to be a control area for the purpose of preventing the spread of grape phylloxera to other parts of Victoria.
- (4) The area described in the Schedule 4, known as the Mooroopna Phylloxera Infested Zone, is declared to be a control area for the purpose of preventing the spread of grape phylloxera to other parts of Victoria.
- (5) The area described in the Schedule 5, known as the Maroondah Phylloxera Infested Zone, is declared to be a control area for the purpose of preventing the spread of grape phylloxera to other parts of Victoria.
- (6) The area described in the Schedule 6, known as the Whitebridge Phylloxera Infested Zone, is declared to be a control area for the purpose of preventing the spread of grape phylloxera to other parts of Victoria.

7. Prohibitions, restrictions and requirements to apply in a control area

- (1) For the purpose of preventing the spread of the pest grape phylloxera from a control area described in clause 6, the removal of any host material from a control area is prohibited.
- (2) Subclause (1) does not apply to a person who removes table grapes from a control area described in clause 6 that have been treated for the control of grape phylloxera in accordance with the Act.

Schedule 1 - North East Phylloxera Infested Zone

The area of land bounded by a line commencing at the intersection of the boundaries of the parishes of Dueran East, Toombullup and Whitfield South, then in a northerly direction along the western boundary of the parish of Whitfield South to the intersection of the boundaries of the parishes of Whitfield South, Toombullup and Toombullup North, then in a westerly, then northerly, then easterly direction along the southern, western and northern boundaries of the parish of Toombullup North to the intersection of the boundaries of the parishes of Toombullup North, Rothesay and Tatong, then in a generally northerly direction along the western boundaries of the parish of Tatong, Lurg, Winton, Mokoan, Boweya, Boomahnoomoonah and Bundalong to the intersection of the western boundary of the parish of Bundalong and the Murray River, then in a generally easterly direction along the Murray River to the intersection of the Murray River and the eastern boundary of the parish of Wodonga, then in a generally southerly direction along the eastern boundaries of the parishes of Wodonga, Baranduda, Yackandandah and Bruarong to the intersection of the boundaries of the parishes of Bruarong, Kergunyah and Dederang, then in a straight line in a southerly direction to the intersection of Lambert Lane and Mt Jack Track, then in a southerly direction along Mt Jack Track to the intersection of Mt Jack Track and Running Creek Road, then in a westerly direction along Running Creek Road to the intersection of Running Creek Road and Kancoona Gap Track, then in a southerly direction along Kancoona Gap Track to the intersection of Kancoona Gap Track and Link Road, then in a westerly direction along Link Road to the intersection of Link Road and Barker Road, then in a generally southerly direction along Barker Road to the intersection of Barker Road and Rolland Road, then in a straight line in a south easterly direction to the intersection of Kancoona South Road and Havilah Road, then in a south easterly direction along Havilah Road to the intersection of Havilah Road and Mt Porepunkah Road, then in a southerly direction along Mt Porepunkah Road to the intersection of Mt Porepunkah Road and Smart Creek-Tawonga Gap Track, then in a south easterly direction along Smart Creek-Tawonga Gap Track to the intersection of Smart Creek-Tawonga Gap Track and Tawonga Gap Track, then in a southerly direction along Tawonga Gap Track to the intersection of Tawonga Gap Track and Big Flat Track, then in a south easterly direction along Big Flat Track to the intersection of Big Flat Track and Dungey Track, then in a straight line in a southerly direction to the intersection of Razorback Walking Track and Razorback Track, then in a south westerly direction along Razorback Track to the intersection of Razorback Track and Bungalow Spur Walking Track, then in a straight line in a south westerly direction to the intersection of Cobbler Lake Track and Cobbler Lake Track and Abbeyards Road, then in a straight line in a north westerly direction to the intersection of the boundaries of the parishes of Matong North, Dandongadale and Winteriga, then in a generally westerly direction along the southern boundary of the parish of Winteriga to the intersection of the boundaries of the parishes of Winteriga, Matong North and Wabonga, then in a southern, then westerly direction along the eastern, then southern boundary of the parish of Wabonga to the intersection of the parishes of Wabonga, Whitfield South and Cambatong, then in a southerly direction along the western boundary of the parish of Cambatong to the intersection of the boundaries of the parishes of Cambatong, Dueran East and Merrijig, then in a westerly direction along the northern boundary of the parish of Merrijig to the intersection of the boundaries of the parishes of Merrijig. Dueran East and Gonzaga, then in a southerly, then westerly direction along the eastern then southern boundaries of the parish of Gonzaga to the intersection of the southern boundary of the parish of Gonzaga and Glenroy Road, then in a south westerly direction along Glenroy Road to the intersection of Glenroy Road and Mt Buller Road, then in a westerly direction along Mt Buller Road to the intersection of Mt Buller Road and Scullys Lane, then in a northerly direction along Scullys Lane to the intersection of Scullys Lane and Graves Road, then in a westerly direction along Graves Road to the intersection of Graves Road and Old Tolmie Road, then in a straight line in a north westerly direction to the intersection of Saligari Road and Barwite Road, then in a westerly direction along Barwite Road to the intersection of Barwite Road and Mansfield—Whitfield Road, then in a northerly, then north easterly direction along Mansfield—Whitfield Road to the intersection of the Mansfield—Whitfield Road and the southern boundary of the parish of Toombullup, then in an easterly direction along the southern boundary of the parish of Toombullup to the point of commencement.

Schedule 2 – Nagambie Phylloxera Infested Zone

The area of land bounded by a line commencing at the intersection of the boundaries of the parishes of Wirrate, Whroo and Bailieston, then in an easterly direction along the northern boundary of the parish of Bailieston to the intersection of the parishes of Bailieston, Murchison and Noorilim, then in an easterly, then north easterly direction along the northern boundary of the parish of Noorilim to the intersection of the boundary of the parish of Noorilim and Day Road, then in westerly direction along Day Road to the intersection of Day Road and Murchison-Goulburn Weir Road, then in a northerly direction along Murchison-Goulburn Weir Road to the intersection of Murchison-Goulburn Weir Road and Buffalo Swamp Road, then in a westerly direction along Buffalo Swamp Road to the intersection of Buffalo Swamp Road and Willow Road, then in a northerly direction along Willow Road to the intersection of Willow Road and Bendigo-Murchison Road, then in a south easterly direction along Bendigo-Murchison Road to the intersection of Bendigo-Murchison Road and Stewart Road, then in a northerly direction along Stewart Road to the intersection of Stewart Road and Chinamans Hill Road, then in an easterly direction along Chinamans Hill Road to the intersection of Chinamans Hill Road and Hammond Road, then in a north easterly direction along Hammond Road to the intersection of Hammond Road and McMillan Road, then in an easterly direction along McMillan Road to the intersection of McMillan Road and Murchison-Tatura Road, then in a southerly direction along Murchison-Tatura Road to the intersection of Murchison-Tatura Road and River Road, then in a north easterly direction along River Road to the intersection of River Road and Freestone Road, then in a straight line in a south easterly direction to the intersection of Cassidys Road and Duggans Road, then in a southerly direction along Duggans Road, which becomes Dargalong Road, to the intersection of Dargalong Road and the Goulburn Valley Freeway, then in a south westerly direction along the Goulburn Valley Freeway to the intersection of the Goulburn Valley Freeway and the northern boundary of the parish of Wahring, then in an easterly direction along the northern boundary of the parish of Wahring to the intersection of the boundary of the parishes of Wahring, Dargalong and Bunganail, then in a southerly direction along the eastern boundary of the parish of Wahring to the intersection of the boundaries of the parishes of Wahring, Bunganail, Monea North and Wormangal, then in a southerly then westerly direction along the eastern and southern boundaries of the parish of Wormangal to the intersection of the boundaries of the parishes of Wormangal, Avenel and Tabilk, then in a westerly direction along the southern boundary of the parish of Tabilk to the intersection of the boundary of the parish of Tabilk and the Tocumwal Railway Line, then in a southerly direction along the Tocumwal Railway Line to the intersection of the Tocumwal Railway Line and Aerodrome Road, then in a generally easterly direction along Aerodrome Road to the intersection of Aerodrome Road and Hughes Street, then in a south easterly direction along Hughes Street to the intersection of Hughes Street and Henry Street, then in a westerly direction along Henry Street to the intersection of Henry Street and Lambing Gully Road, then in a southerly direction along Lambing Gully Road to the intersection of Lambing Gully Road and the Hume Freeway, then in a south westerly direction along the Hume Freeway to the intersection of the Hume Freeway and the northern boundary of the Department of Defence Munitions Depot, then in a westerly direction along the northern boundary of the Department of Defence Munitions Depot to the intersection of northern boundary of the Department of Defence Munitions Depot and Seymour-Avenel Road, then in a southerly direction along Seymour-Avenel Road to the intersection of Seymour-Avenel

Road and O'Connors Road, then in a westerly direction along O'Connors Road to the intersection of O'Connors Road and the Tocumwal Railway Line, then in a north westerly direction along the Tocumwal Railway Line to the intersection of the Tocumwal Railway Line and the southern boundary of the parish of Avenel, then in a westerly direction along the southern boundary of the parish of Avenel to the intersection of the boundaries of the parishes of Avenel, Mangalore and Northwood, then in a generally southerly, then westerly, then northerly direction along the eastern, southern and western boundaries of the parish of Northwood to the intersection of the boundaries of the parishes of Northwood, Puckapunyal and Mitchell, then in a generally northerly direction along the western boundary of the parish of Mitchell to the intersection of the parishes of Mitchell, Wirrate and Bailieston, then in a northerly direction along the western boundary of the parish of Bailieston to the point of commencement.

Schedule 3 – Upton Phylloxera Infested Zone

The area commencing at grid reference 610200 (Longwood North topographic map, 7924-2-N, 2008), then in a straight line in a westerly direction to grid reference 570200, then in a straight line in a southerly direction to grid reference 570180, then in a straight line in a westerly direction to grid reference 520180, then in a straight line in a southerly direction to grid reference 520110 (Longwood South topographic map, 7924-2-S, 2008), then in a straight line in a south easterly direction to grid reference 530090, then in a straight line in a southerly direction to grid reference 530080, then in a straight line in an easterly direction to grid reference 610080, then in a northerly direction to the point of commencement.

Schedule 4 – Mooroopna Phylloxera Infested Zone

The area of land bounded by a line commencing at the point where the northern boundary of the Parish of Mooroopna joins with the western boundary of that parish; then easterly along the northern boundary of that parish to the junction with the Goulburn River, then generally southerly along the western bank of the Goulburn River to the junction of the Goulburn River with the southern boundary of the Parish of Toolamba, then westerly along the southern boundary of that parish to the western boundary of that parish; then northerly along the western boundary of that parish and the western boundary of the Parish of Mooroopna to the point of commencement.

Schedule 5 - Maroondah Phylloxera Infested Zone

The area of land bounded by a line commencing at the intersection of the Warburton Highway and the Maroondah Highway, then in a south westerly direction along the Maroondah Highway to the intersection of the Maroondah Highway and Plymouth Road, then in a westerly direction along Plymouth Road, which becomes Warranwood Road, to the intersection of Warranwood Road and Wonga Road, then in a north westerly direction along Wonga Road to the intersection of Wonga Road and Croydon Road, then in a north westerly direction along Croydon Road to the intersection of Croydon Road and Ringwood-Warrandyte Road, then in a northerly direction along Ringwood-Warrandyte Road to the intersection of Ringwood-Warrandyte Road and Brumbys Road, then in a north easterly direction along Brumbys Road to the point of termination, then in a straight line in an easterly direction to the intersection of Yarra Road and Holloway Road, then in an easterly direction along Holloway Road to the intersection of Holloway Road and Brushy Park Road, then in a northerly direction along Brushy Park Road to the intersection of Brushy Park Road and Black Springs Road, then in an easterly direction along Black Springs Road to the intersection of Black Springs Road and Stanley Street, then in a northerly direction along Stanley Street to the point of termination, then in a straight line in an easterly direction to the intersection of Edward Street and Switchback Road, then in an easterly direction along Switchback Road to the intersection of Switchback Road and Victoria Road, then in a northerly direction along Victoria Road to the intersection of Victoria Road and MacIntyre Road, then in a straight line in a westerly direction to the intersection of Wendy Way and Skyline Road, then in a northerly direction along Skyline Road to the intersection of Skyline Road and the western boundary of the Yarra Ranges Shire, then in a northerly direction along the boundary of the Yarra Ranges Shire to the intersection of the boundary of the Yarra Ranges Shire and Old Kinglake Road, then in an easterly direction along Old Kinglake Road to the intersection

of Old Kinglake Road and Steels Creek Road, then in a northerly direction along Steels Creek Road to the intersection of Steels Creek Road and Mt Slide Road, then in a generally northerly direction along Mt Slide Road to the intersection of Mt Slide Road and Healesville-Kinglake Road, then in a generally easterly, then southerly, direction along Healesville-Kinglake Road to the intersection of Healesville-Kinglake Road and the Maroondah Highway, then in an easterly direction along the Maroondah Highway to the intersection of the Maroondah Highway and Don Road, then in a south easterly direction along Don Road to the intersection of Don Road and Mt Riddell Road, then in a south westerly direction along Mt Riddell Road to the intersection of Mt Riddell Road and Airlie Road, then in a westerly direction along Airlie Road to the intersection of Airlie Road and Maroondah Highway, then in a south westerly direction along the Maroondah Highway to the intersection of the Maroondah Highway and Healesville-Koo wee rup Road, then in southerly direction along the Healesville–Koo wee rup Road to grid reference 700221 (Juliet South topographic map, 8022-4-S), then in a straight line in a south westerly direction to the Yarra River (grid reference 694217), then in a north westerly direction along the Yarra River to the intersection of the Yarra River and Woori Yallock Creek, then in a straight line in a southerly direction to the intersection of Yarraloch Way and Killara Road, then in a southerly direction along Killara Road to the intersection of Killara Road and the Warburton Rail Trail, then in a westerly direction along the Warburton Rail Trail to the intersection of the Warburton Rail Trail and the Warburton Highway, then in a north-westerly direction along Warburton Highway to the point of commencement.

Schedule 6 - Whitebridge Phylloxera Infested Zone

The area of land bounded by a line commencing at the intersection of Three Chain Road and Bolgers Lane, then in a southerly direction along Bolgers Lane to the intersection of Bolgers Lane and Rochford Road, then in an easterly direction along Rochford Road to the intersection of Rochford Road and Monument Creek Road, then in a southerly direction along Monument Creek Road to the intersection of Monument Creek Road and Ochiltrees Road, then in an easterly direction along Ochiltrees Road to the intersection of Ochiltrees Road and Lukes Road, then in a northerly direction along Lukes Road to the intersection of Lukes Road and Boundary Road, then in an easterly direction along Boundary Road to the intersection of Boundary Road and Parks Road, then in a northerly direction along Parks Road to the intersection of Parks Road and McMasters Lane, then in a north easterly direction along McMasters Lane to the intersection of McMasters Lane and Three Chain Road, then in a generally westerly direction along Three Chain Road to the point of commencement.

Note:

Section 20(1) of the Act provides an offence for a person who causes or permits the movement of any plant, plant product, used package, used equipment or earth material into or from a control area or within a control area or within a specified part of a control area contrary to any prohibition or restriction in an order declaring an area to be a control area if the person knows or may reasonably be expected to know that the place has been declared to be a control area, unless the person is authorised to do so under a permit issued by the Secretary. The maximum penalty for this offence is 60 penalty units in the case of an individual and 300 penalty units in the case of a body corporate.

Under section 20(2) of the Act, it is an offence for a person to transport, move or take any plant, plant product, used package, used equipment or earth material into or out of a control area, past a sign posted on or within sight of a public highway passing in or out of a control area contrary to a prohibition in an order if the sign indicates that the movement of those items into or out of the control area is prohibited. A penalty of 10 penalty units applies.

Section 20(3) of the Act provides that a person who contravenes any prohibition or restriction in an order declaring a place to be a control area, where that person is not liable for the offence in section 20(1) of the Act, is guilty of an offence and is liable to a penalty not exceeding 10 penalty units in the case of an individual and 60 penalty units in the case of a body corporate, unless the person is authorised to do so under a permit issued by the Secretary and complies with the conditions of that permit.

Dated 27 March 2017 Responsible Minister HON JAALA PULFORD MP Minister for Agriculture

MONICA BIRD Acting Clerk of the Executive Council

This page was left blank intentionally

PRICING FOR SPECIAL GAZETTE, PERIODICAL GAZETTE AND VICTORIAN LEGISLATION

Retail price varies according to the number of pages in each Victoria Government Special Gazette, Victoria Government Periodical Gazette and Victorian legislation. The table below sets out the prices that apply.

Price Code	No. of Pages (Including cover and blank pages)	Price*
A	1–16	\$4.00
В	17–32	\$6.00
С	33–48	\$8.20
D	49–96	\$12.90
Е	97–144	\$16.60
F	145–192	\$19.70
G	193–240	\$22.70
Н	241–288	\$24.10
I	289–352	\$27.20
J	353–416	\$31.70
K	417–480	\$36.20
L	481–544	\$42.20
M	545–608	\$48.25
N	609–672	\$53.35
О	673–736	\$60.30
P	737–820	\$66.45
#Q	821–886	\$72.25
#R	887–950	\$77.05
#S	951–1016	\$82.30
#T	1017–1080	\$87.40
#U	1081–1146	\$92.65
#V	1147–1210	\$98.10
#W	1211–1276	\$103.20
#X	1277–1340	\$108.80
#Y	1341–1406	\$113.70

Price Code	No. of Pages (Including cover and blank pages)	Price*
#Z	1407–1470	\$119.05
#ZA	1471–1536	\$124.70
#ZB	1537–1610	\$129.45
#ZC	1611–1666	\$134.90
#ZD	1667–1730	\$140.00
#ZE	1731–1796	\$145.65
#ZF	1797–1860	\$150.90
#ZG	1861–1926	\$155.85
#ZH	1927–1990	\$161.50
#ZI	1991–2056	\$166.60

^{*} All prices include GST

[#] Printed as two volumes

The Victoria Government Gazette is published by Blue Star Print with the authority of the Government Printer for the State of Victoria

© State of Victoria 2017

This publication is copyright. No part may be reproduced by any process except in accordance with the provisions of the Copyright Act.

Address all enquiries to the Government Printer for the State of Victoria
Level 2, 1 Macarthur Street
Melbourne 3002
Victoria Australia

How To Order					
Retail & Mail Sales	Victoria Government Gazette Ground Floor, Building 8, 658 Church Street, Richmond 3121				
	DX 106 Melbourne				
Telephone	(03) 8523 4601				
Fax	(03) 9600 0478				
email	gazette@bluestargroup.com.au				
	Retail & Mail Sales Telephone Fax				