

Victoria Government Gazette

By Authority of Victorian Government Printer

No. G 28 Thursday 13 July 2017

www.gazette.vic.gov.au

GENERAL

1490 Private Advertisements MST Lawyers Corporation Act 2001 Mahons with Yuncken & Yuncken 1490 Notice of Final Meeting Pearce Webster Dugdales 1491 (Members and Creditors) Mount Beauty Country Club Inc. Sharynn Moors Law 1491 (In Liquidation) 1487 Stidston Warren Lawyers 1491 Corporations Act 2001 Tragear & Harris Lawyers 1491 Notice of General Meeting of Members Wendy Sze Teng Ng and Peninsula Radio Cabs Equity Trustees Limited 1492 Co-operative Society Ltd 1487 Sales by the Sheriff **Dissolution of Partnership** 1487 Connie Araya 1492 Cor Mentes Partnership The Garden Collective Stephen Darmanin 1492 1487 1492 Silvana Iacobaccio Retirement of a Partner Paul James Lockhart 1493 LMBB Partnership 1487 1488 PRN Consulting Government and Outer Budget Sector 1494 Agencies Notices Estates of Deceased Persons Orders in Council 1528 1488 AUT Legal Services Pty Ltd Basile & Co. Pty Ltd 1488 Agriculture and Veterinary Chemicals (Control of Use) Birdsey, Dedman & Bartlett 1488 Crown Land (Reserves); Bediaga Xavier & Ramon 1488 Ellinghaus Weill 1488 Plant Biosecurity 1488 Elvin Lawyers 1538 Late Notices Equity Trustees Wealth Services Limited 1489 Architects Regulations -Garden & Green Lawyers 1489 Notice of Election of Architects for Nomination to the Board Harwood Andrews 1489 Ivan Martinovic 1489 Obtainables 1890 1489 Joliman Lawyers Kirby & Co. 1490 McCluskys Lawyers 1490 Mckean Park 1490

TABLE OF PROVISIONS

Advertisers Please Note

As from 13 July 2017 The last Special Gazette was No. 241 dated 11 July 2017. The last Periodical Gazette was No. 1 dated 17 May 2017.

How To Submit Copy

- See our webpage www.gazette.vic.gov.au
- or contact our office on 8523 4601 between 8.30 am and 5.30 pm Monday to Friday

1487

PRIVATE ADVERTISEMENTS

Corporations Act 2001

FORM 529 Subregulation 5.6.12(2) NOTICE OF FINAL MEETING (MEMBERS AND CREDITORS)

Mount Beauty Country Club Inc. (In Liquidation)

Registration Number: A0015637H

Notice is hereby given that a Final Meeting of the Members and Creditors of Mount Beauty Country Club Inc. will be held at Chamberlain's SBR, chartered accountants, Suite 103, First Floor, Wollundry Chambers, Johnston Street, Wagga Wagga, New South Wales 2650, on 9 August 2017 at 10.00 am.

AGENDA

1. Receive the Liquidator's account showing how the winding up has been conducted and the property of the Company has been disposed of and hearing the explanation which may be given by the Liquidator.

Dated 5 July 2017

CHRIS CHAMBERLAIN,

Liquidator

Corporations Act 2001 Subsection 509(2) NOTICE OF GENERAL MEETING OF MEMBERS

Co-operative Details

Co-operative: PENINSULA RADIO CABS CO-OPERATIVE SOCIETY LTD

Registration No: G0002134A

Appointed:	27 April 2017
------------	---------------

Meeting Details

Notice is given that a general meeting of the Co-operative will be held:

Location:	Members Voluntarys Pty Ltd,
	Suite 4, Level 1,
	10 Park Road, Cheltenham,
	Victoria 3192
Meeting Date:	16 August 2017

Meeting Time: 11.00 am

Agenda

The purpose of the meeting(s) is to receive an account showing how the winding up of the Co-operative has been conducted and showing how the property of the Co-operative has been disposed of, and

• to give any necessary explanation of the account received by the meeting.

Other agenda Items are:

1. Any other business.

Proxies

Members wishing to attend are advised proxies must be submitted to the liquidator by:

Date: 16 August 2017 – Time: 11.00 am.

Dated 5 July 2017

RICHARD JUDSON, Liquidator

DISSOLUTION OF PARTNERSHIP

Notice is hereby given that the partnership previously subsisting between Joseph Charles Sgroi, Andrew Walter Perry, Kieran Trevor Le Plastrier, Michael Andrew Bonning, Robert Mitchell and Zoe Wainer, carrying on the business of providing health consultancy services under the name 'Cor Mentes Partnership', has been dissolved by mutual consent with effect as and from midnight on 1 November 2016.

FLETCHER CLARENDON PTY LTD, Level 3, 1 Palmerston Crescent, South Melbourne, Victoria 3205.

DISSOLUTION OF PARTNERSHIP

In accordance with section 41 of the **Partnership Act 1958**, notice is hereby given that the partnership between Sarah Martinelli and Chris Saray, trading as The Garden Collective, is dissolved effective 27 April 2017, and that Chris Saray will now continue to operate the business as an individual.

RETIREMENT OF A PARTNER

Notice is hereby given that Bradley John Wilson, as trustee for the Bradley Wilson Trust and Spencer Bruce Wilson, as trustee for the Spencer Wilson Superannuation Fund, retired from the LMBB Partnership, ABN 40 716 229 976, with effect on and from 21 June 2017.

Notice is hereby given pursuant to section 41 of the **Partnership Act 1958**, that Ingrid Elizabeth Johnston ceased to be a partner in the partnership of PRN Consulting of Suite 5, 10 Station Road, Cheltenham, on 30 June 2017. PRIOR LAW, legal practitioners, 216 Charman Road, Cheltenham 3192.

MELISSA JANE PAUL, late of Warranvale Gardens, 314 Reynolds Road, Donvale, Victoria, pensioner, deceased.

Creditors, next-of-kin and others having claims in respect of the estate of the deceased, who died on 24 December 2016, are required by Australian Unity Trustees Limited, ACN 162 061 556, of Level 14, 114 Albert Road, South Melbourne, Victoria, the executor, to send particulars to it by 18 September 2017, after which date it may convey or distribute the assets, having regard only to the claims of which it then has notice.

AUT LEGAL SERVICES PTY LTD, 7/189 Flinders Lane, Melbourne, Victoria 3000.

Estate JOHN ROBERT DAWSON, late of Alcheringa-Pyramid Hill Residential Care, Durham Ox Road, Pyramid Hill, deceased.

Creditors, next-of-kin and others having claims in respect of the abovenamed deceased, who died on 11 April 2017, are required by the executors, Robyne Marie Dawson and Peter John Dawson, to send particulars of such claims to them, in care of the undermentioned solicitors, within two months from the date of publication of this notice, after which date they will distribute the assets, having regard only to the claims of which they then have notice.

Dated 5 July 2017

BASILE & CO. PTY LTD, legal practitioners, consultants and conveyancers (Vic. and NSW), 46 Wellington Street, Kerang, Victoria 3579. RB:GR:17287

Re: GLADYS OLIVE EDWARDS, late of 45 South Valley Road, Highton, Victoria, widow, deceased.

Creditors, next-of-kin and others having claims against the estate of the deceased, who died on 23 March 2017, are required by the

executors of the Will, Robyn Lesley Aydon Sellars and Andrew Roland Hill, to send particulars to them, care of Birdsey Dedman & Bartlett, of 166a Ryrie Street, Geelong, Victoria, solicitors, by 15 September 2017, after which date they may convey or distribute the assets, having regard only to the claims of which they then have notice.

BIRDSEY, DEDMAN & BARTLETT, legal practitioners, 166a Ryrie Street, Geelong 3220.

Re: CLEMENTE BRADFORD, deceased.

Creditors, next-of-kin and others having claims in respect of the estate of the deceased, late of 8 Russell Street, Werribee, Victoria, pensioner, who died on 12 January 2017, are required by the trustees, Clemente Hugo Bradford and Eduardo Ruben Bradford, to send particulars to the trustees, care of the lawyers named below, by 19 September 2017, after which date the trustees may convey or distribute the assets, having regard only to the claims of which the trustees have notice.

BEDIAGA XAVIER & RAMON, lawyers, Suite 16, 600 Lonsdale Street, Melbourne 3000.

MARGARET ELEANOR OSBORNE, in the Will called Margaret Eleanor Osborne-Taylor, late of Unit 2, 135 Cape Street, Heidelberg, Victoria, deceased.

Creditors, next-of-kin and others having claims in respect of the estate of the deceased, who died on 7 January 2017, are required by her administrators, Rebecca Margaret Codd and Katie Jane Becker, to send particulars to them, care of the undermentioned solicitors, by 8 September 2017, after which date the personal representatives may convey or distribute the assets, having regard only to the claims of which they then have notice.

ELLINGHAUS WEILL, solicitors, 79–81 Franklin Street, Melbourne, Victoria 3000, and at Level 1, 52 Mitchell Street, Bendigo, Victoria 3550.

Re: TREVOR CAMPBELL GILLINGHAM, 4/15 Cassels Road, Brunswick 3056, deceased.

Creditors, next-of-kin and others having claims in respect of the estate of the deceased, who died on 6 November 2016, are required by the applicant for Grant of Administration, Lisa Jean Kanasen, 3/21 Solly Avenue, Princes Hill 3054, to send particulars of their claims to her, care of the undermentioned solicitors, by 12 October 2017, after which date the executors may convey or distribute the assets, having regard only to the claims of which the executors have notice.

ELVIN LAWYERS, solicitors, 70 Sydney Road, Brunswick 3056, solicitors for the executor.

HILDA SHIRLEY PITTS, late of 23A Elizabeth Street, Oakleigh, Victoria, seamstress, deceased.

Creditors, next-of-kin and others having claims in respect of the estate of the deceased, who died on 23 February 2017, are required by the trustees, Equity Trustees Wealth Services Limited, ACN 006 132 332, and Bronwyn Howell, care of the address below, to send particulars to the trustees by 13 September 2017, after which date the trustees may convey or distribute the assets, having regard only to the claims of which the trustees then have notice.

EQUITY TRUSTEES WEALTH SERVICES LIMITED,

18 View Street, Bendigo, Victoria 3550.

THELMA ISOBEL MITCHELL, late of Kyabram, Victoria, deceased.

Creditors, next-of-kin and others having claims in respect of the estate of the deceased, who died on 25 January 2017, are required by Ivan Robert Mitchell and Garry Wayne Mitchell, the executors of the Will of the deceased, to send particulars of their claims to them, care of the undermentioned solicitor, within 60 days from the date of publication of this notice, after which date the executors may convey or distribute the assets, having regard only to the claims of which they then have notice.

GARDEN & GREEN LAWYERS, 4 McCallum Street, Swan Hill, Victoria 3585.

JANET MYRTLE EMMA JOHNSTON, late of 833 Barkly Street, Mount Pleasant, Victoria, home duties, deceased.

Creditors, next-of-kin and others having claims in respect of the estate of the deceased, who died on 29 November 2016, are required by Joan Christine Smith, in the Will called G 28 13 July 2017 1489

Joan Smith, the executor of the deceased's estate, to send particulars to her, care of the undermentioned lawyers, by 15 September 2017, after which date the executor may convey or distribute the assets, having regard only to the claims of which she then has notice.

HARWOOD ANDREWS, 101 Lydiard Street North, Ballarat 3353.

Re: LESLIE ROY STONEHAM, late of Templestowe Pioneers Village, 16 Herlihys Road, Templestowe, Victoria, retired, deceased.

Creditors, next-of-kin and others having claims in respect of the estate of the deceased, who died on 10 November 2016, are required by the personal representatives, Graeme Stoneham and Debra Ann Allen, both care of the address of the below mentioned legal practitioner, to send particulars to them or to the below mentioned legal practitioner by 13 September 2017, after which date the personal representatives may convey or distribute the assets, having regard only to the claims of which they then have notice.

IVAN MARTINOVIC, legal practitioner, 14 Princely Terrace, Templestowe 3106.

Re: Estate of WILLIAM JOHN RYAN.

Creditors, next-of-kin or others having claims in respect of the estate of WILLIAM JOHN RYAN, late of 9 Berry Way, Broadwood, in the State of Western Australia, and formerly of 95 Mudge Street, Sea Lake, in the State of Victoria, retired shearer, deceased, who died on 16 February 2017, are to send particulars of their claim to the executor, care of the undermentioned legal practitioners, by 21 September 2017, after which the executor will distribute the assets, having regard only to the claims of which he then has notice.

JOLIMAN LAWYERS, Beveridge Dome, 194–208 Beveridge Street, Swan Hill 3585.

Re: Estate of EDWARD ROBERT TAYLOR.

Creditors, next-of-kin or others having claims in respect of the estate of EDWARD ROBERT TAYLOR, late of Unit 1, 36 Palaroo Street, Swan Hill, in the State of Victoria, abbatoir worker, deceased, who died on 26 May 2017, are to send particulars of their claim to the executors, care of the undermentioned legal practitioners, by 20 September 2017, after which the executors will distribute the assets, having regard only to the claims of which they then have notice.

JOLIMAN LAWYERS, Beveridge Dome, 194–208 Beveridge Street, Swan Hill 3585.

MICHAEL LUCAS KOVACIC, late of 752 Parkside Lane, Lititz, Pennsylvania, United States of America, deceased.

Creditors, next-of-kin and others having claims in respect of the estate of the deceased, who died on 17 November 2016, are required by Danielle Julia Enright-Kovacic, the executor of the Will of the deceased, to send particulars of their claims to her, care of the undermentioned solicitor, by 23 September 2017, after which date she will convey or distribute the assets, having regard only to the claims of which she then has notice.

KIRBY & CO., Level 4, 488 Bourke Street, Melbourne 3000.

MONICA MARY DEMEO, late of 2437 Bridgewater–Raywood Road, Raywood, Victoria, retired, deceased.

Creditors, next-of-kin and others having claims in respect of the estate of the deceased, who died on 9 May 2017, are required by the executor to send particulars of their claims to the undermentioned lawyers by 11 September 2017, after which date the executor may convey or distribute the estate, having regard only to the claims of which he has notice.

McCLUSKYS LAWYERS, 111 Bay Street, Port Melbourne, Victoria 3207.

Re: VINCENT GERARD FRILAY, late of Ardmillan Place, 88 Holmes Road, Moonee Ponds, Victoria, deceased.

Creditors, next-of-kin and others having claims in respect of the estate of the deceased, who died on 20 December 2016, are required by the trustee, Beate Andrea McManus, care of Level 11, 575 Bourke Street, Melbourne, Victoria, to send particulars to the trustee, care of the undermentioned solicitors, by 29 September 2017, after which date the trustee may convey or distribute the assets, having regard only to the claims of which the trustee then has notice.

McKEAN PARK, lawyers, Level 11, 575 Bourke Street, Melbourne, Victoria 3000.

Re: PHYLLIS MAY GILBERT, deceased.

Creditors, next-of-kin and others having claims in respect of the estate of the deceased, who died on 8 April 2017, are required by the trustee, Bernice May Moritz, to send particulars to her solicitors at the address below by 12 September 2017, after which date the trustee may convey or distribute the assets, having regard only to the claims of which the trustee has notice.

MST LAWYERS,

315 Ferntree Gully Road, Mount Waverley 3149.

Re: Estate of LAURENCE MACKINLEY BELL, late of Strathdon Community Aged Care Facility, 17 Jolimont Road, Forest Hill, Victoria, retired, deceased.

Creditors, next-of-kin and others having claims in respect of the estate of the deceased, who died on 23 January 2017, are required by the trustees, Susan Joy Barclay and Robin Jean Bell, to send particulars to the trustees, care of the undermentioned solicitors, by 15 September 2017, after which date the trustees may convey or distribute the assets, having regard only to the claims of which the trustees then have notice.

MAHONS with Yuncken & Yuncken, solicitors, Level 1, 177 Surrey Road, Blackburn 3130. CD:HP:2170442

Re: JANET LILLIAN WALSH, late of 17 Dewrang Crescent, Blackburn, Victoria, retired, deceased.

Creditors, next-of-kin and others having claims in respect of the estate of the deceased, who died on 9 March 2017, are required by the trustees, Joan Margaret Stanford and Shirley Anne Stanford, to send particulars to the trustees, care of the undermentioned solicitors, by 13 September 2017, after which date the trustees may convey or distribute the assets, having regard only to the claims of which the trustees then have notice.

MAHONS with Yuncken & Yuncken, solicitors, Level 1, 177 Surrey Road, Blackburn 3130. LH:2170476

Re: GEOFFREY STUART DRUMMOND, deceased.

Creditors, next-of-kin and others having claims in respect of the estate of the deceased, who died on 25 December 2016, are required by the trustee, John Richard Drummond, to send particulars to him, care of the undermentioned solicitors, by 28 September 2017, after which date he may convey or distribute the assets, having regard only to the claims of which he then has notice.

PEARCE WEBSTER DUGDALES, lawyers, 4th Floor, 379 Collins Street, Melbourne 3000.

Re: IAN NORMAN NUNN, deceased.

Creditors, next-of-kin and others having claims in respect of the estate of the deceased, who died on 14 October 2016, are required by the trustees, Sarah Machen Hastie and Elizabeth Louise Jessup, to send particulars to them, care of the undermentioned solicitors, by 21 September 2017, after which date they may convey or distribute the assets, having regard only to the claims of which they then have notice.

PEARCE WEBSTER DUGDALES, lawyers, 4th Floor, 379 Collins Street, Melbourne 3000.

Re: VALMA FLORENCE SCHMIDT, deceased.

Creditors, next-of-kin and others having claims in respect of the estate of the deceased, who died on 19 December 2016, are required by the trustee, Andrew John Schmidt, to send particulars to him, care of the undermentioned solicitors, by 28 September 2017, after which date he may convey or distribute the assets, having regard only to the claims of which he then has notice.

PEARCE WEBSTER DUGDALES, lawyers, 4th Floor, 379 Collins Street, Melbourne 3000. ANTHONY ALEXANDER McGOWAN, late of Unit 3, 37 Donna Buang Street, Camberwell, Victoria.

Creditors, next-of-kin and others having claims in respect of the estate of the deceased, who died on 8 July 2016, are required by the trustee, care of Sharynn Moors Law, PO Box 448, Albert Park 3206, to send particulars to her by 6 September 2017, after which date the trustee may convey or distribute the assets, having regard only to the claims of which she then has notice.

Dated 6 July 2017

NELLY BANGE, late of 3905 Frankston Flinders Road, Shoreham, Victoria, deceased.

Creditors, next-of-kin and others having claims in respect of the estate of the deceased, who died on 19 March 2017, are required by the executors, John Gerald Bange and Ronald Anthony Bange, to send particulars to them, care of the undermentioned solicitors, by 9 September 2017, after which date the executors may convey or distribute the assets, having regard only to the claims of which they then have notice.

STIDSTON WARREN LAWYERS, Suite 1, 10 Blamey Place, Mornington 3931.

MONA FRANCES KALWIG, late of Opal By The Bay, 185 Racecourse Road, Mount Martha, Victoria, deceased.

Creditors, next-of-kin and others having claims in respect of the estate of the deceased, who died on 22 February 2017, are required by the executor, Jocelyn Anne Kalwig Kidd, to send particulars to her, care of the undermentioned solicitors, by 17 September 2017, after which date the executor may convey or distribute the assets, having regard only to the claims of which she then has notice.

STIDSTON WARREN LAWYERS, Suite 1, 10 Blamey Place, Mornington 3931.

Re: ANN AUDREY TROTT, late of 7 Civic Drive, Epping, Victoria 3076, deceased.

Creditors, next-of-kin and others having claims in respect of the estate of the deceased, who died 12 May 2017, are required by the executor, Gilroy John Trott, to send particulars to him, care of the undermentioned solicitors, by 15 September 2017, after which date the executor may convey and distribute the assets, having regard only to the claims of which he then has notice.

TRAGEAR & HARRIS LAWYERS, 1/23 Melrose Street, Sandringham 3191.

ADRIAN XAVIER CLEEVE, late of Level 11, 171 Latrobe Street, Melbourne, Victoria, deceased.

Creditors, next-of-kin and others having claims in respect of the estate of the deceased, who died on 8 November 2016, are required by the joint administrators, Wendy Sze Teng Ng and Equity Trustees Limited, of Level 2, 575 Bourke Street, Melbourne, Victoria, to send particulars to them by the date 13 September 2017, after which date the administrators may convey or distribute the assets, having regard only to the claims of which the administrators then have notice.

ADVERTISEMENT OF AUCTION BY THE SHERIFF

On Thursday 17 August 2017 at 1.30 pm in the afternoon, at Level 6, 446 Collins Street, Melbourne (unless process be stayed or satisfied).

All the estate and interest (if any) of Connie Araya of 9 Fisher Grove, Tullamarine, joint proprietor with Rodrigo Antonio Araya, of an estate in fee simple in the land described on Certificate of Title Volume 08862 Folio 113, upon which is erected a house and known as 9 Fisher Grove, Tullamarine, will be auctioned by the Sheriff.

Registered Mortgage (Dealing Number AL587362U) affects the said estate and interest. The Sheriff is unable to provide access to this property.

Terms: 10% deposit on the fall of the hammer. Balance within 14 days unless as stated in particulars of sale in contract of sale. Payment is by cheque only.

Please visit Sheriff's Office Real Estate Section website at www.justice.vic.gov.au/ sheriffrealestate for an information sheet on Sheriff's Auctions, a contract of sale and any other enquiries.

SHERIFF

ADVERTISEMENT OF AUCTION BY THE SHERIFF

On Thursday 17 August 2017 at 1.30 pm in the afternoon, at Level 6, 446 Collins Street, Melbourne (unless process be stayed or satisfied).

All the estate and interest (if any) of Stephen Darmanin of 405 Taylors Road, Kings Park, sole proprietor of an estate in fee simple in the land described on Certificate of Title Volume 10819 Folio 362, upon which is erected a house and known as 405 Taylors Road, Kings Park, will be auctioned by the Sheriff.

Registered Caveat (Dealing Number AM910600A) and Covenant R612506D affect the said estate and interest. The Sheriff is unable to provide access to this property.

Terms: 10% deposit on the fall of the hammer. Balance within 14 days unless as stated in particulars of sale in contract of sale. Payment is by cheque only.

Please visit Sheriff's Office Real Estate Section website at www.justice.vic.gov.au/ sheriffrealestate for an information sheet on Sheriff's Auctions, a contract of sale and any other enquiries.

SHERIFF

ADVERTISEMENT OF AUCTION BY THE SHERIFF

On Thursday 17 August 2017 at 1.30 pm in the afternoon, at Level 6, 446 Collins Street, Melbourne (unless process be stayed or satisfied).

All the estate and interest (if any) of Silvana Iacobaccio of 9 King Street, Templestowe, sole proprietor of an estate in fee simple in the land described on Certificate of Title Volume 11402 Folio 660, upon which is erected a unit and known as Unit 108, 10 Pottery Court, Brunswick, will be auctioned by the Sheriff.

Registered Mortgage (Dealing Number AK223129T), Notice Section 16(2) **Historic Buildings Act 1981** Register No. 703 R281180X, Agreement Section 173 **Planning and Environment Act 1987** AC514691P, Agreement Section 173 **Planning and Environment Act 1987** AK092274J, Owners Corporation 1 Plan No. PS631815H and Owners Corporation 4 Plan No. PS631815H affect the said estate and interest. The Sheriff is unable to provide access to this property.

1493

Terms: 10% deposit on the fall of the hammer. Balance within 14 days unless as stated in particulars of sale in contract of sale. Payment is by cheque only.

This property is subject to GST.

Please visit Sheriff's Office Real Estate Section website at www.justice.vic.gov.au/ sheriffrealestate for an information sheet on Sheriff's Auctions, a contract of sale and any other enquiries.

SHERIFF

ADVERTISEMENT OF AUCTION BY THE SHERIFF

On Thursday 17 August 2017 at 1.30 pm in the afternoon, at Level 6, 446 Collins Street, Melbourne (unless process be stayed or satisfied).

All the estate and interest (if any) of Paul James Lockhart of 3 Barry Court, Wonga Park, sole proprietor of an estate in fee simple in the land described on Certificate of Title Volume 10179 Folio 736, upon which is erected a residential house and known as 3 Barry Court, Wonga Park, will be auctioned by the Sheriff.

Registered Mortgage (Dealing Number AH793610M) and Registered Caveat (Dealing Number AN043972J) affect the said estate and interest. The Sheriff is unable to provide access to this property.

Terms: 10% deposit on the fall of the hammer. Balance within 14 days unless as stated in particulars of sale in contract of sale. Payment is by cheque only.

Please visit Sheriff's Office Real Estate Section website at www.justice.vic.gov.au/ sheriffrealestate for an information sheet on Sheriff's Auctions, a contract of sale and any other enquiries.

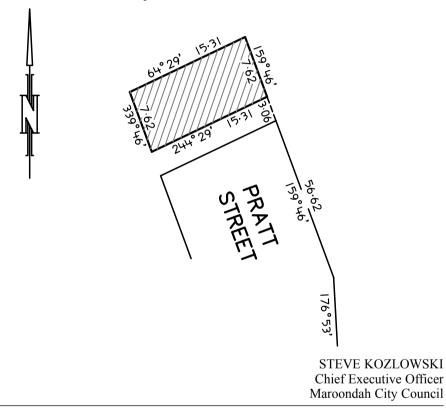
SHERIFF

GOVERNMENT AND OUTER BUDGET SECTOR AGENCIES NOTICES

MAROONDAH CITY COUNCIL

Road Discontinuance

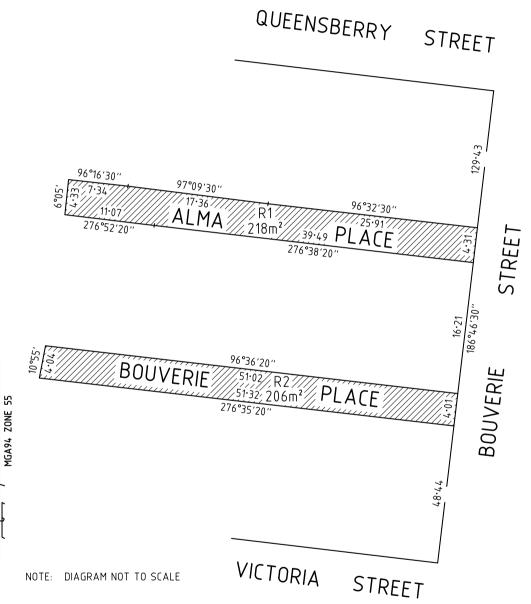
At its meeting on 28 June 2017 and acting under Clause 3 of Schedule 10 to the Local Government Act 1989, Maroondah City Council resolved to discontinue and sell part of the road known as Pratt Street, Ringwood, being part of the land contained in Certificate of Title Volume 8562 Folio 570 and shown hatched on the plan below.

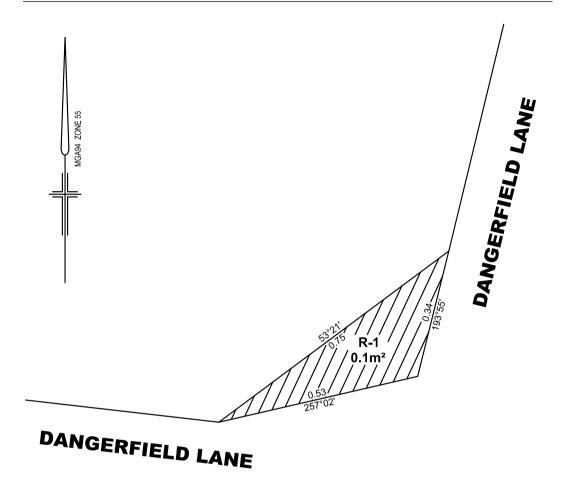


MELBOURNE CITY COUNCIL

Public Highway Declaration

Pursuant to section 204(1) of the Local Government Act 1989 (Act), the Melbourne City Council declare the roads shown hatched on the plans hereunder as public highways for the purposes of the Act.





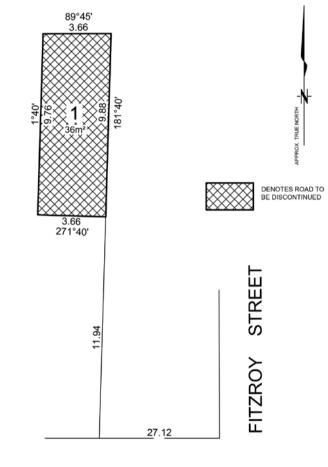
1497



ROAD DISCONTINUANCE

At its meeting on 7 March 2017 and acting under Clause 3 of Schedule 10 to the Local Government Act 1989, Yarra City Council resolved to discontinue and sell the part of the road at the rear of 203–205 Fitzroy Street, Fitzroy, being part of the land contained in Memorial Book R No. 242 and shown cross-hatched on the plan below (Road).

The Road is to be sold subject to any right, power or interest held by City West Water in connection with any sewers, drains or pipes under the control of that authority in the Road.



LITTLE HANOVER STREET

VIJAYA VAIDYANATH Chief Executive Officer Yarra City Council



ADOPTION OF AMENDMENTS TO THE BANYULE ROAD MANAGEMENT PLAN AND REGISTER OF PUBLIC ROADS

Notice is hereby given that on 26 June 2017, Banyule City Council has adopted amendments to its Road Management Plan and Road Register. The Road Management Plan has been drafted in accordance with the requirements of Division 5, and as required by section 55 of the **Road Management Act 2004**.

The Road Management Plan, the Road Register and any incorporated documents may be inspected by visiting Council's Service Centres at Level 3, 1 Flintoff Street, Greensborough (inside WaterMarc), and 275 Upper Heidelberg Road, Ivanhoe, or from Council's website at www.banyule.vic.gov.au



In accordance with section 54(5) of the **Road Management Act 2004**, Bayside City Council have undertaken a review of its Road Management Plan. No significant improvements or omissions to the plan content were identified in the review other than some administrative updates. Version 5.0 of the Bayside Road Management Plan was adopted by Council on 27 June 2017.

A copy of Council's amended Road Management Plan can be inspected at Council's Offices located at Bayside City Council, 76 Royal Avenue, Sandringham, Victoria 3191, during normal business hours, or by visiting https:// www.bayside.vic.gov.au/plans-and-strategies

> ADRIAN ROBB Chief Executive Officer



Road Management Act 2004

REVIEW OF ROAD MANAGEMENT PLAN

In accordance with section 54(5) of the **Road Management Act 2004**, Hume City Council gives notice that it has conducted a review of its Road Management Plan 2013 and prepared the draft Road Management Plan 2017. The purpose of the review, consistent with the role, functions and responsibilities of Council as a road authority under the Act, is to ensure that the standards in relation to, and the priorities to be given to, the inspection, maintenance and repair of the roads and the classes of road to which the Council's Road Management Plan applies are safe, efficient and appropriate for use by the community served by Council.

The review will apply to all of the roads and classes of roads to which the Road Management Plan applies.

A copy of the Council's current Road Management Plan 2013, the Council report that outlines the review of the Road Management Plan and draft Road Management Plan 2017 may be inspected at the Council's Municipal Offices at Broadmeadows – 1079 Pascoe Vale Road; Sunbury – 40 Macedon Street; or Craigieburn – 75–95 Central Park Avenue; or accessed online by visiting the Council website, www.hume.vic. gov.au

Any persons may make a submission on the proposed review to Council by 18 August 2017.

A person who has made a submission and requested that they be heard in support of their submission, is entitled to appear in person or by a person acting on their behalf before a meeting of Council, with the day, time and place to be advised.

Any enquiries about the proposed review can be directed to Geoff Bird, Coordinator, Technical Services, on 9205 2200 or by email at geoffb@hume.vic.gov.au

> DOMENIC ISOLA Chief Executive Officer Hume City Council



South Gippsland Shire Council ADOPTION OF AMENDED ROAD MANAGEMENT PLAN

The South Gippsland Shire Council has conducted a review of its Road Management Plan in accordance with section 8 of the Road Management (General) Regulations 2016 and section 125(1) of the Local Government Act 1989.

Council, at its 28 June 2017 meeting, resolved, pursuant to sections 54 and 55 of the **Road Management Act 2004**, to adopt the 2017 Road Management Plan.

The Road Management Plan 2017 and the associated Referral/Incorporated Documents and Revisions Report are available online at Council's website: http://www.southgippsland.vic.gov.au

TIM TAMLIN Chief Executive Officer South Gippsland Shire Council



NOTICE OF AMENDMENT

Road Management Act 2004 Notice of Amendments to Road Management Plan

Wodonga Council, at its ordinary meeting 26 June 2017, resolved to exhibit the proposed Road Management Plan 2017 and seek submissions from the public, in accordance with the **Road Management Act 2004** and the Road Management (General) Regulations 2016.

The Road Management Plan has been amended and includes a number of minor changes that are detailed in Attachment 4 of the proposed plan.

Any person who is aggrieved by the proposed Road Management Plan 2017 may make a submission within 28 days from the publication of this notice. Submissions (including submitters' names and addresses) may be made available at the Council meeting at which the above proposal will be considered.

Written submissions should be addressed to the Chief Executive Officer, and can be hand-delivered to the Council Offices at 104 Hovell Street, Wodonga, or posted to Wodonga Council, PO Box 923, Wodonga, Victoria 3689.

A copy of the Council's Road Management Plan 2017 and associated registers can be inspected at 104 Hovell Street, Wodonga, or online at wodonga.vic.gov.au. Enquiries about the Road Management Plan should be directed to the Manager Infrastructure and Works on (02) 6022 9300.

> PATIENCE HARRINGTON Chief Executive Officer

YARRA CITY COUNCIL

Adoption of Amended Road Management Plan (2017–2021)

Yarra City Council gives notice that it adopted an amended Road Management Plan on 4 July 2017. A copy of the Road Management Plan including any incorporated documents may be inspected or obtained at the Richmond Town Hall at 333 Bridge Road, Richmond, or by visiting Council's website.

Further information is available from Council's Asset Coordinator on 9205 5555.



DESEXING OF CATS

Notice is hereby given at its ordinary meeting held on 26 June 2017, Melton City Council resolved the following:

That Council in accordance with section 10A(1) of the **Domestic Animals Act 1994** (the Act) will not register or renew the registration of any cat unless it has been de-sexed except for the following:

- (a) A cat that was registered prior to 11 December 2011 and has continued to be registered with this Council; or
- (b) A cat that is owned by a person or body that conducts a Registered Domestic Animal Business, under which cats are bred and the cat is used for breeding purposes in connection with the business; or
- (c) A cat that is owned by a person who is a current member of an Applicable Organisation, and the cat is registered with that organisation; or
- (d) A cat that is the subject of written veterinary advice, which states that the health of the cat is liable to be significantly prejudiced if it is de-sexed.

KELVIN TORI Chief Executive Officer

Planning and Environment Act 1987 GLEN EIRA PLANNING SCHEME

Notice of the Preparation of an Amendment Amendment C149

Amendment C149

The Glen Eira City Council has prepared Amendment C149 to the Glen Eira Planning Scheme.

The Amendment applies to land affected by the Heritage Overlay.

The Amendment proposes to:

• amend Clause 21.10 of the Municipal Strategic Statement – Heritage;

- replace Clause 22.01 of the Glen Eira Planning Scheme – the Glen Eira Heritage Policy;
- insert the 'Glen Eira Review of Existing Heritage Precincts 2017' as a reference document in the Glen Eira Planning Scheme, noted at Clause 21.10 and 22.01; and
- amend the Heritage Overlay Schedule at Clause 43.01 to rectify minor anomalies relating to property address information.

You may inspect the Amendment, any documents that support the Amendment and the explanatory report about the Amendment, free of charge, at the following locations: during office hours, at the office of the planning authority, Glen Eira City Council, corner Glen Eira and Hawthorn Roads, Caulfield; Glen Eira Council website at www.gleneira.vic.gov.au/heritagepolicy; and at the Department of Environment, Land, Water and Planning website, www.delwp.vic.gov.au/ public-inspection

Any person who may be affected by the Amendment may make a submission to the planning authority about the Amendment. Submissions must be made in writing giving the submitter's name and contact address, clearly stating the grounds on which the Amendment is supported or opposed and indicating what changes (if any) the submitter wishes to make.

Name and contact details of submitters are required for Council to consider submissions and to notify such persons of the opportunity to attend Council meetings and any public hearing held to consider submissions. The closing date for submissions is 14 August 2017. A submission must be sent to: www.gleneira.vic.gov.au/ heritagepolicy; or City Futures Department, Glen Eira City Council, PO Box 42, Caulfield South, Victoria 3162.

The planning authority must make a copy of every submission available at its office for any person to inspect, free of charge, for two months after the Amendment comes into operation or lapses.

> AIDAN MULLEN Manager City Futures

Planning and Environment Act 1987

GREATER GEELONG PLANNING SCHEME

Notice of Preparation of Amendment

Amendment C353

The City of Greater Geelong Council has prepared Amendment C353 to the Greater Geelong Planning Scheme. The land affected by the Amendment is Beckley Park, 40 Broderick Road, Corio.

The Amendment proposes to change the Special Use Zone Schedule 4 to enable a permit to be sought for major promotional signs at Beckley Park.

You may inspect the Amendment, any documents that support the Amendment and the explanatory report about the Amendment, free of charge, at the following locations: during office hours, at Greater Geelong City Council, Brougham Street Customer Service Centre, Ground Floor, 100 Brougham Street, Geelong – 8.00 am to 5.00 pm weekdays; 'Amendments' section of the City's website, www.geelongaustralia.com.au/amendments; and at the Department of Environment, Land, Water and Planning website, www.delwp.vic. gov.au/public-inspection

Any person who may be affected by the Amendment may make a submission to the planning authority. Submissions must be made in writing giving the submitter's name and contact address, clearly stating the grounds on which the Amendment is supported or opposed and indicating what changes (if any) the submitter wishes to make.

Name and contact details of submitters are required for Council to consider submissions and to notify such persons of the opportunity to attend Council meetings and any public hearing held to consider submissions. In accordance with the **Planning and Environment Act 1987**, Council must make available for inspection a copy of any submissions made.

The planning authority must make a copy of every submission available at its office for any person to inspect, free of charge, for two months after the Amendment comes into operation or lapses.

The closing date for submissions is Monday 14 August 2017.

Submissions must be in writing and sent to: The Coordinator, Strategic Implementation Unit, City of Greater Geelong, PO Box 104, Geelong, Victoria 3220; or by email to strategicplanning@ geelongcity.vic.gov.au; or lodged online at www.geelongaustralia.com.au/amendments

For further information call the Strategic Implementation Unit on 5272 4820.

PETER SMITH Coordinator Strategic Implementation

Planning and Environment Act 1987

WODONGA PLANNING SCHEME

Notice of the Preparation of an Amendment

Amendment C125

The Wodonga City Council has prepared Amendment C125 to the Wodonga Planning Scheme. The Amendment applies to all land in the municipality.

The following land is affected by the introduction of the Environmental Significance Overlay Schedule 6:

Lot Description	Address
Lot 1, 2 and 3 TP879452	76 Bonegilla Road, Ebden
Lot 1 PS420769, Lot 1 TP829677, Lot 2 TP829677	70 Bonegilla Road, Ebden
Lot 38 LP4456	52 Old Weir Road, Bonegilla
Lot 1 TP862183, Lot 1 TP880522	50 Old Weir Road, Bonegilla
Crown Allotment 12D, Parish of Bonegilla (Crown Land)	Bonegilla Road, Bonegilla
Lot 121 PS417818	Bonegilla Road, Bonegilla
Crown Allotment 2001, Parish of Bonegilla	82 Bonegilla Road, Bonegilla
RES1 PS417818W (Reserve)	Bonegilla Road, Bonegilla
Lot 1 and 2 TP78492	166 Bonegilla Road, Bonegilla
Crown Allotment 70A and 11E, Parish of Bonegilla	Reserve, Bonegilla Road, Bonegilla
Lot 1, 2, 4 and 5 TP879177	104 Old Weir Road, Bonegilla
Lot 3 TP879177	88 Old Weir Road, Bonegilla
Lot 2 PS714945	25 Rapseys Road, Bonegilla
Lot 1 LP201297	51 Old Weir Road, Bonegilla
Crown Allotments 2036, 10G, 10H, 10J, 10K 10L,10M,10P, 10Q, 10T, 11D, Parish of Bonegilla	Bonegilla Road, Bonegilla
Lot 2 LP201297	274 Bonegilla Road, Bonegilla
Part Lot 26 LP4456	40 Old Weir Road, Bonegilla
Part Crown Allotment 15 Section 5, Parish of Bonegilla	2 Rapseys Road, Bonegilla
Crown Allotment 10B and 10F, Parish of Bonegilla	Bonegilla Road, Bonegilla
Lot 1 TP879464	400 Bonegilla Road, Bonegilla

Lot Description	Address
Crown Allotment 10N, Parish of Bonegilla	2A Rapseys Road, Bonegilla
Part Crown Allotment 10, Parish of Bonegilla	6 Church Lane, Bonegilla
Crown Allotment 10S, Parish of Bonegilla (Crown Land)	Reserve, Church Lane, Bonegilla
Lot 1 TP198772	Bonegilla Road, Bonegilla
RES 1 PS616980	Murray Valley Highway, Ebden
Crown Allotment 77A, Parish of Bonegilla and Lot 7 TP881823	2932 Murray Valley Highway, Ebden
Lot 7 PS417816	2937 Murray Valley Highway, Ebden
Lot 8 PS417816	2935 Murray Valley Highway, Ebden
Lot 9 PS417816	2885 Murray Valley Highway, Ebden
Lot 10 PS417816	2883 Murray Valley Highway, Ebden
Lot 11 PS417816	2833 Murray Valley Highway, Ebden
Lot 12 PS417816	2831 Murray Valley Highway, Ebden
Lot 1 TP880789 (two parts)	Murray Valley Highway, Ebden
Crown Allotment 10A Section 13 and Crown Allotment 11B Section 14, Parish of Beethang	Egan Lane, Bonegilla
Part Crown Allotment 1, Section 1, Parish of Beethang, Part Crown Allotment 1, Section 1, Parish of Beethang	2870 Murray Valley Highway, Ebden
Lot 1 TP513307	Murray Valley Highway, Ebden
Lot 1 TP920925	Murray Valley Highway, Ebden
Lot 4 PS340796, Lot 1 TP335787, Lot 1 TP320550	2767 Murray Valley Highway, Ebden
PC356597	2805 Murray Valley Highway, Ebden
Part Crown Allotment 34B, Parish of Bonegilla	1370 Mahers Road, Bonegilla
Part Lot 1 PS530629	3297 Murray Valley Highway, Bonegilla
Lot 2 PS417816	3071 Murray Valley Highway, Ebden
Lot 3 PS417816	3069 Murray Valley Highway, Ebden
Crown Allotment 34C, Parish of Bonegilla Lot 1 TP80195	Murray Valley Highway, Ebden
Lot B PS714953	3161 Murray Valley Highway, Ebden
Lot 5 PS417816	2983 Murray Valley Highway, Ebden

Lot Description	Address
Lot 4 PS417816	2985 Murray Valley Highway, Ebden
Lot 6 PS417816	2967 Murray Valley Highway, Ebden
Lot 150 PS423616	25 Egan Lane, Bonegilla
Lot 151 PS423616	27 Egan Lane, Bonegilla
Lot 1 PS424742	1312 Mahers Road, Bonegilla
Crown Allotment 82A1, Bonegilla	3015 Murray Valley Highway, Ebden
Lot 1 TP562953	3197 Murray Valley Highway, Ebden
Crown Allotment 82C, Parish of Bonegilla	3037 Murray Valley Highway, Ebden
Crown Allotment 82D, Parish of Bonegilla	3013 Murray Valley Highway, Ebden
Lot 3 PS549585	3 Mahers Road, Bonegilla
Lot 1 TP329859, Lot 1 TP235822, Lot 1 TP385100, Lot 1 TP593256	64 Boathaven Road, Ebden
Part Crown Allotment 34	Mahers Road, Ebden
Crown Allotment 16B Section 14, Lot 1 PS533369, Lot 2 PS533369 (three parts)	20 Egan Lane, Bonegilla
Lot 2 PS415395	720 Mahers Road, Bonegilla
Crown Allotment 12A and 12 Section 13, Parish of Beethang, Lot 1 TP345521, Lot 1 and 2 TP577718	Murray Valley Highway, Ebden
Lot 4 LP213456	600 Mahers Road, Bonegilla
Lot 1 TP602637	3238 Murray Valley Highway, Bonegilla
Lot 1 TP881620, Lot 1 TP880008	Boathaven Road, Ebden
Lot A PS714953	3173 Murray Valley Highway, Ebden
Lot 1 PS417816	3097 Murray Valley Highway, Ebden
Lot 2 PS420769	41 Boathaven Road, Ebden
PT Crown Allotment 33, Parish of Bonegilla	3162 Murray Valley Highway, Ebden
Crown Allotment 73A, Parish of Bonegilla	3160 Murray Valley Highway, Ebden
Lot 1 LP58495	59 Boathaven Road, Ebden
Lot 2 LP58495	61 Boathaven Road, Ebden
Lot 3 LP58495	63 Boathaven Road, Ebden
Lot 1, 2, 3, 4 and 5 TP871145	3098 Murray Valley Highway, Ebden

The Amendment proposes to:

- implement the Wodonga Growth Strategy 2016;
- implement the Guidelines for the Protection of Water Quality;
- apply an Environmental Significance Overlay Schedule 6 (ESO6) to the Lake Hume Northern Section Special Water Supply Catchment; and
- make procedural changes to the Wodonga Planning Scheme.

You may inspect the Amendment, any documents that support the Amendment and the explanatory report about the Amendment, free of charge, at the following locations: during office hours, at the office of the planning authority, Wodonga City Council, 104 Hovell Street, Wodonga; and at the Department of Environment, Land, Water and Planning website, www.delwp.vic.gov.au/ public-inspection

Any person who may be affected by the Amendment may make a submission to the planning authority about the Amendment. Submissions must be made in writing giving the submitter's name and contact address, clearly stating the grounds on which the Amendment is supported or opposed and indicating what changes (if any) the submitter wishes to make.

Name and contact details of submitters are required for Council to consider submissions and to notify such persons of the opportunity to attend Council meetings and any public hearing held to consider submissions. The closing date for submissions is 11 August 2017. A submission must be sent to: Patience Harrington, Chief Executive Officer, Wodonga City Council, PO Box 923, Wodonga, Victoria 3689.

The planning authority must make a copy of every submission available at its office for any person to inspect, free of charge, for two months after the Amendment comes into operation or lapses.

PATIENCE HARRINGTON Chief Executive Officer

Creditors, next-of-kin and others having claims against the estate of any of the undermentioned deceased persons are required to send particulars of their claims to State Trustees Limited, ABN 68 064 593 148, of 1 McNab Avenue, Footscray, Victoria 3011, the personal representative, on or before 12 September 2017, after which date State Trustees Limited may convey or distribute the assets, having regard only to the claims of which State Trustees Limited then has notice.

- ANGWIN, Mansley Bruce, late of 9 Sinns Avenue, Werribee, Victoria 3030, deceased, who died on 3 October 2016.
- COHEN, Jean Dorcas, late of 36 Woolmer Road, Bass, Victoria 3991, deceased, who died on 18 February 2017.
- DUVAL, Claudine, late of The Oaks Nursing Home, 5 Neal Street, Gisborne, Victoria 3437, deceased, who died on 19 March 2017.
- NOTHROP, Ronald James, late of Mercy Place Parkville, 1 William Street, Parkville, Victoria 3052, deceased, who died on 27 January 2017.
- RUZIC, Vera, late of Golden Gate Lodge SRS, 218 Western Highway, Ararat, Victoria 3377, deceased, who died on 13 February 2017.
- SANDERS, Arthur Francis, late of Colton Close Nursing Home, 1–19 York Street, Glenroy, Victoria 3046, deceased, who died on 11 April 2017.
- WADE, Steven Allan, late of Springtime Sydenham, 41 Manchester Drive, Sydenham, Victoria 3037, deceased, who died on 8 January 2017.

Dated 4 July 2017

Creditors, next-of-kin and others having claims against the estate of any of the undermentioned deceased persons are required to send particulars of their claims to State Trustees Limited, ABN 68 064 593 148, of 1 McNab Avenue, Footscray, Victoria 3011, the personal representative, on or before 13 September 2017, after which date State Trustees Limited may convey or distribute the assets, having regard only to the claims of which State Trustees Limited then has notice.

- EASTERBROOK, Lindsay Alexander, late of 1159 Yackandandah Road, Mudgegonga, Victoria 3737, retired, deceased, who died on 5 November 2016.
- GILBERT, Brent Evan, late of Bupa Kyneton, 2 Edgecombe Street, Kyneton, Victoria 3444, pensioner, deceased, who died on 23 December 2016.
- JONES, Lorna Mavis, late of Grace Villa Aged Care, 25–33 Grimshaw Street, Greensborough, Victoria 3088, retired, deceased, who died on 3 September 2016.

Dated 5 July 2017

Creditors, next-of-kin and others having claims against the estate of any of the undermentioned deceased persons are required to send particulars of their claims to State Trustees Limited, ABN 68 064 593 148, of 1 McNab Avenue, Footscray, Victoria 3011, the personal representative, on or before 14 September 2017, after which date State Trustees Limited may convey or distribute the assets, having regard only to the claims of which State Trustees Limited then has notice.

- ANDREWS, Jack Campbell, late of Benetas St Pauls Terrace, 2B Towerhill Road, Frankston, Victoria 3199, retired, deceased, who died on 18 March 2017.
- DIXON, David, late of 20 Cahill Street, Briagolong, Victoria 3860, deceased, who died on 27 April 2017.
- O'KANE, Frank, late of 43 Keith Street, Hampton East, Victoria 3188, deceased, who died on 14 May 2017.
- PASTI, Gyola, late of Unit 5, 15 Greaves Street, Werribee, Victoria 3030, deceased, who died on 17 May 2017.

- PERRY, Colin Arthur, late of Unit 1, 2 Howitt Street, St Arnaud, Victoria 3478, deceased, who died on 19 May 2017.
- POZO, Gabrielle, late of Unit 2, 132 Inkerman Street, St Kilda, Victoria 3182, deceased, who died on 29 May 2017.

Dated 6 July 2017

Creditors, next-of-kin and others having claims against the estate of any of the undermentioned deceased persons are required to send particulars of their claims to State Trustees Limited, ABN 68 064 593 148, of 1 McNab Avenue, Footscray, Victoria 3011, the personal representative, on or before 15 September 2017, after which date State Trustees Limited may convey or distribute the assets, having regard only to the claims of which State Trustees Limited then has notice.

- CARTER, Nancy Lorraine, late of Twin Parks Hostel, 47 Blake Street, Reservoir, Victoria 3073, deceased, who died on 4 February 2017.
- FRASER, Ellen Margaret, late of Unit 417, Wantirna Retirement Village, 2 Old Stud Road, Wantirna South, Victoria 3152, deceased, who died on 1 November 2016.
- FRASER, Una Lois, late of Edward Street Nursing Home, 2–6 Edward Street, Upper Ferntree Gully, Victoria 3156, deceased, who died on 29 December 2016.
- LIANG, Jie Wen, late of Room 8, 145 Barkly Street, Carlton, Victoria 3053, deceased, who died on 20 April 2017.
- PUNZ, Alois, late of Tabulam and Templer Homes for the Aged, 31–41 Elizabeth Street, Bayswater, Victoria 3153, deceased, who died on 21 March 2017.
- Dated 7 July 2017

Creditors, next-of-kin and others having claims against the estate of any of the undermentioned deceased persons are required to send particulars of their claims to State Trustees Limited, ABN 68 064 593 148, of 1 McNab Avenue, Footscray, Victoria 3011, the personal representative, on or before 18 September 2017, after which date State Trustees Limited may convey or distribute the assets, having regard only to the claims of which State Trustees Limited then has notice.

- BARRETT, Clifford, late of Scottvale Aged Care, 71 Scott Street, Dandenong, Victoria 3175, pensioner, deceased, who died on 4 February 2017.
- BROWN, Charles Edward, late of 6 Derwent Court, Hastings, Victoria 3915, deceased, who died on 25 April 2017.
- BROWN, Cherylene Margaret, late of Room 8, Acacia House – Tarcoola Village, 9 Batman Avenue, Shepparton, Victoria 3630, deceased, who died on 9 April 2017.
- LIM, Geok Eng, late of 13 Rowe Street, Robinvale, Victoria 3549, deceased, who died on 1 June 2017.

Dated 10 July 2017

Associations Incorporation Reform Act 2012 SECTION 135

On 13 June 2017, I issued a notice under section 135(2) of the Associations Incorporations Reform Act 2012 (the Act) to the incorporated associations listed below, requesting them to show cause as to why their incorporation should not be cancelled.

I am now satisfied that the incorporation of the below-listed incorporated associations should be and are hereby cancelled in accordance with section 135(3) of the Act.

All India Cultural Entertainment Club Inc.; Gerang-Kiata Football & Netball Club Inc.; 3ac Australian Melbourne Chinese Radio Inc.; 928frenzy Inc.; Akkad Cultural Forum Melbourne Inc.; Australasian Guild of Town Criers Inc.; Australian Futsal Skool Inc.; Australian Tai-Jutsu School of Self Defence Inc.; Ballarat Cancer in Children and Adults Association Inc.; Bih Fishing Club Inc.; Casey Lanka Arts Group Inc.; Decent Medical Health Care - Australia for Afghanistan Inc.; Dig-In Inc.; Eagles Wings Foundation Inc.; Early Childhood Resources Australia Inc.; Environmental Education and Renewable Technology Hub Inc.; Fairfield Tennis Club Inc.; Fawkner Music and Theatre Society Inc.; Hair Removal Association of Australia Inc.; Happy Family Club Inc.; Hira Inc.; I Can for Cancer Inc.; Ice Maidens Snow and Mountain Sports Club Inc.; IDGAF (I Do Give a Fig); Ignite

the Spirit Inc.; Ihva-U-Sunnah Almutahara (ISMA) Association Inc.; Iqra Playgroup Inc.; J & J Charity Dances Association Inc.; J. A. G. Johnston Street Action Group Inc.; J.A.I. Justice for Animals International Inc.; Jabber Australia Inc.; Jacaranda Performance Inc.; Kai 'Opua Outrigger Canoe Club Australia Inc.; Kainga Tuvalu Victoria Inc.; Kakwa Community Association of Australia (KCAA) Inc.; Kambrook Social Golf Club Inc.; Lancefield Drop in Centre Inc.; Macedon Ranges Landscape Guardians Inc.; Melbourne Green Wedge Planning Injustice Coalition Inc.; Mexbourne Dance Company Inc.; Mink Fundraising Inc.; North Western Fishing Club Inc.; Oak Park Amateur Swimming and Life Saving Club Inc.; Obanvale Ratepayers and Residents Association Inc.; Ocean Grove Squash Club Inc.; P - Flag Victoria Association Inc.; Pacific Snooker Victoria Inc.; Pacific Stylz Inc.: Pagan Alliance Inc.: Peace Organisation of Australia Inc.; Potato Crisp Research Group Inc.; Qantas Corporate Gym Inc.; Qantas Melbourne Basketball Club Inc.; Quang Minh Community Care Inc.; Quay Initiatives Australia Inc.; Second Chance Business Register Inc.; Sports Economy Research Centre Inc.; Sudanese Australian Young Christians Fellowship Inc.; Team A.D.D Inc.; The Hyperactive Children's Association of Victoria (Active) Inc.; The Nations Golf Association Inc.; Tirra Lirra Literary Forum Inc.; Turkish Festival Inc.; Ugnayang Tanging Aktibong Kabataan (UTAK) Inc.; Wah Chin Sports Club of Melbourne Inc.; Wairewa Tennis Club Inc.: Wal Wal & District Hunt Club Inc.: Wattle Hill Community Association Inc.; Y.Kids Inc.; Yarram & District Tennis Association Inc.; Yarra's Edge Cruising Club Inc.; Yarrawonga Aero Club Inc.; Yarrawonga Tenants Group Inc.; Yarrawonga-Mulwala Junior Football Association Inc.; Yea Senior Citizens Club Inc.; Zabrinuti Mirjani Australije Inc.; Zabrinuti Mirjani Viktorije Inc.

Dated 13 July 2017

DAVID JOYNER Deputy Registrar of Incorporated Associations PO Box 4567 Melbourne, Victoria 3001

Cemeteries and Crematoria Act 2003

SECTION 41(1)

Notice of Approval of Cemetery Trust Fees and Charges

I, Bryan Crampton as Delegate of the Secretary to the Department of Health and Human Services for the purposes of section 40(2) of the **Cemeteries and Crematoria Act 2003**, give notice that I have approved the scales of fees and charges fixed by the following cemetery trust.

The approved scale of fees and charges will take effect from the date of publication of this notice in the Victoria Government Gazette and will be published on the internet.

The fees will be published on the internet at http://www.health.vic.gov.au/cemeteries

The Heathcote Cemetery Trust

Dated 5 July 2017

BRYAN CRAMPTON Manager Cemeteries and Crematoria Regulation Unit

Fisheries Act 1995

AMENDMENT TO INITIAL ABALONE QUOTA ORDER

Section 66C of the Fisheries Act 1995

I, Jaala Pulford, Minister for Agriculture -

- (a) having undertaken consultation in accordance with section 3A of the Fisheries Act 1995 ('the Act'); and
- (b) being of the opinion under section 66C(3)(a) of the Act that the Initial Abalone Quota Order ('the Order') made on 26 February 2006 and published in Government Gazette G9 on 2 March 2006 at page 458, is required to be amended to give effect to the management plan for the abalone quota fishery declared under section 28 of the Act –

under section 66C(2) of the Act amend the Order as follows:

After clause 7 to that Order insert -

- ^{68.} The circumstances in which an Abalone Fishery Access Licence holder may exceed the individual quota allocated to his or her licence in a quota period are set out in clauses 9 and 10.
- 9. Subject to clause 10, an Abalone Fishery Access Licence holder may exceed the individual quota allocated to his or her licence by an amount of no more than 10 kilograms of abalone in a quota period. This additional amount does not apply if the quantity of fish comprising his or her individual abalone quota unit for the quota period is 0.
- 10. If, under clause 9, the Abalone Fishery Access Licence holder has landed up to 10 kilograms of abalone more than the individual quota allocated to his or her licence, the amount of abalone by which the quota allocated to his or her licence is exceeded must be deducted from the quota allocation applying to that access licence in the following quota period.'.

Dated 4 July 2017

JAALA PULFORD Minister for Agriculture

Note

By virtue of section 66F of the **Fisheries Act 1995**, this Order takes effect from the date it is published in the Government Gazette.

Crown Land (Reserves) Act 1978

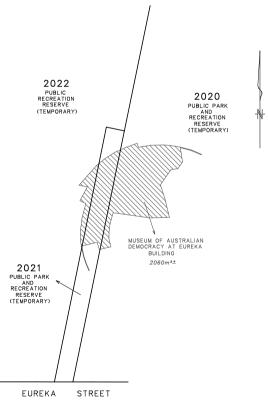
ORDER GIVING APPROVAL TO GRANT A LICENCE UNDER SECTIONS 17B(1) AND 17B(3)(A)

Under sections 17B(1) and 17B(3)(a) of the **Crown Land (Reserves) Act 1978**, I, the Hon. Lily D'Ambrosio MP, Minister for Energy, Environment and Climate Change, being satisfied that there are special reasons which make the granting of the licence reasonable and appropriate in the particular circumstances and to do this will not be substantially detrimental to the use and enjoyment of any adjacent land reserved under the **Crown Land (Reserves) Act 1978**, approve City of Ballarat as Committee of Management, granting a licence to the Museum of Australian Democracy at Eureka Ltd for the purpose of an exhibition and education centre over part of Public Park and Recreation Reserve described in the Schedule below and, in accordance with section 17B(3)(a) of the **Crown Land (Reserves) Act 1978**, state that:

- (a) there are special reasons which make granting of the licence reasonable and appropriate in the particular circumstances; and
- (b) to do this will not be substantially detrimental to the use and enjoyment of any surrounding land reserved under the Crown Land (Reserves) Act 1978.

SCHEDULE

The land shown hatched on attached plan – B/10.01.2017, being part of Crown Allotment 2020 and 2021 of the land temporarily reserved for Public Park and Recreation by Order in Council of 17 May 1935 by Order in Council of 8 April 1997 and Crown Allotment 2022, temporarily reserved for Public Park and Recreation by Order in Council of 24 May 1988 (vide Government Gazette 7 May 1935, page 1365).



File reference: 2023051 Dated 20 June 2017

THE HON. LILY D'AMBROSIO, MP Minister for Energy, Environment and Climate Change

Disability Act 2006

DECLARATION AND REVOCATION OF RESIDENTIAL SERVICES AS GROUP HOMES

The Minister under section 64(1) of the Disability Act 2006:

1. DECLARES the residential services listed in Table A as group homes.

2. REVOKES the residential services listed in Table B as group homes.

This Declaration and Revocation is effective from the date of publication of this Notice in the Victoria Government Gazette.

Dated 27 June 2017

MARTIN FOLEY MP

Minister for Housing, Disability and Ageing

Department of Health and Human Services	DHHS Area	Town/Suburb	Facility ID
East Division	Goulburn	Seymour	2405
		Shepparton	2341
East Division	Inner East	Bulleen	41470
		Chadstone	2370
		Doncaster	2385
		Hughesdale	2348
East Division	Outer East	Bayswater	2372
		Bayswater North	2343
		Mount Evelyn	2363
		Rowville	2342
		Upper Ferntree Gully	2358
East Division	Ovens Murray	Beechworth	2335
		Benalla	2386
		Myrtleford	2387
		Wangaratta	2338
		Wangaratta	2390
		Wangaratta	2391
		Wangaratta	2407
		West Wodonga	2340
		West Wodonga	2359
		Wodonga	2388
		Wodonga	2389
		Wodonga	2392
		Wodonga	2406

Table A – CSO and DAS group homes to declare

1509

North Division	Hume Moreland	Campbellfield	2369
		Meadow Heights	2374
		Meadow Heights	2383
		Sunbury	2382
North Division	Loddon	East Bendigo	2412
		East Bendigo	2413
North Division	Mallee	Mildura	2347
North Division	North East	Bundoora	2381
		Bundoora	2384
		Bellfield	2371
		Lalor	2380
		Mill Park	2373
		Mill Park	2375
		Mill Park	2378
		Montmorency	2379
		Northcote	2350
		Preston	2354
South Division	Bayside Peninsula	Hampton	2334
		Hampton East	2352
		Mornington	2361
South Division	Bayside Peninsula	Rosebud	2346
South Division	Inner Gippsland	Warragul	2364
South Division	Outer Gippsland	Bairnsdale	2393
South Division	Outer Gippsland	Sale	2357
South Division	Southern Melbourne	Dandenong North	2356
		Noble Park	2337
West Division	Barwon	Elliminyt (Colac)	2395
		Colac	2397
		Colac	2399
		Bell Park	2339
		Hamlyn Heights	2336
West Division	Central Highlands	Ararat	2344
		Ararat	2422
		Ararat	2403
		Ararat	2355
		Ararat	2351
		Ararat	2401
		Ararat	2404

West Division	Wimmera	Portland	2398
		Stawell	2353
		Warrnambool	2396
		Stawell	2400

Community Services Organisation	DHHS Area	Town/Suburb	Facility ID
East Division	Inner East	Oakleigh	2408
		Chadstone	2414
		Thornbury	88016
East Division	Outer East	Boronia	2416
		Boronia	2415
East Division	Ovens Murray	Wodonga	76890
North Division	Loddon	Echuca	2345
		Echuca	2362
	North East	Preston	2410
South Division	Southern Melbourne	Dingley Village	2368

Table B – CSO and DAS group homes to revoke

Community Services Organisation	DHHS Area	Town/Suburb	Facility ID
East Division	Inner East	Oakleigh	10083
East Division	Outer East	Wantirna	1679

Geographic Place Names Act 1998

NOTICE OF REGISTRATION OF GEOGRAPHIC NAMES

The Registrar of Geographic Names hereby gives notice of the registration of the undermentioned place names.

Feature Naming:

Change Request Number	Place Name	Naming Authority and Location
98960	Millers Creek	Wimmera Catchment Management Authority (Long-standing name) A 7.2-kilometre section of waterway between the land parcel known as 93 Pomonal East Road, Pomonal, and its intersection with Mount William Creek, near Pomonal Road, Lake Fyans.
98918	Wal Wal Swamp	Wimmera Catchment Management Authority (Long-standing name) Located within Wal Wal Swamp Wildlife Reserve, Wal Wal.
98914	Krong Swamp	Wimmera Catchment Management Authority (Long-standing name) Located within Willenabrina I86 Bushland Reserve, Willenabrina.
98911	Fieldings Dam	Wimmera Catchment Management Authority (Long-standing name) Located on south of South Boundary Road, Warmur.
N/A	Bob Morell Reserve	Corangamite Catchment Management Authority Located at the Barwon River Water Frontage, between Moorabool Street and La Trobe Boulevard.

Office of Geographic Names

Land Use Victoria 570 Bourke Street Melbourne 3000

> DAVID R. BOYLE Registrar of Geographic Names



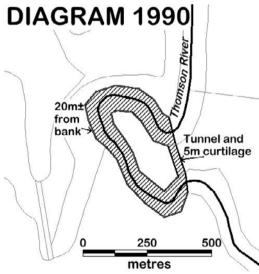
Heritage Act 1995 NOTICE OF REGISTRATION

As Executive Director for the purpose of the **Heritage Act 1995**, I give notice under section 46 that the Victorian Heritage Register is amended by modifying the following place in the Heritage Register:

Number: H1990

Category: Heritage Place; Archaeological Place Place: Thomson River Diversion Tunnel Site Location: Thomson River, Walhalla Baw Baw Shire

All of the place shown hatched on Diagram 1990 encompassing part of Crown Allotment 3D, Section B, Parish of Moondarra, and parts of Crown Allotments 7 and 7A, Section C, Parish of Numbruk, being a 5-metre curtilage from the Thomson River Diversion Tunnel and a 20-metre (more or less) curtilage from each bank of the Thomson River between the tunnel adits.



Dated 13 July 2017

TIM SMITH Executive Director

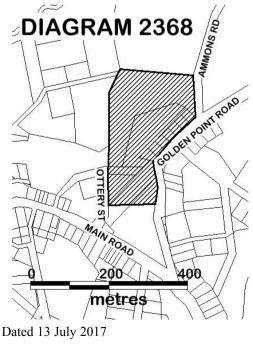


Heritage Act 1995 NOTICE OF REGISTRATION

As Executive Director for the purpose of the **Heritage Act 1995**, I give notice under section 46 that the Victorian Heritage Register is amended by including the following place in the Heritage Register:

Number: H2368 Category: Heritage Place Place: Monster Meeting Site Location: Golden Point Road, Golden Point Mount Alexander Shire

All of the place shown hatched on Diagram 2368 encompassing all of Crown Allotments 49–55, 55A, and 145F, Section E Parish of Chewton, parts of Crown Allotments 145E and 146A Section E Parish of Chewton, part of Crown Allotment 2005 Parish of Chewton and part of the road reserve for Ottery Street.



TIM SMITH Executive Director

Interpretation of Legislation Act 1984

EDUCATION AND TRAINING REFORM REGULATIONS 2017

Notice Regarding Incorporated Document – Australian Statistical Geography Standard,

Volumes 1 and 4

Notice is given under section 32(3)(a)(ii) of the **Interpretation of Legislation Act 1984** ('the Act') that the document ('the Standard') specified in column 2 of the Table below ('the Table') is incorporated by reference by the provisions of the Education and Training Reform Regulations 2017 (S.R. No. 44/2017) specified in column 1 of the Table in relation to the matter specified in column 3 of the Table.

Notice is also given under section 32(3)(a)(i) of the Act that a copy of the Standard was lodged with the Clerk of the Parliaments, in accordance with section 32(3)(a)(i) of the Act, on 10 July 2017.

A copy of the Standard is available for inspection by members of the public without charge through the Department of Education and Training or through the website of the Victorian Registration and Qualifications Authority.

Column 1 Statutory rule provision	Column 2 Title of applied, adopted or incorporated document	Column 3 Matter in applied, adopted or incorporated document
Reg. 5, definition of Melbourne Statistical Area	Australian Statistical Geography Standard: Volume 1 – Main Structure and Greater Capital City Statistical Areas, July 2016	The matter incorporated is the description of Greater Melbourne Statistical Area
Reg. 5, definition of Urban Centre	Australian Statistical Geography Standard: Volume 4 – Significant Urban Areas, Urban Centres and Localities, Section of State, July 2011	The matter incorporated is the description of Urban Centre
Dated 10 July 2017	TH	IE HON. JAMES MERLINO MP Minister for Education

Table of Applied, Adopted or Incorporated Matter

Major Transport Projects Facilitation Act 2009 (Section 186(1)(a))

NOTICE OF ROAD OPENING - BROMBY STREET, SOUTH YARRA

I, Justin Deegan, Project General Counsel of Melbourne Metro Rail Authority, as delegate of the Secretary to the Department of Economic Development, Jobs, Transport and Resources (being the project authority of the Melbourne Metro Rail Project) pursuant to the **Major Transport Projects** Facilitation Act 2009 (the Act), hereby cause notice pursuant to section 189 of the Act that Bromby Street, South Yarra, will be opened to traffic for the period from 14 July 2017 until 1 July 2022 pursuant to section 186(1)(a) of the Act for a purpose of the Melbourne Metro Rail Project, being the provision of temporary alternative vehicular access to Melbourne Grammar School.

For the avoidance of doubt, this decision only exercises the powers available under section 186(1)(a) of the Act.

This notice comes into effect on 14 July 2017.

JUSTIN DEEGAN Project General Counsel of the Melbourne Metro Rail Authority and delegate of the Secretary to the Department of Economic Development, Jobs, Transport and Resources under the Major Transport Projects Facilitation Act 2009

Plant Biosecurity Act 2010

ORDER PROHIBITING OR RESTRICTING THE ENTRY OR IMPORTATION INTO VICTORIA OF MATERIALS WHICH ARE HOSTS OF TOMATO POTATO PSYLLID AND ZEBRA CHIP

I, Gabrielle Vivian-Smith, as delegate of the Minister for Agriculture, being of the reasonable suspicion that the exotic pest tomato potato psyllid and the exotic disease zebra chip exist within Australia but outside Victoria, make the following Order:

1 Objective

The objective of this Order is to prohibit, restrict or impose conditions upon the entry or importation into Victoria of materials which are hosts of tomato potato psyllid and zebra chip.

2 Authorising provision

This Order is made under section 36(1) of the Plant Biosecurity Act 2010 (the Act).

3 Commencement

This Order comes into force on the day of making.

4 Revocation

The Order made under section 36(1) of the **Plant Biosecurity Act 2010**, prohibiting or restricting the entry or importation into Victoria materials which are hosts of tomato potato psyllid and zebra chip, and published in Victoria Government Gazette G13 on 30 March 2017 at pages 545–546 is **revoked**.

5 Definitions

In this Order –

'Category 1 plant' means all plants belonging to the family *Convolvulaceae, Lamiaceae* or *Solanaceae*.

^cCategory 2 plant' means all plants belonging to the family Amaranthaceae, Apiaceae, Asclepiadaceae, Asparagaceae, Asteraceae, Boraginaceae, Brassicaceae, Caprifoliaceae Chenopodiaceae, Cupressaceae, Ephedraceae, Ericaceae, Fabaceae, Garryaceae, Grossulariaceae, Malvaceae, Oleaceae, Pinaceae, Plantaginaceae, Poaceae, Polygonaceae, Ranunculaceae, Rosaceae, Salicaceae, Sapindaceae, Violaceae, Vitaceae or Zygophyllaceae.

'host material' means any host plant, and any agricultural equipment or package used in the cultivation, processing, packaging or transport of any host plant.

'host plant' means any Category 1 plant, or plant product of such plants (including fruit and vegetables for consumption, cut flowers and potatoes (seed and ware), but excluding dried or processed plant products such as chaff, dried herbs, grain, hay, mulch, seed or timber); and any Category 2 plants, or plant product of such plants (including fruit and vegetables for consumption and cut flowers but excluding pome fruit that are free of vegetative material and dried or processed plant products such as chaff, dried herbs, grain, hay, mulch, seed, timber).

'pome fruit' means the fruit of plants belonging to the family Rosaceae.

'tomato potato psyllid' means the pest Bactericera cockerelli (Sulc).

'unit' means each individual item, such as in the case of fruit, an individual piece of fruit and in the case of plants, an individual plant.

'zebra chip' means the disease caused by the bacterium Candidatus Liberibacter solanacearum.

6 **Prohibitions, restrictions and conditions**

The following prohibitions, restrictions and conditions are specified in relation to the entry or importation of host materials.

(a) The entry or importation into Victoria of any host material is prohibited.

- (b) Sub-clause (a) does not apply if the host material
 - (i) was grown on, sourced from or last used on a property that is located in a State or Territory or part of a State or Territory for which an area freedom certificate, issued by an officer responsible for agriculture in the State or Territory where the host material was grown, sourced or last used, is currently in force certifying that the State or Territory or part of the State or Territory is known to be free of tomato potato psyllid and zebra chip; or
 - (ii) is accompanied by a plant health certificate, assurance certificate or plant health declaration, certifying or declaring that the material has been treated in a manner described in the Schedule to this Order; or
 - (iii) enters Victoria under and in accordance with a permit issued by an inspector and there is compliance with any conditions or requirements set out in the permit.

7 Verification of consignments

Host material imported into Victoria which is required by Clause 6(b)(ii) to be accompanied by a certificate or declaration must be:

- (a) presented to an Inspector for inspection; or
- (b) presented for verification by a person accredited to do so by the Department of Economic Development, Jobs, Transport and Resources.

8 Expiry

This Order remains in force for a period of 12 months after the date of making.

Schedule

Host material must -

- (1) in the case of flowers, foliage (including herbs and fresh leafy vegetables) or fruit of a Category 1 plant, be
 - (a) fumigated with methyl bromide at:
 - (i) $10^{\circ}C 10.9^{\circ}C$ @ 56g/m³ for 2 hours; or
 - (ii) 11°C 15.9°C @ 48g/m³ for 2 hours; or
 - (iii) $16^{\circ}C 20.9^{\circ}C$ @ $40g/m^{3}$ for 2 hours; or
 - (iv) $21^{\circ}C 31.9^{\circ}C$ @ $32g/m^3$ for 2 hours; and
 - (b) undergo a 600 unit inspection and be found free of
 - (i) tomato potato psyllid; and
 - (ii) symptoms of zebra chip; and
- (2) in the case of plants, flowers, foliage (including herbs and fresh leafy vegetables) or fruit of a Category 2 plant, be
 - (a) fumigated with methyl bromide at:
 - (i) $10^{\circ}C 10.9^{\circ}C$ @ 56g/m³ for 2 hours; or
 - (ii) $11^{\circ}C 15.9^{\circ}C$ @ 48g/m³ for 2 hours; or
 - (iii) $16^{\circ}C 20.9^{\circ}C$ @ $40g/m^{3}$ for 2 hours; or
 - (iv) 21°C 31.9°C @ 32g/m³ for 2 hours; and
 - (b) undergo a 600 unit post-harvest inspection and be found free of
 - (i) tomato potato psyllid; and
 - (ii) symptoms of zebra chip; and

- (3) in the case of strawberries, must
 - (a) be securely packed following sorting and grading; and
 - (b) undergo a 600 unit post-harvest inspection and found free of TPP; and
- in the case of agricultural equipment and used packages be cleaned free of soil and organic matter by
 - (a) brushing; or
 - (b) high pressure water; or
 - (c) steam.

Notes:

Section 38 of the Act provides that it is an offence for a person to cause, permit or assist any plant, plant product, plant vector, used equipment, used package, earth material or beehive to enter Victoria in contravention of an importation order under section 36. The maximum penalty of 60 penalty units applies in the case of a natural person, and 300 penalty units in the case of a body corporate.

Terms in this Order that are defined in the Act have that meaning.

Dated 3 July 2017

GABRIELLE VIVIAN-SMITH Chief Plant Health Officer

Road Safety Act 1986

DECLARATION UNDER SECTION 68(4) OF THE **ROAD SAFETY ACT 1986** THAT CERTAIN PROVISIONS OF THE **ROAD SAFETY ACT 1986** AND REGULATIONS DO NOT APPLY WITH RESPECT TO EVENTS CONDUCTED BY THE CASTERTON AND DISTRICT STREET DRAG RACING CLUB ON THE 18 NOVEMBER 2017

1. Purpose

The purpose of this notice is to make a declaration under section 68(4) of the **Road Safety Act 1986** that sections 68(1) and 68(2) of the **Road Safety Act 1986** and the Regulations, including the Road Safety Road Rules 2009, do not apply to motoring events which are sanctioned, or organised and conducted by the motoring organisation Casterton and District Street Drag Racing Club, other than the provisions specified in Table 1.

2. Authorising provision

This notice is made under section 68(4) of the **Road Safety Act 1986**. Section 68(4) provides that the Minister for Roads may, on the application of a motoring organisation and by notice published in the Government Gazette, declare that sections 68(1) and 68(2) of the **Road Safety Act 1986** and of any regulations (except as specified in the notice) do not apply with respect to any function or event that is sanctioned, or organised and conducted, by that motoring organisation.

Section 68(1) provides that it is an offence for a person to drive or be in charge of a motor vehicle which is being used in a race or speed trial on a highway. Section 68(2) makes it an offence for a person, alone or with any other person, to organise or manage a race or speed trial or to carry out or cause to be carried out any preparations for the conduct of a race or speed trial that is held or to be held on a highway.

3. Commencement

This notice takes effect on Saturday 18 November 2017 at 7.00 am.

4. Expiry

This notice expires on Saturday 18 November 2017 at 8.00 pm.

5. Declaration

In accordance with section 68(4) of the **Road Safety Act 1986**, I, Bryan Sherritt, as delegate for the Minister for Roads and on the application of the Casterton and District Street Drag Racing Club, declare that sections 68(1) and 68(2) of the **Road Safety Act 1986** and the Regulations and Road Safety Road Rules 2009 (other than the provisions specified in Table 1) do not apply to participants in or organisers of the Casterton Street Drags on the highway or part(s) of a highway and between the times specified in Table 2, provided that the event is conducted in full compliance with any permit issued by the Roads Corporation.

Dated 5 July 2017

BRYAN SHERRITT Acting Executive Director Roads Corporation

TABLE 1: Pr	ovisions that do apply to the relevant events
Road Safety Road Rules 2009	

Part 1	Introductory
Part 2	Interpretative provisions
Rule 78	Keeping clear of police vehicles, emergency vehicles, enforcement vehicles and escort vehicles
Rule 79	Giving way to police vehicles, emergency vehicles, enforcement vehicles and escort vehicles
Rule 300	Driver must not use a hand-held mobile
Rule 304	Obeying a direction by a police officer or authorised officer
Part 19	Exemptions
Part 20	Meaning and application of traffic control devices and traffic-related items
Part 21	General interpretative provisions
Schedules 1–4	Abbreviations, symbols and signs
Dictionary	Meaning of terms

Road Safety (Vehicles) Regulations 2009

ALL

Road Safety (Drivers) Regulations 2009

ALL

Road Safety (Traffic Management) Regulations 2009

ALL

Road Safety (General) Regulations 2009

ALL

TABLE 2: Location

Highway or part of a highway	Times
Portland–Casterton Road from 200 metres south of the Glenelg Highway to 50 metres before the beginning of the intersection with Mackwood Lane	

Transfer of Land Act 1958

DECLARATION VOIDING PAPER CERTIFICATES OF TITLE

By this notice, the Registrar of Titles declares the following class of paper certificates of title to be void and of no effect on and from 22 July 2017 under section 27BAA of the **Transfer of Land Act 1958**:

• all paper certificates of title for folios of the Register of land that have recorded on them as at 22 July 2017 a registered first mortgage of which any of the following mortgagees either is the registered proprietor of the mortgage or is entitled to be the registered proprietor of the mortgage:

Auswide Bank Ltd

Bendigo and Adelaide Bank Limited

Rural Bank Limited

Teachers Mutual Bank Limited.

Any such paper certificate of title in existence immediately before 22 July 2017 is, on and after that date, void and of no effect.

IAN IRESON Deputy Registrar of Titles

Water Act 1989

CARRYOVER DECLARATION FOR MURRAYVILLE GROUNDWATER MANAGEMENT AREA 2017

I, Lisa Neville MP, Minister for Water, as Minister administering the **Water Act 1989**, make the following Declaration:

Citation

1. This Declaration is called the Carryover Declaration for Murrayville Groundwater Management Area 2017.

Authorising provision

2. This Declaration is made under section 62A of the Water Act 1989.

Purpose

3. The purpose of this Declaration is to allow the holders of groundwater licences in the Murrayville Groundwater Management Area to carry over an amount of groundwater unused in a water season to a subsequent water season and to specify the condition that is to apply to ensure amongst other things that the local impacts of any increased extraction can be managed.

Commencement and duration

4. This Declaration commences on the day it is published in the Victoria Government Gazette and continues in force until revoked.

Definitions

5. In this Declaration:

'Act' means the Water Act 1989;

'Authority' means the Grampians Wimmera Mallee Water Corporation;

'**carryover water**' means the amount of groundwater authorised to be taken by a licence holder under this Declaration;

'Declaration' means this Carryover Declaration for Murrayville Groundwater Management Area 2017;

'groundwater licence' means a licence to take and use groundwater issued under section 51(1)(b) of the Act;

'**licensed volume**' means the maximum amount of groundwater authorised to be taken under a groundwater licence in a water season;

'Murrayville Groundwater Management Area' means that part of the groundwater system that is the area known as the Murrayville Groundwater Management Area and identified as the Murrayville Groundwater Management Area in Plan No. LEGL./16-483 lodged in the Central Plan Office.

Declaration

6. I declare that groundwater licence holders in the Murrayville Groundwater Management Area are authorised to take groundwater that has not been taken under a groundwater licence by the end of a water season in the subsequent water season (that is, it may be 'carried over' into the next water season) subject to the condition specified in this Declaration.

Condition

7. The maximum amount of carryover water that can be taken in the subsequent water season is 30 percent of the licensed volume.

Dated 6 July 2017

HON. LISA NEVILLE MP Minister for Water

Notes	
(1)	Definitions Terms have the same meaning as given to them in the Act unless otherwise defined.
(2)	Terms and conditions As provided in section 62A(3)(a) of the Act, the groundwater licence holder is subject to both the terms and conditions of the groundwater licence and the terms and conditions of this Declaration.
(3)	Amount of carryover water taken to be recorded on the water register For the purpose of recording in the water register, carryover water authorised to be taken by a groundwater licence holder that is taken will be recorded against carryover water before any licensed volume.
(4)	Transfer of groundwater licence If a licence is transferred the transferee is not entitled to any carryover to which the transferor was authorised to take and use under this Declaration.
(5)	Inspection of the Plan Plan No. LEGL./16-483 may be inspected during business hours at the Central Plan Office, Land Use Victoria, Department of Environment, Land, Water and Planning, 570 Bourke Street, Melbourne.

Water Act 1989

PERMISSIBLE CONSUMPTIVE VOLUME (MURRAYVILLE GROUNDWATER MANAGEMENT AREA) AMENDMENT ORDER 2017

I, Lisa Neville MP, Minister for Water, as Minister administering the **Water Act 1989**, make the following Order:

1. Citation

This Order is called the Permissible Consumptive Volume Groundwater (Murrayville Groundwater Management Area) Amendment Order 2017.

2. Authorising provision

This Order is made under section 22A of the Water Act 1989 and section 27 of the Interpretation of Legislation Act 1984.

3. Commencement

This Order comes into operation on the date it is published in the Victoria Government Gazette.

4. Purpose

The purpose of this Order is to amend the Permissible Consumptive Volume Groundwater Order 2011 to provide for the new Murrayville Groundwater Management Area and to declare a permissible consumptive volume for the Area.

5. Amendment of Permissible Consumptive Volume Groundwater Order 2011

In the Table to the Permissible Consumptive Volume Groundwater Order 2011, dated 4 July 2011, and published in the Victoria Government Gazette G28 on 14 July 2011 for:

'Murrayville Water Supply Protection Area	LEGL./00-27	All formations from 70 metres to 200 metres below the surface	10,883
substitute —			
'Murrayville Groundwater Management Area	LEGL./16-483	All formations from 70 metres to 200 metres below the surface	11,005
Dated 6 July 2017			

HON. LISA NEVILLE MP Minister for Water

Note: Inspection of the Plan

The Plan may be inspected during business hours at the Central Plan Office, Department of Environment, Land, Water and Planning, Land Use Victoria, 570 Bourke Street, Melbourne.

Water Act 1989

ABOLITION OF MURRAYVILLE GROUNDWATER SUPPLY PROTECTION AREA ORDER 2017

I, Lisa Neville MP, Minister for Water, as Minister administering the **Water Act 1989**, make the following Order:

1. Citation

This Order is called the Abolition of Murrayville Groundwater Supply Protection Area Order 2017 (Order).

2. Authorising provision

This Order is made under section 28(1) of the Water Act 1989.

3. Commencement

This Order commences on the day it is published in the Victoria Government Gazette.

4. Abolition of the Murrayville Groundwater Supply Protection Area

I declare that the Murrayville Groundwater Supply Protection Area declared by Order dated 16 December 1998 and published in Victoria Government Gazette G 3 on 21 January 1999 is abolished.

Dated 6 July 2017

HON. LISA NEVILLE MP Minister for Water

Planning and Environment Act 1987

BOROONDARA PLANNING SCHEME

Notice of Approval of Amendment

Amendment C177

The Minister for Planning has approved Amendment C177 to the Boroondara Planning Scheme.

The Amendment comes into operation on the date this notice is published in the Victoria Government Gazette.

The Amendment applies the Heritage Overlay on a permanent basis to 3 precincts and 10 individual places in Surrey Hills, amends Clause 22.05 Heritage Policy and the Schedule to Clause 43.01 Heritage Overlay to give effect to these changes and makes a number of corrections to Heritage Overlay maps in Surrey Hills and Kew.

A copy of the Amendment can be inspected, free of charge, at the Department of Environment, Land, Water and Planning website at www.planning.vic.gov.au/public-inspection and free of charge, during office hours, at the offices of the Boroondara City Council, 8 Inglesby Road, Camberwell.

> ALISON GLYNN Director State Planning Services Department of Environment, Land, Water and Planning

Planning and Environment Act 1987

CARDINIA PLANNING SCHEME

Notice of Approval of Amendment

Amendment C208

The Minister for Planning has approved Amendment C208 to the Cardinia Planning Scheme.

The Amendment comes into operation on the date this notice is published in the Government Gazette.

The Amendment amends the Municipal Strategic Statement to insert new local policies to encourage built environment outcomes for active healthy lifestyles and support planning for a possible future third Melbourne airport in the Cardinia Shire.

A copy of the Amendment can be inspected, free of charge, at the Department of Environment, Land, Water and Planning website at www.planning.vic.gov.au/public-inspection and free of charge, during office hours, at the offices of the Cardinia Shire Council, 20 Siding Avenue, Officer.

> ALISON GLYNN Director State Planning Services Department of Environment, Land, Water and Planning

Planning and Environment Act 1987

CARDINIA PLANNING SCHEME

Notice of Approval of Amendment

Amendment C214

The Minister for Planning has approved Amendment C214 to the Cardinia Planning Scheme.

The Amendment comes into operation on the date this notice is published in the Government Gazette.

The Amendment rezones land at 71–77 Racecourse Road, Pakenham, from Special Use Zone (Schedule 2) to General Residential Zone (Schedule 1) and deletes Schedule 2 to Clause 37.01 from the Cardinia Planning Scheme.

A copy of the Amendment can be inspected, free of charge, at the Department of Environment, Land, Water and Planning website at www.planning.vic.gov.au/public-inspection and free of charge, during office hours, at the offices of the Cardinia Shire Council, 20 Siding Avenue, Officer, Victoria 3809.

> ALISON GLYNN Director State Planning Services Department of Environment, Land, Water and Planning

Planning and Environment Act 1987

GREATER DANDENONG PLANNING SCHEME

Notice of Approval of Amendment

Amendment C199

The Minister for Planning has approved Amendment C199 to the Greater Dandenong Planning Scheme.

The Amendment comes into operation on the date this notice is published in the Government Gazette.

The Amendment rezones three parcels of land that apply to 65 Riverend Road, Bangholme (Cornish College), from the Green Wedge Zone to the Special Use Zone Schedule 6 (SUZ6), amends SUZ6 to include a new Concept Plan and amends the Schedule to Clause 81.01 to delete the Cornish College Master Plan 2014–2024 Incorporated Document.

A copy of the Amendment can be inspected, free of charge, at the Department of Environment, Land, Water and Planning website at www.planning.vic.gov.au/public-inspection and free of charge, during office hours, at the offices of City of Greater Dandenong, 225 Lonsdale Street, Dandenong.

> ALISON GLYNN Director State Planning Services Department of Environment, Land, Water and Planning

Planning and Environment Act 1987

HUME PLANNING SCHEME

Notice of Approval of Amendment

Amendment C212

The Minister for Planning has approved Amendment C212 to the Hume Planning Scheme.

The Amendment comes into operation on the date this notice is published in the Government Gazette.

The Amendment amalgamates Heritage Overlay Schedules 269 (HO269) and 270 (HO270) into one new Heritage Overlay Schedule 397 (HO397) at 290–310 Oaklands Road, Oaklands Junction. The Amendment also amends the site curtilage and deletes the superseded HO269 and HO270.

A copy of the Amendment can be inspected, free of charge, at the Department of Environment, Land, Water and Planning website at www.planning.vic.gov.au/public-inspection and free of charge, during office hours, at the offices of the Hume City Council, 1079 Pascoe Vale Road, Broadmeadows.

ALISON GLYNN Director State Planning Services Department of Environment, Land, Water and Planning

Planning and Environment Act 1987

HUME PLANNING SCHEME

Notice of Approval of Amendment

Amendment C219

The Minister for Planning has approved Amendment C219 to the Hume Planning Scheme.

The Amendment comes into operation on the date this notice is published in the Government Gazette.

The Amendment corrects various clerical errors in the Greenvale Central Precinct Structure Plan and Development Contributions Plan, and amends maps in Schedule 6 and Schedule 7 to the Urban Growth Zone.

A copy of the Amendment can be inspected, free of charge, at the Department of Environment, Land, Water and Planning website at www.planning.vic.gov.au/public-inspection and free of charge, during office hours, at the offices of the Hume City Council, 1079 Pascoe Vale Road, Broadmeadows.

> ALISON GLYNN Director State Planning Services Department of Environment, Land, Water and Planning

Planning and Environment Act 1987

MELBOURNE PLANNING SCHEME

Notice of Approval of Amendment

Amendment C311

The Minister for Planning has approved Amendment C311 to the Melbourne Planning Scheme.

The Amendment comes into operation on the date this notice is published in the Government Gazette.

The Amendment amends Clause 21.17, Schedules 1, 2 and 3 to the Capital City Zone, Schedules 2, 10, 40, 60 and 62 to the Design and Development Overlay, the Schedule to Clause 66.04 to make minor clarifications to the controls and deletes Schedule 1 to the Development Plan Overlay from 209–211 Lonsdale Street, Melbourne.

A copy of the Amendment can be inspected, free of charge, at the Department of Environment, Land, Water and Planning website at www.planning.vic.gov.au/public-inspection and free of charge, during office hours, at the offices of the Melbourne City Council, Level 3, 240 Little Collins Street, Melbourne.

> ALISON GLYNN Director State Planning Services Department of Environment, Land, Water and Planning

Planning and Environment Act 1987

MOUNT ALEXANDER PLANNING SCHEME

Notice of Approval of Amendment

Amendment C56

The Minister for Planning has approved Amendment C56 to the Mount Alexander Planning Scheme.

The Amendment comes into operation on the date this notice is published in the Government Gazette.

The Amendment implements recommendations of the 'Diamond Gully Structure Plan, July 2016' (DGSP) by rezoning a strip of land within the DGSP area from part Industrial 1 Zone (IN1Z) and Rural Living Zone (RLZ) to part General Residential Zone and part Industrial 3 Zone and applying the Environmental Significance Overlay (ESO) to land south of Diamond Gully Road and east of Sluicers Road within the DGSP area, amending the Municipal Strategic Statement at Clause 21.12 (Local Areas) to insert a new sub-Clause 21.12-3 (Diamond Gully), inserting a new Schedule 6 to the ESO to manage the risk of potential gas migration from the Castlemaine Landfill, amending the Schedule to Clause 61.03 to include a new Map 19ESO6 and including the 'Diamond Gully Structure Plan, July 2016' and the 'Castlemaine Landfill Odour and Buffer Assessment 2016' as reference documents in the planning scheme.

A copy of the Amendment can be inspected, free of charge, at the Department of Environment, Land, Water and Planning website at www.planning.vic.gov.au/public-inspection and free of charge, during office hours, at the offices of the Mount Alexander Shire Council, Civic Centre, corner Lyttleton Street and Lloyd Street, Castlemaine.

> ALISON GLYNN Director State Planning Services Department of Environment, Land, Water and Planning

Planning and Environment Act 1987

WELLINGTON PLANNING SCHEME

Notice of Approval of Amendment

Amendment C90

The Minister for Planning has approved Amendment C90 to the Wellington Planning Scheme.

The Amendment comes into operation on the date this notice is published in the Government Gazette.

The Amendment rezones land in Precincts 3 and 11 as identified in the 'Longford Development Plan, November 2015' from the Farming Zone to the Township Zone and the Rural Living Zone Schedule 5 respectively, inserts Development Plan Overlay Schedule 10 and applies the overlay to the rezoned land, and corrects a mapping anomaly and an error in Residential Growth Zone Schedule 1.

A copy of the Amendment can be inspected, free of charge, at the Department of Environment, Land, Water and Planning website at www.planning.vic.gov.au/public-inspection and free of charge, during office hours, at the offices of the Wellington Shire Council, 18 Desailly Street, Sale, Victoria 3850.

> ALISON GLYNN Director State Planning Services Department of Environment, Land, Water and Planning

Planning and Environment Act 1987

WELLINGTON PLANNING SCHEME

Notice of Approval of Amendment

Amendment C92 (Part 1)

The Minister for Planning has approved Amendment C92 (Part 1) to the Wellington Planning Scheme.

The Amendment comes into operation on the date this notice is published in the Government Gazette.

The Amendment implements the findings of the 'Wellington Shire Stage 2 Heritage Study, September 2016' by applying Clause 43.01 Heritage Overlay to 66 heritage places in Wellington Shire, amending the Schedule to Clause 43.01 to include entries for 65 new heritage places and amend the entry for one heritage place, correcting a mapping anomaly affecting two heritage places, amending Clauses 21.20 and 22.03 of the Local Planning Policy Framework to include the study as a policy reference, amending the Schedule to Clause 81.01 to include the new Planning Scheme Maps, and amending the Schedule to Clause 81.01 to include the new incorporated document titled 'Wellington Shire Stage 2 Heritage Study, Volume 2: Citations, September 2016'.

A copy of the Amendment can be inspected, free of charge, at the Department of Environment, Land, Water and Planning website at www.planning.vic.gov.au/public-inspection and free of charge, during office hours, at the offices of the Wellington Shire Council, 18 Desailly Street, Sale, Victoria 3850.

> ALISON GLYNN Director State Planning Services Department of Environment, Land, Water and Planning

Planning and Environment Act 1987

WHITEHORSE PLANNING SCHEME

Notice of Approval of Amendment

Amendment C189

The Minister for Planning has approved Amendment C189 to the Whitehorse Planning Scheme.

The Amendment comes into operation on the date this notice is published in the Government Gazette.

The Amendment corrects a number of mapping and ordinance anomalies within the Whitehorse Planning Scheme.

A copy of the Amendment can be inspected, free of charge, at the Department of Environment, Land, Water and Planning website at www.planning.vic.gov.au/public-inspection and free of charge, during office hours, at the offices of the Whitehorse City Council, 379–397 Whitehorse Road, Nunawading.

ALISON GLYNN Director State Planning Services Department of Environment, Land, Water and Planning

ORDERS IN COUNCIL

Agricultural and Veterinary Chemicals (Control of Use) Act 1992 ORDER REGULATING THE USE OF SPECIFIED CHEMICAL PRODUCTS UNDER CERTAIN LICENCES AND PERMITS

Order in Council

The Lieutenant-Governor, as the Governor's deputy, with the advice of the Executive Council makes the following Order:

1 Purposes

The purpose of this Order is to regulate the use of specified chemical products under certain circumstances and subject to certain conditions.

2 Authorising provision

This Order is made under section 25A of the Agricultural and Veterinary Chemicals (Control of Use) Act 1992.

3 Commencement

This Order comes into operation on 23 July 2017.

4 Revocation

The Order entitled Order Regulating the Use of Agricultural Products by Authorised Personnel made on 11 December 2001 and published in Government Gazette No. G50 on 13 December 2001, page 3106, is **revoked**.

5 Definitions

In this Order -

APVMA means the Australian Pesticides and Veterinary Medicines Authority continued in existence by section 6 of the Agricultural and Veterinary Chemicals (Administration) Act 1992 of the Commonwealth;

home garden product means an agricultural chemical product that is -

- (a) packaged and supplied to the general public for use in and around dwellings; and
- (b) specified, on a label approved by the APVMA, for use in the home garden;

regulated chemical product means a chemical product, or a chemical product of a class, that is specified in the Table in clause 6;

the Act means the Agricultural and Veterinary Chemicals (Control of Use) Act 1992.

6 Regulation on use of chemical products

Subject to clause 7, the use of an agricultural chemical product (other than a home garden product) that is of a class, or contains a constituent that is specified in the following table is **prohibited**.

Item Number	Class or constituent of agricultural chemical product	
1	A Schedule 7 poison within the meaning of the Drugs , Poisons and Controlled Substances Act 1981 (except an agricultural chemical product containing sodium fluoroacetate (1080) or 4- aminoprophenone (PAPP))	
2	Chemical products that contain atrazine	
3	Chemical products that contain metham sodium	
4	Chemical products that contain ester formulations of – (a) (4-chloro-2-methylphenoxy)acetic acid (MCPA); (b) (2,4-dichlorophenoxy)acetic acid (2,4-D); or (c) 4-(2,4-dichlorophenoxy)butyric acid (2,4-DB); or (d) triclopyr	

Table

Note: a prohibition on an agricultural chemical product containing sodium fluoroacetate (1080) or

4- aminoprophenone (PAPP) is provided for under a separate Order made under section 25A of the Act.

7 **Circumstances under which regulated chemical products are permitted to be used** Clause 6 does not apply to a person who uses a regulated chemical product –

- (a) under and in accordance with a pest control licence issued under Division 2 of Part 7 of the **Public Health and Wellbeing Act 2008**; or
- (b) in accordance with a permit referred to in section 25A(2)(b) of the Act and issued under Schedule 1 to the Act; or
- (c) while acting under the direct and immediate supervision of a person referred to in paragraph (b); or
- (d) in accordance with a commercial operator licence referred to in section 31 of the Act and issued under Schedule 1 to the Act; or
- (e) an employee of a person referred to in paragraph (d) who is acting under and in accordance with that licence; or
- (f) by conducting aerial spraying under and in accordance with a pilot (chemical rating) licence referred to in section 42 of the Act and issued under Schedule 1 to the Act.

Dated 11 July 2017 Responsible Minister: JAALA PULFORD Minister for Agriculture

> ANDREW ROBINSON Clerk of the Executive Council

Agricultural and Veterinary Chemicals (Control of Use) Act 1992

ORDER PROHIBITING AND REGULATING THE USE OF CHEMICAL PRODUCTS CONTAINING SODIUM FLUOROACETATE (1080) OR 4-AMINOPROPIOPHENONE (PAPP)

Order in Council

The Lieutenant-Governor, as the Governor's deputy, with the advice of the Executive Council makes the following Order:

1 Purpose

The purpose of this Order is to regulate the use of chemical products containing -

- (a) sodium fluoroacetate (1080); or
- (b) 4-aminopropiophenone (PAPP).

2 Authorising provision

This Order is made under section 25A of the Agricultural and Veterinary Chemicals (Control of Use) Act 1992.

3 Commencement

This Order comes into operation on 23 July 2017.

4 Revocation

The Order entitled Order Regulating the Use of Perishable Pest Animal Baits Containing Sodium Fluoroacetate (1080) made on 18 December 2007 and published in Government Gazette No. G51 on 20 December 2007, pages 3181–3182, is **revoked**.

5 Definitions

In this Order –

Accredited 1080 and PAPP training course means the '22275VIC Course in Minimising Risks in the Use of 1080 Pest Animal Bait Products for Vertebrate Pest Control' or the '21835VIC Course in Minimising the Risks in the Use of 1080 Pest Animal Bait Products for Vertebrate Pest Control', accredited by the Victorian Registration and Qualifications Authority under Chapter 4 of the Education and Training Reform Act 2006;

Act means the Agricultural and Veterinary Chemicals (Control of Use) Act 1992;

AgVet Code of Victoria has the same meaning as in the Agricultural and Veterinary Chemicals (Victoria) Act 1994;

laid, in relation to bait, means placement of the pest animal bait product in the landscape, including burial and surface placement of bait by aerial, broadcast, trail application or the setting of a canid pest ejector;

perishable pest animal bait means a bait that has a short shelf life and is intended to be used to control a pest animal;

pest animal means a pest animal declared in accordance with Part 8 of the **Catchment and Land Protection Act 1994**;

1080 and PAPP Directions for Use means the current document entitled *Directions for the Use of 1080 and PAPP Pest Animal Bait Products in Victoria*, authorised and published by Department of Economic Development, Jobs, Transport and Resources, 1 Spring Street, Melbourne.

6 Prohibition on use of chemical products containing 1080 and PAPP

Subject to clauses 7 and 8, the use of an agricultural chemical product containing sodium fluoroacetate (1080) or 4-aminopropiophenone (PAPP) is **prohibited**.

- 7 Conditions of use of agricultural chemical products containing sodium fluoroacetate (1080) and 4-aminopropiophenone (PAPP)
 - (1) Clause 6 does not apply to a person who uses an agricultural chemical product containing sodium fluoroacetate (1080) or 4-aminopropiophenone (PAPP) if the person who uses that product
 - (a) is acting under and in accordance with a permit issued under section 25A(2)(b) and Schedule 1 to the Act; or
 - (b) is acting under and in accordance with a permit issued under Part 7 of the Schedule to the AgVet Code; or
 - (c) is manufacturing a perishable pest animal bait containing 1080, under and in accordance with a licence issued under the **Drugs**, **Poisons and Controlled Substances Act 1981**.
 - (2) Clause 6 does not apply to a person who uses an agricultural chemical product containing sodium fluoroacetate (1080) or 4-aminopropiophenone (PAPP) in accordance with the **1080 and PAPP Directions for Use** and the person
 - (a) is acting under and in accordance with a pest control licence issued under Division 2 of Part 7 of the **Public Health and Wellbeing Act 2008** and is operating in accordance with the provisions of that Act and Regulations made under that Act; or
 - (b) is acting under and in accordance with a current permit authorising the use of 1080, issued under section 25A(2)(b) and Schedule 1 to the Act, or is operating under the direct and immediate supervision of a person who holds such a permit; or
 - (c) is acting under and in accordance with a current pilot (chemical rating) licence issued under section 42 and Schedule 1 to the Act and has successfully completed the accredited 1080 and PAPP training course; or
 - (d) is acting under and in accordance with a current commercial operator licence issued under section 31 and Schedule 1 to the Act and has successfully completed the accredited 1080 and PAPP training course.

8 Conditions of use of perishable pest animal baits

The use of a perishable pest animal bait containing sodium fluoroacetate (1080) is subject to the following conditions –

(a) the bait must be prepared from a base that is specified in Column 1 of the following Table; and

- (b) the bait and base specified in Column 1 of the Table may only be used to control the pest animal specified in Column 2 of the Table that corresponds to that bait base; and
- (c) each bait must have a visible coating of blue or green dye; and
- (d) the bait must be laid within 3 days of the date of manufacture of the bait, except for a bait prepared from a base of grain for the control of feral pigs.

TABLE

Bait Base	Pest Animal
Column 1	Column 2
Carrot	Rabbit
Liver	Fox Wild dog
Boneless red meat	Wild dog
Grain	Feral pig

Note: Section 25A(1) of the Act provides for a penalty of 400 penalty units in the case of a corporation, and in any other case, 200 penalty units, for contravening an Order under that section.

Dated 11 July 2017 Responsible Minister JAALA PULFORD Minister for Agriculture

> ANDREW ROBINSON Clerk of the Executive Council

Crown Land (Reserves) Act 1978

REVOCATION OF TEMPORARY RESERVATIONS - SCORESBY

Order in Council

The Lieutenant Governor, as the Governor's Deputy, with the advice of the Executive Council under section 10 of the **Crown Land (Reserves) Act 1978** revokes the following temporary reservations:

SCORESBY – The temporary reservation by Order in Council of 15 October, 1946 of an area of 44.91 hectares, more or less, of land in the Parish of Scoresby as a site for a Horticultural Research Station, revoked as to part by various Orders, so far as the balance remaining now described as Crown Allotment 40C, Parish of Scoresby. – (Rs 5885)

SCORESBY – The temporary reservation by Order in Council of 25 September, 1974 of an area of 6.892 hectares of land in the Parish of Scoresby (formerly described as Crown Allotment 40A) as a site for Public purposes (Horticultural Research Station). – (Rs 5885)

This Legislative Instrument is effective from the date on which it is published in the Government Gazette.

Dated 11 July 2017 Responsible Minister HON LILY D'AMBROSIO MP Minister for Energy, Environment and Climate Change

> ANDREW ROBINSON Clerk of the Executive Council

Plant Biosecurity Act 2010

ORDER DECLARING CONTROL AREAS IN VICTORIA FOR THE CONTROL OF GRAPE PHYLLOXERA

Order in Council

The Lieutenant-Governor, as the Governor's deputy, with the advice of the Executive Council, under section 19(1) of the **Plant Biosecurity Act 2010**, makes the following Order –

1 Purpose

The purpose of this Order is to declare control areas in Victoria for the purposes of preventing the spread of the pest grape phylloxera from the control areas to other parts of Victoria.

2 Authorising provision

This Order is made under section 19(1) of the Plant Biosecurity Act 2010.

3 Commencement

This Order comes into operation on the day it is published in the Government Gazette.

4 Revocation

The Order made under section 19(1) of the **Plant Biosecurity Act 2010** declaring areas in Victoria to be control areas for the purpose of preventing the spread of grape phylloxera, and published in Victoria Government Gazette G13 on 30 March 2017 at pages 561–565, is **revoked**.

5 Definitions

In this Order –

'grape phylloxera' means the pest Daktulosphaira vitifolii (Fitch);

'host material' means host plants; and earth material, package or used equipment associated with the cultivation, harvesting, handling, transport or processing of host plants;

'host plant' means plants and plant products of the genus *Vitis*, including potted vines, cuttings, rootlings, grapes, grape marc, grape must and germplasm.

6 Declaration of control areas for preventing the spread of grape phylloxera to other parts of Victoria

- (1) The area described in Schedule 1, known as the North East Phylloxera Infested Zone, is declared to be a control area for the purpose of preventing the spread of grape phylloxera to other parts of Victoria.
- (2) The area described in Schedule 2, known as the Nagambie Phylloxera Infested Zone, is declared to be a control area for the purpose of preventing the spread of grape phylloxera to other parts of Victoria.
- (3) The area described in Schedule 3, known as the Upton Phylloxera Infested Zone, is declared to be a control area for the purpose of preventing the spread of grape phylloxera to other parts of Victoria.
- (4) The area described in Schedule 4, known as the Mooroopna Phylloxera Infested Zone, is declared to be a control area for the purpose of preventing the spread of grape phylloxera to other parts of Victoria.
- (5) The area described in Schedule 5, known as the Maroondah Phylloxera Infested Zone, is declared to be a control area for the purpose of preventing the spread of grape phylloxera to other parts of Victoria.
- (6) The area described in Schedule 6, known as the Whitebridge Phylloxera Infested Zone, is declared to be a control area for the purpose of preventing the spread of grape phylloxera to other parts of Victoria.

7 Prohibitions, restrictions and requirements to apply in a control area

- (1) For the purpose of preventing the spread of the pest grape phylloxera from a control area described in clause 6, the removal of any host material from a control area is prohibited.
- (2) Subclause (1) does not apply to a person who removes table grapes from a control area described in clause 6 that have been treated for the control of grape phylloxera in accordance with the Act.

SCHEDULE 1 - NORTH EAST PHYLLOXERA INFESTED ZONE

The area of land bounded by a line commencing at the intersection of the boundaries of the parishes of Dueran East, Toombullup and Whitfield South, then in a northerly direction along the western boundary of the parish of Whitfield South to the intersection of the boundaries of the parishes of Whitfield South, Toombullup and Toombullup North, then in a westerly, then northerly, then easterly direction along the southern, western and northern boundaries of the parish of Toombullup North to the intersection of the boundaries of the parishes of Toombullup North, Rothesay and Tatong, then in a generally northerly direction along the western boundaries of the parish of Tatong, Lurg, Winton, Mokoan, Boweva, Boomahnoomoonah and Bundalong to the intersection of the western boundary of the parish of Bundalong and the Murray River, then in a generally easterly direction along the Murray River to the intersection of the Murray River and the eastern boundary of the parish of Wodonga, then in a generally southerly direction along the eastern boundaries of the parishes of Wodonga, Baranduda, Yackandandah and Bruarong to the intersection of the boundaries of the parishes of Bruarong, Kergunyah and Dederang, then in a straight line in a southerly direction to the intersection of Lambert Lane and Mt Jack Track, then in a southerly direction along Mt Jack Track to the intersection of Mt Jack Track and Running Creek Road, then in a westerly direction along Running Creek Road to the intersection of Running Creek Road and Kancoona Gap Track, then in a southerly direction along Kancoona Gap Track to the intersection of Kancoona Gap Track and Link Road, then in a westerly direction along Link Road to the intersection of Link Road and Barker Road, then in a generally southerly direction along Barker Road to the intersection of Barker Road and Rolland Road, then in a straight line in a south easterly direction to the intersection of Kancoona South Road and Havilah Road, then in a south easterly direction along Havilah Road to the intersection of Havilah Road and Mt Porepunkah Road, then in a southerly direction along Mt Porepunkah Road to the intersection of Mt Porepunkah Road and Smart Creek-Tawonga Gap Track, then in a south easterly direction along Smart Creek-Tawonga Gap Track to the intersection of Smart Creek-Tawonga Gap Track and Tawonga Gap Track, then in a southerly direction along Tawonga Gap Track to the intersection of Tawonga Gap Track and Big Flat Track, then in a south easterly direction along Big Flat Track to the intersection of Big Flat Track and Dungey Track, then in a straight line in a southerly direction to the intersection of Razorback Walking Track and Razorback Track, then in a south westerly direction along Razorback Track to the intersection of Razorback Track and Bungalow Spur Walking Track, then in a straight line in a south westerly direction to the intersection of Cobbler Lake Track and Cobbler Lake Track and Abbeyards Road, then in a straight line in a north westerly direction to the intersection of the boundaries of the parishes of Matong North, Dandongadale and Winteriga, then in a generally westerly direction along the southern boundary of the parish of Winteriga to the intersection of the boundaries of the parishes of Winteriga, Matong North and Wabonga, then in a southern, then westerly direction along the eastern, then southern boundary of the parish of Wabonga to the intersection of the parishes of Wabonga, Whitfield South and Cambatong, then in a southerly direction along the western boundary of the parish of Cambatong to the intersection of the boundaries of the parishes of Cambatong, Dueran East and Merrijig, then in a westerly direction along the northern boundary of the parish of Merrijig to the intersection of the boundaries of the parishes of Merrijig. Dueran East and Gonzaga, then in a southerly, then westerly direction along the eastern then southern boundaries of the parish of Gonzaga to the intersection of the southern boundary of the parish of Gonzaga and Glenroy Road, then in a south westerly direction along Glenroy Road to the intersection of Glenroy Road and Mt Buller Road, then in a westerly direction

along Mt Buller Road to the intersection of Mt Buller Road and Scullys Lane, then in a northerly direction along Scullys Lane to the intersection of Scullys Lane and Graves Road, then in a westerly direction along Graves Road to the intersection of Graves Road and Old Tolmie Road, then in a straight line in a north westerly direction to the intersection of Saligari Road and Barwite Road, then in a westerly direction along Barwite Road to the intersection of Barwite Road and Mansfield–Whitfield Road, then in a northerly, then north easterly direction along Mansfield–Whitfield Road to the intersection of the Mansfield–Whitfield Road and the southern boundary of the parish of Toombullup, then in an easterly direction along the southern boundary of the parish of Toombullup to the point of commencement.

SCHEDULE 2 – NAGAMBIE PHYLLOXERA INFESTED ZONE

The area of land bounded by a line commencing at the intersection of the boundaries of the parishes of Wirrate, Whroo and Bailieston, then in an easterly direction along the northern boundary of the parish of Bailieston to the intersection of the parishes of Bailieston, Murchison and Noorilim, then in an easterly, then north easterly direction along the northern boundary of the parish of Noorilim to the intersection of the boundary of the parish of Noorilim and Day Road, then in westerly direction along Day Road to the intersection of Day Road and Murchison-Goulburn Weir Road, then in a northerly direction along Murchison–Goulburn Weir Road to the intersection of Murchison-Goulburn Weir Road and Buffalo Swamp Road, then in a westerly direction along Buffalo Swamp Road to the intersection of Buffalo Swamp Road and Willow Road, then in a northerly direction along Willow Road to the intersection of Willow Road and Bendigo-Murchison Road, then in a south easterly direction along Bendigo-Murchison Road to the intersection of Bendigo-Murchison Road and Stewart Road, then in a northerly direction along Stewart Road to the intersection of Stewart Road and Chinamans Hill Road, then in an easterly direction along Chinamans Hill Road to the intersection of Chinamans Hill Road and Hammond Road, then in a north easterly direction along Hammond Road to the intersection of Hammond Road and McMillan Road, then in an easterly direction along McMillan Road to the intersection of McMillan Road and Murchison-Tatura Road, then in a southerly direction along Murchison-Tatura Road to the intersection of Murchison-Tatura Road and River Road, then in a north easterly direction along River Road to the intersection of River Road and Freestone Road, then in a straight line in a south easterly direction to the intersection of Cassidys Road and Duggans Road, then in a southerly direction along Duggans Road, which becomes Dargalong Road, to the intersection of Dargalong Road and the Goulburn Valley Freeway, then in a south westerly direction along the Goulburn Valley Freeway to the intersection of the Goulburn Valley Freeway and the northern boundary of the parish of Wahring, then in an easterly direction along the northern boundary of the parish of Wahring to the intersection of the boundary of the parishes of Wahring, Dargalong and Bunganail, then in a southerly direction along the eastern boundary of the parish of Wahring to the intersection of the boundaries of the parishes of Wahring, Bunganail, Monea North and Wormangal, then in a southerly then westerly direction along the eastern and southern boundaries of the parish of Wormangal to the intersection of the boundaries of the parishes of Wormangal, Avenel and Tabilk, then in a westerly direction along the southern boundary of the parish of Tabilk to the intersection of the boundary of the parish of Tabilk and the Tocumwal Railway Line, then in a southerly direction along the Tocumwal Railway Line to the intersection of the Tocumwal Railway Line and Aerodrome Road, then in a generally easterly direction along Aerodrome Road to the intersection of Aerodrome Road and Hughes Street, then in a south easterly direction along Hughes Street to the intersection of Hughes Street and Henry Street, then in a westerly direction along Henry Street to the intersection of Henry Street and Lambing Gully Road, then in a southerly direction along Lambing Gully Road to the intersection of Lambing Gully Road and the Hume Freeway, then in a south westerly direction along the Hume Freeway to the intersection of the Hume Freeway and the northern boundary of the Department of Defence Munitions Depot, then in a westerly direction along the northern boundary of the Department of Defence Munitions Depot to the intersection of northern boundary of the Department of Defence Munitions Depot and Seymour-Avenel Road, then in a southerly direction along Seymour-Avenel Road to the intersection of Seymour-Avenel

Road and O'Connors Road, then in a westerly direction along O'Connors Road to the intersection of O'Connors Road and the Tocumwal Railway Line, then in a north westerly direction along the Tocumwal Railway Line to the intersection of the Tocumwal Railway Line and the southern boundary of the parish of Avenel, then in a westerly direction along the southern boundary of the parish of Avenel to the intersection of the boundaries of the parishes of Avenel, Mangalore and Northwood, then in a generally southerly, then westerly, then northerly direction along the eastern, southern and western boundaries of the parish of Northwood to the intersection of the boundaries of the parishes of Northwood, Puckapunyal and Mitchell, then in a generally northerly direction along the western boundary of the parish of Mitchell to the intersection of the parishes of Mitchell, Wirrate and Bailieston, then in a northerly direction along the western boundary of the parish of Bailieston to the point of commencement.

SCHEDULE 3 – UPTON PHYLLOXERA INFESTED ZONE

The area commencing at grid reference 610200 (Longwood North topographic map, 7924-2-N, 2008), then in a straight line in a westerly direction to grid reference 570200, then in a straight line in a southerly direction to grid reference 570180, then in a straight line in a westerly direction to grid reference 520180, then in a straight line in a southerly direction to grid reference 520110 (Longwood South topographic map, 7924-2-S, 2008), then in a straight line in a south easterly direction to grid reference 530090, then in a straight line in a southerly direction to grid reference 530080, then in a straight line in an easterly direction to grid reference 610080, then in a northerly direction to the point of commencement.

SCHEDULE 4 – MOOROOPNA PHYLLOXERA INFESTED ZONE

The area of land bounded by a line commencing at the point where the northern boundary of the Parish of Mooroopna joins with the western boundary of that parish; then easterly along the northern boundary of that parish to the junction with the Goulburn River, then generally southerly along the western bank of the Goulburn River to the junction of the Goulburn River with the southern boundary of the Parish of Toolamba, then westerly along the southern boundary of that parish to the western boundary of that parish; then northerly along the western boundary of that parish and the western boundary of the Parish of Mooroopna to the point of commencement.

SCHEDULE 5 – MAROONDAH PHYLLOXERA INFESTED ZONE

The area of land bounded by a line commencing at the intersection of the Warburton Highway and Mooroolbark Road, then in a south westerly direction along the Maroondah Highway to the intersection of the Maroondah Highway and Plymouth Road, then in a westerly direction along Plymouth Road, which becomes Warranwood Road, to the intersection of Warranwood Road and Wonga Road, then in a north westerly direction along Wonga Road to the intersection of Wonga Road and Croydon Road, then in a north westerly direction along Croydon Road to the intersection of Croydon Road and Ringwood-Warrandyte Road, then in a northerly direction along Ringwood-Warrandyte Road to the intersection of Ringwood–Warrandyte Road and Brumbys Road, then in a north easterly direction along Brumbys Road to the point of termination, then in a straight line in an easterly direction to the intersection of Yarra Road and Holloway Road, then in an easterly direction along Holloway Road to the intersection of Holloway Road and Brushy Park Road, then in a northerly direction along Brushy Park Road to the intersection of Brushy Park Road and Black Springs Road, then in an easterly direction along Black Springs Road to the intersection of Black Springs Road and Stanley Street, then in a northerly direction along Stanley Street to the point of termination, then in a straight line in an easterly direction to the intersection of Edward Road and Switchback Road, then in a northerly direction along Edward Road to the intersection of Edward Road and Coldstream West Road, then in a in a westerly direction along Coldstream West Road continuing to the Yarra River, then in a generally northerly direction along the Yarra River to the intersection of the Yarra River and Henley Road, then in a westerly direction along Henley Road to the intersection of Henley Road and Wendy Way, then in a northerly direction along Wendy Way to the intersection of Wendy Way and Skyline Road, then in a northerly direction along Skyline Road to the intersection of Skyline Road and Muir Road, then in a westerly direction along Muir Road to the intersection of Muir Road and Ridge Road, then in a generally westerly direction along Ridge Road to the intersection of Ridge Road and Simpson Road, then in a northerly direction along Simpson Road to the intersection of Simpson Road and Eltham-Yarra Glen Road, then in an easterly direction along Eltham-Yarra Glen Road to the intersection of Eltham-Yarra Glen Road and Happy Valley Track, then in a straight line in a north easterly direction to the intersection of One Tree Hill Road and Roberts Road, then in a straight line in a north easterly direction to the intersection of Buttermans Track and Wallace Road, then in a straight line in a northerly direction to the intersection of Bundy Track and Old Kinglake Road, then in an easterly direction along Old Kinglake Road to the intersection of Old Kinglake Road and Steels Creek Road, then in a northerly direction along Steels Creek Road to the intersection of Steels Creek Road and Mt Slide Road, then in a generally northerly direction along Mt Slide Road to the intersection of Mt Slide Road and Healesville-Kinglake Road, then in a generally easterly, then southerly, direction along Healesville-Kinglake Road to the intersection of Healesville-Kinglake Road and Rogers Road, then in a straight line in a south easterly direction to the intersection of Fifteen Road and Donnellys Weir Road, then in a southerly direction along Donnellys Weir Road to the intersection of Donnellys Weir Road and Maroondah Parade, then in a south easterly direction along Maroondah Parade to the intersection of Maroondah Parade and the Maroondah Highway, then in an easterly direction along the Maroondah Highway to the intersection of the Maroondah Highway and Wallace Parade, then in a southerly direction along Wallace Parade to the intersection of Wallace Parade and Mt Riddell Road, then in an easterly direction along Mt Riddell Road to the intersection of Mt Riddell Road and Gibbs Road, then in a southerly direction along Gibbs Road to the intersection of Gibbs Road and Donald Street, then in a westerly direction along Donald Street to the intersection of Donald Street and Don Road, then in a south easterly direction along Don Road to the intersection of Don Road and Toora Crescent, then in a south westerly direction along Toora Crescent to the intersection of Toora Crescent and Badger Creek Road, then in a southerly direction along Badger Creek Road to the intersection of Badger Creek Road and Glen Eadie Avenue, then in a westerly direction along Glen Eadie Avenue to the intersection of Glen Eadie Avenue and Albert Road, then in a in a westerly direction along Albert Road to the intersection of Albert Road and Healesville-Koo wee rup Road, then in southerly direction along the Healesville-Koo wee rup Road to grid reference 700221 (Juliet South topographic map, 8022-4-S), then in a straight line in a south westerly direction to the intersection of Killara Road and the Warburton Rail Trail, then in a westerly direction along the Warburton Rail Trail to the intersection of the Warburton Rail Trail and Birmingham Road, then in a westerly direction along Birmingham Road to the intersection of Birmingham Road and Swansea Road, then in a northerly direction along Swansea Road to the intersection of Swansea Road and Hull Road, then in a westerly direction along Hull Road to the intersection of Hull Road and Mooroolbark Road, then in a northerly direction along Mooroolbark Road to the point of commencement

SCHEDULE 6 – WHITEBRIDGE PHYLLOXERA INFESTED ZONE

The area of land bounded by a line commencing at the intersection of Three Chain Road and Bolgers Lane, then in a southerly direction along Bolgers Lane to the intersection of Bolgers Lane and Rochford Road, then in an easterly direction along Rochford Road to the intersection of Rochford Road and Monument Creek Road, then in a southerly direction along Monument Creek Road to the intersection of Monument Creek Road and Ochiltrees Road, then in an easterly direction along Ochiltrees Road to the intersection of Ochiltrees Road and Lukes Road, then in a northerly direction along Lukes Road to the intersection of Lukes Road and Boundary Road, then in an easterly direction along Boundary Road to the intersection of Boundary Road and Parks Road, then in a northerly direction along Parks Road to the intersection of Parks Road and McMasters Lane, then in a north easterly direction along McMasters Lane to the intersection of McMasters Lane and Three Chain Road, then in a generally westerly direction along Three Chain Road to the point of commencement.

Note:

Section 20(1) of the Act provides an offence for a person who causes or permits the movement of any plant, plant product, used package, used equipment or earth material into or from a control area or within a control area or within a specified part of a control area contrary to any prohibition or restriction in an order declaring an area to be a control area if the person knows or may reasonably be expected to know that the place has been declared to be a control area, unless the person is authorised to do so under a permit issued by the Secretary. The maximum penalty for this offence is 60 penalty units in the case of an individual and 300 penalty units in the case of a body corporate.

Under section 20(2) of the Act, it is an offence for a person to transport, move or take any plant, plant product, used package, used equipment or earth material into or out of a control area, past a sign posted on or within sight of a public highway passing in or out of a control area contrary to a prohibition in an order if the sign indicates that the movement of those items into or out of the control area is prohibited. A penalty of 10 penalty units applies.

Section 20(3) of the Act provides that a person who contravenes any prohibition or restriction in an order declaring a place to be a control area, where that person is not liable for the offence in section 20(1) of the Act, is guilty of an offence and is liable to a penalty not exceeding 10 penalty units in the case of an individual and 60 penalty units in the case of a body corporate, unless the person is authorised to do so under a permit issued by the Secretary and complies with the conditions of that permit.

Dated 11 July 2017

Responsible Minister: HON JAALA PULFORD MP Minister for Agriculture

> ANDREW ROBINSON Clerk of the Executive Council

LATE NOTICES

ā rbv

Architects Registration Board of Victoria

Architects Act 1991

ARCHITECTS REGULATIONS 2015

2017 Notice of Election of Architects for Nomination to the Board

In accordance with the regulation 25 of the Architects Regulations 2015, I give notice that an election for the nomination for two (2) architects to the Board will be held closing 4 pm AEST on 2 October 2017.

Nominations of candidature for the election of architects must be received by the Returning Officer no later than 12 noon AEST on 9 August 2017.

Nominations of candidature for the election of architects may be made by completing the nomination form prepared by the Returning Officer, which is available at www.arbv.vic.gov.au. Scanned copies of nomination forms and candidate profiles may be delivered to the Returning Officer by email to rkidd@austelect.com. Nominations may also be mailed, hand-delivered or faxed as described in the nomination form.

A nomination must be made by two (2) individuals who are entitled to vote at the election, and be accompanied by a candidate profile, and the written consent of the nominee.

A candidate profile must not exceed 200 words, must be clearly legible, and must be limited to relevant professional information about the candidate and other information directly relevant to the functions or operations of the Board under the **Architects Acts 1991**.

The Registrar has approved a procedure for the use of technology-assisted voting in this election, and that procedure has been published on the Board's website at www.arbv.vic.gov.au

RICHARD KIDD Returning Officer Architects Registration Board of Victoria This page was left blank intentionally

This page was left blank intentionally

This page was left blank intentionally

SUBORDINATE LEGISLATION ACT 1994 NOTICE THAT STATUTORY RULES ARE OBTAINABLE

Notice is hereby given under section 17(3) of the **Subordinate Legislation Act 1994** that the following Statutory Rule was first obtainable from SAI Global Bookshop, 85 Buckhurst Street, South Melbourne, on the date specified:

67.	Statutory Rule:	Retirement Villages (Contractual Arrangements)
		Regulations 2017
	Authorising Act:	Retirement Villages Act 1986
	Date first obtainable: Code D	11 July 2017

PRICING FOR SPECIAL GAZETTE, PERIODICAL GAZETTE AND VICTORIAN LEGISLATION

Retail price varies according to the number of pages in each Victoria Government Special Gazette, Victoria Government Periodical Gazette and Victorian legislation. The table below sets out the prices that apply. These prices are effective from 1 July 2017.

Price Code	No. of Pages (Including cover and blank pages)	Price*
А	1–16	\$4.22
В	17–32	\$6.33
С	33–48	\$8.65
D	49–96	\$13.61
Е	97–144	\$17.51
F	145–192	\$20.78
G	193–240	\$23.95
Н	241–288	\$25.43
Ι	289–352	\$28.70
J	353-416	\$33.44
K	417–480	\$38.19
L	481–544	\$44.52
М	545-608	\$50.90
N	609–672	\$56.28
0	673–736	\$63.62
Р	737–800	\$70.10
#Q	821-886	\$76.22
#R	887–950	\$81.29
#S	951-1016	\$86.83
#T	1017–1080	\$92.21
#U	1081–1146	\$97.75
#V	1147–1210	\$103.50
#W	1211–1276	\$108.88
#X	1277–1340	\$114.78
#Y	1341–1406	\$119.95

Price Code	No. of Pages (Including cover and blank pages)	Price*
#Z	1407–1470	\$125.60
#ZA	1471–1536	\$131.56
#ZB	1537–1610	\$136.57
#ZC	1611–1666	\$142.32
#ZD	1667–1730	\$147.70
#ZE	1731–1796	\$153.66
#ZF	1797–1860	\$159.20
#ZG	1861–1926	\$164.42
#ZH	1927–1990	\$170.38
#ZI	1991–2056	\$175.76

* All prices include GST

Printed as two volumes

bluestar # PRINT

The *Victoria Government Gazette* is published by Blue Star Print with the authority of the Government Printer for the State of Victoria

© State of Victoria 2017

This publication is copyright. No part may be reproduced by any process except in accordance with the provisions of the Copyright Act.

Address all enquiries to the Government Printer for the State of Victoria Level 2, 1 Macarthur Street Melbourne 3002 Victoria Australia

How To Order

	Retail & Mail Sales	Victoria Government Gazette Ground Floor, Building 8, 658 Church Street, Richmond 3121
(C) FAX	Telephone Fax	DX 106 Melbourne (03) 8523 4601 (03) 9600 0478
	email	gazette@bluestargroup.com.au

Recommended Retail Price \$2.10 (includes GST)