

Victoria Government Gazette

No. S 9 Thursday 11 January 2018 By Authority of Victorian Government Printer

Road Management Act 2004

ROAD DECLARATIONS

VicRoads, pursuant to sections 11 and 14 of the **Road Management Act 2004**, upon publication of this notice declares or revokes the roads described in the Schedule and on the plans attached.

The effects of these Road Declarations on road names are described in Table 1.

SCHEDULE

ARTERIAL ROAD

- a) Those parts of Bass Highway identified by hatching on the plans numbered GP21317, GP21318, GP22035, GP22036, GP13106 and GP15612 are declared as described in the legend in the said plans.
- b) Those parts of Phillip Island Road identified by hatching or cross-hatching on the plans numbered GP15612, GP22038A and GP22039 are declared or revoked as described in the legend in the said plans.
- c) Those parts of Anderson Link Road identified by hatching on the plans numbered GP22036, GP22037, GP22037A and GP22038 are declared as described in the legend in the said plans.

MUNICIPAL ROAD

- d) That part of Road identified by hatching on the plan numbered GP21317A is declared as described in the legend in the said plan.
- e) Those parts of Netherwood Lane identified by hatching on the plan numbered GP13106A are declared as described in the legend in the said plan.
- f) That part of Lookout Road identified by hatching on the plan numbered GP22038B is declared as described in the legend in the said plan.

TABLE 1

EFFECTS ON ROAD NAMES

- 1. Names in Column 2 are existing Vicmap Address names, which are unaffected by this notice.
- 2. Names in Column 1 are for VicRoads administrative purposes only and are independent of names in Column 2.
- 3. Names in Column 2 may not apply to the whole length of the road and are for general information only.

ARTERIAL ROADS

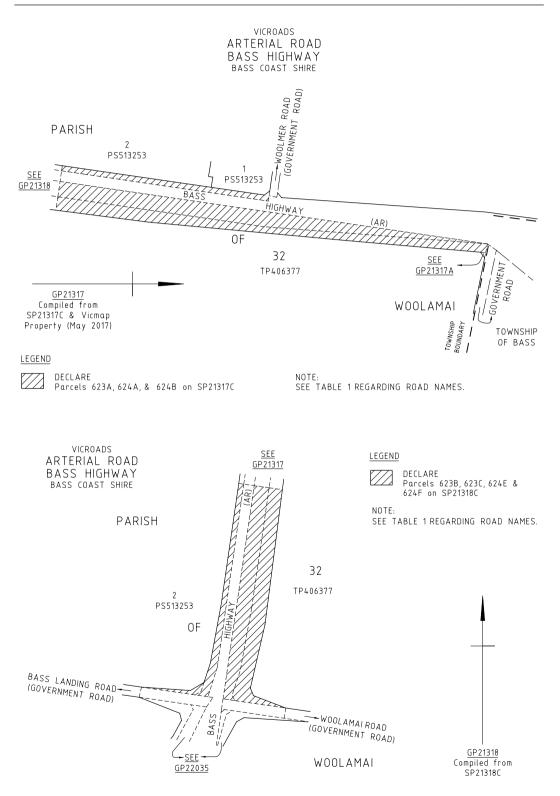
GP Number	VicRoads Administrative Road Name Column 1	Vicmap Address Road Name (for property addressing purposes) Column 2
GP21317 GP21318 GP22035 GP22036 GP13106 GP15612	Bass Highway	Bass Highway
GP15612 GP22038A GP22039	Phillip Island Road Note: Former administrative name (Phillip Island Road) ceases where revoked.	Phillip Island Road

SPECIAL

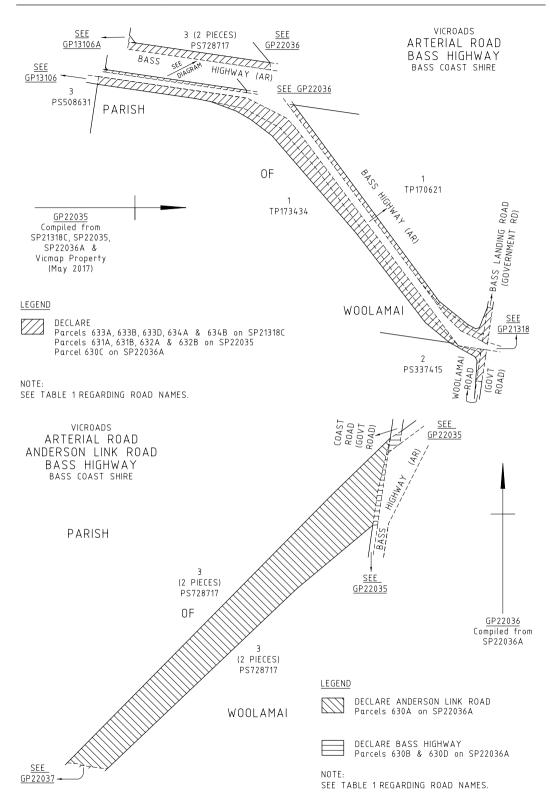
GP Number	VicRoads Administrative Road Name Column 1	Vicmap Address Road Name (for property addressing purposes) Column 2
GP22036 GP22037 GP22037A GP22038	Anderson Link Road	Anderson Link Road

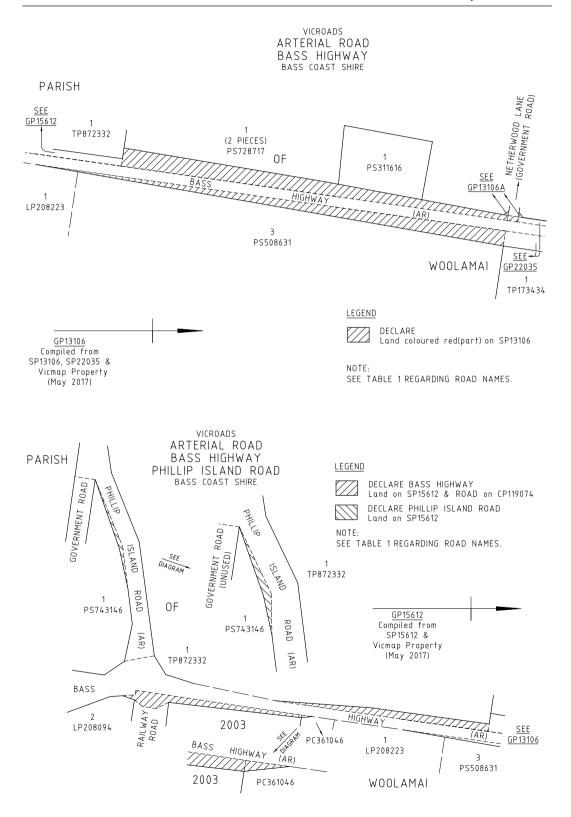
MUNICIPAL ROADS

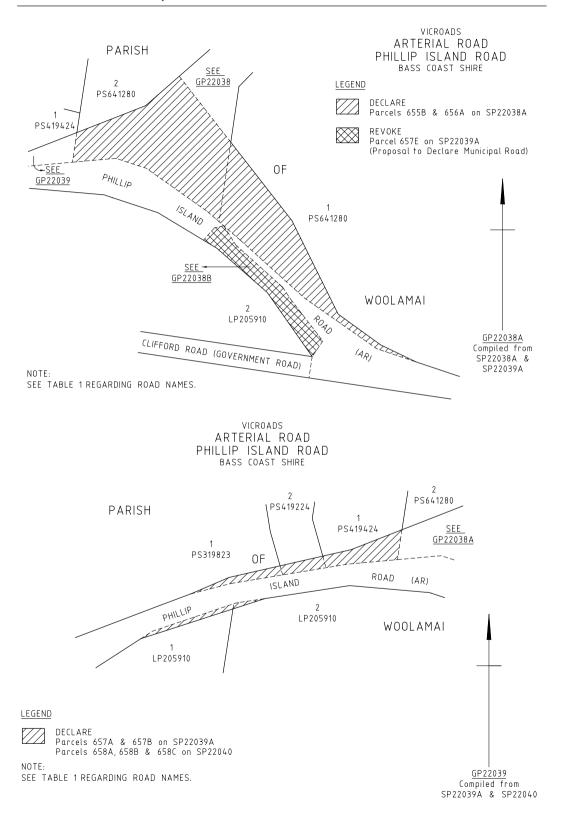
GP Number	VicRoads Administrative Road Name Column 1	Vicmap Address Road Name (for property addressing purposes) Column 2
GP21317A	Not applicable	Not detailed – Road boundary adjustments only
GP13106A	Not Applicable	Not detailed – Road boundary adjustments only
GP22038B	Not Applicable	Lookout Road

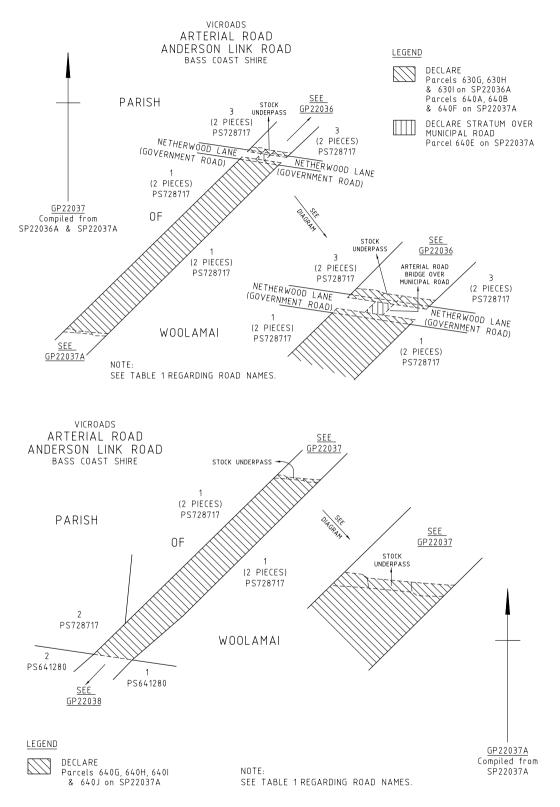


3

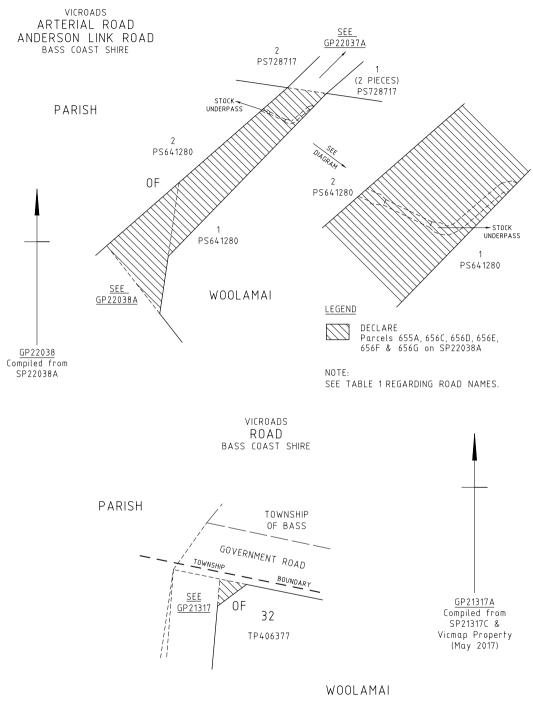






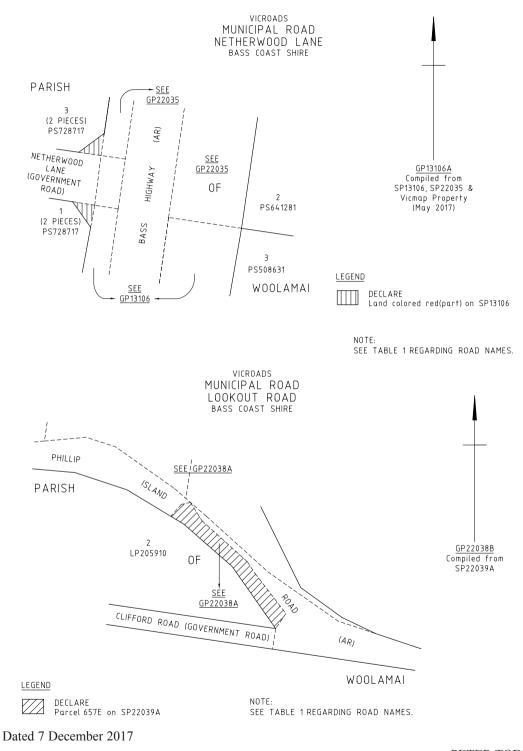


_



LEGEND

DECLARE Parcel 624C on SP21317C NOTE: SEE TABLE 1 REGARDING ROAD NAMES.



PETER TODD Deputy Chief Executive VicRoads This page was left blank intentionally

This page was left blank intentionally

bluestar * PRINT

The *Victoria Government Gazette* is published by Blue Star Print with the authority of the Government Printer for the State of Victoria

© State of Victoria 2018

This publication is copyright. No part may be reproduced by any process except in accordance with the provisions of the Copyright Act.

Address all enquiries to the Government Printer for the State of Victoria Level 2, 1 Macarthur Street Melbourne 3002 Victoria Australia

How To Order

	Retail & Mail Sales	Victoria Government Gazette Ground Floor, Building 8, 658 Church Street, Richmond 3121
		DX 106 Melbourne
	Telephone	(03) 8523 4601
FAX	Fax	(03) 9600 0478
	email	gazette@bluestargroup.com.au

Price Code A