

Victoria Government Gazette

No. S 23 Thursday 25 January 2018 By Authority of Victorian Government Printer

Control of Weapons Act 1990

DECLARATION OF DESIGNATED AREA UNDER SECTION 10D(1)

The Assistant Commissioner, Southern Metro Region, acting as a delegate of the Chief Commissioner of Police under section 10D(1) of the **Control of Weapons Act 1990**, declares as a designated area in all public places within the City of Melbourne that is within the area bounded by and including, the intersection of Citylink and Footscray Road, to the intersection of Citylink and Westgate Freeway, to the intersection of Westgate Freeway and Clarendon Street, to the intersection of Clarendon Street and City Road, to the intersection of Citylink and St Kilda Road, to the intersection of Alexandra Avenue and Olympic Boulevard, to the intersection of Olympic Boulevard and Batman Avenue, to the intersection of Batman Avenue and Flinders Street, to the intersection of Flinders Street and Spring Street, to the intersection of Peel Street and Dudley Street, to the intersection of Citylink and Footscray Road, to the intersection of Citylink and Footscray Road. For the removal of doubt this area includes Docklands, Federation Square, Parliament House, Flinders Street Railway Station, Melbourne Central Railway Station, Southern Cross Railway Station and Parliament Railway Station. (Road has the same meaning as in section 3 of the **Road Safety Act 1986**.)

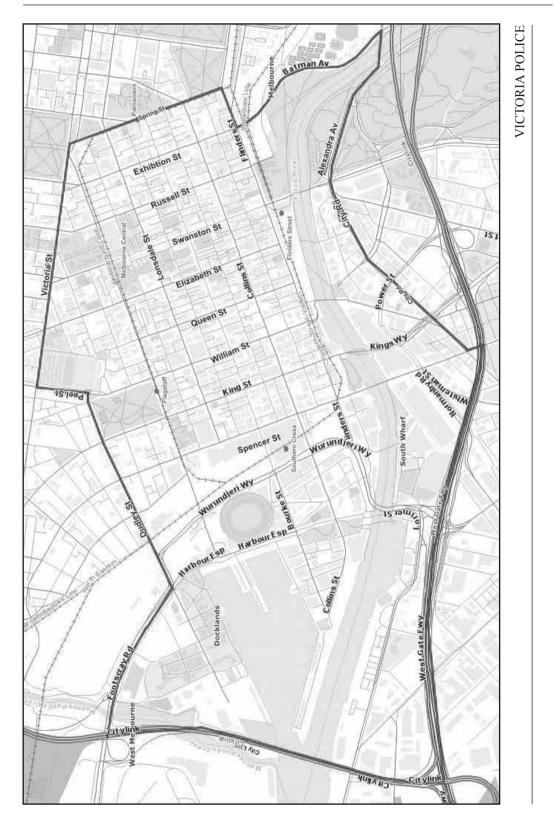
A map of the designated area can be found at: http://www.police.vic.gov.au/content. asp?Document_ID=49532

This declaration will operate on Friday 26 January 2018 at 9.00 am to Friday 26 January 2018 at 9.00 pm.

During these times members of the police force are authorised to exercise the following powers:

- (a) in a public place in the designated area, without warrant, stop and search for weapons:
 - (i) any person;
 - (ii) anything in the possession or control of the person;
 - (iii) any vehicle with a person in or on the vehicle; and
 - (iv) anything in or on such vehicle;
- (b) detain a person or vehicle for so long as is reasonably necessary to conduct a search;
- (c) seize and detain any item the member reasonably suspects is a weapon; and
- (d) request a person who is the subject of a full search to disclose his or her identity; and
- (e) direct a person to leave the designated area if the police officer reasonably believes the person is wearing the face covering primarily to
 - (i) conceal their identity; or
 - (ii) to protect them from the effects of a crowd control substance; and
 - the person refuses to remove the face covering when requested to do so;
- (f) direct the person to leave the designated area if the police officer reasonably believes the person intends to engage in conduct that would constitute an affray (section 195H Crimes Act 1958) or violent disorder (section 195I Crimes Act 1958).

SPECIAL



Control of Weapons Act 1990

DECLARATION OF DESIGNATED AREA UNDER SECTION 10D(1)

The Assistant Commissioner, Southern Metro Region, acting as a delegate of the Chief Commissioner of Police under section 10D(1) of the **Control of Weapons Act 1990**, declares as a designated area in all public places within the City of Port Phillip that is within the area bounded by and including, Dockside Drive and Port Phillip low tide mark, to the intersection of Empress Road and Webb Dock Drive, to the intersection of Empress Road and Webb Dock Drive, to the intersection of Todd Road and Williamstown Road, to the intersection of Todd Road and The Boulevard, to the intersection of The Boulevard and Beach Street, to the intersection of Beach Street and Beaconsfield Parade, to the intersection of Beaconsfield Parade and Fitzroy Street, to the intersection of Fitzroy Street and Princes Street, to the intersection of Blessington Street, to the intersection of Beasington Street and Marine Parade, Blessington Street to the Port Phillip Bay low tide mark, to the Port Phillip Bay low tide mark and Dockside Drive. For the removal of doubt this area includes Luna Park, St Kilda Pier, St Kilda Marina, the St Kilda Foreshore Reserve and Catani Gardens. (Road has the same meaning as in section 3 of the **Road Safety Act 1986**.)

A map of the designated area can be found at: http://www.police.vic.gov.au/content. asp?Document_ID=49533

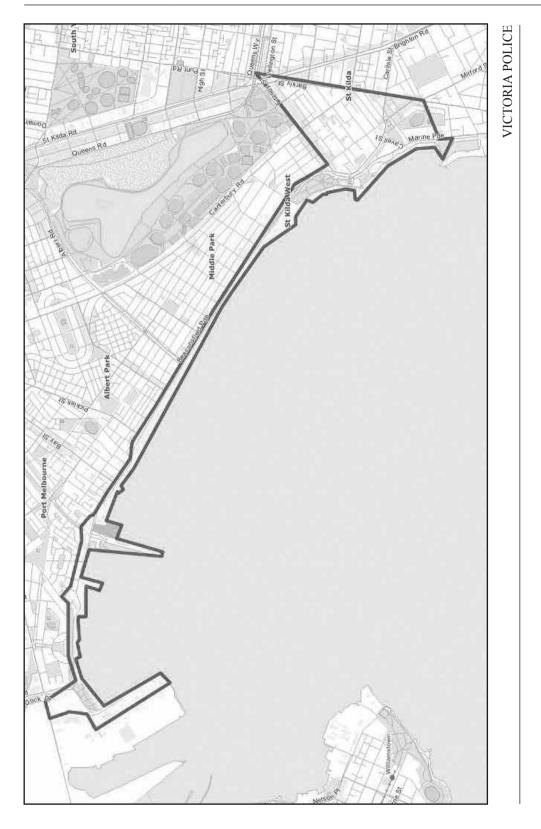
This declaration will operate on Friday 26 January 2018 at 12.00 pm (noon) to Friday 26 January 2018 at 11.59 pm.

During these times members of the police force are authorised to exercise the following powers:

- (a) in a public place in the designated area, without warrant, stop and search for weapons:
 - (i) any person;
 - (ii) anything in the possession or control of the person;
 - (iii) any vehicle with a person in or on the vehicle; and
 - (iv) anything in or on such vehicle;
- (b) detain a person or vehicle for so long as is reasonably necessary to conduct a search;
- (c) seize and detain any item the member reasonably suspects is a weapon; and
- (d) request a person who is the subject of a full search to disclose his or her identity; and
- (e) direct a person to leave the designated area if the police officer reasonably believes the person is wearing the face covering primarily to
 - (i) conceal their identity; or
 - (ii) to protect them from the effects of a crowd control substance; and

the person refuses to remove the face covering when requested to do so;

(f) direct the person to leave the designated area if the police officer reasonably believes the person intends to engage in conduct that would constitute an affray (section 195H **Crimes Act 1958**) or violent disorder (section 195I **Crimes Act 1958**).



Control of Weapons Act 1990

DECLARATION OF DESIGNATED AREA UNDER SECTION 10D(1)

The Assistant Commissioner, Southern Metro Region, acting as a delegate of the Chief Commissioner of Police under section 10D(1) of the **Control of Weapons Act 1990**, declares as a designated area in all public places within the City of Stonnington that is within the area bounded by and including, Domain Road and Punt Road, to the intersection of Domain Road and Darling Street, to the intersection of Darling Street and Yarra River, to the intersection of Yarra River and River Street, to the intersection of River Street and Toorak Road, to the intersection of Toorak Road and Surrey Road, to the intersection of Surrey Road and High Street, to the intersection of High Street and Punt Road, to the intersection of Punt Road and Domain Road. For the removal of doubt this area includes South Yarra Railway Station. (Road has the same meaning as in section 3 of the **Road Safety Act 1986**.)

A map of the designated area can be found at: http://www.police.vic.gov.au/content. asp?Document_ID=49531

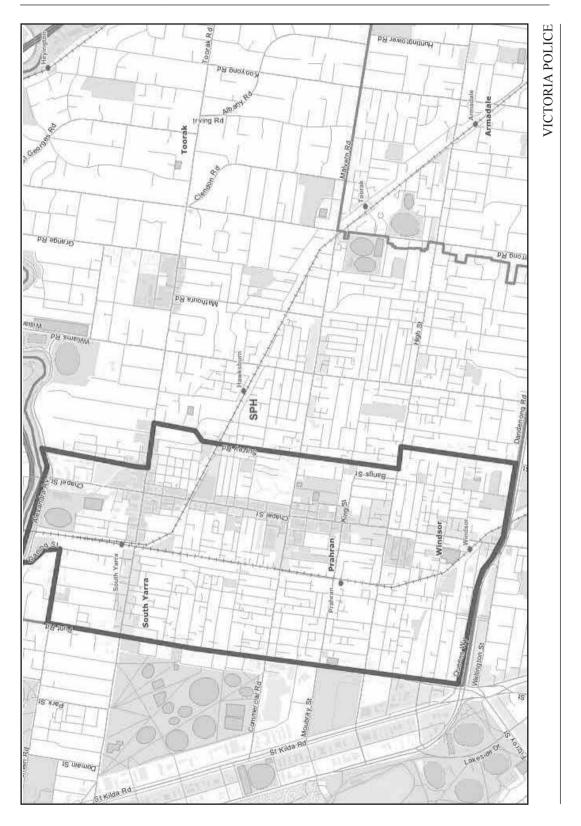
This declaration will operate on Friday 26 January 2018 at 12.00 pm (noon) to Friday 26 January 2018 at 11.59 pm.

During these times members of the police force are authorised to exercise the following powers:

- (a) in a public place in the designated area, without warrant, stop and search for weapons:
 - (i) any person;
 - (ii) anything in the possession or control of the person;
 - (iii) any vehicle with a person in or on the vehicle; and
 - (iv) anything in or on such vehicle;
- (b) detain a person or vehicle for so long as is reasonably necessary to conduct a search;
- (c) seize and detain any item the member reasonably suspects is a weapon; and
- (d) request a person who is the subject of a full search to disclose his or her identity; and
- (e) direct a person to leave the designated area if the police officer reasonably believes the person is wearing the face covering primarily to
 - (i) conceal their identity; or
 - (ii) to protect them from the effects of a crowd control substance; and

the person refuses to remove the face covering when requested to do so;

(f) direct the person to leave the designated area if the police officer reasonably believes the person intends to engage in conduct that would constitute an affray (section 195H Crimes Act 1958) or violent disorder (section 195I Crimes Act 1958).



This page was left blank intentionally

bluestar * PRINT

The *Victoria Government Gazette* is published by Blue Star Print with the authority of the Government Printer for the State of Victoria

© State of Victoria 2018

This publication is copyright. No part may be reproduced by any process except in accordance with the provisions of the Copyright Act.

Address all enquiries to the Government Printer for the State of Victoria Level 2, 1 Macarthur Street Melbourne 3002 Victoria Australia

How To Order

	Retail & Mail Sales	Victoria Government Gazette Ground Floor, Building 8, 658 Church Street, Richmond 3121
		DX 106 Melbourne
	Telephone	(03) 8523 4601
FAX	Fax	(03) 9600 0478
	email	gazette@bluestargroup.com.au

Price Code A