

Victoria Government Gazette

No. S 562 Thursday 13 December 2018 By Authority of Victorian Government Printer

Road Management Act 2004 ROAD DECLARATIONS

ROAD DECLARATIONS

VicRoads, pursuant to sections 11 and 14 of the **Road Management Act 2004**, upon publication of this notice revokes and declares the roads described in Schedule A and on the plans attached.

VicRoads also authorises the freeway access points described in Schedule B and on the plans attached.

The effects of these Road Declarations on road names are described in Table 1.

SCHEDULE A

FREEWAY

a) Those parts of Princes Freeway identified by hatching on the plans numbered GP23677 and GP23677A are revoked and declared as described in the legend in the said plans.

ARTERIAL ROAD

- b) Those parts of High Street identified by hatching on the plan numbered GP18533A are declared as described in the legend in the said plan.
- c) Those parts of Koo-Wee-Rup–Longwarry Road identified by hatching on the plan numbered GP23677B are declared as described in the legend in the said plan.

SCHEDULE B

Plan No. (Identifier)	Purpose of Access Point	Authorised Users
GP23677 (AA1)	Authorised Electricity Utility Access Point	Authorised Electricity Utility
GP23677 (AA2)	Private Access Point	Lot 1 & 2 PS519754
GP23677A (AA3)	Private Access Point	Reserve No. 1 & Lot 2 PS519753
GP23677 (AA4)	Private Access Point	Reserve No. 1, Lot 1 & 2 PS519754
GP23677A (AA5)	Private Access Point	Reserve No. 1 & Lot 2 PS519753
GP23677 (AA6)	Private Access Point	PC369637
GP23677A (AA7)	Authorised Gas and Water Utility Access Points	Authorised Gas and Water Utility/ies
GP23677A (AA8)	Authorised Gas and Water Utility Access Points	Authorised Gas and Water Utility/ies
GP23677A (AA9)	Private Access Point	Lot 4 on TP246132 Only
mi · .	4 1 1 0 4 4 1 1	1 137 D 1 14.1

The access points are authorised for the time being only and VicRoads may withdraw the authorisation at any time it so desires.

TABLE 1

EFFECTS ON ROAD NAMES

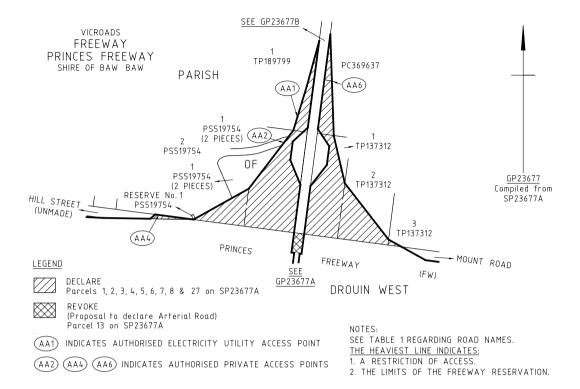
- 1. Names in Column 2 are existing Vicmap Address names, which are unaffected by this notice.
- 2. Names in Column 1 are for VicRoads administrative purposes only and are independent of names in Column 2.
- 3. Names in Column 2 may not apply to the entire length of the road and are for general information only.

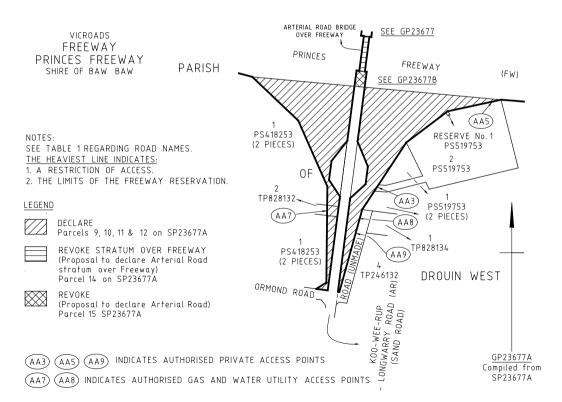
FREEWAY

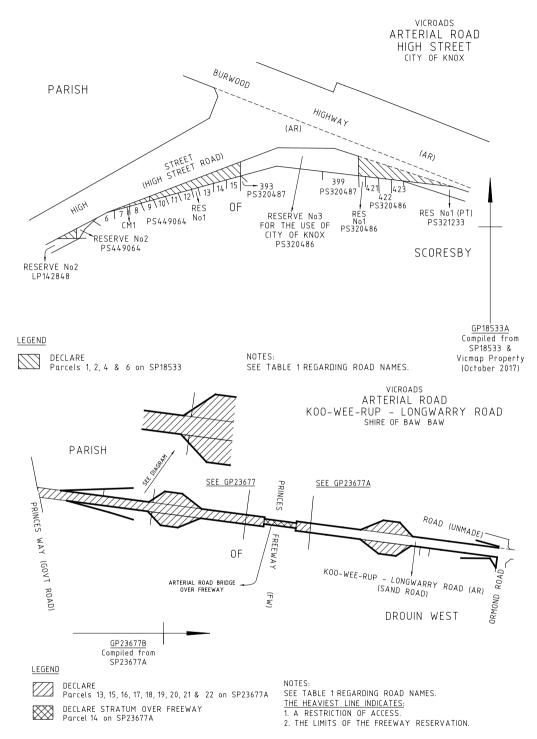
GP Number	VicRoads Administrative Road Name Column 1	Vicmap Address Road Name (for property addressing purposes) Column 2
GP23677 GP23677A	Princes Freeway	Not detailed – Road boundary adjustments only

ARTERIAL ROAD

GP Number	VicRoads Administrative Road Name Column 1	Vicmap Address Road Name (for property addressing purposes) Column 2
GP18533A	High Street	Not detailed – Road boundary adjustments only
GP23677B	Koo-Wee-Rup-Longwarry Road	Not detailed – Road boundary adjustments only







Dated 9 December 2018

ROBYN SEYMOUR Acting Deputy Chief Executive VicRoads This page was left blank intentionally

This page was left blank intentionally

This page was left blank intentionally

bluestar***PRINT

The Victoria Government Gazette is published by Blue Star Print with the authority of the Government Printer for the State of Victoria

© State of Victoria 2018

This publication is copyright. No part may be reproduced by any process except in accordance with the provisions of the Copyright Act.

Address all enquiries to the Government Printer for the State of Victoria
Level 2, 1 Macarthur Street
Melbourne 3002
Victoria Australia

How To Order			
Retail & Mail Sales	Victoria Government Gazette Ground Floor, Building 8, 658 Church Street, Richmond 3121		
Telephone	DX 106 Melbourne (03) 8523 4601		
Fax email	(03) 9600 0478 gazette@bluestargroup.com.au		
	Retail & Mail Sales Telephone Fax		