

Victoria Government Gazette

No. S 58 Tuesday 20 February 2018 By Authority of Victorian Government Printer

Road Management Act 2004

ROAD DECLARATIONS AND DISCONTINUANCES

ROAD DECLARATIONS

VicRoads, pursuant to sections 11 and 14 of the **Road Management Act 2004**, upon publication of this notice declares, revokes or renames the roads described in Schedule A and on the plans attached.

ROAD DISCONTINUANCES

VicRoads, pursuant to section 12 of the **Road Management Act 2004**, upon publication of this notice discontinues the parts of the road described in Schedule B and on the plan attached and approves the sale of the surplus land as provided in section 94 of the **Transport Integration Act 2010** and as delegated by the Minister for Roads under section 31 of the latter said Act.

The effects of these Road Declarations and Discontinuances on road names are described in Table 1.

SCHEDULE A

FREEWAY

a) Those parts of Princes Freeway identified by hatching on the plans numbered GP23391, GP23392, GP23228, GP23393 and GP23394 are declared as described in the legend in the said plans.

ARTERIAL ROAD

- b) That part of Surf Coast Highway identified by hatching on the plan numbered GP22750 is declared as described in the legend in the said plan.
- c) Those parts of Baanip Boulevard identified by hatching on the plans numbered GP22749 GP22751, GP22754, GP22756, GP22757, GP23456 and GP22758 are declared as described in the legend in the said plans.
- d) Those parts of Anglesea Road identified by hatching on the plans numbered GP23392A, GP22144 and GP22145 are declared or revoked as described in the legend in the said plans.
- e) That part of Princes Highway identified by hatching on the plan numbered GP23395 is declared as described in the legend in the said plan.
- f) That part of Waurn Ponds Drive identified by hatching and heavy line on the plan numbered GP343AR is renamed as described in the legend in the said plan.

MUNICIPAL ROAD

- g) Those parts of Hams Road and McPherson Road identified by hatching on the plan numbered GP23391A are declared as described in the legend in the said plan.
- h) Those parts of Drayton Road identified by hatching on the plan numbered GP23395A are declared as described in the legend in the said plan.

SCHEDULE B

ROAD

a) Those parts of Anglesea Road identified by hatching on the plan numbered GP22144 are discontinued as described in the legend in the said plan.

SPECIAL

TABLE 1

EFFECTS ON ROAD NAMES

- 1. Names in Column 2 are existing Vicmap Address names, which are unaffected by this notice.
- 2. Names in Column 1 are for VicRoads administrative purposes only and are independent of names in Column 2.
- 3. Names in Column 2 may not apply to the whole length of the road and are for general information only.

FREEWAY

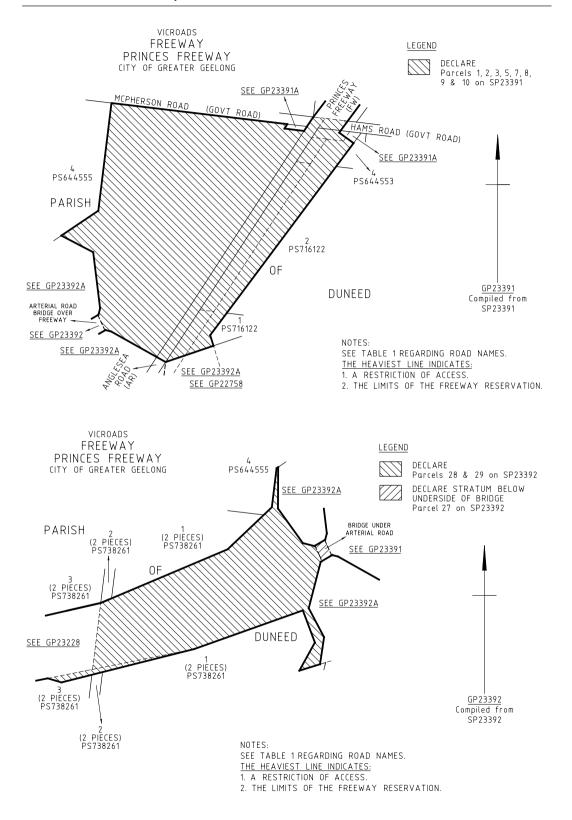
GP Number	VicRoads Administrative Road Name Column 1	Vicmap Address Road Name (for property addressing purposes) Column 2
GP23391 GP23392 GP23228 GP23393 GP23394	Princes Freeway	Not Applicable

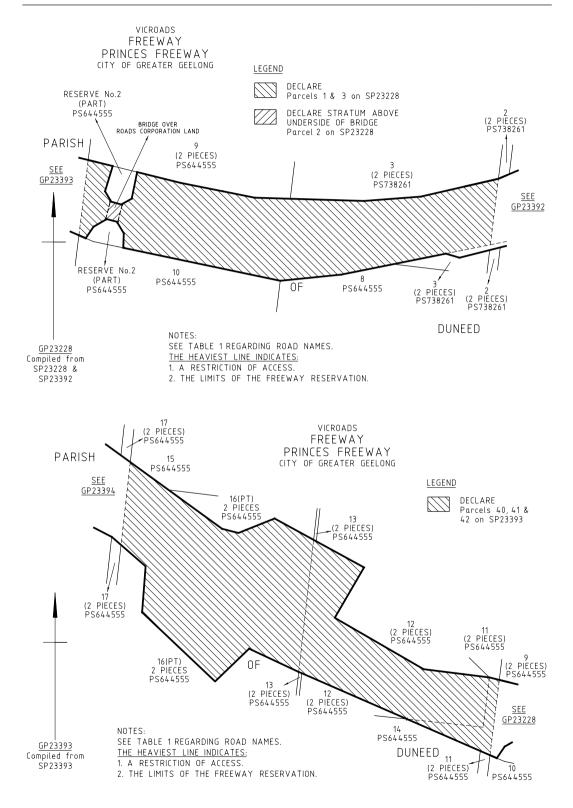
ARTERIAL ROAD

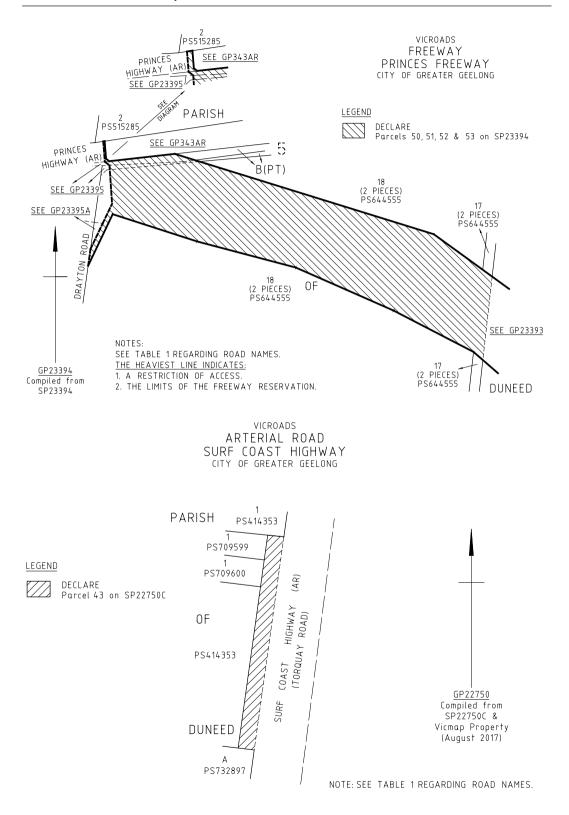
GP Number	VicRoads Administrative Road Name Column 1	Vicmap Address Road Name (for property addressing purposes) Column 2
GP22750	Surf Coast Highway	Torquay Road
GP22749 GP22751 GP22754 GP22756 GP22757 GP23456 GP22758	Baanip Boulevard	Not Applicable
GP23392A GP22144 GP22145	Anglesea Road Note: Former administrative names cease where revoked	Anglesea Road
GP23395	Princes Highway	Princes Highway
GP343AR	Waurn Ponds Drive	Waurn Ponds Drive

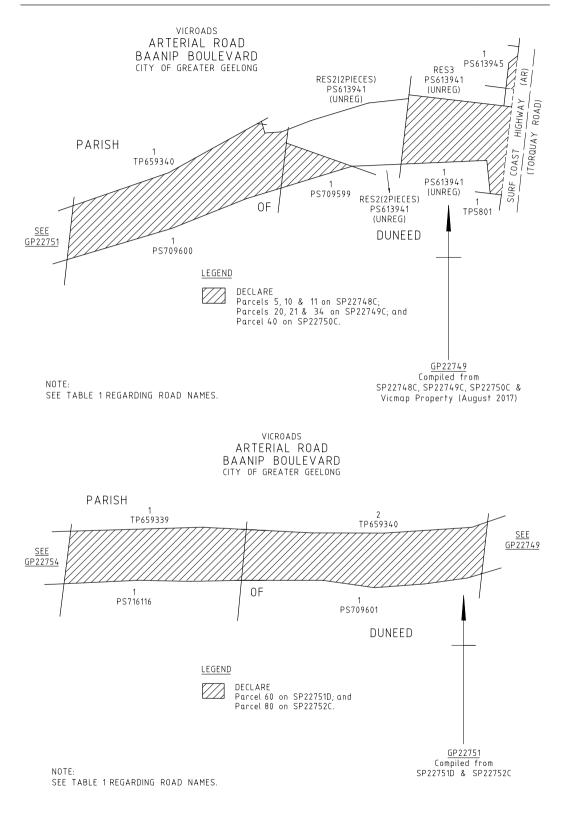
MUNICIPAL ROAD

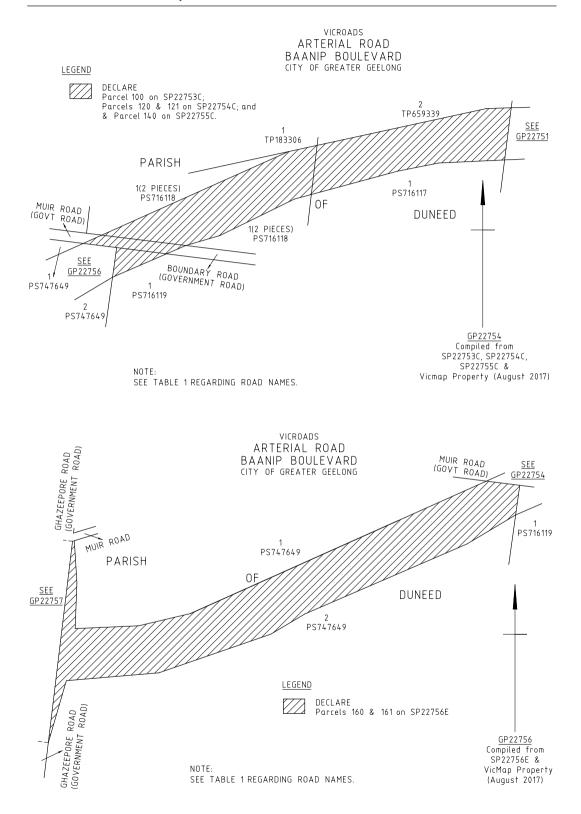
GP Number	VicRoads Administrative Road Name Column 1	Vicmap Address Road Name (for property addressing purposes) Column 2
GP23391A	Not applicable	Not detailed – Road boundary adjustments only
GP23395A	Not applicable	Not detailed – Road boundary adjustments only

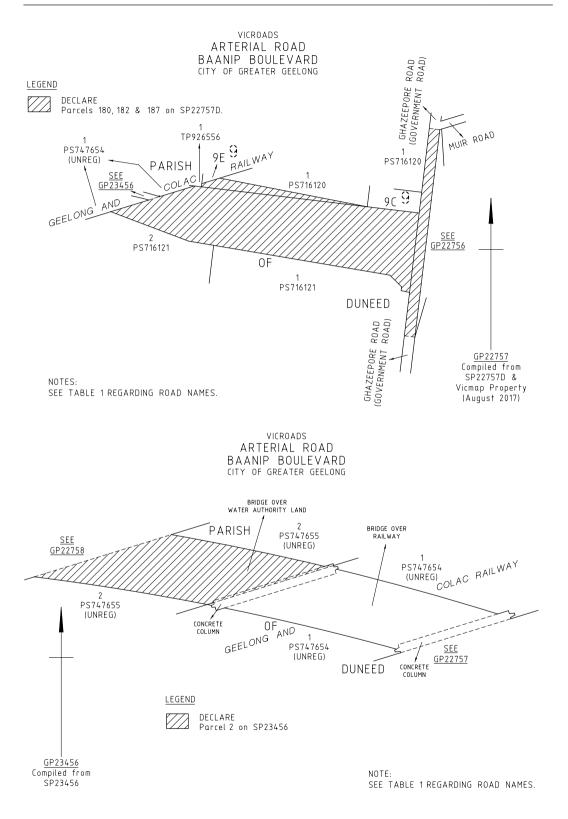


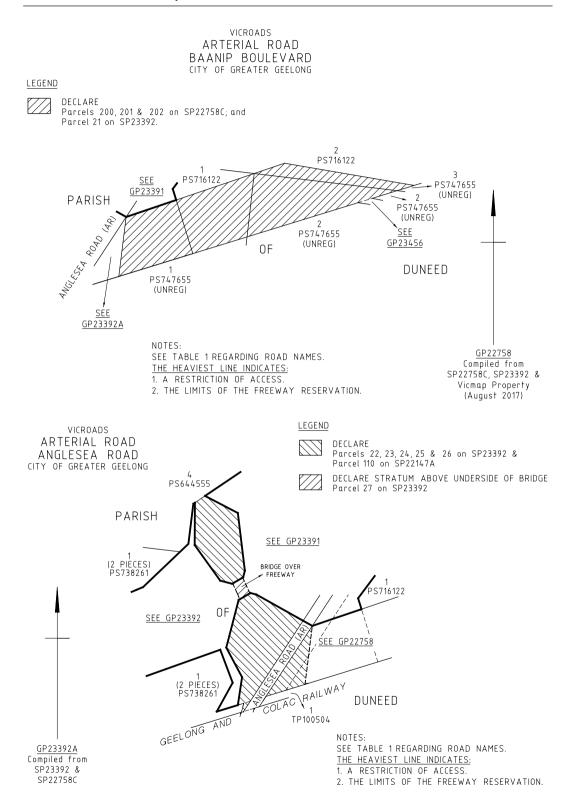


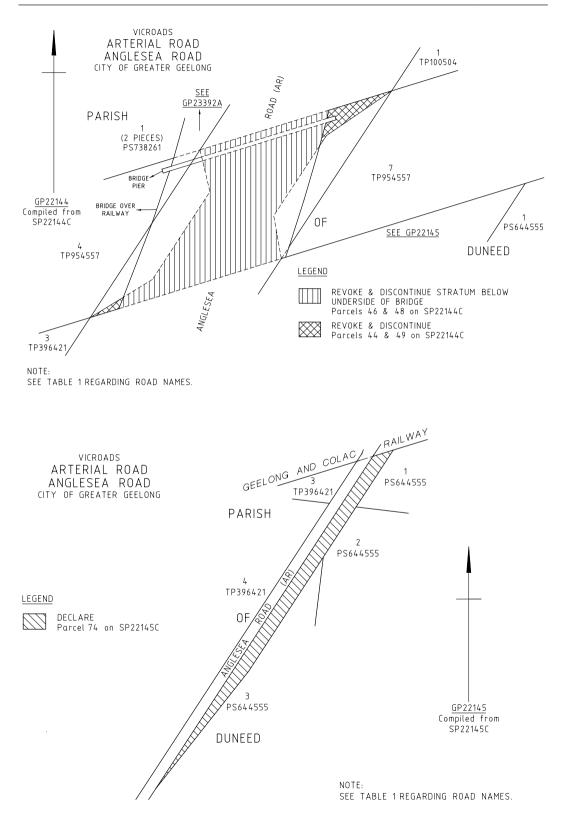


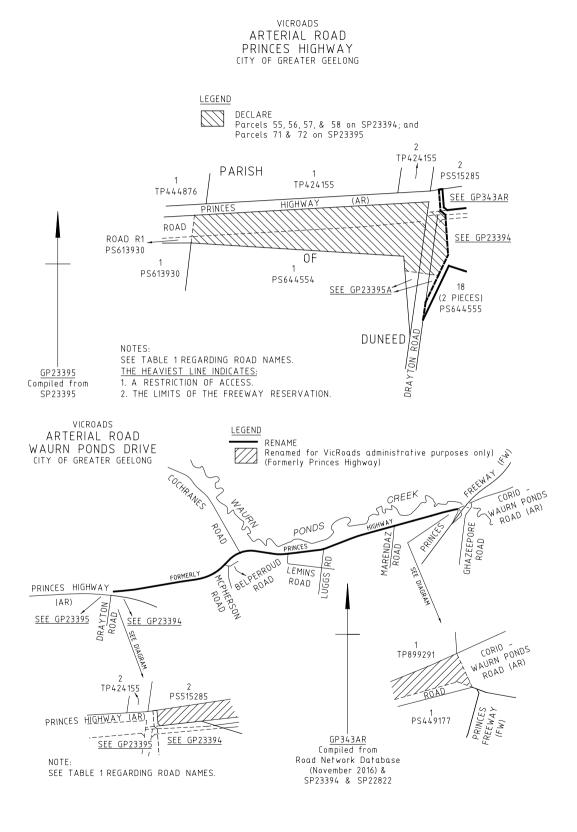


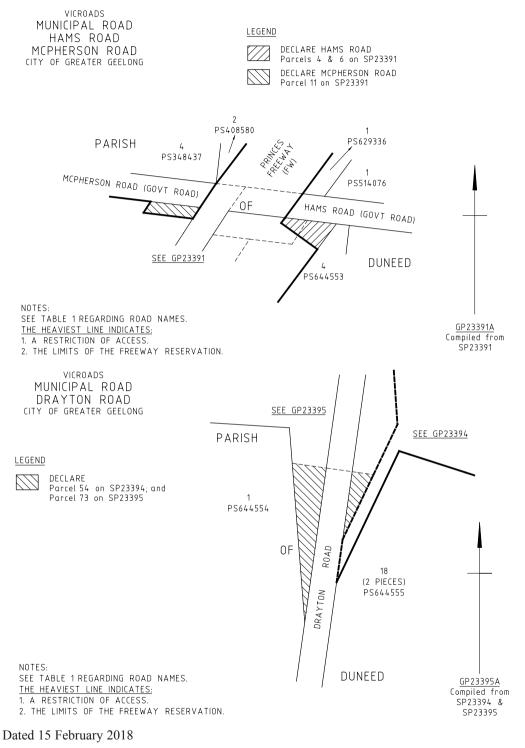












PETER TODD Acting Chief Executive VicRoads This page was left blank intentionally

This page was left blank intentionally

bluestar * PRINT

The *Victoria Government Gazette* is published by Blue Star Print with the authority of the Government Printer for the State of Victoria

© State of Victoria 2018

This publication is copyright. No part may be reproduced by any process except in accordance with the provisions of the Copyright Act.

Address all enquiries to the Government Printer for the State of Victoria Level 2, 1 Macarthur Street Melbourne 3002 Victoria Australia

How To Order

	Retail & Mail Sales	Victoria Government Gazette Ground Floor, Building 8, 658 Church Street, Richmond 3121
		DX 106 Melbourne
	Telephone	(03) 8523 4601
FAX	Fax	(03) 9600 0478
	email	gazette@bluestargroup.com.au

Price Code A