

Victoria Government Gazette

No. S 84 Thursday 1 March 2018 By Authority of Victorian Government Printer

Road Management Act 2004

ROAD DECLARATIONS AND DISCONTINUANCES

ROAD DECLARATIONS

VicRoads, pursuant to sections 11 and 14 of the **Road Management Act 2004**, upon publication of this notice revokes, renames and declares the roads described in Schedule A and on the plans attached. VicRoads also authorises the access points described in Schedule B and on the plans attached.

ROAD DISCONTINUANCES

VicRoads, pursuant to section 12 of the **Road Management Act 2004**, upon publication of this notice discontinues the roads or parts of the roads described in Schedule C and on the plans attached and approves the sale of the surplus land as provided in section 94 of the **Transport Integration Act 2010** and as delegated by the Minister for Roads under section 31 of the latter said Act.

The effects of these Road Declarations and Discontinuances on road names are described in Table 1.

SCHEDULE A

FREEWAY

a) Those parts of Hume Freeway identified by hatching on the plans numbered GP21724 and GP21724A are declared or revoked as described in the legend in the said plan.

ARTERIAL ROAD

- b) Those parts of Princes Highway identified by hatching on the plans numbered GP22817, GP23436, GP23437, GP23439, GP23441, GP22854B, GP22858B, GP23386, GP23387, GP22164A and GP22165 are declared as described in the legend in the said plans.
- c) That part of Maffra-Rosedale Road identified by hatching on the plan numbered GP23388 is declared as described in the legend in the said plan.
- d) That part of Doncaster Road identified by hatching on the plan numbered GP23401 is declared as described in the legend in the said plan.
- e) That part of Warburton Highway identified by hatching on the plan numbered GP20223 is declared or renamed as described in the legend in the said plan.
- f) That part of Ararat–St Arnaud Road identified by hatching on the plan numbered GP23370 is declared as described in the legend in the said plan.
- g) Those parts of Wimmera Highway identified by hatching on the plan numbered GP23370 are declared or renamed as described in the legend in the said plan.

MUNICIPAL ROAD

- h) That part of Lock Road identified by hatching on the plan numbered GP23370A is declared as described in the legend in the said plan.
- i) That part of Road identified by hatching on the plan numbered GP22267 is declared as described in the legend in the said plan.

SPECIAL

SCHEDULE B

Plan No. (Identifier)	Purpose of Access Point	Authorised Users
GP21724A (AA3)	Railway Access	Railway Authority Only

The access points are authorised for the time being only and VicRoads may withdraw the authorisation at any time it so desires.

SCHEDULE C

ROAD

a) Those parts of Hume Freeway identified by hatching on the plan numbered GP21724 are discontinued as described in the legend in the said plan.

TABLE 1

EFFECTS ON ROAD NAMES

- 1. Names in Column 2 are existing Vicmap Address names, which are unaffected by this notice.
- 2. Names in Column 1 are for VicRoads administrative purposes only and are independent of names in Column 2.
- 3. Names in Column 2 may not apply to the whole length of the road and are for general information only.

FREEWAY

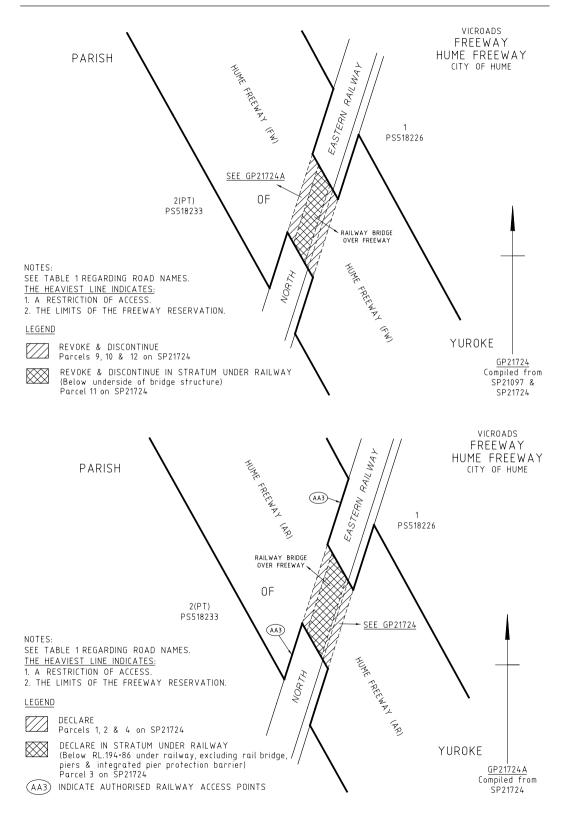
GP Number	VicRoads Administrative Road Name Column 1	Vicmap Address Road Name (for property addressing purposes) Column 2
GP21724 GP21724A	Hume Freeway	Not Applicable

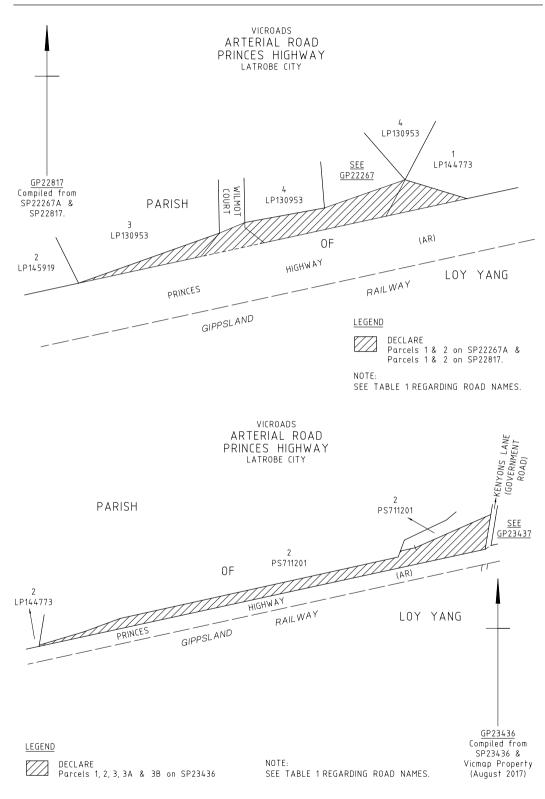
GP Number	VicRoads Administrative Road Name Column 1	Vicmap Address Road Name (for property addressing purposes) Column 2
GP22817 GP23436 GP23437 GP23439 GP23441 GP22854B GP22858B GP23386 GP23387 GP22164A GP22165	Princes Highway	Not detailed – Road boundary adjustments only
GP23388	Maffra – Rosedale Road	Not detailed – Road boundary adjustments only
GP23401	Doncaster Road	Not detailed – Road boundary adjustments only
GP20223	Warburton Highway	Clegg Road, Warburton Highway
GP23370	Ararat – St Arnaud Road	Ararat – St Arnaud Road, Wimmera Highway, Lock Road

ARTERIAL ROAD

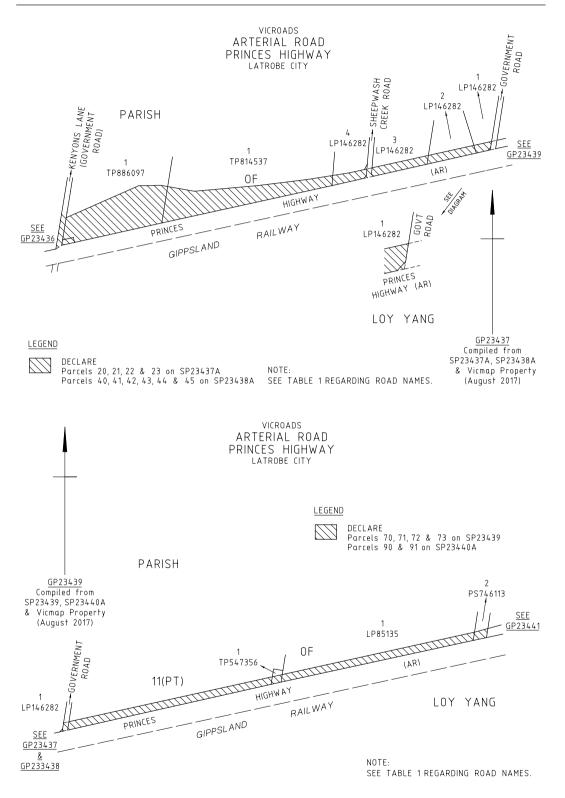
MUNICIPAL ROAD

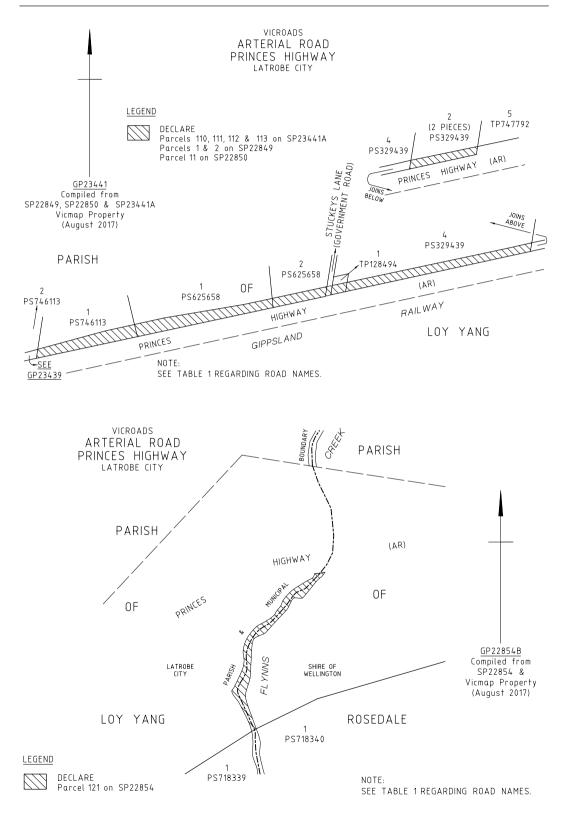
GP Number	VicRoads Administrative Road Name Column 1	Vicmap Address Road Name (for property addressing purposes) Column 2
GP23370A	Not applicable	Not detailed – Road boundary adjustments only
GP22267	Not applicable	Not detailed



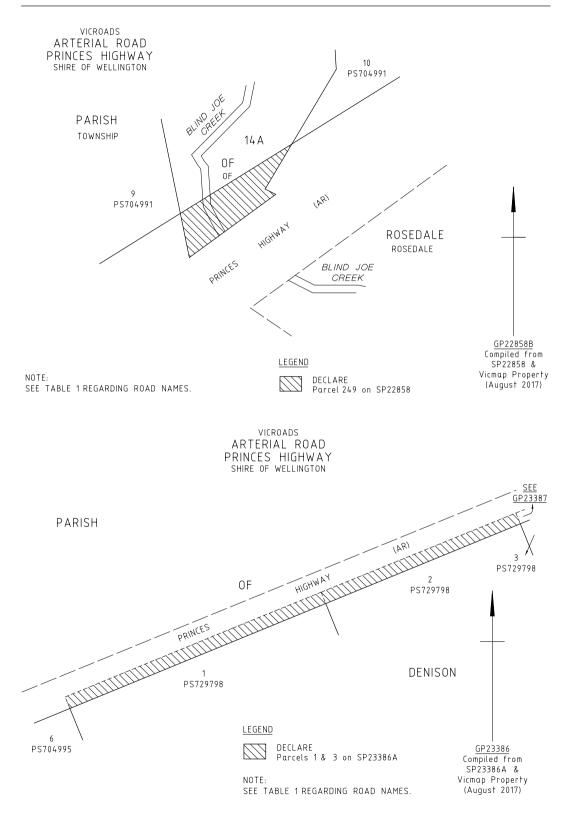


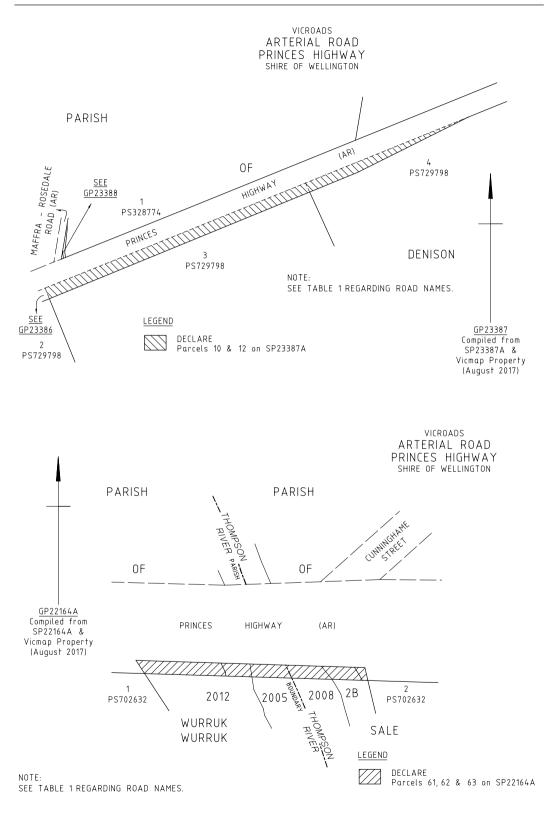
5



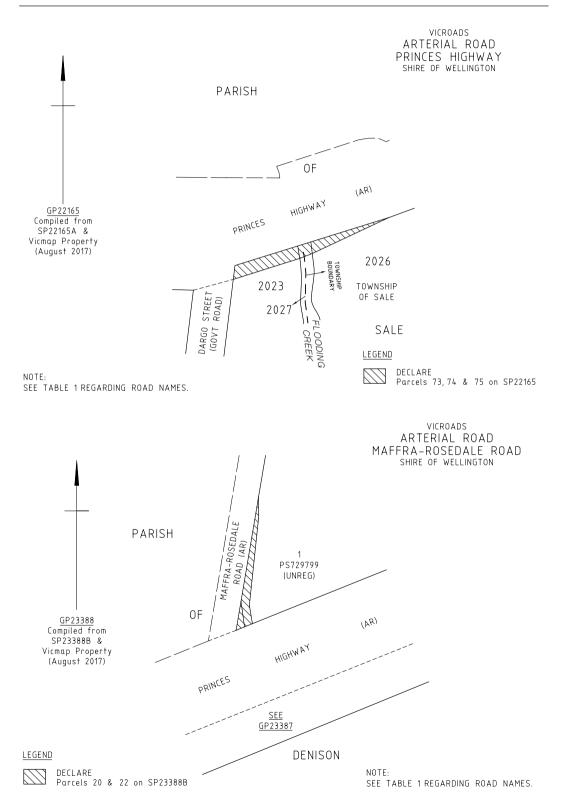


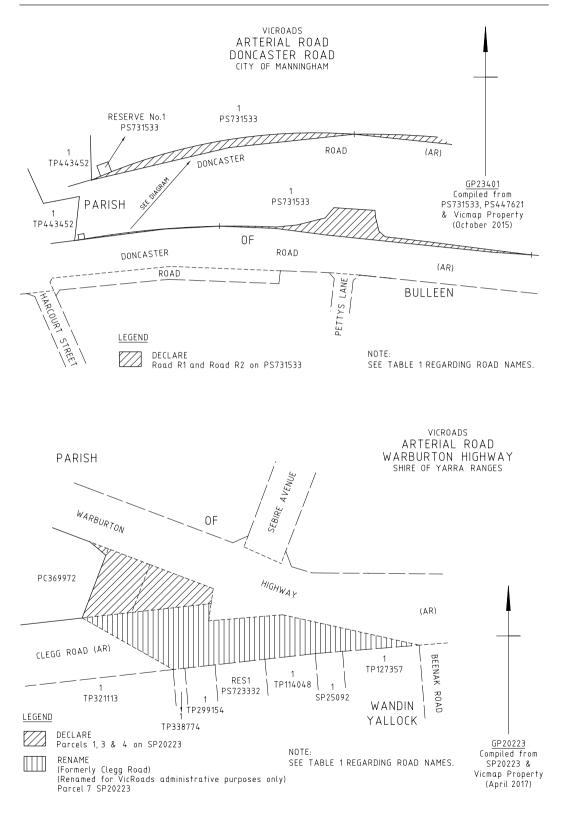
7

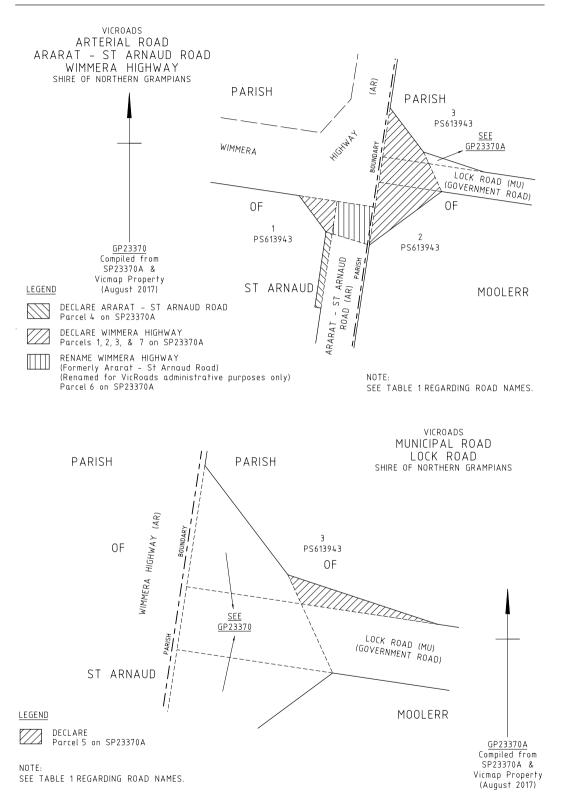


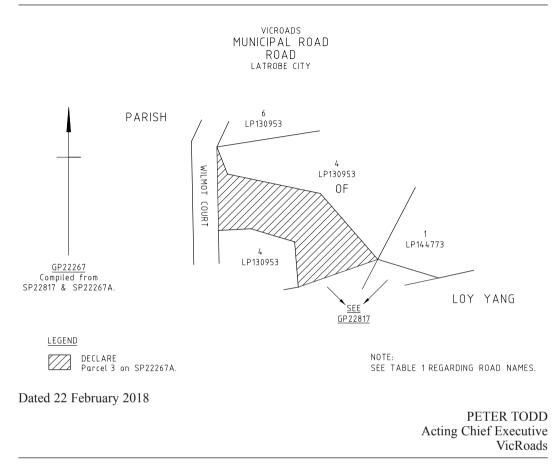


9









This page was left blank intentionally

This page was left blank intentionally

bluestar * PRINT

The *Victoria Government Gazette* is published by Blue Star Print with the authority of the Government Printer for the State of Victoria

© State of Victoria 2018

This publication is copyright. No part may be reproduced by any process except in accordance with the provisions of the Copyright Act.

Address all enquiries to the Government Printer for the State of Victoria Level 2, 1 Macarthur Street Melbourne 3002 Victoria Australia

How To Order

	Retail & Mail Sales	Victoria Government Gazette Ground Floor, Building 8, 658 Church Street, Richmond 3121
		DX 106 Melbourne
	Telephone	(03) 8523 4601
FAX	Fax	(03) 9600 0478
	email	gazette@bluestargroup.com.au

Price Code A