

Victoria Government Gazette

No. S 200 Tuesday 1 May 2018

By Authority of Victorian Government Printer

Road Management Act 2004

ROAD DECLARATIONS

VicRoads, pursuant to sections 11 and 14 of the **Road Management Act 2004**, upon publication of this notice declares, revokes or renames the roads described in Schedule A and on the plans attached. VicRoads also withdraws the access points described in Schedule B and on the plans attached.

The effects of these Road Declarations on road names are described in Table 1.

SCHEDULE A

FREEWAY

a) That part of Princes Freeway identified by hatching on the plan numbered GP22543B is declared as described in the legend in the said plan.

ARTERIAL ROAD

- b) Those parts of Cardinia Road identified by hatching on the plans numbered GP23432 and GP22543C are declared as described in the legend in the said plans.
- c) Those parts of South Gippsland Highway identified by hatching on the plans numbered GP23545 and GP23545A are declared, revoked or renamed as described in the legend in the said plans.
- d) Those parts of Bass Highway identified by hatching on the plan numbered GP23545 are renamed as described in the legend in the said plan.

MUNICIPAL ROAD

e) Those parts of Bair Street identified by hatching on the plans numbered GP23545B are declared as described in the legend in the said plans.

SCHEDULE B

Plan No. (Identifier)	Purpose of Access Point	Authorised Users
GP23786 (AAW) Points G, H, L and M on Access Authorisation Plan number 73871A.	Withdrawn	N/A
GP23787 (AAW) Points Q, R, and V on Access Authorisation Plan number 73872A.	Withdrawn	N/A
GP23787A (AAW) Points W, X and Y on Access Authorisation Plan number 73872A	Withdrawn	N/A
GP23788 (AAW) Points AA, DD, EE, HH and JJ on Access Authorisation Plan number 73872A.	Withdrawn	N/A
The access points are withdrawn.		

TABLE 1

EFFECTS ON ROAD NAMES

- 1. Names in Column 2 are existing Vicmap Address names, which are unaffected by this notice.
- 2. Names in Column 1 are for VicRoads administrative purposes only and are independent of names in Column 2.
- 3. Names in Column 2 may not apply to the whole length of the road and are for general information only.

FREEWAY

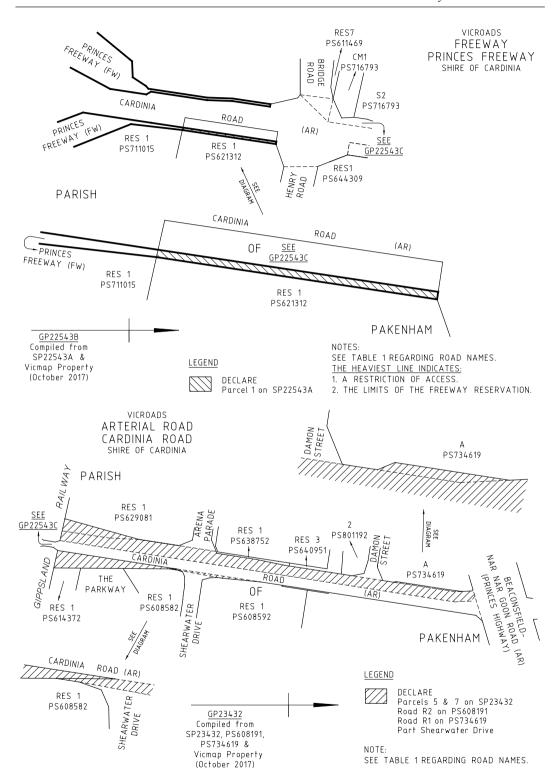
GP Number	VicRoads	Vicmap Address Road Name	
	Administrative Road Name Column 1	(for property addressing purposes) Column 2	
GP22543B	Princes Freeway	Not Applicable	

ARTERIAL ROAD

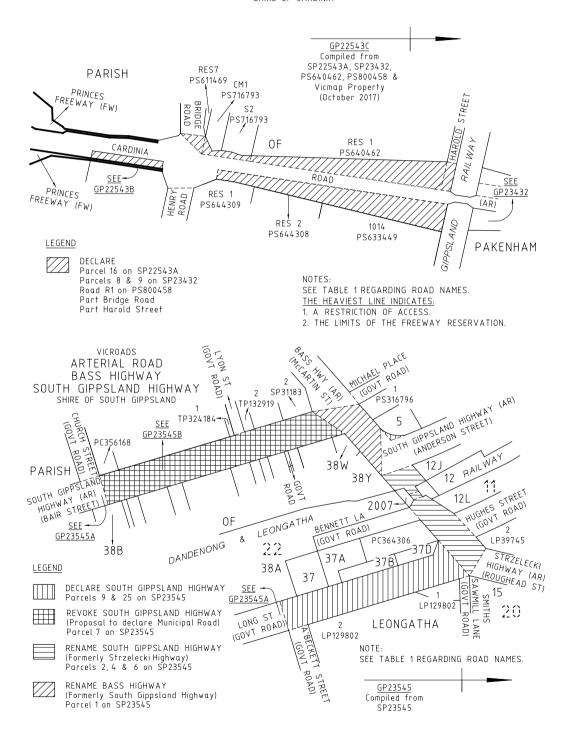
GP Number	VicRoads Administrative Road Name Column 1	Vicmap Address Road Name (for property addressing purposes) Column 2
GP23432 GP22543C	Cardinia Road	Cardinia Road Bridge Road
GP23545 GP23545A	Note: Former administrative name (South Gippsland Highway) ceases where revoked.	McCartin Street Bair Street Anderson Street Roughead Street Long Street Ogilvy Street
GP23545	Bass Highway	McCartin Street

MUNICIPAL ROAD

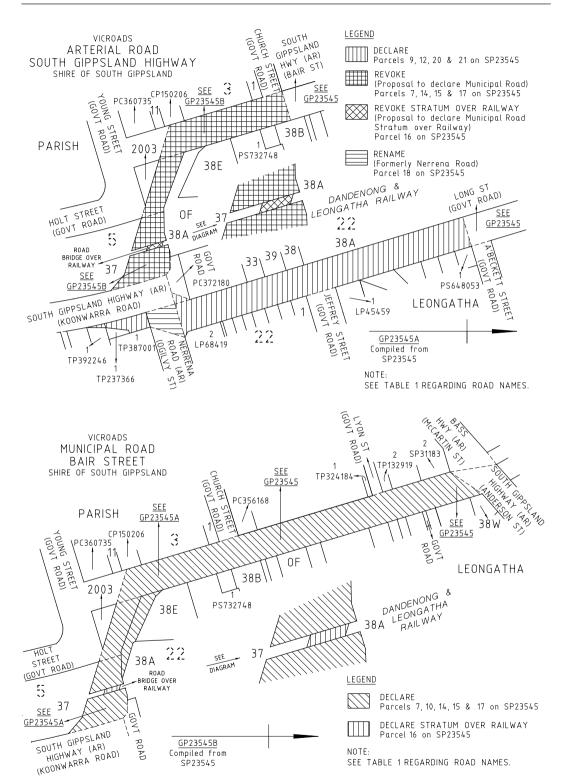
GP Number	VicRoads Administrative Road Name Column 1	Vicmap Address Road Name (for property addressing purposes) Column 2
GP23545B	Not applicable	Bair Street

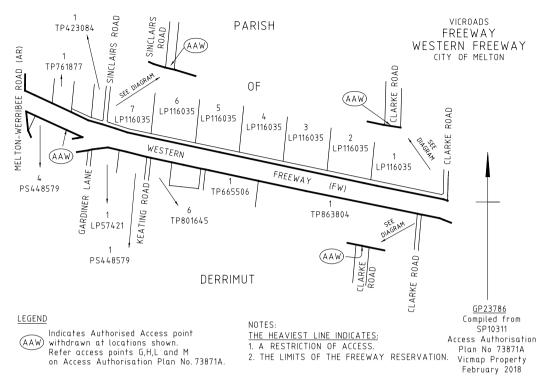


VICROADS ARTERIAL ROAD CARDINIA ROAD SHIRE OF CARDINIA



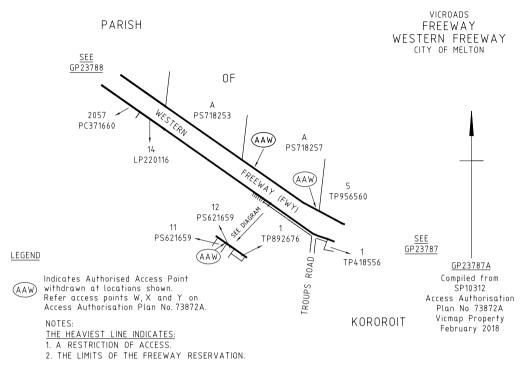
5

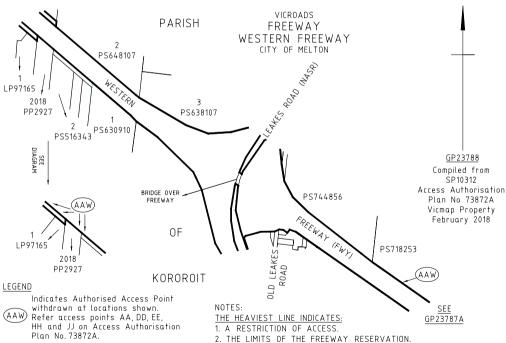




VICROADS FREEWAY LEGEND WESTERN FREEWAY
CITY OF MELTON Indicates Authorised Acceess Point Withdrawn at locations shown. Refer access points Q,R and V on (AAW) Access Authorisation Plan No. 73872A. PARISH GP23787A DEANSIDE (AAW) DRIVE NEALF DRIVE ROAD TP956560 - DEANSIDE į PARISH LP203463 WESTERN FROUPS ROAD. TP418556 1 PS414411 FREEWAY TP82908 0F LP149084 TP82900 0F NEALE ROAD TP82886 TP108817 TP82885 GOVERNMENT ROAD KOROROIT (AAW) 3 PS448579 GP23787 Compiled from SP10311, SP10312 NOTES: Access Authorisation THE HEAVIEST LINE INDICATES: DERRIMUT Plan No 73872A 1. A RESTRICTION OF ACCESS. Vicmap Property 2. THE LIMITS OF THE FREEWAY RESERVATION. February 2018

Victoria Government Gazette S 200 1 May 2018 7





Dated 25 April 2018

ROBYN SEYMOUR Acting Deputy Chief Executive VicRoads

bluestar ** PRINT

The Victoria Government Gazette is published by Blue Star Print with the authority of the Government Printer for the State of Victoria

© State of Victoria 2018

This publication is copyright. No part may be reproduced by any process except in accordance with the provisions of the Copyright Act.

Address all enquiries to the Government Printer for the State of Victoria
Level 2, 1 Macarthur Street
Melbourne 3002
Victoria Australia

How To Order				
	Retail & Mail Sales	Victoria Government Gazette Ground Floor, Building 8, 658 Church Street, Richmond 3121		
	Talambana	DX 106 Melbourne		
	Telephone	(03) 8523 4601		
FAX	Fax	(03) 9600 0478		
	email	gazette@bluestargroup.com.au		