

# Victoria Government Gazette

No. S 413 Thursday 10 October 2019 By Authority of Victorian Government Printer

### Road Management Act 2004

## ROAD DECLARATIONS AND DISCONTINUANCE

#### ROAD DECLARATIONS

VicRoads, pursuant to sections 11 and 14 of the **Road Management Act 2004**, upon publication of this notice revokes, declares and renames the roads described in Schedule A and on the plans attached.

#### ROAD DISCONTINUANCE

VicRoads, pursuant to section 12 of the **Road Management Act 2004**, upon publication of this notice discontinues the parts of the road described in Schedule B and on the plan attached and approves the sale of the surplus land as provided in section 94 of the **Transport Integration Act 2010** and as delegated by the Minister for Roads under section 31 of the latter said Act.

The effects of these Road Declarations and Road Discontinuance on road names are described in Table 1.

#### **SCHEDULE A**

#### **FREEWAY**

a) That part of Calder Freeway identified by hatching on the plan numbered GP23911 is revoked as described in the legend in the said plan.

#### ARTERIAL ROAD

- b) Those parts of Greaves Road identified by hatching on the plans numbered GP24098, GP24098A, GP24098B and GP24098C are declared or renamed as described in the legend in the said plans
- c) Those parts of Bass Highway identified by hatching on the plan numbered GP23543 are declared or renamed as described in the legend in the said plan.

#### SCHEDULE B

#### **ROAD**

a) That part of Calder Freeway identified by hatching on the plan numbered GP23911 is discontinued as described in the legend in the said plan.

## TABLE 1

## **EFFECTS ON ROAD NAMES**

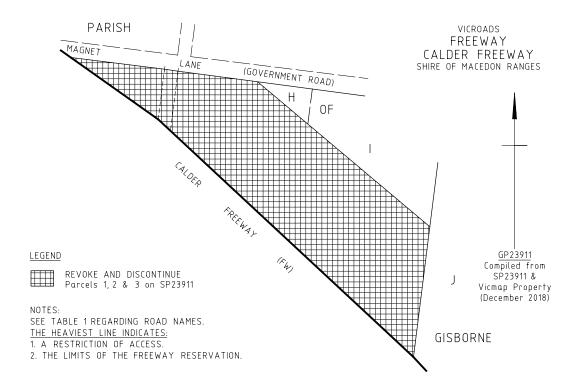
- 1. Names in Column 2 are existing Vicmap Address names, which are unaffected by this notice.
- 2. Names in Column 1 are for VicRoads administrative purposes only and are independent of names in Column 2.
- 3. Names in Column 2 may not apply to the whole length of the road and are for general information only.

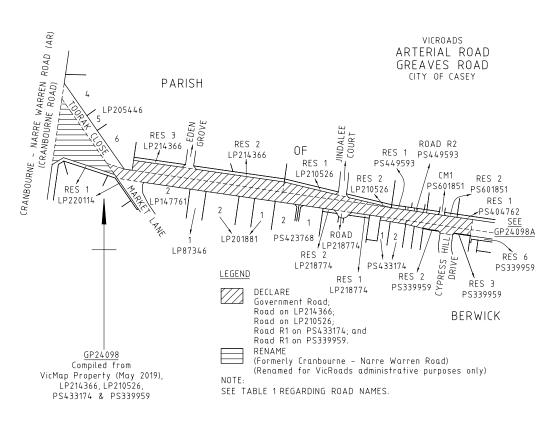
## **FREEWAY**

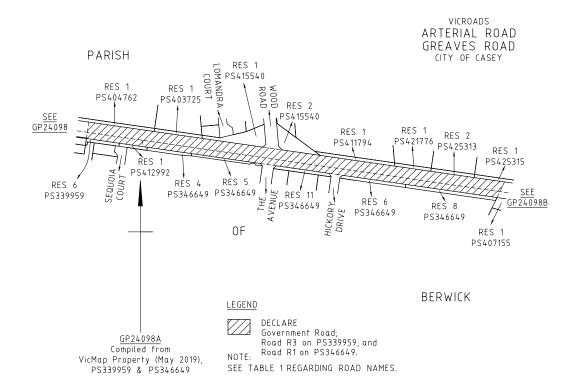
GP Number	VicRoads	Vicmap Address Road Name
	Administrative Road Name	(for property addressing purposes)
	Column 1	Column 2
GP23911	Calder Freeway	Not detailed – Road boundary
		adjustment only

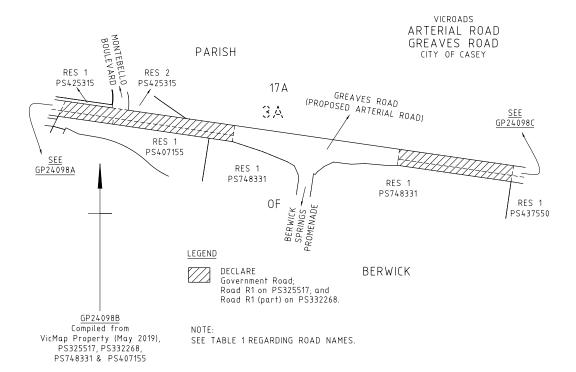
## ARTERIAL ROAD

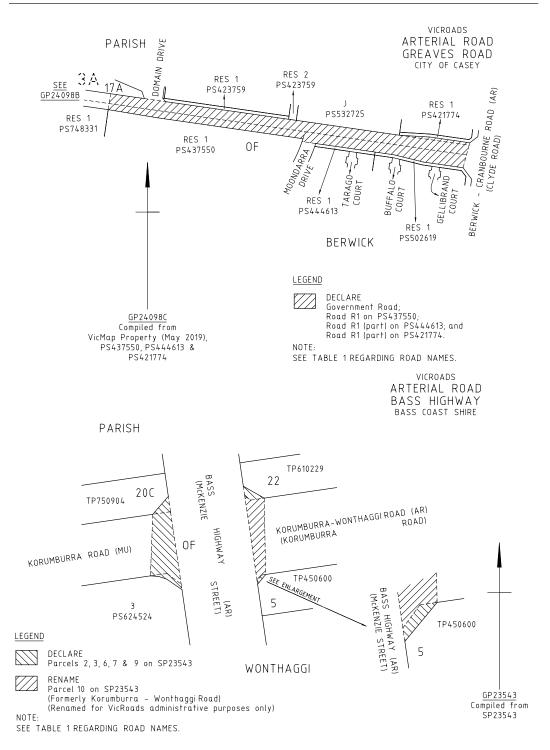
GP Number	VicRoads Administrative Road Name Column 1	Vicmap Address Road Name (for property addressing purposes) Column 2
GP24098 GP24098A GP24098B GP24098C	Greaves Road  Note: Former administrative name (Cranbourne–Narre Warren Road) ceases where renamed	Greaves Road
GP23543	Bass Highway  Note: Former administrative name (Korumburra–Wonthaggi Road) ceases where renamed	Not detailed – Road boundary adjustment only











Dated 4 October 2019

SUSAN KELSO Acting Chief Executive Officer VicRoads This page was left blank intentionally

This page was left blank intentionally

# **bluestar**\*\*\*PRINT

The *Victoria Government Gazette* is published by Blue Star Print with the authority of the Government Printer for the State of Victoria

© State of Victoria 2019

This publication is copyright. No part may be reproduced by any process except in accordance with the provisions of the Copyright Act.

Address all enquiries to the Government Printer for the State of Victoria Level 2, 1 Macarthur Street Melbourne 3002 Victoria Australia

How To Order			
Retail & Mail Sales	Victoria Government Gazette Ground Floor, Building 8, 658 Church Street, Richmond 3121		
	DX 106 Melbourne		
Telephone	(03) 8523 4601		
Fax	(03) 9600 0478		
email	gazette@bluestargroup.com.au		
	Retail & Mail Sales  Telephone Fax		