

Victoria Government Gazette

By Authority of Victorian Government Printer

No. G 10 Thursday 12 March 2020

www.gazette.vic.gov.au

TABLE OF PROVISIONS

Private	Advertisements	
FIIVAIC	Auvenisements	

Estates of Deceased Persons	
A. B. Natoli Pty	48
AMJ Legal Pty Ltd	48
Arthur J. Dines & Co.	48
Bayside Solicitors	48
Bowlen Dunstan & Associates Pty	482
Hall & Wilcox Lawyers	482
Hunt & Hunt	482
Hutchinson Legal	482
Joliman Lawyers	483
KCL Law	483
Lawson Hughes Peter Walsh	483
MST Lawyers	483
Mahons with Yuncken & Yuncken	483
Moores	484
Ralph James Smith	484
Tragear & Harris Lawyers	484
Sales by the Sheriff	
Steve Kalis	484
Government and Outer Budget Sector	
Agencies Notices	485
Ohtainahles	520

Advertisers Please Note

As from 12 March 2020

The last Special Gazette was No. 123 dated 11 March 2020. The last Periodical Gazette was No. 1 dated 29 May 2019.

How To Submit Copy

- See our webpage www.gazette.vic.gov.au
- or contact our office on 8523 4601 between 8.30 am and 5.30 pm Monday to Friday

PRIVATE ADVERTISEMENTS

Re: DAVID JOHN WHITE, late of 2 Hawkins Drive, Kinglake, electrician, deceased.

Creditors, next-of-kin and others having claims in respect of the estate of the deceased, who died on 16 September 2019, are required by the trustee, Heather Lorraine White, to send particulars to the trustee, care of the undermentioned solicitors, by a date not later than two months from the date of publication hereof, after which date the trustee may convey or distribute the assets, having regard only to the claims of which she has notice.

A. B. NATOLI PTY, solicitors, 24 Cotham Road, Kew 3101.

HERWART HEINZ GERHARD LEITZKE, also known as Herwart Heinz Leitzke, late of 11–13 Breakaday Pass, Chirnside Park, Victoria, deceased.

Creditors, next-of-kin and others having claims in respect of the Will of the abovenamed HERWART HEINZ GERHARD LEITZKE, also known as Herwart Heinz Leitzke, deceased, who died on 17 June 2018, are required by the executor, Gregory Allen Black, of 11 Clarke Street, Lilydale, Victoria 3140, to send particulars of their claims to him by 31 May 2020, after which date the executor may convey or distribute the assets and distribute the estate, having regard only to the claims of which he then has notice. Probate was granted in Victoria on 1 March 2019.

JOHN GERAKINIS, late of 269 Mahoneys Road, Reservoir 3073, in the State of Victoria, pensioner, deceased.

Creditors, next-of-kin and others having claims in respect of the estate of the deceased, who died on 16 April 2019, are required by the executrix, Machi Gerakinis, care of Arthur J. Dines & Co., solicitors, 2 Enterprise Drive, Bundoora, in the said State, to send particulars to her by 11 May 2020, after which date the executrix may convey or distribute the assets, having regards only to claims to which she has notice.

Dated 6 March 2020

ARTHUR J. DINES & CO., solicitors, 2 Enterprise Drive, Bundoora 3083.

GEORGI GESTAKOVSKI, late of 104 Bowes Avenue, Airport West, in the State of Victoria, pensioner, deceased.

Creditors, next-of-kin and others having claims in respect of the estate of the deceased, who died on 30 October 2019, are required by the executor, Cane Gestakovski, care of Arthur J. Dines & Co., solicitors, 2 Enterprise Drive, Bundoora, in the said State, to send particulars to him by 11 May 2020, after which date the executor may convey or distribute the assets, having regards only to claims to which he has notice.

Dated 6 March 2020

ARTHUR J. DINES & CO., solicitors, 2 Enterprise Drive, Bundoora 3083.

GJURGJA STOJANOVSKA, late of 30 Epping Road, Epping, in the State of Victoria, pensioner, deceased.

Creditors, next-of-kin and others having claims in respect of the estate of the deceased, who died on 20 November 2019, are required by the executor, Ivan Stojanovski, care of Arthur J. Dines & Co., solicitors, 2 Enterprise Drive, Bundoora, in the said State, to send particulars to him by 11 May 2020, after which date the executor may convey or distribute the assets, having regards only to claims to which he has notice.

Dated 6 March 2020

ARTHUR J. DINES & CO., solicitors, 2 Enterprise Drive, Bundoora 3083.

JOHN EYRES, late of 36 Grange Road, Frankston, Victoria, club licensee.

Creditors, next-of-kin and all others having claims in respect of the deceased, who died on 2 December 2019, are required by the executor, Lindsay Mary Macdonald, to send particulars of such claims to her, in care of the undermentioned solicitors, within two months from the date of publication of this notice, after which date she will distribute the assets, having regard only to the claims of which she has notice.

BAYSIDE SOLICITORS,

36 Dandenong Road, West Frankston 3199. Ph: (03) 9781 4822.

STEPHEN KENNETH PEARN, late of 39–41 Mitcham Road, Donvale, Victoria 3111, retired, deceased.

Creditors, next-of-kin and others having claims in respect of the Will of the abovenamed deceased, who died on 23 May 2019, are required by the executors, Sally-Anne Leah Frawley and Anthony Desmond Frawley, care of 38 Beetham Parade, Rosanna, Victoria 3084, to send particulars of their claims to them, by 12 May 2020, after which date the executors may convey or distribute the assets, having regard only to the claims of which they then have notice. Probate was granted in Victoria on 15 August 2019.

BOWLEN DUNSTAN & ASSOCIATES PTY, 38 Beetham Parade, Rosanna, Victoria 3084. Ph: (03) 9459 5755.

Re: ROSS JAMES STEPHENS, deceased.

Creditors, next-of-kin and others having claims in respect of the estate of the deceased, who died on 26 September 2019, are required by the personal representatives, Halina Suchanek-Stephens and Nicholas John Stephens, to send particulars to the personal representatives, care of its below lawyers, by 11 May 2020, after which date the personal representatives may convey or distribute the assets, having regard only to the claims of which it has notice.

HALL & WILCOX LAWYERS, Level 11, Rialto South Tower, 525 Collins Street, Melbourne 3000.

Trustee Act 1958

SECTION 33 NOTICE

Notice to Claimants

MARIE FAY PAULL, late of Kew Gardens Aged Care, 22–24 Gellibrand Street, Kew, Victoria, retired public servant, deceased.

Creditors, next-of-kin and others having claims in respect of the estate of the deceased, who died on 28 January 2020, are required by Equity Trustees Limited of Level 1, 575 Bourke Street, Melbourne, Victoria, the executor of the estate of the deceased, to send particulars of their claims by 12 May 2020, after which date the executor may convey or distribute the assets, having regard only to the claims of which it then has notice.

HUNT & HUNT, Level 5, 114 William Street, Melbourne, Victoria 3000. Ref: 9630851.

Trustee Act 1958

SECTION 33 NOTICE

Notice to Claimants

ANN ROBINA REDMAN, late of 6 Callantina Court, Frankston, Victoria, retired secondary school teacher, deceased.

Creditors, next-of-kin and others having claims in respect of the estate of the deceased, who died on 13 November 2019, are required by Equity Trustees Wealth Services Limited of Level 1, 575 Bourke Street, Melbourne, Victoria, the executor of the estate of the deceased, to send particulars of their claims by 12 May 2020, after which date the executor may convey or distribute the assets, having regard only to the claims of which it then has notice.

HUNT & HUNT,

Level 5, 114 William Street, Melbourne, Victoria 3000.

Ref: 9630745.

Trustee Act 1958

SECTION 33 NOTICE

Notice to Claimants

CHANDRASEKHAR SWAMINATHAN, late of 8 Acacia Avenue, Blackburn, Victoria, retired metallurgist, deceased.

Creditors, next-of-kin and others having claims in respect of the estate of the deceased, who died on 14 May 2019, are required by Equity Trustees Wealth Services Limited, formerly Sandhurst Trustees Limited, of Level 1, 575 Bourke Street, Melbourne, Victoria, the executor of the estate of the deceased, to send particulars of their claims by 12 May 2020, after which date the executor may convey or distribute the assets, having regard only to the claims of which it then has notice.

HUNT & HUNT,

Level 5, 114 William Street, Melbourne, Victoria 3000. Ref: 9630674.

JOHN RAYMOND HALL, late of 15 Bon Street, Alexandra, Victoria 3714, retired, deceased.

Creditors, next-of-kin and others having claims in respect of the estate of the deceased, who died on 18 November 2019, are required

by the personal representative, David Wayne Gunston, to send particulars of such claim to him, care of the undersigned, by 11 May 2020, after which date the personal representative may convey or distribute the assets, having regard only to the claims of which he then has notice.

HUTCHINSON LEGAL,

38 New Street, Ringwood, Victoria 3134.

Re: Estate of LYNETTE MARJORIE BOTHERAS.

Creditors, next-of-kin or others having claims in respect of the estate of LYNETTE MARJORIE BOTHERAS, late of Grandview Lodge, 23 Grandview Street, Wycheproof, in the State of Victoria, widow, deceased, who died on 10 December 2019, are to send particulars of their claim to the executors, care of the undermentioned legal practitioners, by 25 May 2020, after which the executors will distribute the assets, having regard only to the claims of which they then have notice.

JOLIMAN LAWYERS,

Beveridge Dome, 194–208 Beveridge Street, Swan Hill 3585.

GIUSEPPE DE PETRO, of Arcare Aged Care Facility, 31 Hampstead Road, retired, deceased.

Creditors, next-of-kin and all others having claims in respect of the estate of the deceased, who died on 22 August 2019, are required by the executor, Sogna Marisa De Petro, to send particulars of such claims to the executors, care of the undermentioned solicitors, within 60 days from the publication hereof, after which date the executor will distribute the assets, having regard only to the claims of which the executor has notice.

KCL LAW,

Level 4, 555 Lonsdale Street, Melbourne 3000. sfrey@kcllaw.com.au

RONALD ROBINSON, late of late of 6/3 Ascot Street, Malvern, Victoria 3144, doctor, deceased.

Creditors, next-of-kin and all others having claims in respect of the estate of the deceased, who died on 27 August 2019, are required by the executors, Esme Robinson and Sydney Kahn, to send particulars of such claims to the executors, care of the undermentioned solicitors, within

60 days from the publication hereof, after which date the executors will distribute the assets, having regard only to the claims of which the executors have notice.

KCL LAW,

Level 4, 555 Lonsdale Street, Melbourne 3000. sfrey@kcllaw.com.au

Creditors, next-of-kin and others having claims in respect of the estate of VICTOR GEORGE BORG, late of 64 Pleasant Road, Hawthorn East, Victoria, deceased, who died on 18 November 2019, are required by the executor, Georgina Mary Borg, to send particulars of their claims to the said executor, care of the undersigned solicitor, by 12 May 2020, after which date the executor will convey or distribute the assets, having regard only to the claims of which the executor then had notice.

LAWSON HUGHES PETER WALSH, lawyers, Level 2, 533 Little Lonsdale Street, Melbourne 3000. susan@lhpw.com.au

Re: ROBYNE ALAINE ROBINSON, deceased.

Creditors, next-of-kin and others having claims in respect of the estate of the deceased, who died on 2 December 2019, are required by the trustee, Tamarae Gowans, to send particulars to her solicitors at the address below by 12 May 2020, after which date the trustee may convey or distribute the assets, having regard only to the claims of which the trustee has notice.

MST LAWYERS,

315 Ferntree Gully Road, Mount Waverley 3149.

Re: THOMAS HENRY SHIELS, late of 61 Holloway Road, Croydon North, Victoria, retired, deceased.

Creditors, next-of-kin and others having claims in respect of the estate of the deceased, who died on 2 November 2019, are required by the trustee, Jeffrey Thomas Shiels, to send particulars to the trustee, care of the undermentioned solicitors, by 15 May 2020, after which date the trustee may convey or distribute the assets, having regard only to the claims of which the trustee then has notice.

MAHONS with Yuncken & Yuncken, solicitors, Suite 101, 177 Surrey Road, Blackburn 3130. CD:2191977.

MARJORIE VIVIENNE JAGO. Re: deceased.

Creditors, next-of-kin and others having claims in respect of the estate of the deceased, who died on 19 July 2019, are required by the legal representatives, Peter Neil Scott and Gavin Shaw Donald, to send particulars to them, care of Moores, lawyers, Level 1, 5 Burwood Road, Hawthorn, Victoria, by 18 May 2020, after which date the legal representatives may convey or distribute the assets, having regard only to the claims of which the legal representatives have notice.

MOORES.

484

Level 1, 5 Burwood Road, Hawthorn, Victoria 3122.

Re: MARIE THERESE SHEEDY, deceased.

Creditors, next-of-kin and others having claims in respect of the estate of the deceased, who died on 25 March 2019, are required by the legal representatives, Mary Therese Sheedy and John Francis Xavier Dillon, to send particulars to the legal representatives, care of Moores, Level 1, 5 Burwood Road, Hawthorn, Victoria, by 18 May 2020, after which date the legal representatives may convey or distribute the assets, having regard only to the claims of which the legal representatives have notice.

MOORES,

Level 1, 5 Burwood Road, Hawthorn, Victoria 3122.

JULIE ANNE MAYES, late of 4 Corvi Court, Lara, Victoria, retired personal carer, deceased.

Creditors, next-of-kin and others having claims in respect of the estate of the abovenamed deceased, who died on 22 May 2019, are required by the trustee, Adrian John Mayes, to send particulars of their claims to the trustee, in the care of the undermentioned legal practitioner, within 60 days from the date of publication of this notice, after which date the trustees may convey or distribute the assets, having regard only to the claims of which they then have notice.

RALPH JAMES SMITH, solicitor, 6 The Centreway, Lara, Victoria 3212.

Re: GLORIA VIOLET LAUNDER, late of 29 Wilson Street, Cheltenham, Victoria 3192, retired, deceased.

Creditors, next-of-kin and others having claims in respect of the estate of the deceased, who died on 20 November 2019, are required by the executors, Roslyn Maree Launder, Cheryl Suzanne Lowder and Kaye Annette Launder, to send particulars to them, care of the undermentioned solicitors, by 15 May 2020, after which date the executors may convey and distribute the assets, having regard only to the claims of which they then have notice.

TRAGEAR & HARRIS LAWYERS, 1/23 Melrose Street, Sandringham 3191.

ADVERTISEMENT OF AUCTION BY THE SHERIFF

On Thursday 30 April 2020 at 1.30 pm, at 444 Swanston Street, Carlton (unless process is stayed or satisfied), all the estate and interest (if any) of the person(s) named below, in the land described below, will be auctioned by the Sheriff:

Steve Kakis of 139 Hansworth Street, Mulgrave, Victoria 3170, sole proprietor of an estate in fee simple in the land described on Certificate of Title Volume 08938 Folio 037, upon which is erected a house and known as 139 Hansworth Street, Mulgrave, Victoria 3170.

The following recordings in the Register affect or may affect the land as at 11 December 2019:

- Registered Mortgage (Dealing Number AL925301L),
- Covenant [F111752),
- Section 173 Planning and Environment Act 1987 Agreement [AN115861U].

The Sheriff is unable to provide access to these properties. Refer to the advertisement on realestate.com.au for further information.

Terms: 10% deposit on the fall of the hammer. Balance within 14 days unless as stated in particulars of sale in contract of sale. Payment is by cheque only.

Please visit the Sheriff's Office Victoria Real Estate Section website at www.justice.vic.gov. au/sheriffrealestate for an information sheet on Sheriff's Auctions, a contract of sale and further information. Alternately, you can contact the Sheriff's Office Victoria Real Estate Section at realestatesection@justice.vic.gov.au

SHERIFF OF VICTORIA

GOVERNMENT AND OUTER BUDGET SECTOR AGENCIES NOTICES

Land Acquisition and Compensation Act 1986FORM 7

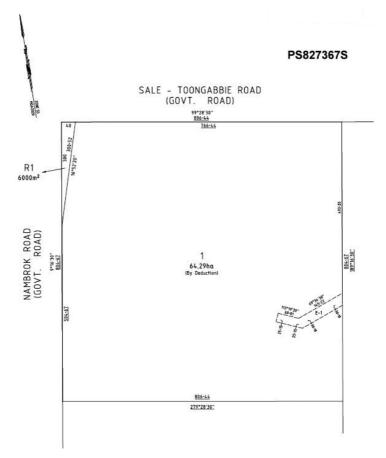
S. 21(a) Reg. 16

Notice of Acquisition

Compulsory Acquisition of Interest in Land

The Wellington Shire Council declares that by this notice it acquires the following interest in the land described as 'R1' on the proposed plan below, being part of the land described in Certificate of Title Volume 6887 Folio 227.

The estate in fee simple of McGauran Properties Pty Ltd ACN 004 648 088 and all other interests.



Published with the authority of the Wellington Shire Council.

For and on behalf of the Wellington Shire Council

Signed DAVID MORCOM

Name David Morcom

Chief Executive Officer Wellington Shire Council

Dated 6 March 2020

Planning and Environment Act 1987

BAW BAW PLANNING SCHEME

Notice of the Preparation of an Amendment

Amendment C131

The Baw Baw Shire Council has prepared Amendment C131 to the Baw Baw Planning Scheme.

The land affected by the Amendment is in the township centres of Trafalgar, Neerim South and Longwarry.

The Amendment proposes to introduce three new Design and Development Overlays to implement urban design directions from:

- Longwarry Urban Design Framework adopted 2019
- Trafalgar Urban Design Framework adopted 2018
- Neerim South Urban Design Framework adopted 2018.

You may inspect the Amendment, any documents that support the Amendment and the explanatory report about the Amendment, free of charge, at the following locations: during office hours, at the office of the planning authority: Drouin Civic Centre, 33 Young Street, Drouin (access via Brynwood Avenue), office hours: 8.30 am to 5.00 pm, Monday to Friday; Booking Office, West Gippsland Arts Centre, corner of Smith and Albert Streets, Warragul, office hours: 8.30 am to 5.00 pm, Monday to Friday; and at the Department of Environment, Land, Water and Planning website, www.delwp.vic.gov.au/public-inspection

Any person who may be affected by the Amendment may make a submission to the planning authority about the Amendment. Submissions must be made in writing giving the submitter's name and contact address, clearly stating the grounds on which the Amendment is supported or opposed and indicating what changes (if any) the submitter wishes to make.

Name and contact details of submitters are required for Council to consider submissions and to notify such persons of the opportunity to attend Council meetings and any public hearing held to consider submissions.

The closing date for submissions is Tuesday 7 April 2020. A submission must be sent to Baw Baw Shire Council, PO Box 304, Warragul 3820, or email to: bawbaw@bawbawshire.vic.gov.au (please mention 'Planning Scheme Amendment C131' in the subject line).

The planning authority must make a copy of every submission available at its office for any person to inspect, free of charge, for two months after the Amendment comes into operation or lapses.

ALISON LEIGHTON Chief Executive Officer

Planning and Environment Act 1987

GREATER BENDIGO PLANNING SCHEME

Notice of the Preparation of an Amendment Amendment C243gben

The Greater Bendigo City Council has prepared Amendment C243gben to the Greater Bendigo Planning Scheme.

The Amendment proposes to update flood controls based on modelling from the *Heathcote Flood Study (2016)*. The Amendment affects various properties located generally along either side of the McIvor Creek in the township of Heathcote.

The Amendment proposes to amend the Greater Bendigo Planning Scheme in the following ways:

- Rezone the following land to reflect the flood hazard mapping which forms part of the findings of the Heathcote Flood Study:
 - Rezone part of the land at 3 Barrack Street, Heathcote, from Special Use Zone (Schedule 8) to Urban Floodway Zone.

- Rezone part of the land at 27 Caldwell Street and Crown Allotment at 6D Forest Drive, Heathcote, from Low Density Residential Zone to Urban Floodway Zone.
- Rezone part of the land at 31 Heathcote–Nagambie Road, Heathcote, from Rural Living Zone to part Urban Floodway Zone.
- Rezone part of the land at 32 Heathcote–North Costerfield Road, Heathcote, from General Residential Zone and Public Conservation and Resource Zone to Urban Floodway Zone.
- Rezone part of the land at 7 and 8 Fairy Dell Court, 2 High Street, 114–120, 120, 122–132, 134–136, 138–158 and 160–164 Kilmore Road, 3 and 4–6 McMahon Street, Crown Allotment 15A Pianta Street, Crown Allotment 13 Turner Street, Heathcote, from General Residential Zone to Urban Floodway Zone.
- Rezone approximately 2.33 hectares of land at Crown Allotment 1, Northern Highway, Heathcote, and part of the land at Crown Allotment 6, 2–20, 22–36, 38–60, 62–76, 88 and 90–108 Kilmore Road, Heathcote, from Mixed Use Zone to Urban Floodway Zone.
- Rezone part of land at 19 Ambers Drive, Heathcote, from Urban Floodway Zone to Low Density Residential Zone.
- Rezone part of the land at Crown Allotment 29 Ambers Drive and Crown Allotment 21
 Forest Drive, Heathcote, from Urban Floodway Zone to Public Conservation and
 Resource Zone.
- Rezone land at Crown Allotment 3 Bennett Street, Heathcote, from Urban Floodway Zone to Rural Living Zone.
- Rezone part of the land at 273 High Street, 2–4 Mitchell Street, 1 and 5 Robinson Street, 2–6, 5 and 8 Routledge Street, and at 14 Thomas Street, Heathcote, from Urban Floodway Zone to General Residential Zone.
- Insert new overlay maps 35LSIO and 37LSIO.
- Delete the Land Subject to Inundation Overlay Schedule 3 (Heathcote and rural areas) from all land in the township of Heathcote (approximately 320 properties).
- Apply the Land Subject to Inundation Overlay Schedule 1 (depth of flooding up to and including 350 millimetres) to approximately 81 properties in the township of Heathcote.
- Apply the Land Subject to Inundation Overlay Schedule 2 (depth of flooding greater than 350 millimetres) to approximately 10 properties in the township of Heathcote.
- Apply both the Land Subject Inundation Overlay Schedule 1 and Schedule 2 to approximately 85 properties in the township of Heathcote.
- Apply simultaneously the Urban Floodway Zone, the Land Subject to Inundation Overlay Schedule 1 and Schedule 2 to approximately 94 properties in the township of Heathcote.
- Amend Clause 21.08 of the Municipal Strategic Statement to refer to the *Heathcote Local Floodplain Development Plan*, October 2019 to guide development and subdivision in areas that are subject to flooding.
- Amend Clause 21.10 of the Municipal Strategic Statement to include the *Heathcote Flood Study* (2016) as a reference document in the Greater Bendigo planning scheme.
- Amend Schedules 1 and 2 to Clause 44.04 (Land Subject to Inundation Overlay) to add new permit exemptions, reword some of the existing permit exemptions for more clarity, and include reference to the *Heathcote Local Floodplain Development Plan*, October 2019.
- Amend Schedule 3 to Clause 44.04 to change its title by deleting the word 'Heathcote'.
- Amend the Schedule to Clause 72.03 to update the list of maps in the Planning Scheme.
- Amend the Schedule to Clause 72.04 to insert the *Heathcote Local Floodplain Development Plan* (October 2019) as an incorporated document in the Greater Bendigo Planning Scheme.

You may inspect the Amendment, any documents that support the Amendment and the explanatory report about the Amendment, free of charge, at the following locations: during office hours, at the office of the planning authority, City of Greater Bendigo Statutory Planning Department, Hopetoun Street Office, 15 Hopetoun Street, Bendigo, and at the City of Greater Bendigo Heathcote Service Centre, 125 High Street, Heathcote; on our webpage at www.bendigo. vic.gov.au; and at the Department of Environment, Land, Water and Planning website, www.delwp. vic.gov.au/public-inspection

Any person who may be affected by the Amendment may make a submission to the planning authority about the Amendment. Submissions must be made in writing giving the submitter's name and contact address, clearly stating the grounds on which the Amendment is supported or opposed and indicating what changes (if any) the submitter wishes to make.

Name and contact details of submitters are required for Council to consider submissions and to notify such persons of the opportunity to attend Council meetings and any public hearing held to consider submissions. The closing date for submissions is Monday 20 April 2020.

A submission must be sent to the City of Greater Bendigo, Statutory Planning Department, PO Box 733, Bendigo, Victoria 3550, or to psammendments@bendigo.vic.gov.au, or by filling out the on-line form at www.bendigo.vic.gov.au

The planning authority must make a copy of every submission available at its office for any person to inspect, free of charge, for two months after the Amendment comes into operation or lapses.

CRAIG NIEMANN Chief Executive Officer

Planning and Environment Act 1987

MELTON PLANNING SCHEME

Notice of the Preparation of an Amendment

Amendment C198

The Melton City Council has prepared Amendment C198 to the Melton Planning Scheme. The land affected by the Amendment is:

- Brooklyn Road, Melton South (on the railway reserve, part of 2–98 Staughton Street)
- 325 Clarkes Road, Brookfield
- 2–6 Sherwin Court, 2 Killarney Drive, 2a Sherwin Court, Melton
- 430–458 Exford Road, Weir Views
- 398-428 Exford Road, Weir Views
- 660A Beattys Road, Bonnie Brook
- 1267–1289 Beattys Road, Grangefields
- Beattys Road, crossing of Kororoit Creek, Aintree
- 687 Hopkins Road, Truganina.

The Amendment proposes to implement the findings of the City of Melton Heritage Assessments Project 2018 by adding nine places to the Schedule to the Heritage Overlay and the associated Heritage Overlay mapping.

You may inspect the Amendment, any documents that support the Amendment and the explanatory report about the Amendment, free of charge, at the following locations: during office hours, at the office of the planning authority, Melton City Council Civic Centre, 232 High Street, Melton 3337; or Caroline Springs Civic Centre/Library, 193–201 Caroline Springs Boulevard, Caroline Springs 3023; and at the Department of Environment, Land, Water and Planning website, www.delwp.vic.gov.au/public-inspection

Any person who may be affected by the Amendment may make a submission to the planning authority about the Amendment. Submissions must be made in writing giving the submitter's name and contact address, clearly stating the grounds on which the Amendment is supported or opposed and indicating what changes (if any) the submitter wishes to make.

Name and contact details of submitters are required for Council to consider submissions and to notify such persons of the opportunity to attend Council meetings and any public hearing held to consider submissions. The closing date for submissions is Monday 13 April 2020. A submission must be sent to the Manager City Design, Strategy and Environment, Melton City Council, PO Box 21, Melton 3337, or via email to citysupport@melton.vic.gov.au

The planning authority must make a copy of every submission available at its office for any person to inspect, free of charge, for two months after the Amendment comes into operation or lapses.

KEL TORI Chief Executive Officer

Planning and Environment Act 1987 MOORABOOL PLANNING SCHEME

Notice of Preparation of Amendment

Amendment C91

The Moorabool Shire Council has prepared Amendment C91 to the Moorabool Planning Scheme.

The Amendment applies to land identified as subject to inundation, within the catchments of the Werribee River, Lerderderg River and Little River, in the eastern portion of Moorabool Shire.

The Amendment proposes to implement flood risk mapping prepared by Melbourne Water (as the relevant floodplain management authority) by making the following changes to the planning scheme:

- amending Clause 21.02 'Natural Environment';
- amending Clause 21.11 'Reference Documents';
- inserting Clause 44.04 'Land Subject to Inundation Overlay' (LSIO);
- inserting a new Schedule to the LSIO;
- inserting Clause 44.05 'Special Building Overlay' (SBO);
- inserting a new Schedule to the SBO;
- amending the Schedule to Clause 72.03 'What does this planning scheme consist of?'; and
- inserting 38 planning scheme overlay maps.

You may inspect the Amendment, any documents that support the Amendment and the explanatory report about the Amendment, free of charge, at the following locations: during office hours, at the office of the planning authority, Moorabool Shire Council: 15 Stead Street, Ballan; Lerderderg Library – Customer Service, 215 Main Street, Bacchus Marsh; Darley Civic and Community Hub, 182 Halletts Way, Darley; and at the Department of Environment, Land, Water and Planning website, www.planning.vic.gov.au/public-inspection

Further information can also be viewed on Council's website at www.moorabool.vic.gov.au Click on 'Have your say' and follow the links to Planning Scheme Amendment C91.

To learn more, you may wish to attend one of the consultation sessions scheduled for the following dates at the Lerderderg Library, 215 Main Street, Bacchus Marsh. It is essential that you book an appointment (15 minute allocations), either via Council's website at www.moorabool. vic.gov.au (click on 'Have your say' and follow the links to Amendment C91) or by telephoning (03) 5366 7100 and speaking to a Customer Service Officer.

- Tuesday 17 March 2020 10.00 am to 12.30 pm
- Saturday 28 March 2020 10.00 am to 12.30 pm
- Thursday 23 April 2020 5.30 pm to 8.00 pm.

Any person who may be affected by the Amendment may make a submission to the planning authority. Submissions must be made in writing giving the submitter's name and contact address, clearly stating the grounds on which the Amendment is supported or opposed and indicating what changes (if any) the submitter wishes to make.

Name and contact details of submitters are required for Council to consider submissions and to notify such persons of the opportunity to attend Council meetings and any public hearing held to consider submissions. In accordance with the **Planning and Environment Act 1987**, Council must make available for inspection a copy of any submissions made.

The closing date for submissions is 8 May 2020. A submission must be made in one of the following ways: via Council's website at www.moorabool.vic.gov.au. Click on 'Have your say' and follow the links to Planning Scheme Amendment C91; via email to info@moorabool.vic.gov.au; via post to: Moorabool Shire Council, PO Box 18, Ballan, Victoria 3342, Attention Strategic Planning, Re: Submission to Amendment C91.

The following panel hearing dates have been set for this Amendment:

- directions hearing week commencing 7 September 2020
- panel hearing week commencing 26 October 2020.

HENRY BEZUIDENHOUT
Executive Manager
Community Planning and Economic Development

Creditors, next-of-kin and others having claims against the estate of any of the undermentioned deceased persons are required to send particulars of their claims to State Trustees Limited, ABN 68 064 593 148, of 1 McNab Avenue, Footscray, Victoria 3011, the personal representative, on or before 12 May 2020, after which date State Trustees Limited may convey or distribute the assets, having regard only to the claims of which State Trustees Limited then has notice.

- ANDERSON, Rodney Harcourt, late of Dandenong Hospital, 135 David Street, Dandenong, Victoria 3175, pensioner, deceased, who died on 18 November 2019.
- BARNARD, Margaret Smith Bradshaw, late of Bupa Aged Care, 300–302 Springvale Road, Donvale, Victoria 3111, home duties, deceased, who died on 2 January 2020.
- CHURCHILL, Nicholas John, late of Unit 217, 2 Bute Street, Seddon, Victoria 3011, deceased, who died on 4 November 2019.
- DALLY, Anthony, late of Unit 3, 18 Rutherford Street, Swan Hill, Victoria 3585, deceased, who died on 18 December 2019.
- DUNN, Garry Kenneth, late of AMHRU Sunshine Hospital, 176 Furlong Road, St Albans, Victoria 3021, deceased, who died on 21 July 2019.
- GIBBON, Petrina, late of 11 Knell Street, Mulgrave, Victoria 3170, deceased, who died on 4 September 2019.
- WRIGHT, Melville Ernest, late of Unit 3, 72 Noble Street, Noble Park, Victoria 3174, pensioner, deceased, who died on 9 November 2019.

Dated 3 March 2020

Creditors, next-of-kin and others having claims against the estate of any of the undermentioned deceased persons are required to send particulars of their claims to State Trustees Limited, ABN 68 064 593 148, of 1 McNab Avenue, Footscray, Victoria 3011, the personal representative, on or before 13 May 2020, after which date State Trustees Limited may convey or distribute the assets, having regard only to the claims of which State Trustees Limited then has notice.

- ARCHER, Rodney Charles, late of Glenwood Assisted Living, 70 Henry Street, Traralgon, Victoria 3844, deceased, who died on 22 December 2019.
- CAMPBELL, Fiona Maree, late of Unit 1, 20 Josephine Grove, Preston, Victoria 3072, deceased, who died on 8 October 2019.
- GROVES, Douglas Keith, late of 171 Donald Street, Brunswick East, Victoria 3057, deceased, who died on 3 October 2019.
- JACOBSON, Geoffrey Craven, late of Bupa Greensborough, 246 Diamond Creek Road, Greensborough, Victoria 3088, deceased, who died on 19 October 2019.
- RIDDELL, Gary Stuart, late of Unit 148, 325 Nepean Highway, Frankston, Victoria 3199, deceased, who died on 21 October 2019.
- WEISS, Tibor, late of 3 Carolanne Court, Mooroolbark, Victoria 3138, deceased, who died on 21 July 2019.

Dated 4 March 2020

Creditors, next-of-kin and others having claims against the estate of any of the undermentioned deceased persons are required to send particulars of their claims to State Trustees Limited, ABN 68 064 593 148, of 1 McNab Avenue, Footscray, Victoria 3011, the personal representative, on or before 14 May 2020, after which date State Trustees Limited may convey or distribute the assets, having regard only to the claims of which State Trustees Limited then has notice.

- BERG VON LINDHE, Neil Warren, late of Karinya SRS, 96 Main Road, Lancefield, Victoria 3435, deceased, who died on 19 June 2019.
- COLLINS, Robert Joseph, late of Sacred Heart Mission, 101 Grey Street, St Kilda, Victoria 3182, deceased, who died on 5 November 2019.
- ELLIOTT, Barbara Anne, late of Mercy Place Keon Park, 15 Tunaley Parade, Reservoir, Victoria 3073, teacher, deceased, who died on 3 September 2019.
- ELLIOTT, Raymond, late of 6 Redfern Court, Boronia, Victoria 3155, retired, deceased, who died on 22 January 2020.
- HAMPSON, Glenn Joseph, late of 14 George Street, Oakleigh, Victoria 3166, deceased, who died on 21 August 2019.
- HUIGEN, Hendrika, late of 18 Sundown Walk, Frankston South, Victoria 3199, home duties, deceased, who died on 1 January 2020.
- MANSFIELD, Noeline Margaret, late of 18 Sherwood Road, Junction Village, Victoria 3977, retired, deceased, who died on 9 September 2019.
- MOTT, Doris Alice, late of Gisborne Oaks, 8 Neal Street, Gisborne, Victoria 3437, retired, deceased, who died on 11 November 2019.
- SAUNDERS, Geoffrey Keith, late of Benalla Health, Morrie Evans Wing, Benalla, Victoria 3671, deceased, who died on 22 August 2019.
- TAYLOR, Stephen Michael, late of 3 Watsonia Avenue, Norlane, Victoria 3214, deceased, who died on 13 September 2019.

Dated 5 March 2020

Cemeteries and Crematoria Act 2003

SECTION 41(1)

Notice of Approval of Cemetery Trust Fees and Charges

I, Bryan Crampton, as Delegate of the Secretary to the Department of Health and Human Services for the purposes of section 40(2) of the Cemeteries and Crematoria Act 2003, give notice that I have approved the scales of fees and charges fixed by the following cemetery trusts.

The approved scales of fees and charges will take effect from the date of publication of this notice in the Victoria Government Gazette and will be published on the internet.

The fees will be published on the internet at http://www.health.vic.gov.au/cemeteries

The Bridgewater Cemetery Trust

The Greater Metropolitan Cemeteries Trust

Dated 5 March 2020

BRYAN CRAMPTON
Manager
Cemetery Sector Governance Support Program

Disability Act 2006

DECLARATION UNDER SECTION 64(1)

Declaration of Residential Services as Group Homes

The Minister under section 64(1) of the **Disability Act 2006**:

- 1. REVOKES the declaration of residential services listed in TABLE A as group homes.
- 2. DECLARES the residential services listed in TABLE B as group homes.

This Revocation and Declaration is effective from the date of publication of this notice in the Victorian Government Gazette.

Dated 5 March 2020

LUKE DONNELLAN Minister for Disability, Ageing and Carers

TABLE A - GROUP HOMES TO REVOKE

#	Department of Health and Human Services	DHHS Area	Town/Suburb	Facility ID
1.	West Division	Wimmera South West	Wimmera South West Terang	
2.	West Division	Wimmera South West	Terang	63875
3.	West Division	Wimmera South West	Terang	74652
4.	North Division	North Eastern Melbourne	Fairfield	49181
5.	North Division	North Eastern Melbourne	Preston	2410
6.	North Division	Loddon	Long Gully	67391
7.	South Division	Bayside Peninsula	Ormond	23630
8.	South Division	Southern Melbourne	Noble Park	50502
9.	West Division	Western Melbourne	Yarraville	50984
10.	North Division Loddon Golden Square		Golden Square	88822
11.	East Division Goulburn Seymour		Seymour	2405
12.	East Division	Ovens Murray	Wangaratta	2407
13.	East Division	Ovens Murray Wodonga		2406
14.	South Division	Bayside Peninsula	Frankston North	72263
15.	South Division	Bayside Peninsula	Cheltenham	82138
16.	South Division	Bayside Peninsula	Frankston North	2086
17.	South Division	Inner Gippsland	Moe	10301
18.	West Division	Barwon	Newcomb	2081
19.	North Division	Loddon	Echuca	68175
20.	North Division	Loddon	Echuca	27319
21.	East Division	Goulburn	Shepparton	76849
22.	East Division	Goulburn	Shepparton	1589
23.	East Division	Goulburn	Shepparton	18626
24.	East Division	Goulburn	Shepparton	78745
25.	South Division	Southern Melbourne	Beaconsfield	81711
26.	South Division	Southern Melbourne	Narre Warren	14100

#	Department of Health and Human Services DHHS Area Town/Subu		Town/Suburb	Facility ID
27.	West Division	Central Highlands	Miners Rest	11170
28.	North Division	North Eastern Melbourne	Bundoora	17487
29.	South Division	Bayside Peninsula	Mount Martha	39789
30.	West Division	Central Highlands	Brown Hill	81200
31.	North Division	Hume Moreland	Glenroy	97908
32.	North Division	North Eastern Melbourne	Bellfield	2371
33.	West Division	Barwon	Marshall	69270
34.	South Division	Bayside Peninsula	Dromana	83747
35.	West Division	Western Melbourne	Seaholme	56255
36.	North Division	North Eastern Melbourne	Reservoir	32678
37.	West Division	Barwon	Colac	21200
38.	West Division	Central Highlands	Ballarat East	84454
39.	North Division	Hume Moreland	Campbellfield	2369
40.	North Division	Hume Moreland	Sunbury	77500
41.	West Division	Central Highlands	Canadian	2161
42.	East Division	n Inner Eastern Melbourne Chadstone		2370
43.	South Division	Bayside Peninsula	Baxter	38358
44.	East Division	Inner Eastern Melbourne	Clayton	40500
45.	East Division	Inner Eastern Melbourne	Mount Waverley	74925
46.	North Division	Hume Moreland	Fawkner	23412
47.	North Division	Hume Moreland	Glenroy 10575	
48.	South Division	Bayside Peninsula	Chelsea	12658
49.	North Division	North Eastern Melbourne	Heidelberg Heights 32453	
50.	East Division	Inner Eastern Melbourne	Kew East	15379
51.	North Division	North Eastern Melbourne	Preston	25470
52.	North Division	North Eastern Melbourne	Reservoir	22700
53.	West Division	Barwon	Hamlyn Heights	92600
54.	West Division	Barwon	Geelong East	53511
55.	West Division	Barwon	St Albans Park	28715
56.	West Division	Barwon	Geelong East 44535	
57.	North Division	Loddon	Bendigo	99845
58.	North Division	North Eastern Melbourne Whittlesea 42		42345
59.	North Division	Loddon	California Gully	1758
60.	East Division	Inner Eastern Melbourne	Balwyn North	33722
61.	East Division	Ovens Murray	Beechworth	2423
62.	East Division	Inner Eastern Melbourne	Blackburn	48174
63.	South Division	Bayside Peninsula	Elsternwick	10610

#	Department of Health and Human Services	DHHS Area	Town/Suburb	Facility ID
64.	East Division	Outer Eastern Melbourne Croydon		54869
65.	East Division	Inner Eastern Melbourne	Oakleigh	61267
66.	East Division	Inner Eastern Melbourne	Oakleigh	2408
67.	East Division	Inner Eastern Melbourne	Ashwood	64532
68.	East Division	Inner Eastern Melbourne	Chadstone	71753
69.	East Division	Inner Eastern Melbourne	Oakleigh South	23123
70.	East Division	Inner Eastern Melbourne	Clayton	2427
71.	East Division	Inner Eastern Melbourne	Oakleigh	78934
72.	East Division	Inner Eastern Melbourne	Hampton East	2425
73.	North Division	Hume Moreland	Sunbury	2382
74.	North Division	North Eastern Melbourne	Mill Park	2378
75.	North Division	North Eastern Melbourne	Bundoora	2381
76.	West Division	Barwon	Colac	2399
77.	East Division	Ovens Murray	Wangaratta	2390
78.	West Division Wimmera South West Warrnambool		Warrnambool	2396
79.	East Division	Ovens Murray	Wodonga	2392
80.	East Division	Ovens Murray	Wangaratta	2391
81.	West Division	Central Highlands	Ararat	2422
82.	West Division	Wimmera South West	Portland	2398
83.	North Division	North Eastern Melbourne	Montmorency	2379
84.	West Division	Barwon	Elliminyt	2395
85.	East Division	Ovens Murray	Benalla	2386
86.	East Division	Ovens Murray	Myrtleford	2387
87.	East Division	Ovens Murray	Wodonga	2388
88.	West Division	Barwon	Colac	2397
89.	West Division	Central Highlands	Ararat	2403
90.	North Division	North Eastern Melbourne	Lalor	2380
91.	North Division	North Eastern Melbourne	Mill Park	2375
92.	West Division	Central Highlands	Ararat	2401
93.	North Division	Hume Moreland	Meadow Heights	2383
94.	North Division	North Eastern Melbourne	Mill Park	2373
95.	North Division			82412
96.	South Division	Southern Melbourne	Noble Park	12941
97.	South Division	Southern Melbourne	Dandenong	13149
98.	South Division	Southern Melbourne	Dandenong	78640
99.	South Division	Bayside Peninsula	Clayton South	54687
100.	South Division	Southern Melbourne	Noble Park	90450

#	Department of Health and Human Services	DHHS Area	Town/Suburb	Facility ID
101.	East Division	Inner Eastern Melbourne	Box Hill	25070
102.	South Division	Bayside Peninsula	Caulfield	63229
103.	South Division	Bayside Peninsula	Caulfield	61537
104.	South Division	Bayside Peninsula	Murrumbeena	63508
105.	East Division	Inner Eastern Melbourne	Box Hill	76592
106.	North Division	North Eastern Melbourne	Watsonia	10034
107.	North Division	Mallee	Swan Hill	22349
108.	East Division	Goulburn	Shepparton	10021
109.	East Division	Inner Eastern Melbourne	Box Hill	81593
110.	South Division	Bayside Peninsula	Carnegie	41206
111.	South Division Bayside Peninsula		Caulfield East	1919
112.	South Division	Bayside Peninsula	Caulfield East	1920
113.	South Division	Bayside Peninsula	Caulfield East	1921
114.	West Division	Western Melbourne	Altona	10055
115.	East Division	Inner Eastern Melbourne	Box Hill	12405
116.	South Division	Bayside Peninsula	Carnegie	91948
117.	East Division	Inner Eastern Melbourne	Clayton	90070
118.	South Division	Bayside Peninsula	Carnegie	1908
119.	South Division	Bayside Peninsula	Carnegie	1909
120.	South Division	Bayside Peninsula	Carnegie	1910
121.	South Division	Bayside Peninsula	Carnegie	1911
122.	South Division	Bayside Peninsula	Murrumbeena	63508
123.	East Division	Goulburn	Shepparton	1432
124.	East Division	Ovens Murray Wodonga		99850
125.	West Division	Barwon	North Geelong	99827
126.	East Division	Ovens Murray	Benalla	60377
127.	East Division	Inner Eastern Melbourne	Box Hill	83567
128.	East Division	Inner Eastern Melbourne	Box Hill	53625

TABLE B – GROUP HOMES TO DECLARE

#	Department of Health and Human Services	DHHS Area	Town/Suburb	Facility ID
1.	North Division	Loddon	Loddon Echuca	
2.	West Division	Wimmera South West	Warracknabeal	99854
3.	East Division	Outer Eastern Melbourne	Ringwood East	99855
4.	North Division	North Eastern Melbourne	Ivanhoe	99856
5.	East Division	Inner Eastern Melbourne	Forest Hill	99857
6.	West Division	Barwon	Lovely Banks	99858
7.	East Division	Outer Eastern Melbourne	Croydon	99859
8.	East Division	Goulburn	Shepparton	99860
9.	East Division	Inner Eastern Melbourne	Glen Waverley	99861
10.	North Division	Loddon	Strathdale	99862
11.	East Division	Inner Eastern Melbourne	Glen Waverley	99863
12.	East Division			1678
13.	South Division	South Division Southern Melbourne Eumemmerring		1950
14.	South Division	Southern Melbourne	Cranbourne	1951
15.	South Division	on Southern Melbourne Eumemmerring		2158
16.	South Division	Southern Melbourne Eumemmerring		2159
17.	South Division	Southern Melbourne	Eumemmerring	2160
18.	South Division	Southern Melbourne	Dingley Village	2368
19.	South Division	Inner Gippsland	Wonthaggi	2434
20.	South Division	Bayside Peninsula	Kew	2439
21.	South Division	Bayside Peninsula	Frankston South	2440
22.	South Division	Southern Melbourne	Eumemmerring	2441
23.	East Division	Inner Eastern Melbourne	Bundoora	16774
24.	South Division	Bayside Peninsula	Macleod	20600
25.	East Division	Outer Eastern Melbourne	Elwood	73344
26.	South Division	Bayside Peninsula	Clayton South	99864
27.	East Division	Outer Eastern Melbourne	Croydon	99865
28.	North Division	North Eastern Melbourne	Bellfield	99866
29.	North Division	North Eastern Melbourne	Heidelberg West	99867

DRUGS, POISONS AND CONTROLLED SUBSTANCES REGULATIONS 2017

Approval under Regulation 163

Pursuant to Regulation 163 of the Drugs, Poisons and Controlled Substances Regulations 2017, I, Anna Peatt, Chief Officer, Medicines and Poisons Regulation and Delegate of the Secretary of the Department of Health and Human Services, hereby approve the Schedule 4 poisons listed below for administration by a Pharmacist Immuniser.

Approval under Regulation 99(c) Drugs, Poisons and Controlled Substances Regulations 2017

- 1. This approval applies to a pharmacist who at the time of the administration of the Schedule 4 poisons¹ holds general registration with the Pharmacy Board of Australia² and:
 - (a) Has satisfactorily completed the assessment of an 'Immuniser program of study' recognised by the Chief Health Officer;

OR

- (b) Has satisfactorily completed the assessment of an 'Immuniser program of study' that meets the curriculum content requirements of the National Immunisation Education Framework for Health Professionals; and
- (c) Has recency of practice and continuing professional development in immunisation (as defined from time to time by the Pharmacy Board of Australia);

OR

- (d) Is currently completing clinical practice in a hospital, pharmacy, pharmacy depot, general practice or immunisation clinic as part of an 'Immuniser program of study' recognised by the Chief Health Officer under the direct supervision of a:
 - (i) medical practitioner;
 - (ii) nurse practitioner;
 - (iii) 'Nurse Immuniser' that is compliant with Regulation 8(1) of the Drugs, Poisons and Controlled Substance Regulations 2017; or
 - (iv) Pharmacist that is compliant with Regulation 99(c) of the Drugs, Poisons and Controlled Substances Regulations 2017;

AND

- (e) Holds a current first aid certificate (to be updated every three years); and
- (f) Holds a current cardiopulmonary resuscitation certificate (to be updated annually).
- 2. The pharmacist may administer the following Schedule 4 poisons:
 - (a) Vaccines listed in Appendix 1.
- 3. The following circumstances apply:
 - (a) The premises on which a pharmacist administers the Schedule 4 poisons must:
 - (i) be one of the following premises:
 - (I) A hospital; or
 - (II) A pharmacy as defined in the **Pharmacy Regulation Act 2010**; or
 - (III) A pharmacy depot, as defined in the **Pharmacy Regulation Act 2010**, that is a stand-alone business in premises owned or leased by the licensee of the related pharmacy;

¹ Included in Schedule 4 of the Poisons Standard.

² This does not include limited registration, provisional registration, non-practising registration, or student registration.

^{&#}x27;Nurse Immuniser' is a nurse acting in accordance with a Secretary Approval to administer certain vaccines.

OR

- (IV) Be a mobile or outreach service of one of the premises referred to in paragraphs 3(a)(i)(I), (II) or (III) because the pharmacist administering the vaccines owns, is employed or otherwise engaged by the business referred to in paragraphs 3(a)(i)(I), (II) or (III) and sources the vaccines from those premises.
- (b) Any premises referred to in paragraphs 3(a)(i)(I), (II) or (III) on which a pharmacist administers a Schedule 4 vaccine must meet the guidelines for facilities for immunisation services described in the *Victorian Pharmacy Authority Guidelines* that are current at the time of the administration.
- (c) All pharmacists administering Schedule 4 poisons:
 - (i) must do so in accordance with:
 - (I) The edition of the Australian Immunisation Handbook⁴ that is current at the time of the administration; and
 - (II) The edition of the *National Vaccine Storage Guidelines: Strive for* 5⁴ that is current at the time of the administration; and
 - (ii) Must ensure that at least one other staff member that holds a current first aid and cardiopulmonary resuscitation certificate is on duty in the pharmacy when the Schedule 4 poisons are administered and for a minimum period of 15 minutes afterwards, where administering on premises defined in paragraphs 3(a)(i)(I), (II) or (III).

NOTE: Pharmacists who administer Schedule 4 poisons, as listed in Appendix 1, are referred to the edition of the *Victorian Pharmacist-Administered Vaccination Program Guidelines* current at the time of administration and issued by the Department of Health and Human Services, which apply to the administration of all government-funded vaccines by pharmacists. These guidelines contain best practice guidance for the administration of all vaccines listed in Appendix 1 (whether government funded or not) by pharmacists.

APPENDIX 1

Column 1: Generic name	Column 2: Approval for pharmacists to vaccinate with this vaccine applies to	Column 3: Approval for pharmacists to vaccinate with this vaccine excludes
Influenza vaccines	Vaccination of people aged 10 years and over, excluding those circumstances listed in Column 3.	 Vaccination for travel purposes⁵; Vaccination of people aged 9 years and under;
		• Vaccination of people with contraindications defined in the current edition of the <i>Australian Immunisation Handbook</i> ⁴ .

⁴ Current version available online.

⁵ Travel medicine is a specialist area that is outside the scope of this approval.

Column 1: Generic name	Column 2: Approval for pharmacists to	Column 3: Approval for pharmacists to
	vaccinate with this vaccine applies to	vaccinate with this vaccine excludes
Pertussis- containing vaccines	Vaccination of people aged 15 years and over, excluding those circumstances listed in Column 3.	 Vaccination for travel purposes⁵; Vaccination of people aged 14 years and under; Vaccination for the express purpose of achieving immunity against diphtheria, tetanus or poliomyelitis⁶; Vaccination of people that are contacts in the event of a case of pertussis, unless directed by the Department of Health and Human Services⁷; or Vaccination of people with contraindications defined in the current edition of the <i>Australian Immunisation Handbook</i>⁴.
Measles- mumps-rubella vaccine (MMR)	Vaccination of people aged 15 years and over, excluding those circumstances listed in Column 3.	 Vaccination for travel purposes⁵; Vaccination of people aged 14 years and under; Vaccination of people with contraindications defined in the current edition of the <i>Australian Immunisation Handbook</i>⁴.
Meningococcal ACWY	Vaccination of people aged 15 years and over, excluding those circumstances listed in Column 3.	 Vaccination for travel purposes⁵; Vaccination of people aged 14 years and under; Vaccination of people with contraindications defined in the current edition of the <i>Australian Immunisation Handbook</i>⁴.

This approval supersedes the Secretary Approval Pharmacist vaccination published in the Government Gazette G39 pp 2080–2082, 27 September 2018.

This approval takes effect on Wednesday 1 April 2020.

ANNA PEATT
Chief Officer
Medicines and Poisons Regulation
Delegate of the Secretary,
Department of Health and Human Services

Pertussis vaccine is only available in Australia in combination with diphtheria and tetanus, or diphtheria, tetanus and poliomyelitis.

A case of this vaccine-preventable disease is notifiable to the Department of Health and Human Services under the Public Health and Wellbeing Regulations 2019. The Department of Health and Human Services will advise on management of the case and contacts.

Electoral Act 2002

APPLICATION TO CHANGE A REGISTERED POLITICAL PARTY'S NAME AND LOGO

In accordance with section 49 of the **Electoral Act 2002** (the Act), I hereby give notice of the following application to change the name, the abbreviation of the name and the logo of a registered political party.

Current name of party: Sustainable Australia (VIC)

Current abbreviation: Sustainable Australia

Current logo: \$ 5100

Proposed name: Sustainable Australia – Stop overdevelopment. Stop corruption.

Proposed abbreviation: Sustainable Australia

Proposed logo: Proposed logo:

The application is signed by the Secretary of the party.

Any person who believes that the party's name and/or abbreviation should not be changed because the proposed name and abbreviation are not allowable under section 47 of the Act, or any person who believes that the party's logo should not be changed because the proposed logo is not allowable under section 47A of the Act, may object by writing to the Victorian Electoral Commission, Level 11, 530 Collins Street, Melbourne, Victoria 3000, by Monday 13 April 2020.

Details of any objections will be made available to the applicant.

Enquiries to: Katrina Collins on telephone 8620 1145.

Dated 5 March 2020

WARWICK GATELY, AM Victorian Electoral Commission

Electricity Industry Act 2000

NOTICE OF GRANT OF LICENCE TO GENERATE ELECTRICITY

The Essential Services Commission (the commission) gives notice under section 30(a) of the **Electricity Industry Act 2000** (Vic.) (Industry Act) that, pursuant to section 19(1) of the Industry Act, the commission has granted an application by Cohuna Solar Farm Pty Ltd as trustee for the Cohuna Solar Farm Trust (ACN 624 027 078) for a licence to generate electricity for supply or sale.

The licence was issued on 4 March 2020, and is granted on an ongoing basis. A copy of the licence is available on the commission's website (www.esc.vic.gov.au) or can be obtained by calling the commission on (03) 9032 1300.

KATE SYMONS Chairperson

Electricity Industry Act 2000

NOTICE OF GRANT OF LICENCE TO SELL ELECTRICITY BY WHOLESALE

The Essential Services Commission (the commission) gives notice under section 30(a) of the **Electricity Industry Act 2000** (Vic.) (Industry Act) that, pursuant to section 19(1) of the Industry Act, the commission has granted an application by Enel Energy Australia Pty Ltd (ACN 632 774 255) for a licence to sell electricity through the National Electricity Market. The licence authorises the sale of electricity generated at the Cohuna solar farm.

The licence was issued on 4 March 2020 and is granted on an ongoing basis. A copy of the licence is available on the commission's website (www.esc.vic.gov.au) or can be obtained by calling the commission on (03) 9032 1300.

KATE SYMONS Chairperson

Electricity Industry Act 2000

NOTICE OF GRANT OF LICENCE TO GENERATE AND SELL ELECTRICITY

The Essential Services Commission (the commission) gives notice under section 30(a) of the **Electricity Industry Act 2000** (Vic.) (Industry Act) that, pursuant to section 19(1) of the Industry Act, the commission has granted an application by KSF Project Nominees Pty Ltd as a trustee for KSF Project Trust (ACN 625 106 907) for a licence to generate electricity for supply or sale, and to sell electricity.

The licence was issued on 4 March 2020, and is granted on an ongoing basis. A copy of the licence is available on the commission's website (www.esc.vic.gov.au) or can be obtained by calling the commission on (03) 9032 1300.

KATE SYMONS Chairperson

Electricity Industry Act 2000

NOTICE OF VARIATION OF LICENCE TO GENERATE AND SELL ELECTRICITY

The Essential Services Commission (the commission) gives notice under section 30(a) of the **Electricity Industry Act 2000** (Vic.) (Industry Act) that, pursuant to section 29(1)(b) of the Industry Act, the commission has varied the Stockyard Hill Wind Farm Pty Ltd (ABN 71 118 119 501) licence to generate electricity for supply or sale, and to sell electricity in the wholesale market.

The licence was varied on 4 March 2020, and is varied on an ongoing basis. A copy of the licence is available on the commission's website (www.esc.vic.gov.au) or can be obtained by calling the commission on (03) 9032 1300.

KATE SYMONS Chairperson

Forests Act 1958

DETERMINATION OF FIREWOOD COLLECTION AREAS

I, Scott Falconer, Deputy Chief Fire Officer, Loddon Mallee Region, Department of Environment, Land, Water and Planning, make the following determination under section 57U of the Forests Act 1958.

Definitions

In this determination and with reference to a numbered item in the table in the determination:

- (a) *closing date*, being the date of revocation of the determination of a firewood collection area, means the date specified in column 6 of the item;
- (b) *opening date*, being the date on which the determination of a firewood collection area comes into operation, means the date specified in column 5 of the item or, if no date is specified, the date on which this determination is published in the Government Gazette.

Determination

Each area of State forest shown hatched on a plan lodged in the Central Plan Office of the Department of Environment, Land, Water and Planning, the number of which is shown in column 1 of an item in the table in this determination, is a firewood collection area for the purposes of section 57U of the **Forests Act 1958**, effective from the opening date for that area until the closing date for that area (inclusive).

Item	Column 1	Column 2	Column 3	Column 4	Column 5	Column 6
no.	LEGL no.	DELWP region	DELWP district	Name of firewood collection area	Opening date	Closing date
1	20-071	Loddon Mallee	Murray Goldfields	Denver – Eyles Lane	12/03/2020	27/03/2020
2	20-156	Loddon Mallee	Murray Goldfields	Elphinstone–Tunnel Hill Tk	12/03/2020	27/03/2020

Table – Firewood collection areas

Notes

- 1. The information in columns 2, 3 and 4 of the table is for information only.
- 2. **DELWP** means Department of Environment, Land, Water and Planning.
- 3. The legal plan of any firewood collection area may be obtained from the Central Plan Office of the Department of Environment, Land, Water and Planning see https://www.landata.vic.gov.au, select Central Plan Office, and LEGL Plan. Maps of firewood collection areas that are open from time to time may be obtained from www.delwp.vic.gov.au/firewood.
- 4. There are no firewood collection areas open outside the firewood collection seasons as defined in the **Forests Act 1958**.

Dated 6 March 2020

SCOTT FALCONER

Deputy Chief Fire Officer, Loddon Mallee Department of Environment, Land, Water and Planning as delegate of the Secretary to the Department of Environment, Land, Water and Planning

Forests Act 1958

AMENDMENT OF DETERMINATION OF FIREWOOD COLLECTION AREA

I, Scott Falconer, Deputy Chief Fire Officer, Loddon Mallee Region, Department of Environment, Land, Water and Planning, as delegate of the Secretary to the Department of Environment, Land, Water and Planning, under section 57U of the **Forests Act 1958**, amend the determination made under section 57U of the **Forests Act 1958** on 17 February 2020 and published in the Government Gazette No. G 8 page 420 on 27 February 2020 by substituting 12/03/2020 for 30/06/2020 in column 6 of item 12 in the table in the determination.

Item	Column 1	Column 2	Column 3	Column 4	Column 5	Column 6
no.	LEGL no.	DELWP region	DELWP district	Name of firewood collection area	Opening date	Closing date
12	19-099	Loddon Mallee	Murray Goldfields	Weedon Track	1/03/2020	12/03/2020

This amendment comes into operation on 12 March 2020.

Dated 6 March 2020

SCOTT FALCONER

Deputy Chief Fire Officer, Loddon Mallee Department of Environment, Land, Water and Planning as delegate of the Secretary to the Department of Environment, Land, Water and Planning

Forests Act 1958, No. 6254

VARIATION OF A PROHIBITED PERIOD

In pursuance of the powers conferred by section 3(2) of the **Forests Act 1958**, I, Chris Hardman, delegated officer for the Minister for Energy, Environment and Climate Change in the State of Victoria, hereby declare the variation of a prohibited period for all land within the fire protected area (other than State forest, national park and protected public land) within the municipalities and/ or alpine resorts nominated for the period specified in Schedule 1:

SCHEDULE 1

The prohibited period shall terminate at 0100 hours on Monday 16 March 2020, in the following: East Gippsland Shire

Baw Baw Shire

Wellington Shire

Latrobe City.

CHRIS HARDMAN

Chief Fire Officer

Department of Environment, Land, Water and Planning

Delegated Officer, pursuant to section 11, Conservation, Forests and Lands Act 1987

Geographic Place Names Act 1998

NOTICE OF REGISTRATION OF GEOGRAPHIC NAMES

The Registrar of Geographic Names hereby gives notice of the registration of the undermentioned place names.

Feature Naming:

Place Name	Naming Authority and Location
Begola Wetlands	City of Greater Geelong Formerly Beloga Wetlands Located at 1–17 Ocean Throughway, Ocean Grove.
Avon Wilderness Park	Parks Victoria Formerly Avon Wilderness For further details see map at www.landata.vic.gov.au
Wabba Wilderness Park	Parks Victoria Formerly Wabba Wilderness State Forest For further details see map at www.landata.vic.gov.au
The Registrar gives notice of gazettal of 175 Reserves, 2 Wetlands and 1 Sports Precinct	Melton City Council (long-standing names) For further details see list at www.delwp.vic.gov.au/namingplaces
The Registrar gives notice of gazettal of 18 Wilderness Zones and 22 Remote and Natural Areas	Parks Victoria (long-standing names) For further details see list at www.delwp.vic.gov.au/namingplaces

Road Naming:

Change Request Number	Road Name	Locality	Naming Authority and Location
127952	Ciconte Road	Wonthaggi	Bass Coast Shire Council (formerly part Loch Street) The road traverses south from Watt Street.
129212	Coach Road	Buangor	Ararat Rural City Council (formerly known as part Old Western Highway) Located between Yerrabbin Road and Gravel Route Road.

Geographic Names Victoria

Land Use Victoria 2 Lonsdale Street Melbourne 3000

> CRAIG L. SANDY Registrar of Geographic Names

Health Services Act 1988

APPOINTMENT OF A DELEGATE TO THE BOARD OF DIRECTORS OF WEST WIMMERA HEALTH SERVICE

Instrument of Appointment

I, Jenny Mikakos, Minister for Health, under section 40C(1) of the **Health Services Act 1988** (the Act), appoint James Michael Fletcher as a delegate to the board of West Wimmera Health Service.

The appointment is made on the following terms and conditions –

1. Appointment arrangements

The appointment is part time.

2. Period of Appointment

Under section 40C(6)(a), the appointment is for a period of 12 months and will commence on the date of publication of this instrument in the Government Gazette.

3. Resignation/Revocation

Under section 40C(7) of the Act, a delegate may resign by signed written notice delivered to the Minister for Health.

Under section 40C(8) of the Act, the Minister for Health may at any time revoke this appointment.

4. Payment Provisions

Under section 40C(5)(c) of the Act, the delegate will be paid remuneration of \$31,644.74 per annum.

5. Superannuation Obligations

Superannuation obligations will be paid by the employer in accordance with the Commonwealth's Superannuation Guarantee (Administration) Act 1992.

6. Travel and personal expenses

Under section 40C(6)(c) of the Act, the delegate is entitled to be reimbursed for reasonable travel and personal expenses.

7. Leave arrangements

The delegate will not be entitled to paid leave of any kind.

HON. JENNY MIKAKOS MP Minister for Health



Heritage Act 2017

NOTICE UNDER SECTION 138(3) OF THE **HERITAGE ACT 2017** REGARDING COVENANT PURSUANT TO SECTION 134 OF THE **HERITAGE ACT 2017**

HERITAGE PLACE NO. H2220

Flemington Racecourse, 448-550 Epsom Road, Flemington

The Heritage Council of Victoria has entered into a Covenant pursuant to section 134(1) of the **Heritage Act 2017** in relation to the above Heritage Place with Pace of Flemington Pty Ltd, the owner of the above Heritage Place.

The Covenant will bind the owner of the above Heritage Place to the development, use or conservation of the Heritage Place in accordance with the terms of the Covenant.

H2220 Flemington Racecourse, 448–550 Epsom Road, Flemington.

Under the Heritage Act 2017.

Date of covenant: 28 February 2020

Between Pace of Flemington Pty Ltd and the Heritage Council

AGREEMENT:

Implement the approved Heritage Audit Management Plan for Former Jockey's Convalescent Lodge and associated landscape, which provides for the ongoing conservation, maintenance and interpretation of the Former Jockey's Convalescent Lodge and associated landscape.

The form of the Covenant is viewable at the offices of Heritage Victoria, 150 Lonsdale Street, Melbourne, telephone (03) 7022 6390, during business hours.

STEVEN AVERY Executive Director Heritage Victoria

Magistrates' Court Act 1989

SPECIFICATION OF THE MOORABBIN VENUE OF THE MAGISTRATES' COURT OF VICTORIA AS A VENUE AT WHICH THE SPECIALIST FAMILY VIOLENCE COURT DIVISION MAY SIT AND ACT, PURSUANT TO SECTION 4IA(7) OF THE MAGISTRATES' COURT ACT 1989

I, Jill Hennessy MP, Attorney-General and Minister responsible for administering the **Magistrates' Court Act 1989**, specify that the Moorabbin venue of the Magistrates' Court of Victoria is a venue at which the Specialist Family Violence Court Division may sit and act from 16 March 2020.

I make this specification pursuant to section 4IA(7) of the **Magistrates' Court Act 1989**, and having consulted with the Chief Magistrate, as required by section 4IA(8) of that Act.

Dated 21 February 2020

JILL HENNESSY MP Attorney-General

Interpretation of Legislation Act 1984

FORESTS (LICENCES AND PERMITS) REGULATIONS 2019

Notice of Incorporation of Documents and Address for Inspection of Documents

As required by section 32(3) of the **Interpretation of Legislation Act 1984**, notice is given that the Forests (Licences and Permits) Regulations 2019 ('the Regulations') apply, adopt or incorporate the following document:

Table of Applied, Adopted or Incorporated Matter

Statutory Rule Provision	Title of applied, adopted or incorporated document	Matter in applied, adopted or incorporated document
Regulation 11	Code of Practice for Timber Production 2014 published by the Department of Environment and Primary Industries under Part 5 of the Conservation, Forests and Lands Act 1987, as amended from time to time	The whole

A copy of the material applied, adopted or incorporated by the Regulations has been lodged with the Clerk of the Parliaments and is available for inspection by the public, free of charge, during normal business hours, at the Essential Services Commission, Level 37, 2 Lonsdale Street, Melbourne 3000, telephone (03) 9032 1300.

HON. LILY D'AMBROSIO MP

Minister for Energy, Environment and Climate Change

Liquor Control Reform Act 1998

LIQUOR LICENSING POLLS

In the matter of the application by Box Hill Institute, 853 Whitehorse Road, Box Hill, under the **Liquor Control Reform Act 1998** for an on-premises licence, the resolution submitted to a poll on Tuesday 3 March 2020 was:

'That an on-premises licence be granted in the neighbourhood of the premises situated at 853 Whitehorse Road, Box Hill.'

The result of the Box Hill Institute poll was:

Votes polled for the resolution	228	
Votes polled against the resolution	224	
Informal votes polled	3	
Total votes polled	455	
		W. GATELY, AM
		Victorian Electoral Commission

Major Transport Projects Facilitation Act 2009 DECISION TO DISCONTINUE PART OF ROAD

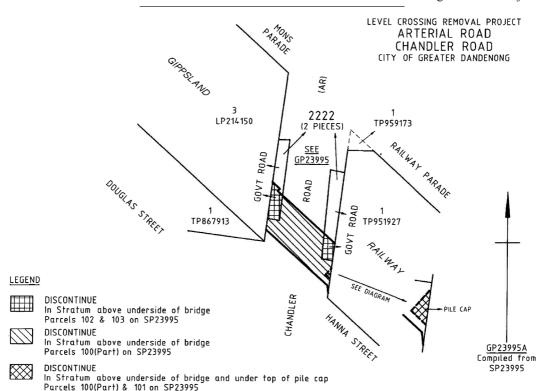
Portion of Chandler Road, Noble Park

Under section 186 of the **Major Transport Projects Facilitation Act 2009** (Act), the Chief Executive Officer, Level Crossing Removal Project, as delegate of the project authority for the Caulfield to Dandenong Rail Upgrade Project (Project) determines that the part of the road as shown on the attached plan GP 23995A shall be discontinued from the date of publication in accordance with section 189 of the Act for the purposes of the Project.

The decision to discontinue the parts of the road identified on the plan takes effect upon publication of this notice under section 189(1) of the Act and the land is taken to be unalienated land of the Crown free and discharged from all trusts, limitations, reservations, encumbrances, estates and interests.

Dated 28 January 2020

Signed by KEVIN DEVLIN Chief Executive Officer Level Crossing Removal Project



510

Major Transport Projects Facilitation Act 2009

(Section 193)

ROAD DECLARATION PART CHANDLER ROAD, NOBLE PARK

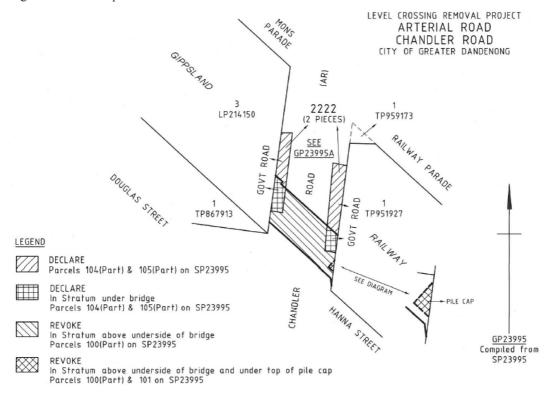
I, Jacinta Allan MP, Minister for Transport Infrastructure, as Project Minister for the Caulfield to Dandenong Rail Upgrade Project, being a project to which the **Major Transport Projects Facilitation Act 2009** (other than Parts 3 and 8) applies, give notice pursuant to section 193(1) of that Act that I have declared the project area land described as parcels 104 and 105 in GP 23995 and depicted in the Schedule to be an arterial road.

On the date this notice is published in the Government Gazette, the road is taken to be declared under section 14 of the **Road Management Act 2004** to be an arterial road.

HON. JACINTA ALLAN MP Minister for Transport Infrastructure

SCHEDULE ARTERIAL ROAD

The road identified by hatching on the plan numbered GP 23995 is declared as described in the legend on the said plan.



Major Transport Projects Facilitation Act 2009 (Section 194)

ROAD REVOCATION PART CHANDLER ROAD, NOBLE PARK

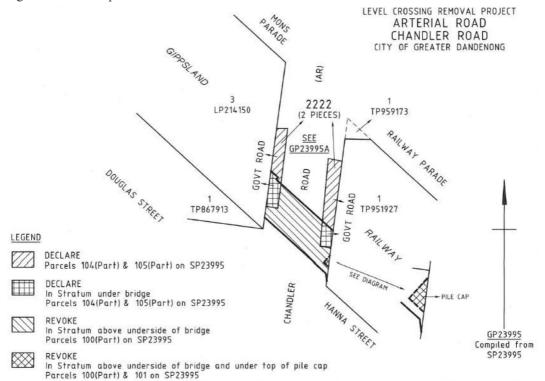
I, Jacinta Allan MP, Minister for Transport Infrastructure, as Project Minister for the Caulfield to Dandenong Rail Upgrade Project, being a project to which the Major Transport Projects **Facilitation Act 2009** (other than Parts 3 and 8) applies, give notice pursuant to section 194(1) of that Act that I have revoked the project area land described as parcels 100 and 101 in GP 23995 and depicted in the Schedule from being an arterial road.

On the date this notice is published in the Government Gazette, the road is taken to be revoked under section 14 of the Road Management Act 2004.

> HON. JACINTA ALLAN MP Minister for Transport Infrastructure

SCHEDULE ARTERIAL ROAD

The road identified by hatching on the plan numbered GP 23995 is revoked as described in the legend on the said plan.



Marine Safety Act 2010

Section 208(2)

NOTICE OF BOATING ACTIVITY EXCLUSION ZONE

Corangamite Catchment Management Authority as the declared waterway manager for Barwon River between the Lower Breakwater and Orana Road, hereby gives notice under section 208(2) of the **Marine Safety Act 2010** that all persons and vessels not registered to take part in the 2020 Australian Canoe Marathon Championships are prohibited from entering and remaining in the following waters.

Waters from the start of the rowing mile (100 m mark) of the Barwon River Rowing Zone (West) to Yarra Street, Geelong.

The exclusion zone will be in effect from:

Thursday 16 April 2020 12.00 pm to 5.00 pm Friday 17 April 2020 8.00 am to 5.00 pm Saturday 18 April 2020 8.00 am to 4.30 pm Sunday 19 April 2020 7.00 am to 3.30 pm

Dated 5 March 2020

BY ORDER OF CORANGAMITE CATCHMENT MANAGEMENT AUTHORITY

Public Health And Wellbeing Act 2008 ORDER UNDER SECTION 33 OF THE PUBLIC HEALTH AND WELLBEING ACT 2008

Victorian Perioperative Consultative Council

I, Jenny Mikakos MP, Minister for Health, acting under section 33 of the **Public Health and Wellbeing Act 2008** (the Act), by Order:

Appoint in accordance with sections 33(3), 33(4)(b) and 33(5) of the Act the following person to the Victorian Perioperative Consultative Council (being the Council established by section 24 of the **Health Act 1958**):

Name	Title	Term of Appointment
Andrea Kattula	Deputy Chairperson	Date of publication until 30 June 2022

Remuneration of the persons named and appointed above shall be in accordance with the Act and the Public Health and Wellbeing Regulations 2009 and the *Appointment and Remuneration Guidelines* issued by the Department of Premier and Cabinet.

JENNY MIKAKOS MP Minister for Health

Pipelines Act 2005

SECTION 67

Minor Alteration to Authorised Route

PIPELINE LICENCE NUMBER	PL108
NAME(S) OF LICENSEE(S)	APA VTS Australia (Operations) Pty Limited
ADDRESS(ES) OF LICENSEE(S)	Level 25, 580 George Street, Sydney, New South Wales 2000
DESCRIPTION OF EXISTING AUTHORISED ROUTE	The pipeline runs between Cecil Street, South Melbourne and the Brooklyn Compressor Station at Jones Road, Brooklyn.
ALTERATION	 As from today: The authorised route of the pipeline is altered by the removal of a 12.8 metre section of decommissioned pipeline in Station Street, Port Melbourne. The authorised route of the pipeline is delineated by the red line depicted on Drawing Numbers A6-108-1 Rev 0.4,
	A6-108-2 Rev 0.3 and A6-108-3 Rev 0.3 and replaces all existing drawings.

CONDITIONS

As from today the conditions of Pipeline Licence 108 are revoked and replaced with the following conditions:

- 1. Maximum Allowable Operating Pressure: 2760 kPa
- 2. Contents: Gaseous Hydrocarbons
- 3. Nominal diameter: 750 mm (approximately)
- 4. Overall length: 12.8 km (approximately).

Dated 26 February 2020

DON HOUGH
Principal, Pipeline Regulation
Delegate of the Minister for Energy, Environment and Climate Change

Water Act 1989

CENTRAL GIPPSLAND REGION WATER CORPORATION – DECLARATION OF SERVICED PROPERTIES

Pursuant to section 144 of the **Water Act 1989**, Central Gippsland Region Water Corporation declares the following land to be serviced property for the services listed below on or from the Declaration Date/s listed below.

Address	Service	Subdivision No.	Declaration Date
Oriental Street, Franklin Avenue and Archee Road, Warragul	Water and Sewer	PS826051 C	17/02/2020
Beech Street, Kuwan Street, Karak Street and Cyathea Street, Drouin	Water and Sewer	PS825089 F	18/02/2020



East Gippsland Water

Water Act 1989

DECLARATION OF SERVICED PROPERTIES

In accordance with section 144 of the **Water Act 1989**, I advise that the following properties have been provided with Reticulated Services and are now liable to be rated as a serviced property for sewerage and/or water service purposes as from the following dates:

PROPERTY DESCRIPTION	PROPERTY ADDRESS	DATE	SERVICE
Lots 1–2 PS831224	Hazel Road, Kalimna	03.02.2020	Water and Sewer
Lots 1–10 PS831203	Bryan Place, Bairnsdale	31.01.2020	Water and Sewer
Lots 10 and 11 PS809055	Lakeside Drive, Mallacoota	04.02.2020	Water and Sewer
Lot 11 LP27596	Esplanade, Lakes Entrance	28.01.2020	Sewer
PC379884	Plover Grove, Metung	17.02.2020	Water and Sewer
PC379885	Stirling Road, Metung	18.02.2020	Water
Lots 1–2 PS838243	Halter Lane, Dinner Plain	07.02.2020	Water and Sewer
PC379886	Meridian Way, Newlands Arm	21.02.2020	Water and Sewer

A plan of the serviced properties is available for inspection, free of charge, during office hours at the Corporation's office, 133 Macleod Street, Bairnsdale.

STEVE McKENZIE Managing Director

Water Act 1989

GOULBURN-MURRAY WATER CONNECTIONS PROJECT

Notice of Adoption of a Reconfiguration Plan LV04 RP09

On 4 March 2020, the Connections Reconfiguration Committee, being a committee established by Goulburn–Murray Water under the **Water Act 1989**, determined to adopt Reconfiguration Plan LV04 RP09.

A copy of the Reconfiguration Plan map can be inspected, free of charge, at the Goulburn–Murray Water website at www.connectionsproject.com.au and free of charge, during office hours, at the offices of the Goulburn–Murray Water Connections Project, 55 Welsford Street, Shepparton.

FRANK FISSELER Project Director Connections Project Goulburn–Murray Water

Water Act 1989

DECLARATION OF SERVICED PROPERTIES

For the purposes of section 144 of the **Water Act 1989**, North East Water declares it has made provision for water and/or sewerage services to the following lots commencing 30 April 2020:

Potable Water and Sewerage

Lots 1-6 PS826233V, 87-89 Sisely Avenue, Wangaratta

Lots 1101–1112, 1146–1154 PS547281N/S83, Silverwoods Estate Stage 11A, Silverwoods Boulevard, Yarrawonga

Lots 1–7 PS822870K, 77–85 Standish Street, Myrtleford

Lots 1-22 PS822873D, 100-110 Cowan Street, Benalla

Lots 14-29 PS820603V/S2, Federation Park Estate Stage 6, Levy Court, Benalla

Lots 636–672 PS815884N, Whenby Grange Stages 6.3, 6.4 and 6.5, Harkin Avenue/Avenel Circuit/ Singh Court, Wodonga.

For more information, telephone North East Water on 1300 361 622.

Water Act 1989

WANNON WATER

Multiple Services

Declaration of Properties Provided with Water or Sewerage Services

Notice is hereby given pursuant to section 144 of the **Water Act 1989** that each property listed below has been declared a Serviced Property. The services available, locality and date from which the service was made available is shown under the relevant heading for the listed property.

Water and Sewer Services

Lots 1 – 10 PS 743573F / S3 Hamilton 3 February 2020

Lots 1 and 2 PS 833919T Portland 4 February 2020

Lots 1 and 2 PS 826152V Warrnambool 5 February 2020

Lots 1 and 2 PS 821029W Port Fairy 5 February 2020

Lots 41–48, Lots 57–61 and Lots 68–78 PS 817150B Warrnambool 19 February 2020

> ANDREW JEFFERS Managing Director

Water Act 1989

WESTERN WATER - DECLARATION OF SERVICED PROPERTIES

Pursuant to section 144 of the **Water Act 1989**, Western Water declares the following land to be serviced property for the listed services on or from the Declaration Date/s listed below.

Lot/s	PS Number	Address	Commence Date	Services
2601–2652	PS822738K	Atherstone Estate Park Edge Stage 26, 439 Ferris Road, MELTON SOUTH	24/01/2020	Water/Recycled Water/Sewer
1–2	PS837818D	32 Mountview Drive, DIGGERS REST	29/03/2017	Water/Recycled Water/Sewer
1–2	PS822855F	20–22 Patterson Street, BACCHUS MARSH	14/02/2020	Water/Sewer
1–2	PS831423L	11 Wellington Street, DARLEY	19/09/2018	Water/Sewer
201–244	PS811268J	Serenity Estate Stage 2, Leakes Road, ROCKBANK	04/02/2020	Water/Sewer
1–2	PS832918B	2 Richardson Street, RIDDELLS CREEK	12/02/2020	Water/Sewer
1–3	PS746605D	5 Bronton Close, KURUNJANG	27/06/2018	Water/Sewer
2–23	PS312999Y	Leila Court, BACCHUS MARSH	13/02/2020	Water/Sewer
1–2, 13	PS703786N	McKim Road Stage 1, GISBORNE	20/02/2020	Water/Sewer
3–5, 10–12	PS703786N	McKim Road Stage 2, GISBORNE	20/02/2020	Water/Sewer
201–220	PS811809A	Holland Industrial Park Stage 2, 49 Collins Road, MELTON	24/02/2020	Water/Sewer
1–2	PS832071L	54 Amess Road, RIDDELLS CREEK	18/02/2020	Water/Sewer
1–7	PS821861R	44 Barkly Street, SUNBURY	05/04/2018	Water/Sewer
667–683	PS822753P	Seventh Bend Estate Stage 6D, 180–238 Exford Road, WEIR VIEWS	19/02/2020	Water/Sewer
1–4	PS811487V	56 Masons Lane, BACCHUS MARSH	12/07/2019	Water/Sewer

Water Act 1989

NOTICE OF DECLARATION OF SERVICED PROPERTIES

Notice is hereby given that Westernport Water has made provision for water and/or recycled water and/or sewer services for the properties listed below. In accordance with section 144 of the **Water Act 1989**, these properties are now liable to be rated as serviced properties from 29 February 2020, or subject to the approval of subdivision.

Lot / Plan Numbers	Property Address
Water and Sewer Services	
Lots 1 to 4 / PS828506A	287 Settlement Road, Cowes
Lots 1 and 2 / PS832710C	1 Rita Avenue, Cowes
Lots 1 and 2 / PS837046H	29–31 Bermagui Crescent, Sunset Strip
Lots 1 and 2 / PS825154W	15 Tolley Avenue, Surf Beach
Lots 1 and 2 / PS835508F	1 Barrier Avenue, Dalyston
Lots 1 and 2 / PS827850P	Bergin Grove San Remo – Tidal Grove Estate Stage 1
Lots	
Water, Recycled Water and Sewer Services	
Lots 228 to 229, 269 to 271, 279 to 286, 295 to 301 and 331 to 337 / PS817547W	Settlement Road Cowes – Shoalhaven Estate Stage 3B

A copy of the notice and plans for the above are available for inspection at Westernport Water's Office, 2 Boys Home Road, Newhaven.

www.westernportwater.com.au

Planning and Environment Act 1987

BOROONDARA PLANNING SCHEME

Notice of Approval of Amendment Amendment C328boro

The Minister for Planning has approved Amendment C328boro to the Boroondara Planning Scheme.

The Amendment comes into operation on the date this notice is published in the Victoria Government Gazette.

The Amendment extends the expiry date of interim Heritage Overlays affecting properties and precincts in the Hawthorn Heritage Gap Study, Kew Heritage Gap Study, Kew East and Mont Albert Heritage Gap Study and Hawthorn East Heritage Gap Study areas until 12 March 2021.

A copy of the Amendment can be inspected, free of charge, at the Department of Environment, Land, Water and Planning website at www.planning.vic.gov.au/public-inspection and free of charge, during office hours, at the offices of the Minister for Planning,

STUART MENZIES
Director
State Planning Services
Department of Environment, Land, Water and Planning

Planning and Environment Act 1987

MELTON PLANNING SCHEME

Notice of Approval of Amendment

Amendment C211melt

The Minister for Planning has approved Amendment C211melt to the Melton Planning Scheme.

The Amendment comes into operation on the date this notice is published in the Victoria Government Gazette.

The Amendment rezones part of the land at Palm Springs Road and the Western Highway, Ravenhall, from Urban Floodway Zone to Industrial 3 Zone and removes the Land Subject to Inundation Overlay.

A copy of the Amendment can be inspected, free of charge, at the Department of Environment, Land, Water and Planning website at www.planning.vic.gov.au/public-inspection and free of charge, during office hours, at the offices of the Melton City Council, 232 High Street, Melton.

STUART MENZIES
Director
State Planning Services
Department of Environment, Land, Water and Planning

Planning and Environment Act 1987

GREATER DANDENONG PLANNING SCHEME

Notice of Lapsing of Amendment Amendment C201gdan

Pursuant to section 30(1)(a) of the **Planning and Environment Act 1987**, Amendment C201gdan to the Greater Dandenong Planning Scheme has lapsed.

The Amendment proposed to introduce Clause 22.06 Environmentally Sustainable Development Local Planning Policy into the Greater Dandenong Planning Scheme.

The Amendment C201gdan lapsed on 15 February 2020.

STUART MENZIES
Director
State Planning Services
Department of Environment, Land, Water and Planning

SUBORDINATE LEGISLATION ACT 1994 NOTICE THAT STATUTORY RULES ARE OBTAINABLE

he **Subordinate Legislation Act 1994** that the following Statutory Rule was first obtainable from TIMG Bookshop, Level 10, 575 Bourke Street, Melbourne 3000, on the date specified:

16. Statutory Rule: County Court

(Chapters I and III Judicial Registrar Amendment) Rules 2020

County Court

Act 1958

Date first obtainable: 4 March 2020

Code A

Authorising Act:

PRICING FOR SPECIAL GAZETTE, PERIODICAL GAZETTE AND VICTORIAN LEGISLATION

Retail price varies according to the number of pages in each Victoria Government Special Gazette, Victoria Government Periodical Gazette and Victorian legislation. The table below sets out the prices that apply.

Price Code	No. of Pages (Including cover and blank pages)	Price*
A	1–16	\$4.22
В	17–32	\$6.33
С	33–48	\$8.65
D	49–96	\$13.61
Е	97–144	\$17.51
F	145–192	\$20.78
G	193–240	\$23.95
Н	241–288	\$25.43
Ι	289–352	\$28.70
J	353–416	\$33.44
K	417–480	\$38.19
L	481–544	\$44.52
M	545–608	\$50.90
N	609–672	\$56.28
О	673–736	\$63.62
P	737–800	\$70.10
#Q	821–886	\$76.22
#R	887–950	\$81.29
#S	951–1016	\$86.83
#T	1017–1080	\$92.21
#U	1081–1146	\$97.75
#V	1147–1210	\$103.50
#W	1211–1276	\$108.88
#X	1277–1340	\$114.78
#Y	1341–1406	\$119.95

Price	No. of Pages (Including cover	D
Code	and blank pages)	Price*
#Z	1407–1470	\$125.60
#ZA	1471–1536	\$131.56
#ZB	1537–1610	\$136.57
#ZC	1611–1666	\$142.32
#ZD	1667–1730	\$147.70
#ZE	1731–1796	\$153.66
#ZF	1797–1860	\$159.20
#ZG	1861–1926	\$164.42
#ZH	1927–1990	\$170.38
#ZI	1991–2056	\$175.76

^{*} All prices include GST # Printed as two volumes

IVe

The Victoria Government Gazette is published by IVE Group Limited with the authority of the Government Printer for the State of Victoria

© State of Victoria 2020

This publication is copyright. No part may be reproduced by any process except in accordance with the provisions of the Copyright Act.

Address all enquiries to the Government Printer for the State of Victoria Level 2, 1 Macarthur Street Melbourne 3002 Victoria Australia

How To Order				
	Retail & Victoria Government Gazette Mail Sales Ground Floor, Building 8, 658 Church Street, Richmond 3121			
	Telephone	DX 106 Melbourne (03) 8523 4601		
FAX	Fax	(03) 9600 0478		
	email	gazette@ivegroup.com.au		