

Victoria Government Gazette

By Authority of Victorian Government Printer

No. G 8 Thursday 25 February 2021

www.gazette.vic.gov.au

TABLE	OF P	ROVISIONS	
Private Advertisements		Sales by the Sheriff	
Land Act 1958		Linda Susan Howard	395
Lease Application – University of Melbourne	392	Government and Outer Budget Sector Agencies Notices	397
Dissolution of Partnership Andrew Lynch and CJ and SG Heislers Nominees Pty Ltd Estates of Deceased Persons	392	Orders in Council Development Victoria; Land Acquisition and Compensation Obtainables	433
A. B. Natoli Pty	392		
Argent Law	392		
Bowlen Dunstan & Associates Pty	392		
David Davis & Associates	392		
Garden & Green Lawyers	393		
Hutchinson Legal	393		
J. A. Middlemis	393		
John Burgess & Co.	393		
KCL Law	393		
KHQ Lawyers	393		
Le Brun & Associates	393		
Leonard & Associates	394		
McMahon Fearnley Lawyers	394		
MST Lawyers	394		
Mills Oakley	394		
P & B Law	394		
Pietrzak Solicitors	394		
Rowson Brasse & Co.	394		
Suzanne Lyttleton Lawyers	395		
TR Legal	395		
Zion Legal	395		

Advertisers Please Note

As from 25 February 2021

The last Special Gazette was No. 87 dated 24 February 2021. The last Periodical Gazette was No. 1 dated 3 June 2020.

How To Submit Copy

- See our webpage www.gazette.vic.gov.au
- or contact our office on 8523 4601 between 8.30 am and 5.30 pm Monday to Friday

PUBLICATION OF THE VICTORIA GOVERNMENT GAZETTE (GENERAL) LABOUR DAY WEEK 2021 (Monday 8 March 2021)

Please Note:

The Victoria Government Gazette (General) for LABOUR DAY week (G10/21) will be published on **Thursday 11 March 2021**.

Copy Deadlines:

Private Advertisements

9.30 am on Friday 5 March 2021

Government and Outer

Budget Sector Agencies Notices

9.30 am on Tuesday 9 March 2021

Office Hours:

The Victoria Government Gazette Office is open during normal office hours over the holiday period, i.e. 8.30 am to 5.30 pm Monday to Friday, excluding public holidays.

Where urgent gazettal is required after hours, arrangements should be made with the Government Gazette Officer on 0419 327 321.

KIM BURNESS Government Gazette Officer

PRIVATE ADVERTISEMENTS

Land Act 1958

Notice is hereby given that the University of Melbourne has applied to lease, pursuant to section 137 of the Land Act 1958, part of the premises occupied by the Public Records Office of Victoria (PROV), which is located on Crown land, being Crown Allotment 13A, Section 92, Parish of Jika Jika, as described in the Crown Folio Volume 11742 Folio 793, for a term commencing on the date of signing to 30 June 2022 with four (4) options for a further term of two (2) years each, to be used for research and education, office administration, digitisation and conservation, storage, viewing of collections and cultural materials conservation services.

DISSOLUTION OF PARTNERSHIP

Take notice that the partnership formerly subsisting between Andrew Lynch and CJ and SG Heislers Nominees Pty Ltd, as trustee for the Heislers Family Trust No. 1, ABN 70 439 541 132, in respect of ownership of the property described in Certificate of Title Volume 09000, Folio 983 was dissolved on 13 February 2021.

Re: PETER XAVIER SHRIMPTON, late of 204/201 Whitehorse Road, Balwyn, Victoria, deceased.

Creditors, next-of-kin and others having claims in respect of the estate of the deceased, who died on 2 November 2020, are required by the trustee, John Francis Natoli, to send particulars to the trustee, care of the undermentioned solicitors, by a date not later than two months from the date of publication hereof, after which date the trustee may convey or distribute the assets, having regard only to the claims of which he has notice.

A. B. NATOLI PTY, solicitors, 24 Cotham Road, Kew 3101.

MARGARET MONA HAZEWINKEL, late of Mercy Place, 22 Veronica Lane, East Melbourne, Victoria, retired, deceased.

Creditors, next-of-kin and others having claims in respect of the estate of the abovenamed deceased, who died on 15 January 2021, are

required by the trustee, Murray Hazewinkel, to send particulars of their claims to the undermentioned firm by 2 May 2021, after which date the said trustee may convey or distribute the estate, having regard only to the claims of which he then has notice. Probate was granted in Victoria on 15 February 2021.

ARGENT LAW, 2 Stawell Street, Richmond, Victoria 3121. Ph: 03 9571 7444. Contact: Helen Adoranti.

HAZEL MYERS, late of 41 Douglas Street, Rosanna, Victoria 3084, retired, deceased.

Creditors, next-of-kin and others having claims in respect of the Will of the abovenamed deceased, who died on 17 September 2020, are required by the executor, Heather Lynn Myers, to send particulars of their claims to her, care of the undermentioned solicitors, within 60 days of the publication hereof, after which date the executor may convey or distribute the assets, having regard only to the claims of which she then has notice. Probate was granted in Victoria on 2 November 2020.

BOWLEN DUNSTAN & ASSOCIATES PTY, 38 Beetham Parade, Rosanna, Victoria 3084. Ph: (03) 9459 5755.

Contact: Anthony Francis Bowlen.

MARY THERESE MOLONEY, late of Keilor Retirement Village, Unit 97, 868 Old Calder Highway, Keilor, Victoria, administrative officer, deceased.

Creditors, next-of-kin and others having claims in respect of the estate of the deceased, who died on 16 August 2020, are required by the executor, Equity Trustees Wealth Services Limited, ACN 006 132 332, of Level 1, 575 Bourke Street, Melbourne, Victoria, to send particulars to it by 28 April 2021, after which date it may convey or distribute the assets, having regard only to the claims of which it then has notice.

DAVID DAVIS & ASSOCIATES, Suite 2, 733 High Street, Thornbury, Victoria 3071. THELMA BALDWIN, late of Nyah West, Victoria, deceased.

Creditors, next-of-kin and others having claims in respect of the estate of the deceased, who died on 19 March 2020, are required by Cheryl Lynnette Cooney, the executor of the Will of the deceased, to send particulars of their claims to her, care of the undermentioned solicitor, within 60 days from the date of publication of this notice, after which date the executor may convey or distribute the assets, having regard only to the claims of which she has notice.

GARDEN & GREEN LAWYERS, 35 Beveridge Street, Swan Hill, Victoria 3585.

MARGARET HEATHER BRIDGES, late of Unit 343, 67–81 Maroondah Highway, Croydon, Victoria 3136, registered nurse, deceased.

Creditors, next-of-kin and others having claims in respect of the estate of the deceased, who died on 6 August 2020, are required by the personal representative, Robert William Barclay, to send particulars of such claim to him, care of the undersigned, by 26 April 2021, after which date the personal representative may convey or distribute the assets, having regard only to the claims of which he then has notice.

HUTCHINSON LEGAL, 38 New Street, Ringwood, Victoria 3134.

KEVIN JOHN LOUCH, late of 63 Nelson Street, California Gully, Victoria, confectioner, deceased.

Creditors, next-of-kin and others having claims in respect of the estate of the abovenamed deceased, who died on 15 October 2020, are required by Rosslyn Joy Berrill, the executor of the Will of the deceased, to send particulars of their claims to her, care of the undermentioned address, by 26 April 2021, after which date the executor may convey or distribute the assets, having regard only to the claims of which they then have notice.

J. A. MIDDLEMIS, barrister and solicitor, 30 Myers Street, Bendigo, Victoria 3550.

Re: ROBERT HENRY PITCHER, late of 450 Waverley Road, Mount Waverley, Victoria, carpenter, deceased.

Creditors, next-of-kin and others having claims in respect of the estate of the deceased,

who died on 15 September 2020, are requested by the trustee to send particulars of their claim to the trustee at the office of the trustee's solicitors, John Burgess & Co., solicitors, 255 Springvale Road, Springvale, Victoria 3171, by 30 April 2021, after which date the trustee may convey or distribute the assets, having regard only to the claims of which trustee has notice.

G8

HARRY KESTIN, late of 1/7 Gladstone Parade, Elsternwick, Victoria, business development specialist, deceased.

Creditors, next-of-kin and all others having claims in respect of the estate of the deceased, who died on 9 November 2020, are required by the executors, Benjamin Kohn, Tahl Sandra Kestin and Mark Kestin, to send particulars of such claims to the executors, care of the undermentioned solicitors, within 60 days from the publication hereof, after which date the executors will distribute the assets, having regard only to the claims of which the executors have notice.

KCL LAW,

Level 4, 555 Lonsdale Street, Melbourne 3000.

Re: YVONNE ELIZABETH HICKENBOTHAM, late of 24 Grange Crescent, Torquay, Victoria, deceased.

Creditors, next-of-kin and others having claims in respect of the estate of the deceased, who died on 26 June 2020, are required by the trustee, Equity Trustees Wealth Services Limited, ACN 006 132 332, of 1/575 Bourke Street, Melbourne, Victoria, to send particulars to the trustee, care of the undermentioned solicitors, by 30 April 2021, after which date the trustee may convey or distribute the assets, having regard only to the claims of which the trustee then has notice.

KHQ LAWYERS,

Level 4, 600 Bourke Street, Melbourne, Victoria 3000.

MIECZYSLAW IGNACY HOMONCIK, late of 1A Gottard Court, Keilor Downs 3038, retired, deceased.

Creditors, next-of-kin and others having claims in respect of the estate of the deceased, who died on 17 May 2020, are required by Marian Wozny, the executor of the Will of the deceased, to send particulars of their claims to him, care of the undermentioned solicitor,

within 60 days from the date of publication of this notice, after which date the executor may convey or distribute the assets, having regard only to the claims of which he then has notice.

LE BRUN & ASSOCIATES, lawyers, 4/5 Wedge Street South, Werribee, Victoria 3030.

Re: GARRY CRAIG COUPER, late of 631 Settlement Road, Cowes, Victoria 3922, deceased.

Creditors, next-of-kin and others having claims in respect of the estate of the deceased, who died on 18 June 2020, are required to send particulars of their claim to the executors, care of the undersigned lawyers, by 25 April 2021, after which date the executors may convey or distribute the assets, having regard only to the claims of which they then have notice.

LEONARD & ASSOCIATES, lawyers, Level 1, 82 Thompson Avenue, Cowes, Victoria 3922.

WILLIAM CLIFTON WARNE LLOYD, late of 36 Birdwood Street, Maribyrnong, Victoria.

Creditors, next-of-kin and others having claims in respect of the estate of the deceased, who died on 8 November 2019, are required by the executors, Margaret Susan Granger and Anna Skaftouros, to send particulars of such claims to them at the undermentioned address by 25 April 2021, after which date the executors may convey or distribute the assets, having regard only to the claims of which they then have notice.

Margaret Susan Granger and Anna Skaftouros, care of McMAHON FEARNLEY LAWYERS, Level 3, 256 Queen Street, Melbourne, Victoria. Tel: (03) 9670 0966.

Publication date: 25 February 2021.

Re: JOHN DOUGLAS JAKES, deceased.

Creditors, next-of-kin and others having claims in respect of the estate of the deceased, who died on 9 December 2020, are required by the trustees, Robert Hallowes Brown and Nellie Bonnie Brown, to send particulars to their solicitors at the address below by 27 April 2021, after which date the trustees may convey or distribute the assets, having regard only to the claims of which the trustees have notice.

MST LAWYERS,

315 Ferntree Gully Road, Mount Waverley 3149.

THOMAS LOUIS GANZ, late of 23 Ratten Avenue, Kew, Victoria, deceased.

Creditors, next-of-kin and others having claims in respect of the estate of the deceased, who died on 3 July 2020, are required by the executor, Australian Executor Trustees Limited, in the Will called National Australian Trustees Limited, care of Mills Oakley, Level 6, 530 Collins Street, Melbourne, Victoria, to send particulars to it within 60 days from the date of publication of this notice, after which date the executor may convey or distribute the assets, having regard only to the claims of which the executor then has notice.

ALOJZ FABIANCIC, late of Unit 2/22 Clarke Street, Campbellfield, Victoria 3061, retired miner, deceased.

Creditors, next-of-kin and others having claims in respect of the estate of the deceased, who died on 17 February 2019, are required by the trustee, Srecko Brozic, to send particulars to the trustee by 23 April 2021, care of P & B Law, Level 6, 608 St Kilda Road, Melbourne, Victoria 3004, after which date the trustee may convey or distribute the assets, having regard only to the claims of which the trustee has notice.

P & B LAW, Level 6 East,608 St Kilda Road, Melbourne, Victoria 3004.

Creditors, next-of-kin and others having claims in respect to the estate of CARLO MOCCERO, deceased, late of 6 Taylor Street, Parkdale, Victoria 3195, pensioner, who died on 23 December 2020, are required to send particulars of such claims to the executors, care of the undermentioned solicitors, by 30 April 2021, after which date the executors will convey or distribute the assets, having regard only to the claims of which the executors then have notice.

PIETRZAK SOLICITORS,

832 High Street, Kew East, Victoria 3102.

Estate of JAMES ERNEST BLEWETT, late of Craigcare Aged Care, 25 Parkhill Drive, Berwick, Victoria 3806, administrative officer, deceased.

Creditors, next-of-kin and others having claims in respect of the estate of the deceased.

who died on 4 June 2020, are required by the executor/trustee, Debra Lee James, to send particulars, care of the solicitors below, within two months from the publication hereof, after which date the executor may convey or distribute the assets, having regard only to the claims of which she then has notice.

ROWSON BRASSE & CO., lawyers, Suite 2, 37 Princes Highway, Dandenong, Victoria 3175.

Re: VALERIE JOY LAMOND, late of Unit 42, 13 The Esplanade, St Kilda, retired, deceased.

Creditors, next-of-kin and others having claims in respect of the estate of the deceased, who died on 18 October 2020, are required by the executor, Colm Francis O'Keeffe, to send particulars to him, care of the undermentioned lawyers, by a date not later than two months from the date of publication hereof, after which date the executor will convey or distribute the assets, having regard only to the claims of which he then has notice.

SUZANNE LYTTLETON LAWYERS, PO Box 2181, St Kilda West, Victoria 3182. Telephone: 9646 4477.

FAYE MENTHA FITZGIBBON, late of 87 Ballarat Road, Footscray, Victoria, deceased.

Creditors, next-of-kin and others having claims in respect of the Will/estate of the abovenamed deceased, who died on 5 March 2020, are required by the executor, Mark Adrian Fitzgibbon, care of Level 24, 570 Bourke Street, Melbourne, Victoria 3000, to send particulars of their claims to him, within 60 days from the date of publication of this notice, after which date the executor may convey or distribute the assets and the estate, having regard only to the claims of which he then has notice.

TR LEGAL, Level 24, 570 Bourke Street, Melbourne, Victoria 3000.

VANESSA LEE STRYDOM, late of 75 Spencer Street, Thornbury, Victoria 3071, deceased.

Creditors, next-of-kin and others having claims in respect of the Will/estate of the

abovenamed deceased, who died on 4 November 2020, are required by the executor, Darren John Ryan, care of Level 24, 570 Bourke Street, Melbourne, Victoria 3000, to send particulars of their claims to him, within 60 days from the date of publication of this notice, after which date the executor may convey or distribute the assets and the estate, having regard only to the claims of which he then has notice.

TR LEGAL, Level 24, 570 Bourke Street, Melbourne, Victoria 3000.

G8

SHIRLEY DAWN BROOKS, late of 120 North Road, Avondale Heights, Victoria, retired, deceased.

Creditors, next-of-kin and others having claims in respect of the estate of the abovenamed deceased, who died on 9 December 2020, are required by the executors, Robert Smith and Jeffrey Noel Brooks, to send particulars to them, care of the undermentioned solicitors, by 25 April 2021, after which date the executors may convey or distribute the assets, having regard only to the claims of which they then had notice.

ZION LEGAL, Level 11, 456 Lonsdale Street, Melbourne, Victoria 3000.

ADVERTISEMENT OF ONLINE AUCTION BY THE SHERIFF

On Friday 26 March 2021, at 11 am (unless process is stayed or satisfied), all the estate and interest (if any) of the person(s) named below, in the land described below, will be auctioned online by the Sheriff.

Linda Howard of Apartment 505, 94 River Esplanade, Docklands 3008, as shown on Certificate of Title as Linda Susan Howard, sole proprietor of an estate in fee simple in the land described on Certificate of Title Volume 10864 Folio 453 upon which is erected an Apartment and known as Apartment 505, 94 River Esplanade, Docklands 3008.

The following recordings in the Register affect or may affect the land as at 28 January 2021:

- Covenant No. PS428541D
- Section 173 Planning and Environment Act 1987 Agreement AC012063U

- Owners Corporation 1 Plan No. PS428541D
- Owners Corporation 2 Plan No. PS428541D
- Owners Corporation 9 Plan No. PS428541D
- Owners Corporation 11 Plan No. PS428541D.

The Sheriff is unable to provide access to these properties. Refer to the advertisement on realestate.com.au for further information.

Terms: 10% deposit on the fall of the hammer. Balance within 14 days unless as stated in particulars of sale in contract of sale. Payment is by EFT only, using OSKO.

NOTE: this is an online auction only, online registration is required, a copy of the registration form can be obtained from the website listed below. All registration forms must be emailed to realestatesection@justice.vic.gov.au prior to the auction to participate.

Please visit the Sheriff's Office Victoria Real Estate Section website at www.justice.vic.gov.au/ sheriffrealestate for an information sheet on Sheriff's Auctions, a contract of sale and further information. Alternately, you can contact the Sheriff's Office Victoria Real Estate Section at realestatesection@justice.vic.gov.au

SHERIFF OF VICTORIA

GOVERNMENT AND OUTER BUDGET SECTOR AGENCIES NOTICES

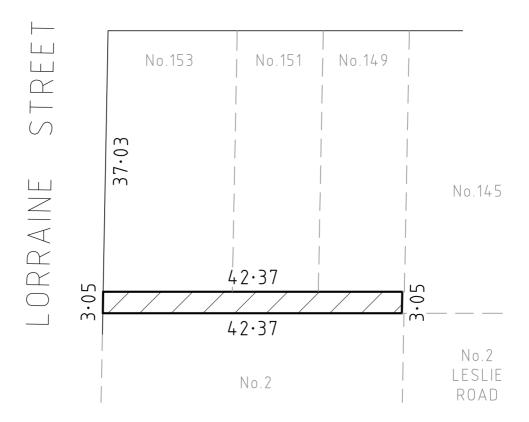
MOONEE VALLEY CITY COUNCIL

Road Discontinuance

At its meeting of 9 February 2021, and acting under clause 3 of schedule 10 of the **Local Government Act 1989**, Moonee Valley City Council resolved to discontinue the road abutting the rear of 149 to 153 Buckley Street, Essendon, being part of the roads contained on Certificate of Title Volume 11639 Folio 479 shown as hatched on the plan below and to sell the land from the road to the owner of 149 to 153 Buckley Street, Essendon, by private treaty.

The land is to be sold subject to any right, power or interest held by City West Water and Moonee Valley City Council in connection with sewer, drain and pipes under the control of that authority in or near the road.

BUCKLEY STREET



HELEN SUI Chief Executive Officer



Victoria Government Gazette

Road Management Act 2004

ROAD MANAGEMENT PLAN 2021–2025 STATUTORY REVIEW OF ROAD MANAGEMENT PLAN

In accordance with section 54 of the Road Management Act 2004, notice is hereby given that the Moonee Valley City Council will conduct a review of its Road Management Plan. The purpose of the review is to assess current road management practices, including the inspection, maintenance and repair of all Council's roads as listed in its Register of Public Roads, taking account of financial considerations, community expectations and service delivery priorities.

A copy of the current Road Management Plan 2017–2021 and the draft Road Management Plan 2021–2025 can be inspected at our Council Civic Centre, located at 9 Kellaway Avenue, Moonee Ponds, during normal office hours. Alternatively, the plan and the draft plan can be viewed from Council's website located at www.mvcc.vic.gov.au/rmp

Any person wishing to make comment as part of this review can do so by email: rmpfeedback@ mvcc.vic.gov.au; in writing to RMP Feedback, PO Box 126, Moonee Ponds, Victoria 3039; handing in written feedback in person at our Civic Centre.

Council will consider all submissions received from 9.00 am Thursday 4 February up to 5.00 pm Thursday 4 March 2021.

For further information please contact Council's Infrastructure Maintenance Coordinator, Mr Jonathon Horne on (03) 83251718.



BALLARAT CITY COUNCIL

Proposed Amendment of Road Management Plan

In accordance with section 54(6) of the **Road Management Act 2004**, and regulation 10(1) of the Road Management (General) Regulations 2016, The City of Ballarat (Council) gives notice that it proposes to amend its Road Management Plan (RMP).

The purpose of the proposed Amendments is to incorporate into the RMP the suggested improvements identified in Council's written review report which summarises the findings and conclusions of the review of Council's current RMP (V6) 2019.

This includes:

 Changes to standards for inspection, maintenance and repair, including inspection frequencies, compulsory intervention levels and response times.

The Amendments apply to all of the roads and classes of roads in the Municipality for which Council is the responsible road authority under the Act.

A copy of the proposed amended RMP and the review report may be obtained or inspected at Council Offices, 25 Armstrong Street South, Ballarat, or accessed on the City of Ballarat website, www.ballarat.vic.gov.au

Any person who is aggrieved by the proposed Amendments may make a submission on the proposed Amendments to Council by close of business on Thursday 1 April 2021.

Submissions must be in writing, marked as 'Proposed Amendment to Road Management Plan' and be addressed to: Safety, Risk and Compliance Services, City of Ballarat, PO Box 655, Ballarat 3353; or by email to info@ballarat.vic.gov.au

CITY OF GREATER GEELONG

Notice of Intention to Review a Road Management Plan

The City of Greater Geelong is undertaking a review of its Municipal Road Management Plan in accordance with the **Road Management Act 2004** and Road Management (General) Regulations 2016.

The Municipal Road Management Plan establishes a management approach for the local road and footpath network functions in achieving the necessary levels of service and performance targets outlined in the plan.

The purpose of the review is to assess the current road and footpath management practices, including the inspection, maintenance and repair of all the City's roads as listed in its Register of Public Roads, taking account of financial considerations, community expectations and service delivery priorities.

A copy of the proposed Road Management Plan may be inspected at 100 Brougham Street, Geelong, during office hours or from our website, www.geelongaustralia.com.au/yoursay

Any person wishing to make comment as part of this review can do so before 5.00 pm Friday 26 March 2021, via our website or writing to the City attention Steven Quick, Senior Asset Management Engineer via: email, contactus@geelongcity.vic.gov.au; post, PO Box 104, Geelong, Victoria 3220.



Road Management Act 2004

ROAD MANAGEMENT PLAN 2021–2025 STATUTORY REVIEW OF ROAD MANAGEMENT PLAN

In accordance with section 54 of the **Road Management Act 2004**, notice is hereby given that Macedon Ranges Shire Council will conduct a review of its Road Management Plan. The purpose of the review is to assess current road management practices, including the inspection, maintenance and repair of all Council's roads as listed in its Register of Public Roads, taking account of financial considerations, community expectations and service delivery priorities.

A copy of the current Road Management Plan 2017–2021 and the draft Road Management Plan 2021–2025 can be viewed at our Council Administration Centres, located at 40 Robertson Road, Gisborne, or 129 Mollison Street, Kyneton, between 10.00 am – 3.00 pm during the period of 3–31 March 2021. Alternatively, the plan and the draft plan can be viewed on Council's website located at www.mrsc.vic.gov.au

Any person wishing to make comment as part of this review can do so by email to mrsc@mrsc.vic.gov.au or in writing to Macedon Ranges Shire Council, PO Box 151, Kyneton.



COMMON SEAL AND CONDUCT AT MEETINGS LOCAL LAW 2020

Notice is hereby given that Mitchell Shire Council at its meeting on 15 February 2021 resolved to make the Common Seal and Conduct at Meetings Local Law 2020, in accordance with section 111 of the Local Government Act 1989 and section 14(2c) of the Local Government Act 2020.

Purpose and general purport of Local Law

The purpose of the Local Law is to regulate the use of Council's Common Seal and set out offences and penalties associated with the misuse of the Common Seal and particular provisions of the Governance Rules.

The Local Law comes into operation on 15 February 2021. Copies of the Common Seal and Conduct at Meetings Local Law 2020 are available for inspection at the Council Offices at 113 High Street, Broadford, and Customer and Library Service Centres at Seymour, Kilmore and Wallan.

Copies are also available on Council's website at www.mitchellshire.vic.gov.au

BRETT LUXFORD Chief Executive Officer



BOROUGH OF OUEENSCLIFFE

General Local Law 2021 and associated Policies and Procedures Manual

Notice is hereby given pursuant to section 119(3) of the Local Government Act 1989 that at its meeting on 17 February 2021 the Borough of Queenscliffe Council resolved to make General Local Law 2021, and associated Policies and Procedures Manual.

The purpose and general purport of General Local Law 2021 is to:

- provide for those matters which require a Local Law under the Local Government Act 1989 (a) (the Act) and any other Act;
- (b) prohibit, regulate and control activities, events, practices and behavior in places so that no nuisance is caused and there is no detriment to the amenity of the neighborhood, to a person or to a person's property;
- provide for the administration and exercise of Council powers and functions; (c)
- provide for the peace, order and good governance of the municipal district of the Borough of (d) Oueenscliffe;
- regulate and control the use of the Council's Common Seal; and (e)
- (f) repeal any redundant Local Laws.

A copy of General Local Law 2021 and associated Policies and Procedures Manual is available for inspection, and available for purchase upon request, at the Council Offices at 50 Learmonth Street, Queenscliff, and may also be accessed on Council's website - www.queenscliffe.vic.gov.au

MARTIN GILL

Chief Executive Officer

wyndhamcity

PUBLIC NOTICE

NOTICE OF ADOPTED LOCAL LAW

Notice is given pursuant to section 119(3) of the **Local Government Act 1989** that, at its meeting on 2 February 2021, Wyndham City Council (Council) resolved to make the Governance Local Law 2021 (Local Law).

The purpose of the Local Law is to:

- regulate the use of the common seal;
- make it an offence for a person to use the common seal without the authority of Council;
- make it an offence for a person to record a meeting of Council or a Delegated Committee by audio or visual means without consent:
- make it an offence for a person to engage in an act of disorder at a meeting of Council or a Delegated Committee; and
- provide for the good governance of the municipal district.

The Local Law:

- revokes Council's Governance Law 2013;
- provides for the form and safekeeping of Council's common seal, and who can use the common seal;
- requires written consent to be obtained before a meeting can be recorded;
- creates offences relating to use of the common seal, recording meetings and behaviour at meetings; and
- provides for the administration and enforcement of the proposed Local Law.

A copy of the Local Law may be obtained, during office hours at the Wyndham City Council Office: 45 Princes Highway, Werribee 3030, and is also available on Council's website at https://www.wyndham.vic.gov.au/sites/default/files/2021-02/Governance%20Rules.pdf

Any person requiring further information concerning the adopted Local Law should in the first instance contact Council's Customer Service Team on 9742 0777.



G8

KINGSTON

Planning And Environment Act 1987 KINGSTON PLANNING SCHEME

Notice of the Preparation of an Amendment Amendment C198king

The Kingston City Council has prepared Amendment C198king to the Kingston Planning Scheme

The land affected by the Amendment is located at 19 Tarella Road, Chelsea also (Lot 2 on PS738459 and Lot 18 on LP5846).

The Amendment proposes to rezone the subject site from General Residential Zone – Schedule 3 (GRZ3) to Public Park and Recreation Zone (PPRZ) to create a public open space and protect important biodiversity of significance.

You may inspect the Amendment, any documents that support the Amendment and the explanatory report about the Amendment, free of charge, at the Kingston City Council website at http://www.kingston.vic.gov.au/Property-and-Development/Planning-Scheme-Amendments/ Current-Amendments; and at the Department of Environment, Land, Water and Planning website, www.delwp.vic.gov.au/public-inspection

Any person who may be affected by the Amendment may make a submission to the planning authority about the Amendment. Submissions must be made in writing giving the submitter's name and contact address, clearly stating the grounds on which the Amendment is supported or opposed and indicating what changes (if any) the submitter wishes to make.

Name and contact details of submitters are required for Council to consider submissions and to notify such persons of the opportunity to attend Council Meetings and any public hearing held to consider submissions. The closing date for submissions is 29 March 2021.

A submission must be sent to: Post: Kingston City Council, Strategic Planning Unit, 1230 Nepean Highway, Cheltenham, Victoria 3192, or via email at strategicplanning@kingston.vic.gov.au

The planning authority must make a copy of every submission available at its office and/ or on its website for any person to inspect, free of charge, for two months after the Amendment comes into operation or lapses.

PAUL MARSDEN Manager, City Strategy Kingston City Council



Planning and Environment Act 1987

MELTON PLANNING SCHEME

Notice of the Preparation of an Amendment Amendment C170

The Melton City Council has prepared Amendment C170 to the Melton Planning Scheme.

The Amendment proposes to implement the findings of the Development Plan Overlay Review January 2019 which recommends eight of Council's 16 existing DPO Schedules be removed either partially, or in their entirety, as they are no longer an appropriate planning control, given the development that has occurred.

The Amendment applies to significant parts of the Municipality within the suburbs of Brookfield, Burnside, Burnside Heights, Caroline Springs, Hillside, Ravenhall, Taylors Hill and Truganina.

You may inspect the Amendment, any documents that support the Amendment and the explanatory report about the Amendment, free of charge, online: at the Melton City Council website, www.melton.vic.gov.au/planningschemeamendments; and at the Department of Environment, Land, Water and Planning website, www.delwp.vic.gov.au/public-inspection

Any person who may be affected by the Amendment may make a submission to the

planning authority about the Amendment. Submissions must be made in writing giving the submitter's name and contact address, clearly stating the grounds on which the Amendment is supported or opposed and indicating what changes (if any) the submitter wishes to make.

Name and contact details of submitters are required for Council to consider submissions and to notify such persons of the opportunity to attend Council Meetings and any public hearing held to consider submissions. The closing date for submissions is Wednesday 7 April 2021. A submission must be sent to the Manager City Design and Strategy, Melton City Council, PO Box 21, Melton 3337, or via email to citysupport@melton.vic.gov.au

The planning authority must make a copy of every submission available at its office and/ or on its website for any person to inspect, free of charge, for two months after the Amendment comes into operation or lapses.

KEL TORI Chief Executive Officer

Planning and Environment Act 1987

STONNINGTON PLANNING SCHEME

Notice of the Preparation of an Amendment

Amendment C296ston

The Stonnington City Council has prepared Amendment C296ston to the Stonnington Planning Scheme.

The land affected by the Amendment is all land in the City of Stonnington.

The Amendment proposes to facilitate the collection of funds from development for a range of specified infrastructure and open space projects by:

- introducing the Development Contribution Plan Overlay and Development Contributions Plan Overlay Schedule 1 (DCPO1) into the Stonnington Planning Scheme
- applying the DCPO1 to all land in the Stonnington Planning Scheme
- amending the Schedule to Clause 72.03 to provide for new planning scheme maps
- incorporating into the Stonnington Planning Scheme the Stonnington Municipal Wide Development Contributions Plan 2020–2040 by listing it in the Schedule to Clause 72.04.

You may inspect the Amendment, any documents that support the Amendment and the explanatory report about the Amendment, free of charge, as follows: on the City of Stonnington website, www.stonnington.vic.gov.au/amendmentc296; on the Department of Environment, Land, Water and Planning website, www.delwp.vic.gov.au/public-inspection; during office hours, at the office of the planning authority, Stonnington City Council, Stonnington City Centre, 311 Glenferrie Road, Malvern 3144, subject to Covid-19 restrictions as imposed by the State Government.

Any person who may be affected by the Amendment may make a submission to the planning authority about the Amendment. Submissions must be made in writing giving the submitter's name and contact address, clearly stating the grounds on which the Amendment is supported or opposed and indicating what changes (if any) the submitter wishes to make.

Name and contact details of submitters are required for Council to consider submissions and to notify such persons of the opportunity to attend Council Meetings and any public hearing held to consider submissions. The closing date for submissions is 31 March 2021. A submission must be sent to the City of Stonnington PO Box 58, Malvern, Victoria 3144.

The planning authority must make a copy of every submission available for any person to inspect, free of charge, for two months after the amendment comes into operation or lapses.

> SUSAN PRICE Manager City Strategy

Planning and Environment Act 1987

WARRNAMBOOL PLANNING SCHEME

Notice of the Preparation of an Amendment

Amendment C204warr

The Warrnambool City Council has prepared Amendment C204warr to the Warrnambool Planning Scheme.

The Amendment affects the whole of the municipality.

The Amendment proposes to provide policy direction on signs that require a planning permit, by making changes to the Local Planning Policy Framework, which includes setting objectives,

strategies and guidance for signs in the municipality.

G 8

You may inspect the Amendment, any documents that support the Amendment and the explanatory report about the Amendment, free of charge, at the following locations: during office hours, at the office of the planning authority, Warrnambool City Council, Civic Centre, 25LiebigStreet, Warrnambool; Council's website, https://www.warrnambool.vic.gov.au/planning-scheme-amendments; at the Department of Environment, Land, Water and Planning website, www.delwp.vic.gov.au/public-inspection

Any person who may be affected by the Amendment may make a submission to the planning authority about the Amendment. Submissions must be made in writing giving the submitter's name and contact address, clearly stating the grounds on which the Amendment is supported or opposed and indicating what changes (if any) the submitter wishes to make.

Name and contact details of submitters are required for Council to consider submissions and to notify such persons of the opportunity to attend Council Meetings and any public hearing held to consider submissions. The closing date for submissions is Monday 29 March 2021. A submission must be sent to Julie Glass, Coordinator City Strategy, Warrnambool City Council, PO Box 198, Warrnambool, Victoria 3280, or by email to planning@warrnambool. vic.gov.au

The planning authority must make a copy of every submission available at its office for any person to inspect, free of charge, for two months after the Amendment comes into operation or lapses.

> VIKKI KING Acting Chief Executive

Creditors, next-of-kin and others having claims against the estate of any of the undermentioned deceased persons are required to send particulars of their claims to State Trustees Limited, ABN 68 064 593 148, of 1 McNab Avenue, Footscray, Victoria 3011, the personal representative, on or before 27 April 2021, after which date State Trustees Limited may convey or distribute the assets, having regard only to the claims of which State Trustees Limited then has notice.

- JOSIPOVIC, Marija, late of 5 Howson Street, Brunswick West, Victoria 3055, deceased, who died on 3 October 2015.
- MARION, Joseph Francis, late of Homewood Aged Care, 8 Young Road, Hallam, Victoria 3803, retired, deceased, who died on 13 November 2020. Date of Grant 12 February 2021.
- McGRATH, Norma Olive, late of Blue Cross, 13 Eagland Road, Cheltenham, Victoria 3192, deceased, who died on 26 August 2020.
- MEAGHER, Patrick Herbert, late of Faversham House, 27 Shierlaw Avenue, Canterbury, Victoria 3126, retired, deceased, who died on 2 December 2020. Date of Grant 12 February 2021.
- OLSEN, David John, late of Bupa Aged Care, 89 Dalton Road, Thomastown, Victoria 3074, deceased, who died on 24 March 2020.
- PRESTON, Elizabeth Elsie, late of Unit 9, 144 Bible Street, Eltham, Victoria 3095, retired, deceased, who died on 25 November 2020.
- WATERS, James William Peace, late of Vasey RSL Aged Care, 85 Overport Road, Frankston South, Victoria 3199, deceased, who died on 9 April 2020.

Dated 16 February 2021

Creditors, next-of-kin and others having claims against the estate of any of the undermentioned deceased persons are required to send particulars of their claims to State Trustees Limited, ABN 68 064 593 148, of 1 McNab Avenue, Footscray, Victoria 3011, the personal representative, on or before 28 April 2021, after which date State Trustees Limited may convey or distribute the assets, having regard only to the claims of which State Trustees Limited then has notice.

- CANNAN, Bryan Gerald, late of 25 Beatrice Street, Preston, Victoria 3072, deceased, who died on 26 September 2020.
- CHAMIER, Gwenneth Emily, late of 10 Lawrence Street, Eaglemont, Victoria 3084, deceased, who died on 1 December 2020. Date of Grant 12 February 2021.
- CLARK, Craig Athol, late of Unit 1, 23 Margaret Street, Werribee, Victoria 3030, deceased, who died on 7 September 2020.

- HARDY, Eric Marr, late of Abberfield Aged Care, 378 Bluff Road, Sandringham, Victoria 3191, deceased, who died on 6 July 2019.
- HARRISON, Norman Albert, late of Craig Care, 25 Park Hill Drive, Berwick, Victoria 3806, deceased, who died on 21 November 2020. Date of Grant 12 February 2021.
- MOTT, Colleen Margaret, late of Sir Eric Pearce House, 273 Church Street, Richmond, Victoria 3121, deceased, who died on 10 November 2020. Date of Grant 12 February 2021.
- TURNBULL, John Walton, late of 24 Binalong Avenue, Chadstone, Victoria 3148, deceased, who died on 13 January 2021.

Dated 17 February 2021

Creditors, next-of-kin and others having claims against the estate of any of the undermentioned deceased persons are required to send particulars of their claims to State Trustees Limited, ABN 68 064 593 148, of 1 McNab Avenue, Footscray, Victoria 3011, the personal representative, on or before 3 May 2021, after which date State Trustees Limited may convey or distribute the assets, having regard only to the claims of which State Trustees Limited then has notice.

- BLOWERS, David Howard, late of Unit 11, 37 Ardlie Street, Attwood, Victoria 3049, deceased, who died on 8 December 2020.
- CIAVARELLA, Grazia, late of Cranhaven Lodge, 43–45 Lyall Street, Cranbourne, Victoria 3977, deceased, who died on 5 May 2020.
- COSTELLO, Michael Gerard, late of Scope Ref: 000008051, 113 Holden Street, Fitzroy North, Victoria 3068, deceased, who died on 1 August 2020.
- DE CEAN, Yoshiko, late of Bonbeach Residential Care, 440 Station Street, Bonbeach, Victoria 3196, formerly of 78 Berry Avenue, Edithvale, Victoria 3196, deceased, who died on 10 August 2019.
- MANWARING, Maxine Joyce, late of Melba Support Services – Ref: P10108, 16 Hunts Road, Haven, Victoria 3401, deceased, who died on 22 November 2020.
- MOLNAR, Tibor, late of Opal Aged Care, 3–5 Fort King Road, Paynesville, Victoria 3880, deceased, who died on 4 August 2020.

MUDIE, Geoffrey George, late of 4 Dorothy Street, Doveton, Victoria 3177, deceased, who died on 13 August 2019.

Dated 22 February 2021

Creditors, next-of-kin and others having claims against the estate of any of the undermentioned deceased persons are required to send particulars of their claims to State Trustees Limited, ABN 68 064 593 148, of 1 McNab Avenue, Footscray, Victoria 3011, the personal representative, on or before 4 May 2021, after which date State Trustees Limited may convey or distribute the assets, having regard only to the claims of which State Trustees Limited then has notice.

- COLLIE, Andrew Robert, late of Unit 2, 59 Chapel Street, St Kilda, Victoria 3182, deceased, who died on 22 April 2020.
- GAUDER, Muriel, late of Unit 2, 55 Essex Road, Surrey Hills, Victoria 3127, pensioner, deceased, who died on 6 November 2020.
- LUNDBERG, Betty May, late of Manor Court Aged Care, 5 Hogans Court, Werribee, Victoria 3030, retired, deceased, who died on 25 August 2020.
- MORIARTY, Bridget, late of John R. Hanna Aged Residential Care, 68 Wattle Grove, Mulgrave, Victoria 3170, deceased, who died on 4 November 2020.
- MULLARVEY, Desmond George, late of 102 Thomas Mitchell Drive, Wodonga, Victoria 3690, deceased, who died on 6 August 2020.
- ROSENBLUM, John Yehuda, late of 17 Lincoln Park Close, Point Cook, Victoria 3030, deceased, who died on 1 December 2020.
- ZANIER, Maria, late of 4 Fraser Street, Sunbury, Victoria 3429, deceased, who died on 24 July 2020.

Dated 23 February 2021

Co-operatives National Law (Victoria)

JACKSON'S CREEK COMMON EQUITY RENTAL HOUSING CO-OPERATIVE LTD GRAMPIANS PYRENEES WINE CO-OPERATIVE LIMITED

On application under section 601 AA of the **Corporations Act 2001** (the Act), NOTICE is hereby given under section 601 AA (4A) of the Act, as applied by section 453(a) of the

Co-operatives National Law (Victoria), that, at the expiration of two months from the date of this notice, the name of the co-operatives listed above will, unless cause is shown to the contrary, be removed from the register of co-operatives and their registration will be dissolved.

Dated at Melbourne this 25 February 2021

G 8

DAVID JOYNER

Deputy Registrar of Cooperatives

Co-operatives National Law (Victoria)

MELBOURNE UNIVERSITY FOOD CO-OPERATIVE LIMITED

On application under section 601 AB of the **Corporations Act 2001** (the Act), NOTICE is hereby given under section 601 AB (3) of the Act, as applied by section 453(a) of the **Co-operatives National Law (Victoria)**, that, at the expiration of two months from the date of this notice, the name of the co-operative listed above will, unless cause is shown to the contrary, be removed from the register of co-operatives and its registration will be dissolved.

Dated at Melbourne this 25 February 2021
DAVID JOYNER
Deputy Registrar of Cooperatives

Domestic Animals Act 1994

SECTION 5A

Notice of Approval of Applicable Organisations

I, Mary-Anne Thomas, Minister for Agriculture and Minister responsible for the **Domestic Animals Act 1994** (the Act), am satisfied that Master Dog Breeders & Associates (MDBA) meets the requirements under section 5A(1) of the Act and approve MDBA as an 'applicable organisation'.

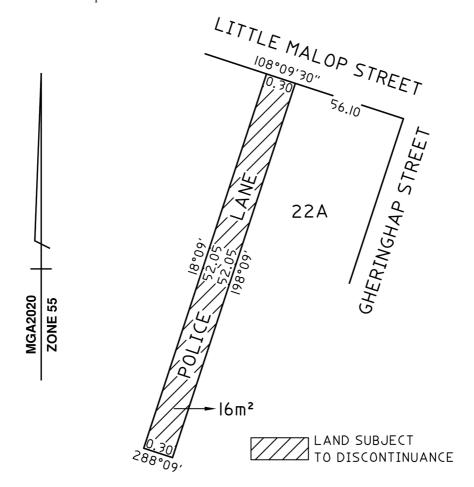
The approval takes effect by notice published in the Government Gazette and will continue until 30 September 2022, unless earlier revoked. Dated 18 February 2021

THE HON. MARY-ANNE THOMAS MP Minister for Agriculture

Development Victoria Act 2003

GEELONG ARTS CENTRE REDEVELOPMENT PROJECT ROAD CLOSURES

Notice is given under section 54 of the **Development Victoria Act 2003** (Act) of Development Victoria's decision under section 53(1) of the Act to permanently close part of the road known as Police Lane, being the part 0.3 metres wide and 52.05 metres long from Little Malop Street as shown hatched on the plan below.



The decision takes effect from the date of publication of this notice. For more information, contact Development Victoria on 03 8317 3400 or www.development.vic.gov.au/projects/geelong-arts-centre DEVELOPMENT VICTORIA

Electricity Industry Act 2000

DETERMINATION OF RATE OR RATES FOR PURCHASES OF SMALL RENEWABLE ENERGY GENERATION ELECTRICITY UNDER SECTION 40FBB

The Essential Services Commission (the Commission) gives notice under section 40FBB of the **Electricity Industry Act 2000** that it has determined the rates for purchases of small renewable energy generation electricity by a relevant licensee from a customer who is a relevant generator.

The minimum rates determined by the Commission to apply from 1 July 2021 are:

- a flat rate of \$0.067 per kilowatt-hour, and/or
- time-varying rates of \$0.067 per kilowatt-hour off-peak, \$0.061 per kilowatt-hour shoulder, and \$0.109 per kilowatt-hour for peak.

Off-peak times are from 10 pm to 7 am weekdays and from 10 pm to 7 am weekends. Shoulder times are from 7 am to 3 pm and 9 pm to 10 pm weekdays and from 7 am to 10 pm weekends. Peak times are from 3 pm to 9 pm weekdays.

For further information regarding the Commission's determination see 'Minimum electricity feed-in tariffs to apply from 1 July 2021 – Final decision', which is available on the Commission's website at www.esc.vic.gov.au

Dated 25 February 2021

KATE SYMONS Chairperson, Essential Services Commission

Fisheries Act 1995

FURTHER QUOTA ORDER UNDER SECTION 64A THE BANDED MORWONG FISHERY

- I, Travis Dowling, Chief Executive Officer, Victorian Fisheries Authority, having undertaken consultation in accordance with section 3A of the **Fisheries Act 1995**, make the following Quota Order under section 64A of the Act for the Banded Morwong Fishery.
- 1. This Order applies for the period commencing 1 April 2021 and ending 31 March 2022, both dates inclusive (the quota period).
- 2. The total allowable commercial catch for the banded morwong fishing zone is 2,920 fish.
- 3. Individual quota units equate to 1 fish per quota unit.

This order commences on 1 April 2021 and remains in force until the end of 31 March 2022.

Note: Banded Morwong Fishery Access Licences are issued to two licence holders with quota units being apportioned equally between the two licences.

TRAVIS DOWLING Chief Executive Officer Victorian Fisheries Authority

Fisheries Act 1995

FISHERIES NOTICE 2021

I, Travis Dowling, Chief Executive Officer of the Victorian Fisheries Authority, as delegate for the Minister for Fishing and Boating, having undertaken consultation in accordance with section 3A of the **Fisheries Act 1995** (the Act), make the following Fisheries Notice under sections 114 and 152 of the Act:

Dated 18 February 2021

TRAVIS DOWLING Chief Executive Officer Victorian Fisheries Authority

FISHERIES (CORNER INLET FISHERY) NOTICE 2021

1. Title

This Notice may be cited as the Fisheries (Corner Inlet Fishery) Notice 2021.

2. **Objectives**

G8

The objectives of this Notice are to:

- i. Prohibit the use of a seine net that does not have one end anchored by any individual Corner Inlet Fishery Access Licence holder.
- ii. Prohibit more than one repositioning of the anchored end of a seine net by any individual Corner Inlet Fishery Access Licence holder.
- Prohibit the use of a seine net that has a rope or combination of ropes attached that iii. are more than a total of 100 metres in length by any individual Corner Inlet Fishery Access Licence holder at any given time.
- Further prohibit the movement of both ends of the seine net at the same time by any iv. individual Corner Inlet Fishery Access Licence holder at any given time.
- Require the installation and operation of a Vessel Monitoring System on any V. motorised tender boat or any tender boat equipped with a mechanical device capable of propelling, hauling or retrieving a seine net by any individual Corner Inlet Fishery Access Licence holder.

3. **Authorising provision**

This Notice is made under sections 114 and 152 of the Act.

4. Commencement

- This Notice comes into operation on 1 March 2021, except for clause 10. (1)
- (2) Clause 10 comes into operation on 1 April 2021.

Definitions 5.

In this Fisheries Notice -

'shot' in relation to a seine net means the act of setting a seine net using a boat, with or without the assistance of a tender boat, and the hauling or retrieval of the same seine net back on board the boat or tender boat, ready for a new shot.

6. Prohibition on the use of a seine net that does not have one end anchored

- For the purposes of section 114 of the Act, the use of a seine net by the holder of a (1) Corner Inlet Fishery Access Licence, or a person acting or purporting to act under the licence, is prohibited unless one end of the seine net or rope attached to one end of the seine net is at all times
 - securely anchored or made fast to the seabed or shore; or a)
 - b) securely attached to a tender boat and that tender boat is securely anchored or made fast to the seabed or shore.
- Sub-clause (1) does not apply to a Corner Inlet Fishery Access Licence holder, or a (2) person acting or purporting to act under the licence, who –
 - has used a boat to tow one end of the seine net in a circular or tear drop manner a) to close the net and is retrieving or hauling the net to complete the shot once the net is closed: or
 - b) has lifted the anchored end of a seine net or lifted the anchor of a tender boat to which a seine net is attached to reposition the seine net to a location that will assist with the closing of the net or the completion of the shot.

7. Prohibition on repositioning the anchored end of a seine net more than once

For the purposes of section 114 of the Act, the lifting of the anchored end of a seine net or the lifting of the anchor of a tender boat to which a seine net is attached more than once

during a seine net shot by a Corner Inlet Fishery Access Licence holder, or a person acting or purporting to act under the licence is prohibited.

8. Prohibition on the use of more than 100 metres of rope attached to a seine net

For the purposes of section 114 of the Act, the use of a rope or a combination of ropes more than 100 metres in length that are attached to a seine net by a Corner Inlet Fishery Access Licence holder, or a person acting or purporting to act under the licence is prohibited.

9. Prohibition on the movement of both ends of the seine net at the same time

- (1) For the purposes of section 114 of the Act, the use of any mechanical assistance to propel both ends of a seine net at the same time by the holder of a Corner Inlet Fishery Access Licence, or a person acting or purporting to act under the licence is prohibited.
- (2) For the purposes of section 114 of the Act, the use of any mechanical assistance in combination with a boat to propel both ends of a seine net at the same time by the holder of a Corner Inlet Fishery Access Licence, or a person acting or purporting to act under the licence is prohibited.
- (3) Sub-clauses (1) and (2) do not apply to a Corner Inlet Fishery Access Licence holder, or a person acting or purporting to act under the licence, who
 - a) has used a boat to tow one end of the seine net in a circular or tear drop manner to close the net; and
 - b) is retrieving or hauling the net to complete the shot once the net is closed.

10. Prohibition on the use of certain tender boats unless a Vessel Monitoring System is installed and operated

- (1) For the purposes of section 114 of the Act, the use of a motorised tender boat to assist in any seine net shot authorised under a Corner Inlet Fishery Access Licence is prohibited.
- (2) For the purposes of section 114 of the Act, the use of a tender boat that is equipped with a mechanical device capable of propelling, hauling or retrieving a seine net to assist in any seine net shot authorised under a Corner Inlet Fishery Access Licence is prohibited.
- (3) Sub-clauses (1) and (2) do not apply to a Corner Inlet Fishery Access Licence holder, or a person acting or purporting to act under the licence, who
 - a) has installed on the tender boat a vessel monitoring system that complies with the conditions set out in Subdivision 1 of Division 2 of Part 17 of the Fisheries Regulations 2019; and
 - b) is operating the vessel monitoring system on the tender boat in compliance with the conditions set out in Subdivision 1 of Division 2 of Part 17 of the Fisheries Regulations 2019.

11. Application to Fisheries Reserves

For the purposes of section 152(4), this notice applies to all Fisheries Reserves.

12. Revocation

Unless sooner revoked, this Notice will be revoked on 28 February 2022.

Notes:

Contravention of any prohibition under section 114 of the Act, as set out in this Fisheries Notice, is an offence under section 114(3) of the Act. A maximum penalty of 100 penalty units or 6 months imprisonment or both applies.

Regulation 74 of the Fisheries Regulations 2019 prohibits the taking of fish by dragging or drawing a seine net containing fish on to dry land or into water less than 60 centimetres deep.

Regulation 182(2) of the Fisheries Regulations 2019 prohibits Corner Inlet Fishery Access Licence holders from using a boat or boats under propulsion to tow both ends of any seine net at the same time.

A Vessel Monitoring System is not required on a non-motorised tender boat.

Forests Act 1958

DETERMINATION OF FIREWOOD COLLECTION AREAS

I, Andrew Morrow, Deputy Chief Fire Officer, Barwon South West Region, Department of Environment, Land, Water and Planning, make the following determination under section 57U of the Forests Act 1958.

Definitions

In this determination and with reference to a numbered item in the table in the determination:

- (a) *closing date*, being the date of revocation of the determination of a firewood collection area, means the date specified in column 6 of the item;
- (b) *opening date*, being the date on which the determination of a firewood collection area comes into operation, means the date specified in column 5 of the item or, if no date is specified, the date on which this determination is published in the Government Gazette.

Determination

21-001

South West

West

Weerona/Pines Road

Each area of State forest shown hatched on a plan lodged in the Central Plan Office of the Department of Environment, Land, Water and Planning, the number of which is shown in column 1 of an item in the table in this determination, is a firewood collection area for the purposes of section 57U of the **Forests Act 1958**, effective from the opening date for that area until the closing date for that area (inclusive).

Item	Column 1	Column 2	Column 3	Column 4	Column 5	Column 6
no.	LEGL no.	DELWP region	DELWP district	Name of firewood collection area	Opening date	Closing date
1	LEGL./ 17-680	Barwon South West	Otway	Thompipe Ground Firewood	1/03/2021	30/06/2021
2	LEGL./ 17-681	Barwon South West	Otway	Boorook Ground Firewood	1/03/2021	30/06/2021
3	LEGL./ 20-095	Barwon South West	Otway	East Wormbete Creek Road Ground Firewood	1/03/2021	30/06/2021
4	LEGL./ 20-096	Barwon South West	Otway	Paddys Swamp Road Ground Firewood	1/03/2021	30/06/2021
5	LEGL./ 20-383	Barwon South West	Otway	Delaneys Taylors Ground Firewood	1/03/2021	30/06/2021
6	LEGL./ 17-693	Barwon South West	Far South West	Homerton SF – Gee Road	1/03/2021	30/06/2021
7	LEGL./ 17-692	Barwon South West	Far South West	Annya SF – New Road South	1/03/2021	30/06/2021
8	LEGL./ 20-389	Barwon South West	Far South West	Digby – Range and Haydens Road	1/03/2021	30/06/2021
9	LEGL./ 20-390	Barwon South West	Far South West	Casterton – Zanello Road	1/03/2021	30/06/2021
10	LEGL./	Barwon	Far South	Hotspur SF –	1/03/2021	30/06/2021

Table - Firewood collection areas

11	LEGL./ 21-002	Barwon South West	Far South West	Roseneath SF – Morans Road East	1/03/2021	30/06/2021
12	LEGL./ 21-003	Barwon South West	Far South West	Dergholm – Dergholm – Chetwynd Road	1/03/2021	30/06/2021
13	LEGL./ 21-004	Barwon South West	Far South West	Cobboboonee FP – Coffeys Lane South	1/03/2021	30/06/2021
14	LEGL./ 21-005	Barwon South West	Far South West	Mount Clay – Tower Road	1/03/2021	30/06/2021

Notes

- 1. The information in columns 2, 3 and 4 of the table is for information only.
- 2. **DELWP** means Department of Environment, Land, Water and Planning.
- 3. The legal plan of any firewood collection area may be obtained from the Central Plan Office of the Department of Environment, Land, Water and Planning see https://www.landata.vic.gov.au, select Central Plan Office, and LEGL Plan. Maps of firewood collection areas that are open from time to time may be obtained from www.ffm.vic.gov.au/firewood.
- 4. There are no firewood collection areas open outside the firewood collection seasons as defined in the **Forests Act 1958**.

Dated 18 February 2021

ANDREW MORROW

Deputy Chief Fire Officer, Barwon South West Region Department of Environment, Land, Water and Planning as delegate of the Secretary to the Department of Environment, Land, Water and Planning

Forests Act 1958

DETERMINATION OF FIREWOOD COLLECTION AREAS

I, Tony J. English, Director Forest and Fire Operations, Deputy Chief Fire Officer, Grampians Region, Department of Environment, Land, Water and Planning, make the following determination under section 57U of the **Forests Act 1958**.

Definitions

In this determination and with reference to a numbered item in the table in the determination:

- (a) *closing date*, being the date of revocation of the determination of a firewood collection area, means the date specified in column 6 of the item;
- (b) *opening date*, being the date on which the determination of a firewood collection area comes into operation, means the date specified in column 5 of the item or, if no date is specified, the date on which this determination is published in the Government Gazette.

Determination

Each area of State forest shown hatched on a plan lodged in the Central Plan Office of the Department of Environment, Land, Water and Planning, the number of which is shown in column 1 of an item in the table in this determination, is a firewood collection area for the purposes of section 57U of the **Forests Act 1958**, effective from the opening date for that area until the closing date for that area (inclusive).

Table - Firewood collection areas

Victoria Government Gazette

Item	Column 1	Column 2	Column 3	Column 4	Column 5	Column 6
no.	LEGL no.	DELWP region	DELWP district	Name of firewood collection area	Opening date	Closing date
1	LEGL./18-340	Grampians	Midlands	Daylesford – Leonards Hill – South Bullarto Road – Road Side Thinning	01/03/2021	30/06/2021
2	LEGL./18-344	Grampians	Midlands	Trentham – Firth Road – Road Side Thinning	01/03/2021	30/06/2021
3	LEGL./18-372	Grampians	Midlands	Beaufort – Farley Lane	01/03/2021	30/06/2021
4	LEGL./18-373	Grampians	Midlands	Beaufort – Carngham Road	01/03/2021	30/06/2021
5	LEGL./18-374	Grampians	Midlands	Mt Cole – Pumpkin Point – Road Side Collection	16/04/2021	30/06/2021
6	LEGL./18-378	Grampians	Midlands	Mt Cole – Little Wimmera Track North – Road Side Collection	01/03/2021	30/06/2021
7	LEGL./20-394	Grampians	Midlands	Beaufort – Buckingham Creek – Road Side Collection	01/03/2021	30/06/2021
8	LEGL./20-012	Grampians	Midlands	Creswick – Niggle Road	01/03/2021	30/06/2021
9	LEGL./20-014	Grampians	Midlands	Mount Cole – Mount Cole Road	01/03/2021	30/06/2021
10	LEGL./20-253	Grampians	Midlands	Ross Creek – Corio Dam Road	01/03/2021	30/06/2021
11	LEGL./20-254	Grampians	Midlands	Mount Cole – Victoria Hill	16/04/2021	30/06/2021
12	LEGL./20-256	Grampians	Midlands	Daylesford – Old Blackwood Road – Road Side Thinning	01/03/2021	30/06/2021
13	LEGL./20-257	Grampians	Midlands	Daylesford – Mill Road – Road Side Thinning	01/03/2021	30/06/2021
14	LEGL./20-259	Grampians	Midlands	Mount Cole – Lower Wimmera Creek	01/03/2021	30/06/2021
15	LEGL./20-260	Grampians	Midlands	Beaufort – Box Track	01/03/2021	30/06/2021

16	LEGL./21-114	Grampians	Midlands	Enfield – Handsons Road/ Monmouth Mine – Roadside Collection	01/03/2021	30/06/2021
17	LEGL./21-115	Grampians	Midlands	Snake Valley – Nunns Road – Road Side Collection	01/03/2021	30/06/2021
18	LEGL./21-116	Grampians	Midlands	Ross Creek – Italian Gully – Road Roadside Collection	01/03/2021	30/06/2021
19	LEGL./21-117	Grampians	Midlands	Beaufort – Camp Hill – Road Side Collection	01/03/2021	30/06/2021
20	LEGL./17-002	Grampians	Wimmera	Brynterion Plantation	01/03/2021	30/06/2021
21	LEGL./17-005	Grampians	Wimmera	Wail East Sugar Gum Plantation	01/03/2021	30/06/2021
22	LEGL./18-349	Grampians	Wimmera	Kadnook – Powers Creek	01/03/2021	30/06/2021
23	LEGL./18-350	Grampians	Wimmera	Balmoral – Telangatuk Road	01/03/2021	30/06/2021
24	LEGL./19-019	Grampians	Wimmera	Woohlpooer Green Firewood	01/03/2021	30/06/2021
25	LEGL./19-204	Grampians	Wimmera	Barrett – Dogwood Road	01/03/2021	30/06/2021
26	LEGL./20-342	Grampians	Wimmera	Wail – Broken Dam	01/03/2021	30/06/2021
27	LEGL./20-393	Grampians	Wimmera	Illawarra – Commercial Road	01/03/2021	30/06/2021
28	LEGL./21-124	Grampians	Wimmera	Kalingur – East	01/03/2021	30/06/2021

Notes

- 1. The information in columns 2, 3 and 4 of the table is for information only.
- 2. **DELWP** means Department of Environment, Land, Water and Planning.
- 3. The legal plan of any firewood collection area may be obtained from the Central Plan Office of the Department of Environment, Land, Water and Planning see https://www.landata.vic.gov.au, select Central Plan Office, and LEGL Plan. Maps of firewood collection areas that are open from time to time may be obtained from www.ffm.vic.gov.au/firewood.
- 4. There are no firewood collection areas open outside the firewood collection seasons as defined in the **Forests Act 1958**.

Dated 19 February 2021

TONY J. ENGLISH

Director Forest and Fire Operations,
Deputy Chief Fire Officer, Grampians Region
Department of Environment, Land, Water and Planning
as delegate of the Secretary to the
Department of Environment, Land, Water and Planning

Forests Act 1958

DETERMINATION OF FIREWOOD COLLECTION AREAS

I, Scott Falconer, Deputy Chief Fire Officer, Loddon Mallee Region, Department of Environment, Land, Water and Planning, make the following determination under section 57U of the Forests Act 1958.

Definitions

In this determination and with reference to the numbered item in the table in the determination:

- (a) *closing date*, being the date of revocation of the determination of the firewood collection area, means the date specified in column 6 of the item;
- (b) *opening date*, being the date on which the determination of the firewood collection area comes into operation, means the date specified in column 5 of the item.

Determination

Each area of State forest shown hatched on a plan lodged in the Central Plan Office of the Department of Environment, Land, Water and Planning, the number of which is shown in column 1 of the item in the table in this determination, is a firewood collection area for the purposes of section 57U of the **Forests Act 1958**, effective from the opening date for that area until the closing date for that area (inclusive).

Being satisfied that it is necessary to do so for management of the supply of fallen or felled trees for domestic use as firewood in the region of the State comprising the shires of Campaspe, Gannawarra, Loddon and Swan Hill Rural City Council, I specify that only the following classes of persons (or their nominees) may cut and take away fallen or felled trees in the firewood collection area:

- (a) residents of the Shire of Campaspe;
- (b) residents of the Shire of Gannawarra;
- (c) residents of the Shire of Loddon;
- (d) residents of the Swan Hill Rural City Council;

Table - Firewood collection areas

Item no.	Column 1	Column 2	Column 3	Column 4	Column 5	Column 6		
1	LEGL no.	DELWP region	DELWP district	Name of firewood collection area	Opening date	Closing date		
	21-104	Loddon Mallee	Murray Goldfields	Wee Wee Rup Track DFW	01/04/2021	30/06/2021		

Notes

- 1. The information in columns 2, 3 and 4 of the table is for information only.
- 2. **DELWP** means Department of Environment, Land, Water and Planning.
- 3. The legal plan of any firewood collection area may be obtained from the Central Plan Office of the Department of Environment, Land, Water and Planning see https://www.landata.vic.gov.au. Maps of firewood collection areas that are open from time to time may be obtained from www.delwp.vic.gov.au/firewood.
- 4. There are no firewood collection areas open outside the firewood collection seasons as defined in the **Forests Act 1958**.
- 5. When a class of person is specified in relation to the firewood collection area under this determination, it is an offence under section 57W of the **Forests Act 1958** for any person who is not a member of that class or their nominee to cut and take away fallen or felled trees from that area.

Dated 19 February 2021

Signed by: SCOTT FALCONER

Deputy Chief Fire Officer, Loddon Mallee Department of Environment, Land, Water and Planning as delegate of the Secretary to the Department of Environment, Land, Water and Planning

Forests Act 1958

DETERMINATION OF FIREWOOD COLLECTION AREAS

I, Scott Falconer, Deputy Chief Fire Officer, Loddon Mallee Region, Department of Environment, Land, Water and Planning, make the following determination under section 57U of the Forests Act 1958.

Definitions

In this determination and with reference to a numbered item in the table in the determination:

- (a) *closing date*, being the date of revocation of the determination of a firewood collection area, means the date specified in column 6 of the item;
- (b) *opening date*, being the date on which the determination of a firewood collection area comes into operation, means the date specified in column 5 of the item or, if no date is specified, the date on which this determination is published in the Government Gazette.

Determination

Each area of State forest shown hatched on a plan lodged in the Central Plan Office of the Department of Environment, Land, Water and Planning, the number of which is shown in column 1 of an item in the table in this determination, is a firewood collection area for the purposes of section 57U of the **Forests Act 1958**, effective from the opening date for that area until the closing date for that area (inclusive).

Table	 Firewood 	collection	areas

Item no.	Column 1	Column 2	Column 3	Column 4	Column 5	Column 6
	LEGL no.	DELWP region	DELWP district	Name of firewood collection area	Opening date	Closing date
1	20-007	Loddon Mallee	Murray Goldfields	Alfs Dam	1/03/2021	30/06/2021
2	21-108	Loddon Mallee	Murray Goldfields	Bulldog	1/03/2021	30/06/2021
3	20-264	Loddon Mallee	Murray Goldfields	Cains North D	1/03/2021	30/06/2021
4	20-003	Loddon Mallee	Murray Goldfields	Gerry's Track	1/03/2021	30/06/2021
5	21-109	Loddon Mallee	Murray Goldfields	Graveyard	1/03/2021	30/06/2021
6	20-275	Loddon Mallee	Murray Goldfields	Hankin Track	1/03/2021	30/06/2021
7	20-280	Loddon Mallee	Murray Goldfields	Harper Norman DFW	1/03/2021	30/06/2021
8	20-069	Loddon Mallee	Murray Goldfields	M2 Track	1/03/2021	30/06/2021
9	20-274	Loddon Mallee	Murray Goldfields	Malakoff Track	1/03/2021	30/06/2021
10	21-107	Loddon Mallee	Murray Goldfields	McNutt East	1/03/2021	30/06/2021
11	21-105	Loddon Mallee	Murray Goldfields	Meadow Lane	1/03/2021	30/06/2021

12	20-273	Loddon Mallee	Murray Goldfields	Miles Loop	1/03/2021	30/06/2021
13	19-102	Loddon Mallee	Murray Goldfields	Noose Track	1/03/2021	15/04/2021
14	21-110	Loddon Mallee	Murray Goldfields	Red White Blue Track	1/03/2021	1/05/2021
15	20-266	Loddon Mallee	Murray Goldfields	United Lucknow – Stovewood	1/03/2021	30/06/2021
16	20-010	Loddon Mallee	Murray Goldfields	Wellsford B	1/03/2021	30/06/2021
17	21-106	Loddon Mallee	Murray Goldfields	Wellsford C	1/03/2021	30/06/2021

Notes

- 1. The information in columns 2, 3 and 4 of the table is for information only.
- 2. **DELWP** means Department of Environment, Land, Water and Planning.
- 3. The legal plan of any firewood collection area may be obtained from the Central Plan Office of the Department of Environment, Land, Water and Planning see https://www.landata.vic.gov.au, select Central Plan Office, and LEGL Plan. Maps of firewood collection areas that are open from time to time may be obtained from www.delwp.vic.gov.au/firewood.
- 4. There are no firewood collection areas open outside the firewood collection seasons as defined in the **Forests Act 1958**.

Dated 19 February 2021

Signed by:
SCOTT FALCONER
Deputy Chief Fire Officer, Loddon Mallee
Department of Environment, Land, Water and Planning
as delegate of the Secretary to the
Department of Environment, Land, Water and Planning

Forests Act 1958

DETERMINATION OF FIREWOOD COLLECTION AREAS

I, Chris Eagle, Deputy Chief Fire Officer, Port Phillip Region, Department of Environment, Land, Water and Planning, make the following determination under section 57U of the **Forests Act 1958**.

Definitions

In this determination and with reference to a numbered item in the table in the determination:

- (a) *closing date*, being the date of revocation of the determination of a firewood collection area, means the date specified in column 6 of the item;
- (b) *opening date*, being the date on which the determination of a firewood collection area comes into operation, means the date specified in column 5 of the item or, if no date is specified, the date on which this determination is published in the Government Gazette.

Determination

Each area of State forest shown hatched on a plan lodged in the Central Plan Office of the Department of Environment, Land, Water and Planning, the number of which is shown in column 1 of an item in the table in this determination, is a firewood collection area for the purposes of section 57U of the **Forests Act 1958**, effective from the opening date for that area until the closing date for that area (inclusive).

Item	Column 1	Column 2	Column 3	Column 4	Column 5	Column 6
no.	LEGL no.	DELWP region	DELWP district	Name of firewood collection area	Opening date	Closing date
1	LEGL./20-078	Port Phillip	Yarra	Burns Road	01/03/2021	30/06/2021
2	LEGL./20-080	Port Phillip	Yarra	Powelltown South	01/03/2021	30/06/2021
3	LEGL./20-081	Port Phillip	Yarra	West of Whites Corner	01/03/2021	30/06/2021
4	LEGL./20-082	Port Phillip	Yarra	Bunyip Road	01/03/2021	30/06/2021
5	LEGL./20-083	Port Phillip	Yarra	Torbets	01/03/2021	30/06/2021
6	LEGL./20-084	Port Phillip	Yarra	Mount Bride	01/03/2021	30/06/2021
7	LEGL./20-085	Port Phillip	Yarra	Mississippi	01/03/2021	30/06/2021
8	LEGL./20-086	Port Phillip	Yarra	McMahons	01/03/2021	30/06/2021
9	LEGL./20-087	Port Phillip	Yarra	Powelltown North	01/03/2021	30/06/2021
10	LEGL./20-305	Port Phillip	Yarra	Limberlost Road By-product	01/03/2021	30/06/2021
11	LEGL./20-306	Port Phillip	Yarra	Bunyip Road By-product	01/03/2021	30/06/2021
12	LEGL./21-119	Port Phillip	Yarra	Geary Track	01/03/2021	30/06/2021
13	LEGL./21-120	Port Phillip	Yarra	Reefton Fuelbreak	01/03/2021	30/06/2021
14	LEGL./21-121	Port Phillip	Yarra	Pauls Range	01/03/2021	30/06/2021
15	LEGL./21-122	Port Phillip	Yarra	Turner Road By-product	01/03/2021	30/06/2021
16	LEGL./21-123	Port Phillip	Yarra	Big Pats By-product	01/03/2021	30/06/2021

Table - Firewood collection areas

Notes

- 1. The information in columns 2, 3 and 4 of the table is for information only.
- 2. **DELWP** means Department of Environment, Land, Water and Planning.
- 3. The legal plan of any firewood collection area may be obtained from the Central Plan Office of the Department of Environment, Land, Water and Planning see https://www.landata.vic.gov.au, select Central Plan Office, and LEGL Plan. Maps of firewood collection areas that are open from time to time may be obtained from www.ffm.vic.gov.au/firewood.
- 4. There are no firewood collection areas open outside the firewood collection seasons as defined in the **Forests Act 1958**.

Dated 19 February 2021

CHRIS EAGLE

Deputy Chief Fire Officer, Port Phillip Region Department of Environment, Land, Water and Planning as delegate of the Secretary to the Department of Environment, Land, Water and Planning

Forests Act 1958

Victoria Government Gazette

DETERMINATION OF FIREWOOD COLLECTION AREAS

I, Aaron Kennedy, Deputy Chief Fire Officer, Hume Region, Department of Environment, Land, Water and Planning, make the following determination under section 57U of the Forests Act 1958.

Definitions

In this determination and with reference to a numbered item in the table in the determination:

- (a) closing date, being the date of revocation of the determination of a firewood collection area, means the date specified in column 6 of the item;
- (b) opening date, being the date on which the determination of a firewood collection area comes into operation, means the date specified in column 5 of the item or, if no date is specified, the date on which this determination is published in the Government Gazette.

Determination

Each area of State forest shown hatched on a plan lodged in the Central Plan Office of the Department of Environment, Land, Water and Planning, the number of which is shown in column 1 of an item in the table in this determination, is a firewood collection area for the purposes of section 57U of the Forests Act 1958, effective from the opening date for that area until the closing date for that area (inclusive).

Column 4 Column 1 Column Column 3 Column 5 Column 6 Item no. 2 **DELWP DELWP** Name of firewood Closing LEGL no. Opening region district collection area date date 1 LEGL./20-151 Hume Murrindindi Black Range 01/03/2021 30/06/2021 2 LEGL./20-152 Hume Murrindindi Mount Despair 01/03/2021 30/06/2021 3 LEGL./20-405 Hume Murrindindi Gum Creek 01/03/2021 30/06/2021 4 LEGL./17-492 Hume Murrindindi 15 Mile Road 01/03/2021 30/06/2021 5 LEGL/17-493 15 Mile Roadside 01/03/2021 Hume Murrindindi 30/06/2021 6 LEGL/17-496 Hume Murrindindi **Devastation Track** 01/03/2021 30/06/2021 7 LEGL/17-497 Eildon – Warburton Hume Murrindindi 01/03/2021 30/06/2021 Road LEGL./17-499 Little Wonder Road 8 Hume Murrindindi 01/03/2021 30/06/2021 9 LEGL./18-327 Hume Murrindindi Mt Robertson Road 01/03/2021 30/06/2021 **FCA** The Triangle 10 LEGL/17-502 Murrindindi 01/03/2021 Hume 30/06/2021 11 LEGL./18-022 Hume Murrindindi Toolangi roadside 01/03/2021 30/06/2021 collection 12 LEGL./18-318 Murrindindi 01/03/2021 30/06/2021 Hume Pheasant Way 13 LEGL /17-504 Red Hill Track 01/03/2021 30/06/2021 Hume Murrindindi 14 LEGL /20-143 Hume Murrindindi Old Coach 01/03/2021 30/06/2021 15 LEGL./18-032 Hume Ovens Basin Creek Road 01/03/2021 30/06/2021 LEGL./20-307 Hume 16 Ovens Bungamero Carboor 01/03/2021 30/06/2021 17 LEGL./20-308 Hume Ovens Mount Jack Track 01/03/2021 30/06/2021 18 LEGL./20-309 Hume Ovens Carboor Range 01/03/2021 30/06/2021 Track

Table - Firewood collection areas

	1		1	1		1
19	LEGL./20-310	Hume	Ovens	Moyhu Timber Reserve	01/03/2021	30/06/2021
20	LEGL./20-311	Hume	Ovens	Waters Lane	01/03/2021	30/06/2021
21	LEGL./20-312	Hume	Ovens	Morses Creek	01/03/2021	30/06/2021
22	LEGL./20-313	Hume	Ovens	Dingle Block	01/03/2021	30/06/2021
23	LEGL./20-314	Hume	Ovens	Tawonga Gap Road North Block	01/03/2021	30/06/2021
24	LEGL./20-315	Hume	Ovens	Tawonga Gap Road South Block	01/03/2021	30/06/2021
25	LEGL./20-316	Hume	Ovens	Long Corner Creek Road	01/03/2021	30/06/2021
26	LEGL./20-317	Hume	Ovens	Kancoona Gap Track	01/03/2021	30/06/2021
27	LEGL./20-318	Hume	Ovens	Fannings Track	01/03/2021	30/06/2021
28	LEGL./20-319	Hume	Ovens	Flagstaff Block	01/03/2021	30/06/2021
29	LEGL./20-320	Hume	Ovens	Bullocky Gully Block	01/03/2021	30/06/2021
30	LEGL./20-321	Hume	Ovens	Black Range Track	01/03/2021	30/06/2021
31	LEGL./20-322	Hume	Ovens	Ben Valley Track	01/03/2021	30/06/2021
32	LEGL./20-323	Hume	Ovens	Herbert Track	01/03/2021	30/06/2021
33	LEGL./20-324	Hume	Ovens	Porpunkah Firewood Depot	01/03/2021	30/06/2021
34	LEGL./17-466	Hume	Goulburn	Bakers Creek Roadside Firewood	01/03/2021	30/06/2021
35	LEGL./18-013	Hume	Goulburn	Doughty Road Firewood	01/03/2021	30/06/2021
36	LEGL./17-472	Hume	Goulburn	Duncans Firewood	01/03/2021	30/06/2021
37	LEGL./17-473	Hume	Goulburn	Eildon Road Firewood	01/03/2021	30/06/2021
38	LEGL./20-402	Hume	Goulburn	Fair Weather Track 2	01/03/2021	30/06/2021
39	LEGL./17-475	Hume	Goulburn	Frenchmans Gap Firewood	1/03/2021	30/06/2021
40	LEGL./17-479	Hume	Goulburn	Merton Road Firewood	1/03/2021	30/06/2021
41	LEGL./17-481	Hume	Goulburn	Poletti Track Firewood	1/03/2021	30/06/2021
42	LEGL./17-482	Hume	Goulburn	Police Firewood	1/03/2021	30/06/2021
43	LEGL./20-326	Hume	Goulburn	Sappers Track Firewood	1/03/2021	30/06/2021
44	LEGL./17-484	Hume	Goulburn	Spring Creek Road Firewood	1/03/2021	30/06/2021
45	LEGL./17-485	Hume	Goulburn	Tiger Hill Firewood	1/03/2021	30/06/2021
46	LEGL./17-486	Hume	Goulburn	Tiger Hill West Firewood	1/03/2021	30/06/2021
47	LEGL./17-487	Hume	Goulburn	Wilkinsons Firewood	1/03/2021	30/06/2021

48	19-189	Hume	Goulburn	Tatong – Watchbox Creek Planned burn	1/03/2021	30/06/2021
49	LEGL./19-190	Hume	Goulburn	Warrenbayne – Moonee Range West Planned burn	1/03/2021	30/06/2021
50	LEGL./20-404	Hume	Goulburn	Strathbogie South Tallangalook	1/03/2021	30/06/2021
51	LEGL./20-403	Hume	Goulburn	Strathbogie South Ruoaks	1/03/2021	30/06/2021
52	LEGL./20-401	Hume	Goulburn	Toombullup West Jones Track	1/03/2021	30/06/2021
53	LEGL./20-405	Hume	Upper Murray	Old Gibb Mill Site	1/03/2021	30/06/2021
54	LEGL./20-328	Hume	Upper Murray	Bullhead Roadside	1/03/2021	30/06/2021
55	LEGL./20-329	Hume	Upper Murray	Cravensville Roadside	1/03/2021	30/06/2021
56	LEGL./20-330	Hume	Upper Murray	Bullhead Road FCA	1/03/2021	30/06/2021
57	LEGL./20-331	Hume	Upper Murray	Lockharts Gap Track – Roadside FCA	1/03/2021	30/06/2021
58	LEGL./20-332	Hume	Upper Murray	Red Stringy Track Firewood Depot	1/03/2021	30/06/2021
59	LEGL./20-333	Hume	Upper Murray	Little Snowy Creek	1/03/2021	30/06/2021
60	LEGL./20-334	Hume	Upper Murray	Firebrace 02	1/03/2021	30/06/2021
61	LEGL./20-406	Hume	Upper Murray	Bullhead Gap FCA 02	1/03/2021	30/06/2021

Notes

- 1. The information in columns 2, 3 and 4 of the table is for information only.
- 2. **DELWP** means Department of Environment, Land, Water and Planning.
- 3. The legal plan of any firewood collection area may be obtained from the Central Plan Office of the Department of Environment, Land, Water and Planning see https://www.landata.vic.gov.au, select Central Plan Office, and LEGL Plan. Maps of firewood collection areas that are open from time to time may be obtained from www.ffm.vic.gov.au/firewood.
- 4. There are no firewood collection areas open outside the firewood collection seasons as defined in the **Forests Act 1958**.

Dated 22 February 2021

AARON KENNEDY

Deputy Chief Fire Officer, Hume Region Department of Environment, Land, Water and Planning as delegate of the Secretary to the Department of Environment, Land, Water and Planning

Forests Act 1958

DETERMINATION OF FIREWOOD COLLECTION AREAS

I, Geoffrey Conway, Deputy Chief Fire Officer, Gippsland Region, Department of Environment, Land Water and Planning, make the following determination under section 57U of the **Forests Act 1958**.

Definitions

In this determination and with reference to a numbered item in the table in the determination:

- (a) *closing date*, being the date of revocation of the determination of a firewood collection area, means the date specified in column 6 of the item;
- (b) *opening date*, being the date on which the determination of a firewood collection area comes into operation, means the date specified in column 5 of the item or, if no date is specified, the date on which this determination is published in the Government Gazette.

Determination

Each area of State forest shown hatched on a plan lodged in the Central Plan Office of the Department of Environment, Land Water and Planning, the number of which is shown in column 1 of an item in the table in this determination, is a firewood collection area for the purposes of section 57U of the **Forests Act 1958**, effective from the opening date for that area until the closing date for that area (inclusive).

	10.0	11 4*	
I anie -	- Firewood	collection	areas
Table -	- 1 II C W OOU	COHCCHOH	aicas

Item	Column 1	Column 2	Column 3	Column 4	Column 5	Column 6
no.	LEGL no.	DELWP region	DELWP district	Name of firewood collection	Opening date	Closing date
				area		
1	LEGL./20-343	Gippsland	LATROBE	Aberfeldy North	1/03/2021	30/06/2021
2	LEGL./21-017	Gippsland	LATROBE	Boola	1/03/2021	30/06/2021
3	LEGL./20-356	Gippsland	LATROBE	Loch	1/03/2021	30/06/2021
4	LEGL./21-018	Gippsland	LATROBE	Neerim East	1/03/2021	30/06/2021
5	LEGL./21-139	Gippsland	LATROBE	Rawson	1/03/2021	30/06/2021
6	LEGL./20-358	Gippsland	LATROBE	Tanjil Bren	1/03/2021	30/06/2021
7	LEGL./21-019	Gippsland	LATROBE	Tanjil North	1/03/2021	30/06/2021
8	LEGL./21-020	Gippsland	LATROBE	Tanjil South	1/03/2021	30/06/2021
9	LEGL./20-361	Gippsland	LATROBE	Tarago	1/03/2021	30/06/2021
10	LEGL./20-362	Gippsland	LATROBE	Thomson	1/03/2021	30/06/2021
11	LEGL./20-363	Gippsland	LATROBE	Toongabbie	1/03/2021	30/06/2021
12	LEGL./20-364	Gippsland	LATROBE	Toorongo	1/03/2021	30/06/2021
13	LEGL./21-016	Gippsland	LATROBE	W16 Highlander	1/03/2021	30/06/2021
14	LEGL./17-264	Gippsland	MACALISTER	Alberton West	1/03/2021	30/06/2021
15	LEGL./21-029	Gippsland	MACALISTER	Ben Cruachan	1/03/2021	30/06/2021
16	LEGL./21-030	Gippsland	MACALISTER	Briagolong	1/03/2021	30/06/2021
17	LEGL./17-267	Gippsland	MACALISTER	Carrajung South	1/03/2021	30/06/2021

18 LEGL./17-268 Gippsland MACALISTER Castleburn 1/03/2021 30/06/202 19 LEGL./21-031 Gippsland MACALISTER Chesterfield 1/03/2021 30/06/202 20 LEGL./17-335 Gippsland MACALISTER Coal Mine Road 1/03/2021 30/06/202 21 LEGL./21-032 Gippsland MACALISTER Dargo High Plains Road 1/03/2021 30/06/202 22 LEGL./17-271 Gippsland MACALISTER Darriman 1/03/2021 30/06/202 23 LEGL./17-272 Gippsland MACALISTER Devon North 1/03/2021 30/06/202 24 LEGL./21-125 Gippsland MACALISTER Gibraltar Range 1/03/2021 30/06/202 25 LEGL./18-058 Gippsland MACALISTER Giffard West 1/03/2021 30/06/202 26 LEGL./17-268 Gippsland MACALISTER Kees Road 1/03/2021 30/06/202 28 LEGL./21-126 Gippsland MACALISTER Licola 1/03/2021
LEGL./17-335 Gippsland MACALISTER Coal Mine Road Road Coal Mine Road
Road 21 LEGL./21-032 Gippsland MACALISTER Dargo High Plains Road 1/03/2021 30/06/202 30/06/202 22 LEGL./17-271 Gippsland MACALISTER Darriman 1/03/2021 30/06/202 23 LEGL./17-272 Gippsland MACALISTER Devon North 1/03/2021 30/06/202 24 LEGL./21-125 Gippsland MACALISTER Gibraltar Range 1/03/2021 30/06/202 30/06/202 25 LEGL./18-058 Gippsland MACALISTER Giffard West 1/03/2021 30/06/202 26 LEGL./17-276 Gippsland MACALISTER Gormandale 1/03/2021 30/06/202 27 LEGL./17-638 Gippsland MACALISTER Kees Road 1/03/2021 30/06/202 28 LEGL./21-126 Gippsland MACALISTER Licola 1/03/2021 30/06/202 29 LEGL./21-127 Gippsland MACALISTER Licola 1/03/2021 30/06/202 30 LEGL./21-128 Gippsland MACALISTER Punchen Budwuid 1/03/2021 30/06/202 3
21 LEGL./21-032 Gippsland MACALISTER Dargo High Plains Road 1/03/2021 30/06/202 22 LEGL./17-271 Gippsland MACALISTER Darriman 1/03/2021 30/06/202 23 LEGL./17-272 Gippsland MACALISTER Devon North 1/03/2021 30/06/202 24 LEGL./21-125 Gippsland MACALISTER Gibraltar Range 1/03/2021 30/06/202 25 LEGL./18-058 Gippsland MACALISTER Giffard West 1/03/2021 30/06/202 26 LEGL./17-276 Gippsland MACALISTER Gormandale 1/03/2021 30/06/202 27 LEGL./21-638 Gippsland MACALISTER Kees Road 1/03/2021 30/06/202 28 LEGL./21-126 Gippsland MACALISTER Licola 1/03/2021 30/06/202 29 LEGL./21-127 Gippsland MACALISTER Punchen 1/03/2021 30/06/202 30 LEGL./21-128 Gippsland MACALISTER Punchen Budwuid 1/03
22 LEGL./17-271 Gippsland MACALISTER Darriman 1/03/2021 30/06/202 23 LEGL./17-272 Gippsland MACALISTER Devon North 1/03/2021 30/06/202 24 LEGL./21-125 Gippsland MACALISTER Gibraltar Range 1/03/2021 30/06/202 25 LEGL./18-058 Gippsland MACALISTER Giffard West 1/03/2021 30/06/202 26 LEGL./17-276 Gippsland MACALISTER Gormandale 1/03/2021 30/06/202 27 LEGL./17-638 Gippsland MACALISTER Kees Road 1/03/2021 30/06/202 28 LEGL./21-126 Gippsland MACALISTER Licola 1/03/2021 30/06/202 29 LEGL./21-127 Gippsland MACALISTER Moornappa 1/03/2021 30/06/202 30 LEGL./21-128 Gippsland MACALISTER Punchen Budwuid 1/03/2021 30/06/202
23 LEGL./17-272 Gippsland MACALISTER Devon North 1/03/2021 30/06/202 24 LEGL./21-125 Gippsland MACALISTER Gibraltar Range 1/03/2021 30/06/202 25 LEGL./18-058 Gippsland MACALISTER Giffard West 1/03/2021 30/06/202 26 LEGL./17-276 Gippsland MACALISTER Gormandale 1/03/2021 30/06/202 27 LEGL./17-638 Gippsland MACALISTER Kees Road 1/03/2021 30/06/202 28 LEGL./21-126 Gippsland MACALISTER Licola 1/03/2021 30/06/202 29 LEGL./21-127 Gippsland MACALISTER Moornappa 1/03/2021 30/06/202 30 LEGL./21-128 Gippsland MACALISTER Punchen 1/03/2021 30/06/202
24 LEGL./21-125 Gippsland MACALISTER Gibraltar Range 1/03/2021 30/06/202 25 LEGL./18-058 Gippsland MACALISTER Giffard West 1/03/2021 30/06/202 26 LEGL./17-276 Gippsland MACALISTER Gormandale 1/03/2021 30/06/202 27 LEGL./17-638 Gippsland MACALISTER Kees Road 1/03/2021 30/06/202 28 LEGL./21-126 Gippsland MACALISTER Licola 1/03/2021 30/06/202 29 LEGL./21-127 Gippsland MACALISTER Moornappa 1/03/2021 30/06/202 30 LEGL./21-128 Gippsland MACALISTER Punchen Budwuid 1/03/2021 30/06/202
Range Range 25 LEGL./18-058 Gippsland MACALISTER Giffard West 1/03/2021 30/06/202 26 LEGL./17-276 Gippsland MACALISTER Gormandale 1/03/2021 30/06/202 27 LEGL./17-638 Gippsland MACALISTER Kees Road 1/03/2021 30/06/202 28 LEGL./21-126 Gippsland MACALISTER Licola 1/03/2021 30/06/202 29 LEGL./21-127 Gippsland MACALISTER Moornappa 1/03/2021 30/06/202 30 LEGL./21-128 Gippsland MACALISTER Punchen Budwuid 1/03/2021 30/06/202
25 LEGL./18-058 Gippsland MACALISTER Giffard West 1/03/2021 30/06/202 26 LEGL./17-276 Gippsland MACALISTER Gormandale 1/03/2021 30/06/202 27 LEGL./17-638 Gippsland MACALISTER Kees Road 1/03/2021 30/06/202 28 LEGL./21-126 Gippsland MACALISTER Licola 1/03/2021 30/06/202 29 LEGL./21-127 Gippsland MACALISTER Moornappa 1/03/2021 30/06/202 30 LEGL./21-128 Gippsland MACALISTER Punchen 1/03/2021 30/06/202 Budwuid MACALISTER Budwuid 1/03/2021 30/06/202
26 LEGL./17-276 Gippsland MACALISTER Gormandale 1/03/2021 30/06/202 27 LEGL./17-638 Gippsland MACALISTER Kees Road 1/03/2021 30/06/202 28 LEGL./21-126 Gippsland MACALISTER Licola 1/03/2021 30/06/202 29 LEGL./21-127 Gippsland MACALISTER Moornappa 1/03/2021 30/06/202 30 LEGL./21-128 Gippsland MACALISTER Punchen 1/03/2021 30/06/202 Budwuid Budwuid 1/03/2021 30/06/202 1/03/2021 30/06/202
27 LEGL./17-638 Gippsland MACALISTER Kees Road 1/03/2021 30/06/202 28 LEGL./21-126 Gippsland MACALISTER Licola 1/03/2021 30/06/202 29 LEGL./21-127 Gippsland MACALISTER Moornappa 1/03/2021 30/06/202 30 LEGL./21-128 Gippsland MACALISTER Punchen 1/03/2021 30/06/202 Budwuid Budwuid 1/03/2021 30/06/202
28 LEGL./21-126 Gippsland MACALISTER Licola 1/03/2021 30/06/202 29 LEGL./21-127 Gippsland MACALISTER Moornappa 1/03/2021 30/06/202 30 LEGL./21-128 Gippsland MACALISTER Punchen 1/03/2021 30/06/202 Budwuid Budwuid 1/03/2021 30/06/202
29 LEGL./21-127 Gippsland MACALISTER Moornappa 1/03/2021 30/06/202 30 LEGL./21-128 Gippsland MACALISTER Punchen Budwuid 1/03/2021 30/06/202
30 LEGL./21-128 Gippsland MACALISTER Punchen Budwuid 1/03/2021 30/06/202
Budwuid
31 LEGL./21-129 Gippsland MACALISTER Sounding Gap 1/03/2021 30/06/202
32 LEGL./21-130 Gippsland MACALISTER Stockdale 1/03/2021 30/06/202
33 LEGL./21-131 Gippsland MACALISTER Stoney Creek 1/03/2021 30/06/202
34 LEGL./21-132 Gippsland MACALISTER Valencia Creek 1/03/2021 30/06/202
35 LEGL./18-060 Gippsland MACALISTER Willung South 1/03/2021 30/06/202
36 LEGL./17-284 Gippsland MACALISTER Won Wron 1/03/2021 30/06/202
37 LEGL./18-059 Gippsland MACALISTER Woodside 1/03/2021 30/06/202
38 LEGL./21-133 Gippsland MACALISTER Woolenook 1/03/2021 30/06/202
39 LEGL./20-366 Gippsland SNOWY Bemm Mount Raymond 1/03/2021 30/06/202
40 LEGL./20-367 Gippsland SNOWY Bemm 1/03/2021 30/06/2021 Tamboon
41 LEGL./20-368 Gippsland SNOWY Bendoc East 1/03/2021 30/06/202
42 LEGL./20-369 Gippsland SNOWY Bendoc West 1/03/2021 30/06/202
43 LEGL./20-370 Gippsland SNOWY Bonang 1/03/2021 30/06/202
44 LEGL./20-371 Gippsland SNOWY Buldah 1/03/2021 30/06/202
45 LEGL./20-372 Gippsland SNOWY Cann Valley Drummer 1/03/2021 30/06/202
46 LEGL./20-373 Gippsland SNOWY Club Terrace 1/03/2021 30/06/202
47 LEGL./20-374 Gippsland SNOWY Combienbar 1/03/2021 30/06/202
48 LEGL./20-375 Gippsland SNOWY Drummer East 1/03/2021 30/06/202
49 LEGL./20-376 Gippsland SNOWY Mallacoota Karbeethong 1/03/2021 30/06/202
50 LEGL./20-377 Gippsland SNOWY Merremingger 1/03/2021 30/06/202
51 LEGL./20-378 Gippsland SNOWY Murrungowar 1/03/2021 30/06/202
52 LEGL./20-379 Gippsland SNOWY Orbost 1/03/2021 30/06/202
53 LEGL./20-380 Gippsland SNOWY Tamboon 1/03/2021 30/06/202

54	LEGL./20-381	Gippsland	SNOWY	Tubbut	1/03/2021	30/06/2021
	EEGE./20 301	Отррошна	Sivo W I	Amboyne	1/03/2021	30/00/2021
55	LEGL./20-382	Gippsland	SNOWY	Waygara	1/03/2021	30/06/2021
				Hartland		
56	LEGL./21-013	Gippsland	SNOWY	Wingan	1/03/2021	30/06/2021
57	LEGL./21-014	Gippsland	SNOWY	Yalmy	1/03/2021	30/06/2021
58	LEGL./17-226	Gippsland	TAMBO	Beloka	1/03/2021	30/06/2021
59	LEGL./20-191	Gippsland	TAMBO	Bindi Break	1/03/2021	30/06/2021
60	LEGL./21-021	Gippsland	TAMBO	Birregun	1/03/2021	30/06/2021
61	LEGL./17-229	Gippsland	TAMBO	Brookville	1/03/2021	30/06/2021
62	LEGL./21-022	Gippsland	TAMBO	Bruthen	1/03/2021	30/06/2021
63	LEGL./21-027	Gippsland	TAMBO	Bull Creek	1/03/2021	30/06/2021
				Divide		
64	LEGL./20-354	Gippsland	TAMBO	Bullumwaal	1/03/2021	30/06/2021
65	LEGL./21-023	Gippsland	TAMBO	Ensay	1/03/2021	30/06/2021
66	LEGL./17-235	Gippsland	TAMBO	Glen Valley	1/03/2021	30/06/2021
67	LEGL./21-024	Gippsland	TAMBO	Kenny	1/03/2021	30/06/2021
68	LEGL./17-237	Gippsland	TAMBO	Marthavale	1/03/2021	30/06/2021
69	LEGL./17-238	Gippsland	TAMBO	Morris Peak	1/03/2021	30/06/2021
70	LEGL./20-192	Gippsland	TAMBO	Mount	1/03/2021	30/06/2021
				Kosciuszko		
				Lookout		
71	LEGL./21-025	Gippsland	TAMBO	Nowa Kenny	1/03/2021	30/06/2021
72	LEGL./17-240	Gippsland	TAMBO	Nunnett	1/03/2021	30/06/2021
73	LEGL./17-243	Gippsland	TAMBO	Splitters	1/03/2021	30/06/2021
74	LEGL./21-026	Gippsland	TAMBO	Tara Waygara	1/03/2021	30/06/2021
75	LEGL./17-245	Gippsland	TAMBO	Tulloch Ard	1/03/2021	30/06/2021
76	LEGL./21-028	Gippsland	TAMBO	Yazoo	1/03/2021	30/06/2021
				Tombidgee		

Notes

- 1. The information in columns 2, 3 and 4 of the table is for information only.
- 2. **DELWP** means Department of Environment, Land Water and Planning.
- 3. The legal plan of any firewood collection area may be obtained from the Central Plan Office of the Department of Environment, Land, Water and Planning see https://www.landata.vic.gov.au, select Central Plan Office, and LEGL Plan. Maps of firewood collection areas that are open from time to time may be obtained from frm.vic.gov.au/firewood.
- 4. There are no firewood collection areas open outside the firewood collection seasons as defined in the **Forests Act 1958**.

Dated 23 February 2021

GEOFFREY CONWAY

Deputy Chief Fire Officer, Gippsland Region Department of Environment, Land, Water and Planning as delegate of the Secretary to the Department of Environment, Land, Water and Planning

424

Health Services Act 1988

HEALTH PURCHASING VICTORIA

Notice of Purchasing Policy Exemption

Pursuant to section 134A of the **Health Services Act 1988**, Health Purchasing Victoria (also known as HealthShare Victoria) ('HSV') now grants exemption from the requirements specified at subsections 2.4.a, 2.4.b and 2.4.d of the HPV Health Purchasing Policy 5: Collective Purchasing (Policy) for all public hospitals and public health services listed under schedule 1 and 5 of the **Health Services Act 1988** ('Mandated Health Services') with respect to all collective purchasing agreements established by HSV on behalf of the Mandated Health Services, provided the following conditions are fulfilled:

- (i) The procurement of goods and services by the Mandated Health Services is necessary for activities related to scientific and medical research; and
- (ii) The scientific and medical research is subject to the Australian Code for Responsible Conduct of Research (2018), as amended from time to time.

This exemption would support a more effective administration of Mandated Health Services by providing flexibility and improving efficiency of procuring goods and services necessary for scientific and medical research.

This exemption becomes effective from the date of publication in the Government Gazette and ceases on 25 February 2031.

Magistrates' Court Act 1989

NOTICE SPECIFYING MAGISTRATE TO THE SPECIALIST FAMILY VIOLENCE COURT DIVISION

Pursuant to section 4IA(3) of the **Magistrates' Court Act 1989**, I assign the following magistrate to the Specialist Family Violence Court Division of the Magistrates' Court of Victoria: Trieu Huynh

Dated 18 February 2021

JUDGE LISA HANNAN Chief Magistrate

Health Complaints Act 2016

Section 90

INTERIM PROHIBITION ORDER

This Interim Prohibition Order is made pursuant to section 90 of the Health Complaints Act 2016.

The Health Complaints Commissioner (Commissioner) has made this Interim Prohibition Order because the Commissioner reasonably believes that the general health service provider named below has contravened a code of conduct applying to the general health service being provided and is satisfied that it is necessary to make this order to avoid a serious risk to the health, safety or welfare of the public.

Name of the general health service provider on whom the Interim Prohibition Order is imposed:	Aliaa Mohammed Elmetwally Ismaeil Sherif, also trading as the 'Feel Young Again Clinic' and the 'Good Life Antiaging Company Pty Ltd'	
Date this Interim Prohibition Order is made:	21 January 2021	
Date on which this Interim Prohibition Order expires:	An Interim Prohibition Order can remain in force for up to 12 weeks. This Interim Prohibition Order will remain in force until 14 April 2021 while an investigation is conducted unless it is revoked before that date.	
Effect of this Interim Prohibition Order:	 The general health service provider named above must not: a) advertise or cause to be advertised, or b) offer or cause to be offered, or c) provide or cause to be provided any general health service (paid or otherwise, in a clinical or non-clinical capacity). The general health service provider named above must not establish, direct or otherwise operate any business that provides any general health service (paid or otherwise, in a clinical or non-clinical capacity). The general health service provider named above must display a copy of this Interim Prohibition Order at their business premises and ensure that it is easily visible to the public. The general health service provider named above must publish a copy of this Interim Prohibition Order on any website she uses to offer or promote any general health services. 	

In this Interim Prohibition Order 'general health service' and 'general health service provider' have the same meaning as in section 3 of the **Health Complaints Act 2016**.

This Interim Prohibition Order takes effect on the service of the order on the general health service provider to whom it applies.

This Order will be published in the Victoria Government Gazette and on the internet site of the Health Complaints Commissioner, www.hcc.vic.gov.au

KAREN CUSACK Health Complaints Commissioner

Health Complaints Act 2016 Section 90 INTERIM PROHIBITION ORDER

This Interim Prohibition Order is made pursuant to section 90 of the Health Complaints Act 2016.

The Health Complaints Commissioner (Commissioner) has made this Interim Prohibition Order because the Commissioner reasonably believes that the general health service provider named below has contravened a code of conduct applying to the general health service being provided and is satisfied that it is necessary to make this order to avoid a serious risk to the health, safety or welfare of the public.

Name of the general health service provider on whom the Interim Prohibition Order is imposed:	Rama Prasad (ABN: 34 650 182 280) of Bondi Junction in the State of New South Wales	
Date this Interim Prohibition Order is made:	5 February 2021	
Date on which this Interim Prohibition Order expires:	An Interim Prohibition Order can remain in force for up to 12 weeks. This Interim Prohibition Order will remain in force until 29 April 2021 while an investigation is conducted unless it is revoked before that date.	
Effect of this Interim Prohibition Order:	 The general health service provider named above must not, directly or indirectly: a. advertise or cause to be advertised, b. offer or cause to be offered, c. provide or cause to be provided, or d. establish, direct or otherwise operate any business that either advertises, offers or provides (or causes to be advertised, offered or provided) any general health service, paid or otherwise, in a clinical or non-clinical capacity. The general health service provider named above must display a copy of this Interim Prohibition Order at any premises where he provides any general health service and must ensure that it is easily visible to the public. The general health service provider named above must publish a copy of this Interim Prohibition Order on any website or social media platform he uses to promote himself or the supply of any goods or services. 	

In this Interim Prohibition Order 'general health service' and 'general health service provider' have the same meaning as in section 3 of the **Health Complaints Act 2016**.

This Interim Prohibition Order takes effect on the service of the order on the general health service provider to whom it applies.

This Order will be published in the Victoria Government Gazette and on the internet site of the Health Complaints Commissioner, www.hcc.vic.gov.au

KAREN CUSACK Health Complaints Commissioner

Road Management Act 2004

HEAD, TRANSPORT FOR VICTORIA

Amendment of the Road Management Plan

Incorporation of Road Maintenance Category – Road List

In accordance with section 53 and 55 of the **Road Management Act 2004** and regulation 9 (4) of the Road Management (General) Regulations 2016, notice is hereby given that Head, Transport for Victoria (the road authority) has reviewed and amended its Road Management Plan and has incorporated a new list of roads in its Road Management Plan and Road Maintenance Category – Road List.

The purpose of the Road Management Plan is to:

- provide a safe and efficient road network for use by all members of the public;
- establish road asset management practices focussed on delivering optimal outcomes while having regard to affordability, available resources, and the policies, priorities and strategies of government and road authorities;
- set out the policies and procedures adopted by the road authority to achieve its road maintenance standards; and
- describe the inspection frequencies and condition standards adopted by the road authority for various roads and traffic conditions.

A copy of the amended Road Management Plan may be inspected at, or obtained from, the road authority's head office at 1 Spring Street, Melbourne 3000, or any of its seven regional offices. The amended Plan can also be accessed online at https://www.vicroads.vic.gov.au/about-vicroads/acts-and-regulations/road-management-plan

The amended Road Management Plan includes, as an incorporated document, the listing of the applicable road maintenance category for every road, or section of road, to which the Road Management Plan applies. A copy of this incorporated document is available online on the VicRoads webpage or may be inspected at the road authority's head office at 1 Spring Street, Melbourne 3000, or any of its seven regional offices.

Also available on the VicRoads webpage is a copy of the Code of Practice for Road Management Plans (as made under section 28 of the **Road Management Act 2004**).

In amending its Road Management Plan, the road authority has also produced a report summarising the findings and conclusions of the review in accordance with regulation 9 of the Road Management (General) Regulations 2016. A copy of this report is also available at https://www.vicroads.vic.gov.au/about-vicroads/acts-and-regulations/road-management-plan

Any enquiries about the Road Management Plan can be directed to: Director – Asset Management, Network Planning; Phone (03) 9655 6666.

Dated 25 February 2021

PAUL YOUNIS

as entity Head of the Head, Transport for Victoria

Water Act 1989

DECLARATION OF SERVICED PROPERTIES

For the purposes of section 144 of the **Water Act 1989** Goulburn Valley Region Water Corporation (trading as Goulburn Valley Water), declares it has made provision for water and/or sewerage services to the following lots commencing 31 March 2021:

Potable Water and Sewerage

Lots 110–114, 126–141, PS817259C; 238 McLennan Street, Mooroopna

Lots 1-5, PS844024D; 59 Knight Street, Shepparton

Lots 133–146, PS831389H; 470 Goulburn Valley Highway, Shepparton North

Potable Water only

Lots 1-3, PS828230R; 56 Stoneleigh Road, Mansfield

For more information, telephone Goulburn Valley Water on 1800 45 45 00.



Water Act 1989

NOTICE OF DECLARATION OF SERVICED PROPERTIES DECLARATION NO. 814

Central Highlands Water declares the properties as described below to be serviced properties for the purpose of the **Water Act 1989** on and from Thursday 22 April 2021.

PROPERTY	TOWNS	TYPE
PS727654W Lot 1-6 incl.	Ballan	water/sewer
PS827993Q Lot 1 and 2	Ballarat East	water/sewer
PS828038H Lot 150, 151, 253 and 202–207 incl.	Bonshaw	water/sewer
C/A 1 Sec 221	Brown Hill	water/sewer
PS821457Y Lot 1 and 2	Buninyong	water/sewer
PS818521L Lot 3 and 4	Canadian	water/sewer
PS835470E Lot 1 and 2	Delacombe	water/sewer
PS836355Y Lot 1407–1413 and 1435–1448 incl.	Lucas	water/sewer
PS831056M Lot 31-65 incl.	Smythes Creek	water/sewer
PS839770U Lot 501–507 incl.	Smythes Creek	water/sewer

For more information contact Central Highlands Water on 1800 061 514.

Water Act 1989

NOTICE OF DECLARATION OF SERVICED PROPERTIES

Notice is hereby given that Westernport Water has made provision for water and/or recycled water and/or sewer services for the properties listed below. In accordance with section 144 of the **Water Act 1989**, these properties are now liable to be rated as serviced properties from 28 February 2021, or subject to the approval of subdivision.

Lot / Plan Numbers	Property Address
Water and Sewer Services	
Lots 1, 2 and 3 / PS827858W	14–16 Anderson Parade, Corinella, Victoria 3984
Lots 1 and 2 / PS847014Q	15 Elevation Crescent, San Remo, Victoria 3925
Lot 1 and 2 / PS842910M	13 Elevation Crescent, San Remo, Victoria 3925

A copy of the notice and plans for the above are available for inspection at Westernport Water's Office, 2 Boys Home Road, Newhaven.

www.westernportwater.com.au

Water Act 1989

YARRA VALLEY WATER - DECLARATION OF SERVICED PROPERTIES

Pursuant to section 144 of the **Water Act 1989**, Yarra Valley Water declares the following land to be serviced property for the listed services from 25 February 2021.

Development Address/ Estate Name	Stage/s	Plan of Subdivision number	Suburb	Drinking Water	Recycled Water	Sewerage Services
Platform Estate	4	PS821921A	Donnybrook	Y	Y	Y
Katandra Rise	15	PS812439C	Doreen	Y	N	Y
Katandra Rise Estate	16	PS812440T	Doreen	Y	N	Y
Donnybrae Estate	6	PS810128G	Donnybrook	Y	Y	Y
Donnybrea Estate	7	PS810134M	Donnybrook	Y	Y	Y
100 Gorge Road	3	PS828063J	South Morang	Y	N	Y
Highlands Estate	315	PS831900C	Craigieburn	Y	Y	Y
True North	17	PS825297X	Greenvale	Y	N	Y
True North	18	PS825299T	Greenvale	Y	N	Y
Amber Estate	9B	PS825839M	Wollert	Y	Y	Y
Amber Estate	11A	S134519C	Wollert	Y	Y	Y
297 Diamond Creek Road	n/a	PS735382J	Plenty	Y	N	Y
Botanical	7	PS819172E	Mickleham	Y	Y	Y
Hamilton Rise South Morang	1	PS812698B	South Morang	Y	N	Y

Planning and Environment Act 1987

GLEN EIRA PLANNING SCHEME

Notice of Approval of Amendment Amendment C222glen

The Minister for Planning has approved Amendment C222glen to the Glen Eira Planning Scheme.

The Amendment comes into operation on the date this notice is published in the Victoria Government Gazette.

The Amendment extends the expiry date for Design and Development Overlay schedules 8 and 9, which apply to the Bentleigh and Carnegie Activity centres, until 30 September 2021.

A copy of the Amendment can be inspected, free of charge, at the Department of Environment, Land, Water and Planning website at www.planning.vic.gov.au/public-inspection, and free of charge, at the Glen Eira City Council website at https://www.gleneira.vic.gov.au; or during office hours, at the offices of the Glen Eira City Council, Corner Glen Eira and Hawthorn Roads, Caulfield South.

STUART MENZIES
Director
State Planning Services
Department of Environment, Land, Water and Planning

Planning And Environment Act 1987

GREATER GEELONG PLANNING SCHEME

Amendment C366ggee

Notice of Approval of Amendment

The Minister for Planning has approved Amendment C366ggee to the Greater Geelong Planning Scheme.

The Amendment comes into operation on the date this notice is published in the Victoria Government Gazette.

The Amendment changes the Schedule to Clause 52.02 Easements, Restrictions and Reserves to specify the removal of a restrictive covenant on the land at 64 Princes Highway, Norlane.

The Minister has granted the following permit(s) under Division 5 Part 4 of the Act:

Permit No.	Description of land
	64 & 66 Princes Highway and 1 Donnelly Avenue, Norlane (Lot 1 TP429809, Lot 1 TP678724 and Lot 470 LP11342)

A copy of the Amendment can be inspected, free of charge, at the Department of Environment, Land, Water and Planning website at www.planning.vic.gov.au/public-inspection, and free of charge, at the 'Amendments' section of the Greater Geelong City Council's website, www.geelongaustralia.com.au/amendments/ and during office hours, at the offices of the Greater Geelong City Council, City Hall, 100 Brougham Street, Geelong.

STUART MENZIES
Director
State Planning Services
Department of Environment, Land, Water and Planning

Planning and Environment Act 1987

MELTON PLANNING SCHEME Notice of Approval of Amendment Amendment C216melt

The Minister for Energy, Environment and Climate Change has approved Amendment C216melt to the Melton Planning Scheme.

The Amendment comes into operation on the date this notice is published in the Victoria Government Gazette.

The Amendment rezones part of land at 3–13 McDonald Street, Melton South, from Public Park and Recreation Zone (PPRZ) to Public Use Zone 3 (PUZ3) to facilitate the development of the site for community care accommodation.

A copy of the Amendment can be inspected, free of charge, at the Department of Environment, Land, Water and Planning website at www.planning.vic.gov.au/public-inspection and free of charge, at the Melton City Council website, www.melton.vic.gov.au, or during office hours, at the offices of the Melton City Council, 232 High Street, Melton.

STUART MENZIES
Director
State Planning Services
Department of Environment, Land, Water and Planning

Planning and Environment Act 1987

MELTON PLANNING SCHEME Notice of Approval of Amendment Amendment C226melt

The Minister for Planning has approved Amendment C226melt to the Melton Planning Scheme. The Amendment comes into operation on the date this notice is published in the Victoria Government Gazette.

The Amendment corrects an obvious and technical error that occurred to the Schedule to Clause 53.01 (Public Open Space Contribution and Subdivision) as part of the gazettal of Amendment C161melt, by amending the public open space contribution rate for the Paynes Road Precinct Structure Plan to 3.39%.

The Amendment also corrects an obvious and technical error that occurred as part of the gazettal of Amendment C172, by updating Table 2 'Property Specific land use budgets' of the Toolern Development Contributions Plan, part of which was deleted/duplicated due to publishing error. The Amendment seeks to reinsert missing and delete duplicate rows within the table. Consequently, the title of the Incorporated Document 'Toolern Development Contributions Plan, July 2011 (amended June 2020)', and the Schedule to Clause 72.04 (Documents Incorporated in this Planning Scheme) have also been amended

A copy of the Amendment can be inspected, free of charge, at the Department of Environment, Land, Water and Planning website at www.planning.vic.gov.au/public-inspection and free of charge, at the Melton City Council website, www.melton.vic.gov.au, or during office hours, at the offices of the Melton City Council, 232 High Street, Melton.

STUART MENZIES
Director
State Planning Services
Department of Environment, Land, Water and Planning

Planning and Environment Act 1987

MOYNE PLANNING SCHEME

Notice of Approval of Amendment Amendment C73moyn

The Minister for Planning has approved Amendment C73moyn to the Moyne Planning Scheme.

The Amendment comes into operation on the date this notice is published in the Victoria Government Gazette.

The Amendment alters the planning scheme maps and the Schedule to the Heritage Overlay so that the Moyne Planning Scheme is consistent with the Victorian Heritage Register.

A copy of the Amendment can be inspected, free of charge, at the Department of Environment, Land, Water and Planning website at www.planning.vic.gov.au/public-inspection, and free of charge, at Moyne Shire Council website at http://www.moyne.vic.gov.au/; or during office hours, at the offices of the Moyne Shire Council, Princes Street, Port Fairy, Victoria 3284.

STUART MENZIES
Director
State Planning Services
Department of Environment, Land, Water and Planning

ORDERS IN COUNCIL

Land Acquisition and Compensation Act 1986 CERTIFICATION PURSUANT TO SECTION 5(3) OF THE LAND ACQUISITION AND COMPENSATION ACT 1986

Order in Council

The Governor in Council under section 5(3) of the Land Acquisition and Compensation Act 1986 certifies the land shown as:

- parcel 1 on Plan of Survey SP24016 prepared by the Roads Corporation of 60 Denmark Street, Kew 3101 and being part of the land contained in Certificate of Title volume 08906 folio 118;
- parcel 20 on Plan of Survey SP24017 prepared by the Roads Corporation of 60 Denmark Street, Kew 3101 and being part of the land contained in Certificate of Title volume 8906 folio 123;
- parcel 1 on Plan of Survey SP24127 prepared by the Roads Corporation of 60 Denmark Street, Kew 3101 and being part of the land contained in Certificate of Title volume 11820 folio 595; and
- parcel 22 on Plan of Survey SP24128 prepared by the Roads Corporation of 60 Denmark Street, Kew 3101 and being part of the land contained in Certificate of Title volume 11820 folio 595.

as land for which reservation is unnecessary, undesirable and contrary to the public interest.

This Order comes into effect on the date it is published in the Government Gazette.

Dated 23 February 2021 Responsible Minister: JACLYN SYMES MP Attorney-General

CLAIRE CHISHOLM
Clerk of the Executive Council

Development Victoria Act 2003

APPROVAL TO RESOLUTION VARYING THE INFRASTRUCTURE RECOVERY CHARGE ON OWNERS OF PROPERTIES IN THE CENTRAL DANDENONG PROJECT AREA

Order in Council

The Governor in Council under sections 51M(1), 51M(2), 51R(1) and 51R(2) of the **Development Victoria Act 2003** approves Development Victoria resolving to vary (Variation) the resolution published in Victoria Government Special Gazette No. S230 dated 1 September 2006 to provide that the infrastructure recovery charge applies only to the area of land shown shaded in black in the plan attached to the Variation, with such Variation to be published in the Government Gazette in the form attached to this Order.

Dated 23 February 2021

Responsible Minister:

HON JACINTA ALLAN MP Minister for Transport Infastructure

> CLAIRE CHISHOLM Clerk of the Executive Council

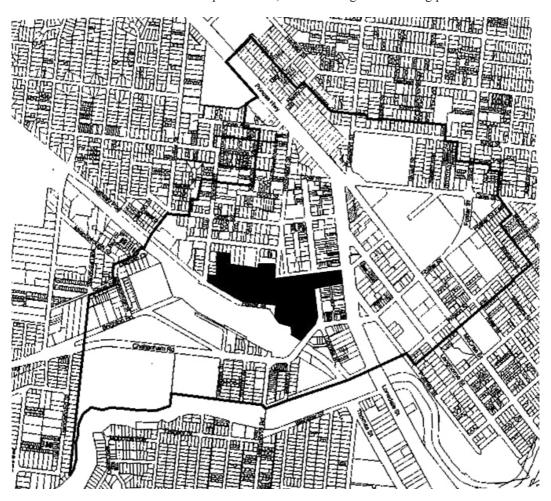
Development Victoria Act 2003

VARIATION TO LEVYING OF INFRASTRUCTURE RECOVERY CHARGE ON OWNERS OF PROPERTIES IN THE CENTRAL DANDENONG PROJECT AREA

Resolution of Development Victoria

The Governor in Council, under sections 51M(1), 51M(2), 51R(1) and 51R(2) of the **Development Victoria Act 2003**, has approved on 23 February 2021 that Development Victoria may resolve to vary the resolution made and published in Victoria Government Special Gazette No. S230 dated 1 September 2006.

Development Victoria resolves to vary the resolution made and published in Victoria Government Special Gazette No. S230 dated 1 September 2006 by replacing the words 'owners of properties in the Central Dandenong project area' with the words 'owners of properties in the area of land shown shaded in black in the plan below', and including the following plan:



This page was left blank intentionally

This page was left blank intentionally

Victoria Government Gazette

This page was left blank intentionally

438

SUBORDINATE LEGISLATION ACT 1994 NOTICE THAT STATUTORY RULES ARE OBTAINABLE

Notice is hereby given under section 17(3) of the Subordinate Legislation Act 1994 that the following Statutory Rule was first obtainable from TIMG Bookshop, Level 10, 575 Bourke Street, Melbourne 3000, on the date specified:

9. Statutory Rule: Victims of Crime

Assistance

Amendment Rules

2021

Authorising Act: Victims of Crime

> Assistance Act 1996

Date first obtainable: 18 February 2021

Code A

PRICING FOR SPECIAL GAZETTE, PERIODICAL GAZETTE AND VICTORIAN LEGISLATION

G8

Retail price varies according to the number of pages in each Victoria Government Special Gazette, Victoria Government Periodical Gazette and Victorian legislation. The table below sets out the prices that apply.

Price Code	No. of Pages (Including cover and blank pages)	Price*
A	1–16	\$4.22
В	17–32	\$6.33
С	33–48	\$8.65
D	49–96	\$13.61
Е	97–144	\$17.51
F	145–192	\$20.78
G	193–240	\$23.95
Н	241–288	\$25.43
I	289–352	\$28.70
J	353–416	\$33.44
K	417–480	\$38.19
L	481–544	\$44.52
M	545–608	\$50.90
N	609–672	\$56.28
О	673–736	\$63.62
P	737–800	\$70.10
#Q	821–886	\$76.22
#R	887–950	\$81.29
#S	951–1016	\$86.83
#T	1017–1080	\$92.21
#U	1081–1146	\$97.75
#V	1147–1210	\$103.50
#W	1211–1276	\$108.88
#X	1277–1340	\$114.78
#Y	1341–1406	\$119.95

Price	No. of Pages (Including cover	D: *
Code	and blank pages)	Price*
#Z	1407–1470	\$125.60
#ZA	1471–1536	\$131.56
#ZB	1537–1610	\$136.57
#ZC	1611–1666	\$142.32
#ZD	1667–1730	\$147.70
#ZE	1731–1796	\$153.66
#ZF	1797–1860	\$159.20
#ZG	1861–1926	\$164.42
#ZH	1927–1990	\$170.38
#ZI	1991–2056	\$175.76

^{*} All prices include GST # Printed as two volumes

IVe

The Victoria Government Gazette is published by IVE Group Limited with the authority of the Government Printer for the State of Victoria

© State of Victoria 2021

This publication is copyright. No part may be reproduced by any process except in accordance with the provisions of the Copyright Act.

Address all enquiries to the Government Printer for the State of Victoria Level 2, 1 Macarthur Street Melbourne 3002 Victoria Australia

How To Order			
	Retail & Mail Sales	Victoria Government Gazette Ground Floor, Building 8, 658 Church Street, Richmond 3121	
	Telephone email	DX 106 Melbourne (03) 8523 4601 gazette@ivegroup.com.au	