

# Victoria Government Gazette

By Authority of Victorian Government Printer

No. G 10 Thursday 11 March 2021

www.gazette.vic.gov.au

TABLE	E OF F	PROVISIONS	
Private Advertisements		Government and Outer Budget Sector Agencies Notices	492
Dissolution of Partnership			
Rilex Interiors	488	Orders in Council	532
Estates of Deceased Persons		Crown Land (Reserves); Land	
Amicus Lawyers	488		
Argent Law	488		
Arthur J. Dines & Co.	488		
Beaumaris Law	488		
Behan Legal	488		
Brendan Holland & Michael Cahir	489		
Brian Glaister	489		
Colin G. Morris & Associates	489		
David Davis & Associates	489		
Hall & Wilcox Lawyers	489		
Hicks Oakley Chessell Williams	489		
Joliman Lawyers	489		
KHQ Lawyers	490		
Mahons with Yuncken & Yuncken	490		
Matthew Shaw & Associates	490		
Melling Legal	490		
Perpetual Trustee Company Limited	490		
Pietrzak Solicitors	490		
Saxbys Lawyers	491		
Spencer Law Partners	491		
Sterling Walters Lawyers	491		
Tragear & Harris Lawyers	491		
Wills & Probate Victoria	491		

## **Advertisers Please Note**

As from 11 March 2021

The last Special Gazette was No. 110 dated 10 March 2021. The last Periodical Gazette was No. 1 dated 3 June 2020.

# **How To Submit Copy**

- See our webpage www.gazette.vic.gov.au
- or contact our office on 8523 4601 between 8.30 am and 5.30 pm Monday to Friday

# PUBLICATION OF THE VICTORIA GOVERNMENT GAZETTE (GENERAL) EASTER WEEK 2021

## Please Note New Deadlines for General Gazette G14/21

The Victoria Government Gazette (General) for **EASTER** week (G14/21) will be published on **Thursday 8 April 2021**.

## **Copy Deadlines:**

Private Advertisements 9.30 am on Thursday 1 April 2021

Government and Outer

Budget Sector Agencies Notices 9.30 am on Thursday 1 April 2021

## Office Hours:

The Victoria Government Gazette Office is open during normal office hours over the holiday period, i.e. 8.30 am to 5.30 pm Monday to Friday, excluding public holidays. Where urgent gazettal is required after hours, arrangements should be made with the Government Gazette Officer on 0419 327 321.

KIM BURNESS Government Gazette Officer

## PRIVATE ADVERTISEMENTS

## DISSOLUTION OF PARTNERSHIP

Take notice that the partnership between J. E. Kingston and M. B. Kingston trading under the business name Rilex Interiors, registered address 82 Frawley Lane, Eppalock, was dissolved on 31 December 2020.

WILLIAM GILBERT, also known as William Francis Gilbert, late, of 77 Adelaide Street, Footscray, labourer, deceased.

Creditors, next-of-kin and others having claims in respect of the estate of the deceased, who died on 2 March 2020, are required by the administrator, Kerry Joy McShane, of 8 Mekong Close, Werribee, Victoria, to send particulars of their claims to her by 11 May 2021, after which date the administrator may convey or distribute the assets, having regard only to the claims of which she then has notice.

Dated 11 March 2021 AMICUS LAWYERS, Level 11, 456 Lonsdale Street, Melbourne, Victoria 3000. sandy@amicuslaw.com.au

DOROTHY JEAN GAMBRELL, late of 1/43 Taylors Road, Croydon, retired, deceased.

Creditors, next-of-kin and others having claims in respect of the estate of the abovenamed deceased, who died on 21 December 2020, are required by the trustees, Helen Margaret Gambrell and Beverley Joy Downer, to send particulars of their claims to the undermentioned firm by 15 May 2021, after which date the said trustees may convey or distribute the estate, having regard only to the claims of which they then have notice. Probate was granted in Victoria on 1 March 2021.

ARGENT LAW,

2 Stawell Street, Richmond, Victoria 3121.

Phone: (03) 9571 7444. Contact: Helen Adoranti.

KATERINY CHRISTOU, late of 19 Wellman Street, Reservoir, in the State of Victoria, pensioner, deceased.

Creditors, next-of-kin and others having claims in respect of the estate of the deceased, who died on 29 August 2020, are required by

the executors, Victor Christou and Paul Christou and Manole Christou, care of Arthur J. Dines & Co., solicitors, 2 Enterprise Drive, Bundoora, in the said State, to send particulars to them by 10 May 2021, after which date the executors may convey or distribute the assets, having regards only to claims to which they have notice.

Dated 5 March 2021

ARTHUR J. DINES & CO., property law advisors, 2 Enterprise Drive, Bundoora 3083.

Re: The estate of BRETT LESLIE SPIERS, late of 39 Scott Street, Beaumaris, Victoria 3193.

Creditors, next-of-kin and others having claims in respect of the estate of the deceased, who died on 27 February 2020, are required by the administrator, Craig John Spiers, to send particulars to him, care of the undersigned solicitors, by a date not later than two months from the date of publication hereof, after which date the trustee may convey or distribute the assets, having regard only to the claims of which the trustee then has notice.

BEAUMARIS LAW, legal practitioners, 6/1 North Concourse, Beaumaris 3193.

Creditors, next-of-kin and others having claims on the estate of DOUGLAS ANDREW GRAY, who died on 8 May 2020, must send particulars of their claims to David Stewart Gray, the executor, at Behan Legal, by 11 May 2021, after which date the executor may convey or distribute assets, having regard only to claims which he has notice.

BEHAN LEGAL, PO Box 745, Port Melbourne, Victoria 3207.

Creditors, next-of-kin and others having claims on the estate of JOY WESTMORE, who died on 5 November 2020, must send particulars of their claims to Emily Westmore and Lucy Roffey, the executors, at Behan Legal, by 11 May 2021, after which date the executors may convey or distribute assets, having regard only to claims which they have notice.

BEHAN LEGAL,

PO Box 745, Port Melbourne, Victoria 3207.

Re: Estate WARREN DAVID GUILFOYLE, deceased, late of 6B Cedric Street, Parkdale, Victoria, retired, deceased.

Creditors, next-of-kin or others having claims in respect of the estate of the deceased, who died on 30 August 2020, are required by the trustee, Matthew James Guilfoyle, to send particulars of their claims to the trustee, care of the undermentioned legal practitioners, by a date not later than two months from the date of publication of this notice, after which date the trustee may convey or distribute the assets, having regard only to the claims of which he then has notice.

BRENDAN HOLLAND & MICHAEL CAHIR, legal practitioners,

130 Balcombe Road, Mentone 3194.

Re: KEITH WILLIAM TURNER, late of 8/14–16 Fewster Road, Hampton, Victoria.

Creditors, next-of-kin and others having claims in respect of the estate of the deceased, who died on 20 August 2020, are required to send particulars of their claims to the executor, Brian Glaister, care of PO Box 1066, Darling, Victoria 3145, by 29 April 2021, after which date the executor may convey or distribute the assets, having regard only to the claims of which he may then have notice.

Re: EDITH MARGARET McKINSTRY, deceased, late of Vasey RSL Care, 85 Overport Road, Frankston South, Victoria 3199.

Creditors, next-of-kin and others having claims in respect of the estate of the deceased, who died on 4 October 2020, are required by the trustees, Richard John McKinstry and Nola Jean McKinstry, to send particulars of such claims to them, in care of the below mentioned lawyers, by 13 May 2021, after which date the trustees may convey or distribute the assets, having regard only to the claims of which they then have notice. COLIN G. MORRIS & ASSOCIATES,

PO Box 216, Mount Eliza, Victoria 3930.

Re: WILLIAM McBEATH WILLIAMS, late of Menzies Malvern, 1286 High Street, Malvern, Victoria, retired investor services representative, deceased.

Creditors, next-of-kin and others having claims in respect of the estate of the deceased,

who died on 19 July 2019, are required by the executor, Equity Trustees Wealth Services Limited, ACN 006 132 332, of Level 1, 575 Bourke Street, Melbourne, Victoria, to send particulars to it by 11 May 2021, after which date it may convey or distribute the assets, having regard only to the claims of which it then has notice.

DAVID DAVIS & ASSOCIATES, Suite 2, 733 High Street, Thornbury, Victoria 3071.

Re: KEVAN LYNTON ASHWORTH, deceased.

Creditors, next-of-kin and others having claims in respect of the estate of the deceased, who died on 19 July 2019, are required by the personal representative, William Barry Jacques, to send particulars to the personal representative, care of its below lawyers, by 9 May 2021, after which date the personal representative may convey or distribute the assets, having regard only to the claims of which it has notice.

HALL & WILCOX LAWYERS, Level 11, Rialto South Tower, 525 Collins Street, Melbourne 3000.

# Re: Estate of MARIA ADELHEID SCHWEITZER.

Creditors, next-of-kin and others having claims against the estate of MARIA ADELHEID SCHWEITZER, late of 29 Argyle Street, Moonee Ponds, Victoria, carer, deceased, who died on 22 October 2015, are requested to send particulars of their claims to the administrator, care of the undermentioned lawyers, by 11 May 2021, after which date he will distribute the assets, having regard only to the claims of which he then has notice.

HICKS OAKLEY CHESSELL WILLIAMS, lawyers,

PO Box 2165, Mount Waverley, Victoria 3149.

Re: Estate of GRAEME FREDERICK O'BREE, deceased.

Creditors, next-of-kin or others having claims in respect of the estate of GRAEME FREDERICK O'BREE, late of 172 Stewart Lane, Piangil, in the State of Victoria, retired, deceased, who died on the 26 September 2020, are to send particulars of their claim to the executor,

care of the undermentioned legal practitioners, by 8 May 2021, after which the executor will distribute the assets, having regard only to the claims of which they then have notice.

## JOLIMAN LAWYERS,

Beveridge Dome, 194–208 Beveridge Street, Swan Hill 3585.

JEAN LUCILLE FORSTER, late of 6/6 Patty Street, Mentone, Victoria, deceased.

Creditors, next-of-kin and others having claims in respect of the estate of the deceased, who died on 21 February 2018, are required by the trustee, Ines Kallweit, of Level 4, 600 Bourke Street, Melbourne, Victoria, to send particulars to the trustee, care of the undermentioned solicitors, by 14 May 2021, after which date the trustee may convey or distribute the assets, having regard only to the claims of which the trustee then has notice.

## KHQ LAWYERS,

Level 4, 600 Bourke Street, Melbourne, Victoria 3000.

Re: KAREN LEE MARSH, late of 4 Dixon Grove, Blackburn, Victoria, hospitality worker, deceased.

Creditors, next-of-kin and others having claims in respect of the estate of the deceased, who died on 22 August 2019, are required by the trustees, Kim Andrea Cox and Gary Cox, to send particulars to the trustees, care of the undermentioned solicitors, by 11 May 2021, after which date the trustees may convey or distribute the assets, having regard only to the claims of which the trustees then have notice.

MAHONS with Yuncken & Yuncken, solicitors, 101/177 Surrey Road, Blackburn 3130. KM:2191595.

## Re: ALLAN JAMES LOVEJOY, deceased.

Creditors, next-of-kin and others having claims in respect of the estate of the late ALLAN JAMES LOVEJOY, late of Unit 9, 58 Grey Street, St Kilda, Victoria, pharmacist, deceased, who died on 18 August 2020, are required by the executors, Melissa Lovejoy and Michael Allan Lovejoy, to send particulars to them, care of the undermentioned solicitors, by 11 May 2021, after which date the executors may convey or

distribute the assets of the estate, having regard only to the claims of which they then have notice.

MATTHEW SHAW & ASSOCIATES, PO Box 214, Hampton, Victoria 3188.

MICHAEL JOHN WARREN, late of 895 Ferntree Gully Road, Wheelers Hill, Victoria, deceased.

Creditors, next-of-kin and others having claims in respect of the estate of the deceased, who died on 8 October 2020, are required by the executor to send particulars of their claims to her, care of the undermentioned solicitors, within two months from the date of publication of this notice, after which the executor may convey or distribute the assets, having regard only to the claims of which she then has notice.

## MELLING LEGAL,

1/486 Lower Heidelberg Road, Heidelberg, Victoria 3084.

ELMA EMILY TERRILL, late of 5 Pearson Road, Drouin, Victoria, retired, deceased.

Creditors, next-of-kin and others having claims in respect of the estate of the deceased, who died on 20 November 2020, are required by Perpetual Trustee Company Limited, ACN 000 001 007, of Level 29, 525 Collins Street, Melbourne, Victoria, the executor, to send particulars to it by 21 May 2021, after which date it may convey or distribute the assets, having regard only to the claims of which it then has notice.

PERPETUAL TRUSTEE COMPANY LIMITED,

Level 29, 525 Collins Street, Melbourne, Victoria 3000.

Creditors, next-of-kin and others having claims in respect to the estate of ZOFIA GALKOWSKI, deceased, late of Cumberland Manor, 25–27 Wiltshire Street, Sunshine North, Victoria 3020, pensioner, who died on 22 December 2020, are required to send particulars of such claims to the executor, care of the undermentioned solicitors, by 18 May 2021, after which date the executor will convey or distribute the assets, having regard only to the claims of which the executor then has notice.

PIETRZAK SOLICITORS,

832 High Street, Kew East, Victoria 3102.

Re: ROBERT WILLIAM McHENRY, late of 'Avondale', 316 Crooked Lane, Stratford, Victoria.

Creditors, next-of-kin and others having claims in respect of the estate of the deceased, who died on 7 December 2015, are required by the personal representative, Graeme Phillip Langford Thompson, care of Saxbys Lawyers, Level 7, 500 Collins Street, Melbourne, Victoria, to send particulars to him by Wednesday 12 May 2021, after which date the personal representative may convey or distribute the assets, having regard only to the claims of which he then has notice.

## SAXBYS LAWYERS.

solicitors for the personal representative, Level 7, 500 Collins Street, Melbourne 3000.

IRENE ALICE COLEMAN, late of Unit 1, 23 Kingswood Drive, Craigieburn, Victoria, pensioner, deceased.

Creditors, next-of-kin and all others having claims in respect of the deceased, who died on 10 September 2020, are required by the executors, Terry Alan Coleman, in the Will called Terry Allan Coleman, and John Garry Coleman, to send particulars of their claim to the executors, care of the undermentioned solicitors, within 60 days from the publication hereof, after which date the executors may convey or distribute the assets, having regards only to the claims of which the executors have notice.

SPENCER LAW PARTNERS, Level 1, 280 Spencer Street, Melbourne, Victoria 3000.

Re: DANIEL LESLIE ODD, late of 5/232 Cambridge Road, Kilsyth, Victoria, chartered accountant, deceased.

Creditors, next-of-kin and others having claims in respect of the estate of the deceased, who died on 6 June 2019, are required by the trustee, Mary-Ann Lynne Odd, care of 67 White Lane, Beaconsfield Upper, Victoria 3808, to send particulars to her by 11 May 2021, after which date the trustee may convey or distribute the assets, having regard only to the claims of which she has notice.

STERLING WALTERS LAWYERS, 67 White Lane, Beaconsfield Upper 3808.

Re: RONALD JAMES BRADSHAW, late of Unit 44, Meadowvale Retirement Village, 14–26 Eagle Drive, Pakenham, Victoria 3810, retired automotive designer, deceased.

Creditors, next-of-kin and others having claims in respect of the estate of the deceased, who died on 24 September 2020, are required by the executors, Maxine Ella Rout and Zoe Paula Bradshaw, to send particulars to them, care of the undermentioned solicitors, by 14 May 2021, after which date the executors may convey and distribute the assets, having regard only to the claims of which they then have notice.

TRAGEAR & HARRIS LAWYERS, 1/23 Melrose Street, Sandringham 3191.

Re: ROSINA LUIFINA GOODWIN, in the Will called Rosina Goodwin, late of 9 Cameron Street, Cheltenham, Victoria 3192, home duties, deceased.

Creditors, next-of-kin and others having claims in respect of the estate of the deceased, who died on 29 November 2020, are required by the executors, Lynette Rosina Goodwin-Arnold and Anthony Norman Goodman, to send particulars to them, care of the undermentioned solicitors, by 14 May 2021, after which date the executors may convey and distribute the assets, having regard only to the claims of which they then have notice.

TRAGEAR & HARRIS LAWYERS, 1/23 Melrose Street, Sandringham 3191.

Re: ALFONSO SCIBILIA, late of 20 Dean Street, Preston, Victoria.

Creditors, next-of-kin and others having claims in respect of the estate of the deceased, who died on 12 May 2020, are required to send particulars of their claims to the executors, care of GPO Box 1946, Melbourne, Victoria 3001, by 11 June 2021, after which date the executors may convey or distribute the assets, having regard only to the claims of which they may then have notice.

WILLS & PROBATE VICTORIA, lawyers, Level 3, 20–22 McKillop Street, Melbourne 3000.

# GOVERNMENT AND OUTER BUDGET SECTOR AGENCIES NOTICES

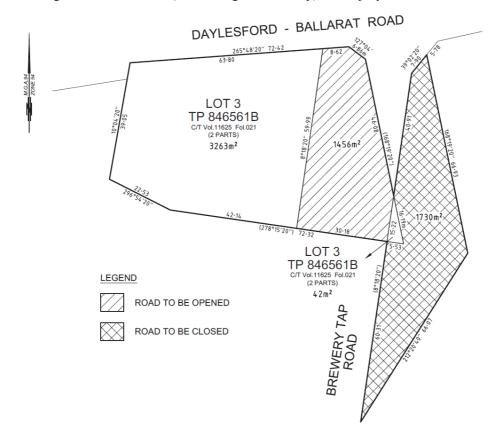


## ROAD DEVIATION - BREWERY TAP ROAD, BROWN HILL

Pursuant to sections 206, 207B and Clause 2 of Schedule 10 of the **Local Government Act 1989** (the Act), Ballarat City Council (Council) at its meeting held on 24 February 2021, resolved to deviate the unused government road shown cross-hatched on the below plan (Old Road) to the land shown hatched on the below plan (New Road), the hatched land being part of the land contained in Certificate of Title Volume 12183 Folio 606 (being part of the land formerly contained in Certificate of Title Volume 11625 Folio 021).

Once the road has been deviated, the land comprising the Existing Road will be transferred to Central Highlands Region Water Corporation, being the registered proprietor of Certificate of Title Volume 12183 Folio 606, as part of a land exchange agreement with Council.

Pursuant to Clause 2(2) of Schedule 10 of the Act, consent was obtained on 2 February 2018 from the Minister for Energy, Environment and Climate Change, as the responsible Minister administering the **Land Act 1958** (under delegated authority), to the proposed road deviation.



EVAN KING Chief Executive Officer



## PART ROAD DEVIATION - CORIO STREET, GEELONG

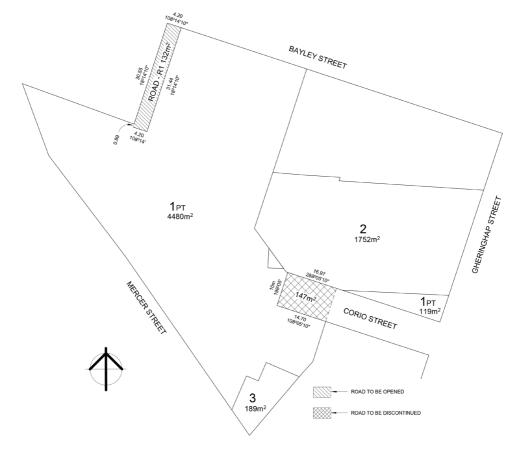
Greater Geelong City Council (Council), at its meeting of 15 December 2020, resolved to proceed with a road deviation of a portion of Corio Street, Geelong, pursuant to section 207B (2A) Clause 2 of Schedule 10 of the **Local Government Act 1989** (the Act), in accordance with the accompanying plan.

In accordance with Clause 2(2) of Schedule 10 of the Act, consent was obtained on 17 February 2021 from the Minister for Energy, Environment and Climate Change, under delegated authority, to the proposed road deviation as shown on the accompanying plan.

Council, at its meeting on 15 December 2020 authorised Council officers to proceed with the gazettal of the deviation after no submissions were received during the submissions period which was conducted in accordance with section 223 of the Act.

Schedule 10, Clause 2(3) gives effect to the road deviation in accordance with the plan.

Following vesting, the discontinued section of road which is crosshatched will be transferred to the City of Greater Geelong as the adjoining land owner. The area labelled Road – R1 depicted as hatched will become a road owned by Council.



MARTIN CUTTER Chief Executive Officer

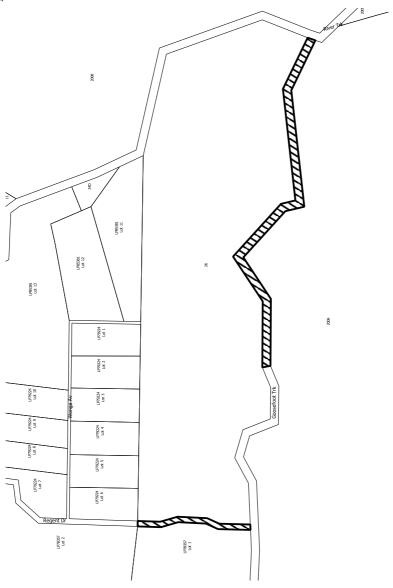




## Mildura Rural City Council

## ROAD CLOSURE - LOCALITY OF COLIGNAN ROADS

Pursuant to section 206(1) and Schedule 10, Clause 3 of the Local Government Act 1989, Mildura Rural City Council, at its ordinary meeting held on 16 December 2020, formed the opinion that the Unused Road Reserves in Colignan, and shown hatched on the plan below, are not reasonably required as roads for public use and resolved to discontinue the road reserves and transfer this land to the Crown.



SARAH PHILPOTT Chief Executive Officer



# HINDMARSH SHIRE COUNCIL NOTICE OF PROPOSED LOCAL LAWS

Hindmarsh Governance Local Law No. 1 (2021)

Hindmarsh Municipal Local Law No. 2 (2021)

Hindmarsh Shire Council is reviewing its Local Laws as detailed above.

The purpose and general purport of the proposed Hindmarsh Governance Local Law No. 1 is to:

- (a) regulate and control the use of the Council's common seal;
- (b) provide for offences in the event of inappropriate conduct at Council meetings and meetings of Delegated Committees, and for offences in relation to the misuse of the common seal; and
- (c) revoke Local Law No.1 of 2014.

The purpose and general purport of the proposed Hindmarsh Municipal Local Law No. 2 is to:

- (a) regulate and control uses and activities of Council buildings, land and reserves, allowing for public enjoyment of Council places and protecting Council assets by providing minimum standards of behaviour and managing risks;
- (b) promote the health and wellbeing of the people living in the municipal district and to provide a safe and healthy environment that gives the residents of the Council's municipal district the opportunity to enjoy a quality of life that meets the general expectations of the community;
- (c) prohibit, regulate and control activities that may be dangerous, unsafe, detrimental or undesirable to the quality of life in Council's municipal district;
- (d) control nuisance caused by noise, odour and smoke emissions, and other discharges to the environment which may adversely affect enjoyment of life, health, safety and welfare of persons within Council's municipal district;
- (e) regulate the keeping of animals within the municipal area and protect their welfare, including providing for the movement of livestock being driven, grazed or kept within the municipal area;
- (f) provide a system for applying for Permits where a Permit is required;
- (g) provide for the administration of the Council's powers and functions;
- (h) provide generally for the peace, order and good government of the municipal district in a way which enhances the environment and quality of life; and
- (i) revoke Local Law No. 2 of 2014.

Under section 223 of the **Local Government Act 1989**, Council is required to give public notice of the proposed Local Law and invite submissions for a period of at least 28 days.

The consultation period will run from Thursday 11 March 2021 until 14 April 2021.

Anyone who makes a written submission can request to be heard in support of their submission at the Council meeting which considers the making of the proposed Local Law.

Copies of the proposed Local Laws may be inspected at the Council Offices, 92 Nelson Street, Nhill, or the Customer Service Centres in Dimboola, Jeparit or Rainbow. Copies are also available online at www.hindmarsh.vic.gov.au or can be obtained by emailing info@hindmarsh.vic.gov.au

GREG WOOD

Chief Executive Officer

## Planning and Environment Act 1987

# GREATER SHEPPARTON PLANNING SCHEME

Notice of the Preparation of an Amendment Amendment C168

Greater Shepparton City Council (Council) has prepared Amendment C168 to the Greater Shepparton Planning Scheme (Planning Scheme).

The land affected by the Amendment is located at 19 Londregan Lane and 335 Rutherford Road, Toolamba.

The Amendment proposes to rezone the subject land from the Farming Zone – Schedule 1 to the Urban Growth Zone – Schedule 3, insert Schedule 3 to Clause 37.07 Urban Growth Zone and Planning Scheme Map No. 33ZN, amend the Schedule to Clause 44.04 Land Subject to Inundation Overlay, the Schedule to Clause 53.01 Public Open Space Contribution and Subdivision, and the Schedule to Clause 72.04 Schedule to the Documents Incorporated in this Scheme to incorporate the *Toolamba Precinct Structure Plan 2018*.

You may inspect the Amendment, any documents that support the Amendment and the explanatory report about the Amendment, free of charge, at the following locations: during office hours, at Greater Shepparton City Council offices, 90 Welsford Street, Shepparton; the Greater Shepparton City Council website at www.greatershepparton.com.au; at the Department of Environment, Land, Water and Planning website, www.delwp.vic.gov.au/public-inspection

Any person who may be affected by the Amendment may make a submission to the planning authority about the Amendment. Submissions must be made in writing giving the submitter's name and contact address, clearly stating the grounds on which the Amendment is supported or opposed, and indicating what changes (if any) the submitter wishes to make.

Name and contact details of submitters are required for Council to consider submissions and to notify such persons of the opportunity to attend Council Meetings and any public hearing held to consider submissions. The closing date for submissions is Monday 19 April 2021. A submission must be sent to Greater Shepparton

City Council, Locked Bag 1000, Shepparton, Victoria 3632, or via email to council@shepparton.vic.gov.au

The planning authority must make a copy of every submission available at its office for any person to inspect, free of charge, for two months after the Amendment comes into operation or lapses.

COLIN KALMS

Manager Building, Planning and Compliance

## Planning and Environment Act 1987

# GREATER SHEPPARTON PLANNING SCHEME

Notice of the Preparation of an Amendment Amendment C224

Greater Shepparton City Council (Council) has prepared Amendment C224 to the Greater Shepparton Planning Scheme (Planning Scheme).

The Amendment applies to land in the township of Toolamba and a further area that is generally bounded by the Public Acquisition Overlay for the Goulburn Valley Highway Shepparton Bypass to the west and south, the Shepparton Regional Park to the east, and Pogue Road to the north, as identified in the *Toolamba Growth Plan 2020*.

The Amendment proposes to amend the Municipal Strategic Statement, insert Schedule 10 to Clause 43.02 Design and Development Overlay and Map 33DDO, apply the Design and Development Overlay – Schedule 10 to land at 19 Longregan Lane and 335 Rutherford Road, Toolamba, and amend the Schedule to Clause 21.09 Reference Documents of the Greater Shepparton Planning Scheme to implement the *Toolamba Growth Plan 2020* and the *Toolamba Housing and Streetscape Typologies 2020*.

You may inspect the Amendment, any documents that support the Amendment and the explanatory report about the Amendment, free of charge, at the following locations: during office hours, at Greater Shepparton City Council offices, 90 Welsford Street, Shepparton; the Greater Shepparton City Council website at: www.greatershepparton.com.au; the Department of Environment, Land, Water and Planning website, www.delwp.vic.gov.au/public-inspection

Any person who may be affected by the Amendment may make a submission to the

planning authority about the Amendment. Submissions must be made in writing, giving the submitter's name and contact address, clearly stating the grounds on which the Amendment is supported or opposed, and indicating what changes (if any) the submitter wishes to make.

Name and contact details of submitters are required for Council to consider submissions and to notify such persons of the opportunity to attend Council Meetings and any public hearing held to consider submissions. The closing date for submissions is Monday 19 April 2021. A submission must be sent to Greater Shepparton City Council, Locked Bag 1000, Shepparton, Victoria 3632, or via email to council@shepparton.vic.gov.au

The planning authority must make a copy of every submission available at its office for any person to inspect, free of charge, for two months after the Amendment comes into operation or lapses.

**COLIN KALMS** 

Manager Building, Planning and Compliance

## Planning and Environment Act 1987

WHITTLESEA PLANNING SCHEME

Notice of the Preparation of an Amendment Amendment C255

The Whittlesea Council has prepared Amendment C255 to the Whittlesea Planning Scheme.

The Amendment affects the following two properties:

1455a Plenty Road, Mernda; and 1470 Plenty Road, Mernda.

The Amendment seeks to:

- amend Planning Scheme Map 13 by applying the Public Acquisition Overlay to parts of the two aforementioned properties;
- apply a Public Acquisition Overlay (PAO4) to land required for open space purposes;
- apply a Public Acquisition Overlay (PAO15) to land required for road purposes; and
- amend Clause 45.01 Public Acquisition Overlay – Schedule to include PAO15 'Acquisition by Whittlesea City Council for the purpose of a road.'

You may inspect the Amendment, any documents that support the Amendment and the explanatory report about the Amendment, free of charge, at the following locations: during office hours, at the office of the planning authority: Whittlesea City Council, 25 Ferres Boulevard, South Morang, Victoria 3752 (Melway 183 A10); at the Department of Environment, Land, Water and Planning website, www.planning.vic.gov.au/public-inspection

Any person who may be affected by the Amendment may make a submission to the planning authority about the Amendment. Submissions must be made in writing giving the submitter's name and contact address, clearly stating the grounds on which the Amendment is supported or opposed and indicating what changes (if any) the submitter wishes to make.

Name and contact details of submitters are required for Council to consider submissions and to notify such persons of the opportunity to attend Council Meetings and any public hearing held to consider submissions. The closing date for submissions is Friday 16 April 2021. A submission must be sent to: Whittlesea City Council, Locked Bag 1, Bundoora MDC 3083.

The planning authority must make a copy of every submission available at its office for any person to inspect, free of charge, for two months after the Amendment comes into operation or lapses.

CRAIG LLOYD
Chief Executive Officer

Creditors, next-of-kin and others having claims against the estate of any of the undermentioned deceased persons are required to send particulars of their claims to State Trustees Limited, ABN 68 064 593 148, of 1 McNab Avenue, Footscray, Victoria 3011, the personal representative, on or before 12 May 2021, after which date State Trustees Limited may convey or distribute the assets, having regard only to the claims of which State Trustees Limited then has notice.

CASO, Angelo Bulnes, late of Golden Gate Lodge, 218 Western Highway, Ararat, Victoria 3377, pensioner, deceased, who died on 7 August 2020.

- GREGSON, Alan William, late of 26 Kenneth Street, Preston, Victoria 3072, retired, deceased, who died on 16 October 2020.
- HOY, Brett Ronald, late of 5 Boorahman Street, Balwyn North, Victoria 3104, deceased, who died on 24 September 2020.
- KING, Susan Patricia, late of Regis Frankston, 93 Ashleigh Avenue, Frankston, Victoria 3199, deceased, who died on 2 October 2020.
- KIRKPATRICK, Ian William, also known as Ian Kirkpatrick, late of 1/10 Dundas Street, Thornbury, Victoria 3071, deceased, who died on 7 August 2020.
- MUCIBABIC, Ranko, late of Violet Town Bush Nursing, 48 Cowslip Street, Violet Town, Victoria 3669, deceased, who died on 2 October 2020.

Dated 3 March 2021

## Cemeteries and Crematoria Act 2003

SECTION 41(1)

Notice of Approval of Cemetery Trust Fees and Charges

I, Bryan Crampton as Delegate of the Secretary to the Department of Health for the purposes of section 40(2) of the Cemeteries and Crematoria Act 2003, give notice that I have approved the scales of fees and charges fixed by the following cemetery trust.

The approved scale of fees and charges will take effect from the date of publication of this notice in the Victoria Government Gazette and will be published on the internet.

The fees will be published on the internet at http://www.health.vic.gov.au/cemeteries

The Cathcart Cemetery Trust

Dated 5 March 2021

BRYAN CRAMPTON

Manager
Cemetery Sector Governance Support

## **Education and Training Reform Act 2006**

Pursuant to section 2.6.29(1)(b) of the **Education and Training Reform Act 2006** ('the Act'), all registrations held by a person under Part 2.6 of the Act are cancelled if the person has been given a WWC exclusion within the meaning of the **Worker Screening Act 2020**.

Pursuant to section 2.6.29(3) of the Act, a person whose registration is cancelled by the operation of section 2.6.29(1)(b) is disqualified from teaching in a school or early childhood service and is not entitled to apply to be registered under Part 2.6 of the Act for the period of five years after the date on which the WWC exclusion is given.

On 22 February 2021, Mr Colin John White, a 52 year old male, was given a WWC exclusion within the meaning of the **Worker Screening Act 2020**.

On 4 March 2021, Mr White ceased to be registered as a teacher in Victoria and was disqualified from teaching in a school or early childhood service.

## Fisheries Act 1995

## **FISHERIES NOTICE 2021**

I, Travis Dowling, Chief Executive Officer of the Victorian Fisheries Authority, as delegate for the Minister for Fishing and Boating, having undertaken consultation in accordance with section 3A of the **Fisheries Act 1995** (the Act), make the following Fisheries Notice under section 152 of the Act: Dated 11 February 2021

TRAVIS DOWLING Chief Executive Officer Victorian Fisheries Authority

## FISHERIES (GIPPSLAND LAKES BLACK BREAM) NOTICE 2021

## 1. Title

This Notice may be cited as the Fisheries (Gippsland Lakes Black Bream) Notice 2021.

## 2. Objectives

The objective of this Notice is to set a maximum size limit for recreational fishing for black bream in the Gippsland Lakes and its tributaries.

## 3. Authorising provision

This Notice is made under section 152 of the Act.

## 4. Commencement

This Notice comes into operation on 1 April 2021.

## 5. Definitions

In this Fisheries Notice –

'black bream' means Acanthopagrus butcheri;

'Gippsland Lakes and its tributaries' means the total area of all waters bounded by a line commencing at the seaward end of the western pier at the entrance wall at the entrance to the Gippsland Lakes, continuing in a generally north-westerly direction to the shoreward end of that pier then following the shoreline along the mean high water mark of such waters in a generally clockwise direction to the shoreward end of the eastern pier at the entrance wall at the entrance to the Gippsland Lakes, then following that wall to its seaward end, then in a generally westerly direction to the commencement of that line, and includes the waters east of Eastern Beach Road or any river, creek or stream flowing into the Gippsland Lakes.

## 6. Maximum size limit for black bream in the Gippsland Lakes and its tributaries

For the purposes of the Act, the maximum size with respect to the taking and possession of blackbream in the Gippsland Lakes and its tributaries is 38 centimetres.

## 7. Application to Fisheries Reserves

For the purposes of section 152(4), this notice applies to all Fisheries Reserves.

## 8. Revocation

Unless sooner revoked, this Notice will be revoked on 31 March 2022.

#### Notes:

Regulation 157 and item 11 of Schedule 24 of the Fisheries Regulations 2019 specifies a minimum size limit of 28 centimetres for the taking or possession of bream (all species including tarwhine) in Victoria, including the Gippsland Lakes and its tributaries.

Section 68A(3) of the Act prohibits a person from taking or having in their possession, fish of a species that are less than the minimum size or more than the maximum size specified for that species of fish, by the regulations or in a Fisheries Notice. A maximum penalty of 20 penalty units applies.

# Control of Weapons Act 1990

## DESIGNATED AREA SEARCH NOTICE

The public place area depicted on the map overleaf has been declared in writing to be a 'designated area' by an Assistant Commissioner of Police under section 10D or section 10E of the **Control of Weapons Act 1990** (the Act).

That declaration is in place between 11.00 am and 11.00 pm on Saturday 20 March 2021.

Police officers and protective services officers are empowered to search a person and any thing in the possession or control of the person, or a vehicle for weapons.

You, your vehicle or thing in your possession are in a public place within a designated area.

A police officer or protective services officer intends to conduct a limited search of you or your vehicle/things.

- You are requested to co-operate with that search;
- You may be requested to remove items of outer clothing such as headwear, scarves, jackets, etc;
- You may be searched using an electronic wand;
- You may be requested to remove items from any bags or pockets;
- You may be given a 'pat down' search.

A police officer may also exercise their power under the Act to request you to remove any article covering your face or direct you to leave the designated area if you refuse to remove the face covering, or if the police officer reasonably believes that you intend to engage in conduct that would constitute an affray under section 195H, Crimes Act 1958 or violent disorder under section 195I, Crimes Act 1958.

## Attention - Offence

It is an offence under the Act to:

- obstruct or hinder a police officer or protective services officer in the exercise of a power to stop and search a person.
- fail to comply with a direction given by a police officer to remove a face covering or to leave the designated area.

# Designation Date 20-Mar-2021 | Color | Avalor |

Declaration of designated area under section 10D or section 10E of the Control of Weapons Act 1990 a designated area containing:

Frankston CBD and Foreshore area: From Frankston City Council (FCC) marker 158 east to Nepean Hwy and north to Plowman Place. East on Plowman Place to Young Street and north on Young Street to Wells Street. East of Wells Street to Fletcher Road and north to Beach Street. West on Beach Street to Young Street and north on Young Street to Fletcher Road. West on Fletcher Road to Evelyn Street and south along Evelyn Street to Beach Street. West along Beach Street to the Frankston foreshore and waters edge. South along the Frankston foreshore and along the waters edge to Frankston City Council (FCC) marker 158 inclusive of the Frankston Pier. (Road has the same meaning as in section 3 of the **Road Safety Act 1986**.) (Refer to map above.)

# Control of Weapons Act 1990

## DESIGNATED AREA SEARCH NOTICE

The public place area depicted on the map overleaf has been declared in writing to be a 'designated area' by an Assistant Commissioner of Police under section 10D or section 10E of the **Control of Weapons Act 1990** (the Act).

That declaration is in place between 11:00 am and 11.00 pm on Saturday 20 March 2021.

Police officers and protective services officers are empowered to search a person and any thing in the possession or control of the person, or a vehicle for weapons.

You, your vehicle or thing in your possession are in a public place within a designated area.

A police officer or protective services officer intends to conduct a limited search of you or your vehicle/things.

- You are requested to co-operate with that search;
- You may be requested to remove items of outer clothing such as headwear, scarves, jackets, etc;
- You may be searched using an electronic wand;
- You may be requested to remove items from any bags or pockets;
- You may be given a 'pat down' search.

A police officer may also exercise their power under the Act to request you to remove any article covering your face or direct you to leave the designated area if you refuse to remove the face covering, or if the police officer reasonably believes that you intend to engage in conduct that would constitute an affray under section 195H, Crimes Act 1958 or violent disorder under section 195I, Crimes Act 1958.

## Attention - Offence

It is an offence under the Act to:

- obstruct or hinder a police officer or protective services officer in the exercise of a power to stop and search a person.
- fail to comply with a direction given by a police officer to remove a face covering or to leave the designated area.

## Seaford CBD/foreshore designated area Designation Date 20-Mar-2021





Declaration of designated area under section 10D or section 10E of the Control of Weapons Act 1990 a designated area containing:

Seaford CBD and Foreshore area: From Frankston City Council (FCC) 127 and east to Nepean Highway. From Nepean Highway and east along Chapman Lane. East from the end of Chapman Lane and to the eastern footpath of Railway Parade. North along Railway Parade to the southern side of the area marked Seaford United Soccer Club. West from the area marked Seaford United Soccer Club to Broughton Avenue. West along Broughton Avenue to the Seaford Foreshore and waters edge. South along the Seaford Foreshore and waters edge to FCC Marker 127, inclusive of the Seaford Pier. (Road has the same meaning as in section 3 of the **Road Safety Act 1986**.) (Refer to map above.)

## Crown Land (Reserves) Act 1978

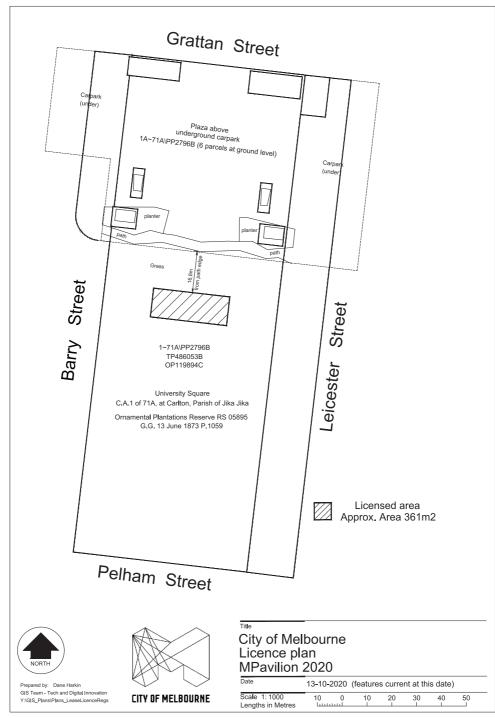
# ORDER GIVING APPROVAL TO GRANT A LICENCE UNDER SECTIONS 17B AND 17DA

Under sections 17B and 17DA of the **Crown Land (Reserves) Act 1978** I, Lily D'Ambrosio MP, Minister for Energy, Environment and Climate Change, being satisfied that there are special reasons which make the granting of a licence reasonable and appropriate in the particular circumstances and to do this will not be substantially detrimental to the use and enjoyment of any adjacent land reserved under the **Crown Land (Reserves) Act 1978**, approve the granting of a licence by the Melbourne City Council as committee of management over the University Square Reserve described in the schedule below for the purpose of the installation of the MPavilion 2019 to conduct events and activities within the structure and those activities necessary to maintain and operate the MPavilion 2019 for this purpose in accordance with section 17B(3)(a) of the **Crown Land (Reserves) Act 1978**, state that:

- (a) there are special reasons which make granting of a licence reasonable and appropriate in the particular circumstances; and
- (b) to do this will not be substantially detrimental to the use and enjoyment of any adjacent land reserved under the Crown Land (Reserves) Act 1978.

#### **SCHEDULE**

The land, being the land shown hatched on the attached plan, which is part of the Crown land permanently reserved for the purposes of ornamental plantation by Order in Council of 9 June 1878, published in the Government Gazette at 13 June 1878, page 1059.



1204343 Dated 3 March 2021

## Health Complaints Act 2016 Section 90

## INTERIM PROHIBITION ORDER

This Interim Prohibition Order is made pursuant to section 90 of the Health Complaints Act 2016.

The Health Complaints Commissioner (Commissioner) has made this Interim Prohibition Order because the Commissioner reasonably believes that the general health service provider named below has contravened a code of conduct applying to the general health service being provided and is satisfied that it is necessary to make this order to avoid a serious risk to the health, safety or welfare of the public.

Name of the general health service provider on whom the Interim Prohibition Order is imposed:	Brian Hickman of Wodonga in the State of Victoria
Date this Interim Prohibition Order is made:	26 February 2021
Date on which this Interim Prohibition Order expires:	An Interim Prohibition Order can remain in force for up to 12 weeks. This Interim Prohibition Order will remain in force until 20 May 2021 while an investigation is conducted unless it is varied or revoked before that date.
Effect of this Interim Prohibition Order:	<ol> <li>The general health service provider named above must not (either directly or indirectly):         <ul> <li>a. advertise or cause to be advertised, or</li> <li>b. offer or cause to be offered, or</li> <li>c. provide or cause to be provided</li> <li>any general health service (paid or otherwise, in a clinical or non-clinical capacity).</li> </ul> </li> <li>The general health service provider named above must not, directly or indirectly, provide or cause to be provided any professional supervision to other health service providers, in a formal or informal capacity, paid or otherwise.</li> <li>The general health service provider named above must not operate any business that conducts any of the activities referred to in paragraphs 1 and 2 above.</li> <li>The general health service provider named above must prominently display a copy of this Interim Prohibition Order at his business premises.</li> </ol>

This Interim Prohibition Order takes effect on the service of the order on the general health service provider to whom it applies.

This Order will be published in the Victoria Government Gazette and on the internet site of the Health Complaints Commissioner, www.hcc.vic.gov.au

KAREN CUSACK Health Complaints Commissioner

# **Health Complaints Act 2016**

Section 90

## INTERIM PROHIBITION ORDER

This Interim Prohibition Order is made pursuant to section 90 of the **Health Complaints Act 2016**.

The Health Complaints Commissioner (Commissioner) has made this Interim Prohibition Order because the Commissioner reasonably believes that the general health service provider named below has contravened a code of conduct applying to the general health service being provided and is satisfied that it is necessary to make this order to avoid a serious risk to the health, safety or welfare of the public.

Name of the general health service provider on whom the Interim Prohibition Order is imposed:	Nhung Huynh in Maddingley in the State of Victoria		
Date this Interim Prohibition Order is made:	27 February 2021		
Date on which this Interim Prohibition Order expires:	An Interim Prohibition Order can remain in force for up to 12 weeks. This Interim Prohibition Order will remain in force until 21 May 2021 while an investigation is conducted unless it is revoked before that date.		
Effect of this Interim Prohibition Order:	<ol> <li>The general health service provider named above must not, directly or indirectly:         <ul> <li>a. advertise or cause to be advertised, or</li> <li>b. offer or cause to be offered, or</li> <li>c. provide or cause to be provided, or</li> <li>d. establish, direct or otherwise operate any business that either advertises, offers or provides (or causes to be advertised, offered or provided)</li> <li>any general health service, paid or otherwise, in a clinical or non-clinical capacity.</li> </ul> </li> <li>The general health service provider named above must display a copy of this Interim Prohibition Order at any premises where she provides any general health service and must ensure that it is easily visible to the public.</li> <li>The general health service provider named above must publish a copy of this Interim Prohibition Order on any website or social media site she uses to offer or promote any general health service.</li> </ol>		

In this Interim Prohibition Order 'general health service' and 'general health service provider' have the same meaning as in section 3 of the **Health Complaints Act 2016**.

This Interim Prohibition Order takes effect on the service of the order on the general health service provider to whom it applies.

This Order will be published in the Victoria Government Gazette and on the internet site of the Health Complaints Commissioner, www.hcc.vic.gov.au

KAREN CUSACK Health Complaints Commissioner

## Major Transport Projects Facilitation Act 2009

## Section 193

## ROAD DECLARATION

I, Jacinta Allan MP, Minister for Transport Infrastructure, as Project Minister for the Aviation Road, Laverton Level Crossing Removal Project, being a project to which the **Major Transport Projects Facilitation Act 2009** (other than Parts 3 and 8) applies, declare the project area land described as Lots 1 and 2 on GP24243, Lot 4 on GP24243A, Lots 5 and 6 on GP24243B and Lot 30 on GP24244B depicted in the plan below to be a municipal road.

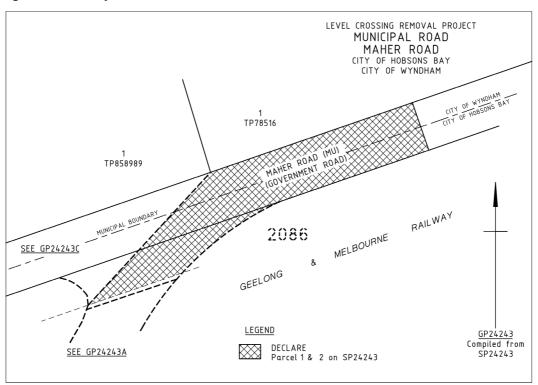
On the date that notice of this declaration is published in the Government Gazette under section 193(3) of the **Major Transport Projects Facilitation Act 2009**, the road is taken to be declared under section 14 of the **Road Management Act 2004** to be a municipal road.

Dated 1 March 2021

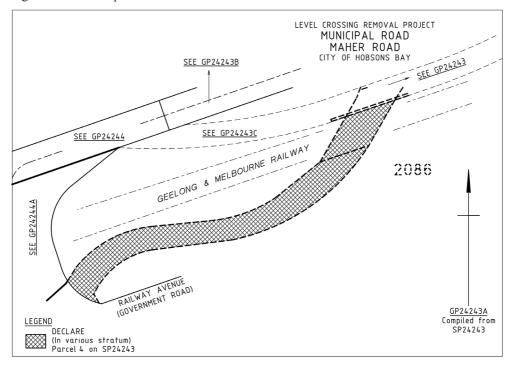
Responsible Minister HON. JACINTA ALLAN MP Minister for Transport Infrastructure

## PLAN - MUNICIPAL ROAD

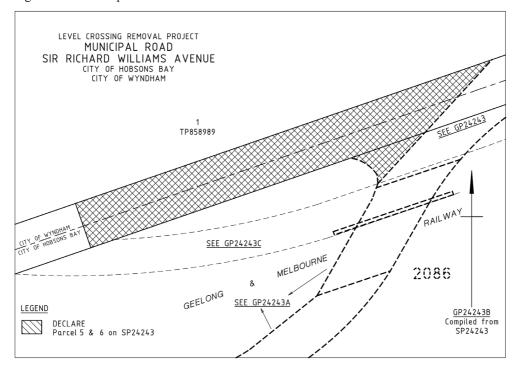
The road identified by hatching on the plan numbered GP24243 is declared as described in the legend on the said plan.



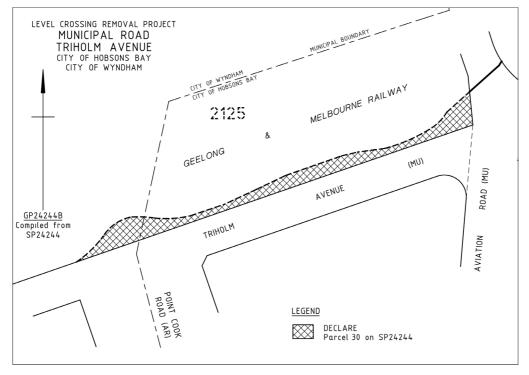
The road identified by hatching on the plan numbered GP24243A is declared as described in the legend on the said plan.



The road identified by hatching on the plan numbered GP24243B is declared as described in the legend on the said plan.



The road identified by hatching on the plan numbered GP24244B is declared as described in the legend on the said plan.



## Road Safety Act 1986

DECLARATION UNDER SECTION 99B(4) IN RELATION TO NON-ROAD ACTIVITIES IN CITY OF GREATER GEELONG FOR THE IRONMAN 70.3 GEELONG ON SATURDAY 27 MARCH 2021 AND SUNDAY 28 MARCH 2021

## 1 Purpose

The purpose of this Declaration is to exempt participants in the Ironman 70.3 Geelong from specified provisions of the **Road Safety Act 1986** and regulations under that Act with respect to the Event, which is a non-road activity to be conducted on the highway(s) listed in Table 2 on Saturday 27 March 2021 and Sunday 28 March 2021.

## 2 Authorising provision

This notice is made under section 99B(4) of the **Road Safety Act 1986**. Section 99B(4) provides that the Minister for Roads may, on the application of a person proposing to conduct a non-road activity on a highway, by notice published in the Government Gazette, declare that specified provisions of the **Road Safety Act 1986** and of the regulations made under that Act do not apply with respect to the non-road activity specified in the notice during the period specified in the notice.

## 3 Commencement

This notice takes effect at 6.30 am on Saturday 27 March 2021 or once the event organiser declares the road closed.

## 4 Expiry

This notice expires at 4.00 pm on Sunday 28 March 2021 or once the event organiser declares the road open.

## 5 Definitions

In this notice, unless the context or subject-matter otherwise requires –

- a) 'Event' means the Ironman 70.3 Geelong, to be held on Saturday 27 March 2021 and Sunday 28 March 2021; and
- b) 'Participants' means participants in the Event, including officers, members and authorised agents of the Ironman Oceania, whose presence is reasonably required to ensure the safe conduct of the Event.

## 6 Declaration

I, Paul Northey, as delegate of the Minister for Roads, under section 99B(4) of the **Road Safety Act 1986** declare that the provisions of the **Road Safety Act 1986** and regulations specified in Table 1 do not apply to Participants engaged in activities forming part of the Event on the highway specified in column 1 of Table 2 on the date and during the period specified in column 2 of Table 2, provided there is full compliance with any conditions imposed by the Department of Transport and the municipal council.

Dated 4 March 2021

PAUL NORTHEY Chief Regional Surface Transport Department of Transport Delegate of the Minister for Roads

## Table 1

# Provisions of the Road Safety Act 1986 and regulations under that Act that do not apply to participants in the Event

# **Road Safety Act 1986**

ALL

# **Road Safety Road Rules 2017**

All except Rule 304 (direction by a Police Officer or Authorised person)

# Road Safety (Vehicles) Regulations 2009

ALL

## Table 2

Column 1	Column 2		
Highway	Date and time		
Ritchie Boulevard, Geelong	Saturday 27 March 2021 between 6.30 am and 10 am		
Ritchie Boulevard, Geelong Bellerine Street between Eastern Beach Road and Brougham Street, Geelong Upper Eastern Beach Road between Bellerine Street and Garden Street, Geelong Podbury Crescent between Garden Street and Eastern Park Circuit, Geelong Eastern Park Circuit between Podbury Crescent to Holt Road, Geelong Holt Road between Eastern Park Circuit and	Sunday 28 March 2021 between 5 am and 6 pm		
Ryrie Street, Geelong Geelong–Portarlington Road (Ryrie Street) between Garden Street, Geelong, and Curlewis Golf Club Entrance, Curlewis (east bound lanes only) Point Henry Road between Geelong– Portarlington Road and gravel section of			
Point Henry Road, Moolap  Eastern Beach Road between Gheringhap Street and Bellarine Street, Geelong			
The Esplanade between Bell Parade and Western Beach Road, Geelong			
Western Beach Road between The Esplanade and Eastern Beach Road, Geelong			
Western Foreshore Road, Geelong			

## Road Management Act 2004

## DELEGATION BY THE HEAD, TRANSPORT FOR VICTORIA

Under section 118(2) of the Road Management Act 2004, the Head, Transport for Victoria delegates to City of Greater Geelong, in its capacity as a road authority, its powers under section 119A and Clause 5 of Schedule 4 of that Act in respect of the roads listed below, to facilitate the conduct of the Ironman Geelong 70.3 Triathlon.

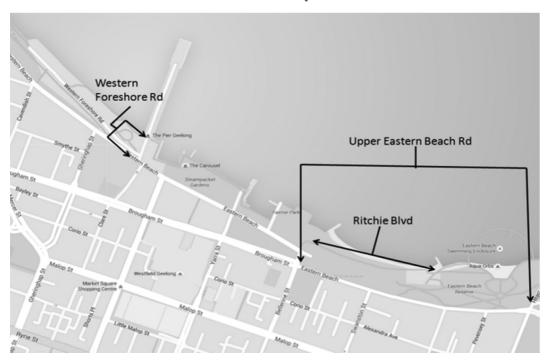
In exercising these powers, City of Greater Geelong must ensure that appropriate signage is in place to provide adequate warning to motorists of tow-away zones. A failure to provide such signage does not invalidate this instrument.

This instrument takes effect at 12.01 am on Sunday 28 March 2021 and expires at 11.59 pm on Sunday 28 March 2021.

- Ritchie Boulevard, Geelong
- Bellerine Street between Eastern Beach Road and Brougham Street, Geelong
- Upper Eastern Beach Road between Garden Street and Bellerine Street, Geelong
- Western Foreshore Road between Western Beach Road and Cunningham Pier, Geelong Dated 22 February 2021

VANESSA SCHERNICKAU Director – Barwon South West Department of Transport

## Plan of Tow-Away Area



Department of Transport

## 514 G 10

## Road Management Act 2004

# DESIGNATION OF TOW AWAY AREA UNDER SCHEDULE 4 CLAUSE 5 FOR IRONMAN 70.3 GEELONG IN CITY OF GREATER GEELONG

Clause 5 of Schedule 4 to the **Road Management Act 2004** provides that a State road authority may move, keep or impound any vehicle that is unlawfully parked or left standing in an area designated by the Minister, (referred to in this instrument as a 'tow-away area'), and may charge the owner of the vehicle a reasonable fee.

For the purposes of that provision, I, Vanessa Schernickau, Director, Barwon South West at the Department of Transport and delegate of the Minister for Roads, designate the locations specified and shown on the attached plan, to be a tow-away area to facilitate the Ironman 70.3 Geelong event, to be held in and around City of Greater Geelong.

This instrument takes effect at 12.01 am on Sunday 28 March 2021 and expires at 11.59 pm on Sunday 28 March 2021.

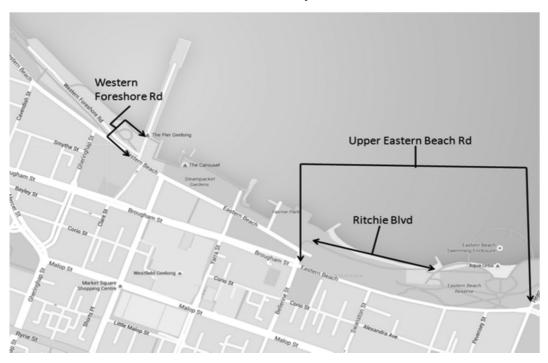
- Ritchie Boulevard, Geelong
- Bellerine Street between Eastern Beach Road and Brougham Street, Geelong
- Upper Eastern Beach Road between Garden Street and Bellerine Street, Geelong
- Western Foreshore Road between Western Beach Road and Cunningham Pier, Geelong

Dated 22 February 2021

VANESSA SCHERNICKAU

Director – Barwon South West

## Plan of Tow-Away Area



## Safety on Public Land Act 2004

## DECLARATION OF PUBLIC SAFETY ZONES

I, Geoff Conway, Deputy Chief Fire Officer – Gippsland, as delegate of the Secretary to the Department of Environment, Land, Water and Planning, make the following declaration of public safety zones under section 4(1) of the **Safety on Public Land Act 2004**.

## 1. Definitions

In this declaration:

- (a) 'the Act' means the **Safety on Public Land Act 2004**;
- (b) 'the declared public safety zone' means the area declared under Clause 2 of this declaration;
- (c) 'the Schedule' means the Schedule to this declaration;

# 2. Declaration of Public Safety Zones

- (a) The areas of State forest contained within the location coordinates in the Schedule are declared to be public safety zones.
- (b) The extent of the public safety zones are described by the minimum planimetric extent using a North South orientated rectangle that encloses the area bound by:
  - **a**. the south-west limit described by the first two metric coordinates (Easting and Northing); and
  - **b.** the north-east limit described by the next two metric coordinates (Easting and Northing).
- (c) The public safety zones are limited to all areas that contain State forest within an area identified by the coordinates in the Schedule.
- (d) The coordinates in Schedule 1 are provided in Map Grid of Australia (MGA) Universal Transverse Mercator (UTM) Zone number 55. These use the Geodetic Reference System 1980 (GRS80) spheroid.

## 3. Purpose for which the area has been declared

The purpose for which the declared public safety zones have been declared is for the maintenance of public safety in relation to planned burn operations. These operations include all planned burn preparation, ignition, patrol and rehabilitation works associated within the planned burn area and access tracks.

## 4. Period of the declaration

The period for which the declared public safety zones are declared is the period commencing from 11 March 2021 and ending on 31 May 2021 inclusive.

## 5. Activities prohibited

The activities that are prohibited in the declared public safety zones are:

- knowingly entering a declared public safety zone during a period when access is prohibited; and
- (b) knowingly remaining in or being present in a declared public safety zone during a period when access is prohibited.

## 6. Periods when access is prohibited

Access is prohibited to the declared public safety zone throughout the period of the declaration.

## 7. Exempt persons or classes of person

Pursuant to section 5(2) of the Act, the following persons or classes of person are exempt from the operation of this declaration:

(a) Employees, agents and contractors of the Department of Environment, Land, Water and Planning engaged in carrying out their functions.

- (b) Employees, agents, volunteers and contractors of the Country Fire Authority engaged in carrying out their functions.
- (c) Employees, agents and contractors of the Metropolitan Fire and Emergency Services Board, Ambulance Victoria, WorkSafe Victoria and Environment Protection Authority Victoria engaged in carrying out their functions.
- (d) Members of the police force of Victoria engaged in carrying out their functions.
- (e) Employees, agents and contractors of the Local Government Areas engaged in carrying out their functions.
- (f) Employees, agents and contractors of the Department of Human Services engaged in carrying out their functions.
- (g) Employees, agents, volunteers and contractors of an Emergency Management Services engaged by the Department of Environment, Land, Water and Planning or the Country Fire Authority to carry out an emergency management functions.
- (h) Employees, agents, volunteers and contractors of Networked Emergency Organisation partners engaged by the Department of Environment, Land, Water and Planning or the Country Fire Authority to carry out their functions.
- Employees, agents and contractors of Water Authorities engaged in carrying out their functions.
- (j) Members of the public using State forest roads as the most practical access to and from private properties surrounding State forest.
- (k) Employees, agents and contractors engaged in accessing and carrying out functions within a prescribed mine, as defined by regulation 5.3.3 of the Occupational Health and Safety Regulations 2007, where both an approved work plan, as defined by section 40 of the **Mineral Resources (Sustainable Development) Act 1990**, and an Emergency plan, prepared in accordance with regulation 5.3.34 of the Occupational Health and Safety Regulations 2007, are in place which address the risk of bushfires.

Dated 4 March 2021

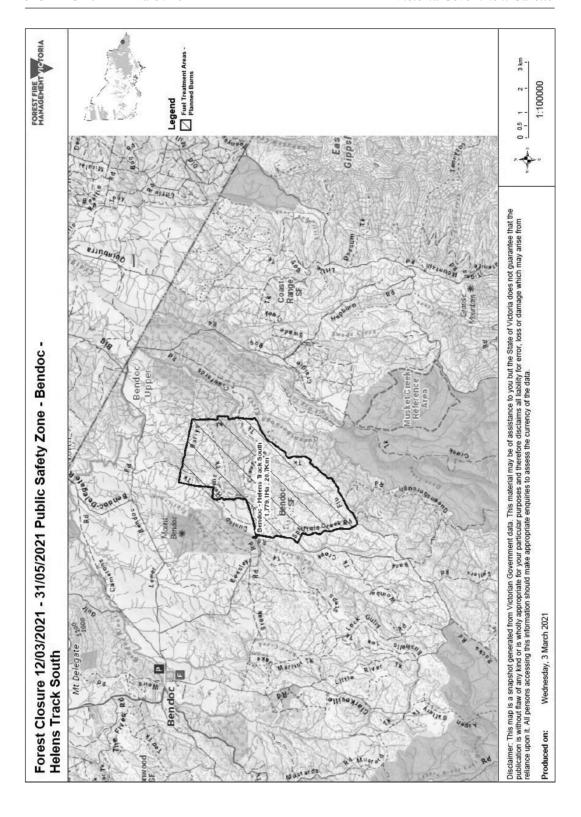
GEOFF CONWAY
Deputy Chief Fire Officer, Gippsland
as delegate of the Secretary of the Department of
Environment, Land, Water and Planning

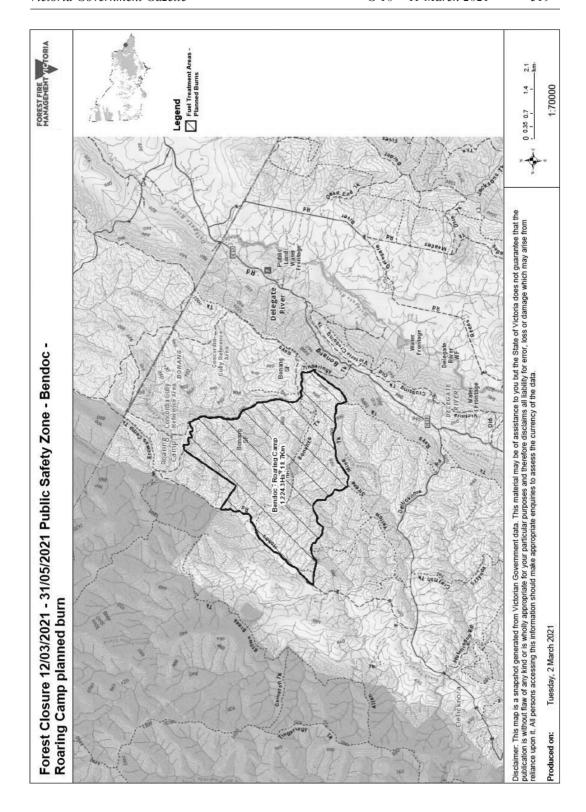
#### Notes:

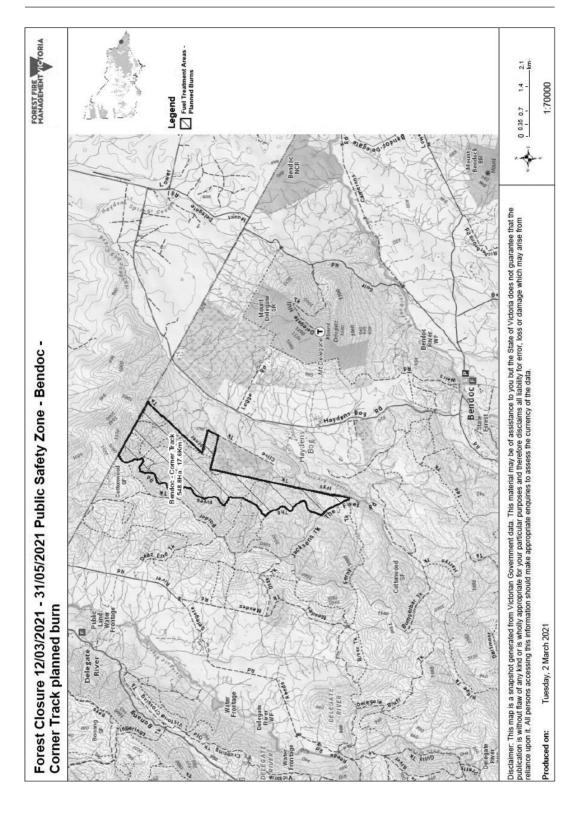
- 1. Maps showing the public safety zones are held at the Department of Environment, Land, Water and Planning (DELWP) Regional office at Traralgon and at 8 Nicholson Street, East Melbourne, Victoria 3002 (by appointment with Regional Fuel Management Coordinator, telephone 136 186). Maps are also available on the following website: https://www.ffm.vic.gov.au/permits-and-regulations/closures-of-parks-and-forests
- In addition to the above persons or classes of person exempted under section 5(2), section 9 of the Safety on Public Land Act 2004 provides that a public safety zone declaration does not apply to the following:
  - the Secretary;
  - an authorised officer;
  - a utility engaged in the carrying out of its functions in a State forest;
  - a transport authority engaged in the carrying out of its functions in a State forest;
  - a person or class of person authorised under section 10 of the Safety on Public Land Act 2004 to be in the public safety zone.

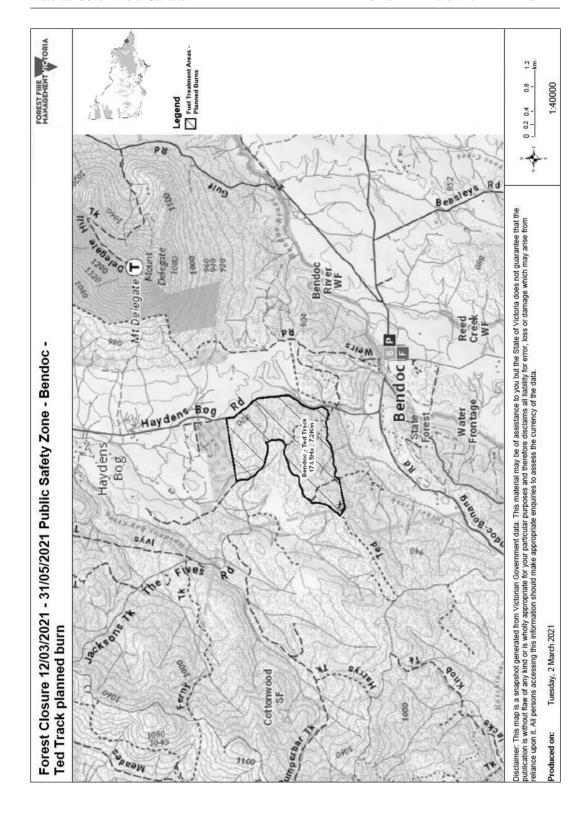
# **Schedule: Public Safety Zones**

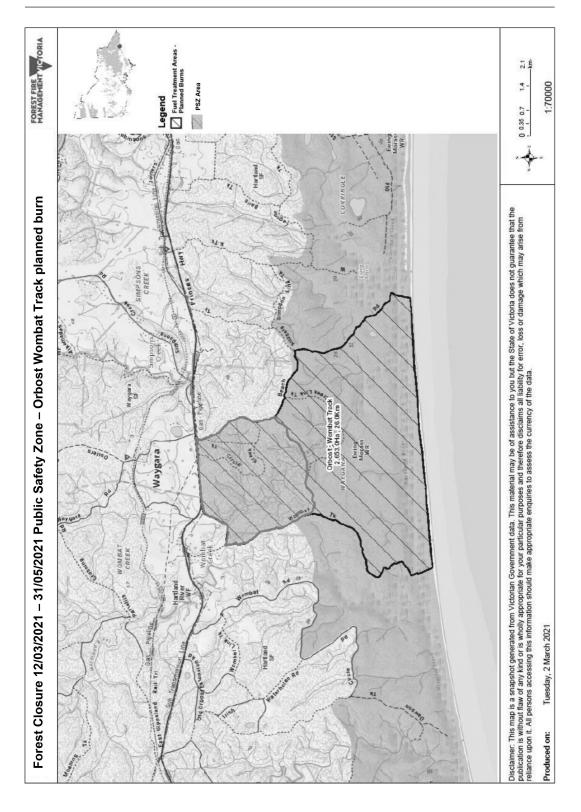
Extent of Public Safety Zones						MGA	
State Forest, Forest Park or Reserve	Planned Burn Name	Planned Burn Number	South-west limit Easting Northing		North-east limit Easting Northing		Zone
Bendoc State Forest	Bendoc – Helens Track South	GP-SNO- BOC-0037	672726	5882299	677207	5886336	Zone 55
Bonang State Forest	Bendoc – Roaring Camp	GP-SNO- BOC-0031	652205	5895814	656410	5899098	Zone 55
Cottonwood State Forest	Bendoc – Corner Track	GP-SNO- BOC-0040	663781	5890890	666588	5895540	Zone 55
Cottonwood State Forest	Bendoc – Ted Track	GP-SNO- BOC-0035	664938	5887849	666354	5889594	Zone 55
Hartland State Forest	Orbost – Wombat Track	GP-SNO- ORB-0059	614492	5817568	616394	5820611	Zone 55
Mount Alfred State Forest	Flaggy Creek  – Watts Creek Track	GP-TBO- BAI-0001	538426	5823686	541635	5824986	Zone 55
Mount Raymond State Forest	Cabbage Tree  – Palm Track	GP-SNO- ORB-0125	645414	5822121	649406	5825161	Zone 55
and Bemm State Forest			650187	5821968	652685	5824349	Zone 55
State Forest adjacent to township – Marlo	Marlo – Bushland Reserve East and William Hunter Flora Reserve	GP-SNO- ORB-0007	636291	5815721	637015	5816137	Zone 55

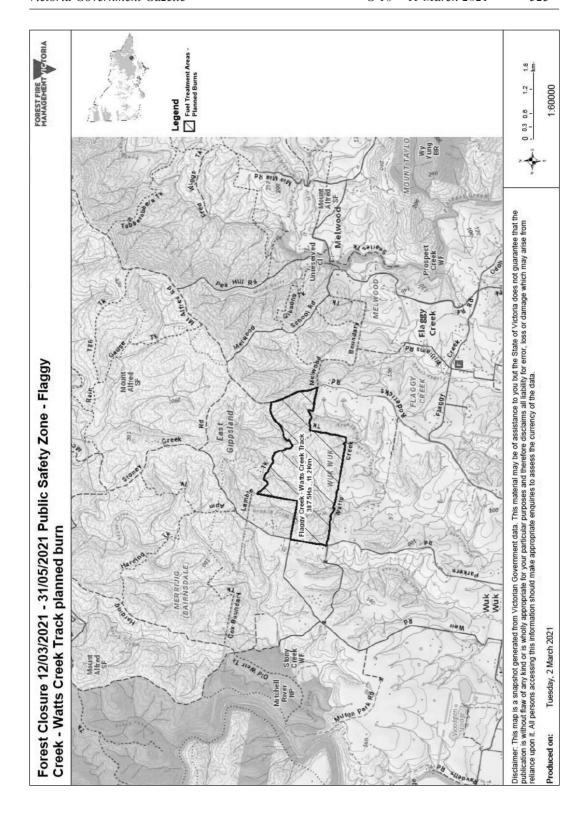


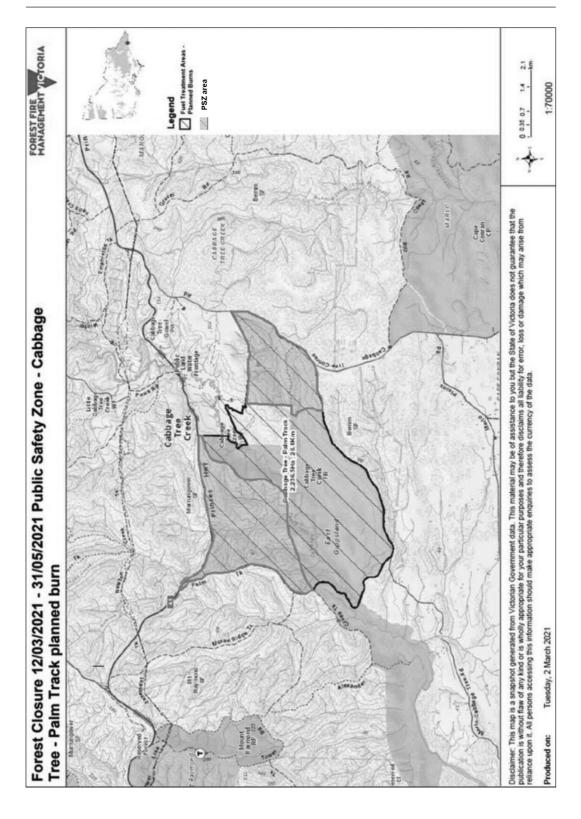


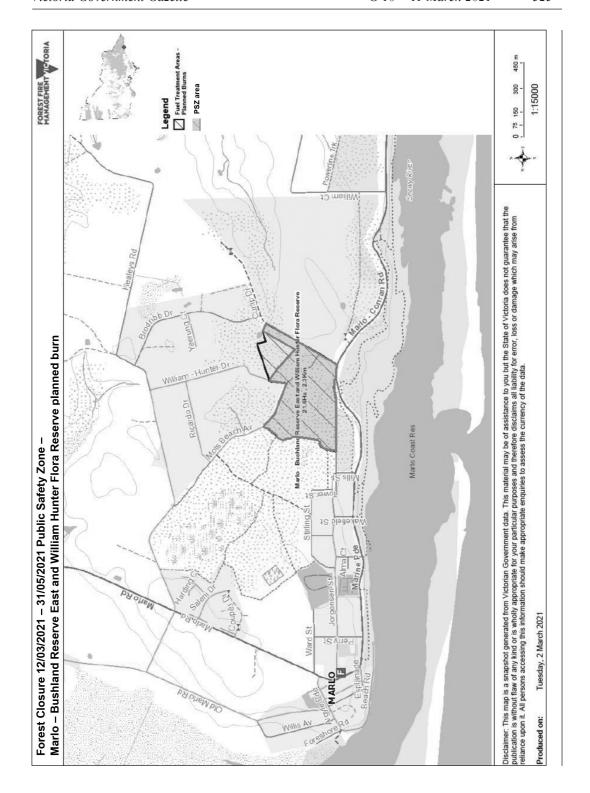












G 10



# Water Act 1989

# NOTICE OF DECLARATION OF SERVICED PROPERTIES DECLARATION NO. 815

Central Highlands Water declares the properties as described below to be serviced properties for the purpose of the **Water Act 1989** on and from Thursday 6 May 2021.

PROPERTY	TOWN	TYPE
C/A 10 Sec 57	Clunes	water
C/A 3D Sec 18	Haddon	water
LP 218818 Lot 4	Bowenvale	water
LP114396 Lot 2	Buninyong	water/sewer
PC376942J	Linton	water
PS804708W Lot 1 and 2	Maryborough	water/sewer
PS835153S Lot 1 and 2	Snake Valley	water
TP123328Q Lot 1	Invermay Park	water
TP148908 Lot 1	Maryborough	water/sewer

For more information contact Central Highlands Water on 1800 061 514.

# Water Act 1989

# SOUTH EAST WATER - DECLARATION OF SERVICED PROPERTIES

Pursuant to section 144 of the **Water Act 1989**, South East Water declares the following land to be serviced property for the listed services on or from the Declaration Date/s listed below.

Development/ Address	Stage/s	Suburb	Service	Subdivision No.	Declaration Date
Arcadia Estate	22	Officer	Recycled, Potable Water and Sewerage	PS817609B	14/12/2020
Kaduna Park Estate, Cardinia Road	10	Officer South	Recycled, Potable Water and Sewerage	PS823284T	09/12/2020
Aspen on Clyde	5	Clyde North	Recycled, Potable Water and Sewerage	PS806764A	08/12/2020
39–41 Huon Park Road	3	Cranbourne North	Potable Water and Sewerage	PS819387G	09/12/2020
Aquarevo Estate	9	Lyndhurst	Recycled, Potable Water and Sewerage	PS825827U	15/12/2020
Alarah East Estate	3	Cranbourne West	Recycled, Potable Water and Sewerage	PS724509X	04/12/2020
175–177 Pound Road	_	Hampton Park	Sewerage	PS828400S	22/12/2020
New Bloom Estate	5	Clyde North	Recycled, Potable Water and Sewerage	PS809758D	22/12/2020

Brompton Lodge Estate	S16	Cranbourne South	Recycled, Potable Water and Sewerage	PS728916M	17/12/2020
Alira Estate	4MD2 and 4M3	Berwick	Potable Water and Sewerage	PS828406E	23/12/2020
Lot 4 102–106 Ahern Road	_	Pakenham	Sewerage	PS815861B	11/01/2021
Mt Pleasant Estate	4A	Pakenham	Recycled, Potable Water and Sewerage	PS816231G	27/01/2021
Meridian Estate	10	Clyde North	Recycled, Potable Water and Sewerage	PS804347D	21/01/2021
Eliston Estate	27	Clyde	Recycled, Potable Water and Sewerage	PS823212V	27/01/2021
Lilium Estate	10	Clyde	Recycled, Potable Water and Sewerage	PS823203W	28/01/2021
32S Hummingbird Drive	1	Botanic Ridge	Recycled, Potable Water and Sewerage	PS837880X	21/01/2021
Circa 1886 Estate	9A	Clyde North	Recycled, Potable Water and Sewerage	PS836054P	11/01/2021
Langley Park Estate	6	Lang Lang	Potable Water and Sewerage	PS814435A	09/02/2021
Arcadia Estate	18	Officer	Recycled, Potable Water and Sewerage	PS817602R	18/02/2021
Southeast Business Park	1B	Pakenham	Potable Water and Sewerage	PS827498B	02/02/2021
Aspen on Clyde	6	Clyde North	Recycled, Potable Water and Sewerage	PS806765X	04/02/2021
Summerhill Estate	7	Botanic Ridge	Recycled, Potable Water and Sewerage	PS822762N	18/02/2021
St Germain Estate	20	Clyde North	Recycled, Potable Water and Sewerage	PS823189M	25/02/2021
Pavilion Estate	10	Cranbourne	Recycled, Potable Water and Sewerage	PS821914W	05/02/2021
533–551 Frankston Dandenong Road	_	Dandenong South	Potable Water and Sewerage	PS720446S	09/02/2021
Lot 2–11 Oaks Court	_	Lysterfield	Sewerage	PS743820Q	15/02/2021
3 Carpenters Lane North	2	Hastings	Potable Water	PS801681G	09/02/2021
66 Seaview Avenue	_	Safety Beach	Sewerage	_	16/02/2021
Edgebrook Estate	15	Clyde North	Recycled, Potable Water and Sewerage	PS821905X	01/02/2021
Edgebrook Estate	15A	Clyde	Recycled, Potable Water and Sewerage	PS821939E	01/02/2021
Circa 1886 Estate	9B	Clyde North	Recycled, Potable Water and Sewerage	PS836055M	02/02/2021

### Water Act 1989

### WANNON WATER

# Multiple Services

Declaration of Properties Provided with Water or Sewerage Services

Notice is hereby given pursuant to section 144 of the **Water Act 1989** that each property listed below has been declared a Serviced Property. The services available, locality and date from which the service was made available is shown under the relevant heading for the listed property.

### Water and Sewer Services

Lots 1 and 2 PS 836554S

Port Fairy

03 February 2021

Lot PC 374519U

Portland

03 February 2021

Lots 18-24, Lots 36-41, Lots 50-59,

PS 641529C

Koroit

09 February 2021

Lots 1, 2 and 3 PS 842669P

Warrnambool

12 February 2021

Lots 1-7 PS 822550E

Port Campbell

15 February 2021

Lot 31 PS 628610V

Portland

24 February 2021

Lots 1 and 2 PS 829971Q

Hamilton

26 February 2021

ANDREW JEFFERS Managing Director

### Water Act 1989

# RESTRUCTURE OF CITY WEST WATER CORPORATION AND WESTERN REGION WATER CORPORATION DETERMINATION 2021

I, Richard Wynne, Acting Minister for Water, as Minister administering the Water Act 1989, make the following determination:

### 1. Citation

This determination is called the Restructure of City West Water Corporation and Western Region Water Corporation Determination 2021.

## 2. Purpose

The purpose of this determination is to:

- (a) appoint City West Water Corporation to take over the whole of the functions, powers and duties of Western Region Water Corporation under the **Water Act 1989**; and
- (b) provide for matters consequential to the take over of Western Region Water Corporation's functions, powers and duties by City West Water Corporation.

# 3. Authorising provision

This determination is made under section 87(1) of the Water Act 1989.

### 4. Commencement

This determination comes into operation on 1 July 2021.

# 5. Preliminary

Prior to making this determination, I have:

- (a) as provided for under section 87(1) of the **Water Act 1989**, obtained the approval of the Treasurer; and
- (b) as provided for under section 87(2)(a) of the **Water Act 1989**, reached agreement with City West Water Corporation and Western Region Water Corporation as to the terms and conditions of this determination.

# 6. Appointment of City West Water Corporation

I appoint City West Water Corporation to take over the whole of the functions, powers and duties of Western Region Water Corporation under the **Water Act 1989**.

### 7. Transfer of assets

For the purpose of Schedule 2, Item 3 of the **Water Act 1989**, all rights, property and assets of Western Region Water Corporation are vested in City West Water Corporation.

### 8. Transfer of Officers

For the purpose of Schedule 2, Item 4 of the **Water Act 1989**, the following are specified officers of Western Region Water Corporation:

- (a) The Managing Director of Western Region Water Corporation; and
- (b) All persons holding any other office or in any other class of officer of Western Region Water Corporation, other than member of the board of directors of Western Region Water Corporation.

Dated 28 February 2021

Signed by: HON. RICHARD WYNNE MP Acting Minister for Water

### Water Act 1989

# ABOLITION OF WESTERN REGION WATER CORPORATION DETERMINATION 2021

I, Richard Wynne, Acting Minister for Water, as Minister administering the **Water Act 1989**, make the following determination:

### 1. Citation

This determination is called the Abolition of Western Region Water Corporation Determination 2021.

## 2. Purpose

As provided for under section 87(1) of the **Water Act 1989**, I have made a determination to appoint City West Water Corporation to take over the whole of Western Region Water Corporation's functions, powers and duties under the **Water Act 1989** (which is called the Restructure of City West Water Corporation and Western Region Water Corporation Determination 2021).

As Western Region Water Corporation no longer has any functions to perform under the Water Act 1989, the purpose of this determination is to abolish Western Region Water Corporation.

# 3. Authorising provision

This determination is made under section 88(1) of the Water Act 1989.

### 4. Commencement

This determination comes into operation on 1 July 2021, immediately after the commencement of the Restructure of City West Water Corporation and Western Region Water Corporation Determination 2021.

[Note: The Restructure of City West Water Corporation and Western Region Water Corporation Determination 2021 commences operation on 1 July 2021. Pursuant to section 24 of the **Interpretation of Legislation Act 1984** that determination will come into operation at the beginning of that day.]

# 5. Preliminary

Prior to this determination coming into operation:

- (a) as provided for under section 88(1) of the **Water Act 1989**, I have obtained the approval of the Treasurer; and
- (b) as provided for under section 88(2)(b) of the **Water Act 1989**, Western Region Water Corporation ceased to have any functions to perform.

### 6. Determination

I abolish Western Region Water Corporation.

Dated 28 February 2021

Signed by: HON. RICHARD WYNNE MP Acting Minister for Water

# Planning and Environment Act 1987

### VICTORIA PLANNING PROVISIONS

Notice of Approval of Amendment Amendment VC195

The Minister for Planning has approved Amendment VC195 to the Victoria Planning Provisions (VPP) and all planning schemes in Victoria.

The Amendment comes into operation on the date this notice is published in the Government Gazette.

The Amendment changes the VPP and all planning schemes in Victoria by: modifying the particular provision at Clause 52.32 (wind energy facilities) to streamline the application process for minor changes to approved wind energy facilities, clarify consent requirements and simplify review and panel exemptions.

The Amendment is available for public inspection on the Department of Environment, Land, Water and Planning (DELWP) website, www.planning.vic.gov.au/public-inspection

PHILLIP BURN
Director
Planning Systems
Department of Environment, Land, Water and Planning

# ORDERS IN COUNCIL

# Crown Land (Reserves) Act 1978

### NOTICE OF INTENTION TO REVOKE TEMPORARY RESERVATION

Order in Council

The Governor in Council under section 10 of the **Crown Land (Reserves) Act 1978** gives notice of intention to revoke the following temporary reservation:

NEPEAN – The temporary reservation by Order in Council of 27 June, 1995 of an area of 3750 square metres, more or less, of land in the Parish of Nepean as a site for public purposes, (formerly described as Crown Allotment 77F, Parish of Nepean) so far only as the portion containing 592 square metres being Crown Allotment 2053, Parish of Nepean as shown on Original Plan No. OP124672 lodged in the Central Plan Office.

File ref: 1203450 [Rs 37090]

This Order comes into effect on the date it is published in the Government Gazette.

Dated 10 March 2021 Responsible Minister:

HON LILY D'AMBROSIO MP

Minister for Energy, Environment and Climate Change

CLAIRE CHISHOLM Clerk of the Executive Council

# Crown Land (Reserves) Act 1978

### REVOCATION OF TEMPORARY RESERVATION

Order in Council

The Governor in Council under section 10 of the **Crown Land (Reserves) Act 1978** revokes the following temporary reservation:

YELLINGBO – The temporary reservation by Order in Council of 6 February, 1929 in two separate portions, of a combined area of 7335 square metres of land in the Township of Yellingbo, Parish of Woori Yallock as a site for a State School (described in the Order as Crown Allotments 1, 4, 5 and 6, Township of Yellingbo, Parish of Woori Yallock), revoked as to part by Order in Council of 23 February, 1982 so far as the balance remaining.

File ref: 1202500

This Order comes into effect on the date it is published in the Government Gazette.

Dated 10 March 2021

Responsible Minister:

HON LILY D'AMBROSIO MP

Minister for Energy, Environment and Climate Change

CLAIRE CHISHOLM Clerk of the Executive Council

533

### Crown Land (Reserves) Act 1978

## TEMPORARY RESERVATION OF CROWN LANDS

#### Order in Council

The Governor in Council under section 4(1) of the Crown Land (Reserves) Act 1978 temporarily reserves the following Crown lands which are required for the purposes mentioned: –

### MUNICIPAL DISTRICT OF THE INDIGO SHIRE COUNCIL

CHILTERN - Public purposes; being Crown Allotments 2030 (area 635 square metres) and 2031 (area 3284 square metres), Township of Chiltern, Parish of Chiltern as shown on Original Plan No. OP124296 lodged in the Central Plan Office.

File ref: 3000396

### MUNICIPAL DISTRICT OF THE GREATER SHEPPARTON CITY COUNCIL

SHEPPARTON – Public purposes; area 437 square metres being Crown Allotment 4B, Section E, Township of Shepparton, Parish of Shepparton as shown on Original Plan No. OP119896-A lodged in the Central Plan Office.

File ref: 0802458

### MUNICIPAL DISTRICT OF THE PORT PHILLIP CITY COUNCIL

SOUTH MELBOURNE - Public Recreation; area 4276 square metres, being Crown Allotment 2387, City of South Melbourne, Parish of Melbourne South as shown on Original Plan No. OP124982 lodged in the Central Plan Office.

File ref: 2024166

This Order comes into effect on the date it is published in the Government Gazette.

Dated 10 March 2021

Responsible Minister:

HON LILY D'AMBROSIO MP

Minister for Energy, Environment and Climate Change

CLAIRE CHISHOLM Clerk of the Executive Council

### Crown Land (Reserves) Act 1978

# DISSOLUTION OF INCORPORATED COMMITTEE OF MANAGEMENT

Order in Council

The Governor in Council, under section 14A(7) of the Crown Land (Reserves) Act 1978, dissolves the Hard Hill Board of Management Incorporated, constituted by Order in Council of 9 December, 2003 and published in the Government Gazette on 11 December, 2003 page – 3175.

File ref: 0606738 [Rs 10658]

This Order comes into effect on the date it is published in the Government Gazette.

Dated 10 March 2021

Responsible Minister:

HON LILY D'AMBROSIO MP

Minister for Energy, Environment and Climate Change

CLAIRE CHISHOLM Clerk of the Executive Council

### Land Act 1958

### CLOSURE OF UNUSED ROADS

### Order in Council

The Governor in Council under section 349 of the **Land Act 1958** and with the concurrence in writing of the municipality in which the roads are situated and the owners' of the land adjoining the roads closes the following unused roads:

### MUNICIPAL DISTRICT OF THE SOUTH GIPPSLAND SHIRE COUNCIL

ALLAMBEE EAST—The portions of road in the Parish of Allambee East being Crown Allotments 2060 (area 7309 square metres) and 2062 (area 1114 square metres) as shown on Original Plan No. OP125150 and Crown Allotments 2063 (area 472 square metres) and 2064 (area 692 square metres) as shown on Original Plan No. OP125187; both plans lodged in the Central Plan Office.

File ref: 1509254

This Order comes into effect on the date it is published in the Government Gazette.

Dated 10 March 2021

Responsible Minister:

HON LILY D'AMBROSIO MP

Minister for Energy, Environment and Climate Change

CLAIRE CHISHOLM Clerk of the Executive Council

# PRICING FOR SPECIAL GAZETTE, PERIODICAL GAZETTE AND VICTORIAN LEGISLATION

Retail price varies according to the number of pages in each Victoria Government Special Gazette, Victoria Government Periodical Gazette and Victorian legislation. The table below sets out the prices that apply.

Price Code	No. of Pages (Including cover and blank pages)	Price*
A	1–16	\$4.22
В	17–32	\$6.33
С	33–48	\$8.65
D	49–96	\$13.61
Е	97–144	\$17.51
F	145–192	\$20.78
G	193–240	\$23.95
Н	241–288	\$25.43
I	289–352	\$28.70
J	353–416	\$33.44
K	417–480	\$38.19
L	481–544	\$44.52
M	545–608	\$50.90
N	609–672	\$56.28
О	673–736	\$63.62
P	737–800	\$70.10
#Q	821–886	\$76.22
#R	887–950	\$81.29
#S	951–1016	\$86.83
#T	1017–1080	\$92.21
#U	1081–1146	\$97.75
#V	1147–1210	\$103.50
#W	1211–1276	\$108.88
#X	1277–1340	\$114.78
#Y	1341–1406	\$119.95

Price	No. of Pages (Including cover	D
Code	and blank pages)	Price*
#Z	1407–1470	\$125.60
#ZA	1471–1536	\$131.56
#ZB	1537–1610	\$136.57
#ZC	1611–1666	\$142.32
#ZD	1667–1730	\$147.70
#ZE	1731–1796	\$153.66
#ZF	1797–1860	\$159.20
#ZG	1861–1926	\$164.42
#ZH	1927–1990	\$170.38
#ZI	1991–2056	\$175.76

<sup>\*</sup> All prices include GST # Printed as two volumes

# ive

The *Victoria Government Gazette* is published by IVE Group Limited with the authority of the Government Printer for the State of Victoria

# © State of Victoria 2021

This publication is copyright. No part may be reproduced by any process except in accordance with the provisions of the Copyright Act.

Address all enquiries to the Government Printer for the State of Victoria Level 2, 1 Macarthur Street Melbourne 3002 Victoria Australia

How To Order			
	Retail & Mail Sales	Victoria Government Gazette Ground Floor, Building 8, 658 Church Street, Richmond 3121	
	Telephone email	DX 106 Melbourne (03) 8523 4601 gazette@ivegroup.com.au	