

Victoria Government Gazette

By Authority of Victorian Government Printer

No. G 34 Thursday 26 August 2021

www.gazette.vic.gov.au

GENERAL

TABLE OF PROVISIONS								
Private Advertisements		Spencer Law Partners	1812					
Estates of Deceased Persons		Suzanne Lyttleton Lawyers	1812					
Aitken Partners	1808	Taits Legal	1812					
Aughtersons	1808	WPC Lawyers	1813					
Bayside Solicitors	1808	Government and Outer Budget Sector						
Brendan Holland & Michael Cahir	1808	Agencies Notices	1814					
Cogent Legal	1809	Obtainables	1854					
Devenish	1809							
Ellinghaus Weill	1809							
Featherbys Lawyers	1809							
Hunt & Hunt	1809							
Hunt, McCullough, Kollias & Co.	1810							
Johnstone & Reimer Lawyers	1810							
Kingston Lawyers Pty Ltd	1810							
Lorraine Jones & Associates	1810							
McCarthy Partners Pty	1810							
McNab McNab & Starke	1810							
Macpherson Kelley Pty Ltd	1811							
Mahons with Yuncken & Yuncken	1811							
Maurice Blackburn Lawyers	1811							
Mills Oakley	1811							
O'Halloran Davis	1811							
Pearce Webster Dugdales	1811							
Perpetuity Legal	1812							

Advertisers Please Note As from 26 August 2021 The last Special Gazette was No. 461 dated 25 August 2021. The last Periodical Gazette was No. 1 dated 9 June 2021.

How To Submit Copy

- See our webpage www.gazette.vic.gov.au
- or contact our office on 8523 4601 between 8.30 am and 5.30 pm Monday to Friday

2021 AFL GRAND FINAL PUBLIC HOLIDAY Grand Final Friday

The Friday before the Australian Football League (AFL) Grand Final was declared a public holiday and published in Special Gazette S229 dated 19 August 2015. The 2021 public holiday will fall on Friday 24 September 2021.

Please Note: this office will be closed on Friday 24 September 2021.

The Victoria Government Gazette (General) for GRAND FINAL FRIDAY week (G39/21) will be published on **Thursday 30 September 2021**.

Copy Deadlines:

Private Advertisements Government and Outer Budget Sector Agencies Notices 9.30 am on Monday 27 September 2021

9.30 am on Tuesday 28 September 2021

Office Hours:

The Victoria Government Gazette Office is open normal office hours during that week, i.e. 8.30 am to 5.30 pm **Monday** to **Thursday**, excluding the public holiday.

Where urgent gazettal is required after hours, arrangements should be made with the Government Gazette Officer on 0419 327 321.

KIM BURNESS Government Gazette Officer

PRIVATE ADVERTISEMENTS

Creditors, next-of-kin and others having claims in respect of the estate of YUN WEI SU, deceased, late of B-9-10 Prisma Perdana Condon, Taman Midah, Kuala Lumpur, Malaysia, senior business analyst, who died on 1 January 2021, are requested to send particulars of their claims to the executors, Jacqueline Shiaomien Fan and Yee Li Chan, care of the undersigned solicitors, by 29 October 2021, after which date they will convey or distribute the assets, having regard only to the claims of which they then have notice.

AITKEN PARTNERS, solicitors, Level 28, 140 William Street, Melbourne 3000.

ANNE CHRISTINE FAIRWEATHER, late of 7 Finlayson Street, Ringwood East, Victoria 3135.

Creditors, next-of-kin and others having claims in respect of the estate of the deceased, who died on 12 April 2021, are required by the personal representatives, Simon Colin Jacobs, Nathan Anthony Jacobs and Katrina Olivia Lee Jacobs, to send particulars to them, care of the undermentioned solicitors, by 25 October 2021, after which date the personal representatives may convey or distribute the assets, having regard only to the claims of which they then have notice.

AUGHTERSONS,

267 Maroondah Highway, Ringwood 3134.

PAULA HEYMA, late of Unit 11, 25 Auburn Grove, Hawthorn East, Victoria, biochemist.

Creditors, next-of-kin and all others having claims in respect of the deceased, who died on 26 November 2020, are required by the executor, William Edward Heyma, to send particulars of such claims to him, in care of the undermentioned solicitors, within two months from the date of publication of this notice, after which date he will distribute the assets, having regard only to the claims of which he has notice.

BAYSIDE SOLICITORS, 36 Dandenong Road West, Frankston 3199. Ph: 03 9781 4822. JEANNINE OLIVE MICKLE, late of Unit 2, 41 Gladesville Boulevard, Patterson Lakes, Victoria, housekeeper.

Creditors, next-of-kin and all others having claims in respect of the deceased, who died on 23 March 2021, are required by the administrators, John George Mickle and Kaye Violet Taylor, to send particulars of such claims to them, in care of the undermentioned solicitors, within two months from the date of publication of this notice, after which date they will distribute the assets, having regard only to the claims of which they have notice.

BAYSIDE SOLICITORS, 36 Dandenong Road West, Frankston 3199. Ph: 03 9781 4822.

ERIC WILLIAM WILLIAMS, late of 8 Sassafras Drive, Frankston, Victoria, emergency response officer.

Creditors, next-of-kin and all others having claims in respect of the deceased, who died on 17 June 2021, are required by the executor, Patricia Ann Patience, to send particulars of such claims to her, in care of the undermentioned solicitors, within two months from the date of publication of this notice, after which date she will distribute the assets, having regard only to the claims of which she has notice.

BAYSIDE SOLICITORS,

36 Dandenong Road West, Frankston 3199. Ph: (03) 9781 4822.

Re: Estate of ARTUR UDO BEYER, late of 25 Keys Road, Keysborough, Victoria, deceased.

Creditors, next-of-kin or others having claims in respect of the estate of the deceased, who died on 19 November 2020, are required by the trustees, Anita Beyer and Paul Edgar Beyer, to send particulars of their claims to the trustees, care of the undermentioned legal practitioners, by a date not later than two months from the date of publication of this advertisement, after which date the trustees may convey or distribute the assets, having regard only to the claims of which they then have notice.

BRENDAN HOLLAND & MICHAEL CAHIR, legal practitioners,

130 Balcombe Road, Mentone 3194.

PATRICIA AILEEN DIGNAN, late of 60 Webster Street, Mortlake.

Creditors, next-of-kin and others having claims in respect of the estate of the deceased, who died 28 December 2018, are required by the personal representatives of the estate, Michael Dignan and Carmen Lynch, PO Box 254, Bowen, Queensland 4805, to send particulars to them by 30 October 2021, after which date the personal representatives may convey or distribute the assets, having regard only to the claims of which they then have notice.

HARRY WILLIAM HUTTON, late of Mercy Place Aged Care Templestowe, 16 Herlihys Road, Templestowe Lower, Victoria, retired, deceased.

Creditors, next-of-kin and others having claims in respect of the estate of the deceased, who died on 14 June 2021, are required by the executors, Melissa Ellen McGroarty and John Ewen Scott-Mackenzie, to send particulars of their claims to the undermentioned solicitors within 60 days from the date of publication of this notice, after which date the executors may convey or distribute the assets, having regard only to the claims of which the executors then have notice.

DEVENISH, lawyers, PO Box 4276, Ringwood, Victoria 3134.

VERNA EMILY ASHMAN, late of Japara Mirridong Aged Care Home, 92–100 McIvor Highway, Bendigo, Victoria, deceased.

Creditors, next-of-kin and others having claims in respect of the estate of the deceased, who died on 25 May 2020, are required by her executor, Sandra Ashman, to send particulars to her, care of the undermentioned solicitors, by 25 October 2021, after which date the personal representative may convey or distribute the assets, having regard only to the claims of which she then has notice.

ELLINGHAUS WEILL,

247 Park Street, South Melbourne, Victoria 3205, and of Level 1, 52 Mitchell Street, Bendigo, Victoria 3550.

ROBERT LEE MITCHELTREE, late of 1 Mugg Lane, North Melbourne, Victoria 3051, deceased.

Creditors, next-of-kin and others having claims in respect of the estate of the deceased, who died on 4 December 2017, are required by his executors to send particulars, care of their undermentioned solicitors, by 29 October 2021, after which date the executors may convey or distribute the assets having regard only to the claims of which they then have notice.

ELLINGHAUS WEILL,

247 Park Street, South Melbourne, Victoria 3205.

Re: JULIE FAYE IRWIN, deceased.

Creditors, next-of-kin and others having claims in respect of the estate of the deceased, who died on 6 February 2021, are required by the trustee, Ross Linton Irwin, care of Featherbys Lawyers, of 14 Ninth Avenue, Rosebud, Victoria, to send particulars to the trustee by 29 October 2021, after which date the trustee may convey or distribute the assets, having regard only to the claims of which the trustee has notice.

FEATHERBYS LAWYERS, solicitors, 14 Ninth Avenue, Rosebud 3939.

Trustee Act 1958

SECTION 33 NOTICE

Notice to Claimants

EDWARD PERCY OLDHAM, late of Mayflower Brighton, 7 Centre Road, Brighton East, Victoria, retired, deceased.

Creditors, next-of-kin and others having claims in respect of the estate of the deceased, who died on 29 June 2021, are required by Equity Trustees Wealth Services Limited, ACN 006 132 332, of Level 1, 575 Bourke Street, Melbourne, Victoria, the executor of the estate of the deceased, to send particulars of their claims by 26 October 2021, after which date the executor may convey or distribute the assets, having regard only to the claims of which it then has notice.

HUNT & HUNT, Level 5, 114 William Street, Melbourne, Victoria 3000. Ref:9638506. Re: IAN ROSS McDONALD, late of 15, 322 Orrong Road, Caulfield North, Victoria 3161, retired, deceased.

Creditors, next-of-kin and others having claims in respect of the estate of the deceased, who died on 31 August 2020, are required by the trustee, Olivia Josephine Watts, to send particulars to the undermentioned solicitors by 27 October 2021, after which date the trustee may convey or distribute the assets, having regard only to the claims of which the trustee has notice.

Erica Horsfield, trading as

HUNT, McCULLOUGH, KOLLIAS & CO., solicitors,

207 Main Street, PO Box 308, Mornington, Victoria 3931.

HAZEL ROSINA FAITH CHAPMAN, late of 30 Roseman Road, Chirnside Park, Victoria 3116.

Creditors, next-of-kin and others having claims in respect of the estate of the deceased, who died 16 April 2021, are required by the personal representatives, Della May West and Keely Amanda Kinneavy, to send particulars to them, care of the undermentioned solicitors, by 26 October 2021, after which date the personal representatives may convey or distribute the assets, having regard only to the claims of which they then have notice.

JOHNSTONE & REIMER LAWYERS, 2 Morecroft Place, Lilydale, Victoria 3140.

Re: MARY JOSEPHINE PETRICEVIC, late of 9B McRae Street, Seaford, Victoria, retired, deceased.

Creditors, next-of-kin and others having claims in the respect of the estate of deceased, who died on 27 June 2021, are required by the trustee, Eva Josephine Foster, to send particulars of their claim to the undermentioned firm by a date not later than two months from the date of publication hereof, after which date the trustee will convey or distribute assets, having regard only to the claims of which she then has notice.

KINGSTON LAWYERS PTY LTD,

barristers and solicitors,

8 Station Road, Cheltenham, Victoria 3192.

JEAN CREDLIN, deceased, late of 5–7 Tower Avenue, Bundoora, retired.

Creditors, next-of-kin and others having claims in respect of the estate of the abovenamed deceased, who died on 2 June 2019, are required by the trustee, John Francis Rayner, care of 900 Main Road, Eltham, Victoria 3095, to send particulars of their claims to him by 26 October 2021, after which date the trustee may convey or distribute the assets, having regard only to the claims of which he then has notice.

LORRAINE JONES & ASSOCIATES, 900 Main Road, Eltham, Victoria 3095. Ph: 03 9439 1233. LC:SM:190486.

JOHN CHARLES FIELDING, deceased, late of 11 Gyra Court, Bundoora, Victoria, retired.

Creditors, next-of-kin and others having claims in respect of the estate of the abovenamed deceased, who died on 15 November 2020, are required by the trustee, Carmel Mary Herd, care of 900 Main Road, Eltham, Victoria 3095, to send particulars of their claims to her by 26 October 2021, after which date the trustee may convey or distribute the assets, having regard only to the claims of which she then has notice.

LORRAINE JONES & ASSOCIATES, 900 Main Road, Eltham, Victoria 3095. Ph: 03 9439 1233. LC:SM:200552.

MICHAELKAUKAS, late of 402 Eastbourne Road, Capel Sound, Victoria, retired, deceased.

Creditors, next-of-kin and others having claims in respect of the estate of the deceased, who died on 8 September 2020, are required to send particulars of their claims to the trustee, Mark Reginald Featherby, care of the undermentioned solicitors, by 30 October 2021, after which date the trustee will distribute the assets of the estate, having regard only to the claims of which he then has notice.

McCARTHY PARTNERS PTY, solicitors, 2247 Point Nepean Road, Rye, Victoria 3941.

THOMAS RICHARD WATSON, late of 9 Wells Street, Long Gully in the State of Victoria, airworthiness surveyor, deceased.

Creditors, next-of-kin and others having claims in respect of the estate of the abovenamed

deceased, who died at Long Gully, Victoria on 20 August 2020, are required by Kerry Anne Hayes, the executor and trustee of the estate of the said named deceased, to send particulars of their claims to her, care of McNab McNab & Starke, Level 10, 552 Lonsdale Street, Melbourne, Victoria 3000, by 25 October 2021, after which date she may convey or distribute the assets of the estate, having regard only to the claims of which she then has notice.

McNAB McNAB & STARKE, Level 10, 552 Lonsdale Street, Melbourne, Victoria 3000. Ph: 03 9670 9691. Ref: KK:210208.

MAREE DOROTHY HARRATT, late of Knox Private Hospital, 262 Mountain Highway, Wantirna, Victoria, retired, deceased.

Creditors, next-of-kin and others having claims in respect of the estate of the deceased, who died on 21 March 2021, are required by the trustees, Darren John Harratt of 24 Tia Avenue, High Wycombe, Western Australia, unemployed, Shane Andrew Harratt of 17 Joanne Avenue, Chirnside Park, Victoria, department manager, and Brett David Harratt of 17 Joanne Avenue, Chirnside Park, Victoria, farm hand, to send particulars of their claims to them, care of the undersigned, by 26 October 2021, after which date they may convey or distribute the assets, having regard only to the claims of which they then have notice.

MACPHERSON KELLEY PTY LTD, Level 7, 600 Bourke Street, Melbourne 3000.

Re: KIM ANN SHORT, also known as Kim Anne Rech, late of 3 Northam Court, Mill Park, Victoria, deceased.

Creditors, next-of-kin and others having claims in respect of the estate of the deceased, who died on 13 November 2020, are required by the trustee, Anthony John Mahon, to send particulars to the trustee, care of the undermentioned solicitors, by Monday 25 October 2021, after which date the trustee may convey or distribute the assets, having regard only to the claims of which the trustee then has notice.

MAHONS with Yuncken & Yuncken, solicitors, Shop 26, 314–360 Childs Road, Mill Park, Victoria 3082. PH:22000400. Re: ALLAN LEONARD DOUCH, late of 8 Glenview Drive, Traralgon, Victoria.

Creditors, next-of-kin and others having claims in respect of the estate of the deceased, who died on 15 March 2021, are required by the executor, Cheryl Deidre Douch, to send particulars of such claims to her at the undermentioned address by 26 October 2021, after which date the executor may convey or distribute the assets, having regard only to the claims of which she then has notice.

Cheryl Deidre Douch, care of MAURICE BLACKBURN LAWYERS, Level 21, 380 La Trobe Street, Melbourne 3000. Tel: 03 9605 2700. Ref: ADK/5607868.

PETER GEORGE STARKIE, late of 513/582 St Kilda Road, Melbourne, Victoria, deceased.

Creditors, next-of-kin and others having claims in respect of the estate of the deceased, who died on 14 September 2020, are required by the administrator of his intestate estate, Diana Delia Ramadan, care of Mills Oakley, Level 6, 530 Collins Street, Melbourne, Victoria, to send particulars to her within 60 days from the date of publication of this notice, after which date the administrator may convey or distribute the assets, having regard only to the claims of which the administrator then has notice.

PAMELA KENT-JONES, deceased, late of 29–39 Main Road, Neerim South, Victoria.

Creditors, next-of-kin and others having having a claim in respect of the estate of the deceased, who died on 16 February 2021, are required to send written particulars of their claim to the executor, care of PO Box 104, Moe, Victoria 3825, within 60 days from the date of publication of this notice, after which date the executor may convey or distribute the assets, having regard only to the claims of which they may then have notice of.

O'HALLORAN DAVIS, solicitors, 12–14 Kirk Street, Moe 3825.

Re: JOHN RICHARD LOVE-LINAY, deceased.

Creditors, next-of-kin and others having claims in respect of the estate of the deceased, who died on the 6 February 2020, are required by the trustees, Bradley David Cunningham and Jennifer Rowe, to send particulars to them, care of the undermentioned solicitors, by 10 November 2021, after which date they may convey or distribute the assets, having regard only to the claims of which they then have notice.

PEARCE WEBSTER DUGDALES, lawyers, 4th Floor, 379 Collins Street, Melbourne 3000.

Re: MARGARET PAMELA PRALLE, deceased.

Creditors, next-of-kin and others having claims in respect of the estate of the deceased, who died on the 27 March 2021, are required by the trustee, Paul Justin Lethlean, to send particulars to him, care of the undermentioned solicitors, by 10 November 2021, after which date he may convey or distribute the assets, having regard only to the claims of which he then has notice.

PEARCE WEBSTER DUGDALES, lawyers, 4th Floor, 379 Collins Street, Melbourne 3000.

PETER JEFFREY MAYNE, late of 68 Cuthbert Street, Heathmont, Victoria 3135, disability support worker, deceased.

Creditors, next-of-kin and others having claims in respect of the estate of the abovenamed deceased, who died on 29 April 2021, are required by the administrator, Sue Elizabeth Mayne, care of Perpetuity Legal, Level 11. 456 Lonsdale Street, Melbourne, Victoria 3000, to send particulars of their claims to her by 28 October 2021, after which date the administrator may convey or distribute the assets and distribute the estate, having regard only to the claims of which she then has notice. Letters of administration were granted in Victoria on 21 July 2021.

PERPETUITY LEGAL,

Level 11, 456 Lonsdale Street, Melbourne, Victoria 3000. Ph: (03) 9070 9883. Contact: Lav Chhabra.

SAVERIA MEILAK, late of 44 Marion Street, Altona North, Victoria, home duties, deceased.

Creditors, next-of-kin and others having claims in respect of the deceased, who died on the 10 November 2020, are required by the executor, Rosario Meilak, to send particulars of their claim to the executor, care of the undermentioned solicitors, within 60 days from the publication hereof, after which date the executor may convey or distribute the assets, having regards only to the claims of which the executor has notice.

SPENCER LAW PARTNERS, Level 1, 280 Spencer Street, Melbourne, Victoria 3000.

Re: PAUL NORMAN ALLAWAY, late of Mercy Place Fernhill, 18–22 Fernhill Road, Sandringham, retired, deceased.

Creditors, next-of-kin and others having claims in respect of the estate of the deceased, who died on 17 March 2021, are required by the executors, Lara Elise Allaway and Tess Megan Allaway, to send particulars to them, care of the undermentioned lawyers, by a date not later than two months from the date of publication hereof, after which date the executors will convey or distribute the assets, having regard only to the claims of which they then have notice.

SUZANNE LYTTLETON LAWYERS, PO Box 2181, St Kilda West, Victoria 3182. Telephone: 9646 4477.

Re: NOEL JOHN DRAKE, late of 4 Lance Court, Warrnambool, Victoria 3280, deceased.

Creditors, next-of-kin and others having claims in respect of the estate of the deceased, who died on 12 June 2020, are required by the executors and trustees, John Alfred Drake and Garry Edward Drake, to send particulars to them, care of the undermentioned solicitors, by 25 October 2021, after which date they may convey or distribute the assets, having regard only to the claims of which they then have notice.

TAITS LEGAL,

121 Kepler Street, Warrnambool 3280.

Re: RYAN JAMES ROBERTSON, late of Unit 2, 34 Dunne Street, Kingsbury, Victoria 3083, deceased.

Creditors, next-of-kin and others having claims in respect of the estate of the deceased, who died on 14 November 2020, are required by the administrators, Peter Ray Robertson and Kerrie Leanne Robertson, to send particulars to them, care of the undermentioned solicitors, by 25 October 2021, after which date they may convey or distribute the assets, having regard only to the claims of which they then have notice.

TAITS LEGAL,

121 Kepler Street, Warrnambool 3280.

Estate of STEVEN FRANCIS GIVEN.

Creditors, next-of-kin and others having claims in respect of the estate of STEVEN FRANCIS GIVEN, deceased, late of 14 Cartledge Way, Sale, Victoria, retired, who died on 20 August 2020, are requested to send particulars of their claims to the executor, Suzan Jane Given, care of the undersigned solicitors, by 30 October 2021, after which date the executor will convey or distribute the assets, only having regard to the claims of which she then has notice.

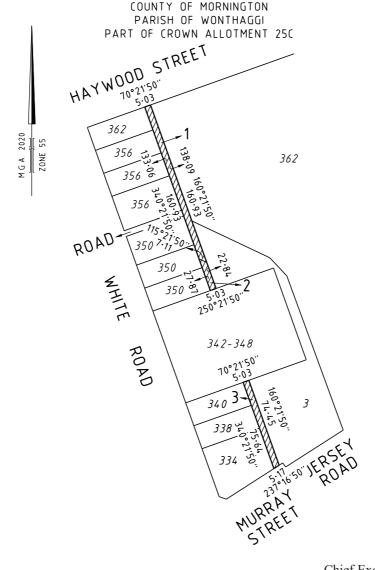
WPC LAWYERS, solicitors, 33 Bakery Square, Melton, Victoria 3337.

GOVERNMENT AND OUTER BUDGET SECTOR AGENCIES NOTICES



Road Discontinuance

At its meeting on 18 March 2020 and acting under Clause 3 of Schedule 10 to the Local **Government Act 1989**, Bass Coast Shire Council resolved to discontinue and sell the road abutting the rear of properties at 334–40 and 35–362 White Road, Wonthaggi, being part of Crown Allotment 25C in the Parish of Wonthaggi, as shown hatched on the plan below.



ALI WASTIE Chief Executive Officer



ROAD MANAGEMENT PLAN

In accordance with the **Road Management Act**, Darebin City Council proposes to amend its Road Management Plan and is seeking community feedback.

The Road Management Plan outlines the principles, methods and systems used in managing Darebin's road network. The plan:

- details the road management function under the control of Council;
- sets the relevant standards of how Council carries out road management function;
- sets the standards based on policy and operation objectives within the resources available;
- ensures the provision of a safe and efficient road network for users and the community;
- minimises road safety hazards and disruption to traffic.

The purposes of a road management plan are having regard to the principal object of road management and the works and infrastructure management principles:

- to establish a management system for the road management functions of a road authority which is based on policy and operational objectives and available resources;
- to set the relevant standard in relation to the discharge of duties in the performance of those road management functions;
- to detail the management systems that Council proposes to implement in the discharge of its duty to inspect, maintain and repair those public roads for which Council is responsible. In summary, the internal review has proposed the following minor changes:
- Administrative changes to make the Road Management Plan easier to read.
- Inspection changes where officers will inspect bike lanes concurrently with other parts of the road assets.
- The addition of emergency works being carried out within 36 hours (e.g. flooding).
- Inspections including inspections for tree obstructions from private and Council-owned trees being added to the plan.

To view a copy of Council's Road Management Plan and relevant written reports, and to make a submission visit www.yoursaydarebin.com.au/rmp2021 within 28 days of the publication of this notice.



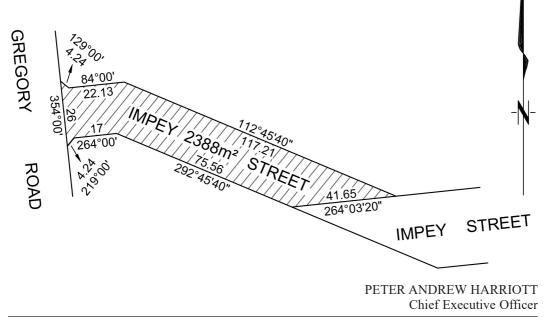
GREATER SHEPPARTON CITY COUNCIL

Road Discontinuance

Pursuant to section 206 and Clause 3 of Schedule 10 of the Local Government Act 1989, the Greater Shepparton City Council, at its meeting on 20 April 2021, formed the opinion that the part of the road shown hatched on the plan is not reasonably required for public use and resolved to discontinue that section.

Upon closure, the section of land will be sold to the abutting owners at 25 Gregory Road, Murchison.

THE ROAD TO BE CLOSED IS SHOWN HATCHED

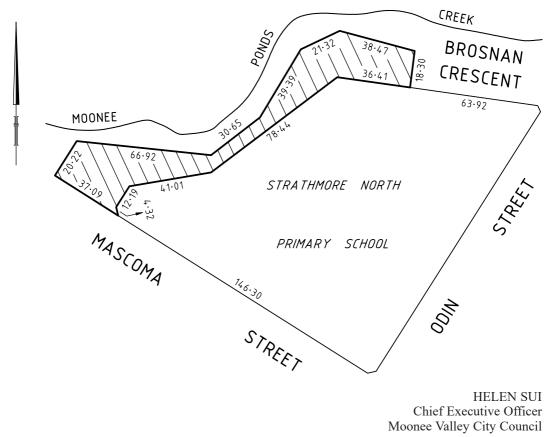




MOONEE VALLEY CITY COUNCIL

Road Discontinuance

At its meeting on 10 August 2021 and acting under Clause 3 of Schedule 10 to the Local Government Act 1989, Moonee Valley City Council resolved to discontinue the part of Brosnan Crescent, Strathmore, abutting the rear of the Strathmore North Primary School, being the part of the land contained in certificate of Title Volume 06011 Folio 183 and shown hatched on the plan below.





Brimbank City Council gives notice, in accordance with section 76(2)-(3) of the Local Government Act 2020, that it has amended and updated its policy and framework for the management of significant trees by making the Significant Tree Policy, which is incorporated by reference in the Brimbank General Local Law 2018 Local Law No. 2.

A copy of the Significant Tree Policy is available for inspection at the Brimbank Community and Civic Centre and on Council's internet site, www.brimbank.vic.gov.au, in accordance with section 76(4) of the Local Government Act 2020.



INCLUSION OF TREES IN THE CLASSIFIED TREE REGISTER

On 10 August 2021, under subclause 16(1)(a) of the Glen Eira City Council Classified Tree Local Law (Local Law), Glen Eira City Council resolved to include the trees listed in each item to the Schedule to this notice, nominated under subclause 11(1) of the Local Law, in the Classified Tree Register.

Item	Tree	Location	
1.	Sydney Blue Gum (Eucalyptus saligna)	1 Lorne Street, Caulfield East	
2.	Spotted Gum (Corymbia maculata)	7 Blair Street, Bentleigh	
3.	Red Flowering Gum (Corymbia ficifolia)	9 Denver Crescent, Elsternwick	
4.	Narrow-leaved Black Peppermint (Eucalyptus nicholii)	3 Bertram Street, Elsternwick	
5.	Southern Mahogany (Eucalyptus botryoides)	10 Graceburn Avenue, Carnegie	
6.	Rose Gum (Eucalyptus grandis)	10 Graceburn Avenue, Carnegie	
7.	Candlebark (Eucalyptus rubida)	10 Graceburn Avenue, Carnegie	
8.	River Red Gum 1 of 12 (Eucalyptus camaldulensis)	Carnegie Railway Precinct; alongside 75 Blackwood Street, Carnegie	
9.	River Red Gums 2–4 of 12 (Eucalyptus camaldulensis)	Carnegie Railway Station Carpark, Carnegie	
10.	River Red Gums 5–12 of 12 (Eucalyptus camaldulensis)	Carnegie Railway Precinct; Woorayl Street Reserve, Carnegie	

Schedule

CHRISTIAN RENAUD Authorised Officer



NOTICE OF MAKING A LOCAL LAW: MEETING CONDUCT LOCAL LAW

Notice is given that at a meeting of Latrobe City Council (Council) held on 2 August 2021, Council resolved to adopt a new Local Law titled 'Local Law No. 1, Meeting Conduct Local Law' (Local Law).

Purpose of the Local Law

The purposes of the Local Law are to:

- regulate the use of the Council's Common Seal;
- establish offences in relation to misuse of Council's Common Seal and conduct at Council meetings and Delegated Committee meetings.

General purport of the Local Law

- The Local Law revokes Meeting Conduct Local Law No. 1 2020 and:
- Provides for the administration of Council's Common Seal;
- Creates offences for:
 - misuse of Council's Common Seal;
 - failure of a Councillor to withdraw an expression considered offensive or disorderly by the Chair;
 - failure of a person who is not a Councillor to leave a meeting on the Chair's Order;
 - failure of a Councillor to leave a meeting on the Chair's order or on Resolution of Council;
 - failure of any person to comply with a lawful direction of the Chair at a meeting;
 - the fraudulent signing of a petition or joint letter which is presented to Council or has the intention of being presented to Council by any person;
 - unauthorised recording or broadcasting of any part of a meeting.

Copies of the Local Law may be obtained during office hours from: Latrobe City Council Headquarters, 141 Commercial Road, Morwell; Traralgon Service Centre, 34–38 Kay Street, Traralgon; Moe Service Centre, 1–29 George Street, Moe; Churchill Service Centre, 9–11 Philip Parade, Churchill, or viewed on Council's website, www.latrobe.vic.gov.au

The Local Law is to commence on the day after notice of the Local Law making appears in the Victoria Government Gazette.

STEVEN PIASENTE Chief Executive Officer

Planning and Environment Act 1987

MANSFIELD PLANNING SCHEME

Notice of the Preparation of an Amendment to a Planning Scheme and

Notice of an Application for a Planning Permit Given Under Section 96C of the

Planning and Environment Act 1987

Amendment C49mans

Planning Permit Application P014/21

The land affected by the Amendment is Nos. 2 and 4 New Street and No. 25 Ailsa Street, Mansfield.

The land affected by the application is Nos. 2 New Street, Mansfield.

The Amendment proposes to rezone part of Nos. 2 and 4 New Street, and No. 25 Ailsa Street, Mansfield from the Urban Floodway Zone (UFZ) to the General Residential Zone – Schedule 1 (GRZ1) and apply the Floodway Overlay (FO) to that land which is proposed to be rezoned to the GRZ1.

The application is for a permit to develop the land for a dwelling, workshop, and garage.

The applicants for the permit are Andrew Setchell and Laura Carter, care of Glossop Town Planning.

You may inspect the Amendment, the Explanatory Report about the Amendment, the application, and any documents that support the Amendment and the application, including the proposed permit, free of charge, at the Mansfield Shire Council website at www.mansfield.vic.gov.au/strategic-planning-projects, and/or during office hours, at the office of the planning authority, Private Bag 1000 Mansfield, Victoria 3724; or at the Department of Environment, Land, Water and Planning website, www.delwp.vic.gov.au/public-inspection

Any person who may be affected by the Amendment or by the granting of the permit may make a submission to the planning authority about the Amendment and the application. Submissions must be made in writing giving the submitter's name and contact address, clearly stating the grounds on which the Amendment is supported or opposed and indicating what changes (if any) the submitter wishes to make. Name and contact details of submitters are required for Council to consider submissions and to notify such persons of the opportunity to attend Council Meetings and any public hearing held to consider submissions.

The closing date for submissions is 30 September 2021. A submission must be sent to the Mansfield Shire Council, Private Bag 1000 Mansfield, Victoria 3724.

The planning authority must make a copy of every submission available at its office and/ or its website for any person to inspect, free of charge, until the end of the of two months after the Amendment comes into operation or lapses.

> KAYLENE CONRICK Chief Executive Officer

Planning and Environment Act 1987

MILDURA PLANNING SCHEME

Notice of the Preparation of an Amendment

Amendment C104mild

The Mildura Rural City Council has prepared Amendment C104mild to the Mildura Planning Scheme.

The Amendment affects all land within the Mildura Rural City Council.

The Amendment proposes to implement the third review of the Mildura Planning Scheme, adopted by Council in April 2019 and meets its obligations under Section 12B of the **Planning and Environment Act 1987** (the Act). It further proposes to implement the Planning Policy Framework (PPF) translation and other strategic documents, including the review of Special Use Zones 8 and 9 Issues Paper, the Mildura Retail Strategy Review, the Loddon Mallee Waste and Resource Recovery Group Report Implementation Plan and recommendations arising from Amendment C89.

You may inspect the Amendment, any documents that support the Amendment and the explanatory report about the Amendment, free of charge from date of gazettal, Thursday 26 August 2021, at the following locations: Department of Environment, Land, Water and Planning website: www.delwp.vic.gov.au/ public-inspection; Mildura Rural City Council website: www.mildura.vic.gov.au; or Council's Madden Avenue and Deakin Avenue Service Centres, if open.

Any person who may be affected by the Amendment may make a submission to the planning authority about the Amendment. Submissions must be made in writing giving the submitter's name and contact address, clearly stating the grounds on which the Amendment is supported or opposed and indicating what changes (if any) the submitter wishes to make.

Name and contact details of submitters are required for Council to consider submissions and to notify such persons of the opportunity to attend any public hearing held to consider submissions.

Submissions provided are considered public documents and issues/matters raised therein (including authorship) may be reported to Council in an open Council Meeting agenda and posted on Council's website. Enquiries regarding confidential submissions may be directed to the Coordinator Strategic Planning on 03 5018 8419.

The closing date for submissions is Monday 18 October 2021.

A submission must be sent to: Mr Peter Douglas, Co-ordinator Strategic Planning, Mildura Rural City Council, PO Box 105, Mildura, Victoria 3502.

The planning authority must make a copy of every submission available for any person to inspect, free of charge, for two months after the Amendment comes into operation or lapses. You may inspect copies of submissions at the following location: Mildura Rural City Council website, www.mildura.vic.gov.au, or Council's Madden Avenue and Deakin Avenue Service Centres.

Should you not have access to the internet and the above offices are closed or not accessible during office hours, please contact Coordinator Strategic Planning on 03 5018 8419 to make alternative arrangements to view copies of submissions.

> MARTIN HAWSON Acting Chief Executive Officer

Planning and Environment Act 1987 MORELAND PLANNING SCHEME

Notice of the Preparation of an Amendment

Amendment C208more

The Moreland Council has prepared Amendment C208more to the Moreland Planning Scheme.

The land affected by the Amendment is within Brunswick, Brunswick East, Brunswick West, Coburg, Coburg North, Fitzroy North, Glenroy, Pascoe Vale and Oak Park.

The Amendment proposes to implement the findings of the Moreland Heritage Nominations Study 2020 and Moreland Heritage Gap Study 2019 and proposes to make the following changes to the Moreland Heritage Overlay:

- Apply a Heritage Overlay to 45 individual places, 1 serial listing, 7 heritage precincts and 3 precinct extensions
- Amend the heritage description and significance of 4 heritage places and 2 heritage precincts
- Reduces the extent of 2 existing heritage precincts and deletes individual heritage overlays from those proposed within the new serial listing
- Corrects a number of mapping anomalies and curtilage boundaries
- Introduces the Moreland Heritage Nominations Study 2020 as a reference document and Statement of Significance for all new Heritage Overlays into the Scheme
- Amends the Heritage Exemptions Incorporated Plan to add new precinct maps and change existing maps to align with the proposed new Heritage Overlays and deleted Heritage Places.

You may inspect the Amendment, any documents that support the Amendment and the explanatory report about the Amendment, free of charge, at: the Moreland City Council website at www.moreland.vic.gov.au/amendment-c208, or at the Department of Environment, Land, Water and Planning website, www.delwp.vic. gov.au/public-inspection

Any person who may be affected by the Amendment may make a submission to the

planning authority about the Amendment. Submissions must be made in writing giving the submitter's name and contact address, clearly stating the grounds on which the Amendment is supported or opposed and indicating what changes (if any) the submitter wishes to make.

Name and contact details of submitters are required for Council to consider submissions and to notify such persons of the opportunity to attend Council Meetings and any public hearing held to consider submissions. The closing date for submissions is 1 October 2021. A submission must be sent to: Strategic Planning, Submission to Amendment C208, Moreland City Council, Locked Bag 10 Moreland, Victoria 3058, or via email: strategicplanning@moreland.vic.gov.au

The planning authority must make a copy of every submission available at its office and/or on its website for any person to inspect, free of charge, for two months after the Amendment comes into operation or lapses.

KIRSTEN COSTER Director City Futures

Associations Incorporation Reform Act 2012

SECTION 135

On 29 July 2021, I issued a notice under section 135(2) of the Associations Incorporation **Reform Act 2012** (the Act) to the incorporated associations listed below, requesting them to show cause as to why their incorporation should not be cancelled.

I am now satisfied that the incorporation of the below listed incorporated associations should be and are hereby cancelled in accordance with section 135(3) of the Act.

Ageyo Ethio-Australian Family Welfare Association Inc.; Anglesea Coast Action Inc.; Apex Club of Heywood Inc.; Atherton Gardens Vietnamese Language School Inc.; Austra-Egyptian Moslim Society Inc.; Australasian Intellectual Property Rights Alliance Inc.; Australia - Gallipoli Friendship Society Inc.; Australia and New Zealand Chapter of The Academy of International Business Inc.; Australia Turkish University Students Association Inc.; Australian Association of Sports Therapists Inc.; Australian Pugwash Group Inc.; Australian Punjabi Sikh Sangat Gurudwara (Sikh Church) Association Inc.; Australian Turkish Institute Inc.; Awdal Community Foundation Inc.; Awulian Community Association in Victoria Inc.; Bairnsdale Youth Services Inc.; Ballarat Agency for Development in Sudan Inc.; Ballarat Tourist Association Inc.; Barnabas Counselling, Education & Community Support Services Inc.; Blue Note Vocals Inc.; Bosnian Social Club Keilor Inc.; Cleveland Bay Sporthorse Association Inc.; Coast Monkey Foundation Inc.; Congolese Performing Artists of Victoria Inc.; Craigieburn Junior Basketball Association Inc.; Debate Australia Inc.; Delacombe Tennis Club Inc.; Dinka Ngok Abyei Community Association in Victoria - Australia Inc.; Endeavour Hela Sports Club, Inc.; EPTV Inc.; Ethio - Australian Sport Federation Inc.; Friends of Boisdale Street Committee Inc.; Geelong Ratepayers & Residents Association Inc.; Goongerah Arts Group Inc.; Goulburn Murray Waters Winegrowers Association Inc.; Grammichele Social Club Inc.; Granite Boulders Landscape Guardians Inc.; Hakour Community Welfare Association of Australia Inc.; Human Support International Inc.; Indigenous Servicemens Association Inc.; Indo Australian Friendship Council Inc.; Initiative for Peace and Poverty Alleviation (IPPA) Inc.; International Centre for Health Equity Inc.; Jewish Family Community Centre Inc.; Just Believe Ministries International Inc.; Little Frog Foundation Inc.; Longhorns Basketball Club Inc.; Longwarry & District Business Association Inc.; Lou-Nuer Community Association of Australia Inc.; Lupus Melbourne International Inc.; Mar Yacoub Foundation for The Orphans & The Disabled (Australia) Inc.; Maryborough Waterski Club Inc.; Morland Lions Fc Inc.; Mozart Down Under Inc.; Nathalia Economic Development Project Inc.; National Congress Association Inc.; Network of Italian Mayors and Councillors (NIMAC) Inc.; Niruththa Indian Fine Arts Association Inc.; Opinion Hispana Inc.; Ozwolf Dingo Foundation Inc.; Parents Support Group, 410 Squadron

Bendigo Inc.; Passing Grief Inc.; Peninsula Montessori Centre Inc.; People First of Victoria Inc.; Plug Missions Inc.; Port Albert Social Club Inc.; Punjabi Welfare Council Inc.; Richmond Art Galleries Association Inc.; Saeronam Baptist Church Inc.; Sale Radio Control Car Club Inc.; Somaliland Women and Youth Association of Australia Inc.; Southern Cross Rodeo Circuit Inc.; Southwest Sport Fishing Association Inc.; St. Paul's Bocce Club Inc.; Sta Maria Armaneasca Orthodox Basearica (St Maria Arman Orthodox Church) Inc.; Swan Hill City & District Band Inc.; Taekwonkumdo Australia Inc.; Tax Justice Association Inc; The Apex Club of Tongala Inc.; The Australian Chernobyl Childrens' Relief Foundation Incorporated; The Lynne O'keeffe Women Foundation Inc.; The Phoenix Spiritual Centre Inc.; The Rotary Club of Docklands Inc.; Thirteenth Beach Coast Watch Inc.; Total Care Foundation Inc.; Victorian Jet Sprint Association Inc.; Vikings Rugby League Club Inc.; Warrnambool Plovers Rugby Union Club Inc.; Wendouree and District Historical Society Inc.; White Shepherds of Victoria Inc.; Woodend Children's Festival Inc.; Woomelang Tennis Club Inc.

Dated 26 August 2021

DAVID JOYNER Deputy Registrar of Incorporated Associations PO Box 4567, Melbourne, Victoria 3001

Bus Safety Act 2009

DECLARATION UNDER SECTION 7(1)(C)

I, Lisa Faldon, delegate of the Director, Transport Safety, in exercise of the powers vested in me under section 7(1)(c) of the **Bus Safety Act 2009** hereby declare the following courtesy bus services within the meaning of section 3(1) of the **Bus Safety Act 2009** to be non-commercial courtesy bus services for the purpose of section 3(1) of the **Bus Safety Act 2009**:

Bus Operator Name:	ACN/ARBN:	Registered Address:
Warner Bros. International Television		57 Stewart Street,
Production Australia Pty Ltd		Richmond, Victoria 3121

This declaration is made on the basis that the non-commercial courtesy bus operators specified above:

- (a) have provided evidence that they do not derive any profit from the provision of the bus service; and
- (b) only use the bus service to transport their staff/employees in connection with their trade or business.

This declaration is made following consultation with the affected operators and sectors of the industry as required under section 7(2) of the **Bus Safety Act 2009**.

Dated 9 August 2021

LISA FALDON Delegate of the Director, Transport Safety Director, Bus Safety

Cemeteries and Crematoria Act 2003

SECTION 41(1)

Notice of Approval of Cemetery Trust Fees and Charges

I, Bryan Crampton as Delegate of the Secretary to the Department of Health for the purposes of section 40(2) of the **Cemeteries and Crematoria Act 2003**, give notice that I have approved the scale of fees and charges fixed by the following cemetery trust.

The approved scale of fees and charges will take effect from the date of publication of this notice in the Victoria Government Gazette and will be published on the internet.

The fees will be published on the internet at http://www.health.vic.gov.au/cemeteries

The Camperdown Cemetery Trust

Dated 19 August 2021

BRYAN CRAMPTON Manager Cemetery Sector Governance Support

Cemeteries and Crematoria Act 2003

SECTION 41(1)

Notice of Approval of Cemetery Trust Fees and Charges

I, Bryan Crampton as Delegate of the Secretary to the Department of Health for the purposes of section 40(2) of the **Cemeteries and Crematoria Act 2003**, give notice that I have approved the scale of fees and charges fixed by the following cemetery trust.

The approved scale of fees and charges will take effect from the date of publication of this notice in the Victoria Government Gazette and will be published on the internet.

The fees will be published on the internet at http://www.health.vic.gov.au/cemeteries The Traralgon Cemetery Trust

Dated 20 August 2021

BRYAN CRAMPTON Manager Cemetery Sector Governance Support

Crown Land (Reserves) Act 1978

ORDER GIVING APPROVAL TO GRANT A LICENCE UNDER SECTIONS 17B AND 17DA

Under sections 17B and 17DA of the **Crown Land (Reserves) Act 1978**, I, The Hon. Lily D'Ambrosio MP, Minister for Energy, Environment and Climate Change, being satisfied that there are special reasons which make the granting of a licence reasonable and appropriate in the particular circumstances and to do this will not be substantially detrimental to the use and enjoyment of any adjacent land reserved under the **Crown Land (Reserves) Act 1978**, approve the granting of a licence by Bayside City Council for the purpose of associated private use of a boatshed relating to the preservation and use of the public beach reserve over part of Sandringham Beach Park as described in the Schedule below and, in accordance with section 17B(3)(a) of the **Crown Land (Reserves) Act 1978**, state that:

- (a) there are special reasons which make granting the licence reasonable and appropriate in the particular circumstances; and
- (b) to do this will not be substantially detrimental to the use and enjoyment of any adjacent land reserved under the **Crown Land (Reserves) Act 1978**.

SCHEDULE

The areas of land shown outlined bold on the following plan, being part of the land permanently reserved for public park purposes by Orders in Council of 26 May 1873 (vide Government Gazette 13 June 1873, page 1059) and 24 March 1891 (vide Government Gazette 26 March 1891, page 1388).

Plan of Land



File Reference: 1204182 Dated 12 August 2021

> THE HON. LILY D'AMBROSIO MP Minister for Energy, Environment and Climate Change

Crown Land (Reserves) Act 1978

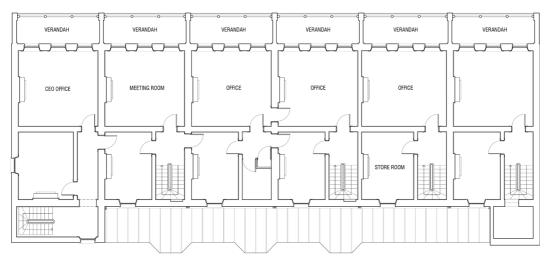
ORDER GIVING APPROVAL TO GRANT A LEASE UNDER SECTIONS 17D AND 17DA

Under sections 17D and 17DA of the **Crown Land (Reserves) Act 1978** I, The Hon. Lily D'Ambrosio MP, Minister for Energy, Environment and Climate Change, being satisfied that there are special reasons which make the granting of a lease reasonable and appropriate in the particular circumstances and to do this will not be substantially detrimental to the use and enjoyment of any adjacent land reserved under the **Crown Land (Reserves) Act 1978**, approve the granting of a lease by National Trust for the purpose of administration office over part of the Tasma Terrace Reserve described in the schedule below, and, in accordance with section 17D(3)(a) of the **Crown Land (Reserves) Act 1978**, state that:

- (a) there are special reasons which make granting a lease reasonable and appropriate in the particular circumstances and
- (b) to do this will not be substantially detrimental to the use and enjoyment of any adjacent land reserved under the **Crown Land (Reserves) Act 1978**.

SCHEDULE

The land shown outlined on the following plan known as the first floor, being part of the Crown Land permanently reserved for Conservation of an Area of Historic Interest by Order in Council of 21 August 1984 (vide Government Gazette 29 August 1984 page 2983).



File Reference: 1204268 Dated 10 August 2021

> THE HON. LILY D'AMBROSIO MP Minister for Energy, Environment and Climate Change

Forests Act 1958

DETERMINATION OF FIREWOOD COLLECTION AREAS

I, Geoffrey Conway, Deputy Chief Fire Officer, Gippsland Region, Department of Environment, Land Water and Planning, make the following determination under section 57U of the **Forests Act 1958**.

Definitions

In this determination and with reference to a numbered item in the table in the determination:

- (a) *closing date*, being the date of revocation of the determination of a firewood collection area, means the date specified in column 6 of the item;
- (b) *opening date*, being the date on which the determination of a firewood collection area comes into operation, means the date specified in column 5 of the item or, if no date is specified, the date on which this determination is published in the Government Gazette.

Determination

Each area of State forest shown hatched on a plan lodged in the Central Plan Office of the Department of Environment, Land Water and Planning, the number of which is shown in column 1 of an item in the table in this determination, is a firewood collection area for the purposes of section 57U of the **Forests Act 1958**, effective from the opening date for that area until the closing date for that area (inclusive).

Item	Column 1	Column 2	Column 3	Column 4	Column 5	Column 6
no.	LEGL no.	DELWP region	DELWP district	Name of firewood collection area	Opening date	Closing date
1	LEGL./20-343	Gippsland	Latrobe	Aberfeldy North	1/09/2021	30/11/2021
2	LEGL./21-608	Gippsland	Latrobe	Boola	1/09/2021	30/11/2021
3	LEGL./20-356	Gippsland	Latrobe	Loch	1/09/2021	30/11/2021
4	LEGL./21-018	Gippsland	Latrobe	Neerim East	1/09/2021	30/11/2021
5	LEGL./21-611	Gippsland	Latrobe	Rawson	1/09/2021	30/11/2021
6	LEGL./20-358	Gippsland	Latrobe	Tanjil Bren	1/09/2021	30/11/2021
7	LEGL./21-609	Gippsland	Latrobe	Tanjil North	1/09/2021	30/11/2021
8	LEGL./21-020	Gippsland	Latrobe	Tanjil South	1/09/2021	30/11/2021
9	LEGL./20-361	Gippsland	Latrobe	Tarago	1/09/2021	30/11/2021
10	LEGL./20-362	Gippsland	Latrobe	Thomson	1/09/2021	30/11/2021
11	LEGL./21-610	Gippsland	Latrobe	Toongabbie	1/09/2021	30/11/2021
12	LEGL./20-364	Gippsland	Latrobe	Toorongo	1/09/2021	30/11/2021
13	LEGL./21-612	Gippsland	Latrobe	Walhalla	1/09/2021	30/11/2021
14	LEGL./21-598	Gippsland	Macalister	Alberton West	1/09/2021	30/11/2021
15	LEGL./21-136	Gippsland	Macalister	Ben Cruachan	1/09/2021	30/11/2021
16	LEGL./21-030	Gippsland	Macalister	Briagolong	1/09/2021	30/11/2021
17	LEGL./21-137	Gippsland	Macalister	Cobbannah	1/09/2021	30/11/2021
18	LEGL./21-032	Gippsland	Macalister	Dargo High Plains Road	1/09/2021	30/11/2021
19	LEGL./21-599	Gippsland	Macalister	Darriman	1/09/2021	30/11/2021

Table – Firewood collection areas

	1		1	1	1	
20	LEGL./21-125	Gippsland	Macalister	Gibraltar Range	1/09/2021	30/11/2021
21	LEGL./21-600	Gippsland	Macalister	Giffard West	1/09/2021	30/11/2021
22	LEGL./21-601	Gippsland	Macalister	Gormandale	1/09/2021	30/11/2021
23	LEGL./21-126	Gippsland	Macalister	Licola	1/09/2021	30/11/2021
24	LEGL./21-127	Gippsland	Macalister	Moornappa	1/09/2021	30/11/2021
25	LEGL./21-128	Gippsland	Macalister	Punchen Budwuid	1/09/2021	30/11/2021
26	LEGL./21-129	Gippsland	Macalister	Sounding Gap	1/09/2021	30/11/2021
27	LEGL./21-130	Gippsland	Macalister	Stockdale	1/09/2021	30/11/2021
28	LEGL./21-138	Gippsland	Macalister	Stoney Creek	1/09/2021	30/11/2021
29	LEGL./21-132	Gippsland	Macalister	Valencia Creek	1/09/2021	30/11/2021
30	LEGL./21-602	Gippsland	Macalister	Willung South	1/09/2021	30/11/2021
31	LEGL./21-603	Gippsland	Macalister	Won Wron	1/09/2021	30/11/2021
32	LEGL./21-604	Gippsland	Macalister	Woodside	1/09/2021	30/11/2021
33	LEGL./21-133	Gippsland	Macalister	Woolenook	1/09/2021	30/11/2021
34	LEGL./20-366	Gippsland	Snowy	Bemm Mt Raymond	1/09/2021	30/11/2021
35	LEGL./20-367	Gippsland	Snowy	Bemm Tamboon	1/09/2021	30/11/2021
36	LEGL./20-368	Gippsland	Snowy	Bendoc East	1/09/2021	30/11/2021
37	LEGL./20-369	Gippsland	Snowy	Bendoc West	1/09/2021	30/11/2021
38	LEGL./20-370	Gippsland	Snowy	Bonang	1/09/2021	30/11/2021
39	LEGL./20-371	Gippsland	Snowy	Buldah	1/09/2021	30/11/2021
40	LEGL./20-372	Gippsland	Snowy	Cann Valley Drummer	1/09/2021	30/11/2021
41	LEGL./20-373	Gippsland	Snowy	Club Terrace	1/09/2021	30/11/2021
42	LEGL./20-374	Gippsland	Snowy	Combienbar	1/09/2021	30/11/2021
43	LEGL./20-375	Gippsland	Snowy	Drummer East	1/09/2021	30/11/2021
44	LEGL./20-376	Gippsland	Snowy	Mallacoota Karbeethong	1/09/2021	30/11/2021
45	LEGL./20-377	Gippsland	Snowy	Merremingger	1/09/2021	30/11/2021
46	LEGL./20-378	Gippsland	Snowy	Murrungowar	1/09/2021	30/11/2021
47	LEGL./20-379	Gippsland	Snowy	Orbost	1/09/2021	30/11/2021
48	LEGL./20-380	Gippsland	Snowy	Tamboon	1/09/2021	30/11/2021
49	LEGL./21-605	Gippsland	Snowy	Tubbut Amboyne	1/09/2021	30/11/2021
50	LEGL./20-382	Gippsland	Snowy	Waygara Hartland	1/09/2021	30/11/2021
51	LEGL./21-013	Gippsland	Snowy	Wingan	1/09/2021	30/11/2021
52	LEGL./21-014	Gippsland	Snowy	Yalmy	1/09/2021	30/11/2021
53	LEGL./17-226	Gippsland	Tambo	Beloka	1/09/2021	30/11/2021
54	LEGL./20-191	Gippsland	Tambo	Bindi Break	1/09/2021	30/11/2021
55	LEGL./21-021	Gippsland	Tambo	Birregun	1/09/2021	30/11/2021
56	LEGL./17-229	Gippsland	Tambo	Brookville	1/09/2021	30/11/2021
	÷	•	•			

			,			
57	LEGL./21-022	Gippsland	Tambo	Bruthen	1/09/2021	30/11/2021
58	LEGL./21-027	Gippsland	Tambo	Bull Creek Divide	1/09/2021	30/11/2021
59	LEGL./20-354	Gippsland	Tambo	Bullumwaal	1/09/2021	30/11/2021
60	LEGL./21-745	Gippsland	Tambo	Colquhoun	1/09/2021	30/11/2021
61	LEGL./21-023	Gippsland	Tambo	Ensay	1/09/2021	30/11/2021
62	LEGL./17-235	Gippsland	Tambo	Glen Valley	1/09/2021	30/11/2021
63	LEGL./21-024	Gippsland	Tambo	Kenny	1/09/2021	30/11/2021
64	LEGL./21-134	Gippsland	Tambo	Lower Tostaree	1/09/2021	30/11/2021
65	LEGL./17-237	Gippsland	Tambo	Marthavale	1/09/2021	30/11/2021
66	LEGL./17-238	Gippsland	Tambo	Morris Peak	1/09/2021	30/11/2021
67	LEGL./20-192	Gippsland	Tambo	Mt Kosciuszko Lookout	1/09/2021	30/11/2021
68	LEGL./21-744	Gippsland	Tambo	Nowa Nowa Kenny	1/09/2021	30/11/2021
69	LEGL./17-240	Gippsland	Tambo	Nunnett	1/09/2021	30/11/2021
70	LEGL./17-243	Gippsland	Tambo	Splitters	1/09/2021	30/11/2021
71	LEGL./21-026	Gippsland	Tambo	Tara Waygara	1/09/2021	30/11/2021
72	LEGL./17-245	Gippsland	Tambo	Tulloch Ard	1/09/2021	30/11/2021
73	LEGL./21-028	Gippsland	Tambo	Yazoo Tombidgee	1/09/2021	30/11/2021

Notes

- 1. The information in columns 2, 3 and 4 of the table is for information only.
- 2. **DELWP** means Department of Environment, Land Water and Planning.
- 3. The legal plan of any firewood collection area may be obtained from the Central Plan Office of the Department of Environment, Land, Water and Planning see https://www.landata.vic.gov.au> select Central Plan Office, and LEGL Plan. Maps of firewood collection areas that are open from time to time may be obtained from <ffm.vic.gov.au/firewood>
- 4. There are no firewood collection areas open outside the firewood collection seasons as defined in the Forests Act 1958.

Dated 24 August 2021

GEOFFREY CONWAY Deputy Chief Fire Officer, Gippsland Region Department of Environment, Land, Water and Planning as delegate of the Secretary to the Department of Environment, Land, Water and Planning

Forests Act 1958

DETERMINATION OF FIREWOOD COLLECTION AREAS

I, Tony J. English, Director Forest and Fire Operations, Deputy Chief Fire Officer, Grampians Region, Department of Environment, Land, Water and Planning, make the following determination under section 57U of the **Forests Act 1958**.

Definitions

In this determination and with reference to a numbered item in the table in the determination:

- (a) *closing date*, being the date of revocation of the determination of a firewood collection area, means the date specified in column 6 of the item;
- (b) *opening date*, being the date on which the determination of a firewood collection area comes into operation, means the date specified in column 5 of the item or, if no date is specified, the date on which this determination is published in the Government Gazette.

Determination

Each area of State forest shown hatched on a plan lodged in the Central Plan Office of the Department of Environment, Land, Water and Planning, the number of which is shown in column 1 of an item in the table in this determination, is a firewood collection area for the purposes of section 57U of the **Forests Act 1958**, effective from the opening date for that area until the closing date for that area (inclusive).

Item	Column 1	Column 2	Column 3	Column 4	Column 5	Column 6
no.	LEGL no.	DELWP region	DELWP district	Name of firewood collection area	Opening date	Closing date
1	LEGL./18-340	Grampians	Midlands	Daylesford – Leonards Hill – Sth Bullarto Road – Road Side Thinning	01/09/2021	30/11/2021
2	LEGL./18-344	Grampians	Midlands	Trentham – Firth Road – Road Side Thinning	01/09/2021	30/11/2021
3	LEGL./18-372	Grampians	Midlands	Beaufort – Farley Lane	01/09/2021	30/11/2021
4	LEGL./18-373	Grampians	Midlands	Beaufort – Carngham Road	01/09/2021	30/11/2021
5	LEGL./18-374	Grampians	Midlands	Mt Cole – Pumpkin Point – Road Side Collection	01/09/2021	30/11/2021
6	LEGL./20-012	Grampians	Midlands	Creswick - Niggle Road	01/09/2021	30/11/2021
7	LEGL./20-253	Grampians	Midlands	Ross Creek – Corio Dam Road	01/09/2021	30/11/2021
8	LEGL./20-256	Grampians	Midlands	Daylesford – Old Blackwood Road – Road Side Thinning	01/09/2021	30/11/2021
9	LEGL./20-257	Grampians	Midlands	Daylesford – Mill Road – Road Side Thinning	01/09/2021	30/11/2021
10	LEGL./20-260	Grampians	Midlands	Beaufort – Box Track	01/09/2021	30/11/2021
11	LEGL./21-115	Grampians	Midlands	Snake Valley – Nunns Road – Road Side Collection	01/09/2021	30/11/2021
12	LEGL./21-116	Grampians	Midlands	Ross Creek – Italian Gully – Road Side Collection	01/09/2021	30/11/2021

13	LEGL./21-613	Grampians	Midlands	Enfield – Hansons Road – Roadside Collection	01/09/2021	30/11/2021
14	LEGL./21-615	Grampians	Midlands	Enfield – Drevers Road – Roadside Collection	01/09/2021	30/11/2021
15	LEGL./21-616	Grampians	Midlands	Lal Lal – Mount Doran Road – Roadside Collection	01/10/2021	30/11/2021
16	LEGL./21-617	Grampians	Midlands	Beaufort – Buckingham Creek – Road Side Collection	01/09/2021	30/11/2021
17	LEGL./21-618	Grampians	Midlands	Mt Cole – Victoria Hill – Roadside Collection	01/09/2021	30/11/2021
18	LEGL./21-619	Grampians	Midlands	Mt Cole – Lower Wimmera Road – Roadside Collection	01/09/2021	30/11/2021
19	LEGL./21-620	Grampians	Midlands	Beaufort – Amphitheatre – Roadside Collection	01/09/2021	30/11/2021
20	LEGL./21-621	Grampians	Midlands	Macedon – Finger Post Road – Roadside Collection	01/09/2021	30/11/2021
21	LEGL./21-622	Grampians	Midlands	Barkstead – Roadside Collection	01/09/2021	30/11/2021
22	LEGL./17-002	Grampians	Wimmera	Brynterion Plantation	01/09/2021	30/11/2021
23	LEGL./17-005	Grampians	Wimmera	Wail East Sugar Gum Plantation	01/09/2021	30/11/2021
24	LEGL./18-350	Grampians	Wimmera	Balmoral – Telangatuk Rd	01/09/2021	30/11/2021
25	LEGL./19-204	Grampians	Wimmera	Barrett – Dogwood Road	01/09/2021	30/11/2021
26	LEGL./20-342	Grampians	Wimmera	Wail – Broken Dam	01/09/2021	30/11/2021
27	LEGL./21-625	Grampians	Wimmera	Stawell – Navarre Road	01/09/2021	30/11/2021
28	LEGL./21-626	Grampians	Wimmera	Bringalbert	01/09/2021	30/11/2021

Notes

- 1. The information in columns 2, 3 and 4 of the table is for information only.
- 2. **DELWP** means Department of Environment, Land, Water and Planning.
- 3. The legal plan of any firewood collection area may be obtained from the Central Plan Office of the Department of Environment, Land, Water and Planning see https://www.landata.vic.gov.au> select Central Plan Office, and LEGL Plan. Maps of firewood collection areas that are open from time to time may be obtained from www.ffm.vic.gov.au
- 4. There are no firewood collection areas open outside the firewood collection seasons as defined in the **Forests Act 1958**.

Dated 20 August 2021

TONY J. ENGLISH Director Forest and Fire Operations, Deputy Chief Fire Officer, Grampians Region Department of Environment, Land, Water and Planning as delegate of the Secretary to the Department of Environment, Land, Water and Planning

Forests Act 1958

DETERMINATION OF FIREWOOD COLLECTION AREAS

I, Aaron Kennedy, Deputy Chief Fire Officer, Hume Region, Department of Environment, Land, Water and Planning, make the following determination under section 57U of the **Forests Act 1958**.

Definitions

In this determination and with reference to a numbered item in the table in the determination:

- (a) *closing date*, being the date of revocation of the determination of a firewood collection area, means the date specified in column 6 of the item;
- (b) *opening date*, being the date on which the determination of a firewood collection area comes into operation, means the date specified in column 5 of the item or, if no date is specified, the date on which this determination is published in the Government Gazette.

Determination

Each area of State forest shown hatched on a plan lodged in the Central Plan Office of the Department of Environment, Land, Water and Planning, the number of which is shown in column 1 of an item in the table in this determination, is a firewood collection area for the purposes of section 57U of the **Forests Act 1958**, effective from the opening date for that area until the closing date for that area (inclusive).

	Column 1	Column 2	Column 3	Column 4	Column 5	Column 6
Item no.	LEGL no.	DELWP region	DELWP district	Name of firewood collection area	Opening date	Closing date
1	LEGL./17-466	Hume	Goulburn	Bakers Creek Roadside Firewood	1/09/2021	30/11/2021
2	LEGL./21-656	Hume	Goulburn	Barjarg Road	1/09/2021	30/11/2021
3	LEGL./21-655	Hume	Goulburn	Black Creek Track	1/09/2021	30/11/2021
4	LEGL./20-422	Hume	Goulburn	Carters Roadside Firewood	1/09/2021	30/11/2021
5	LEGL./21-658	Hume	Goulburn	Doctors Creek	1/09/2021	30/11/2021
6	LEGL./18-013	Hume	Goulburn	Doughty Road Firewood	1/09/2021	30/11/2021
7	LEGL./20-325	Hume	Goulburn	DSM Roadside Firewood	1/09/2021	30/11/2021
8	LEGL./17-472	Hume	Goulburn	Duncans Firewood	1/09/2021	30/11/2021
9	LEGL./17-473	Hume	Goulburn	Eildon Road Firewood	1/09/2021	30/11/2021
10	LEGL./20-402	Hume	Goulburn	Fair Weather Track 2	1/09/2021	30/11/2021
11	LEGL./21-644	Hume	Goulburn	Frenchmans Gap Firewood	1/09/2021	30/11/2021
12	LEGL./21-657	Hume	Goulburn	Harpers 1	1/09/2021	30/11/2021
13	LEGL./20-420	Hume	Goulburn	Lima East Mt Albert	1/09/2021	30/11/2021

Table - Firewood collection areas

14	LEGL./17-479	Uumo	Goulburn	Merton Road	1/09/2021	30/11/2021
14	LEGL./1/-4/9	Hume	Gouldurn	Firewood	1/09/2021	50/11/2021
15	LEGL./20-421	Hume	Goulburn	Old Tolmie roadside firewood	1/09/2021	30/11/2021
16	LEGL./17-481	Hume	Goulburn	Poletti Track Firewood	1/09/2021	30/11/2021
17	LEGL./17-482	Hume	Goulburn	Police Firewood	1/09/2021	30/11/2021
18	LEGL./20-423	Hume	Goulburn	Sappers Track	1/09/2021	30/11/2021
19	LEGL./17-484	Hume	Goulburn	Spring Creek Rd Firewood	1/09/2021	30/11/2021
20	LEGL./20-403	Hume	Goulburn	Strathbogie South Ruoaks	1/09/2021	30/11/2021
21	LEGL./20-404	Hume	Goulburn	Strathbogie South Tallangalook	1/09/2021	30/11/2021
22	LEGL./19-189	Hume	Goulburn	Tatong–Watchbox Creek Planned burn	1/09/2021	30/11/2021
23	LEGL./17-485	Hume	Goulburn	Tiger Hill Firewood	1/09/2021	30/11/2021
24	LEGL./20-327	Hume	Goulburn	Tiger Hill West Firewood	1/09/2021	30/11/2021
25	LEGL./20-401	Hume	Goulburn	Toombullup West Jones Track	1/09/2021	30/11/2021
26	LEGL./21-660	Hume	Goulburn	Warrenbayne Moonee Range West Planned burn	1/09/2021	30/11/2021
27	LEGL./17-487	Hume	Goulburn	Wilkinsons Firewood	1/09/2021	30/11/2021
28	LEGL./21-646	Hume	Murrindindi	15 Mile Road	1/09/2021	30/11/2021
29	LEGL./20-151	Hume	Murrindindi	Black Range	1/09/2021	30/11/2021
30	LEGL./20-407	Hume	Murrindindi	Blue Range Rd	1/09/2021	30/11/2021
31	LEGL./17-496	Hume	Murrindindi	Devastation Track	1/09/2021	30/11/2021
32	LEGL./21-652	Hume	Murrindindi	Disappointment	1/09/2021	30/11/2021
33	LEGL./21-648	Hume	Murrindindi	Dom Dom	1/09/2021	30/11/2021
34	LEGL./21-645	Hume	Murrindindi	Eildon– Warburton Rd	1/09/2021	30/11/2021
35	LEGL./21-649	Hume	Murrindindi	Gravel Pit	1/09/2021	30/11/2021
36	LEGL./20-154	Hume	Murrindindi	Gum Ck	1/09/2021	30/11/2021
37	LEGL./21-650	Hume	Murrindindi	Left Tk FRB	1/09/2021	30/11/2021
38	LEGL./17-499	Hume	Murrindindi	Little Wonder Road	1/09/2021	30/11/2021
39	LEGL./21-659	Hume	Murrindindi	Magazine	1/09/2021	30/11/2021

	11		, <u> </u>			
40	LEGL./21-651	Hume	Murrindindi	Martins Tk	1/09/2021	30/11/2021
41	LEGL./20-410	Hume	Murrindindi	Marysville Town Firebreak Sth	1/09/2021	30/11/2021
42	LEGL./20-152	Hume	Murrindindi	Mt Despair	1/09/2021	30/11/2021
43	LEGL./18-327	Hume	Murrindindi	Mt Robertson Road FCA	1/09/2021	30/11/2021
44	LEGL./21-647	Hume	Murrindindi	Old Coach	1/09/2021	30/11/2021
45	LEGL./18-318	Hume	Murrindindi	Pheasant Way	1/09/2021	30/11/2021
46	LEGL./21-654	Hume	Murrindindi	Tallarook	1/09/2021	30/11/2021
47	LEGL./17-502	Hume	Murrindindi	The Triangle	1/09/2021	30/11/2021
48	LEGL./18-022	Hume	Murrindindi	Toolangi roadside collection	1/09/2021	30/11/2021
49	LEGL./21-653	Hume	Murrindindi	Wandong Dry Ck	1/09/2021	30/11/2021
50	LEGL./20-399	Hume	Ovens	Ben Valley Track 02	1/09/2021	30/11/2021
51	LEGL./20-398	Hume	Ovens	Black Range Track 02	1/09/2021	30/11/2021
52	LEGL./20-320	Hume	Ovens	Bullocky Gully Block	1/09/2021	30/11/2021
53	LEGL./20-307	Hume	Ovens	Bungamero Carboor	1/09/2021	30/11/2021
54	LEGL./20-309	Hume	Ovens	Carboor Range Track	1/09/2021	30/11/2021
55	LEGL./20-313	Hume	Ovens	Dingle Block	1/09/2021	30/11/2021
56	LEGL./20-413	Hume	Ovens	Escarpment Road North	1/09/2021	30/11/2021
57	LEGL./20-414	Hume	Ovens	Escarpment Road South	1/09/2021	30/11/2021
58	LEGL./20-318	Hume	Ovens	Flagstaff Block	1/09/2021	30/11/2021
59	LEGL./20-415	Hume	Ovens	Hill Plantation	1/09/2021	30/11/2021
60	LEGL./20-317	Hume	Ovens	Kancoona Gap Track	1/09/2021	30/11/2021
61	LEGL./20-316	Hume	Ovens	Long Corner Creek Road	1/09/2021	30/11/2021
62	LEGL./20-417	Hume	Ovens	Maguir Road	1/09/2021	30/11/2021
63	LEGL./20-396	Hume	Ovens	Morses Creek 02	1/09/2021	30/11/2021
64	LEGL./20-419	Hume	Ovens	Mount Jack track 2	1/09/2021	30/11/2021
65	LEGL./20-310	Hume	Ovens	Moyhu Timber Reserve	1/09/2021	30/11/2021
66	LEGL./20-416	Hume	Ovens	Mt Emu	1/09/2021	30/11/2021
67	LEGL./20-418	Hume	Ovens	Ortlipp Road	1/09/2021	30/11/2021
68	LEGL./20-411	Hume	Ovens	Pyramid Hill Firetrail South	1/09/2021	30/11/2021

		·				·
69	LEGL./20-412	Hume	Ovens	Stony Top Track	1/09/2021	30/11/2021
70	LEGL./20-397	Hume	Ovens	Tawonga Gap Road South Block 02	1/09/2021	30/11/2021
71	LEGL./20-314	Hume	Ovens	Tawonga Gap Road North Block	1/09/2021	30/11/2021
72	LEGL./20-311	Hume	Ovens	Waters Lane	1/09/2021	30/11/2021
73	LEGL./20-330	Hume	Upper Murray	Bullhead Road FCA	1/09/2021	30/11/2021
74	LEGL./20-328	Hume	Upper Murray	Bullhead Roadside	1/09/2021	30/11/2021
75	LEGL./20-329	Hume	Upper Murray	Cravensville Roadside	1/09/2021	30/11/2021
76	LEGL./20-334	Hume	Upper Murray	Firebrace 02	1/09/2021	30/11/2021
77	LEGL./20-333	Hume	Upper Murray	Little Snowy Ck	1/09/2021	30/11/2021
78	LEGL./20-331	Hume	Upper Murray	Lockharts Gap Track – Roadside FCA	1/09/2021	30/11/2021
79	LEGL./20-332	Hume	Upper Murray	Red Stringy Firewood Depot	1/09/2021	30/11/2021

Notes

- 1. The information in columns 2, 3 and 4 of the table is for information only.
- 2. **DELWP** means Department of Environment, Land, Water and Planning.
- 3. The legal plan of any firewood collection area may be obtained from the Central Plan Office of the Department of Environment, Land, Water and Planning see https://www.landata.vic.gov.au, select Central Plan Office, and LEGL Plan. Maps of firewood collection areas that are open from time to time may be obtained from <www.ffm.vic.gov.au,
- 4. There are no firewood collection areas open outside the firewood collection seasons as defined in the Forests Act 1958.

Dated 23 August 2021

AARON KENNEDY Deputy Chief Fire Officer, Hume Region Department of Environment, Land, Water and Planning as delegate of the Secretary to the Department of Environment, Land, Water and Planning

Forests Act 1958

DETERMINATION OF FIREWOOD COLLECTION AREAS

I, Paul Bates, Acting Deputy Chief Fire Officer, Loddon Mallee Region, Department of Environment, Land, Water and Planning, make the following determination under section 57U of the Forests Act 1958.

Definitions

In this determination and with reference to the numbered item in the table in the determination:

- (a) *closing date*, being the date of revocation of the determination of the firewood collection area, means the date specified in column 6 of the item;
- (b) *opening date*, being the date on which the determination of the firewood collection area comes into operation, means the date specified in column 5 of the item.

Determination

Each area of State forest shown hatched on a plan lodged in the Central Plan Office of the Department of Environment, Land, Water and Planning, the number of which is shown in column 1 of the item in the table in this determination, is a firewood collection area for the purposes of section 57U of the **Forests Act 1958**, effective from the opening date for that area until the closing date for that area (inclusive).

Being satisfied that it is necessary to do so for management of the supply of fallen or felled trees for domestic use as firewood in the region of the State comprising the shires of Campaspe, Gannawarra, Loddon and Swan Hill Rural City Council, I specify that only the following classes of persons (or their nominees) may cut and take away fallen or felled trees in the firewood collection area:

- (a) residents of the Shire of Campaspe;
- (b) residents of the Shire of Gannawarra;
- (c) residents of the Shire of Loddon;
- (d) residents of the Swan Hill Rural City Council.

Item	Column 1	Column 2	Column 3	Column 4	Column 5	Column 6
no.	LEGL no.	DELWP region	DELWP district	Name of firewood collection area	Opening date	Closing date
1	21-637	Loddon Mallee	Murray Goldfields	Millar Road	1/09/2021	30/11/2021
2	21-111	Loddon Mallee	Murray Goldfields	Robertson Break	1/09/2021	30/11/2021

Table – Firewood collection areas

Notes

- 1. The information in columns 2, 3 and 4 of the table is for information only.
- 2. **DELWP** means Department of Environment, Land, Water and Planning.
- 3. The legal plan of any firewood collection area may be obtained from the Central Plan Office of the Department of Environment, Land, Water and Planning see https://www.landata.vic.gov.au. Maps of firewood collection areas that are open from time to time may be obtained from www.delwp.vic.gov.au/firewood
- 4. There are no firewood collection areas open outside the firewood collection seasons as defined in the Forests Act 1958.
- 5. When a class of person is specified in relation to the firewood collection area under this determination, it is an offence under section 57W of the **Forests Act 1958** for any person who is not a member of that class or their nominee to cut and take away fallen or felled trees from that area.

Dated 18 August 2021

PAUL BATES Acting Deputy Chief Fire Officer, Loddon Mallee Region Department of Environment, Land, Water and Planning as delegate of the Secretary to the Department of Environment, Land, Water and Planning

Forests Act 1958

DETERMINATION OF FIREWOOD COLLECTION AREAS

I, Paul Bates, Acting Deputy Chief Fire Officer, Loddon Mallee Region, Department of Environment, Land, Water and Planning, make the following determination under section 57U of the **Forests Act 1958**.

Definitions

In this determination and with reference to a numbered item in the table in the determination:

- (a) *closing date*, being the date of revocation of the determination of a firewood collection area, means the date specified in column 6 of the item;
- (b) *opening date*, being the date on which the determination of a firewood collection area comes into operation, means the date specified in column 5 of the item or, if no date is specified, the date on which this determination is published in the Government Gazette.

Determination

Each area of State forest shown hatched on a plan lodged in the Central Plan Office of the Department of Environment, Land, Water and Planning, the number of which is shown in column 1 of an item in the table in this determination, is a firewood collection area for the purposes of section 57U of the **Forests Act 1958**, effective from the opening date for that area until the closing date for that area (inclusive).

Item	Column 1	Column 2	Column 3	Column 4	Column 5	Column 6
no.	LEGL no.	DELWP region	DELWP district	Name of firewood collection area	Opening date	Closing date
1	20-007	Loddon Mallee	Murray Goldfields	Alfs Dam	1/09/2021	30/11/2021
2	21-635	Loddon Mallee	Murray Goldfields	Berrys Lane	1/09/2021	30/11/2021
3	21-108	Loddon Mallee	Murray Goldfields	Bulldog	1/09/2021	30/11/2021
4	20-264	Loddon Mallee	Murray Goldfields	Cains North C	1/09/2021	30/11/2021
5	21-109	Loddon Mallee	Murray Goldfields	Graveyard	1/09/2021	30/11/2021
6	20-275	Loddon Mallee	Murray Goldfields	Hankin Track	1/09/2021	30/11/2021
7	20-280	Loddon Mallee	Murray Goldfields	Harper Norman DFW	1/09/2021	30/11/2021
8	21-628	Loddon Mallee	Murray Goldfields	Hill Track	1/09/2021	30/11/2021
9	20-069	Loddon Mallee	Murray Goldfields	M2 Track	1/09/2021	30/11/2021
10	20-274	Loddon Mallee	Murray Goldfields	Malakoff Track	1/09/2021	30/11/2021
11	20-281	Loddon Mallee	Murray Goldfields	McNutt South	1/09/2021	30/11/2021
12	20-273	Loddon Mallee	Murray Goldfields	Miles Loop	1/09/2021	30/11/2021

Table - Firewood collection areas

13	21-631	Loddon Mallee	Murray Goldfields	Mount Hooghly – White Tk	1/09/2021	30/11/2021
14	21-632	Loddon Mallee	Murray Goldfields	Old Place Road	1/09/2021	30/11/2021
15	21-633	Loddon Mallee	Murray Goldfields	Percydale – Fraser Tk	1/09/2021	30/11/2021
16	20-269	Loddon Mallee	Murray Goldfields	Railway – Heathcote	1/09/2021	13/11/2021
17	20-276	Loddon Mallee	Murray Goldfields	Smiths	1/09/2021	30/11/2021
18	21-630	Loddon Mallee	Murray Goldfields	South German	1/09/2021	30/11/2021
19	21-629	Loddon Mallee	Murray Goldfields	Traceys Track	1/09/2021	30/11/2021
20	20-266	Loddon Mallee	Murray Goldfields	United Lucknow – Stovewood	1/09/2021	30/11/2021
21	20-010	Loddon Mallee	Murray Goldfields	Wellsford B	1/09/2021	30/11/2021
22	21-106	Loddon Mallee	Murray Goldfields	Wellsford C	1/09/2021	30/11/2021

Notes

- 1. The information in columns 2, 3 and 4 of the table is for information only.
- 2. DELWP means Department of Environment, Land, Water and Planning.
- 3. The legal plan of any firewood collection area may be obtained from the Central Plan Office of the Department of Environment, Land, Water and Planning see https://www.landata.vic.gov.au, select Central Plan Office, and LEGL Plan. Maps of firewood collection areas that are open from time to time may be obtained from <www.delwp.vic.gov.au/firewood>
- 4. There are no firewood collection areas open outside the firewood collection seasons as defined in the Forests Act 1958.

Dated 18 August 2021

PAUL BATES Acting Deputy Chief Fire Officer, Loddon Mallee Department of Environment, Land, Water and Planning as delegate of the Secretary to the Department of Environment, Land, Water and Planning

Forests Act 1958

DETERMINATION OF FIREWOOD COLLECTION AREAS

I, Victor Teoh, Acting Deputy Chief Fire Officer, Port Phillip Region, Department of Environment, Land, Water and Planning, make the following determination under section 57U of the **Forests Act 1958**. **Definitions**

In this determination and with reference to a numbered item in the table in the determination:

- (a) *closing date*, being the date of revocation of the determination of a firewood collection area, means the date specified in column 6 of the item;
- (b) *opening date*, being the date on which the determination of a firewood collection area comes into operation, means the date specified in column 5 of the item or, if no date is specified, the date on which this determination is published in the Government Gazette.

Determination

Each area of State forest shown hatched on a plan lodged in the Central Plan Office of the Department of Environment, Land, Water and Planning, the number of which is shown in column 1 of an item in the table in this determination, is a firewood collection area for the purposes of section 57U of the **Forests Act 1958**, effective from the opening date for that area until the closing date for that area (inclusive).

Item	Column 1	Column 2	Column 3	Column 4	Column 5	Column 6
no.	LEGL no.	DELWP region	DELWP district	Name of firewood collection area	Opening date	Closing date
1	LEGL./20-082	Port Phillip	Yarra	Bunyip Rd	01/09/2021	30/11/2021
2	LEGL./20-305	Port Phillip	Yarra	Limberlost Rd By-product	01/09/2021	30/11/2021
3	LEGL./21-595	Port Phillip	Yarra	McMahons	01/09/2021	30/11/2021
4	LEGL./21-740	Port Phillip	Yarra	Mississippi	01/09/2021	30/11/2021
5	LEGL./21-739	Port Phillip	Yarra	Mt Bride	01/09/2021	30/11/2021
6	LEGL./21-121	Port Phillip	Yarra	Pauls Range	01/09/2021	30/11/2021
7	LEGL./20-087	Port Phillip	Yarra	Powelltown North	01/09/2021	30/11/2021
8	LEGL./21-594	Port Phillip	Yarra	Powelltown South	01/09/2021	30/11/2021
9	LEGL./21-593	Port Phillip	Yarra	Torbets	01/09/2021	30/11/2021
10	LEGL./20-081	Port Phillip	Yarra	West of Whites Corner	01/09/2021	30/11/2021

Table – Firewood collection areas

Notes

- 1. The information in columns 2, 3 and 4 of the table is for information only.
- 2. **DELWP** means Department of Environment, Land, Water and Planning.
- 3. The legal plan of any firewood collection area may be obtained from the Central Plan Office of the Department of Environment, Land, Water and Planning see https://www.landata.vic.gov.au> select Central Plan Office, and LEGL Plan. Maps of firewood collection areas that are open from time to time may be obtained from <www.ffm.vic.gov.au/firewood>.
- 4. There are no firewood collection areas open outside the firewood collection seasons as defined in the Forests Act 1958.

Dated 23 August 2021

VICTOR TEOH Acting Deputy Chief Fire Officer, Port Phillip Region Department of Environment, Land, Water and Planning as delegate of the Secretary to the Department of Environment, Land, Water and Planning

Health Complaints Act 2016

Section 90

INTERIM PROHIBITION ORDER

This Interim Prohibition Order is made pursuant to section 90 of the Health Complaints Act 2016.

The Health Complaints Commissioner (Commissioner) has made this Interim Prohibition Order because the Commissioner reasonably believes that the general health service provider named below has contravened a code of conduct applying to the general health service being provided and is satisfied that it is necessary to make this order to avoid a serious risk to the health, safety or welfare of the public.

Name of the general health service provider on whom the Interim Prohibition Order is imposed:	Jam Beauty Clinic operating in Melbourne in the State of Victoria.		
Date this Interim Prohibition Order takes effect:	13 August 2021		
Date on which this Interim Prohibition Order expires:	An Interim Prohibition Order can remain in force for up to 12 weeks. This Interim Prohibition Order will remain in force until 5 November 2021 while an investigation is conducted unless it is revoked before that date.		
Effect of this Interim Prohibition Order:	 The general health service provider named above must not, directly or indirectly: advertise or cause to be advertised, offer or cause to be offered, provide or cause to be provided, or establish, direct or otherwise operate any business that either advertises, offers or provides (or causes to be advertised, offered or provided) any general health service, paid or otherwise, in a clinical or non-clinical capacity. The general health service provider named above must prominently display a copy of this Interim Prohibition Order at any premises where they provide any general health service and must ensure that it is easily visible to the public. The general health service provider named above must prominently publish a copy of this Interim Prohibition Order on the homepage of any website or social media platform they use to promote themselves or the supply of any goods or services, including but not limited to: Jambyjisunlee.business.site Jambyjisunlee.wixsite.com/melb https://cafe.naver.com/kangaroo 		

In this Interim Prohibition Order 'general health service' and 'general health service provider' have the same meaning as in section 3 of the **Health Complaints Act 2016**.

This Interim Prohibition Order takes effect on the service of the order on the general health service provider to whom it applies.

This Order will be published in the Victoria Government Gazette and on the internet site of the Health Complaints Commissioner, www.hcc.vic.gov.au

KAREN CUSACK Health Complaints Commissioner

Health Complaints Act 2016 Section 90

INTERIM PROHIBITION ORDER

This Interim Prohibition Order is made pursuant to section 90 of the Health Complaints Act 2016.

The Health Complaints Commissioner (Commissioner) has made this Interim Prohibition Order because the Commissioner reasonably believes that the general health service provider named below has contravened a code of conduct applying to the general health service being provided and is satisfied that it is necessary to make this order to avoid a serious risk to the health, safety or welfare of the public.

P	
Name of the general health service provider on whom the Interim Prohibition Order is imposed:	Jisun Lee (ABN 51 612 239 088) of Melbourne in the State of Victoria who also trades as Jam by jambyjisunlee (30 April 2019); and J.A.M@beauty clinic (21 September 2018).
Date this Interim Prohibition Order takes effect:	13 August 2021
Date on which this Interim Prohibition Order expires:	An Interim Prohibition Order can remain in force for up to 12 weeks. This Interim Prohibition Order will remain in force until 5 November 2021 while an investigation is conducted unless it is revoked before that date.
Effect of this Interim Prohibition Order:	1. The general health service provider named above must not, directly or indirectly:
	a. advertise or cause to be advertised,
	b. offer or cause to be offered,
	c. provide or cause to be provided, or
	 d. establish, direct or otherwise operate any business that either advertises, offers or provides (or causes to be advertised, offered or provided)
	any general health service, paid or otherwise, in a clinical or non-clinical capacity.
	2. The general health service provider named above must prominently display a copy of this Interim Prohibition Order at any premises where they provide any general health service and must ensure that it is easily visible to the public.
	3. The general health service provider named above must prominently publish a copy of this Interim Prohibition Order on the homepage of any website or social media platform they use to promote themselves or the supply of any goods or services, including but not limited to:
	• Jambyjisunlee.business.site
	• Jambyjisunlee.wixsite.com/melb
	• https://cafe.naver.com/kangaroo

In this Interim Prohibition Order 'general health service' and 'general health service provider' have the same meaning as in section 3 of the **Health Complaints Act 2016**.

This Interim Prohibition Order takes effect on the service of the order on the general health service provider to whom it applies.

This Order will be published in the Victoria Government Gazette and on the internet site of the Health Complaints Commissioner, www.hcc.vic.gov.au

FORM 7

Regulation 16

Land Acquisition and Compensation Act 1986

Notice of Acquisition

Compulsory Acquisition of Interest in Land

Ringwood JV Pty Ltd ACN 167 238 584 declares that by this notice it acquires the following interest in the land described as Common Property 1 on Plan of Subdivision PS409063W being the land contained in Certificate of Title Volume 11030 Folio 790:

An easement for water supply, gas supply and telecommunications through the area marked E-1 on the Plan of Creation of Easement prepared by Peter Brown, licensed surveyor, Parossien Grant & Associates Pty Ltd (ref. S15136COE version 2) a copy of which is annexed to this notice as Annexure A, leave for which has been granted by the Victorian Civil and Administrative Tribunal by order dated 10 December 2020.

The acquisition is made pursuant to section 36(2)(a) of the **Subdivision Act 1988** for the purpose of providing adequate servicing to the land contained in Certificate of Title Volume 11170 Folio 273.

A notice of intention to acquire the interest in the land was served on Owners Corporation 1 on PS409063W on 3 March 2021.

Published with the authority of Ringwood JV Pty Ltd ACN 167 238 584:

See Annexure A – Plan of Creation of Easement.

For and on behalf of Ringwood JV Pty Ltd ACN 167 238 584

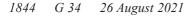
Signed: HENRY RZECHTA

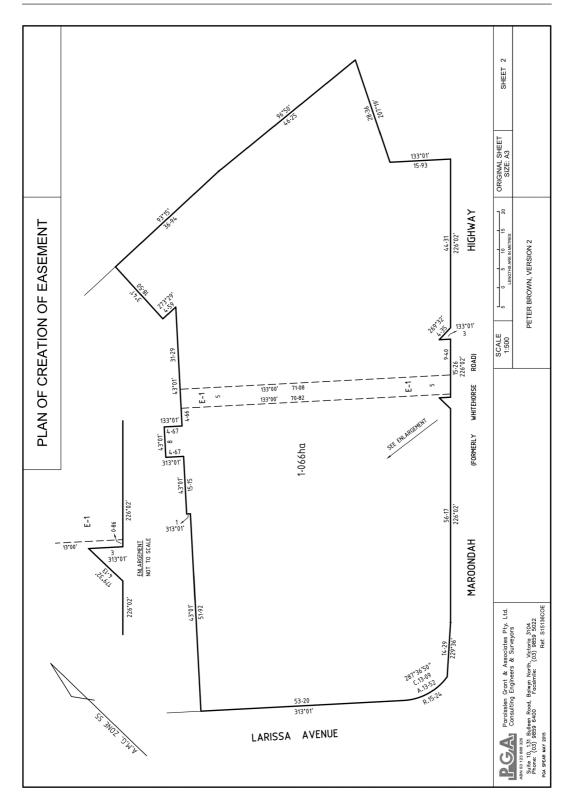
Name: Henry Rzechta

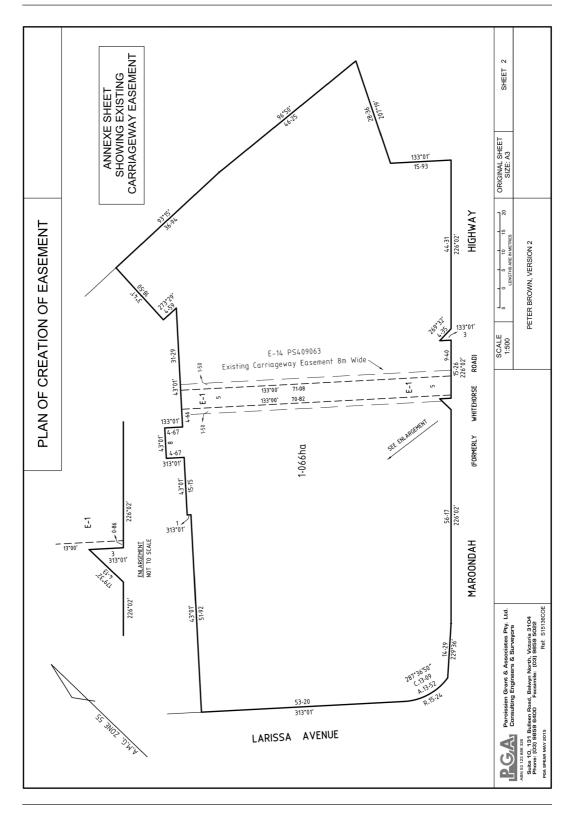
Date 18 August 2021

PLAN OF CREATION OF EASEMENT			ENT ED	ITION 1		
LOCATION OF LAND			С	COUNCIL NAME: MAROONDAH CITY COUNCIL		
PARISH: RINGWOOD						
TOWNSHIP:						
SECTION:						
	DTMENT: 19 (PART)					
TITLE REFER	ENCE: Volume 11030 Folio 790					
	EFERENCE: COMMON PROPER PS409063W					
POSTAL ADD (at time of subdiv			AY			
MGA CO-ORE	DINATES: E: 344670	ZONE: 5	5			
(of approx centre in plan)	of land N: 5813630	GDA 94				
n pian)						
DEPTH LIMITATI	ION 15.24m BELOW THE SURFACE				NOTATIONS	
SURVEY: This plan is not t	based on survey.		PURPO	SE OF PLAN		
	been connected to permanent marks No(s).				AN IS TO CREATE EA OPERTY No.1 ON PS	
	irvey Area No			F EASEMENT CF		409063₩.
				DS FOR EASEME		
						STRATIVE TRIBUNAL MADE 019 GRANTING LEAVE TO
						CTION 36(1A) OF THE
			SUBDIV	ISION ACT 1988.		
			SUBDIV	ISION ACT 1988.		
			SUBDIV	ISION ACT 1988.		
			SUBDIV	ISION ACT 1988.		
			SUBDIV	ISION ACT 1988.		
			SUBDIV	ISION ACT 1988.		
			SUBDIV	ISION ACT 1988.		
			SUBDIV	ISION ACT 1988.		
			SUBDIV	ISION ACT 1988.		
	LEGEND: A - Appurtenant E		SUBDIV SEMENT INFORM	ATION	ng Easement (Road)	
	LEGEND: A - Appurtenant E		EMENT INFORM	ATION	ng Easement (Road)	
Easement Reference	LEGEND: A - Appurtenant E Purpose		EMENT INFORM	ATION	ng Easement (Road) Land Benefited	/In Favour Of
Reference E-1	Purpose WATER SUPPLY	Width (Metres) 5m	SEMENT INFORM, - Encumbering Easemen Origin THIS PLAN	ATION	Land Benefited	EY WATER
E-1 E-1	Purpose WATER SUPPLY GAS SUPPLY	Width (Metres) 5m 5m	EMENT INFORM/ - Encumbering Easemen Origin THIS PLAN THIS PLAN	ATION	Land Benefited YARRA VALL MULTINE	EY WATER ET GAS
Reference E-1	Purpose WATER SUPPLY	Width (Metres) 5m	SEMENT INFORM, - Encumbering Easemen Origin THIS PLAN	ATION	Land Benefited	EY WATER ET GAS
Reference E-1 E-1	Purpose WATER SUPPLY GAS SUPPLY	Width (Metres) 5m 5m	EMENT INFORM/ - Encumbering Easemen Origin THIS PLAN THIS PLAN	ATION	Land Benefited YARRA VALL MULTINE	EY WATER ET GAS
E-1 E-1	Purpose WATER SUPPLY GAS SUPPLY	Width (Metres) 5m 5m	EMENT INFORM/ - Encumbering Easemen Origin THIS PLAN THIS PLAN	ATION	Land Benefited YARRA VALL MULTINE	EY WATER ET GAS
E-1 E-1	Purpose WATER SUPPLY GAS SUPPLY	Width (Metres) 5m 5m	EMENT INFORM/ - Encumbering Easemen Origin THIS PLAN THIS PLAN	ATION	Land Benefited YARRA VALL MULTINE	EY WATER ET GAS
E-1 E-1	Purpose WATER SUPPLY GAS SUPPLY	Width (Metres) 5m 5m	EMENT INFORM/ - Encumbering Easemen Origin THIS PLAN THIS PLAN	ATION	Land Benefited YARRA VALL MULTINE	EY WATER ET GAS
E-1 E-1	Purpose WATER SUPPLY GAS SUPPLY	Width (Metres) 5m 5m	EMENT INFORM/ - Encumbering Easemen Origin THIS PLAN THIS PLAN	ATION	Land Benefited YARRA VALL MULTINE	EY WATER ET GAS
E-1 E-1	Purpose WATER SUPPLY GAS SUPPLY	Width (Metres) 5m 5m	EMENT INFORM/ - Encumbering Easemen Origin THIS PLAN THIS PLAN	ATION	Land Benefited YARRA VALL MULTINE	EY WATER ET GAS
E-1 E-1	Purpose WATER SUPPLY GAS SUPPLY	Width (Metres) 5m 5m 5m	EMENT INFORM, - Encumbering Easemen Origin THIS PLAN THIS PLAN THIS PLAN	ATION R - Encumberi	Land Benefited YARRA VALL MULTINE LOT B ON P	EY WATER ET GAS
Reference E-1 E-1	Purpose WATER SUPPLY GAS SUPPLY TELECOMMUNICATIONS	Width (Metres) 5m 5m 5m	SEMENT INFORM, - Encumbering Easemen Origin THIS PLAN THIS PLAN THIS PLAN THIS PLAN SERIE REF: S151360	ATION t R - Encumberi	Land Benefited YARRA VALL MULTINE	EY WATER ET GAS
Reference E-1 E-1 E-1	Purpose WATER SUPPLY GAS SUPPLY TELECOMMUNICATIONS	Width (Metres) 5m 5m 5m 5m 5m	SEMENT INFORM/ - Encumbering Easemen Origin THIS PLAN THIS PLAN THIS PLAN THIS PLAN SEFILE REF: S151366 Versior	ATION t R - Encumberi	Land Benefited YARRA VALL MULTINE LOT B ON P	EY WATER ET GAS SS24840G
Reference E-1 E-1 E-1	Purpose WATER SUPPLY GAS SUPPLY TELECOMMUNICATIONS	Width (Metres) 5m 5m 5m 5m 5m	SEMENT INFORM, - Encumbering Easemen Origin THIS PLAN THIS PLAN THIS PLAN THIS PLAN SERIE REF: S151360	ATION R - Encumberin COE 2	Land Benefited YARRA VALL MULTINE LOT B ON P	EY WATER ET GAS S524840G

Annexure A – Plan of Creation of Easement







Road Safety Act 1986

ORDER UNDER SECTION 98 **ROAD SAFETY ACT 1986** EXTENDING PROVISIONS TO THE PARK AND RIDE FACILITIES AT DONNYBROOK RAILWAY STATION

I, Fatima Mohamed, Acting Executive Director, Metro North West, delegate of the Minister for Roads and Road Safety, under section 98 of the Road Safety Act 1986 (the Act), by this Order extend the application of -

(a) sections 17A, 33I, 33J, 59, 64, 65, 65A, 65C, 76, 77, 99 and 100 of the Act; and

(b) Parts 6AA and 7 of the Act; and

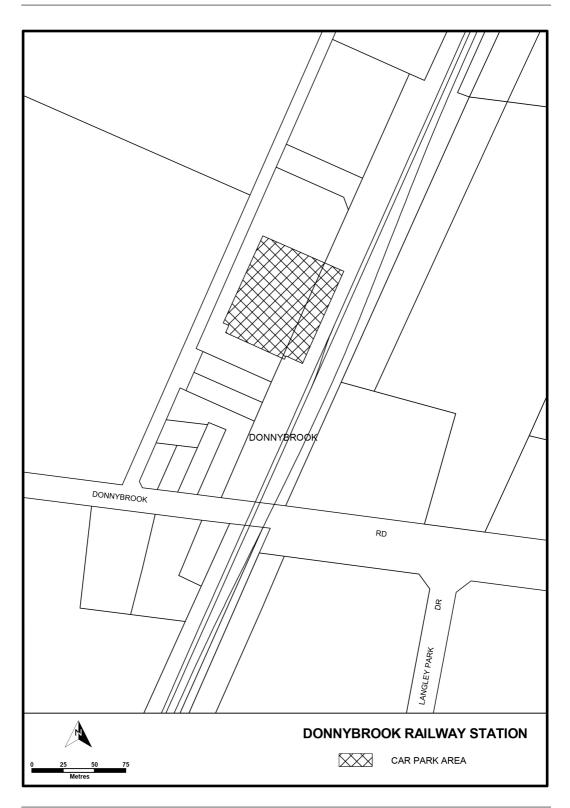
(c) the Road Safety Road Rules 2017; and

(d) Parts 6 to 9 of, and Schedules 6 and 7 to, the Road Safety (General) Regulations 2019 -

to the off-street parking facilities and parking access roads located at Donnybrook Railway Station, particulars of which are shown hatched in the attached plan.

Dated 30 July 2021

FATIMA MOHAMED Acting Executive Director Metro North West Department of Transport



Road Safety Act 1986

ORDER UNDER SECTION 98 **ROAD SAFETY ACT 1986** EXTENDING PROVISIONS TO THE PARK AND RIDE FACILITIES AT WALLAN RAILWAY STATION

I, Fatima Mohamed, Acting Executive Director, Metro North West, delegate of the Minister for Roads and Road Safety, under section 98 of the Road Safety Act 1986 (the Act), by this Order extend the application of -

(a) sections 17A, 33I, 33J, 59, 64, 65, 65A, 65C, 76, 77, 99 and 100 of the Act; and

(b) Parts 6AA and 7 of the Act; and

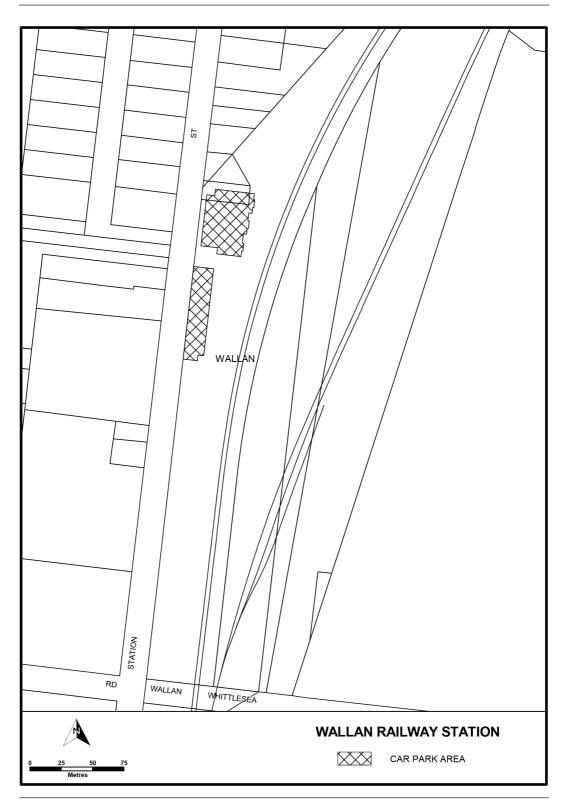
(c) the Road Safety Road Rules 2017; and

(d) Parts 6 to 9 of, and Schedules 6 and 7 to, the Road Safety (General) Regulations 2019 -

to the off-street parking facilities and parking access roads located at Wallan Railway Station, particulars of which are shown hatched in the attached plan.

Dated 30 July 2021

FATIMA MOHAMED Acting Executive Director Metro North West Department of Transport



Land Act 1958

DOCKLAND STUDIOS MELBOURNE PTY LTD (ACN 101 578 303)

Notice is hereby given that Docklands Studios Melbourne Pty Ltd (ACN 101 578 303) has applied to lease, pursuant to section 134 of the Land Act 1958, for a term of four (4) years, Crown Land being part of Crown Allotment 2052 at West Melbourne, City of Melbourne, Parish of Melbourne North, formerly referred to as Crown Allotment 2012, Parish of Doutta Galla and Crown Allotment 2005, at West Melbourne, City of Melbourne, Parish of Melbourne North containing 8478 square metres (more or less) as a site for 'Operation of a film and television studio on the Premises in accordance with the Loan Agreement, and associated purposes including warehousing.'

Water Act 1989

DIRECTIONS OF THE MINISTER AS TO RECONFIGURATION PLANS FOR THE GMW WATER EFFICIENCY PROJECT

I, Richard Wynne, Acting Minister for Water, as Minister administering the **Water Act 1989**, issue the following Directions.

Commencement

1. These Directions come into effect on the date they are published in the Government Gazette.

Authorising Provision

2. These Directions are issued under section 161E of the Act.

Application

3. These Directions apply to any reconfiguration plan prepared by GMW under Part 7A of the Act, as a consequence of the GMW Water Efficiency Project.

Definitions

4. 'Act' means the Water Act 1989;

'GMW' means the Goulburn-Murray Rural Water Corporation.

Adoption of reconfiguration plan

- 5. Before adopting a reconfiguration plan under section 161F of the Act, GMW must:
 - (a) give a copy of the reconfiguration plan that GMW proposes to adopt with respect to a property (a **draft final reconfiguration plan**) to:
 - (i) the owner of that property if irrigation delivery to that property is proposed to be terminated by implementing the draft final reconfiguration plan; and
 - (ii) any other property owner who, in GMW's opinion, might be affected by implementing the draft final reconfiguration plan; and
 - (iii) any other persons or bodies who, in GMW's opinion, have a relevant interest; and
 - (b) invite the persons and bodies referred to in Direction 5(a) to make a submission to GMW within a specified period of time, being not less than 30 days from the date of the invitation; and
 - (c) consider any submissions made by those persons and bodies.
- 6. On adopting a reconfiguration plan under section 161F of the Act, GMW must provide a copy of the reconfiguration plan to the Minister.

Dated: 20 August 2021

RICHARD WYNNE MP Acting Minister for Water

Water Act 1989

DECLARATION OF SERVICED PROPERTIES

For the purposes of section 144 of the **Water Act 1989** Goulburn Valley Region Water Corporation (trading as Goulburn Valley Water), declares it has made provision for water and/or sewerage services to the following lots commencing 30 September 2021:

Potable Water and Sewerage

Lots 1–2, PS849458Q; 278 Hogan Street, Tatura

Lots 1-2, PS743630V; 13 Cornish Street, Shepparton

Lots 1–2, PS827431L; 102 The Boulevard and 5 Martin Court, Shepparton

Lots 1188-1191, 1268-1269, 1284, 1300, 1373-1375, PS837376K;

7720 Goulburn Valley Highway, Kialla

Lots 1–14, S2, PS838275L; 1 Union Street, Kilmore

Lots 3-4, PS826749H/S2; 7 Glanville Drive, Kilmore

Lots 5-6, PS826749H/S3; 7 Glanville Drive, Kilmore

Lots 1-3, PS834930B; 32 Kings Road, Marysville

Lots 1-34; PS827757D; McGregor Avenue, Nagambie

Lots 1-2, PS834044D; 19 Hunter Street, Euroa

Lots 1-2, PS838441V; 253-257 High Street, Nagambie

Potable Water only

Lots 1-2, PS803111Q; 68 Branjee Road, Euroa

For more information, telephone Goulburn Valley Water on 1800 45 45 00.

Water Act 1989

NOTICE OF DECLARATION OF SERVICED PROPERTIES

Notice is hereby given that Westernport Water has made provision for water and/or recycled water and/or sewer services for the properties listed below. In accordance with section 144 of the **Water Act 1989**, these properties are now liable to be rated as serviced properties from 31 August 2021, or subject to the approval of subdivision.

Lot / Plan Numbers	Property Address	
Water and Sewer Services		
Lots 1 and 2 / PS837055G	23 Chapel Street, Cowes, Victoria 3922	
Lots 1 and 2 / PS843854P	7 Walker Street, Dalyston, Victoria 3922	
Lots 1 and 2 / PS843247M	5 Milton Street, Cape Woolamai, Victoria 3925	
Lots 1, 2 and 3 / PS837059X	524 Ventnor Beach Road, Ventnor, Victoria 3922	
Lots 1 and 2 / PS849744P	12 Second Avenue, Cape Woolamai, Victoria 3925	
Lots 901-911 / PS827503M Stage 9	Earlshall Drive, San Remo, Victoria 3925	
Lots 801-810 / PS827502P Stage 8	Earlshall Drive, San Remo, Victoria 3925	
Lots 1 and 2 / PS841069V	158 Thompson Avenue, Cowes, Victoria 3922	
Lots 1 and 2 / PS843868C	32–34 Hastings Street, Rhyll, Victoria 3923	

A copy of the notice and plans for the above are available for inspection at Westernport Water's Office, 2 Boys Home Road, Newhaven.

www.westernportwater.com.au

Water Act 1989

YARRA VALLEY WATER - DECLARATION OF SERVICED PROPERTIES

Pursuant to section 144 of the **Water Act 1989**, Yarra Valley Water declares the following land to be serviced property for the listed services from 27 August 2021.

Development Address/Estate Name	Stage/s	Plan of Subdivision Number	Suburb	Drinking Water	Recycled Water	Sewerage Services
Landrum North	10B	PS839274H	Wollert	Y	Y	Y
Platform Estate	5	PS821920C	Donnybrook	Y	Y	Y
Burley Park Estate	2	PS805009U/S2	Wollert	Y	Y	Y
Ooranya Estate	1	PS822831V	Beveridge	Y	Y	Y
Trijena Estate	9	PS822281F	Mickleham	Y	Y	Y
Highlands Estate	351	PS835694F	Mickleham	Y	Y	Y

This page was left blank intentionally

SUBORDINATELEGISLATIONACT1994 NOTICETHAT STATUTORY RULES ARE OBTAINABLE

Notice is hereby given under section 17(3) of the **Subordinate Legislation Act 1994** that the following Statutory Rules were first obtainable from TIMG Bookshop, Level 10, 575 Bourke Street, Melbourne 3000, on the date specified:

Street, merodunie 5000, on	the dute speethed.
101. Statutory Rule:	Magistrates' Court (Personal Safety Intervention Orders) Rules 2021
Authorising Act:	Magistrates' Court Act 1989 Personal Safety Intervention Orders Act 2010
Date first obtainable: Code D	18 August 2021
102. Statutory Rule:	Magistrates' Court Criminal Procedure Amendment Rules 2021
Authorising Act:	Magistrates' Court Act 1989
Date first obtainable: Code A	18 August 2021
103. Statutory Rule:	Commercial Tenancy Relief Scheme Regulations 2021
Authorising Act:	Commercial Tenancy Relief Scheme Act 2021
Date first obtainable: Code D	24 August 2021

PRICING FOR SPECIAL GAZETTE, PERIODICAL GAZETTE AND VICTORIAN LEGISLATION

Retail price varies according to the number of pages in each Victoria Government Special Gazette, Victoria Government Periodical Gazette and Victorian legislation. The table below sets out the prices that apply.

Price Code	No. of Pages (Including cover and blank pages)	Price*
А	1–16	\$4.22
В	17–32	\$6.33
С	33–48	\$8.65
D	49–96	\$13.61
Е	97–144	\$17.51
F	145–192	\$20.78
G	193–240	\$23.95
Н	241–288	\$25.43
Ι	289–352	\$28.70
J	353-416	\$33.44
K	417–480	\$38.19
L	481–544	\$44.52
М	545-608	\$50.90
Ν	609–672	\$56.28
0	673–736	\$63.62
Р	737–800	\$70.10
#Q	821-886	\$76.22
#R	887–950	\$81.29
#S	951–1016	\$86.83
#T	1017–1080	\$92.21
#U	1081–1146	\$97.75
#V	1147–1210	\$103.50
#W	1211–1276	\$108.88
#X	1277–1340	\$114.78
#Y	1341–1406	\$119.95

Price Code	No. of Pages (Including cover and blank pages)	Price*
#Z	1407–1470	\$125.60
#ZA	1471–1536	\$131.56
#ZB	1537–1610	\$136.57
#ZC	1611–1666	\$142.32
#ZD	1667–1730	\$147.70
#ZE	1731–1796	\$153.66
#ZF	1797–1860	\$159.20
#ZG	1861–1926	\$164.42
#ZH	1927–1990	\$170.38
#ZI	1991–2056	\$175.76

* All prices include GST # Printed as two volumes

ive

The *Victoria Government Gazette* is published by IVE Group Limited with the authority of the Government Printer for the State of Victoria

© State of Victoria 2021

This publication is copyright. No part may be reproduced by any process except in accordance with the provisions of the Copyright Act.

Address all enquiries to the Government Printer for the State of Victoria Level 2, 1 Macarthur Street Melbourne 3002 Victoria Australia

How To Order				
	Retail & Mail Sales	Victoria Government Gazette Ground Floor, Building 8, 658 Church Street, Richmond 3121		
		DX 106 Melbourne		
	Telephone	(03) 8523 4601		
	email	gazette@ivegroup.com.au		

Recommended Retail Price \$2.55 (includes GST)