

### Victoria Government Gazette

No. S 20 Tuesday 18 January 2022 By Authority of Victorian Government Printer



VICTORIA POLICE

### **Control of Weapons Act 1990**

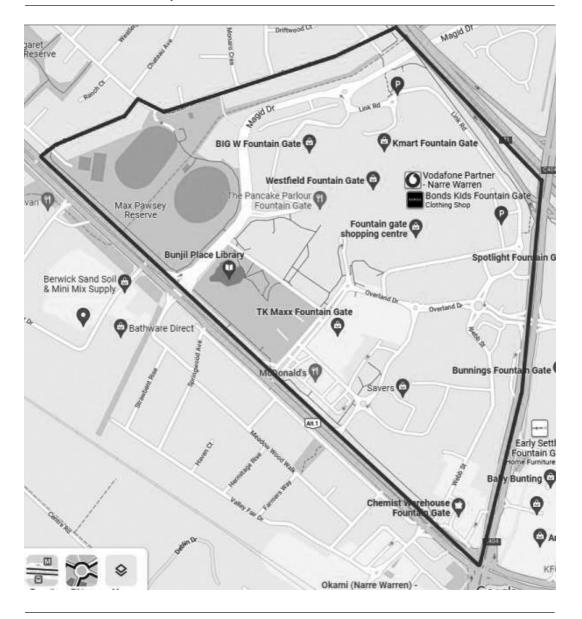
# DECLARATION OF DESIGNATED AREA UNDER SECTION 10D(1) OF THE CONTROL OF WEAPONS ACT 1990

Planned Operation in Narre Warren

The Assistant Commissioner, Southern Metro Region, acting as a delegate of the Chief Commissioner of Police under section 10D(1) of the Control of Weapons Act 1990, declares as a designated area in all public places within the City of Casey that is within the area bounded by and including North East of Princes Highway, West of Narre Warren Road, South East of Raven Crescent and Fountain Drive and South West of Monash Freeway as shown on the map below, but not including those roads. (Road has the same meaning as in section 3 of the Road Safety Act 1986).

This declaration will operate on 21 January 2022 between 10.00 am and 10.00 pm during which time members of the police force are authorised to exercise the following powers:

- 1. In a public place in the designated area, without warrant, stop and search for weapons:
  - i. Any person;
  - ii. Any thing in the possession or control of the person;
  - iii. Any vehicle with a person in or on the vehicle; and
  - iv. Any thing in or on such vehicle
- 2. Detain a person or vehicle for so long as is reasonably necessary to conduct a search
- 3. Seize and detain any item the member reasonably suspect is a weapon, and
- 4. Request a person who is the subject of a full search to disclose his or her identity.



S 20



#### VICTORIA POLICE

### Control of Weapons Act 1990

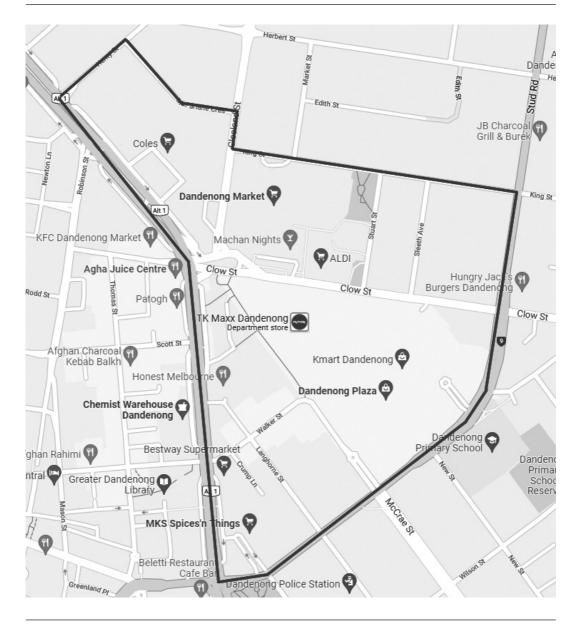
# DECLARATION OF DESIGNATED AREA UNDER SECTION 10D(1) OF THE CONTROL OF WEAPONS ACT 1990

Planned Operation in Dandenong

The Assistant Commissioner, Southern Metro Region, acting as a delegate of the Chief Commissioner of Police under section 10D(1) of the Control of Weapons Act 1990, declares as a designated area in all public places within the City of Greater Dandenong that is within the area bounded by and including South East of Henty Street, South of McFarlane Crescent, King Street and George Street, North of Foster Street and Princes Highway, East of Lonsdale Street and West of Stud Road as shown on the map below, but not including those roads. (Road has the same meaning as in section 3 of the Road Safety Act 1986).

This declaration will operate on 20 January 2022 between 10.00 am and 10.00 pm during which time members of the police force are authorised to exercise the following powers:

- 1. In a public place in the designated area, without warrant, stop and search for weapons:
  - i. Any person;
  - ii. Any thing in the possession or control of the person;
  - iii. Any vehicle with a person in or on the vehicle; and
  - iv. Any thing in or on such vehicle
- 2. Detain a person or vehicle for so long as is reasonably necessary to conduct a search
- 3. Seize and detain any item the member reasonably suspect is a weapon, and
- 4. Request a person who is the subject of a full search to disclose his or her identity.



S 20



#### VICTORIA POLICE

### Control of Weapons Act 1990

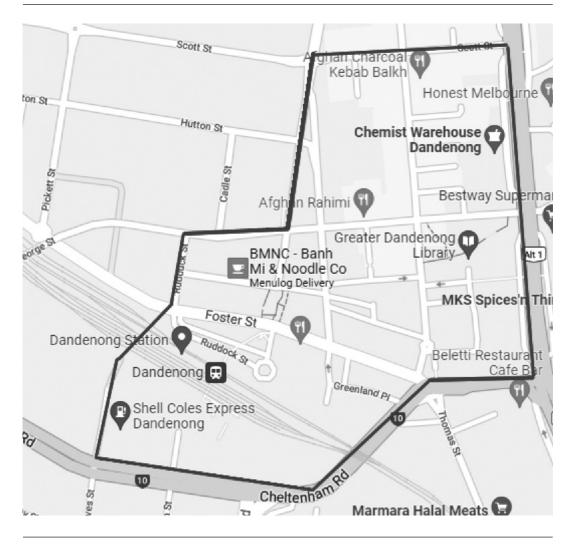
# DECLARATION OF DESIGNATED AREA UNDER SECTION 10D(1) OF THE CONTROL OF WEAPONS ACT 1990

Planned Operation in Dandenong

The Assistant Commissioner, Southern Metro Region, acting as a delegate of the Chief Commissioner of Police under section 10D(1) of the Control of Weapons Act 1990, declares as a designated area in all public places within the City of Greater Dandenong that is within the area bounded by and including South of Scott Street and George Street, North of Cheltenham Road and Foster Street, East of Robinson Street, Rudduck Street and Carroll Lane and West of Lonsdale Street as shown on the map below, but not including those roads. (Road has the same meaning as in section 3 of the Road Safety Act 1986).

This declaration will operate on 20 January 2022 between 10.00 am and 10.00 pm during which time members of the police force are authorised to exercise the following powers:

- 1. In a public place in the designated area, without warrant, stop and search for weapons:
  - i. Any person;
  - ii. Any thing in the possession or control of the person;
  - iii. Any vehicle with a person in or on the vehicle; and
  - iv. Any thing in or on such vehicle
- 2. Detain a person or vehicle for so long as is reasonably necessary to conduct a search
- 3. Seize and detain any item the member reasonably suspect is a weapon, and
- 4. Request a person who is the subject of a full search to disclose his or her identity.





#### VICTORIA POLICE

### Control of Weapons Act 1990

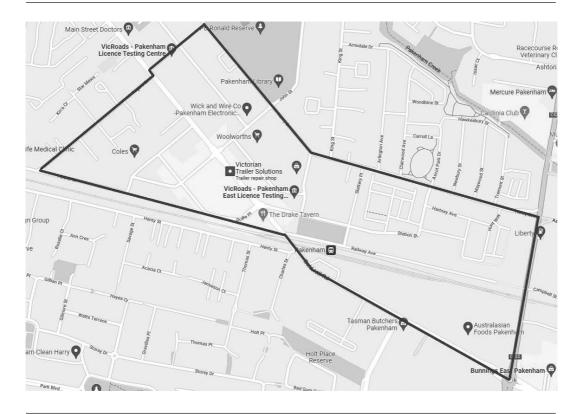
## DECLARATION OF DESIGNATED AREA UNDER SECTION 10D(1) OF THE CONTROL OF WEAPONS ACT 1990

Planned Operation in Pakenham

The Assistant Commissioner, Southern Metro Region, acting as a delegate of the Chief Commissioner of Police under section 10D(1) of the Control of Weapons Act 1990, declares as a designated area in all public places within the Cardinia Shire that is within the area bounded by and including South-East of Rogers Street and Stephenson Street, South of Henry Street, North of Flower Street, Drake Place, Bald Hill Road and Main Street and West of Racecourse Road as shown on the map below, but not including those roads. (Road has the same meaning as in section 3 of the Road Safety Act 1986).

This declaration will operate on 22 January 2022 between 10.00 am and 10.00 pm during which time members of the police force are authorised to exercise the following powers:

- 1. In a public place in the designated area, without warrant, stop and search for weapons:
  - i. Any person;
  - ii. Any thing in the possession or control of the person;
  - iii. Any vehicle with a person in or on the vehicle; and
  - iv. Any thing in or on such vehicle
- 2. Detain a person or vehicle for so long as is reasonably necessary to conduct a search
- 3. Seize and detain any item the member reasonably suspect is a weapon, and
- 4. Request a person who is the subject of a full search to disclose his or her identity.



This page was left blank intentionally

This page was left blank intentionally

Victoria Government Gazette

This page was left blank intentionally

Victoria Government Gazette

The Victoria Government Gazette is published by IVE Group Limited with the authority of the Government Printer for the State of Victoria

© State of Victoria 2022

S 20

This publication is copyright. No part may be reproduced by any process except in accordance with the provisions of the Copyright Act.

Address all enquiries to the Government Printer for the State of Victoria Level 2, 1 Macarthur Street Melbourne 3002 Victoria Australia

How To Order		
	Retail & Mail Sales	Victoria Government Gazette Ground Floor, Building 8, 658 Church Street, Richmond 3121
	Telephone	DX 106 Melbourne (03) 8523 4601
	email	gazette@ivegroup.com.au