

Victoria Government Gazette

No. S 37 Thursday 27 January 2022 By Authority of Victorian Government Printer

Road Management Act 2004

CORRIGENDUM

This notice corrects an error contained in the notice published in Victoria Government Gazette No. S 263 dated 28 May 2020.

All references to road name 'O'Shea Road' in that notice, including the gazette plans 'GP23816, GP23818, GP23819 and GP23820', should be read as 'Oshea Road'.

Note: This notice only affects the Department of Transport administrative road name and does not affect any other name for this road.

Dated 24 January 2022

ROBERT MURPHY Executive Director – Transport Assets Department of Transport

Road Management Act 2004

ROAD DECLARATIONS

Head, Transport for Victoria, pursuant to sections 11 and 14 of the **Road Management Act 2004**, upon publication of this notice declares the roads described in the Schedule and on the plans attached.

The effects of these Road Declarations on road names are described in Table 1.

SCHEDULE

ARTERIAL ROAD

- a) That part of Berwick-Cranbourne Road identified by hatching on the plan numbered GP23815 is declared as described in the legend in the said plan.
- b) That part of Greaves Road identified by hatching on the plan numbered GP23815 is declared as described in the legend in the said plan.
- c) Those parts of Oshea Road identified by hatching on the plans numbered GP23818A, GP23820A and GP23823 are declared as described in the legend in the said plans.

MUNICIPAL ROAD

d) Those parts of Soldiers Road identified by hatching on the plan numbered GP23821 are declared as described in the legend in the said plan.

TABLE 1

EFFECTS ON ROAD NAMES

- 1. Names in Column 2 are existing Vicmap Address names, which are unaffected by this notice.
- 2. Names in Column 1 are for Department of Transport administrative purposes only and are independent of names in Column 2.
- 3. Names in Column 2 may not apply to the whole length of the road and are for general information only.

ARTERIAL ROAD

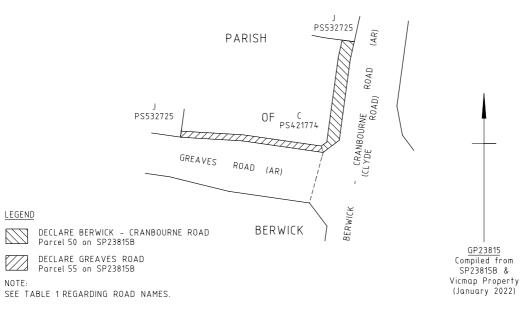
GP Number	Department of Transport Administrative Road Name	Vicmap Address Road Name (for property addressing purposes)
1 (diliber	Column 1	Column 2
GP23815	Berwick-Cranbourne Road	Not detailed – Road boundary adjustments only
GP23815	Greaves Road	Not detailed – Road boundary adjustments only
GP23818A	Oshea Road	Oshea Road
GP23820A		
GP23823		

Victoria Government Gazette

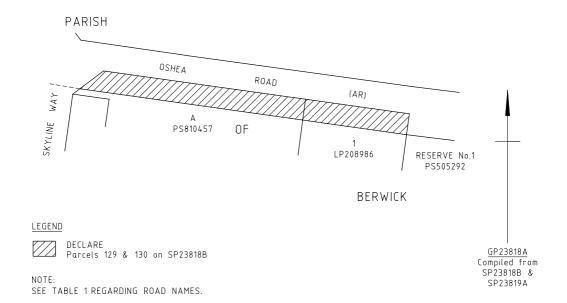
MUNICIPAL ROAD

GP Number	Department of Transport Administrative Road Name Column 1	Vicmap Address Road Name (for property addressing purposes) Column 2
GP23821	Not Applicable	Not detailed – Road boundary adjustments only

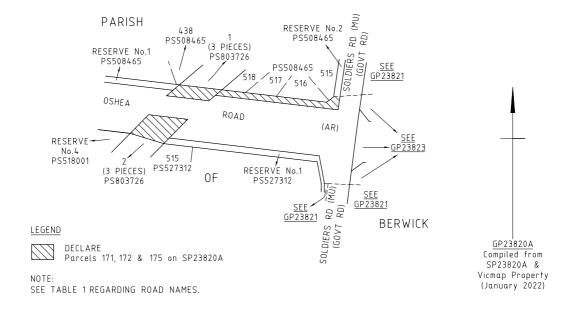
HEAD, TRANSPORT FOR VICTORIA ARTERIAL ROAD BERWICK-CRANBOURNE ROAD GREAVES ROAD CITY OF CASEY

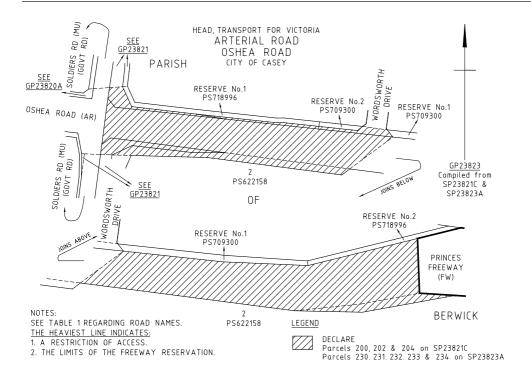


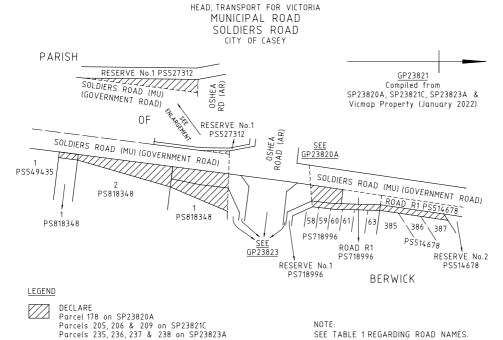
HEAD, TRANSPORT FOR VICTORIA ARTERIAL ROAD OSHEA ROAD CITY OF CASEY



HEAD, TRANSPORT FOR VICTORIA
ARTERIAL ROAD
OSHEA ROAD
CITY OF CASEY







NOTE:

Dated 24 January 2022

ROBERT MURPHY Executive Director - Transport Assets Department of Transport

SEE TABLE 1 REGARDING ROAD NAMES.

This page was left blank intentionally

This page was left blank intentionally

S 37

This page was left blank intentionally

Victoria Government Gazette

The Victoria Government Gazette is published by IVE Group Limited with the authority of the Government Printer for the State of Victoria

© State of Victoria 2022

This publication is copyright. No part may be reproduced by any process except in accordance with the provisions of the Copyright Act.

Address all enquiries to the Government Printer for the State of Victoria Level 2, 1 Macarthur Street Melbourne 3002 Victoria Australia

How To Order				
	Retail & Mail Sales	Victoria Government Gazette Ground Floor, Building 8, 658 Church Street, Richmond 3121		
	Telephone	DX 106 Melbourne (03) 8523 4601		
	email	gazette@ivegroup.com.au		