

483

Government Gazette OF THE STATE OF

NEW SOUTH WALES

Number 13

Friday, 27 January 2006

Published under authority by Government Advertising and Information

LEGISLATION

Proclamations



New South Wales

Proclamation

under the

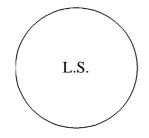
Security Interests in Goods Act 2005 No 69

MARIE BASHIR, Governor

I, Professor Marie Bashir AC, Governor of the State of New South Wales, with the advice of the Executive Council, and in pursuance of section 2 of the *Security Interests in Goods Act 2005*, do, by this my Proclamation, appoint 1 March 2006 as the day on which that Act commences.

Signed and sealed at Sydney, this 25th day of January 2006.

By Her Excellency's Command,



ANTHONY KELLY, M.L.C., Minister for Lands

GOD SAVE THE QUEEN!

Regulations



New South Wales

Conveyancing (General) Amendment Regulation 2006

under the

Conveyancing Act 1919

Her Excellency the Governor, with the advice of the Executive Council, has made the following Regulation under the *Conveyancing Act 1919*.

ANTHONY KELLY, M.L.C.,

Minister for Lands

Explanatory note

The object of this Regulation is to amend the *Conveyancing (General) Regulation 2003* to ensure that fees for the registration of security instruments under the *Security Interests in Goods Act 2005* or memoranda of covenants for such instruments reflect the fees payable for the registration of comparable instruments immediately before the commencement of the *Security Interests in Goods Act 2005*.

This Regulation is made under the *Conveyancing Act 1919*, including section 202 (General rules under this Part as to registration and fees).

s05-672-94.p01

Clause 1 Conveyancing (General) Amendment Regulation 2006

Conveyancing (General) Amendment Regulation 2006

under the

Conveyancing Act 1919

1 Name of Regulation

This Regulation is the *Conveyancing (General) Amendment Regulation* 2006.

2 Commencement

This Regulation commences on 1 March 2006.

3 Amendment of Conveyancing (General) Regulation 2003

The *Conveyancing (General) Regulation 2003* is amended as set out in Schedule 1.

Conveyancing (General) Amendment Regulation 2006

Amendments

Schedule 1

(Clause 3)

Schedule 1 Amendments

[1] Schedule 1 Fees

Omit "20.00" from the second column of item 2 (as substituted by Schedule 5.2 [2] to the *Security Interests in Goods Act 2005*).

Insert instead "73.25".

[2] Schedule 1

Omit "20.00" from the second column of item 3 (as substituted by Schedule 5.2 [2] to the *Security Interests in Goods Act 2005*).

Insert instead "73.25".





New South Wales

Environmental Planning and Assessment Amendment (Miscellaneous) Regulation 2006

under the

Environmental Planning and Assessment Act 1979

Her Excellency the Governor, with the advice of the Executive Council, has made the following Regulation under the *Environmental Planning and Assessment Act* 1979.

FRANK SARTOR, M.P.,

Minister for Planning

Explanatory note

The object of this Regulation is to amend the *Environmental Planning and Assessment Regulation 2000*:

- (a) so that the transitional provision (consequent on the commencement of the amendments made by the *Environmental Planning and Assessment Amendment* (*Infrastructure and Other Planning Reform*) Act 2005) relating to existing directions given under section 117 (2) of the *Environmental Planning and Assessment Act 1979* (*the Act*) applies in respect of:
 - (i) a draft local environmental plan submitted to the Director-General under section 68 (4) of the Act before 31 December 2006 (the current date specified is 31 January 2006), or
 - (ii) a draft local environmental plan that is the subject of a report under section 69 of the Act furnished before 31 December 2006 (the current date specified is 31 January 2006), and
- (b) to require the name of each development control plan made by the relevant planning authority under Division 6 of Part 3 of the Act to be specified in a certificate under section 149 (2) of that Act.

This Regulation is made under the *Environmental Planning and Assessment Act 1979*, including section 157 (the general regulation-making power) and Part 1 of Schedule 6 (savings and transitional regulations).

s06-016-16.p01

Clause 1 Environmental Planning and Assessment Amendment (Miscellaneous) Regulation 2006

Environmental Planning and Assessment Amendment (Miscellaneous) Regulation 2006

under the

Environmental Planning and Assessment Act 1979

1 Name of Regulation

This Regulation is the Environmental Planning and Assessment Amendment (Miscellaneous) Regulation 2006.

2 Amendment of Environmental Planning and Assessment Regulation 2000

The *Environmental Planning and Assessment Regulation 2000* is amended as set out in Schedule 1.

489

Environmental Planning and Assessment Amendment (Miscellaneous) Regulation 2006

Amendments

Schedule 1

Schedule 1 Amendments

(Clause 2)

[1] Clause 289 Miscellaneous savings and transitional provisions: 2005 Amending Act

Omit "31 January 2006" from clause 289 (6) (a).

Insert instead "31 December 2006".

[2] Schedule 4 Planning certificates

Omit clause 1 (1) (c). Insert instead:

(c) each development control plan applying to the land that has been made by the relevant planning authority under Division 6 of Part 3 of the Act (including any made by the council under section 72, or the Director-General under section 51A, before the repeal of those sections).

[3] Schedule 4, clause 1 (2) (b)

Omit "Act, and". Insert instead "Act.".

[4] Schedule 4, clause 1 (2) (c)

Omit the paragraph.



New South Wales

Road Transport (Mass, Loading and Access) Amendment (Operators) Regulation 2005

under the

Road Transport (General) Act 2005

Her Excellency the Governor, with the advice of the Executive Council, has made the following Regulation under the *Road Transport (General) Act 2005*.

JOSEPH TRIPODI, M.P.,

Minister for Roads

Explanatory note

At present, the *Road Transport (Mass, Loading and Access) Regulation 2005 (the Regulation*) provides that the driver of a Class 1 or Class 3 vehicle (within the meaning of the Regulation) is guilty of an offence if the vehicle is driven in contravention of a notice issued, or a permit granted, under the relevant Division of the Regulation in respect of the vehicle.

The object of this Regulation is to provide that the operator, as well as the driver, of the vehicle is guilty of an offence if the vehicle is driven in those circumstances. (*Operator* is defined in the *Road Transport (General) Act 2005*, under which the Regulation is made.) The Regulation already contains a provision to similar effect in relation to Class 2 vehicles.

This Regulation is made under the *Road Transport (General) Act 2005*, including section 10 (the general regulation-making power).

s05-538-10.p02

Road Transport (Mass, Loading and Access) Amendment (Operators)Clause 1Regulation 2005

Road Transport (Mass, Loading and Access) Amendment (Operators) Regulation 2005

under the

Road Transport (General) Act 2005

1 Name of Regulation

This Regulation is the Road Transport (Mass, Loading and Access) Amendment (Operators) Regulation 2005.

2 Amendment of Road Transport (Mass, Loading and Access) Regulation 2005

The Road Transport (Mass, Loading and Access) Regulation 2005 is amended as set out in Schedule 1.

Road Transport (Mass, Loading and Access) Amendment (Operators) Regulation 2005

Amendments

Schedule 1

Schedule 1 Amendments

(Clause 2)

- [1] Clause 13 Compliance with conditions of notice or permit required Omit "the driver of the vehicle is". Insert instead "both the driver and the operator of the vehicle are".
- [2] Clause 26 Compliance with conditions of notice or permit required Omit "the driver of the vehicle is".Insert instead "both the driver and the operator of the vehicle are".





New South Wales

Road Transport (General) Amendment (Penalty Notice Offences) Regulation 2006

under the

Road Transport (General) Act 2005

Her Excellency the Governor, with the advice of the Executive Council, has made the following Regulation under the *Road Transport (General) Act 2005*.

JOSEPH TRIPODI, M.P.,

Minister for Roads

Explanatory note

The object of this Regulation is to prescribe the following offences as penalty notice offences:

- (a) an offence under section 179 (6) of the *Road Transport (General) Act 2005* relating to the failure to supply the name and address of a person who was in charge of a vehicle at the time of a camera recorded offence,
- (b) an offence under section 179 (7) of the *Road Transport (General) Act 2005* relating to the false nomination of another person as the person who was in charge of a vehicle at the time of a camera recorded offence.

This Regulation is made under the *Road Transport (General) Act 2005*, including sections 10 (the general regulation-making power) and 183.

s05-693-04.p02

Clause 1 Road Transport (General) Amendment (Penalty Notice Offences) Regulation 2006

Road Transport (General) Amendment (Penalty Notice Offences) Regulation 2006

under the

Road Transport (General) Act 2005

1 Name of Regulation

This Regulation is the *Road Transport (General) Amendment (Penalty Notice Offences) Regulation 2006.*

2 Commencement

This Regulation commences on 3 February 2006.

3 Amendment of Road Transport (General) Regulation 2005

The *Road Transport (General) Regulation 2005* is amended by inserting the following in appropriate order by section number in Columns 1, 2 and 3 in Schedule 3 under the matter relating to the *Road Transport (General) Act 2005*:

Section 179 (6); section 179 (7)

- (a) if the offence relates to a vehicle Class 1 Level 12 registered otherwise than in the name of a natural person
- (b) in any other case Class 1 Level 8



New South Wales

Workers Compensation Amendment (Insurance Reform—Further Transitional Provisions) Regulation 2006

under the

Workers Compensation Act 1987

Her Excellency the Governor, with the advice of the Executive Council, has made the following Regulation under the *Workers Compensation Act 1987*.

JOHN DELLA BOSCA, M.L.C., Minister for Commerce

Explanatory note

Division 5 of Part 23 of the *Workers Compensation Regulation 2003* (which commenced on 1 July 2005) provides for arrangements for the exercise by current managed fund insurers on behalf of the Nominal Insurer as "temporary agents" during the transition period before the appointment of scheme agents to exercise functions on behalf of the Nominal Insurer. The object of this Regulation is to extend those arrangements so as to authorise GIO General Limited (which was not a managed fund insurer when the transitional arrangements commenced) to act as agent for the Nominal Insurer during the transition period.

This Regulation is made under the *Workers Compensation Act 1987*, including Part 20 of Schedule 6 and section 280 (the general regulation-making power).

s06-008-35.p01

Workers Compensation Amendment (Insurance Reform—FurtherClause 1Transitional Provisions) Regulation 2006

Workers Compensation Amendment (Insurance Reform—Further Transitional Provisions) Regulation 2006

under the

Workers Compensation Act 1987

1 Name of Regulation

This Regulation is the Workers Compensation Amendment (Insurance Reform—Further Transitional Provisions) Regulation 2006.

2 Commencement

This Regulation is taken to have commenced on 1 July 2005.

3 Amendment of Workers Compensation Regulation 2003

The *Workers Compensation Regulation 2003* is amended as set out in Schedule 1.

Workers Compensation Amendment (Insurance Reform—Further Transitional Provisions) Regulation 2006

Amendments

Schedule 1

Schedule 1 Amendments

(Clause 3)

[1] Clause 239 Interpretation

Insert "or pursuant to clause 247 of this Division" after "1987 Act" in the definition of *temporary agent* in clause 239 (1).

[2] Clause 240 Authority to act as temporary agent

Insert "or GIO General Limited" after "managed fund insurer" wherever occurring in clause 240 (1) and (2).

[3] Clause 240 (3A)

Insert after clause 240 (3):

- (3A) GIO General Limited is authorised to act as temporary agent only in respect of the following policies of insurance (and in respect of claims and proceedings that relate to those policies):
 - (a) policies issued by or assigned to GIO Workers Compensation (NSW) Limited before 1 July 2005,
 - (b) policies issued by GIO General Limited as a temporary agent on or after 1 July 2005,
 - (c) such other policies of insurance as the Nominal Insurer may from time to time authorise GIO General Limited to act as agent for.

[4] Clause 240 (4)

Insert "or GIO General Limited" after "a managed fund insurer".

[5] Clause 240 (5A)

Insert after clause 240 (5):

(5A) GIO General Limited must exercise its functions as temporary agent in accordance with any requirements that would have been applicable to the exercise of the functions of GIO Workers Compensation (NSW) Limited as a licensed insurer under the 1987 Act (including the conditions of the licence of GIO Workers Compensation (NSW) Limited under the 1987 Act and any guidelines applicable under that Act to the exercise of those functions), except to the extent that any such requirement conflicts with the requirements of any directions of the Nominal Insurer.

Workers Compensation Amendment (Insurance Reform—Further Transitional Provisions) Regulation 2006

Schedule 1 Amendments

[6] Clause 241 Directors under trustee duty

Insert after clause 241 (1):

(1A) GIO General Limited must comply with the directions of the Nominal Insurer as to the payment of money by GIO General Limited to or from the Insurance Fund in connection with the exercise of its functions as a temporary agent.

[7] Clause 241 (2)

Insert "or GIO General Limited" after "managed fund insurer".

[8] Clause 241 (3) (b)

Insert "or GIO General Limited (as the case requires)" after "the insurer".

[9] Clause 242 Construction of references

Insert "or GIO General Limited" after "managed fund insurer" in clause 242 (1).

[10] Clause 242 (3)

Insert after clause 242 (2):

(3) A reference to GIO General Limited in any document issued by GIO General Limited on or after 1 July 2005 is, to the extent that the reference relates to the exercise of any function of GIO General Limited as a temporary agent after that date, to be read as a reference to GIO General Limited as agent for the Nominal Insurer.

[11] Clause 245 Termination of temporary agency arrangements

Insert "or GIO General Limited" after "insurer" wherever occurring in clause 245 (1)–(3), (4) (b) and (5).

[12] Clause 245 (4)

Insert ", or of the authority of GIO General Limited," after "authority".

[13] Clause 245 (4) (a)

Insert "or GIO General Limited (as the case requires)" after "insurer".

498

Workers Compensation Amendment (Insurance Reform—Further Transitional Provisions) Regulation 2006

Amendments

Schedule 1

[14] Clause 247

Insert after clause 246:

247 GIO General Limited authorised to act as temporary agent of Nominal Insurer

- (1) GIO General Limited is, subject to this Division and any directions of the Nominal Insurer, authorised to act as agent for the Nominal Insurer.
- (2) Subclause (1) does not give rise to any entitlement on the part of GIO General Limited to be appointed as a scheme agent.
- (3) This clause and the other amendments made to this Division by the Workers Compensation Amendment (Insurance Reform— Further Transitional Provisions) Regulation 2006 have effect despite the provisions of Part 19A of Schedule 6 to the 1987 Act.

OFFICIAL NOTICES

Appointments

CONSTITUTION ACT 1902

Ministerial Arrangements During the Absence of the Minister for Tourism and Sport and Recreation, Minister for Women and Minister Assisting the Minister for State Development

PURSUANT to section 36 of the Constitution Act 1902, Her Excellency the Governor, with the advice of the Executive Council, has authorised the Honourable K. A. HICKEY, M.P., Minister for Local Government, to act for and on behalf of the Minister for Tourism and Sport and Recreation and Minister for Women, as on and from 27 January 2006, with a view to him performing the duties of the Honourable S. C. NORI, M.P., during her absence from duty.

MORRIS IEMMA, M.P., Premier

The Cabinet Office, Sydney, 2006.

Department of Lands

ARMIDALE OFFICE 108 Faulkner Street, Armidale NSW 2350 Phone: (02) 6772 5488 Fax (02) 6771 5348

APPOINTMENT OF TRUST BOARD MEMBERS

PURSUANT to section 93 of the Crown Lands Act 1989, the persons whose names are specified in Column 1 of the Schedule hereunder, are appointed for the terms of office specified thereunder, as members of the trust board for the reserve trust specified opposite thereto in Column 2, which has been established and appointed as trustee of the reserve referred to opposite thereto in Column 3 of the Schedule.

> TONY KELLY, M.L.C., Minister for Lands

> > **COLUMN 3**

SCHEDULE

COLUMN 1 COLUMN 2

President, Armidale Campdraft Club Inc.

(ex-officio member).

The person for the

time being holding

the office of

the office of President, New **England Antique** Machinery Club Inc. (ex-officio member). The person for the time being holding the office of President, YMCA (ex-officio member). The person for the time being holding the office of Designated Council Representative, Armidale Dumaresq

Council

(ex-officio member). The person for the time being holding the office of Designated Executive Member, Armidale and New England Show Society (ex-officio member), Shaynee Gaile

TAYLOR (new member),

ABBOTT (re-appointment),

WESTON (re-appointment),

TABER (re-appointment).

Brian Douglas

Stephen LOW (re-appointment), John Godby

Robert Edwin

time being holding Showground

The person for the Armidale

Reserve Trust.

Dedication No.: 510024. Public Purpose: Showground. Notified: 30 November 1877.

Reserve No.: 110029. Public Purpose: Showground. Notified: 22 December 1989. File No.: AE81 R 5.

GOULBURN OFFICE 159 Auburn Street (PO Box 748), Goulburn NSW 2580 Phone: (02) 4828 6725 Fax: (02) 4828 6730

ROADS ACT 1993

Order

Transfer of Crown Road to a Council

IN pursuance of the provisions of section 151 of the Act, the Crown road specified in Schedule 1 is transferred to the roads authority specified in Schedule 2 hereunder, as from the date of publication of this notice and as from that date the road specified in Schedule 1 ceases to be a Crown road.

TONY KELLY, M.L.C., Minister Assisting the Minister for Natural Resources (Lands)

SCHEDULE 1

Parish and Town – Gundaroo; County – Murray; Land District – Queanbeyan; Shire – Yass Valley Council.

Description: Crown lane between Lind Street and David Street separating Lots 11, 12, 13, 14, 15, 16, 17, 18, 19 and 20, section 17, DP 758488 from Lots 31 and 30, DP 867938; Lot 21, DP 845315; Lots 1 and 2, section 17, DP 758488.

SCHEDULE 2

Roads Authority: Yass Valley Council.

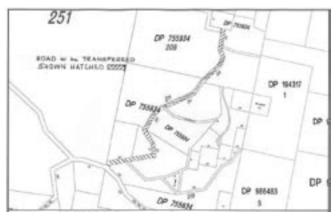
Council's Reference: EG.00383 - Correspond No. 1473).

File No.: GB06 H 699.

SCHEDULE 1

Parish – Elrington; County – St Vincent; Land District – Braidwood; Shire – Palerang.

Description: Crown road as shown hatched in diagram below; west of Lot 210, DP 755934; through Lots 211 and 212, DP 755934; south of Lot 125, DP 755934.



SCHEDULE 2

Roads Authority: Palerang Council. Council's Reference: EN.19.20.3. File No.: GB06 H 7.

SCHEDULE 1

Parish – Jinden; County – Dampier; Land District – Braidwood; Shire – Palerang.

Description: Crown road south and through Lot 19, DP 752149.

SCHEDULE 2

Roads Authority: Palerang Council.

Council's Reference: 2005/DEV-229.

File No.: GB05 H 368.

SCHEDULE 1

Parish – Young; County – Monteagle; Land District – Young; Shire – Young.

Description: Crown road known as Windermere Street between Willawong Street and Kingsvale Road in the Young locality north of Lots 386 and 385, DP 754611, end road, Lots 384 and 383, DP 754611 and Crown road separating Lots 385 from 384, DP 754611 and continuing south on the eastern boundary of Lot 1, DP 1070884 for a distance of 110 metres.

SCHEDULE 2

Roads Authority: Young Council.

Council's Reference: 25/CF:SL - 2003/DA-00272.

File No.: GB04 H 463.

SCHEDULE 1

Parish – Jerrara; County – Argyle; Land District – Goulburn; Shire – Goulburn Mulwaree.

Description: Crown road through Lot 2, DP 817703 heading north from the Mountain Ash Road for a distance of 680 metres.

SCHEDULE 2

Roads Authority: Goulburn Mulwaree Council.


Council's Reference: 2004/05/DA.

File No.: GB04 H 737:jk.

SCHEDULE 1

Parish – Uringalla; County – Argyle; Land District – Goulburn; Shire – Goulburn Mulwaree.

Description: Crown road as shown hatched below.



SCHEDULE 2 Roads Authority: Goulburn Mulwaree Council. Council's Reference: 001/183DA. File No.: GB05 H 162:jk.

On closing, the land within Lot(s) 1 and 2, DP 1090050 remains vested in the State of New South Wales as Crown Land.

Recreation Public Purpose: Reserve Trust. Public Purpose: recreation. Notified: 24 Jun File No.: MD79

OFFICIAL NOTICES

MAITLAND OFFICE

Corner Newcastle Road and Banks Street (PO Box 6), East Maitland NSW 2323 Phone: (02) 4937 9300 Fax: (02) 4934 2252

APPOINTMENT OF CORPORATION TO MANAGE RESERVE TRUST

PURSUANT to section 95 of the Crown Lands Act 1989, the corporation specified in Column 1 of the Schedule hereunder, is appointed to manage the affairs of the reserve trust specified opposite thereto in Column 2, which is trustee of the reserve referred to in Column 3 of the Schedule.

TONY KELLY, M.L.C., Minister for Lands

SCHEDULE

COLUMN 1	COLUMN 2	COLUMN 3
Koompahtoo	Awaba	Reserve No.: 52164.
Local Aboriginal	Community Hall	Public Purpose: Literary
Land Council.	(R52164) Reserve	institute.
	Trust.	Notified: 13 April 1917.
		File No.: MD02 R 14/1.

ESTABLISHMENT OF RESERVE TRUST

PURSUANT to section 92(1) of the Crown Lands Act 1989, the reserve trust specified in Column 1 of the Schedule hereunder, is established under the name stated in that Column and is appointed as trustee of the reserve specified opposite thereto in Column 2 of the Schedule.

> TONY KELLY, M.L.C., Minister for Lands

SCHEDULE

COLUMN 1

Awaba Community Hall (R52164) Reserve Trust.

Reserve No.: 52164. Public Purpose: Literary institute. Notified: 13 April 1917. File No.: MD02 R 14/1.

COLUMN 2

27 January 2006

APPOINTMENT OF TRUST BOARD MEMBERS

PURSUANT to section 93 of the Crown Lands Act 1989, the persons whose names are specified in Column 1 of the Schedule hereunder, are appointed for the terms of office specified thereunder, as members of the trust board for the reserve trust specified opposite thereto in Column 2, which has been established and appointed as trustee of the reserve referred to opposite thereto in Column 3 of the Schedule.

> TONY KELLY, M.L.C., Minister for Lands

SCHEDULE

Term of Office

NOTIFICATION OF CLOSING OF ROAD IN pursuance of the provisions of the Roads Act 1993, the

road hereunder described is closed and the land comprised

therein ceases to be a public road and the rights of passage

and access that previously existed in relation to the road are

extinguished. On road closing, title to the land comprising

the former public road vests in the body specified in the

Description Parish – Popran; County – Northumberland; Land District – Gosford; Local Government Area – Gosford. Road Closed: Lots 1 and 2, DP 1090050 at Calga.

For a term commencing the date of this notice and expiring

COLUMN1 COLUMN2 COLUMN3

John Arthur Woolooma DOYLE Recreation (reappointment), Reserve Tru Norman John CONE (reappointment), David Alan CARTER (reappointment).

26 January 2011.

Schedule hereunder.

File No.: MD04 H 344.

Reserve No.: 50023. Public Purpose: Public recreation. Notified: 24 June 1914. File No.: MD79 R 88/3.

TONY KELLY, M.L.C., Minister for Lands

ORANGE OFFICE 92 Kite Street (PO Box 2146), Orange NSW 2800 Phone: (02) 6393 4300 Fax: (02) 6362 3896

NOTIFICATION OF CLOSING OF A ROAD

IN pursuance of the provisions of the Roads Act 1993, the road hereunder specified is closed and the road ceases to be public road and the rights of passage and access that previously existed in relation to the road are extinguished.

TONY KELLY, M.L.C., Minister for Lands

Description

Land District – Bathurst; L.G.A. – Bathurst Regional.

Road Closed: Lots 1, 2 and 3, DP 1090597, Parish Yetholme, County Roxburgh.

File No.: OE04 H 303.

Note: On closing, title to the land comprised in Lots 1, 2 and 3 remains vested in the Crown as Crown Land.

SYDNEY METROPOLITAN OFFICE Level 12, Macquarie Tower, 10 Valentine Avenue, Parramatta 2150 (PO Box 3935, Parramatta NSW 2124) Phone: (02) 8836 5300 Fax: (02) 8836 5365

APPOINTMENT OF ADMINISTRATOR

PURSUANT to section 117 of the Crown Lands Act 1989, the person named in Column 1 of the Schedule hereunder, is appointed to be the administrator of the reserve trust named in Column 2, which is trustee of the reserve referred to in Column 3 of the Schedule.

> TONY KELLY, M.L.C., Minister for Lands

SCHEDULE

COLUMN 1

COLUMN 3

Greg NANCE.

Bondi Baths (R100245) Reserve Trust.

COLUMN 2

Bondi Baths Reserves comprising R100245, notified on the 19 November 1993, for the purpose of public recreation and R1002900, notified for the purposes of community and sporting facilities and community services. File No.: MN99 R 30.

For a term of six (6) months commencing 13 October 2005.

WAGGA WAGGA OFFICE Corner Johnston and Tarcutta Streets (PO Box 60), Wagga Wagga NSW 2650 Phone: (02) 6937 2700 Fax: (02) 6921 1851

COLUMN 1

File No.: WA01 R 5.

NOTIFICATION OF CLOSING OF A ROAD

IN pursuance of the provisions of the Roads Act 1993, the road hereunder specified is closed, the road ceases to be a public road and the rights of passage and access that previously existed in relation to the road are extinguished.

> TONY KELLY. M.L.C., Minister for Lands

Description

Parish – North Gundagai; County – Clarendon; Land District – Gundagai; Shire – Gundagai.

Road Closed: Lot 1 in DP 1091767 at Gundagai.

File No.: WA04 H 149.

Note: On closing, the land within Lot 1 in DP 1091767 remains vested in the State of New South Wales as Crown Land.

DISSOLUTION OF RESERVE TRUST

PURSUANT to section 92(3) of the Crown Lands Act 1989, the reserve trust specified in Column 1 of the Schedule hereunder, which was established in respect of the reserve specified opposite thereto in Column 2 of the Schedule, is dissolved.

> TONY KELLY, M.L.C., Minister for Lands

SCHEDULE

COLUMN 2

COLUMN 1

Tumbarumba Girl Guides (R87588) Reserve Trust.

Reserve No.: 87588. Public Purpose: Girl guides. Notified: 19 December 1969. File No.: WA01 R 5.

REVOCATION OF RESERVATION OF CROWN LAND

PURSUANT to section 90 of the Crown Lands Act 1989, the reservation of Crown Land specified in Column 1 of the Schedule hereunder, is revoked to the extent specified opposite thereto in Column 2 of the Schedule.

> TONY KELLY, M.L.C., Minister for Lands

SCHEDULE

COLUMN 2

Land District: Tumbarumba. Local Government Area: Tumbarumba Shire Council. Tumbarumba, County Locality: Tumbarumba. Reserve No.: 87588. Public Purpose: Girl guides. Notified: 19 December 1969.

The whole being Lot 697, DP No. 755892, Parish Selwyn, of an area of 1012 square metres.

ROADS ACT 1993

Order

Transfer of Crown Road to a Council

IN pursuance of the provisions of section 151, Roads Act 1993, the Crown public roads specified in Schedule 1 are transferred to the roads authority specified in Schedule 2 hereunder, as from the date of publication of this notice and as from that date, the roads specified in Schedule 1 cease to be Crown public road.

> TONY KELLY, M.L.C., Minister for Lands

SCHEDULE 1

Parish – North Gundagai; County – Clarendon; Land District – Gundagai; Shire – Gundagai.

Crown public road 20.115 wide through Lot 4, DP 602121, commencing from the western boundary of Lot 4, DP 602121 and continuing in a easterly then east north easterly direction to the south western corner of Lot 223, DP 751421.

SCHEDULE 2

Roads Authority: Gundagai Shire Council.

File No.: WA05 H 534.

CORRECTION OF DEFECTIVE INSTRUMENT

IN the Government Gazette dated 22 July 2005 (Folio 3841), under the heading "ROADS ACT 1993 - ORDER - Transfer of Crown Road to a Council" relating to the transfer of a road in the Parish of Tootool, County of Mitchell, please amend the notification by deleting "east of Lots 47 and 18, DP 754566" and inserting instead "west of Lots 47 and 18, DP 754566".

File No.: WA05 H 340.

507

Department of Natural Resources

WATER ACT 1912

APPLICATIONS for licences under section 10 of Part 2 of the Water Act 1912, have been received as follows:

Ian Kelso DENT and Phemie Ann DENT for two pumps on the Paterson River on Lot 1//236329, Parish of Holywell and Lot PT8//4321, Parish of St Julian, both County of Durham, for irrigation of 16.0 hectares (improved pasture – replacement licence due to permanent water transfer from licence 20SL039912) (Reference: 20SL061642).

Bruce Thomas GRAHAM and Donna Maree GRAHAM for a pump on the Allyn River on an easement within Lot 20//597345, Parish of Avenal, County of Durham, for water supply for stock and domestic purposes (exempt from current embargo) (Reference: 20SL061638).

Any inquiries regarding the above should be directed to Brian McDougall on telephone number (02) 4929 9817.

Written objections specifying grounds thereof must be lodged with the Department within 28 days of the date of this publication as prescribed by the Act.

> VICKI McBRIDE, A/Resource Access Manager, Hunter Region

Department of Natural Resources, PO Box 2213, Dangar NSW 2309.

WATER ACT 1912

AN application for a licence under Part 5 of the Water Act 1912, as amended, has been received as follows:

Murrumbidgee Valley

ROBERT EAST INVESTMENTS PTY LTD for a bore on Lot 1, DP 799180, Parish of South Wagga Wagga, County of Wynyard, for a water supply for commercial purposes (existing caravan park) (new licence) (Reference: 40BL190738).

Written submissions of support or objections with grounds stating how your interest may be affected must be lodged before 24 February 2006, as prescribed by the Act.

> S. F. WEBB, Resource Access Manager, Murrumbidgee Region

Department of Natural Resources, PO Box 156, Leeton NSW 2705.

Department of Primary Industries

MINERAL RESOURCES

NOTICE is given that the following applications have been received:

EXPLORATION LICENCE APPLICATIONS

(05-3345)

No. 2644, DELLWORTH PTY LIMITED (ACN 002 998 192), area of 1600 hectares, for Group 9, dated 13 January 2006. (Singleton Mining Division).

(06-062)

No. 2646, MALACHITE RESOURCES NL (ACN 075 613 268), area of 100 units, for Group 1, dated 16 January 2006. (Inverell Mining Division).

(06-063)

No. 2647, AMEROD EXPLORATION LIMITED (ACN 108 574 250), area of 16 units, for Group 1, dated 18 January 2006. (Sydney Mining Division).

(06-064)

No. 2648, OROYA MINING LIMITED (ACN 009 146 794), area of 100 units, for Group 1, dated 23 January 2006. (Orange Mining Division).

(06-066)

No. 2650, OROYA MINING LIMITED (ACN 009 146 794), area of 100 units, for Group 1, dated 23 January 2006. (Orange Mining Division).

(06-067)

No. 2651, OROYA MINING LIMITED (ACN 009 146 794), area of 100 units, for Group 1, dated 23 January 2006. (Orange Mining Division).

(06-068)

No. 2652, OROYA MINING LIMITED (ACN 009 146 794), area of 88 units, for Group 1, dated 23 January 2006.

IAN MACDONALD, M.L.C., Minister for Natural Resources, Minister for Primary Industries and Minister for Mineral Resources

NOTICE is given that the following applications have been granted:

EXPLORATION LICENCE APPLICATIONS

(T03-0873)

No. 2192, now Exploration Licence No. 6499, AGRICULTURAL EQUITY INVESTMENTS PTY LIMITED (ACN 064 646 108), County of Auckland, Map Sheet (8723, 8823), area of 36 units, for Group 1, dated 3 January 2006, for a term until 2 January 2008.

(05-180)

No. 2499, now Exploration Licence No. 6498, URANIUM EXPLORATION AUSTRALIA LTD (ACN 112 714 397), Counties of Bligh and Phillip, Map Sheet (8833), area of 93 units, for Group 1, dated 4 January 2006, for a term until 3 January, 2008.

(05-221)

No. 2540, now Exploration Licence No. 6496, MINOTAUR OPERATIONS PTY LTD (ACN 108 925 284), County of Menindee, Map Sheet (7133), area of 14 units, for Group 1, dated 13 December 2005, for a term until 12 December 2007.

(05-248)

No. 2568, now Exploration Licence No. 6503, KINSHA EXPLORATION PTY LTD (ACN 112 851 000), Counties of Argyle and St Vincent, Map Sheet (8827, 8927), area of 59 units, for Group 1, dated 10 January 2006, for a term until 9 January 2008.

(05-255)

No. 2575, now Exploration Licence No. 6502, ZEDEX MINERALS LIMITED (ACN 107 523 428), Counties of Sandon and Vernon, Map Sheet (9236), area of 87 units, for Group 1, dated 3 January 2006, for a term until 2 January 2008.

(05-258)

No. 2578, now Exploration Licence No. 6495, MINEX (AUST) PTY LTD (ACN 091 546 708), County of Young, Map Sheet (7435), area of 30 units, for Group 1, dated 13 December 2005, for a term until 12 December 2007.

(05-260)

No. 2580, now Exploration Licence No. 6497, TRI ORIGIN MINING PTY LIMITED (ACN 115 529 112), County of Argyle, Map Sheet (8728, 8828), area of 6 units, for Group 2, dated 3 January 2006, for a term until 2 January 2008.

> IAN MACDONALD, M.L.C., Minister for Natural Resources. Minister for Primary Industries and Minister for Mineral Resources

NOTICE is given that the following application has been withdrawn:

EXPLORATION LICENCE APPLICATION

(04-565)

No. 2384, ILUKA RESOURCES LIMITED (ACN 008 675 018), Counties of Kilfera, Caira and Waradgery, Map Sheet (7530, 7630, 7529, 7626, 7729). Withdrawal took effect on 24 January 2006.

> IAN MACDONALD, M.L.C., Minister for Natural Resources, Minister for Primary Industries and Minister for Mineral Resources

NOTICE is given that the following applications for renewal have been received:

(T03-0872)

Exploration Licence No. 6187, MUDGEE STONE CO PTY LIMITED (ACN 100 974 365), area of 2 units. Application for renewal received 20 January 2006.

(Orange Mining Division).

(04-4142)

Mining Purposes Lease No. 278 (Act 1973), George MULDER, area of 5.986 hectares. Application for renewal received 6 December 2005.

IAN MACDONALD, M.L.C., Minister for Natural Resources, Minister for Primary Industries and Minister for Mineral Resources

RENEWAL OF CERTAIN AUTHORITIES

Notice is given that the following authorities have been renewed:

(T01-0193)

Exploration Licence No. 5929, TEMPLAR RESOURCES LIMITED (ACN 085 644 944), Counties of Bland and Burke, Map Sheet (8328 and 8329), area of 46 units, for a further term until 1 April 2006. Renewal effective on and from 15 November 2005.

(T03-0022)

Exploration Licence No. 6122, SOUTHERN GOLD LIMITED (ACN 107 424 519), Counties of Forbes and Monteagle, Map Sheet (8530), area of 84 units, for a further term until 31 August 2007. Renewal effective on and from 18 January 2006.

IAN MACDONALD, M.L.C., Minister for Natural Resources, Minister for Primary Industries and Minister for Mineral Resources

TRANSFER

(T03-0852)

Exploration Licence No. 6273, formerly held by CAZALY RESOURCES LIMITED (ACN 101 049 334) has been transferred to DRAKE RESOURCES LTD (ACN 108 560 069). The transfer was registered on 22 December 2005.

IAN MACDONALD, M.L.C., Minister for Natural Resources, Minister for Primary Industries and Minister for Mineral Resources

TRANSFER OF PART OF AN AUTHORITY

(04-2121)

Coal Lease No. 357 (Act 1973), held by CAMBERWELL COAL PTY LIMITED (ACN 003 825 018) has been transferred in part to MAITLAND MAIN COLLIERIES PTY LTD (ACN 000 012 652) and AMCI (GC) PTY LIMITED (ACN 097 238 349). The transfer was registered on 10 January 2006.

Pursuant to Section 123 of the Mining Act 1992:

- (1) Coal Lease No. 357 (Act 1973) has been cancelled as to the area transferred; and
- (2) Mining Lease No. 1551 (Act 1992) has been granted to MAITLAND MAIN COLLIERIES PTY LTD (ACN 000 012 652) and AMCI (GC) PTY LIMITED (ACN 097 238 349) over the area transferred for a period until 27 March 2011.

Description of area part transferred

An area of about 43.1 hectares. For further information contact Titles Branch.

IAN MACDONALD, M.L.C., Minister for Natural Resources, Minister for Primary Industries and Minister for Mineral Resources

Roads and Traffic Authority

ROAD TRANSPORT (GENERAL) ACT 2005

Notice under Clause 20 the Road Transport (Mass, Loading and Access) Regulation 2005

PARRAMATTA CITY COUNCIL, in pursuance of Division 4 of Part 2 of the Road Transport (Mass, Loading, Access) Regulation 2005, by this Notice, specify the routes and areas on or in which B-Doubles may be used subject to any requirements or conditions set out in the Schedule.

JIM STEFAN, Design Services Manager, Parramatta City Council (by delegation from the Minister for Roads), 18 January 2006

SCHEDULE

1. Citation

This Notice may be cited as the Parramatta City Council Notice No. 1/2006.

2. Commencement

This Notice takes effect on the date of gazettal.

3. Effect

This Notice remains in force until 30 September 2010, unless it is amended or repealed earlier.

4. Application

This Notice applies to those B-Doubles vehicles which comply with Schedule 1 of the Road Transport (Mass, Loading and Access) Regulation 2005 and Schedule 4 of the Road Transport (Vehicle Registration) Regulation 1998.

5. Routes

Туре	Road Name	Starting Point	Finishing Point
25.	Oakes Road, Old Toongabbie.	Old Windsor Road.	Baxter Drive.
25.	Baxter Drive, Old Toongabbie.	Oakes Road.	_

511

ROADS ACT 1993

Notice of Dedication of Land as Public Road at Erina in the Gosford City Council area

THE Roads and Traffic Authority of New South Wales, by its delegate, dedicates the land described in the schedule below as public road under section 10 of the Roads Act 1993.

> K J Durie Manager, Compulsory Acquisition & Road Dedication Roads and Traffic Authority of New South Wales

SCHEDULE

ALL those pieces or parcels of land situated in the Gosford City Council area, Parish of Kincumber and County of Northumberland, shown as:

Lots 23 to 27 inclusive and 29 to 34 inclusive, Deposited Plan 1062623; and

Lot 202 Deposited Plan 1064473.

(RTA Papers: 184.1315)

ROADS ACT 1993

LAND ACQUISITION (JUST TERMS COMPENSATION) ACT 1991

Notice of Compulsory Acquisition of Land at Narrandera in the Narrandera Shire Council area

THE Roads and Traffic Authority of New South Wales by its delegate declares, with the approval of Her Excellency the Governor, that the land described in the Schedule below is acquired by compulsory process under the provisions of the Land Acquisition (Just Terms Compensation) Act 1991 for the purposes of the Roads Act 1993.

> T D Craig Manager, Compulsory Acquisition & Road Dedication Roads and Traffic Authority of New South Wales

SCHEDULE

ALL that piece or parcel of land situated in the Narrandera Shire Council area, Parish of Gillenbah and County of Mitchell, shown as Lot 31 Deposited Plan 1085935, being part of the land in Travelling Stock Reserve No 990 notified in the Government Gazette of 29 July 1874 on page 2341.

The land is said to be in the possession of the Crown and Narrandera Rural Lands Protection Board.

(RTA Papers FPP 5M3302; RO 14/321.1073)

ROADS ACT 1993

Notice of Dedication of Land as Public Road at Wallacia in the Penrith City Council area

THE Roads and Traffic Authority of New South Wales, by its delegate, dedicates the land described in the schedule below as public road under section 10 of the Roads Act 1993.

> K J Durie Manager, Compulsory Acquisition & Road Dedication Roads and Traffic Authority of New South Wales

SCHEDULE

ALL those pieces or parcels of land situated in the Penrith City Council area, Parish of Bringelly, County of Cumberland, shown as Lots 30 to 49 inclusive Deposited Plan 109462.

(RTA Papers: FPP 358.1268; RO 358.1268)

ROADS ACT 1993

LAND ACQUISITION (JUST TERMS COMPENSATION) ACT 1991

Notice of Compulsory Acquisition of Land at Copper Hill in the Cabonne Shire Council area

THE Roads and Traffic Authority of New South Wales by its delegate declares, with the approval of Her Excellency the Governor, that the land described in the Schedule below is acquired by compulsory process under the provisions of the Land Acquisition (Just Terms Compensation) Act 1991 for the purposes of the Roads Act 1993.

> T D Craig Manager, Compulsory Acquisition & Road Dedication Roads and Traffic Authority of New South Wales

SCHEDULE

ALL that piece or parcel of public road situated in the Cabonne Shire Council area, Parish of Copper Hill and County of Wellington, shown as Lot 4 Deposited Plan 1078598; comprising part of the land remaining in Certificate of Title Volume 1031 Folio 33.

The land is said to be in the possession of Cabonne Shire Council.

(RTA Papers FPP 5M3763; RO 7/72.1274)

ROADS ACT 1993

Notice of Dedication of Land as Public Road at McGraths Hill in the Hawkesbury City Council area

THE Roads and Traffic Authority of New South Wales, by its delegate, dedicates the land described in the schedule below as public road under section 10 of the Roads Act 1993.

T D Craig

Manager, Compulsory Acquisition & Road Dedication Roads and Traffic Authority of New South Wales

SCHEDULE

ALL those pieces or parcels of land situated in the Hawkesbury City Council area, Parish of Pitt Town and County of Cumberland, shown as Lots 4 to 8 inclusive Deposited Plan 875421.

(RTA Papers: 492.1164)

APPRENTICESHIP AND TRAINEESHIP ACT 2001

Notice of Making a Vocational Training Order

NOTICE is given that the Commissioner for Vocational Training, in pursuance of section 6 of the Apprenticeship and Traineeship Act 2001, has made the following Vocational Training Order in relation to the recognised traineeship vocation of Education Support.

Citation

The order is cited as the Education Support Order.

Order

A summary of the Order is given below.

- (a) Term of Training
 - (i) Full-time

Training shall be given for a nominal term of:

Qualification	Nominal Term
Certificate III in Education Support (Administration/Info Technology) 91261NSW	24 months for each qualification
Certificate III in Education Support (Food & Hospitality) 91262NSW	
Certificate III in Education Support (General Assistant/Toolstore) 91263NSW	
Certificate III in Education Support (Library) 91264NSW	
Certificate III in Education Support (Rural) 91265NSW	
Certificate III in Education Support (Science) 91266NSW	
Certificate III in School Support Services PSP30704	24 months
Certificate IV in School Support Services PSP42004	24 months

or until achievement of the relevant competencies to this Vocational Training Order is demonstrated.

(ii) Part-time

When establishing a pro-rata nominal term for part-time Education Support trainees, the following table will apply:

Weekly Hours (for Part-time Traineeship)	Nominal Term Required (Months)
18	42
19	40
20	38
21	36
22	34
23	33
24	32
25	30
26	29
27	28

Weekly Hours (for Part-time Traineeship)	Nominal Term Required (Months)		
28	27		
29	26		
30	25		

(b) Competency Outcomes

Trainees will be trained in and achieve competence in the units of competence specified in the Courses or Training Package.

(c) Courses of Study to be undertaken

Trainees will undertake the following courses of study:

- Certificate III in Education Support (Administration/ Info Technology) 91261NSW
- Certificate III in Education Support (Food & Hospitality) 91262NSW
- Certificate III in Education Support (General Assistant/Toolstore) 91263NSW
- Certificate III in Education Support (Library) 91264NSW
- Certificate III in Education Support (Rural) 91265NSW
- Certificate III in Education Support (Science) 91266NSW
- Certificate III in School Support Services (direct entry) PSP30704
- Certificate IV in School Support Services (direct entry) PSP42004

Availability for Inspection

A copy of the Vocational Training Order may be inspected at any State Training Centre of the Department of Education and Training or on the Internet at http://apprenticeship.det. nsw.edu.au.

ASSOCIATIONS INCORPORATION ACT 1984

Cancellation of Incorporation pursuant to Sections 55A and 55B

TAKE notice that the incorporation of the following associations is cancelled by this notice pursuant to sections 55A and 55B of the Associations Incorporation Act 1984.

Cancellation is effective as at the date of gazettal.

CORAKI PROGRESS ASSOCIATION INC Y1596746

UTUNGUN COMMUNITY CENTRE INC Y1053306

CHURCHES COMMUNITY HOUSING INCORPORATED Y2650426

CESSNOCK ART SOCIETY INC Y1094336

FORBES EMPLOYMENT AND TRAINING SERVICE INCORPORATED Y0211912

AUSTRALIAN REHABILITATION PROVIDERS ASSOCIATION INCORPORATED INC9877846

ASSOCIATION OF REHABILITATION PROVIDERS IN THE PRIVATE SECTOR INC Y0991943

COLIN CROSSLAND, General Manager, Registry of Co-operatives and Associations, Office of Fair Trading, Department of Commerce 23 December 2005

LOCAL GOVERNMENT ACT 1993

Lansdowne Sewerage Vesting of land in MidCoast County Council

THE Minister for Utilities of the State of New South Wales, declares that the land described in the Schedule hereto, which was acquired for the purpose of the Lansdowne Sewerage Scheme is vested in MidCoast County Council.

> CARL SCULLY, M.P., Minister for Utilities

SCHEDULE

Land

Lot 2 in Deposited Plan 1081070.

DoC Reference: 306.

MARITIME SERVICES ACT 1935

Notification

Limitation of Speed of Vessels within certain Navigable Waters

THE Waterways Authority (trading as NSW Maritime), in pursuance of the provisions of section 13SA of the Maritime Services Act 1935, does, from the date of publication of this notification in the *Government Gazette*:

- (a) Revoke the notification appearing in *Government Gazette* No. 6 of 13 January 1978, which limits the speed of vessels in the area described as Wagonga River Area, and
- (b) Limits the speed of vessels of the class set out hereunder in the navigable waters described in the first column of the Table of Area and Maximum Speed set out hereunder to a speed not exceeding that stated opposite that area in the second column of that Table of Area and Maximum Speed.

Class: All vessels propelled by mechanical means except:

- (a) Vessels engaged in an activity authorised under an Aquatic Licence issued by NSW Maritime under Clause 8 of the Water Traffic Regulations NSW; and
- (b) Vessels the subject of a written Exemption issued by NSW Maritime.

TABLE OF AREA AND MAXIMUM SPEED

First Column	Second Column
Wagonga Inlet (Narooma) Area: The navigable waters of that part of Wagonga Inlet at Narooma between the Wagonga Inlet Bridge – Princes Highway and a line directly across the waterway one thousand six hundred (1600) metres downstream at a point known locally as the Pilot Wharf.	Eight Knots

Dated this 21st day of January 2006.

CHRIS OXENBOULD, A.O., Chief Executive

MENTAL HEALTH ACT 1990

Order under Section 208

I, ROBYN KRUK, Director-General of the NSW Department of Health, in pursuance of section 208 of the Mental Health Act 1990 and section 43 of the Interpretation Act 1987, do hereby REPEAL all previous orders made or taken to have been made in respect of premises at the St Vincent's Hospital, Darlinghurst as a "hospital" for the purposes of section 208 of the Mental Health Act 1990, and do hereby DECLARE the "St Vincent's Hospital, Darlinghurst", composed of the premises known as the Caritas Centre and the St Vincent's Psychiatric Emergency Care Centre, to be a hospital for the purposes of the Mental Health Act 1990.

Signed this 18th day of January 2006.

ROBYN KRUK, Director-General

NATIONAL PARKS AND WILDLIFE ACT 1974

Land Acquisition (Just Terms Compensation) Act 1991

Notice of Compulsory Acquisition

THE Minister for the Environment, with the approval of Her Excellency the Governor, declares that the land described in the Schedule below is acquired by compulsory process under the provisions of the Land Acquisition (Just Terms Compensation) Act 1991, for the purposes of the National Parks and Wildlife Act 1974.

The land is, on publication of this notice, vested in the Minister administering the National Parks and Wildlife Act 1974.

BOB DEBUS, M.P., Minister for the Environment

SCHEDULE

All that piece or parcel of land situated in the Local Government Area of Cooma-Monaro, Parish of Rivers, County of Beresford, containing an area of 37.12 hectares and being Lot 2, DP 1089232.

NPWS/03/01928.

NATIONAL PARKS AND WILDLIFE ACT 1974

Notice of Reservation of State Conservation Area

I, Professor MARIE BASHIR, A.C., Governor of the State of New South Wales, with the advice of the Executive Council, reserve the land described in the Schedule below, and assign to that land the name Maroota Ridge State Conservation Area, under the provisions of section 30A(1) and section 30A(2) of the National Parks and Wildlife Act 1974.

Signed and sealed at Sydney this 11th day of January 2006.

MARIE BASHIR, Governor

By Her Excellency's Command,

BOB DEBUS, M.P., Minister for the Environment

GOD SAVE THE QUEEN!

SCHEDULE

Land District – Windsor; L.G.A. – Baulkham Hills.

County Cumberland, Parish Cornelia and Maroota, about 260 hectares, being Lots 167 and 237, DP 752025; Lots 121, 122, 137, 223, 224 and 233, DP 752039; Lot 255, DP 40089 and Lot 7004, DP 1031136; inclusive of the Crown public roads within Lots 137 and 224, DP 752039 and exclusive of the Crown public roads within Lot 233, DP 752039.

NPWS/04/02841.

PUBLIC WORKS ACT 1912 LAND ACQUISITION (JUST TERMS COMPENSATION) ACT 1991

Clarence Valley and Coffs Harbour Regional Water Supply

Compulsory Acquisition

THE Minister for Utilities, with the approval of Her Excellency the Governor-in-Council, declares that the Interests in Land described in the Schedule hereto ("Interests in Land"), are acquired by compulsory process under s.19 of the Land Acquisition (Just Terms Compensation) Act 1991, for an authorised work within the meaning of the Public Works Act 1912.

On publication of this notice in the *Government Gazette* the Interests in Land are vested in the Minister for Utilities pursuant to section 4 of the Public Works Act 1912.

CARL SCULLY, M.P., Minister for Utilities

LOCAL GOVERNMENT ACT 1993

Clarence Valley and Coffs Harbour Regional Water Supply

Vesting of interests in land in Clarence Valley Council

THE Minister for Utilities, declares that the interests in land, which were acquired pursuant to the above notice for the purpose of the Clarence Valley and Coffs Harbour Regional Water Supply Scheme, are vested in the Clarence Valley Council pursuant to s59(1)(a) of the Local Government Act 1993.

CARL SCULLY, M.P., Minister for Utilities Schedule to Notices pursuant to s19(1) of the Public Works Act and s59(1)(a) of the Local Government Act 1993 in relation to the Clarence Valley and Coffs Harbour Regional Water Supply.

Interests in Land

Easement rights as described under the heading Water Pipeline in Memorandum E931212 filed in the Office of Land and Property Information NSW over the site shown in:

Deposited Plan 1050981 (SB55399) as '(A) PROPOSED EASEMENT FOR WATER PIPELINE 7 WIDE AND VARIABLE WIDTH' within Reserved Road 20.115 within Lot 48, DP 752811, Reserved Road 20.115 wide within Lot 22, DP 712561, Crown public road between Lot 153, DP 752810 and Lot 52, DP 880605, Clearview Road between Lots 51 and 53, DP 880605 and Part of the Bed of Koukandowie Creek.

Deposited Plan 1052951 (SB55414) as '(A) PROPOSED EASEMENT FOR WATER PIPELINE 7 WIDE AND VARIABLE WIDTH' within the Bed of Kangaroo Creek.

Deposited Plan 1052956 (SB55422) as '(A) PROPOSED EASEMENT FOR WATER PIPELINE 7 WIDE AND VARIABLE WIDTH' within Lot 4, DP 832951 and Crown Land (Closed Road) between Lots 15 and 16 DP 801819.

Deposited Plan 1052961 (SB55423) as '(A) PROPOSED EASEMENT FOR WATER PIPELINE 7 WIDE AND VARIABLE WIDTH' within Crown Road between Lots 41 and 9, DP 752828, Crown Road 30.175 wide between Lot 9, DP 752828 and the Western Bank of Middle Creek, the Bed of Middle Creek between Lot 9, DP 752828 and Lot 422, DP 835433 and the Bed of Fern Creek between Lots 40 and 59, DP 752829.

Deposited Plan 1051027 (SB55424) as '(A) PROPOSED EASEMENT FOR WATER PIPELINE 7 WIDE AND VARIABLE WIDTH' within Crown Road within Lot 77, DP 752829, Crown Road within Lots 11 and 12, DP 740673, Crown Road within Lot 12, DP 740673 and Lot 52, DP 752829 and Crown Road within Lot 46, DP 752829.

Deposited Plan 1052963 (SB55425) as '(A) PROPOSED EASEMENT FOR WATER PIPELINE 7 WIDE AND VARIABLE WIDTH' within Lots 1 and 2, DP 882830 and Closed Road between Lot 2, DP 746338 and Orara Way.

Deposited Plan 1058858 (SB55452) as '(A) PROPOSED EASEMENT FOR WATER PIPELINE 7 WIDE' within Lot 1, DP 964148, Lot 3, DP 601406, the Bed of the Orara River between Lot 25, DP 1033027 and Lot 31, DP 1038443, Crown public road within Lot 3, DP 601406, Part of North Coast Railway land between Lot 3, DP 601406 and Lot 1, DP 964148 and Part of the Bed of Orara River between Lot 1, DP 1017014 and Lot 211, DP 844797.

Deposited Plan 1058855 (SB55453) as '(A) PROPOSED EASEMENT FOR WATER PIPELINE 7 WIDE' within Crown Road within Lot 2, DP 632590, Crown Road variable width between Lot 53 and Lot 25, DP 752818, Part of the bed of the Orara River between Lot 25, DP 752818 and Lot 6, DP 560766, Lot 6, DP 560766, Lot 101, DP 603409 and Crown Road between Lots 16 and 17, DP 250565. Deposited Plan 1065876 (SB55458) as '(A) PROPOSED EASEMENT FOR WATER PIPELINE 7 WIDE AND VARIABLE WIDTH' within Lot 5, DP 822854, Remainder of Lot 40, DP 752843, Part of the Bed of Tallawudjah Creek adjacent to Lot 5, DP 822854 and Part of the Bed of Glenreagh Creek within Road Variable Width between Lots 84 and 99, DP 752843.

Deposited Plan 1065874 (SB55459) as '(A) PROPOSED EASEMENT FOR WATER PIPELINE 7 WIDE AND VARIABLE WIDTH' within Part of the Bed of Coldwater Creek adjacent to Lot 785, DP 585631, Part of the Bed of Nana Creek within Orara Way, Lot 7001, DP 752808, Part of the Bed of Duckan Duckan Creek adjacent to Orara Way and Part of the Bed of Star Creek within Orara Way.

DoC Reference: 276.

RURAL FIRES ACT 1997

Local Bush Fire Danger Period Variation

PURSUANT to section 82 of the Rural Fires Act 1997, as amended, the Commissioner of the NSW Rural Fire Service, following consultation with the local stakeholders, declares the following Local Bush Fire Danger Period Variation:

Area of Variation:

Northern Rivers Team Incorporating:

Kyogle Council,

Lismore City Council, and

Richmond Valley Council.

The Local Bush Fire Danger period has been revoked for the period 1 February until 31 March 2006.

During this period permits pursuant to section 87 of the Rural Fires Act 1997, as amended, will not be required for the lighting of fire for the purposes of land clearance or fire breaks.

> MARK CROSWELLER, AFSM, Assistant Commissioner, Executive Director, Operations and Regional Management

WATER MANAGEMENT ACT 2000

Section 131

Proclamation

I, Professor MARIE BASHIR, A.C., Governor of the State of New South Wales, with the advice of the Executive Council and in pursuance of the power vested in me under section 131 of the Water Management Act 2000, do by this my Proclamation, include the land described hereunder into the area of operations of Murrumbidgee Irrigation.

Signed and sealed at Sydney this 18th day of January 2006.

MARIE BASHIR, Governor

By Her Excellency's Command,

IAN MACDONALD, M.L.C., Minister for Natural Resources

GOD SAVE THE QUEEN!

Description of Land

Lot 37, DP 756045; Lot 7003, DP 94899, EP 37449.

TENDERS

Department of Commerce

SUPPLIES AND SERVICES FOR THE PUBLIC SERVICE

Information in relation to the Department of Commerce proposed, current and awarded tenders is available on:

http://www.tenders.nsw.gov.au

PRIVATE ADVERTISEMENTS

COUNCIL NOTICES

GLEN INNES SEVERN COUNCIL

Roads Act 1993, Section 162

Naming of Public Roads Hewitt Road, Galloway Place, Sunnyview Drive.

NOTICE is hereby given that Glen Innes Severn Council, in pursuance to section 162 of the Roads Act 1993, has named the roads as described below:

Location

Lot 4, DP 1067005, new road servicing Lots 3 to 9 inclusive, off Golflinks Road, Glen Innes (running northwards).

off Golflinks Road, Glen Innes.

Name Hewitt Road.

(running northwards). Lot 2, DP 1054685, new road running westwards between Lots 7 and 8 in the above development

Lot 1, DP 778475, new road off Gwydir Highway servicing new subdivision on property "Sunyview", 15086 Gwydir Highway, Shannonvale.

In addition, council has corrected a spelling mistake on Bargans Road, Dundee. The correct spelling is Bargens Road. H. BASSON, General Manager, Glen Innes Severn Council, PO Box 61, Glen Innes NSW 2370. [1888]

GREAT LAKES COUNCIL

Roads Act 1993, Section 162

Roads (General) Regulation 2000

Naming of Roads

NOTICE is hereby given that Great Lakes Council, pursuant to the aforementioned Act and Regulation, has named the roads described hereunder.

Description

Name

The new road constructed approximately 1.8km along Hillcrest Road, Minimbah, running south east for approximately 200m. Rudders Close, Minimbah.

KEITH O'LEARY, General Manager, Great Lakes Council, Breese Parade, Forster, NSW 2428. [1889]

GREATER TAREE CITY COUNCIL

Roads Act 1993, Roads (General) Regualtion 2000, Part 2 – Roads, Division 2 – Naming of Roads

NOTICE is hereby given that Greater Taree City Council, in pursuance of the above act and regulations, has named new roads within Seascape on Figtree Hill Estate, Hallidays Point. The new road names are: Seascape Drive, Cottesloe Circuit, Maslin Close, Avoca Court, Airlie Close, Mindil Place, Broadbeach Drive, Coolum Place, Noosa Crescent, Tamarama Way, Kirra Way, Torquay Circuit, Twilight Close, Glenelg Crescent, Henley Place, Myalup Court, Woolama Close, Scarborough Circuit and Whitehaven Place. PHIL PINYON, General Manager, Greater Taree City Council, PO Box 482, Taree NSW 2430. [1887]



LAKE MACQUARIE CITY COUNCIL

Proposed Naming of Roads

NOTICE is given by Council in pursuance of section 162.1 of the Roads Act 1993, as amended, proposes to name the following road:

Location

Lot 1, DP 303303 and Lot 102, DP 708281, Morse and Berkeley Streets, Speers Point.

Name Joseph Palmer Close.

Name

Written objections to the proposed naming will be accepted up to one month after publication date of this Notice. The reasons for objection need to be clearly stated. For further information, contact Stephen Pichaloff on (02) 4921 0534. TONY FARRELL, Acting General Manager, Lake Macquarie City Council, Box 1906 HRMC NSW 2310. [1881]

MID-WESTERN REGIONAL COUNCIL

Roads Act 1993, Section 162

Naming of Public Roads

Kilkenny Avenue, Glen Ayr and Thomas Place, Gulgong

NOTICE is hereby given that in accordance with section 162 of the Roads Act 1993, as amended, Council has named the roads shown hereunder:

Location

Road running west off Albens Lane, Kilkenny Avenue. Glen Ayr.

Road running south off Rouse Street, Thomas Place. Gulgong.

No objections to the proposed names were received within the prescribed period of time. KATHY WOOLLEY, Acting General Manager, Mid-Western Regional Council, PO Box 156, Mudgee NSW 2850. [1882]

IL

lewitt Road

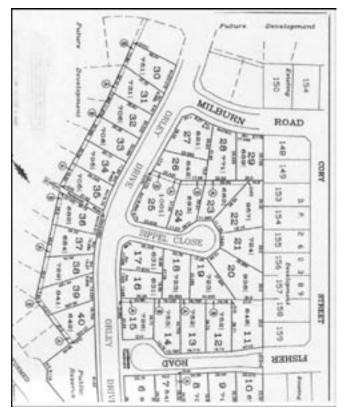
Galloway Place.

Sunnyview Drive.

TAMWORTH REGIONAL COUNCIL

New Road Names

NOTICE is hereby given that the Tamworth Regional Council, in accordance with the Roads (General) Regulation 2000, Part 2, Division 2, proposes that the roads shown hereunder be named Orley Drive and Sippel Close, Oxley Vale.



The proposed road names will be exhibited in Council's Customer Services Section, Ray Walsh House, Peel Street, Tamworth, between 8:00 a.m. and 5:00 p.m., Monday to Friday, for a period of 28 days ending Monday, 21 November 2005. G. INGLIS, General Manager, Tamworth Regional Council, PO Box 555, Tamworth NSW 2340. [1884]

TAMWORTH REGIONAL COUNCIL

New Road Name

NOTICE is hereby given that the Tamworth Regional Council, in accordance with the Roads (General) Regulation 2000, Part 2, Division 2, proposes that the road shown hereunder by named Gungurru Close, Calala.



The proposed road name will be exhibited in Council's Customer Services Section, Ray Walsh House, Peel Street, Tamworth, between 8:00 a.m. and 5:00 p.m., Monday to Friday, for a period of 28 days ending Monday, 14 November 2005. G. INGLIS, General Manager, Tamworth Regional Council, PO Box 555, Tamworth NSW 2340. [1885]

COBAR SHIRE COUNCIL

Local Government Act 1993 (Section 713)

Sale of Land for Unpaid Rates

Name of Owner/s or persons having an interest in the land	Description of Land	Amount of Rates and Charges Payable and Unpaid for more than 5 Years	Amount of Rates and Charges Payable and Unpaid	Total Payable
(a)	(b)	(c) \$	(d) \$	(e) \$
COBAR LOCAL ABORIGINAL ADVANCEMENT CO-OPERATIVE LIMITED.	58 Louth Road, Cobar, Lot 5/242017.	661.02	9,169.67	9,830.69
Patricia Alice MEADOWS.	43 Morrison Street, Cobar, Lot 2/502863.	972.49	8,366.16	9,338.65

Name of Owner/s or persons having an interest in the land	Description of Land	Amount of Rates and Charges Payable and Unpaid for more than 5 Years	Amount of Rates and Charges Payable and Unpaid	Total Payable
(a)	(b)	(c) \$	(d) \$	(e) \$
CARLING CONSTRUCTION PTY LTD.	1 Bilby Close, Cobar, Lot 62, DP 863149.	1,447.66	6,697.98	8,145.64
Estate Late Clement John BETCKE.	Fourteenth Street, Cobar, Lot 5/24/2780.	1,867.07	7,878.27	9,745.34
John Wilfred GALLOWAY and Debra Joy GALLOWAY.	12 James Place, Cobar, Lot 24/860711.	3,591.11	8,009.33	11,600.44
Estate Late Ellen JERMYN.	Old Bourke Road, Cobar, Lot 1/918485.	888.07	2,525.61	3,413.68
Estate Late James WHITE.	Old Bourke Road, Cobar, Lot 8/665889 and 8/665890.	947.84	2,547.16	3,495.00
Mary GUDGEON.	County Robinson, Parish Cobar, Lots 255 and 282/755649.	1,610.61	1,802.24	3,412.85
George HOWARTH.	Coronga Street, Canbelego, Lot 4/2/758218.	_	630.59	630.59
Herbert WILLIAMS.	Coronga Street, Canbelego, Lot 5/2/758218.	_	630.59	630.59
Isabella A. READFORD and Thomas H. READFORD.	Coronga Street, Canbelego, Lot 6/2/758218.	_	630.59	630.59
James BUDD.	Coronga Street, Canbelego, Lot 7/2/758218.	_	630.59	630.59
TOOTH & CO. LTD and WRIGHT HEATON & CO LTD.	Edward Street, Canbelego, Lot 1/20/758218.	413.88	1,062.53	1,476.41
Michael LANE.	Edward Street, Canbelego, Lot 11/20/758218.	_	321.89	321.89
Kieran BEHAN.	King Street, Canbelego, Lot 16/20/758218.	_	321.89	321.89
Mary Jane REID.	Coronga Street, Canbelego, Lot 60/20/758218.	_	321.89	321.89
AMALGAMATED MINERS ASSN OF NSW.	Hartwood Street, Nymagee, Lot 10/F/3427.	-	321.89	321.89
Catherine HUXLEY.	Coronga Street, Illewong, Lot 6/16/758534.	543.35	985.28	1,528.63
Peter ATHERTON.	Hercules and Dundoo Streets, Euabalong, Lots 3,4, 6, 8 and 10/7 DP 758393.	2,205.09	3,012.12	5,217.21
Peter ATHERTON.	Hercules and Dundoo Streets, Euabalong, Lots 1,2, 4, 5,7 and 8/8 DP 758393.	2,104.97	2,553.73	4,658.70
Peter ATHERTON.	Mummi Street, Euabalong, Lot 7/5/758393.	3,378.09	3,824.05	7,202.14
Mavis Daphne OHLSON.	Blaxland Street, Euabalong, Lots 7 and 8/4/758393.	3,622.29	6,039.49	9,661.78

52	1
24	

Name of Owner/s or persons having an interest in the land	Description of Land	Amount of Rates and Charges Payable and Unpaid for more than 5 Years	Amount of Rates and Charges Payable and Unpaid	Total Payable
(a)	(b)	(c) \$	(d) \$	(e) \$
Paul Wesley GODDARD and Tewaimaria GODDARD.	Illewong Street, Euabalong West, Lots 1 and 2/500730.	_	1,250.17	1,250.17
Paul Wesley GODDARD and Tewaimaria GODDARD.	Illewong Street, Euabalong West, Lots 3 and 5/758394.	_	1,988.02	1,988.02
Paul Wesley GODDARD and Tewaimaria GODDARD.	Illewong Street, Euabalong West, Lot A/437149 and Lot 8/2/758394.	_	2,562.63	2,562.63
Paul Wesley GODDARD and Tewaimaria GODDARD.	Uabba Street, Euabalong West, Lots 4 and 5/3/758394.	_	1,642.91	1,642.91
LINDSAY ANNE MARSHALL – GORMACK & NEXTVILLE PTY LTD.	Illewong Street, Euabalong West, Lot 6/3/758394.	4,057.26	4,121.08	8,178.34
LINDSAY ANNE MARSHALL – GORMACK & NEXTVILLE PTY LTD.	Illewong Street, Euabalong West, Lot 10/3/758394.	3,738.70	4,869.33	8,608.03
LINDSAY ANNE MARSHALL – GORMACK & NEXTVILLE PTY LTD.	Whoey Street, Euabalong West, Lots 7 and 8/6/758394.	4,157.89	4,307.28	8,465.17
Estate Late Frank PREECE.	Short Street, Euabalong West, Lot 153/45051.	73.31	4,469.86	4,543.17
John BOULTON.	Waddell Street, Mount Drysdale, Lots 10, 11 and 12/3/3117.	_	321.89	321.89
John DUNNE.	Waddell Street, Mount Drysdale, Lots 4, 5 and 6/4/3117.	_	321.89	321.89
Timothy OLEARY.	Waddell Street, Mount Drysdale, Lot 9/5/3117.	_	321.89	321.89
Mary Elizabeth DOUGHTY.	McKell Street, Mount Drysdale, Lot 7/6/3117 and Lot 3/919337.	_	321.89	321.89
Henry HODGE.	McKell Street, Mount Drysdale, Lot 5/7/3117.	_	321.89	321.89
James NANCARROW.	McKell Street, Mount Drysdale, Lot 7/7/3117.	_	321.89	321.89
William Joseph HOGAN, Margaret Gertrude Eveline DANGAR-DALY and Wilhelmina Josephine MIDDLETON.	McKell Street, Mount Drysdale, Lot 8/7/3117.	_	321.89	321.89
John DUNCAN.	Gould Street, Mount Drysdale, Lot 11/7/3117.	_	321.89	321.89
Elizabeth Ann EDGAR.	Gould Street, Mount Drysdale, Lot 12/7/3117.	_	321.89	321.89
Robert McPHERSON.	McKell Street, Mount Drysdale, Lot 1/1/758716.	_	321.89	321.89

Name of Owner/s or persons having an interest in the land	Description of Land	Amount of Rates and Charges Payable and Unpaid for more than 5 Years	Amount of Rates and Charges Payable and Unpaid	Total Payable
(a)	(b)	(c) \$	(d) \$	(e) \$
THE MOUNT DRYSDALE GOLD MINING COMPANY LTD.	McKell Street, Mount Drysdale, Lot 4/1/758716.		321.89	321.89
Edward James Thomas PARKER.	McKell Street, Mount Drysdale, Lot 5/1/758716.		321.89	321.89
James Stephen MARTIN.	McKell Street, Mount Drysdale, Lot 10/1/758716 and Lot 9/2/758716.		321.89	321.89
Bernardo CAELLI.	McKell Street, Mount Drysdale, Lot 8/2/758716.		321.89	321.89
Michael MINOGUE.	McKell Street, Mount Drysdale, Lot 10/2/758716.		321.89	321.89
John OBRAY.	McKell Street, Mount Drysdale, Lot 1/3/758716.		321.89	321.89
Robert Archibald SIMPSON.	McKell Street, Mount Drysdale, Lot 4/3/758716.		321.89	321.89
Gerthardt Heinrich Christoph WIECHMAN.	Mount Drysdale and McKell Street, Mount Drysdale, Lot 15/3/758716.		321.89	321.89
Carlos CHIVEZ.	Adams Street, Nymagee, Lot 1/22/758800.	13.77	917.32	931.09
Jack MULHEM.	Adams Street, Nymagee, Lot 3/22/758800.	13.77	917.32	931.09
Bazil CREEDY.	Adams Street, Nymagee, Lot 10/22/758800.	13.77	917.32	931.09
Gary Robert CAINES.	Fisher Street, Nymagee, Lot 10/2/758800.	7.64	3,086.78	3,094.42
Gary Robert CAINES.	Government Street, Nymagee, Lot 1/984098.	1,481.67	2,970.41	4,452.08
Gary Robert CAINES.	Nymagee, Lot 4/2/3401.	1,522.05	2,866.79	4,388.84
Gary Robert CAINES.	Hartwood Street, Nymagee, Lot 1/E/3443.	1,610.39	2,972.59	4,582.98
Gary Robert CAINES.	Vesper Street, Nymagee, Lot 15/C/3427.	1,611.85	2,973.11	4,584.96
Crifton Leslie EVANS and Margaret EVANS.	Milford Street, Nymagee, Lots 1 and 2/4381.	468.10	2,837.27	3,305.37
Richard Ronald Lindesay WILLIS.	Gould Street, Nymagee, Lot 10/1/974.	444.36	1,348.08	1,792.44
Richard Ronald Lindesay WILLIS.	Broomfield Street, Nymagee, Lot 31/754800.	624.90	1,116.21	1,741.11
Stjepanovic BUDMIR.	Fisher Street, Nymagee, Lot 1/3/758800.	409.58	2,548.60	2,958.18
Evan Frank RYAN and Scott Evan RYAN.	Milford Street, Nymagee, Lot A/438967.		1,146.24	1,146.24

Name of Owner/s or persons having an interest in the land	Description of Land	Amount of Rates and Charges Payable and Unpaid for more than 5 Years	Amount of Rates and Charges Payable and Unpaid	Total Payable
(a)	(b)	(c) \$	(d) \$	(e) \$
Evan Frank RYAN and Scott Evan RYAN.	Milford Street, Nymagee, Lot 15/4381.		1,024.55	1,024.55
Evan Frank RYAN and Scott Evan RYAN.	Milford Street, Nymagee, Lot 29/4381.		1,024.55	1,024.55
Evan Frank RYAN and Scott Evan RYAN.	Milford Street, Nymagee, Lots 1 and 2/501431.		1,219.79	1,219.79
Evan Frank RYAN and Scott Evan RYAN.	Milford Street, Nymagee, Lot 20/4381.		1,020.66	1,020.66
RURAL DEVELOPMENTS PTY LTD. and Mark ANDERSON.	Hartwood Street, Nymagee, Lots 42, 45 and 46/754800.	1,782.53	1,479.26	3,261.79
Robert HALLIDAY.	County Mouramba, Parish Nymagee, Lot 29/667869.	315.96	1,113.18	1,429.14
Phillip Austen BETTS.	Broomfield Street, Nymagee, Lot 19/667873.	198.98	868.72	1,067.70
Maurice LEVY.	Vesper Street, Nymagee, Lot 16/C/3427.	510.06	975.04	1,485.10
John Edward HUDSON, Gaugh GRIFFITHS and William Knox PERRY.	Goold Street, Nymagee, Lot 11/1/974.		321.89	321.89
Susan LYELL.	Barton Street, Nymagee, Lot 12/4/974.		321.89	321.89
Walter Sloane PRIEST.	Hartwood Street, Nymagee, Lot 13/14/1/974.		321.89	321.89
Thomas WARHAM.	Hartwood Street, Nymagee, Lot 16/1/974.		321.89	321.89
Elizabeth A. SUTTON.	Hartwood Street, Nymagee, Lot 17/F/3427.		321.89	321.89
Sarah STANFORD.	Adams Street, Nymagee, Lot 1/15/758800.		321.89	321.89
John DUNWELL.	Austral Street, Nymagee, Lot 2/19/758800.		321.89	321.89
CENTRAL HIGHLANDS INVESTMENTS P/L.	Adams Street, Nymagee, Lot 2/22/758800.		321.89	321.89
George WHITLOCK.	Barton Street, Nymagee, Lots 4 and 5/1/974.		321.89	321.89
Mary Josephine Immaculata HAYES.	Goold Street, Nymagee, Lot 8/1/974.		321.89	321.89

In default of payment to the Council of the amount stated in Column (E) and any other Rates (including extra charges) becoming due and payable after publication of this notice, the said Land will be offered for sale by Public Auction, on Friday, 28th April 2006, commencing at 10:00 a.m., at Cobar Shire Council Offices, 36 Linsley Street, Cobar NSW 2835. Ray SMITH, General Manager, Cobar Shire Council, PO Box 223, Cobar NSW 2835. [1891]

ESTATE NOTICES

NOTICE of intended distribution of estate.–Any person having any claim upon the estate of MAVIS JOYCE GRAY, late of Hunters Hill, in the State of New South Wales, widow, who died on 30th June 2005, must send particulars of the claim to the executor, Beatrice Anne Gray, c.o. Ebsworth & Ebsworth, Solicitors, 126 Phillip Street, Sydney NSW 2000, within one (1) calendar month from publication of this notice. After that time the assets of the estate may be conveyed and distributed having regard only to the claims of which at the time of distribution the executor has notice. Probate was granted in New South Wales on 20th December 2005. EBSWORTH & EBSWORTH, Solicitors, 126 Phillip Street, Sydney NSW 2000 (GPO Box 713, Sydney 2001), tel.: (02) 9234 2366. [1886]

NOTICE of intended distribution of estate.-Any person having any claim upon the estate of EILEEN BERNADETTE WARMAN, late of Kensington, in the State of New South Wales, widow, who died on 13th November 2005, must send particulars of their claim to the executor, Jean Lorna Large, c.o. Truman Hoyle Lawyers, Level 11/68 Pitt Street, Sydney NSW 2000, within one (1) calendar month from the publication of this notice. After that time the assets of the estate and the property may be conveyed and distributed having regard only to the claims of which at the time of conveyance or distribution the executors have notice. Probate was granted in New South Wales on 19th January 2006. TRUMAN HOYLE LAWYERS, Level 11, 68 Pitt Street, Sydney NSW 2000 (DX 263, Sydney), tel.: (02) 9226 9888. Reference: DLS (SR) 4881. [1893]

COMPANY NOTICES

NOTICE of final general meeting.-KENORA PTY LIMITED, ACN 008 450 566 (in voluntary liquidation).-In accordance with section 509 of the Corporations Act, notice is hereby given that the final general meeting of the abovenamed company will be held at 2/131 Clarence Street, Sydney NSW, on 3rd March 2006, at 10:00 a.m., for the purpose of having laid before it by the liquidator an account showing how the winding up has been conducted and the manner in which the assets of the company have been distributed and a hearing of an explanation of the account by the liquidator and to authorise the liquidator to destroy all books and records of the company on completion of all duties. Dated 19th January 2006. P. RUSH, Liquidator, c.o. K. B. Raymond & Co., Chartered Accountants, 2/131 Clarence Street, Sydney NSW 2000, tel.: (02) 9299 6521. [1883]

NOTICE convening final meeting of creditors.-TENLOW TOOL & ENGINEERING PTY LTD, ACN 001 970 010 (in liquidation), not to be confused with Tenlow Tool Pty Ltd.-Notice is hereby given that the final creditors meeting of the abovenamed company will be held at the office of Lower, Russell & Farr, First Floor, 81 Henry Street, Penrith NSW 2751, on the 24th February 2006, at 10:00 a.m., for the purpose of having an account laid before them showing the manner in which the winding up has been conducted and the property of the company disposed of. Persons claiming to be creditors are required to prove their debt by no later than 4 o'clock of the previous day. In default they will be excluded from the benefit of the dividend. Dated this 24th day of January 2006. STEPHEN HENRY LOWER, Liquidator, c.o. Lower, Russell & Farr, Chartered Accountants, First Floor, 81 Henry Street (PO Box 459), Penrith NSW 2751, tel.: (02) 4732 3033. [1892]

OTHER NOTICES

NOTICE of Dissolution of Partnership.–Notice is hereby given that the partnership between Jennifer R. Saunders and Belinda J. Sheehan, of Suite 106/25 Berry Street, North Sydney, trading as VisionWorks Australia, has been dissolved as from 2nd December 2005. JENNIFER SAUNDERS, PO Box 622, Harbord NSW 2096. [1890]

ISSN 0155-6320

Authorised to be printed ROBERT J. GALLAGHER, Government Printer.